

I-495 SOUTHSIDE EXPRESS LANES STUDY VIRTUAL PUBLIC INFORMATION MEETING

May 18, 2022



How to Participate in this Virtual Meeting



Q & A

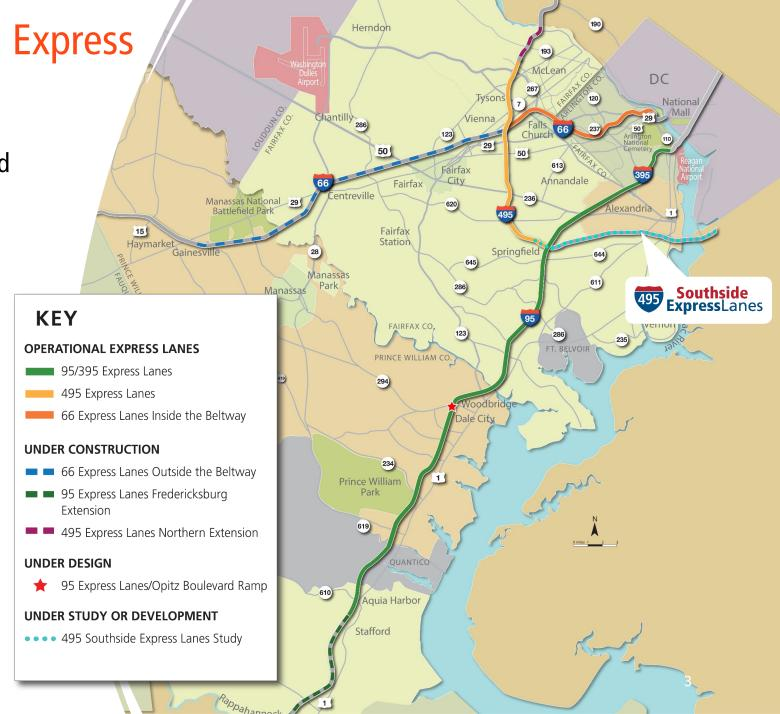
- If joining via the internet, type your questions or remarks directly into the Participants Box on the right side of your screen
- If you are joining by phone, then dial *3 to raise your hand
- If prompted, please direct your questions/remarks to "all co-hosts"
- Abi Lerner, Associate Manager Special Projects, will read your question/remarks and the VDOT team will respond accordingly



Northern Virginia Regional Express Lanes Network

 90+ mile Express Lanes network planned in Northern Virginia

- 62 miles in service
 - I-95, I-395, I-495, I-66 Inside the Beltway
- 35 miles under construction
 - I-66 Outside the Beltway
 - I-95 to Fredericksburg
 - I-495 Northern Extension
- Under design
 - I-95 Express Lanes/Opitz Boulevard Ramp
- Under study
 - I-495 Southside Express Lanes
- Three independent operators



Agenda



- Virtual Meeting Housekeeping
- Background
- Overview
- NEPA Approach
- Timeline
- Stay Involved
- Q&A





Study Background



- The 495 Southside Express Lanes Study (495 Southside Study) is an environmental study to potentially extend the Express Lanes system on the southern section of I-95/I-495 (Capital Beltway)
- VDOT is coordinating the study with the Federal Highway
 Administration (FHWA), Maryland Department of Transportation
 State Highway Administration (MDOT SHA), Virginia Department of Rail and Public Transportation (DRPT), and other federal, state and local agencies in Virginia and Maryland
- This Study is included in:
 - VDOT's current Six-Year Improvement Program (SYIP)
 - National Capital Region's Visualize 2045 Constrained Long Range Plan (CLRP) — added June 2021, study only





I-495 Southside Capital Beltway Transit Study



DRPT is advancing a separate study that will:

- Inventory existing rail transit service, bus transit service, park and ride facilities and Transportation Demand Management (TDM) programs
- Evaluate current ridership/effectiveness, as well as future forecast growth and travel patterns
- Identify new transit and TDM enhancements that will provide more multimodal travel choices
- Evaluate options identified in transit planning studies by transit service providers in the study corridor
- Coordinate closely with Maryland Department of Transportation Maryland Transit
 Administration and with members of the public and regional stakeholders



Study Area



- 11 miles of the southern section of I-95/I-495 (Capital Beltway)
- Springfield interchange

 (I-95/I-395/I-495) in Fairfax
 County, VA to the MD 210 interchange in Prince George's County, MD





Study Goals



The 495 SEL Study will evaluate transportation improvements that:



Provide Express
Lanes
System Continuity



Improve Travel Reliability



Provide Additional Travel Choices



Improve Safety



Reduce Congestion



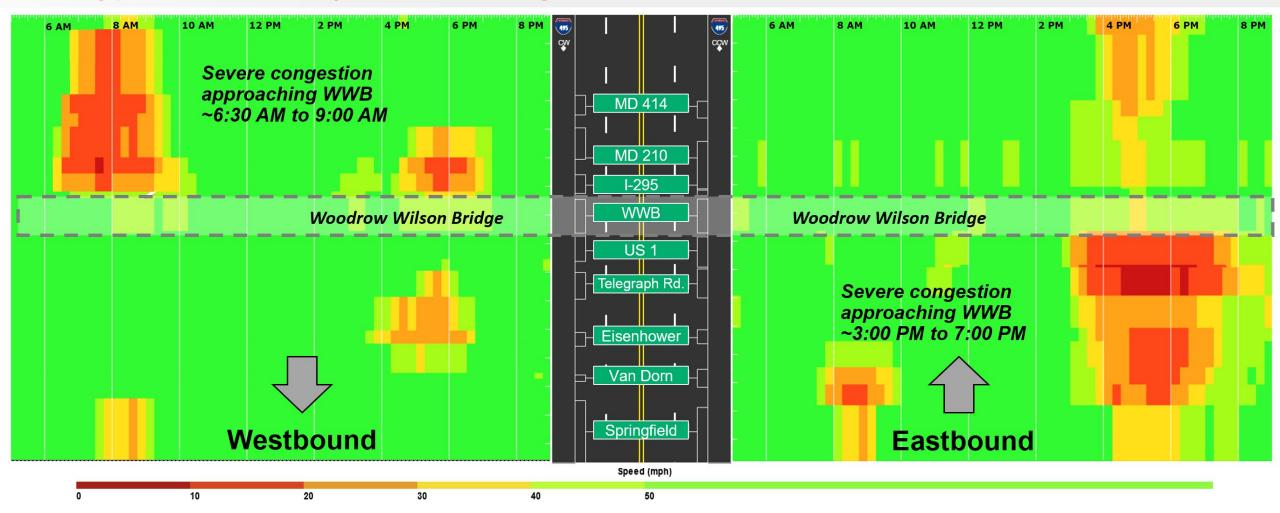
Provide Consistency with Local and Regional Plans

These goals will form the basis of the Study's Purpose and Need and be informed by the public and agency input.



Typical Weekday Traffic Congestion





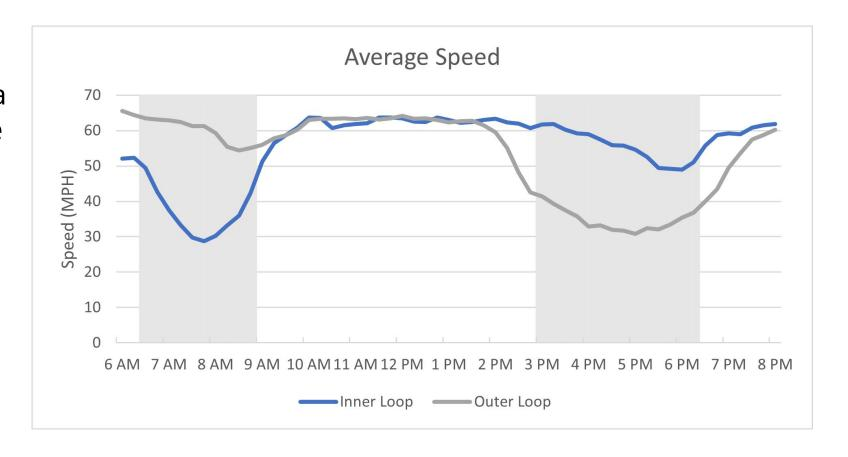
Source: RITIS/University of Maryland, March 2019



Typical Weekday Travel Speeds



- Average travel speeds through the entire study area as low as 30 MPH during the AM and PM peak periods
- Congestion increases normal travel times



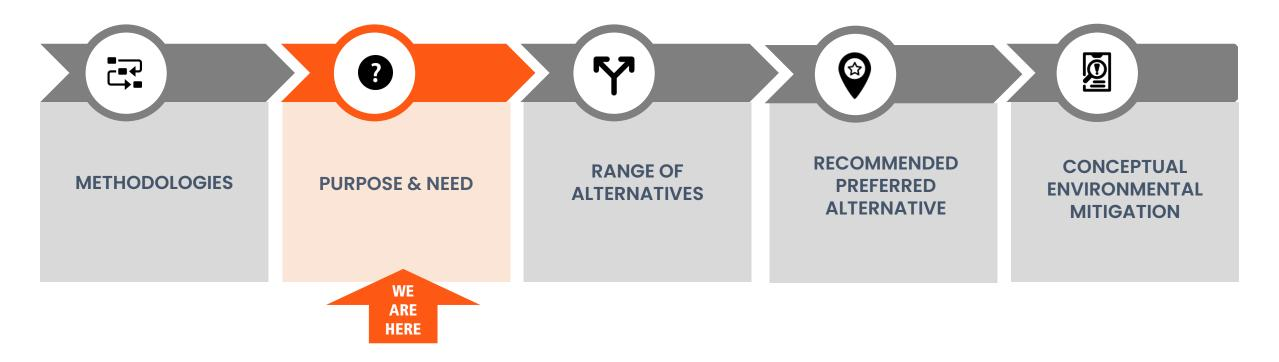
Source: RITIS/University of Maryland, March 2019



NEPA Approach



VDOT will prepare an Environmental Assessment (EA) to satisfy requirements of the National Environmental Policy Act (NEPA).





Potential Improvements



VDOT will evaluate:

- Existing and no-build conditions
- Extending the Express Lanes
- Adding Express Lanes access at several locations





Environmental Analysis



VDOT will evaluate:



Air Quality Local and regional impacts from carbo monoxide (CO), mobile source air toxics (MSATs), and greenhou gases (GHGs).

Multiple alternatives fo environmental impage and ability to meet the Study's Purpose and Need

Potential effects on natural resources including streams, wetlands, water quality, floodplains, threatened and endangered species, and wildlife habitat.

ential effects to under-√ommunities, ang minority and income populations, Limited English iciency (LEP) ulations.



Noise

transportation ippur mitigate noise impac

Potential future nois Existing and future traf volumes, congestion possible noise barn travel delays, and san

Potential impacts from known and potential hazardous materials, hazardous waste and contamination.

ntial impacts that can in the reasonably ∠eable future liding land elopment and local prehensive plans.



Study Timeline



Preliminary Traffic Study Introduction and Range of **Public Information** and Environmental **Alternatives Public EA for Public Review** EA **Meeting Fieldwork Information Meeting** and Public Hearing **Complete** WINTER/SPRING **SPRING 2022 FALL 2022/ SPRING/SUMMER FALL 2023/** 2022 **WINTER 2023** 2023 **WINTER 2024**



WE ARE HERE

Upcoming In-Person Public Information Meetings



In-person Meetings:

Thursday, May 19

Oxon Hill
High School
6701 Leyte Dr.
Oxon Hill, MD 20745

Monday, May 23

John R. Lewis
High School
6540 Franconia Rd. Springfield,
VA 22150

Wednesday, May 25

Nannie J. Lee Memorial Recreation Center 1108 Jefferson St. Alexandria, VA 22314

Time of meetings: 6:30 - 8:30 p.m. (presentation at 7 p.m.)



Let Us Know Your Thoughts





Complete a public opinion survey/comment form at **www.virginiadot.org/495southside** or at the in-person public information meetings



Provide comments orally or in writing at the virtual or in-person public information meetings



Submit comments by email to: 495southsideexpresslanes@vdot.virginia.gov



Submit comments by mail to: Nick Nies, AICP VDOT 495 Southside Express Lanes Study Project Manager 9030 Stony Point Parkway, Suite 220 Richmond, VA 23235



Call VDOT at: 703-691-6715

All comments must be received by June 6, 2022.

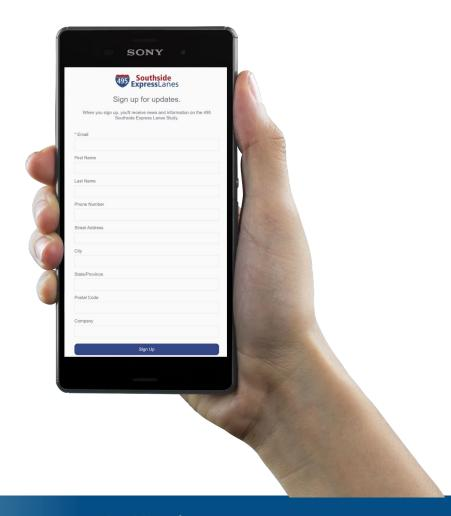


Stay Involved



- Visit the study website for updates
- Sign up for the e-newsletter
- Participate in future public involvement opportunities
- Contact us with questions or to request a community meeting

virginiadot.org/495southside
495southsideexpresslanes@vdot.virginia.gov
703-259-3752





Question & Answer Session



THANK YOU

Study Resources:

Abi Lerner, P.E., Megaprojects
Abraham.Lerner@VDOT.Virginia.GOV

Nick Nies, AICP, VDOT I-495 SEL Project Manager Nicholas.Nies@VDOT.Virginia.GOV

Michelle Holland, Megaprojects Communications Manager Michelle.Holland@VDOT.Virginia.GOV

