Virtual Design Public Hearing Presentation













UPC: 110887 PROJECT NO.: 0220-962-050 UPC: 115455 PROJECT NO.: 0220-033-843

Previous Public Input

VDOT received public comments on this project previously in fall 2020.

Based on the received comments some modifications have been made to the design that will be covered later in this public hearing.

VDOT received citizen requests to hold a public hearing.



Virtual Design Public Hearing in Response to Public Health

The virtual public hearing and VDOT website provides the same information as an in-person hearing:

- √ Project Information
- ✓ Estimated timeline
- √ Process for submitting comments
- √ Key contacts



Know the facts about coronavirus disease 2019 (COVID-19) and help stop the spread of rumors.



Diseases can make anyone sick regardless of their race or ethnicity.

People of Asian descent, including Chinese Americans, are not more likely to get COVID-19 than any other American. Help stop fear by letting people know that being of Asian descent does not increase the chance of getting or spreading COVID-19.



Some people are at increased risk of getting COVID-19.

People who have been in close contact with a person known to have COVID-19 or people who live in or have recently been in an area with ongoing spread are at an increased risk of exposure.



Someone who has completed quarantine or has been released from isolation does not pose a risk of infection to other people.

For up-to-date information, visit CDC's coronavirus disease 2019 web page.





You can help stop COVID-19 by knowing the signs and symptoms:

- rever
- Cough
- Shortness of breath
- Seek medical advice if you
- Develop symptoms
- AND

 Have been in close
- Have been in close contact with a person known to have COVID-19 or if you live in or have recently been in an area with ongoing spread of COVID-19.



There are simple things you can do to help keep yourself and others healthy.

- Wash your hands often with soap and water for at least 20 seconds, especially after blowing your nose, coughing, or sneezing; going to the bathroom; and before eating or preparing food.
- Avoid touching your eyes, nose, and mouth with unwashed hands.
- Stay home when you are sick.
- Cover your cough or sneeze with a tissue, then throw the tissue in the trash.

For more information: www.cdc.gov/COVID19



UPC: 110887 PROJECT NO.: 0220-962-050 UPC: 115455 PROJECT NO.: 0220-033-843

Virtual Design Public Hearing WebEx Process

- Attendees will be muted throughout the duration of the hearing.
- WebEx participants will have an opportunity to ask questions using "Chat" at the end of the presentation.
- The moderator will read the questions aloud, and they will be answered in the order received.
- Any individual who does not abide by our ground rules, or who submits anything inappropriate, will be removed from the meeting.



Virtual Design Public Hearing Purpose

- 1. Inform the public of project status and present the current design.
- 2. Describe the project so the public can determine how they may be affected.
- 3. Provide the public the opportunity to provide input.
- 4. Develop a record of public participation.



Virtual Design Public Hearing Agenda

1	Welcome
2	Public Comment Process
3	Project History and Overview
4	Project Details
5	Environmental and Right of Way Overview
6	Questions and Adjournment



How to submit your comments for the Public Hearing Record

Please submit your comments regarding the design presented in this Virtual Design Public Hearing by using the methods below by our deadline of May 1, 2021.







Email Mail Online Form

Route220Intersections@VDOT.Virginia.gov

Virginia Department of Transportation ATTN: Brett Elledge 731 Harrison Ave Salem, VA 24153

https://www.virginiadot.org/route220Intersections/



PRESENTER

MEETING MODERATOR



Alex Price
VDOT
Location & Design
Engineer



Kelly Dunn VDOT Meeting Moderator



220 FLOYD COUNTY PATRICK COUNTY HENRY COUNTY [58]

Route 220 Corridor Project History

- Route 220 between Roanoke and Martinsville is a vital link for Virginia serving freight and commuter traffic and providing access into commercial businesses.
- VDOT has studied alternatives to improve safety and reduce congestion along this important corridor.
- A planning study was conducted from 2018 to 2020 to evaluate critical intersections on Route 220.
- In fall 2019, VDOT shared concepts for near-term and long-term improvements during a series of public meetings.

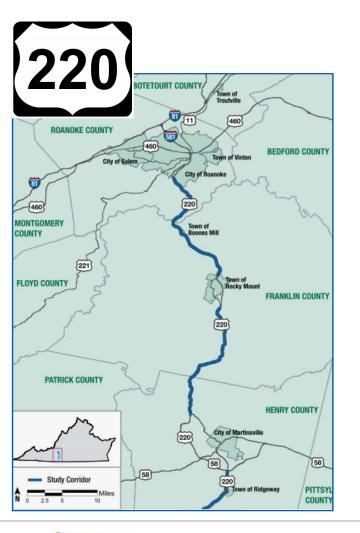


220 FLOYD COUNTY PATRICK COUNTY HENRY COUNTY [58] PITTSYL

Route 220 Corridor Project History

- In late 2019, VDOT began developing a project to replace the current interchange at Route 220 Expressway and Route 419 in Roanoke with a diverging diamond interchange.
- To achieve the maximum benefit from the future diverging diamond interchange, improvements at the adjacent signalized intersections on Route 220 are needed.
- The proposed intersection improvements along with the future diverging diamond interchange will improve the traffic flow and mobility of the entire Route 220 corridor.





Project Purpose

The purpose of this project is to:

- Modify seven signalized intersections between Roanoke and Martinsville using an innovative intersection design known as a thru-cut
- Increase efficiency and create shorter wait times along the Route 220 corridor
- Improve safety and reduce congestion



What is a Thru-Cut?

A thru-cut intersection redirects side-street through traffic to turn left or right at the signal and to turn directly into businesses or to use a nearby crossover to make a U-turn.





Thru-Cut Improvement Concept

What's changing?

Reroutes very small through traffic volumes from side streets (approximately 1%)

Streamlines signal phasing to make all movements more efficient

Allows right turns from side streets to be controlled by a yield sign

Includes pedestrian accommodations as needed

What stays the same?

Traffic signals will remain.

Left and right turns from side streets will be maintained.

All movements on Route 220 will stay the same.





Route 220 Intersection Locations

City of Roanoke/Roanoke County

- A. Valley Avenue and Southern Hills Drive
- B. Crossbow Circle and Pheasant Ridge Road

Roanoke County

- C. Buck Mountain Road and Stable Road
- D. Indian Grave Road and Clearbrook Village Lane

Franklin County

- E. Wirtz Road and Virginia Market Place Drive
- F. Sontag Road and Cassell Drive

Henry County

G. Dyer Street





Benefits

- Increases efficiency and creates shorter wait times along the Route 220 corridor by reducing signal phases.
- Enhances safety by reducing stop and go traffic and rear-end collisions.
- Results in operational improvements that are similar to widening Route 220 from four lanes to six lanes, but at a fraction of the cost.



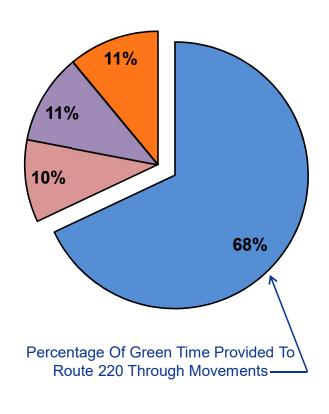


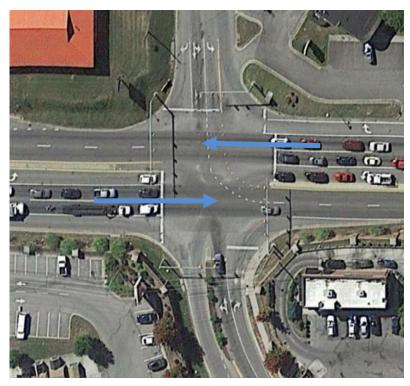
Benefits

- Provides opportunities for enhancing pedestrian safety
- Maintains access to homes and businesses
- Facilitates future economic development

Without these intersection improvements, traffic congestion is expected to constrain future growth and travel along the Route 220 Corridor between Roanoke and Martinsville.

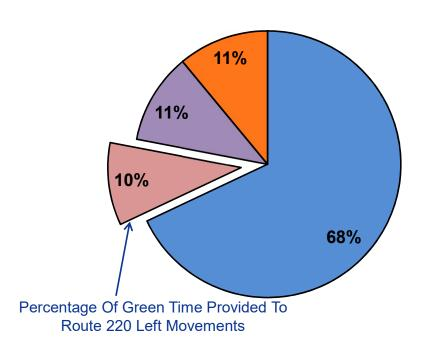


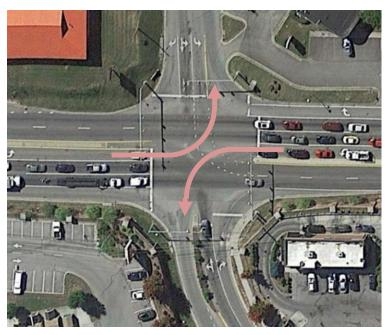




Valley Avenue & Route 220 Example Intersection



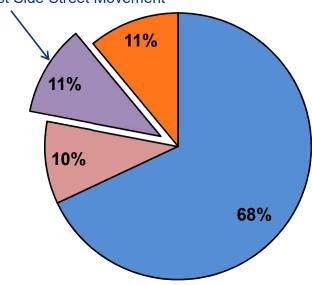


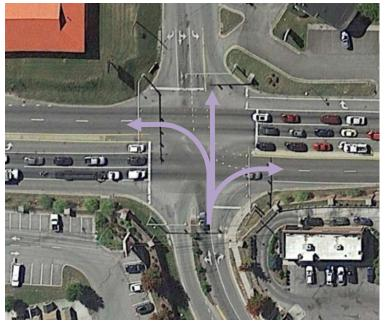


Valley Avenue & Route 220 Example Intersection



Percentage Of Green Time Provided To 1st Side Street Movement

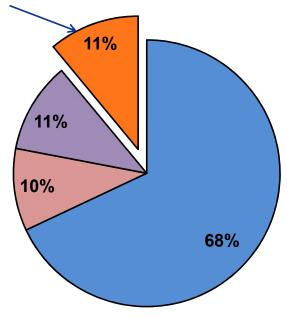


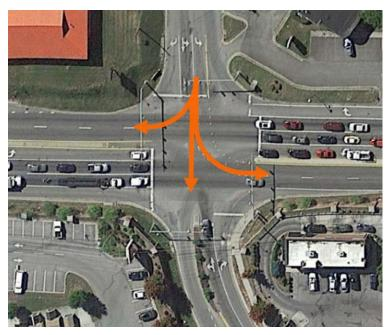


Valley Avenue & Route 220 Example Intersection



Typical Percentage Of Green Time Provided To 2nd Side Street Movement



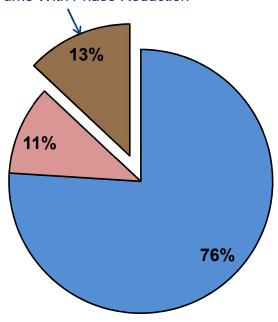


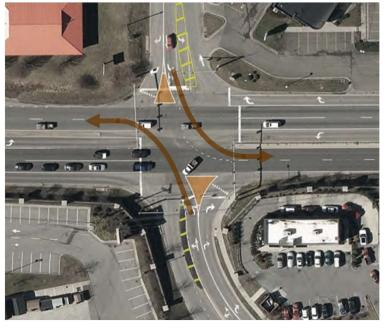
Valley Avenue & Route 220 Example Intersection



Signal Operations At Thru-Cut Intersections

Percentage Of Green Time Provided To Side Street Left Turns With Phase Reduction

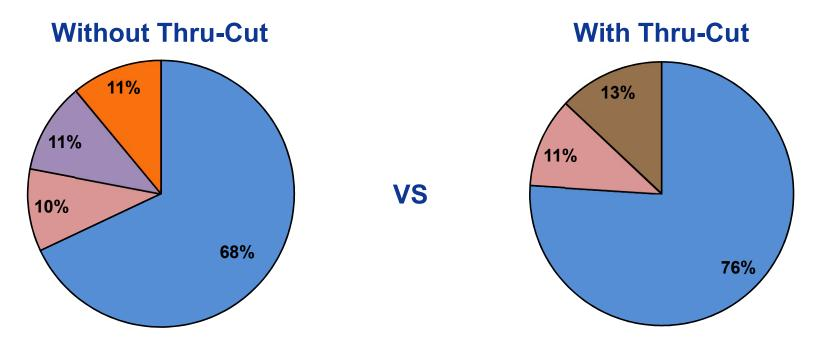




Valley Avenue & Route 220 Example Intersection



Effect of Phase Reduction



With Thru-Cut (3 Phase)

- Increased green time for all movements
- The increase in green time for Route 220 equates to a 20-24 percent reduction in delay.



Anticipated Project Schedule

Milestones	Dates
Preliminary Engineering (PE)	Underway
Virtual Design Public Hearing	April 21, 2021
Begin R/W Acquisition	Early 2022
Advertise for Bids	Mid 2023
Construction Begin	Late 2023
Construction Completed	Fall 2024



Project Funding & Estimate

Anticipated Project Costs

Phase	Cost
Preliminary Engineering (PE)	\$2.4M
Right of Way (RW)	\$3.9M
Construction (CN)	\$9.8M
Total	\$16.1M

The project will be funded using federal and state funds.



Previous Public Input

VDOT received 380 comments on this project during our public outreach in the fall of 2020.





No traffic signals are being removed.

All through and turning movements on Route 220 are maintained.

Left and right turns from side streets will still be allowed.

Vehicles will no longer be able to drive straight across Route 220.





U-turn locations have been selected to:

- Take advantage of signals where possible
- Maximize sight distance
- Route traffic where dedicated turn lanes will be provided

Significant increases in the U-turn movements are not expected.





Private roads or parking lots are not required to complete movements.

Emergency vehicle access will not be negatively impacted by the thru-cut design.







Pedestrian improvements are included in the current design for the four intersections located in Roanoke County and the City of Roanoke.

These improvements are in accordance with these localities long-term vision for pedestrian accommodations.

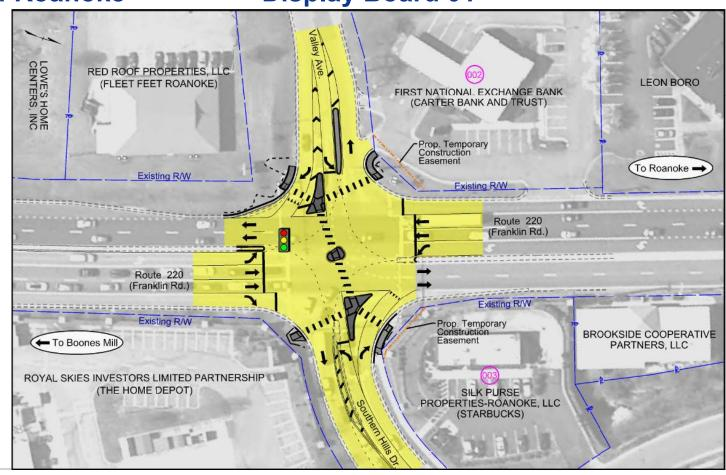




Southern Hills Drive/Valley Avenue Intersection
Roanoke County/City of Roanoke Display Board 01

Proposed Changes

- Redirecting side street through traffic to turn left or right at the signal and:
 - Turn directly into businesses or
 - Use a nearby crossover to make a U-turn
- Adding pedestrian signals and crosswalks



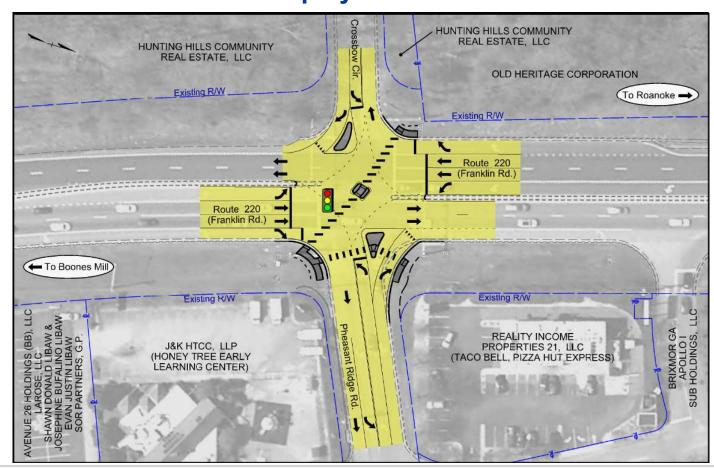


UPC: 110887 PROJECT NO.: 0220-962-050 UPC: 115455 PROJECT NO.: 0220-033-843

Pheasant Ridge Road/Crossbow Circle Intersection Roanoke County/City of Roanoke Display Board 02

Proposed Changes

- Redirecting side street through traffic to turn left or right at the signal and:
 - Turn directly into businesses or
 - Use a nearby crossover to make a U-turn
- Adding pedestrian signals and crosswalks



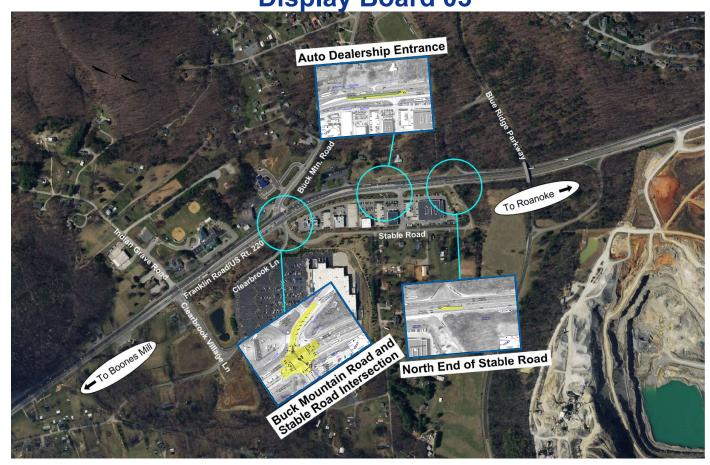


UPC: 110887 PROJECT NO.: 0220-962-050 UPC: 115455 PROJECT NO.: 0220-033-843 Buck Mountain Road/Stable Road Overview
Roanoke County

Display Board 03

Proposed Changes

- Thru-cut at Buck Mountain Road
- Modified crossover at car dealership
- Wider area for truck turns at northern end of Stable Road





Buck Mountain Road/Stable Road Overview
Roanoke County

Display Board 03

Proposed Changes

- Thru-cut at Buck Mountain Road/Stable Road
- Modified crossover at car dealership
- Wider area for truck turns at northern end of Stable Road





Buck Mountain Road and Stable Road Intersection
Roanoke County

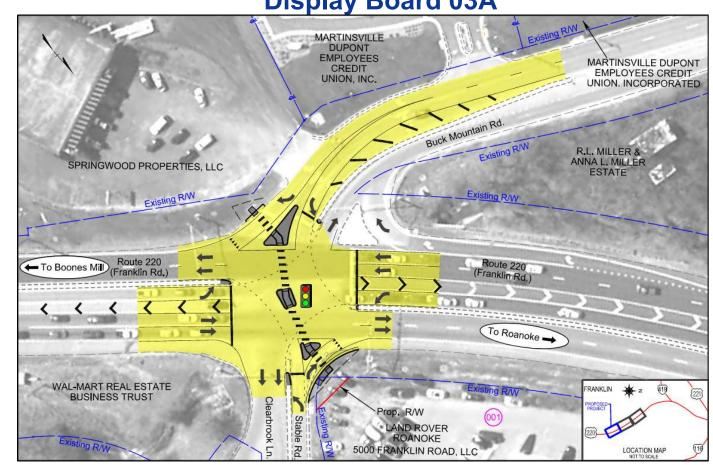
Display Board 03A

Proposed Changes

- Redirecting side street through traffic to turn left or right at the signal and:
 - Turn directly into businesses or
 - Use a nearby crossover to make a U-turn
- Adding pedestrian signals and crosswalks

Public Input Modifications

 Providing right turns out of Stable Road.



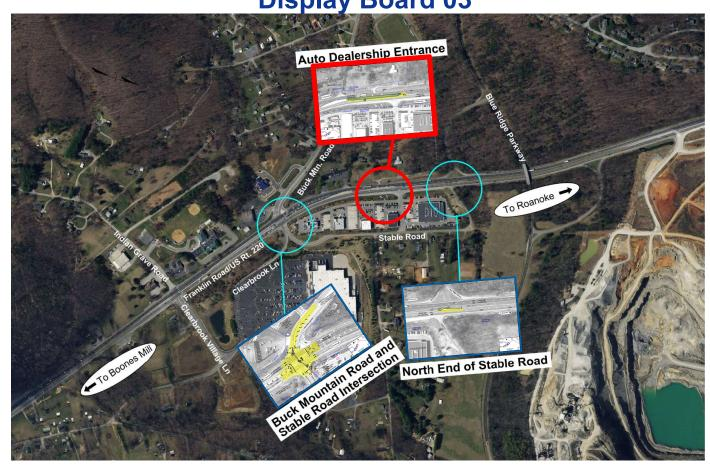


Buck Mountain Road/Stable Road Overview
Roanoke County

Display Board 03

Proposed Changes

- Thru-cut at Buck Mountain Road/Stable Road
- Modified crossover at car dealership
- Wider area for truck turns at northern end of Stable Road



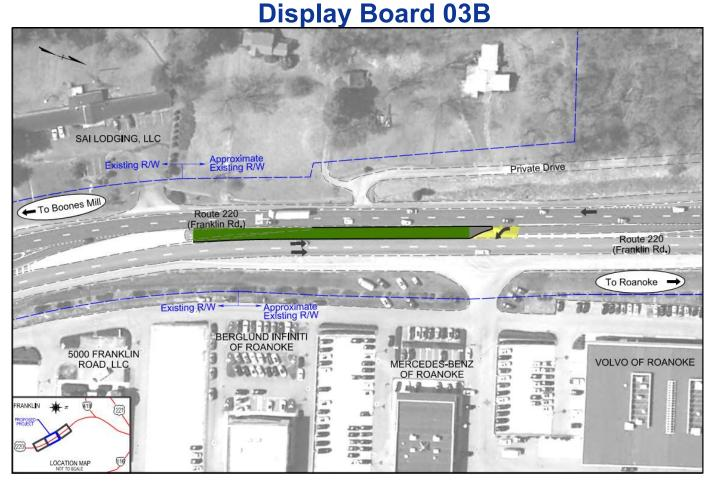


Auto Dealership Entrance

Roanoke County

Proposed Changes

 Reconfiguring existing crossover into a dedicated left turn into the auto dealership.

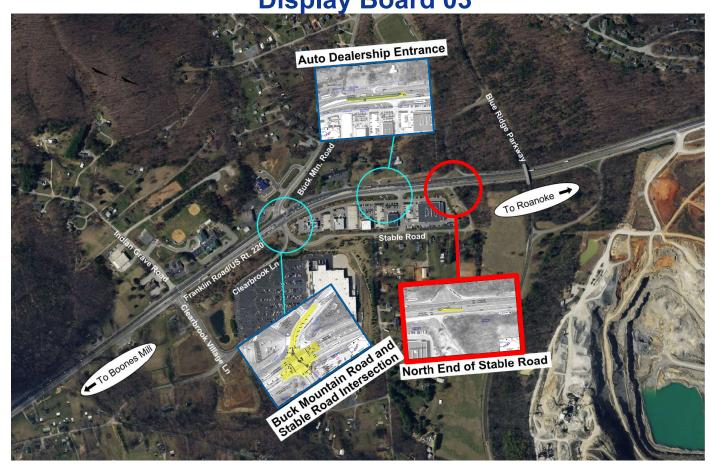




Buck Mountain Road/Stable Road Overview
Roanoke County

Display Board 03

- Thru-cut at Buck Mountain Road/Stable Road
- Modified crossover at car dealership
- Wider area for truck turns at northern end of Stable Road



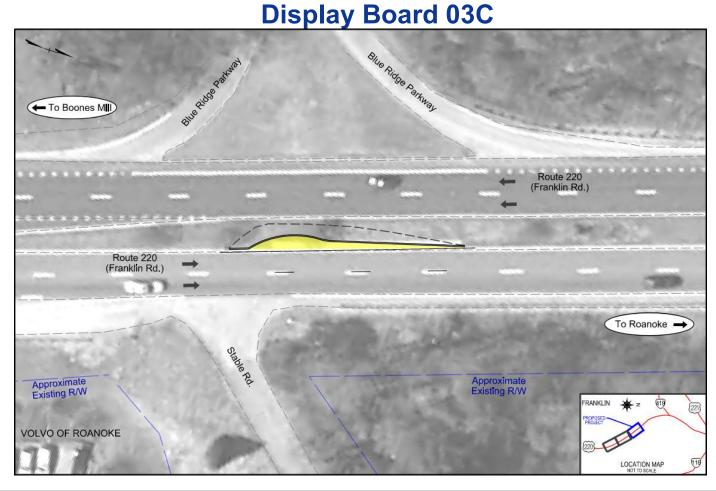


North End of Stable Road

Roanoke County

Public Input Modifications

 Providing additional space for larger vehicles to turn right out of the northern end of Stable Road.

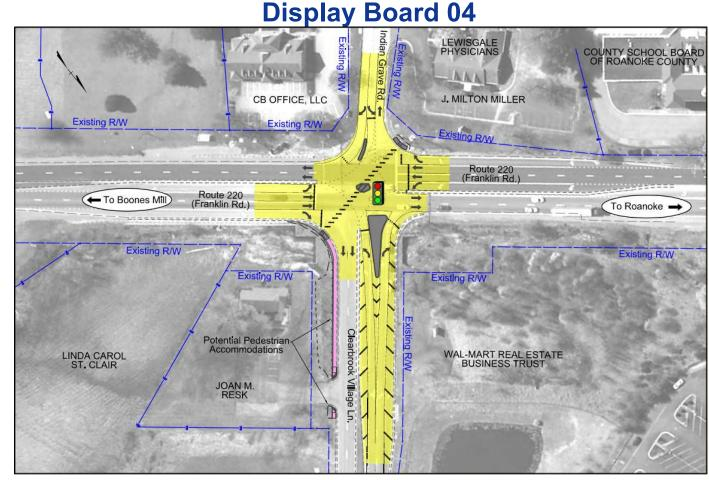




Clearbrook Village Lane and Indian Grave Road Intersection

Roanoke County

- Redirecting side street through traffic to turn left or right at the signal and:
 - Turn directly into businesses or
 - Use a nearby crossover to make a U-turn
- Adding pedestrian signals and crosswalks

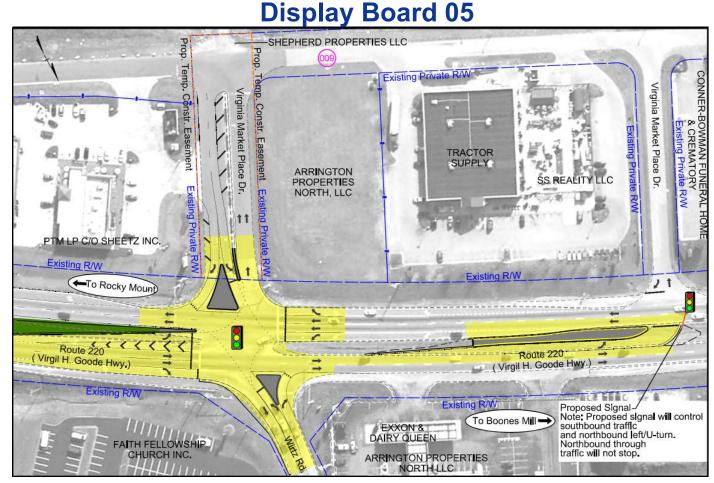




Wirtz Road and Virginia Market Place Drive Intersection

Franklin County

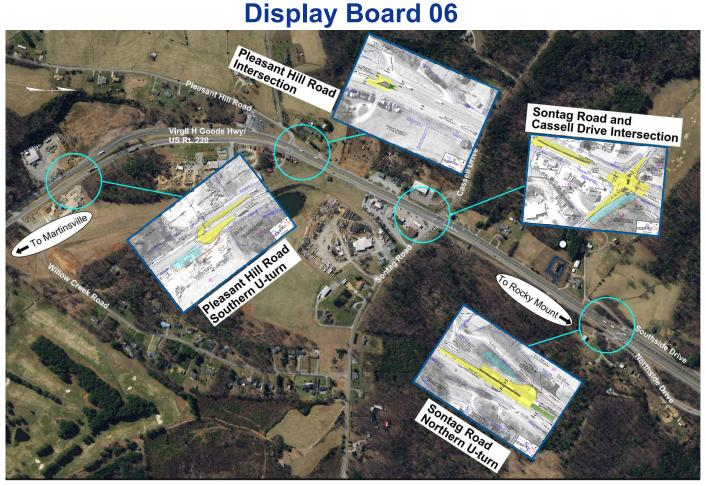
- Redirecting side street through traffic to turn left or right at the signal and:
 - > Turn directly into businesses or
 - > Use a nearby crossover to make a U-turn
- Adding a new northbound turn lane and a signalized crossover for U-turns





Franklin County

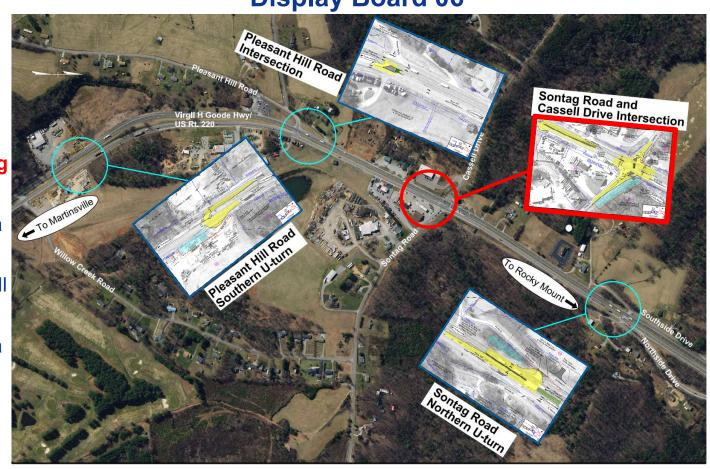
- Thru-cut at Sontag Road and Cassell Drive
- New left turn lane with paved area for U-turns south of Sontag Road
- New left turn lane with paved area for U-turns north of Sontag Road
- Modified crossover at Pleasant Hill Road
- New left turn lane with paved area for U-turns south of Pleasant Hill Road





Franklin County Display Board 06

- Thru-cut at Sontag Road and Cassell Drive
- New left turn lane with paved area for U-turns south of Sontag Road
- New left turn lane with paved area for U-turns north of Sontag Road
- Modified crossover at Pleasant Hill Road
- New left turn lane with paved area for U-turns south of Pleasant Hill Road





Sontag Road and Cassell Drive Intersection

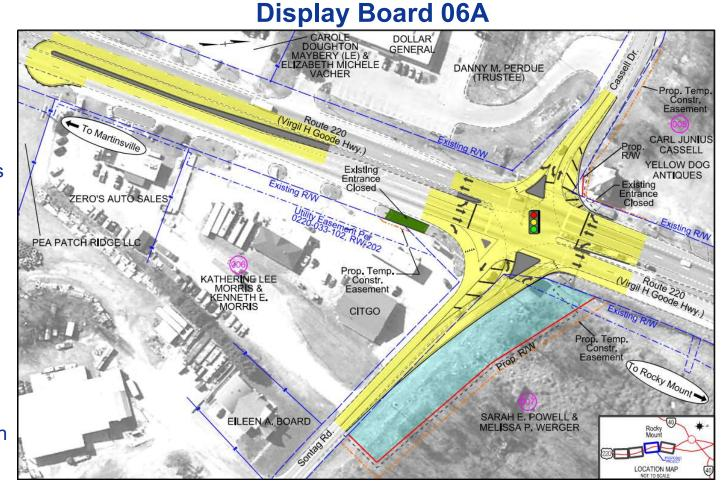
Franklin County

Proposed Changes

- Redirecting side street through traffic to turn left or right at the signal and:
 - Turn directly into businesses or
 - Use a nearby crossover to make a U-turn
- Adding new right turn lane from Sontag Road onto northbound Route 220

Public Input Modifications

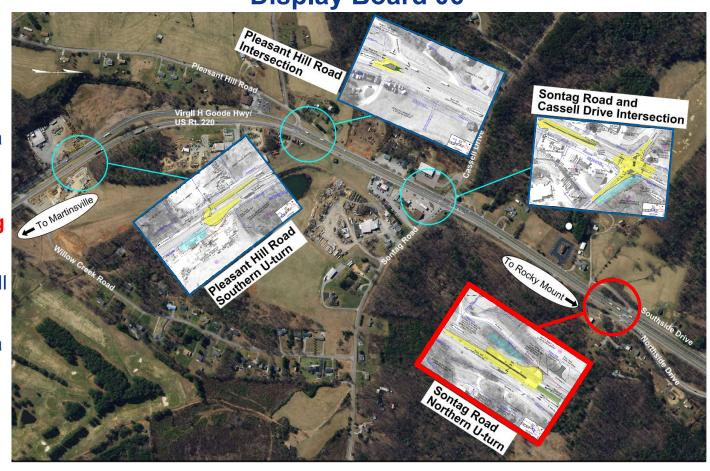
 Providing dedicated left turn lane for southbound U-turns at location closer to the Sontag Road and Cassell Drive intersection





Franklin County Display Board 06

- Thru-cut at Sontag Road and Cassell Drive
- New left turn lane with paved area for U-turns south of Sontag Road
- New left turn lane with paved area for U-turns north of Sontag Road
- Modified crossover at Pleasant Hill Road
- New left turn lane with paved area for U-turns south of Pleasant Hill Road



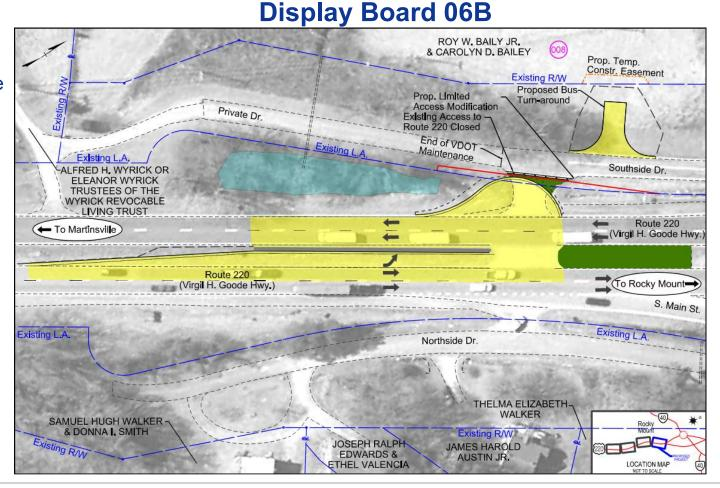


Sontag Road Northern U-turn

Franklin County

Proposed Changes

- Adding new northbound turn lane with paved area for U-turns at existing Southside Drive crossover
- Closing Southside Drive access to Route 220 at existing crossover

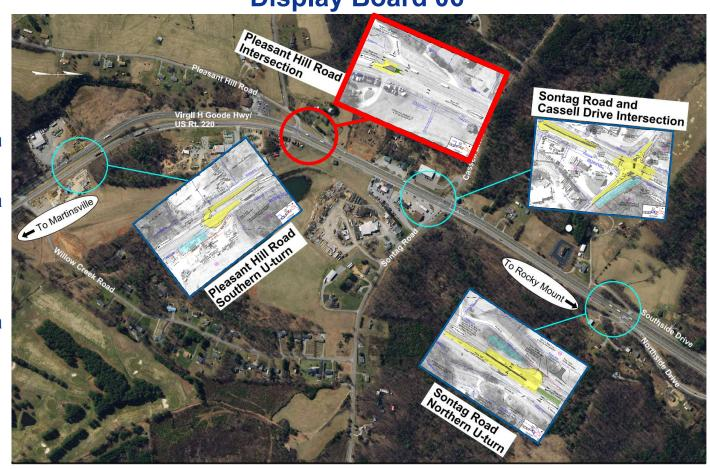




UPC: 110887 PROJECT NO.: 0220-962-050 UPC: 115455 PROJECT NO.: 0220-033-843

Franklin County Display Board 06

- Thru-cut at Sontag Road and Cassell Drive
- New left turn lane with paved area for U-turns south of Sontag Road
- New left turn lane with paved area for U-turns north of Sontag Road
- Modified crossover at Pleasant Hill Road
- New left turn lane with paved area for U-turns south of Pleasant Hill Road



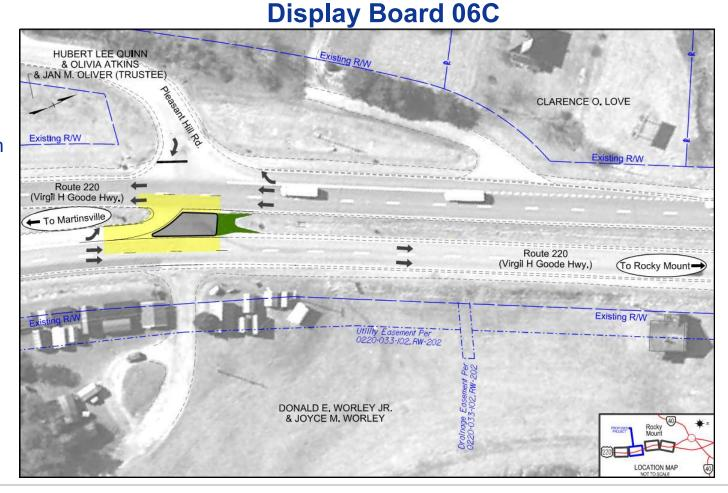


Pleasant Hill Road Intersection

Franklin County

Proposed Changes

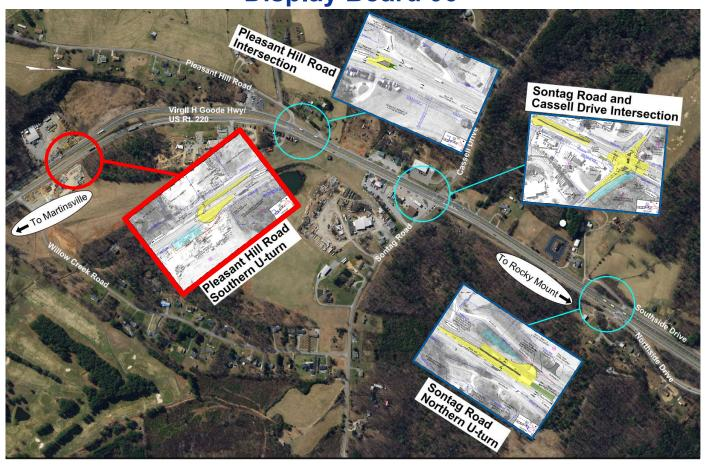
 Redirecting left turns from Pleasant Hill Road to turn right and use a new left turn lane with paved area for U-turns south of Pleasant Hill Road





Franklin County Display Board 06

- Thru-cut at Sontag Road/Cassell Drive
- New left turn lane with paved area for U-turns south of Sontag Road
- New left turn lane with paved area for U-turns north of Sontag Road
- Modified crossover at Pleasant Hill Road
- New left turn lane with paved area for U-turns south of Pleasant Hill Road



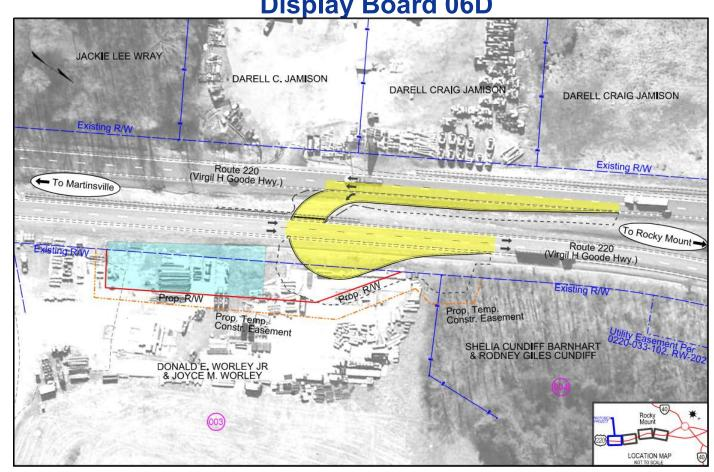


Pleasant Hill Road Southern U-turn

Franklin County Display Board 06D

Proposed Changes

 Adding new left turn lane with paved area for U-turns south of Pleasant Hill Road





Dyer Street Intersection

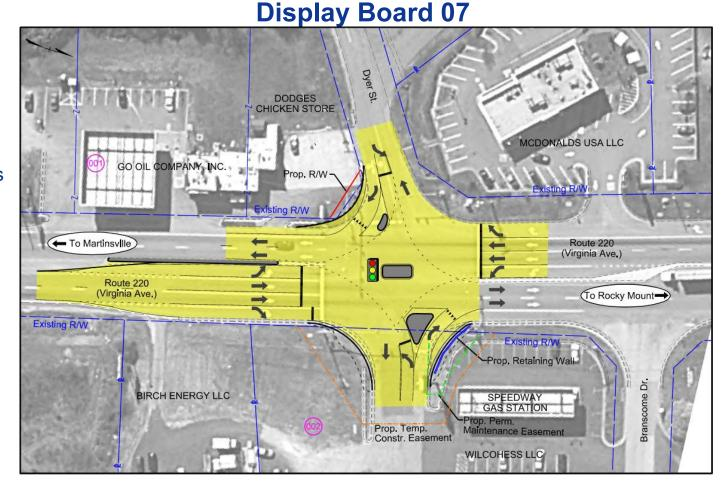
Henry County

Proposed Changes

- Redirecting side street through traffic to turn left or right at the signal and:
 - Turn directly into businesses or
 - Use a nearby crossover to make a U-turn

Public Input Modifications

Providing right turn out of the gas station





Project Traffic Impacts

Traffic in each direction on Route 220 will be maintained throughout the duration of the project with the following anticipated impacts:

- Temporary lane closures scheduled outside of peak traffic times
- Potential for narrowed travel lanes
- Lane shifts
- Shoulder closures
- Temporary redirection of turning movements



National Environmental Policy Act (NEPA) of 1969

Project will not individually or cumulatively have significant environmental impacts to require an Environmental Assessment or Environmental Impact Statement.

Project qualifies for a Programmatic Categorical Exclusion (CE) level of NEPA documentation under 23 CFR 771.117.

A Programmatic Categorical Exclusion was prepared and approved by the Federal Highway Administration on September 10, 2020 and is available on the project website.





Proposed Right of Way (ROW)

- No businesses, residents or non-profit organizations will be displaced.
- Approximately 3.5 acres of additional right of way will be required, including permanent and temporary easements for construction, stormwater facilities and utilities.
- Display boards showing potential impacts are available on the project website http://www.virginiadot.org/route220Intersections/



Preliminary Right of Way Data Sheet

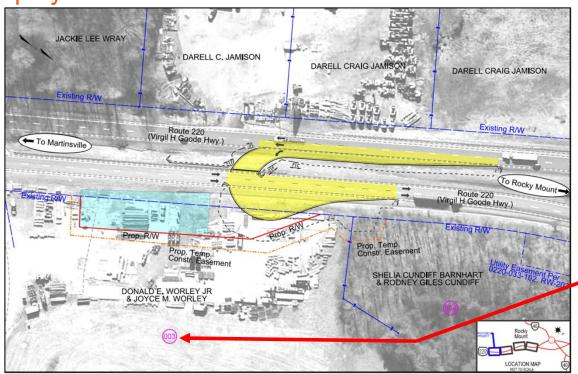
Parcel Number	PH Display Board	Landowner Name	Sheet	Deed	Remainder	Fee Take Summary		Permanent Easements				Utility Easements		ments		Temporary			
			Number	Acreage		Total	Prescriptive	Non-Prescr.	(Dr)ainage	(SI)ope					Electric	VDOT	Construction		
001	07	Go Oil Company, Inc.	3			277 SF		277 SF											
002	07	Wilcohess LLC	3	3.306 AC	3.306 AC											1463 SF	9625 SF		
003	06D	Donald E. Worley Jr. & Joyce M. Worley	4	67.108 AC	66.687 AC	18353 SF		18353 SF									30092 SF		
004	06D	Sheila Cundiff Barnhart & Rodney Giles Cundiff	4	11.93 AC	11.93 AC												2044 SF		
005	06A	Carl Junius Cassell	7	3 AC	2.995 AC	230 SF		230 SF									2127 SF		
006	06A	Katherine Lee Morris & Kenneth E. Morris	7, 7D	2.25 AC	2.25 AC												177 SF		
007	06A	Sarah H. Powell & Melissa P. Werger	7, 7D	17.47 AC	16.872 AC	26045 SF		26045 SF									33127 SF		
800	06B	Roy W. Bailey Jr. & Carolyn D. Bailey	8	20.09 AC	20.09 AC												407 SF		
009	05	Shepherd Properties LLC	9D	50.29 AC	50.29 AC												28724 SF		
010																			



UPC: 110887 PROJECT NO.: 0220-962-050 UPC: 115455 PROJECT NO.: 0220-033-843

Preliminary Right of Way Data Sheet

Display Board 6D Pleasant Hill Road Southern U-turn




Parcel Number	PH Display	Landowner Name					
Number	Board						
001	07	Go Oil Company, Inc.	3				
002	07	Wilcohess LLC	3				
003	06D	Donald E. Worley Jr. & Joyce M. Worley	4				
004	06D	Sheila Cundiff Barnhart & Rodney Giles Cundiff	4				
005	06A	Carl Junius Cassell	7				
006	06A	Katherine Lee Morris & Kenneth E. Morris	7, 7D				
007	06A	Sarah H. Powell & Melissa P. Werger	7, 7D				
800	06B	Roy W. Bailey Jr. & Carolyn D. Bailey	8				
009	05	Shepherd Properties LLC	9D				



UPC: 110887 PROJECT NO.: 0220-962-050 UPC: 115455 PROJECT NO.: 0220-033-843

Right of Way (ROW) Acquisition Information

- The property owners will be informed of the property impacts and easements during the right of way acquisition process prior to construction.
- All ROW acquisitions will be completed in accordance with the Uniform Relocation Assistance and Real Property Acquisition Policies Act of 1970, as amended in 1987.
- Information about right of way acquisition is discussed in VDOT's brochure entitled, "Right of Way and Utilities: a Guide for Property Owners and Tenants." The brochure is available on VDOT's website





How to submit your comments for the Public Hearing Record

Please submit your comments regarding the design presented in this Virtual Design Public Hearing by using the methods below by our deadline of May 1, 2021.







Email Mail Online Form

Route220intersections@VDOT.Virginia.gov

Virginia Department of Transportation ATTN: Brett Elledge 731 Harrison Ave Salem, VA 24153

https://www.virginiadot.org/route220Intersections/



Questions

Due to the virtual format of tonight's public hearing, we will now take your questions through the WebEx Chat and answer as many as time allows.

As a reminder, questions submitted through the Chat feature will not be included in the Public Hearing Record.

In order for your comment to be part of the public hearing record, please submit it using one of the three methods listed on the previous slide.

Tips for using WebEx to submit questions:

- 1. Click both "Participants" and "Chat" in the lower right-hand corner.
- 2. To ask a question, write your question in the space marked "Enter chat message here." Make sure the message is addressed "to" Everyone.
- 3. If you get disconnected, please attempt to rejoin the meeting.



Quick Contacts

Project Specific Website

http://www.virginiadot.org/Route220Intersections Click on the blue button to go to the public hearing page and documents.

VDOT Project Manager

Brett Elledge 540-387-5353

Email: Route220Intersections@VDOT.Virginia.gov



Thank you for Your Participation!



Virtual Design Public Hearing