VIRGINIA DEPARTMENT OF TRANSPORTATION ENVIRONMENTAL DIVISION INSTRUCTIONAL AND INFORMATIONAL MEMORANDUM

DIRECTED TO: District Environmental Managers District Environmental Staff Central Office Environmental Division Staff District L&D Staff District Project Managers District Civil Rights Staff	
GENERAL SUBJECT: Environmental Justice	NUMBER: IIM-ED-714.1
SPECIFIC SUBJECT: Environmental Justice Identification,	DATE: 9/1/2022
Outreach and Analysis Requirements	SUPERSEDES: EM-NEPA-714 Interim guidance dated May 17, 2022
APPROVED: Christopher J Swanson For Public Distribution 2022.09.06 17:28:50-04'00)'

BACKGROUND

On June 23, 2022, the Virginia Department of Transportation (VDOT) Environmental Division and Federal Highway Administration (FHWA) Virginia Division office reached agreement on a programmatic approach for identification of and outreach to areas that meet the definition for an Environmental Justice (EJ) community during project development.

This Instructional and Informational Memorandum (I&IM) applies to the technical analyses to support National Environmental Policy Act (NEPA) documentation being completed on behalf of FHWA.

EJ analyses are prepared in accordance with the definitions, methodologies, and guidance provided in:

- Executive Order (EO) 12898;
- Council on Environmental Quality's (CEQ) Environmental Justice Guidance Under the National Environmental Policy Act (1997a);
- <u>U.S. Department of Transportation's (USDOT) Order 5610.2(c) Actions to Address Environmental Justice in Minority Populations and Low-Income Populations (2021 revision);</u>
- FHWA's EJ Order 6640.23A FHWA Actions to Address Environmental Justice in Minority Populations and Low-Income Populations (2012); and
- FHWA's Guidance on Environmental Justice and NEPA (2011).

PURPOSE

The intent of this document is to provide direction to complete outreach, identification and analysis of areas that meet the definition for an EJ community and determine potential impacts for the purposes of NEPA documentation in a manner consistent with FHWA expectations and the guidance listed above.

The requirements in this I&IM replace 1) EM-NEPA-714 and 2) interim guidance issued by VDOT Environmental Division on May 17, 2022.

REQUIREMENTS

Identification, outreach, analysis, and documentation requirements for projects are based on the NEPA Class of Action and level of potential impacts associated with the project.

Preliminary Identification

All projects shall, at the earliest possible time in project development, be evaluated using <u>EJSCREEN</u>. The <u>Justice40 Transportation Disadvantaged Census Tracts (Historically Disadvantaged Communities)</u> mapping tool may be used to supplement data obtained through EJScreen to provide additional detail on the communities in a project area. Information on **Low Income** and **People of Color** is required for identification for the purposes of EJ analysis. Other information generated from EJScreen shall be considered supplemental only. If low-income or minority populations are present (as revealed by data from EJScreen and other relevant information sources), this constitutes an EJ community and there is the potential for impacts.

See Appendix A for how to obtain information from EJScreen.

NEPA Documentation

Programmatic Categorical Exclusions (PCEs)

Note that PCEs cannot be used when it is determined there to be a Disproportionately High and Adverse Effect (DHAE) to an area that meets the definition for an EJ community from the project, per VDOT's PCE Agreement with FHWA. To demonstrate there is no DHAE, documentation in VDOT's Comprehensive Environmental Data and Reporting application (CEDAR) to support the PCE must indicate that the project does not involve any of the following:

- Major traffic disruptions;
- More than minor amounts of temporary or permanent right-of-way acquisition or more than limited displacements;
- Community Disruptions; or
- Disruptions of emergency services.

When an Environmental Reevaluation for Plans, Specifications and Estimates Authorization (EQ-200) and Environmental Reevaluation for Right of Way Authorization (EQ-201) are prepared for the project, the Environmental Point of Contact (EPOC) (which may be the District Environmental Planner (DEP), District Environmental Manager (DEM), or their designee) shall reconfirm that the plans, specifications, and estimates for the project do not indicate any DHAE in assessing Question 3 on the forms. This shall be informed by plan review, site visits, and discussion with the project team as appropriate and documented accordingly in CEDAR by the EPOC. If confirmation of no DHAE is not achievable because

of changes to impacts, the EPOC shall consult with the DEM and the Central Office NEPA Programs Manager.

If a public hearing is determined to be required for a PCE, the Central Office NEPA Programs Manager, DEM, as well as the appropriate VDOT District Civil Rights contact and <u>Virginia Department of Environmental Quality (DEQ) Regional EJ Coordinator</u> shall be engaged by email to ensure proper notification is made to areas that meet the definition for an EJ community. Willingness to hold a public hearing shall be shared with the DEQ Regional EJ Coordinator.

Categorical Exclusions (CEs)

The EPOC shall use the appropriate template scoping letters, which request input from localities and others to identify areas that meet the definition for an EJ community that could be impacted or have expressed interest in the proposed project. This information shall be used to inform outreach for the project, documented on the CE form, and included in the project record in CEDAR.

Once a study area and/or potential impacts are known, VDOT, locality, and/or consultant staff shall send certified mail to the owners and tenants of properties that could be displaced or could require partial acquisition. This mailing will invite owners and tenants to contact the assigned Project Manager (PM) at any time during the development of the NEPA document to discuss the project, its potential impacts, and potential mitigation strategies. The PM shall be available to meet by appointment, by phone, by virtual meeting, or otherwise as appropriate and shall be accompanied by the DEM or designee. Any input received through this outreach shall be documented in the NEPA document and in the CEDAR project record.

The CE shall document findings of the mapping tools identified in Appendix A, document input from the scoping letters, and clearly document the EJ outreach that has occurred to date, in addition to planned outreach.

When announcing public availability of the CE and/or public hearing, the Central Office NEPA Programs Manager, as well as the appropriate VDOT District Civil Rights contact and DEQ Regional EJ Coordinator shall be engaged by email to ensure proper notification is made to areas that meet the definition for an EJ community that could be impacted or have expressed interest in the proposed project.

If a public hearing occurs, VDOT Civil Rights shall share results of demographic survey with the DEM. This information shall be documented in the project record in CEDAR.

When an EQ-200 and EQ-201 are prepared for the project, the EPOC shall reconfirm that the plans, specifications, and estimates for the project do not indicate any DHAE in assessing Question 3 on the forms. This shall be informed by plan review, site visits, and discussion with the project team as appropriate and documented accordingly in CEDAR by the EPOC. If confirmation of no DHAE is not achievable because of changes to impacts, the EPOC shall consult with the DEM and the Central Office NEPA Programs Manager.

Build/No Build Environmental Assessments (EAs)

The EPOC shall use the appropriate template scoping letters, which request input from localities and others to identify areas that meet the definition for an EJ community that could be impacted or may be

interested in the proposed project. This information shall be used to inform outreach for the project, documented in the EA, and included in the project record in CEDAR.

Once a study area and/or potential impacts are known, VDOT, locality, and/or consultant staff shall send certified mail to the owners and tenants of properties that could be displaced or could require partial acquisition. This mailing will invite owners and tenants to contact the assigned PM at any time during the development of the NEPA document to discuss the project, its potential impacts, and potential mitigation strategies. The PM shall be available to meet by appointment, by phone, by virtual meeting, or otherwise as appropriate and shall be accompanied by the DEM or designee. Any input received through this outreach will be documented as part of a request for a FHWA NEPA decision. VDOT and FHWA will review and consider the comments made during the outreach opportunities to inform potential mitigation opportunities that are to be included in the NEPA document.

When announcing the public availability of the EA and any public meetings, the Central Office NEPA Programs Manager, as well as the appropriate VDOT District Civil Rights contact and DEQ Regional EJ Coordinator shall be engaged by email to ensure proper notification is made to areas that meet the definition for an EJ community that could be impacted or have expressed interest in the proposed project. When a hearing occurs, VDOT Civil Rights shall share results of demographic survey with the DEM. This information shall be used to inform outreach for the project, documented in the EA, and included in the project record in CEDAR.

The EA shall document findings of the mapping tools identified in Appendix A, document input from the scoping letters, and clearly document the EJ outreach that has occurred to date, in addition to planned outreach.

When an EQ-200 and EQ-201 are prepared for the project, the EPOC will reconfirm that the plans, specifications, and estimates for the project do not indicate any DHAE in assessing Question 3 on the forms. This shall be informed by plan review, site visits, and discussion with the project team as appropriate and documented accordingly in CEDAR by the EPOC. If confirmation of no DHAE is not achievable because of changes to impacts, the EPOC shall consult with the DEM and the Central Office NEPA Programs Manager.

Merged Process NEPA Documents (multi-alternative EAs and all Environmental Impact Statements (EISs))

When scoping occurs, letters to localities and others shall request input to identify areas that meet the definition for an EJ community that could be impacted or may be interested in the proposed project. This information shall be used to inform outreach for the project, documented in the EIS or EA, and included in the project record in CEDAR. During scoping, the Central Office NEPA PM will meet with and document input from representatives from the relevant locality/localities, MPO(s), and/or TPO(s) during scoping to further assess the presence of and appropriate outreach to areas that meet the definition for an EJ community. A community outreach list shall be developed as early as possible and maintained throughout the NEPA process to identify relevant organizations and other entities.

The NEPA PM, supported by District Communications or other staff, shall organize community meetings to support public outreach at each concurrence point and for hearings associated with the EA/EIS. This level of outreach will be confirmed with FHWA prior to concurring on environmental analysis methodologies.

When announcing CIMs, public availability of the EA or EIS, and public hearings, the appropriate VDOT District Civil Rights contact and DEQ Regional EJ Coordinator shall be engaged by email to ensure proper notification is made to areas that meet the definition for an EJ community that could be impacted or have expressed interest in the proposed project. When a hearing occurs, VDOT Civil Rights shall share results of demographic survey with the DEM. This information shall be used to inform outreach for the project, documented in the EA, and included in the project record in CEDAR.

If more than six months passes between the public review of the NEPA document and a request for FHWA NEPA decision, and the delay is the result of issues related to community resources or EJ communities, the NEPA PM will organize additional meetings to inform the community of the status of the NEPA decision.

Determining Impacts and DHAE

In order to determine whether a project has DHAE on areas that meet the definition for an EJ community, a stepwise process shall be followed:

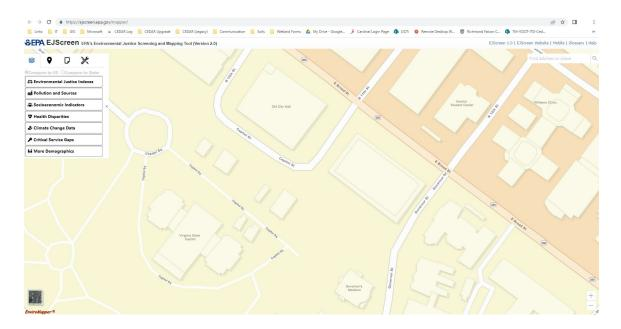
- 1. Assess the demographics of the population relative to a project area using EJSCREEN as detailed in Appendix A.
- 2. Determine how the project interacts with that population. Project documentation shall include an assessment of whether the project involves:
 - a. Major traffic disruptions
 - b. More than minor amounts of temporary or permanent right-of-way acquisition or more than limited displacements
 - c. Community disruptions
 - d. Disruption of emergency services
- 3. If a project involves any of the conditions listed above, assess and document whether the impact is borne predominantly by areas that meet the definition for an EJ community.
- 4. If a project is found to have DHAE to areas that meet the definition for an EJ community the EPOC shall consult the CO NEPA Programs Manager and DEM to appropriately document the finding and any necessary mitigation measures.

Project Documentation

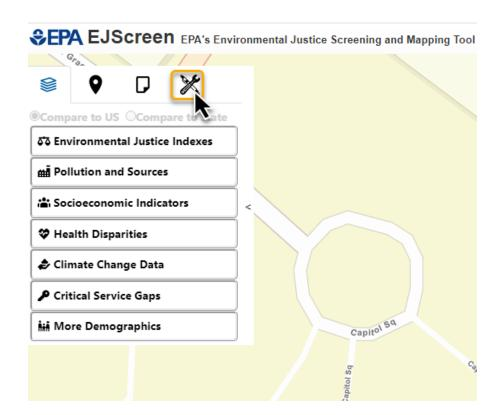
Reports detailing results of EJSCREEN and Justice40 evaluations shall be part of applicable projects' record in CEDAR.

Appendix A: Using EJSCREEN

Step 1: Open the EJSCREEN mapper (https://EJScreen.epa.gov/mapper/)



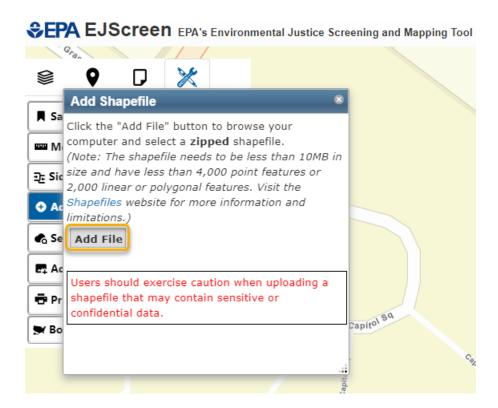
Click on the Tools tab of the menu



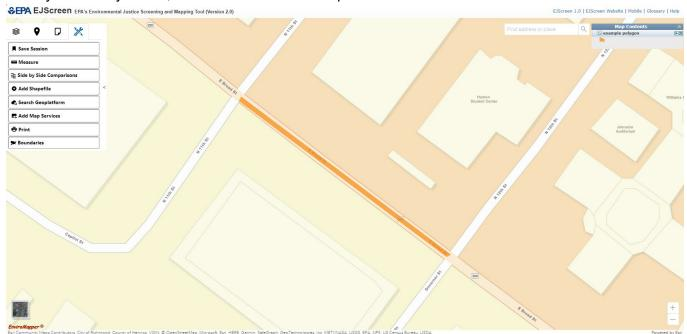
Select Add Shapefile



Click the **Add File** button to browse your computer and select a zipped shapefile (Note: if your project does not have a shapefile, a map may be drawn in EJSCREEN to generate results)

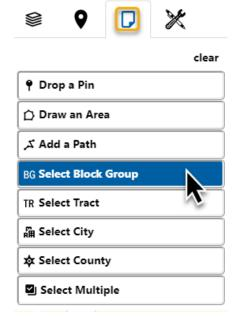


Once you select your file, it will be added to the map:

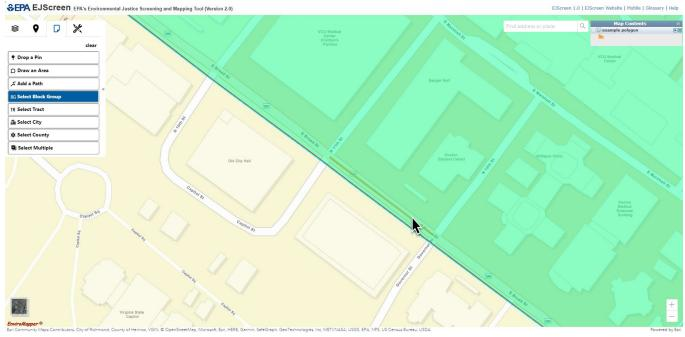


Generating Results

Open the **Report** Toolbar Click on **Select Block Group**

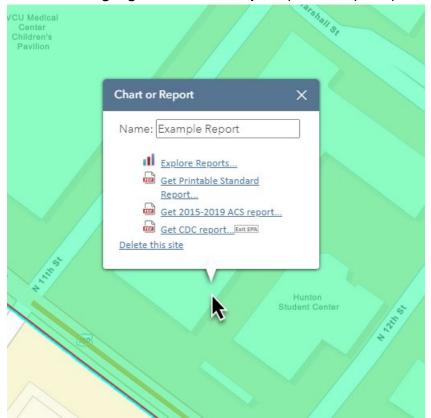


And Click on where your project is located



This should highlight the Block Group in which your project is located.

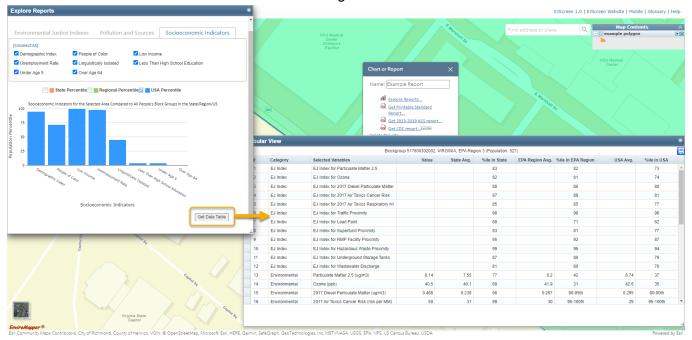
Click on the highlighted Block Group to open the report options



Here you can name a report, and select several report outputs

This will open a report view, where you can preview all the data and unselect all except for **Low Income** and **People of Color** under the **Socioeconomic Indicators tab**.

Click on the Get Data Table button at the bottom right



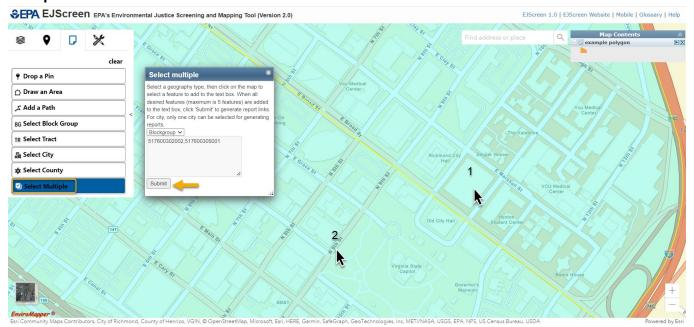
This should open a tabular view of the data, which can be exported as a CSV file, by clicking on the **Save** button on the right upper corner of the table



This will download a CSV to your local computer, which can be opened and viewed, as well as saved as a document in CEDAR (note that only **Low Income** and **People of Color** rows are required; other outputs are supplemental only).

Blog	A B C kgroup 517600302002, VIRGIN	D D DA PA	gion 3 (Ponu	dation: 52	G (7)	Н	-	J	K	-	M	N	0	Q	R	S	U	V	W	Х	Y	Z	AA	AB	AC
#	Category Selected V V					ile in FP# U	ISA Avg.	%ile in USA																	
	1 EJ Index EJ Index for			83		82		73																	
	2 EJ Index EJ Index for			82		81		74																	
	3 EJ Index EJ Index for		l Particula	88		86		80																	
	4 EJ Index EJ Index for			87		88		81																	
				85		85		77																	
6 El Index El Index for Iraffic Proximity 98					98		96																		
9 7 EJ Index EJ Index for Lead Paint 69 10 8 EJ Index EJ Index for Superfund Proximity 83 11 9 EJ Index EJ Index for RMP Facility Proximi 95 12 10 EJ Index EJ Index for Hazardous Waste Pr 99 13 11 EJ Index EJ Index for Wastewater Dischar 87 14 12 EJ Index EJ Index for Wastewater Dischar 87					71		62																		
8 El Index El Index for Superfund Proximity 83 9 El Index El Index for RMP Facility Proximi 95 10 El Index El Index for Hazardous Waste Pr 99 11 El Index El Index for Underground Storag 87 12 El Index El Index for Wastewater Dischar 81 13 Environme Particulate 8.14 7.55 77 8					81		77																		
9 El Index El Index for RMP Facility Proximi 95 10 El Index El Index for Hazardous Waste Pr 99 11 El Index El Index for Underground Storag 87 12 El Index El Index for Wastewater Dischar 81						92		87																	
10 EJ Index EJ Index for Hazardous Waste Pr 99						96		94																	
	11 EJ Index EJ Index for Underground Storag 87					86		79																	
	12 EJ Index EJ Index for Wastewater Dischar 81				80		70																		
					8.2	42	8.74	37																	
		40.5		60	41.9	31	42.6	35																	
	15 Environme 2017 Diese	0.468	0.238	96	0.267 90			80-90th																	
	16 Environme 2017 Air To	50	31	99	30 95	5-100th	29	95-100th																	
	17 Environme 2017 Air To	0.5	0.36	99	0.34 95	5-100th	0.36	95-100th																	
	18 Environme Traffic Pro	6200	660	98	680	98	710	98																	
	19 Environme Lead Paint	0	0.21	13	0.35	6	0.28	11																	
	20 Environme Superfund	0.083	0.11	63	0.15	51	0.13	60																	
	21 Environme RMP Facili	1.8	0.38	97	0.63	91	0.75	89																	
	22 Environme Hazardous	13	0.65	99	1.9	98	2.2	97																	
	23 Environme Undergrou	3.3	1.8	80	2.7	75	3.9	69																	
	24 Environme Wastewat	6.70E-05	6.2	49	33	34	12	28																	
	25 Demograp Demograp	80%	32%	98	30%	97	36%	95																	
	26 Demograp People of	60%	38%	78	33%	79	40%	72																	
	27 Demograp Low Incon	100%	25%	100	27%	100	31%	100																	
	28 Demograp Unemploy	27%	5%	99	5%	99	5%	98																	
	29 Demograp Linguistica	0%	3%	53	3%	55	5%	45																	
	30 Demograp Less Than	0%	10%	5	10%	4	12%	4																	
	31 Demograp Under Age	0%	6%	4	6%	4	6%	4																	
	32 Demograp Over Age 6	0%	15%	1	16%	0	16%	0																	
	ejscreen (1) 🕒														1 4										

*If you have multiple Block Groups you need to include, use the **Select Multiple** tool, set to **Block Group**



Select each individual Block Group by clicking on them, then click submit You will then be able to generate a composite report of all your selected Block Groups

