Virginia Department of Transportation

DISCLAIMER: The sketch is conceptual. Existing and proposed conditions are approximate and subject to change based upon field or background conditions, design criteria, and available GIS data (not based on survey). Proposed improvements shown on this sketch are used in the development of an opinion of probable cost based on conditions and requirements known at the

Smart Scale Round 5

Leeland Rd Widening from Julian Drive to Portland Drive with Multimodal **Improvements**

July 2022

Legend

Prop.Pavement - Mill & Overlay

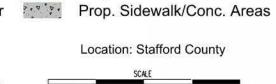
Prop. Pavement - New Mainline and Shoulder Proposed RW

Existing RW (from 109477)

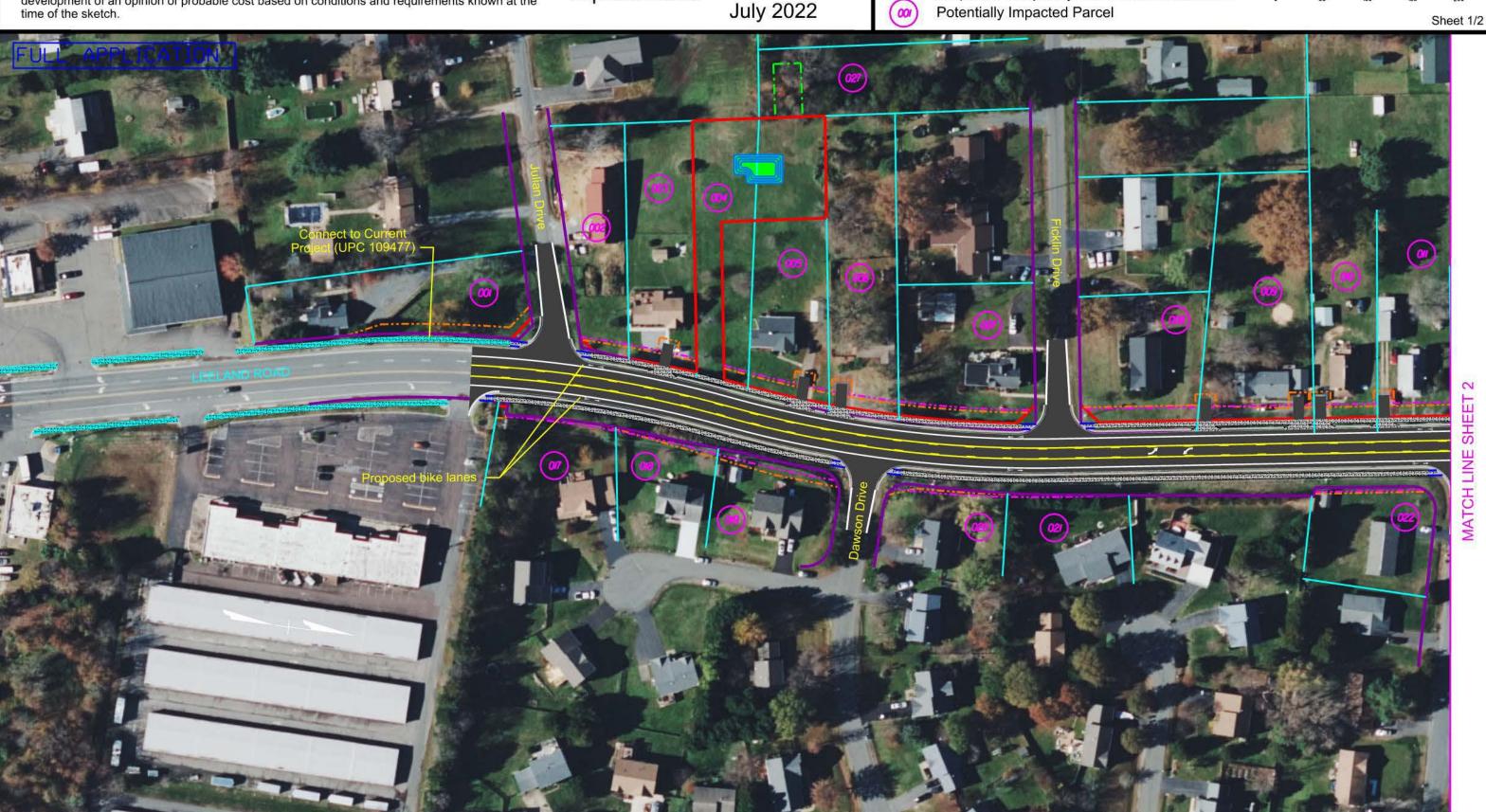
Proposed Permanent Utility Easement

Proposed Temporary Construction Easement

Potentially Impacted Parcel



Prop. Shared Use Path



Virginia Department of Transportation

DISCLAIMER: The sketch is conceptual. Existing and proposed conditions are approximate and subject to change based upon field or background conditions, design criteria, and available GIS data (not based on survey). Proposed improvements shown on this sketch are used in the development of an opinion of probable cost based on conditions and requirements known at the

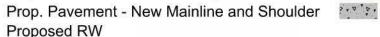
Smart Scale Round 5

Leeland Rd Widening from Julian Drive to Portland Drive with Multimodal **Improvements**

July 2022

Legend

Prop.Pavement - Mill & Overlay



Existing RW (from GIS)

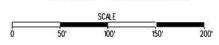
Proposed Permanent Utility Easement

Proposed Temporary Construction Easement

Potentially Impacted Parcel

Prop. Shared Use Path Prop. Sidewalk/Conc. Areas

Location: Stafford County



Sheet 2/2

