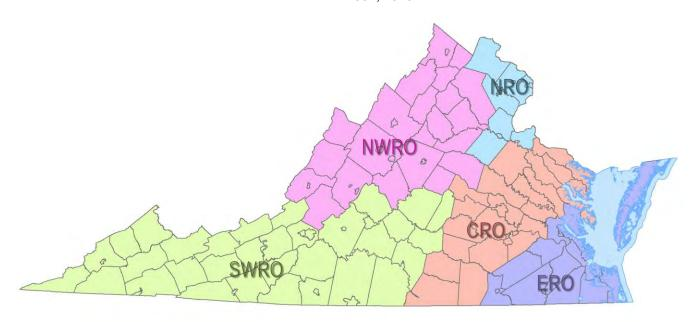
### **COMMONWEALTH OF VIRGINIA**

# FREEWAY TRAFFIC MANAGEMENT INCIDENT DETOUR PLAN

#### **FINAL DRAFT**

November 30th, 2016













**START** 

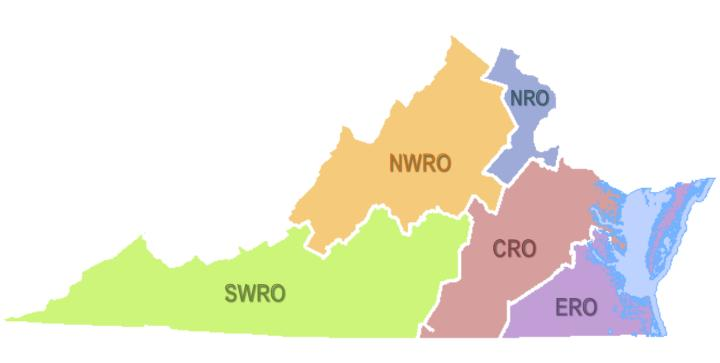
### **DOCUMENT REVISION NOTES**

DATE	REVISION
05/31/2016	Base line for ERO, CRO, NRO, and NWRO
11/30/2016	Added Route 164 IDPs to ERO
	Added Document Revision Notes
	Updated the section on <i>How to Read IDP Map</i>
	Updated contact information for the NRO



### MAIN MENU

Select a Region:



### Quick References:

Document Organization

Table View of IDP Locations

Icon and Search Functions

How to Read IDP Instructions Page

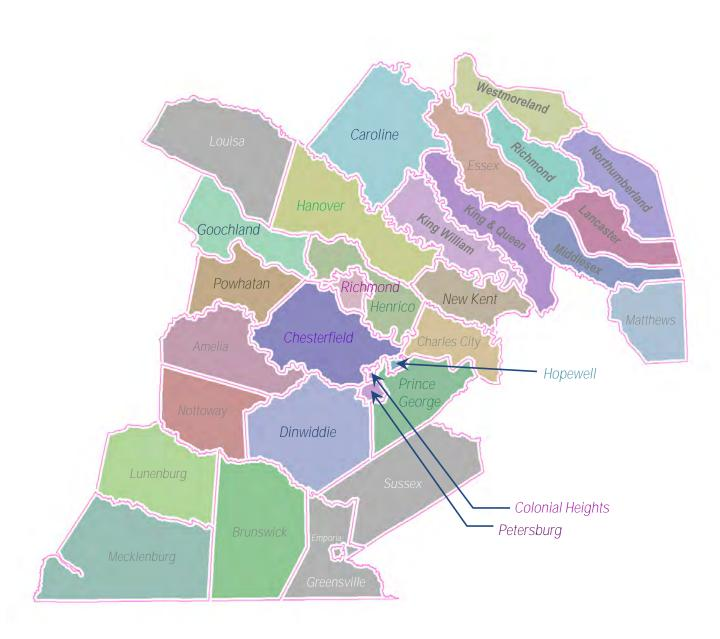
How to Read IDP Maps

Incident Response Reminders

Document Revision Notes

### **Central Region Operations**

Select a Jurisdiction:



Note: A jurisdiction with its name blurred out does not have its IDPs in this binder





## **Caroline County**

Select a Route:





### **Chesterfield County**

Select a Route:

**I-95** 





### City of Colonial Heights

Select a Route:

**I-95** 





## City of Emporia

Select a Route:





## City of Hopewell

Select a Route:

**I-95** 





## City of Petersburg

Select a Route:

**I-95** 





Select a Route:

**I-64** 

**I-95** 





## **Dinwiddie County**

Select a Route:





### **Goochland County**

Select a Route:

**I-64** 





### Greensville County

Select a Route:





### Hanover County

Select a Route:

**I-95** 





## **Henrico County**

Select a Route:

**I-64** 

**I-95** 





## **Louisa County**

Select a Route:





### New Kent County

Select a Route:





## **Powhatan County**

Select a Route:





### Prince George County

Select a Route:

**I-95** 





## Sussex County

Select a Route:





### **Central Region Operations**

### Emergency Telephone Numbers

#### **VDOT**

CRO TRAFFIC OPERATIONS CENTER	TELEPHONE
24-Hr Operations Floor	(804) 796-4520

RESIDENCY OFFICE	TELEPHONE
Franklin Residency Office (Greensville, Sussex)	(757) 346-3072

#### **VIRGINIA STATE POLICE**

AGENCY	TELEPHONE
VSP Division 1 (Counties of Caroline, Chesterfield, Dinwiddie, Goochland, Hanover, Henrico, King George, Louisa, New Kent, Powhatan, and, Prince George; and the city of Richmond)	(800) 552-9965
VSP Division 5 (Counties of Sussex and Greenville)	(800) 582-8350

#### **NCDOT**

AGENCY	TELEPHONE
NCDOT State Transportation Operations Center	(877) 627-7862
NC State Highway Batrol Troop C Communications	800) 662-7956
NC State Highway Patrol Troop C Communications	(919) 733-3861





### **Central Region Operations**

### Emergency Telephone Numbers

#### **COUNTIES AND CITIES**

AGENCY	TELEPHONE
CAROLINE COUNTY	
Caroline County Emergency Communications Center	(804) 635-5400
CHESTERFIELD COUNTY	
Chesterfield County ECC	(804) 748-1251
CITY OF COLONIAL HEIGHTS	
Colonial Heights Emergency Communications Center	(804) 520-9300
CITY OF EMPORIA	***************************************
Emporia Police Department	(434) 634-2121
CITY OF HOPEWELL	
Communications Center	(804) 541-2222
CITY OF PETERSBURG	······································
Petersburg Communications Center (24x7)	(804) 863-2723
	(804) 863-2700 or
Bureau of Police Front Desk (24x7)	(804) 732-4222
CITY OF RICHMOND	
Department of Emergency Communications	(804) 646-5100
DINWIDDIE COUNTY	
Emergency Communications Center (24X7)	(804) 469-3755
GOOCHLAND COUNTY	
Sheriff's Dispatch	(804) 556-5348
GREENVILLE COUNTY	
Emergency Communications Center	(434) 348-4200
HANOVER COUNTY	
Communications Center (24x7)	(804) 365-6139
HENRICO COUNTY	
Police Division	(804) 501-5000 or
Police Division	(804) 501-4800
Public Works/Traffic Engineering	(804) 501-4393
LOUISA COUNTY	
Communications Division	(540) 967-1234
NEW KENT COUNTY	
Communications Center	(804) 966-9500
County Administrator's Office	(804) 966-9683
POWHATAN COUNTY	
Emergency Communications Center (24X7)	(804) 598-5656
PRINCE GEORGE COUNTY	
Prince George County ECC	(804)-733-2770
SUSSEX COUNTY	
Communications-Dispatch	(434) 246-5000





## **Caroline County**

### Select an Incident Location:

AFFECTED CORRIDOR	INCIDENT LOCATION	INSTRUCTIONS PAGE	MAP VIEW
I-95	BETWEEN EXIT 110 & EXIT 118		
I-95	BETWEEN RAMPS AT EXIT 110		
I-95	BETWEEN EXIT 104 & EXIT 110		
I-95	BETWEEN RAMPS & EXIT 104		
I-95	BETWEEN EXIT 98 & EXIT 104		





### **Chesterfield County**

### Select an Incident Location:

AFFECTED CORRIDOR	INCIDENT LOCATION	INSTRUCTIONS PAGE	MAP VIEW
I-95	BETWEEN EXIT 54 & EXIT 58		
I-95	BETWEEN EXIT 58 & EXIT 61		
I-95	BETWEEN EXIT 61 & EXIT 62		
I-95	BETWEEN EXIT 62 & EXIT 64		
I-95	BETWEEN EXIT 64 & EXIT 67		
I-95	BETWEEN EXIT 67 & EXIT 74 – NB Option 1	i	
I-95	BETWEEN EXIT 67 & EXIT 74 – NB Option 2	(i)	
I-95	BETWEEN EXIT 67 & EXIT 74 – SB Option 1 a		
I-95	BETWEEN EXIT 74 & EXIT 75 – SB Option 1 b	(i)	
I-95	BETWEEN EXIT 75 & EXIT 79 – SB Option 2 °		

<sup>&</sup>lt;sup>a</sup>See Henrico County for Option 2





bSee City of Richmond for Option 2

<sup>°</sup>See City of Richmond for Option 1

## **Chesterfield County**

### Select an Incident Location:

AFFECTED CORRIDOR	INCIDENT LOCATION	INSTRUCTIONS PAGE	MAP VIEW
I-295	BETWEEN EXIT 9 & EXIT 15		
I-295	BETWEEN EXIT 15 & EXIT 22 – No-Toll Option		
I-295	BETWEEN EXIT 15 & EXIT 22 – Toll Option		
I-295	BETWEEN EXIT 22 & EXIT 25 – Primary		
I-295	BETWEEN EXIT 22 & EXIT 25 – Secondary		
I-295	BETWEEN EXIT 25 & EXIT 28 – Primary		
I-295	BETWEEN EXIT 25 & EXIT 28 – Secondary		





## City of Colonial Heights

### Select an Incident Location:

AFFECTED CORRIDOR	INCIDENT LOCATION	INSTRUCTIONS PAGE	MAP VIEW
I-95	BETWEEN EXIT 52 & EXIT 54		
I-95	BETWEEN EXIT 54 & EXIT 58	(i)	





## City of Colonial Heights

### Select an Incident Location:

AFFECTED CORRIDOR	INCIDENT LOCATION	INSTRUCTIONS PAGE	MAP VIEW
I-295	BETWEEN EXIT 3 & EXIT 9		
I-295	BETWEEN EXIT 9 & EXIT 15		





## City of Emporia

### Select an Incident Location:

AFFECTED CORRIDOR	INCIDENT LOCATION	INSTRUCTIONS PAGE	MAP VIEW
I-95	BETWEEN EXIT 8 & EXIT 11		
I-95	BETWEEN EXIT 11 & EXIT 13		
I-95	BETWEEN EXIT 12 & EXIT 13 – Southbound Only		





### City of Hopewell

### Select an Incident Location:

AFFECTED	INCIDENT LOCATION	INSTRUCTIONS	MAP
CORRIDOR		PAGE	VIEW
I-95	BETWEEN EXIT 74 & EXIT 75 – SB Option 1		





### City of Hopewell

### Select an Incident Location:

AFFECTED	INCIDENT LOCATION	INSTRUCTIONS	MAP
CORRIDOR		PAGE	VIEW
I-295	BETWEEN EXIT 9 & EXIT 15		





## City of Petersburg

### Select an Incident Location:

AFFECTED CORRIDOR	INCIDENT LOCATION	INSTRUCTIONS PAGE	MAP VIEW
I-95	BETWEEN EXIT 45 & EXIT 46		
I-95	EXIT 46 – Total Loss of Interchange		
I-95	BETWEEN EXIT 46 & EXIT 47		
I-95	BETWEEN EXIT 47 & EXIT 48		
I-95	BETWEEN EXIT 48 & EXIT 50		
I-86/I-95	EXIT 51 – Total Loss of Interchange		
I-95	BETWEEN EXIT 51 & EXIT 52		
I-95	BETWEEN EXIT 52 & EXIT 54		





## City of Petersburg

### Select an Incident Location:

AFFECTED CORRIDOR	INCIDENT LOCATION	INSTRUCTIONS PAGE	MAP VIEW
I-295	EXIT 1 – Total Loss of Interchange		
I-295	BETWEEN EXIT 1 & EXIT 3		
I-295	BETWEEN EXIT 3 & EXIT 9		





### Select an Incident Location:

AFFECTED CORRIDOR	INCIDENT LOCATION	INSTRUCTIONS PAGE	MAP VIEW
I-64	BETWEEN EXIT 183 & EXIT 185 – Primary		
I-64	BETWEEN EXIT 183 & EXIT 185 – Secondary		
I-64	BETWEEN EXIT 185 & EXIT 187 – Primary		
I-64	BETWEEN EXIT 185 & EXIT 187 – Secondary		
I-64	BETWEEN EXIT 190 & EXIT 192		
I-64	BETWEEN EXIT 192 & EXIT 193		





### Select an Incident Location:

AFFECTED CORRIDOR	INCIDENT LOCATION	INSTRUCTIONS PAGE	MAP VIEW
I-95	BETWEEN EXIT 67 & EXIT 74 – NB Option 1		
I-95	BETWEEN EXIT 67 & EXIT 74 – NB Option 2		
I-95	BETWEEN EXIT 67 & EXIT 74 – NB Option 3	(i)	
I-95	BETWEEN EXIT 67 & EXIT 74 – NB Option 4		
I-95	BETWEEN EXIT 67 & EXIT 74 – SB Option 1	i	
I-95	BETWEEN EXIT 67 & EXIT 74 – SB Option 2	i	
I-95	BETWEEN EXIT 74 & EXIT 75 – NB Only	i	
I-95	BETWEEN EXIT 74 & EXIT 75 – SB Option 1	i	
I-95	BETWEEN EXIT 74 & EXIT 75 – SB Option 2	i	
I-95	BETWEEN EXIT 75 & EXIT 79 – NB Only	i	
I-95	BETWEEN EXIT 75 & EXIT 79 – SB Option 1	i	
I-95	BETWEEN EXIT 75 & EXIT 79 – SB Option 2	i	
I-95	BETWEEN EXIT 79 & EXIT 80	i	
I-95	BETWEEN EXIT 80 & EXIT 81		





### Select an Incident Location:

AFFECTED CORRIDOR	INCIDENT LOCATION	INSTRUCTIONS PAGE	MAP VIEW
I-295	BETWEEN EXIT 15 & EXIT 22 – No-Toll Option		
I-295	BETWEEN EXIT 22 & EXIT 25 – Primary		
I-295	BETWEEN EXIT 22 & EXIT 25 – Secondary		
I-295	BETWEEN EXIT 25 & EXIT 28 – Primary	i	
I-295	BETWEEN EXIT 25 & EXIT 28 – Secondary		
I-295	BETWEEN EXIT 31 & EXIT 34	i	
I-295	BETWEEN EXIT 34 & EXIT 37		
I-295	BETWEEN EXIT 37 & EXIT 38	i	
I-295	BETWEEN EXIT 38 & EXIT 41		





## **Dinwiddie County**

#### Select an Incident Location:

AFFECTED	INCIDENT LOCATION	INSTRUCTIONS	MAP
CORRIDOR		PAGE	VIEW
I-95	EXIT 51 - Total Loss of Interchange		





## **Goochland County**

#### Select an Incident Location:

AFFECTED CORRIDOR	INCIDENT LOCATION	INSTRUCTIONS PAGE	MAP VIEW
I-64	BETWEEN EXIT 148 & EXIT 152		
I-64	BETWEEN EXIT 152 & EXIT 159		
I-64	BETWEEN EXIT 159 & EXIT 167		
I-64	BETWEEN EXIT 167 & EXIT 173	i	
I-64	BETWEEN EXIT 173 & EXIT 175		
I-64	BETWEEN EXIT 175 & EXIT 177	i	
I-64	EXIT 175 – Total Loss of Interchange	(i)	
I-64	BETWEEN EXIT 177 & EXIT 178	i	
I-64	EXIT 177 – Total Loss of Interchange		





## **Goochland County**

#### Select an Incident Location:

AFFECTED	INCIDENT LOCATION	INSTRUCTIONS	MAP
CORRIDOR		PAGE	VIEW
I-95	BETWEEN EXIT 67 & EXIT 74 – NB Option 1		





## **Greensville County**

#### Select an Incident Location:

AFFECTED CORRIDOR	INCIDENT LOCATION	INSTRUCTIONS PAGE	MAP VIEW
I-95	BETWEEN NC EXIT 180 & VA EXIT 4		
I-95	BETWEEN EXIT 4 & EXIT 8		
I-95	BETWEEN EXIT 8 & EXIT 11		
I-95	BETWEEN EXIT 11 & EXIT 13		
I-95	BETWEEN EXIT 12 & EXIT 13 – Southbound Only		
I-95	BETWEEN EXIT 12 & EXIT 13 – Northbound Only		
I-95	BETWEEN EXIT 13 & EXIT 17		





## Hanover County

#### Select an Incident Location:

AFFECTED CORRIDOR	INCIDENT LOCATION	INSTRUCTIONS PAGE	MAP VIEW
I-95	BETWEEN EXIT 67 & EXIT 74 – NB Option 3		
I-95	BETWEEN EXIT 75 & EXIT 79 – NB Only	i	
I-95	BETWEEN EXIT 84 & EXIT 86	(i)	
I-95	BETWEEN EXIT 86 & EXIT 89 – Primary	i	
I-95	BETWEEN EXIT 86 & EXIT 89 – Secondary	i	
I-95	BETWEEN EXIT 89 & EXIT 92 – Primary	i	
I-95	BETWEEN EXIT 89 & EXIT 92 – Secondary		
I-95	BETWEEN EXIT 92 & EXIT 98 – Primary	i	
I-95	BETWEEN EXIT 92 & EXIT 98 – Secondary		
I-95	BETWEEN RAMPS AT EXIT 104	i	
I-95	BETWEEN EXIT 98 & EXIT 104		





## Hanover County

#### Select an Incident Location:

AFFECTED CORRIDOR	INCIDENT LOCATION	INSTRUCTIONS PAGE	MAP VIEW
I-295	BETWEEN EXIT 31 & EXIT 34		
I-295	BETWEEN EXIT 34 & EXIT 37		
I-295	BETWEEN EXIT 37 & EXIT 38		
I-295	BETWEEN EXIT 38 & EXIT 41		
I-295	BETWEEN EXIT 41 & EXIT 43		
I-95/I-295	EXIT 43 – Total Loss of Interchange		





#### Select an Incident Location:

AFFECTED CORRIDOR	INCIDENT LOCATION	INSTRUCTIONS PAGE	MAP VIEW
I-64	BETWEEN EXIT 175 & EXIT 177		
I-64	EXIT 175 – Total Loss of Interchange	i	
I-64	BETWEEN EXIT 177 & EXIT 178	i	
I-64	EXIT 177 – Total Loss of Interchange	i	
I-64	BETWEEN EXIT 178 & EXIT 180	i	
I-64	BETWEEN EXIT 180 & EXIT 181	(i)	
I-64	BETWEEN EXIT 181 & EXIT 183	(i)	
I-64	BETWEEN EXIT 183 & EXIT 185 – Primary	(i)	
I-64	BETWEEN EXIT 183 & EXIT 185 – Secondary	(i)	
I-64	BETWEEN EXIT 185 & EXIT 187 – Primary	(i)	
I-64	BETWEEN EXIT 185 & EXIT 187 – Secondary	(i)	
I-64	BETWEEN EXIT 190 & EXIT 192		
I-64	BETWEEN EXIT 192 & EXIT 193	i	
I-64	BETWEEN EXIT 193 & EXIT 195	i	
I-64	BETWEEN EXIT 195 & EXIT 197 – Primary	(i)	







#### Select an Incident Location:

AFFECTED CORRIDOR	INCIDENT LOCATION	INSTRUCTIONS PAGE	MAP VIEW
I-64	BETWEEN EXIT 195 & EXIT 197 – Secondary		
I-64	BETWEEN EXIT 197 & EXIT 200 – Primary		
I-64	BETWEEN EXIT 197 & EXIT 200 – Secondary		
I-64	EXIT 200 - Total Loss of Interchange	i	
I-64	I-64 Interchange – Total Loss of Interchange		
I-64	BETWEEN EXIT 200 & EXIT 205		







#### Select an Incident Location:

AFFECTED CORRIDOR	INCIDENT LOCATION	INSTRUCTIONS PAGE	MAP VIEW
I-95	BETWEEN EXIT 67 & EXIT 74 – NB Option 1		
I-95	BETWEEN EXIT 67 & EXIT 74 – NB Option 2	i	
I-95	BETWEEN EXIT 67 & EXIT 74 – NB Option 3	(i)	
I-95	BETWEEN EXIT 67 & EXIT 74 – NB Option 4	i	
I-95	BETWEEN EXIT 67 & EXIT 74 – SB Option 2 *	(i)	
I-95	BETWEEN EXIT 74 & EXIT 75 – SB Option 1	i	
I-95	BETWEEN EXIT 74 & EXIT 75 – SB Option 2		
I-95	BETWEEN EXIT 75 & EXIT 79 – NB Only	i	
I-95	BETWEEN EXIT 79 & EXIT 80		
I-95	BETWEEN EXIT 80 & EXIT 81	i	
I-95	BETWEEN EXIT 81 & EXIT 82 – Primary		
I-95	BETWEEN EXIT 81 & EXIT 82 – Secondary	(i)	
I-95	BETWEEN EXIT 82 & EXIT 83		
I-95	BETWEEN EXIT 83 & EXIT 84	i	
I-95	BETWEEN EXIT 84 & EXIT 86	(i)	

<sup>\*</sup>See City of Richmond and Chesterfield County for Option 1





#### Select an Incident Location:

AFFECTED CORRIDOR	INCIDENT LOCATION	INSTRUCTIONS PAGE	MAP VIEW
I-295	BETWEEN EXIT 15 & EXIT 22 – No-Toll Option	(i)	
I-295	BETWEEN EXIT 15 & EXIT 22 – Toll Option	i	
I-295	BETWEEN EXIT 22 & EXIT 25 – Primary	i	
I-295	BETWEEN EXIT 22 & EXIT 25 – Secondary	i	
I-295	BETWEEN EXIT 25 & EXIT 28 – Primary	i	
I-295	BETWEEN EXIT 25 & EXIT 28 – Secondary	i	
I-295	BETWEEN EXIT 28 & EXIT 31	i	
I-295	BETWEEN EXIT 31 & EXIT 34	i	
I-295	BETWEEN EXIT 34 & EXIT 37	i	
I-295	BETWEEN EXIT 37 & EXIT 38	i	
I-295	BETWEEN EXIT 38 & EXIT 41	i	
I-295	BETWEEN EXIT 41 & EXIT 43	i	
I-295	EXIT 43 – Total Loss of Interchange	i	
I-295	BETWEEN EXIT 43 A-B & EXIT 43 C-D	i	







#### Select an Incident Location:

AFFECTED CORRIDOR	INCIDENT LOCATION	INSTRUCTIONS PAGE	MAP VIEW
I-295	BETWEEN EXIT 43 C-D & EXIT 45		
I-295	BETWEEN EXIT 45 & EXIT 49		
I-295	BETWEEN EXIT 49 & EXIT 51		
I-295	BETWEEN EXIT 51 & EXIT 53		







## **Louisa County**

#### Select an Incident Location:

AFFECTED CORRIDOR	INCIDENT LOCATION	INSTRUCTIONS PAGE	MAP VIEW
I-64	BETWEEN EXIT 152 & EXIT 159		
I-64	BETWEEN EXIT 159 & EXIT 167		





## **New Kent County**

#### Select an Incident Location:

AFFECTED CORRIDOR	INCIDENT LOCATION	INSTRUCTIONS PAGE	MAP VIEW
I-64	BETWEEN RAMPS AT EXIT 205		
I-64	BETWEEN EXIT 205 & EXIT 211 - Primary		
I-64	BETWEEN EXIT 205 & EXIT 211 - Secondary		
I-64	BETWEEN RAMPS AT EXIT 211	i	
I-64	BETWEEN EXIT 211 & EXIT 214 - Primary	(i)	
I-64	BETWEEN EXIT 211 & EXIT 214 - Secondary	i	
I-64	BETWEEN RAMPS AT EXIT 214		
I-64	BETWEEN EXIT 214 & EXIT 220	i	
I-64	BETWEEN EXIT 220 & EXIT 227		





## **Powhatan County**

#### Select an Incident Location:

AFFECTED	INCIDENT LOCATION	INSTRUCTIONS	MAP
CORRIDOR		PAGE	VIEW
I-95	BETWEEN EXIT 67 & EXIT 74 – NB Option 1		





#### **Prince George County**

#### Select an Incident Location:

AFFECTED CORRIDOR	INCIDENT LOCATION	INSTRUCTIONS PAGE	MAP VIEW
I-95	BETWEEN EXIT 33 & EXIT 37		
I-95	BETWEEN EXIT 37 & EXIT 41		
I-95	BETWEEN EXIT 41 & EXIT 45		
I-95	BETWEEN EXIT 45 & EXIT 46	i	
I-95	EXIT 46 – Total Loss of Interchange	(i)	
I-95	BETWEEN EXIT 46 & EXIT 47	i	
I-95	BETWEEN EXIT 47 & EXIT 48	i	
I-95	BETWEEN EXIT 52 & EXIT 54	i	
I-95	BETWEEN EXIT 74 & EXIT 75 – SB Option 1		





## **Prince George County**

#### Select an Incident Location:

AFFECTED CORRIDOR	INCIDENT LOCATION	INSTRUCTIONS PAGE	MAP VIEW
I-295	EXIT 1 – Total Loss of Interchange		
I-295	BETWEEN EXIT 1 & EXIT 3		
I-295	BETWEEN EXIT 3 & EXIT 9		
I-295	BETWEEN EXIT 9 & EXIT 15		





## Sussex County

#### Select an Incident Location:

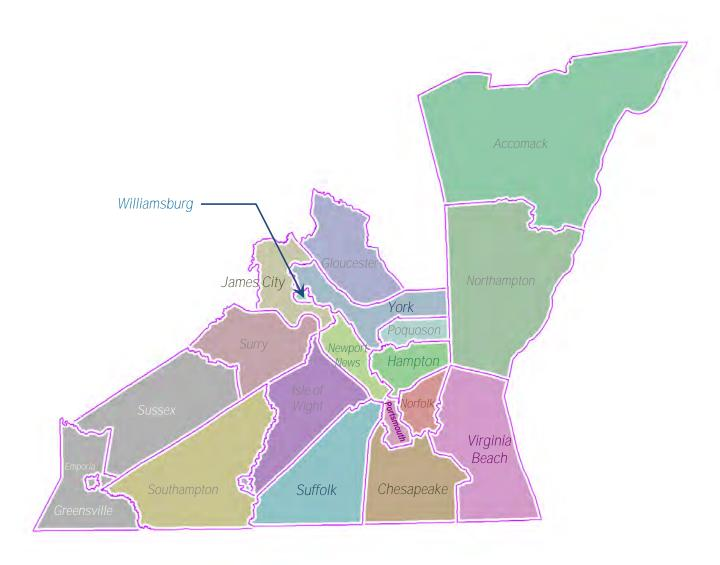
AFFECTED CORRIDOR	INCIDENT LOCATION	INSTRUCTIONS PAGE	MAP VIEW
I-95	BETWEEN EXIT 13 & EXIT 17		
I-95	BETWEEN EXIT 17 & EXIT 20		
I-95	BETWEEN EXIT 20 & EXIT 24		
I-95	BETWEEN EXIT 24 & EXIT 31		
I-95	BETWEEN EXIT 31 & EXIT 33		
I-95	BETWEEN EXIT 33 & EXIT 37		





#### **Eastern Region Operations**

Select a Jurisdiction:



Note: A jurisdiction with its name blurred out does not have its IDPs in this binder





Select a Route:

**I-64** 

**I-264** 

I-664

Rte 164





## City of Hampton

Select a Route:

**I-64** 





## James City County

Select a Route:





## City of Newport News

Select a Route:

**I-64** 





## City of Norfolk

Select a Route:

**I-64** 

**I-264** 





## City of Portsmouth

Select a Route:

**I-64** 

**I-264** 

**I-664** 

Rte 164





## City of Suffolk

Select a Route:

**I-664** 

Rte 164





## City of Virginia Beach

Select a Route:

**I-64** 





## City of Williamsburg

Select a Route:





# York County Select a Route:





#### **Eastern Region Operations**

#### **Emergency Telephone Numbers**

#### **HAMPTON ROADS TOC**

TRANSPORTATION OPERATIONS CENTER	TELEPHONE
24-Hr Operations Floor	(757) 424-9920

#### **VIRGINIA STATE POLICE**

AGENCY	TELEPHONE
VSP Division 5 (Counties of James City and York; cities of Norfolk, Virginia Beach, Hampton, Newport News, Chesapeake, Portsmouth, and Suffolk; and Hampton Roads Bridge-Tunnel)	(800) 582-8350

#### **VDOT MAINTENANCE OFFICES**

AGENCY	TELEPHONE
Interstate Management Office (Norfolk & Virginia Beach)	(757) 494-5470
Williamsburg Residency Office (Hampton, James City, Newport News & York)	(800) 367-7623

#### **ELIZABETH RIVER TUNNELS**

AGENCY	TELEPHONE
Downtown Tunnel	(757) 313-0422 or (757) 313-0433
Midtown Tunnel	(757) 313-0416





#### **Eastern Region Operations**

#### Emergency Telephone Numbers

#### **COUNTIES AND CITIES**

AGENCY	TELEPHONE
CITY OF CHESAPEAKE	
Emergency Communications	(757) 382-6161
CITY OF HAMPTON	
Communications Center	(757) 727-6111
Police Department	(757) 727-6111
Public Works	(757) 727-6346
CITY OF NEWPORT NEWS	
Communications Division (PD)	(757) 247-2500
Police Department	(757) 928-4100
Public Works	(757) 269-2700
CITY OF NORFOLK	
Emergency Communications	(757) 441-5610
Police Department	(757) 664-7000
Public Works	(757) 664-4600
CITY OF PORTSMOUTH	
Portsmouth Emergency Communications Center	(603) 427-1500
CITY OF SUFFOLK	
Emergency Communications Center	(757) 923-2350
CITY OF VIRGINIA BEACH	
Emergency Communications	(757) 385-5000
Police Department	(757) 385-4141
Public Works	(757) 385-4167
CITY OF WILLIAMSBURG	
York-Poquoson-Williamsburg ECC	(757) 890-3621
Police Department	(757) 220-2331
Public Works	(757) 220-6140
JAMES CITY COUNTY	
Emergency Communications	(757) 566-0112
Police Department - Patrol	(757) 253-1800
Police Department - Traffic	(757) 603-6041
YORK COUNTY	
York-Poquoson-Williamsburg ECC	(757) 890-3621
Police Department	(757) 890-3630





#### Select an Incident Location:

AFFECTED CORRIDOR	INCIDENT LOCATION	INSTRUCTIONS PAGE	MAP VIEW
I-64	BETWEEN EXIT 286 & EXIT 289		
I-64	BETWEEN EXIT 289 & EXIT 290		
I-64	BETWEEN EXIT 290 & EXIT 291		
I-64	BETWEEN EXIT 291 & EXIT 296		
I-64	BETWEEN EXIT 296 & EXIT 297		
I-64	BETWEEN EXIT 297 & EXIT 299		





#### Select an Incident Location:

AFFECTED CORRIDOR	INCIDENT LOCATION	INSTRUCTIONS PAGE	MAP VIEW
I-264	BETWEEN EXIT 1 & EXIT 2		
I-264	BETWEEN EXIT 8 & EXIT 9		
I-264	BETWEEN EXIT 11 & EXIT 12		





#### Select an Incident Location:

AFFECTED CORRIDOR	INCIDENT LOCATION	INSTRUCTIONS PAGE	MAP VIEW
I-664	BETWEEN EXIT 9 & EXIT 10 – Primary		
I-664	BETWEEN EXIT 9 & EXIT 10 – Secondary		
I-664	BETWEEN EXIT 10 & EXIT 11		
I-664	BETWEEN EXIT 11 & EXIT 12		
I-664	BETWEEN EXIT 12 & EXIT 13		
I-664	BETWEEN EXIT 13 & EXIT 15		





#### Select an Incident Location:

AFFECTED CORRIDOR	INCIDENT LOCATION	INSTRUCTIONS PAGE	MAP VIEW
Rte 164	BETWEEN COLLEGE DR & TOWNE POINT RD		
Rte 164	BETWEEN TOWNE POINT RD & CEDAR LN		





## City of Hampton

#### Select an Incident Location:

AFFECTED CORRIDOR	INCIDENT LOCATION	INSTRUCTIONS PAGE	MAP VIEW
I-64	BETWEEN RAMPS AT EXIT 258	(i)	
I-64	BETWEEN EXIT 258 & EXIT 261	i	
I-64	BETWEEN RAMPS AT EXIT 261	i	
I-64	BETWEEN EXIT 261 & EXIT 262	i	
I-64	BETWEEN EXIT 261 & EXIT 263	i	
I-64	BETWEEN RAMPS AT EXIT 263	i	
I-64	BETWEEN EXIT 263 & EXIT 264 - Primary	(i)	
I-64	BETWEEN EXIT 263 & EXIT 264 - Secondary	i	
I-64	BETWEEN RAMPS AT EXIT 265	(i)	
I-64	BETWEEN EXIT 264 & EXIT 265 - Primary	i	
I-64	BETWEEN EXIT 264 & EXIT 265 - Secondary	(i)	
I-64	BETWEEN RAMPS AT EXIT 267	i	
I-64	BETWEEN EXIT 265 & EXIT 267	i	
I-64	BETWEEN RAMPS AT EXIT 268	i	
I-64	BETWEEN EXIT 267 & EXIT 268	i	





## City of Hampton

#### Select an Incident Location:

AFFECTED CORRIDOR	INCIDENT LOCATION	INSTRUCTIONS PAGE	MAP VIEW
I-664	BETWEEN EXIT 1 & EXIT 2		
I-664	BETWEEN EXIT 2 & EXIT 3		
I-664	BETWEEN EXIT 3 & EXIT 4		
I-664	BETWEEN EXIT 5 & EXIT 8 – Closure of MMMBT		





## City of Newport News

### Select an Incident Location:

AFFECTED CORRIDOR	INCIDENT LOCATION	INSTRUCTIONS PAGE	MAP VIEW
I-64	BETWEEN EXIT 242 & EXIT 247		
I-64	BETWEEN RAMPS AT EXIT 247		
I-64	BETWEEN RAMPS AT EXIT 250		
I-64	BETWEEN EXIT 247 & EXIT 250	i	
I-64	BETWEEN RAMPS AT EXIT 255	(i)	
I-64	BETWEEN EXIT 250 & EXIT 255	i	
I-64	BETWEEN RAMPS AT EXIT 256		
I-64	BETWEEN EXIT 255 & EXIT 256	i	
I-64	BETWEEN RAMPS AT EXIT 258	i	
I-64	BETWEEN EXIT 256 & EXIT 258	i	
I-64	BETWEEN EXIT 258 & EXIT 261		





## City of Newport News

### Select an Incident Location:

AFFECTED CORRIDOR	INCIDENT LOCATION	INSTRUCTIONS PAGE	MAP VIEW
I-664	BETWEEN EXIT 3 & EXIT 4		
I-664	BETWEEN RAMPS AT EXIT 4		
I-664	BETWEEN EXIT 4 & EXIT 5		
I-664	BETWEEN EXIT 5 & EXIT 8 – Closure of MMMBT	(i)	

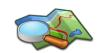




# City of Norfolk

## Select an Incident Location:

AFFECTED CORRIDOR	INCIDENT LOCATION	INSTRUCTIONS PAGE	MAP VIEW
I-64	BETWEEN EXIT 272 & EXIT 273		
I-64	BETWEEN RAMPS AT EXIT 273	i	
I-64	BETWEEN EXIT 274 & EXIT 276		
I-64	BETWEEN EXIT 276 & EXIT 277		
I-64	BETWEEN EXIT 277 & EXIT 278 – Primary		
I-64	BETWEEN EXIT 277 & EXIT 278 – Secondary	i	
I-64	BETWEEN EXIT 278 & EXIT 279 – Primary	(i)	
I-64	BETWEEN EXIT 278 & EXIT 279 – Secondary	i	
I-64	BETWEEN EXIT 279 & EXIT 281		
I-64	BETWEEN EXIT 281 & EXIT 282		
I-64	BETWEEN EXIT 282 & EXIT 284 – Peak Hours ONLY		
I-64	BETWEEN EXIT 282 & EXIT 284 - Non-Peak Hours ONLY	i	
I-64	BETWEEN EXIT 284 & EXIT 286 – Peak Hours ONLY	i	
I-64	BETWEEN EXIT 284 & EXIT 286 - Non-Peak Hours ONLY	i	





# City of Norfolk

## Select an Incident Location:

AFFECTED CORRIDOR	INCIDENT LOCATION	INSTRUCTIONS PAGE	MAP VIEW
I-264	BETWEEN EXIT 7 & EXIT 8		
I-264	BETWEEN EXIT 8 & EXIT 9	i	
I-264	BETWEEN EXIT 9 & EXIT 10	(i)	
I-264	BETWEEN EXIT 10 & EXIT 11	i	
I-264	BETWEEN EXIT 11 & EXIT 12		
I-264	BETWEEN EXIT 12 & EXIT 13	i	
I-264	BETWEEN EXIT 13 & EXIT 14	(i)	
I-264	BETWEEN EXIT 14 & EXIT 15		





# City of Norfolk

## Select an Incident Location:

AFFECTED CORRIDOR	INCIDENT LOCATION	INSTRUCTIONS PAGE	MAP VIEW
I-664	BETWEEN EXIT 5 & EXIT 8 – Closure of MMMBT	(i)	





## Select an Incident Location:

AFFECTED	INCIDENT LOCATION	INSTRUCTIONS	MAP
CORRIDOR		PAGE	VIEW
I-64	BETWEEN EXIT 297 & EXIT 299		





### Select an Incident Location:

AFFECTED CORRIDOR	INCIDENT LOCATION	INSTRUCTIONS PAGE	MAP VIEW
I-264	BETWEEN EXIT 1 & EXIT 2		
I-264	BETWEEN EXIT 2 & EXIT 3		
I-264	BETWEEN EXIT 3 & EXIT 4		
I-264	BETWEEN EXIT 4 & EXIT 5		
I-264	BETWEEN EXIT 5 & EXIT 7		
I-264	BETWEEN EXIT 7 & EXIT 8		
I-264	BETWEEN EXIT 8 & EXIT 9		





## Select an Incident Location:

AFFECTED CORRIDOR	INCIDENT LOCATION	INSTRUCTIONS PAGE	MAP VIEW
I-664	BETWEEN EXIT 5 & EXIT 8 – Closure of MMMBT		
I-664	BETWEEN EXIT 13 & EXIT 15		





### Select an Incident Location:

AFFECTED CORRIDOR	INCIDENT LOCATION	INSTRUCTIONS PAGE	MAP VIEW
Rte 164	BETWEEN COLLEGE DR & TOWNE POINT RD		
Rte 164	BETWEEN RAMPS AT TOWNE POINT RD		
Rte 164	BETWEEN TOWNE POINT RD & CEDAR LN		
Rte 164	BETWEEN RAMPS AT CEDAR LN – EB Only		
Rte 164	BETWEEN CEDAR LN & VA INT'L GATEWAY BLVD		
Rte 164	BETWEEN RAMPS AT VA INT'L GATEWAY BLVD		
Rte 164	BETWEEN VA INT'L GATEWAY BLVD & W NORFOLK RD		
Rte 164	BETWEEN W NORFOLK RD & THE MIDTOWN TUNNEL		





# City of Suffolk

## Select an Incident Location:

AFFECTED CORRIDOR	INCIDENT LOCATION	INSTRUCTIONS PAGE	MAP VIEW
I-664	BETWEEN EXIT 5 & EXIT 8 – Closure of MMMBT		
I-664	BETWEEN EXIT 8 & EXIT 9		
I-664	BETWEEN EXIT 9 & EXIT 10 – Primary		
I-664	BETWEEN EXIT 9 & EXIT 10 – Secondary	(i)	





# City of Suffolk

## Select an Incident Location:

AFFECTED CORRIDOR	INCIDENT LOCATION	INSTRUCTIONS PAGE	MAP VIEW
I-664 / Rte 164	BETWEEN I-664 & COLLEGE DR		
Rte 164	BETWEEN RAMPS AT I-664 INTERCHANGE		
Rte 164	BETWEEN COLLEGE DR & TOWNE POINT RD		





# City of Virginia Beach

### Select an Incident Location:

AFFECTED CORRIDOR	INCIDENT LOCATION	INSTRUCTIONS PAGE	MAP VIEW
I-64	BETWEEN EXIT 282 & EXIT 284 – Peak Hours ONLY		
I-64	BETWEEN EXIT 284 & EXIT 286 – Peak Hours ONLY		
I-64	BETWEEN EXIT 284 & EXIT 286 - Non-Peak Hours ONLY		
I-64	BETWEEN EXIT 286 & EXIT 289	(i)	





# City of Virginia Beach

### Select an Incident Location:

AFFECTED CORRIDOR	INCIDENT LOCATION	INSTRUCTIONS PAGE	MAP VIEW
I-264	BETWEEN EXIT 11 & EXIT 12		
I-264	BETWEEN EXIT 13 & EXIT 14		
I-264	BETWEEN EXIT 14 & EXIT 15		
I-264	BETWEEN EXIT 16 & EXIT 17	i	
I-264	BETWEEN EXIT 17 & EXIT 18	(i)	
I-264	BETWEEN EXIT 18 & EXIT 19	i	
I-264	BETWEEN EXIT 19 & EXIT 20	(i)	
I-264	BETWEEN EXIT 20 & EXIT 21	i	
I-264	BETWEEN EXIT 21 & EXIT 22		





# City of Williamsburg

### Select an Incident Location:

AFFECTED CORRIDOR	INCIDENT LOCATION	INSTRUCTIONS PAGE	MAP VIEW
I-64	BETWEEN RAMPS AT EXIT 234 – WESTBOUND ONLY		
I-64	BETWEEN RAMPS AT EXIT 238 – WESTBOUND ONLY		
I-64	BETWEEN EXIT 234 & EXIT 238		
I-64	BETWEEN RAMPS AT EXIT 242 – WB Primary		
I-64	BETWEEN RAMPS AT EXIT 242 – WB Secondary		
I-64	BETWEEN EXIT 238 & EXIT 242		
I-64	BETWEEN EXIT 242 & EXIT 243 – Secondary (WB Only)		





## **James City County**

#### Select an Incident Location:

AFFECTED CORRIDOR	INCIDENT LOCATION	INSTRUCTIONS PAGE	MAP VIEW
I-64	BETWEEN RAMPS AT EXIT 227		
I-64	BETWEEN EXIT 220 & EXIT 227		
I-64	BETWEEN RAMPS AT EXIT 231 – EASTBOUND ONLY		
I-64	BETWEEN RAMPS AT EXIT 231 – WESTBOUND ONLY		
I-64	BETWEEN EXIT 227 & EXIT 231		
I-64	BETWEEN RAMPS AT EXIT 234 – WESTBOUND ONLY	(i)	
I-64	BETWEEN EXIT 231 & EXIT 234		
I-64	BETWEEN RAMPS AT EXIT 238 – WESTBOUND ONLY	i	
I-64	BETWEEN RAMPS AT EXIT 242 – WB Primary		
I-64	BETWEEN RAMPS AT EXIT 242 – WB Secondary	i	
I-64	BETWEEN EXIT 242 & EXIT 243 – Secondary (WB Only)		
I-64	BETWEEN EXIT 242 & EXIT 247		





# **York County**

### Select an Incident Location:

AFFECTED CORRIDOR	INCIDENT LOCATION	INSTRUCTIONS PAGE	MAP VIEW
I-64	BETWEEN RAMPS AT EXIT 231 – EASTBOUND ONLY		
I-64	BETWEEN RAMPS AT EXIT 231 – WESTBOUND ONLY	i	
I-64	BETWEEN EXIT 231 & EXIT 234		
I-64	BETWEEN RAMPS AT EXIT 234 – EASTBOUND ONLY		
I-64	BETWEEN RAMPS AT EXIT 234 – WESTBOUND ONLY		
I-64	BETWEEN RAMPS AT EXIT 238 – EASTBOUND ONLY		
I-64	BETWEEN RAMPS AT EXIT 238 – WESTBOUND ONLY		
I-64	BETWEEN EXIT 234 & EXIT 238		
I-64	BETWEEN RAMPS AT EXIT 242 – EASTBOUND ONLY	(i)	
I-64	BETWEEN RAMPS AT EXIT 242 – WB Primary		
I-64	BETWEEN RAMPS AT EXIT 242 – WB Secondary		
I-64	BETWEEN EXIT 238 & EXIT 242	i	
I-64	BETWEEN EXIT 242 & EXIT 243 – Primary		
I-64	BETWEEN EXIT 242 & EXIT 243 – Secondary (WB Only)	i	
I-64	BETWEEN EXIT 242 & EXIT 247	i	







# **York County**

### Select an Incident Location:

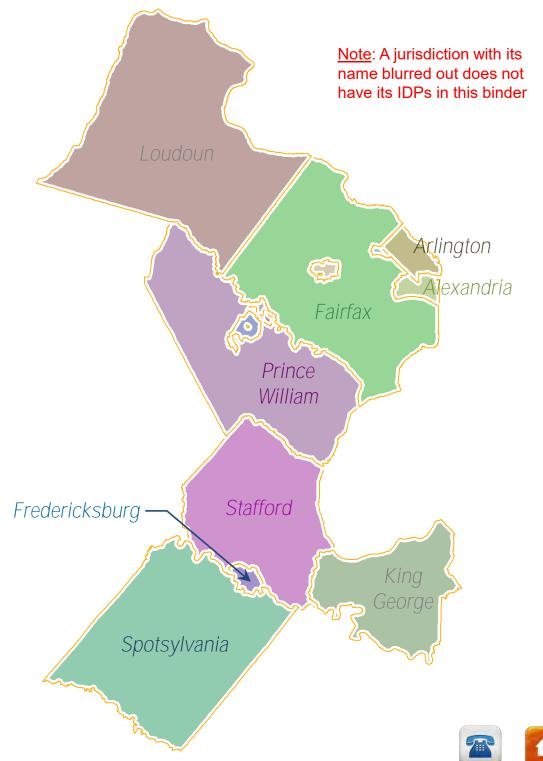
AFFECTED CORRIDOR	INCIDENT LOCATION	INSTRUCTIONS PAGE	MAP VIEW
I-64	BETWEEN RAMPS AT EXIT 256		
I-64	BETWEEN RAMPS AT EXIT 258		







Select a Jurisdiction:





# City of Alexandria

Select a Route:

**I-395** 

I-95/I-495





# **Arlington County**

Select a Route:

**I-66** 





Select a Route:

**I-66** 

**I-95** 

**I-395** 

I-95/I-495





# City of Fredericksburg

Select a Route:





## **Prince William County**

Select a Route:

**I-66** 





# **Spotsylvania County**

Select a Route:





# **Stafford County**

Select a Route:





## **Emergency Telephone Numbers**

#### **MCCONNELL PSTOC**

NRO TRAFFIC OPERATIONS CENTER	TELEPHONE
24-Hr Operations Floor	(703) 877-3450

#### **RICHMOND TOC**

CRO TRAFFIC OPERATIONS CENTER	TELEPHONE
24-Hr Operations Floor	(804) 796-4520

#### **VIRGINIA STATE POLICE**

AGENCY	TELEPHONE
VSP Division 7 (Northern Virginia)	(800) 572-4510
VSP Division 1 (Hanover, Henrico, Caroline & King George Counties)	(800) 552-9965
VSP Division 2 (Stafford & Spotsylvania Counties)	(800) 572-2260

#### **VDOT MAINTENANCE OFFICES**

AGENCY	TELEPHONE
Fairfax Maintenance Office	(800) 367-7623
Loudoun Maintenance Office	(800) 367-7623
Prince William Maintenance Office	(800) 367-7623





## Emergency Telephone Numbers

#### **COUNTIES, CITIES, AND TOWNS**

AGENCY	TELEPHONE
ARLINGTON COUNTY	(703) 558-2222
Police Department – Non-emergency	(703) 228-4141
Police Department – Traffic Division	(703) 228-4141
Traffic Management Center	(703) 228-7588
FAIRFAX COUNTY	
Police Department – Emergency calling from out of county	(703) 691-2233
Police Department – Non-emergency	(703) 691-2131
Police Department – Patrol	(703) 591-0966
LOUDOUN COUNTY	
Sheriff's Office	(703) 777-0407
PRINCE WILLIAM COUNTY	
Non-emergency	(703) 792-6500
Police Department – Traffic	(703) 792-7254
STAFFORD COUNTY	
Sheriff's Office – Field Operations	540-658-4415
CITY OF ALEXANDRIA	
Police Department - Patrol	(703) 746-6800
Police Department - Traffic	(703) 746-6868
Transportation & Environmental Services – Transportation	(703) 746-4747
Transportation & Environmental Services – Maintenance	(703) 746-4488
CITY OF FAIRFAX	
Police Department	(703) 385-7924
Public Works	(703) 385-7810
CITY OF FALLS CHURCH	
Police Department	(703) 241-5050
Public Works	(703) 248-5350
CITY OF MANASSAS	
Police Department - Patrol	(703) 257-8004
Police Department -Traffic	(703) 257-8029
Public Works	(703) 257-8378
CITY OF MANASSAS PARK	
Police Department	(703) 361-1136
Public Works	(703) 393-0881
TOWN OF HERNDON	
Delles Description of	(703) 435-6846
Police Department	(703) 435-3134
Public Works Operations Center	(703) 435-6860





## Emergency Telephone Numbers

#### **COUNTIES, CITIES, AND TOWNS**

AGENCY	TELEPHONE
TOWN OF LEESBURG	
Police Department	(703) 771-4500
Public Works – Transportation	(703) 771-2790
TOWN OF VIENNA	
Emergency	(703) 938-4900
Non-emergency	(703) 255-6366
Public Works	(703) 255-6381
TOWN OF HAYMARKET	
During Business Hours	(703) 753-2700
After Hours	(703) 792-6500
Police Department	(703) 255-6366
Public Works	(703) 255-6381

#### **OTHER AGENCIES**

AGENCY	TELEPHONE
U.S. PARK POLICE	
Communications Center	(202) 610-7500
DISTRICT OF COLUMBIA	
Transportation Management Center	(202) 671-3368
Metropolitan Police Department – 1 <sup>st</sup> District (I-395 Area)	(202) 698-0555
Metropolitan Police Department – 2 <sup>nd</sup> District (I-66 Area)	(202) 715-7300
MARYLAND	
Chata Himburgu Administration Chatavida On anationa Cambar	(410) 582-5650
State Highway Administration – Statewide Operations Center	(800) 543-2515
Maryland State Police – College Park, Barrack "N" (I-495, American Legion Bridge Area)	(301) 424-2101
Maryland State Police Barrack "L" (I-95/I-495, Woodrow Wilson Bridge Area)	(301) 568-8101





# City of Alexandria

## Select an Incident Location:

AFFECTED CORRIDOR	INCIDENT LOCATION	INSTRUCTIONS PAGE	MAP VIEW
I-395	BETWEEN EXIT 7 & EXIT 8		
I-395	BETWEEN RAMPS AT EXIT 7	i	
I-395	BETWEEN EXIT 6 & EXIT 7		
I-395	BETWEEN EXIT 5 & EXIT 6		
I-395	BETWEEN EXIT 4 & EXIT 5	i	
I-395	BETWEEN RAMPS AT EXIT 4	i	
I-395	BETWEEN EXIT 3 & EXIT 4	i	
I-395	BETWEEN RAMPS AT EXIT 3	i	
I-395	BETWEEN EXIT 2 & EXIT 3	i	
I-395	BETWEEN RAMPS AT EXIT 2	i	
I-395	BETWEEN EXIT 1 & EXIT 2	i	
I-395	BETWEEN RAMPS AT EXIT 1		





## City of Alexandria

### Select an Incident Location:

AFFECTED CORRIDOR	INCIDENT LOCATION	INSTRUCTIONS PAGE	MAP VIEW
I-95/I-495	BETWEEN RAMPS AT EXIT 177		
I-95/I-495	BETWEEN EXIT 176 & EXIT 177 – Primary Detour		
I-95/I-495	BETWEEN EXIT 176 & EXIT 177 – Secondary Detour	(i)	
I-95/I-495	BETWEEN RAMPS AT EXIT 176		
I-95/I-495	BETWEEN EXIT 174 & EXIT 176 – Primary Detour		
I-95/I-495	BETWEEN EXIT 174 & EXIT 176 – Secondary Detour	i	
I-95/I-495	BETWEEN RAMPS AT EXIT 174		
I-95/I-495	BETWEEN EXIT 173 & EXIT 174 – Primary Detour		
I-95/I-495	BETWEEN EXIT 173 & EXIT 174 – Secondary Detour	(i)	
I-95/I-495	BETWEEN RAMPS AT EXIT 173	i	
I-95/I-495	BETWEEN EXIT 170 & EXIT 173		
I-95/I-495	BETWEEN I-495 EXIT 57 & I-95/I-495 EXIT 173 – Primary Detour***		
I-95/I-495	BETWEEN I-495 EXIT 57 & I-95/I-495 EXIT 173 – Secondary Detour	(i)	
I-95/I-495	I-95 SB/I-495 WB RAMP TO I-395 NB – Primary Detour***	i	
I-95/I-495	I-95 SB/I-495 WB RAMP TO I-395 NB – Secondary Detour	i	

<sup>\*\*\*</sup> Incident location and detour routes are within Fairfax County only.





## **Arlington County**

## Select an Incident Location:

AFFECTED CORRIDOR	INCIDENT LOCATION	INSTRUCTIONS PAGE	MAP VIEW
I-66	BETWEEN EXIT 73 & EXIT 75		
I-66	BETWEEN RAMPS AT EXIT 73		
I-66	BETWEEN EXIT 72 & EXIT 73		
I-66	BETWEEN EXIT 71 & EXIT 72	i	
I-66	BETWEEN RAMPS AT EXIT 71	(i)	
I-66	BETWEEN EXIT 69 & EXIT 71	i	
I-66	BETWEEN RAMPS AT EXIT 69	(i)	
I-66	BETWEEN EXIT 68 & EXIT 69	i	
I-66	BETWEEN EXIT 66 & EXIT 69		





## **Arlington County**

### Select an Incident Location:

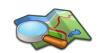
AFFECTED CORRIDOR	INCIDENT LOCATION	INSTRUCTIONS PAGE	MAP VIEW
I-395	BETWEEN EXIT 8 & EXIT 10		
I-395	BETWEEN RAMPS AT EXIT 8		
I-395	BETWEEN EXIT 7 & EXIT 8		
I-395	BETWEEN RAMPS AT EXIT 7		
I-395	BETWEEN EXIT 6 & EXIT 7		
I-395	BETWEEN EXIT 5 & EXIT 6		
I-395	BETWEEN EXIT 4 & EXIT 5		





### Select an Incident Location:

AFFECTED CORRIDOR	INCIDENT LOCATION	INSTRUCTIONS PAGE	MAP VIEW
I-66	BETWEEN EXIT 66 & EXIT 69		
I-66	BETWEEN EXIT 64 & EXIT 67	i	
I-66	BETWEEN EXIT 64 & EXIT 66	i	
I-66	BETWEEN EXIT 62 & EXIT 64	i	
I-66	BETWEEN EXIT 60 & EXIT 62 – Primary Detour		
I-66	BETWEEN EXIT 60 & EXIT 62 – Secondary Detour		
I-66	BETWEEN EXIT 57 & EXIT 60	i	
I-66	BETWEEN EXIT 55 & EXIT 57	i	
I-66	BETWEEN RAMPS AT EXIT 55	i	
I-66	BETWEEN EXIT 52 & EXIT 55	i	
I-66	BETWEEN EXIT 52 & EXIT 53	i	
I-66	BETWEEN RAMPS AT EXIT 52	i	
I-66	BETWEEN EXIT 47 & EXIT 52		





### Select an Incident Location:

AFFECTED CORRIDOR	INCIDENT LOCATION	INSTRUCTIONS PAGE	MAP VIEW
I-95	BETWEEN EXIT 169 & EXIT 170		
I-95	BETWEEN RAMPS AT EXIT 169	i	
I-95	BETWEEN EXIT 167 & EXIT 169	(i)	
I-95	BETWEEN EXIT 166 & EXIT 167	i	
I-95	BETWEEN RAMPS AT EXIT 166	i	
I-95	BETWEEN EXIT 163 & EXIT 166	i	
I-95	BETWEEN EXIT 161 & EXIT 163	i	
I-95	BETWEEN EXIT 160 & EXIT 161	i	
I-95	BETWEEN EXIT 158 & EXIT 160		
I-95	BETWEEN RAMPS AT EXIT 158	i	





### Select an Incident Location:

AFFECTED CORRIDOR	INCIDENT LOCATION	INSTRUCTIONS PAGE	MAP VIEW
I-395	BETWEEN EXIT 3 & EXIT 4		
I-395	BETWEEN RAMPS AT EXIT 3		
I-395	BETWEEN EXIT 2 & EXIT 3		
I-395	BETWEEN RAMPS AT EXIT 2	i	
I-395	BETWEEN EXIT 1 & EXIT 2		
I-395	BETWEEN RAMPS AT EXIT 1		





### Select an Incident Location:

AFFECTED CORRIDOR	INCIDENT LOCATION	INSTRUCTIONS PAGE	MAP VIEW
I-95/I-495	BETWEEN RAMPS AT EXIT 177		
I-95/I-495	BETWEEN EXIT 176 & EXIT 177 – Primary Detour		
I-95/I-495	BETWEEN EXIT 176 & EXIT 177 – Secondary Detour		
I-95/I-495	BETWEEN RAMPS AT EXIT 176		
I-95/I-495	BETWEEN EXIT 174 & EXIT 176 – Primary Detour		
I-95/I-495	BETWEEN EXIT 174 & EXIT 176 – Secondary Detour	i	
I-95/I-495	BETWEEN RAMPS AT EXIT 174		
I-95/I-495	BETWEEN EXIT 173 & EXIT 174 – Primary Detour		
I-95/I-495	BETWEEN EXIT 173 & EXIT 174 – Secondary Detour		
I-95/I-495	BETWEEN RAMPS AT EXIT 173	i	
I-95/I-495	BETWEEN EXIT 170 & EXIT 173		
I-95/I-495	BETWEEN I-495 EXIT 57 & I-95/I-495 EXIT 173 – Primary Detour		
I-95/I-495	BETWEEN I-495 EXIT 57 & I-95/I-495 EXIT 173 – Secondary Detour	i	
I-95/I-495	I-95 SB/I-495 WB RAMP TO I-95 SB		
I-95/I-495	I-95 SB/I-495 WB RAMP TO I-395 NB – Primary Detour	i	







## Fairfax County

### Select an Incident Location:

AFFECTED CORRIDOR	INCIDENT LOCATION	INSTRUCTIONS PAGE	MAP VIEW
I-95/I-495	I-95 SB/I-495 WB RAMP TO I-395 NB – Secondary Detour		
I-95/I-495	I-95 SB/I-495 WB RAMP TO I-95 SB		







## **Fairfax County**

### Select an Incident Location:

AFFECTED CORRIDOR	INCIDENT LOCATION	INSTRUCTIONS PAGE	MAP VIEW
I-495	BETWEEN EXIT 54 & EXIT 57		
I-495	BETWEEN RAMPS AT EXIT 54	i	
I-495	BETWEEN EXIT 52 & EXIT 54	i	
I-495	BETWEEN RAMPS AT EXIT 52	i	
I-495	BETWEEN EXIT 51 & EXIT 52	i	
I-495	BETWEEN RAMPS AT EXIT 51	i	
I-495	BETWEEN EXIT 50 & EXIT 51	i	
I-495	BETWEEN RAMPS AT EXIT 50	i	
I-495	BETWEEN EXIT 47 & EXIT 50	(i)	
I-495	BETWEEN RAMPS AT EXIT 49	i	
I-495	BETWEEN EXIT 47 & EXIT 49	i	
I-495	BETWEEN RAMPS AT EXIT 47	i	
I-495	BETWEEN EXIT 46 & EXIT 47	i	
I-495	BETWEEN RAMPS AT EXIT 46	i	
I-495	BETWEEN EXIT 45 & EXIT 46	i	







## Fairfax County

### Select an Incident Location:

AFFECTED CORRIDOR	INCIDENT LOCATION	INSTRUCTIONS PAGE	MAP VIEW
I-495	BETWEEN RAMPS AT EXIT 45		
I-495	BETWEEN EXIT 44 & EXIT 45	i	
I-495	BETWEEN RAMPS AT EXIT 44	(i)	
I-495	BETWEEN EXIT 43 & EXIT 44	i	
I-495	BETWEEN RAMPS AT EXIT 43	i	
I-495	I-495 EB RAMP TO I-95 SB	i	
I-495	I-495 EB RAMP TO I-395 NB	i	
I-495	I-395 SB RAMP TO I-495 NB	i	
I-495	I-395 SB RAMP TO I-95 NB/I-495 EB	(i)	
I-495	I-395 SB RAMP TO RTE 644 (FRANCONIA RD)	i	
I-495	I-95 NB RAMP TO I-495 EB	i	
I-495	I-95 NB RAMP TO I-495 NB		







### City of Fredericksburg

### Select an Incident Location:

AFFECTED CORRIDOR	INCIDENT LOCATION	INSTRUCTIONS PAGE	MAP VIEW
I-95	BETWEEN EXIT 130 & EXIT 136		
I-95	BETWEEN EXIT 130 & EXIT 133		
I-95	BETWEEN EXIT 126 & EXIT 133		
I-95	BETWEEN EXIT 126 & EXIT 130		
I-95	BETWEEN RAMPS AT EXIT 126		





## **Prince William County**

### Select an Incident Location:

AFFECTED CORRIDOR	INCIDENT LOCATION	INSTRUCTIONS PAGE	MAP VIEW
I-66	BETWEEN EXIT 47 & EXIT 52		
I-66	BETWEEN RAMPS AT EXIT 47		
I-66	BETWEEN EXIT 44 & EXIT 47 – Primary Detour		
I-66	BETWEEN EXIT 44 & EXIT 47 – Secondary Detour		
I-66	BETWEEN EXIT 43 & EXIT 44		
I-66	BETWEEN RAMPS AT EXIT 43	i	
I-66	BETWEEN EXIT 40 & EXIT 43A	(i)	
I-66	BETWEEN RAMPS AT EXIT 40	i	
I-66	BETWEEN EXIT 31 & EXIT 40		





## **Prince William County**

### Select an Incident Location:

AFFECTED CORRIDOR	INCIDENT LOCATION	INSTRUCTIONS PAGE	MAP VIEW
I-95	BETWEEN EXIT 160 & EXIT 161		
I-95	BETWEEN EXIT 158 & EXIT 160		
I-95	BETWEEN RAMPS AT EXIT 158		
I-95	BETWEEN EXIT 156 & EXIT 158		
I-95	BETWEEN RAMPS AT EXIT 156		
I-95	BETWEEN EXIT 152 & EXIT 156	i	
I-95	BETWEEN RAMPS AT EXIT 152	i	
I-95	BETWEEN EXIT 150 & EXIT 152	i	
I-95	BETWEEN RAMPS AT EXIT 150	i	
I-95	BETWEEN EXIT 148 & EXIT 150	i	
I-95	BETWEEN RAMPS AT EXIT 148	(i)	
I-95	BETWEEN EXIT 143 & EXIT 148		





## Spotsylvania County

### Select an Incident Location:

AFFECTED CORRIDOR	INCIDENT LOCATION	INSTRUCTIONS PAGE	MAP VIEW
I-95	BETWEEN EXIT 126 & EXIT 133		
I-95	BETWEEN EXIT 126 & EXIT 130		
I-95	BETWEEN RAMPS AT EXIT 126		
I-95	BETWEEN EXIT 118 & EXIT 126		
I-95	BETWEEN RAMPS AT EXIT 118		
I-95	BETWEEN EXIT 110 & EXIT 118		






## **Stafford County**

### Select an Incident Location:

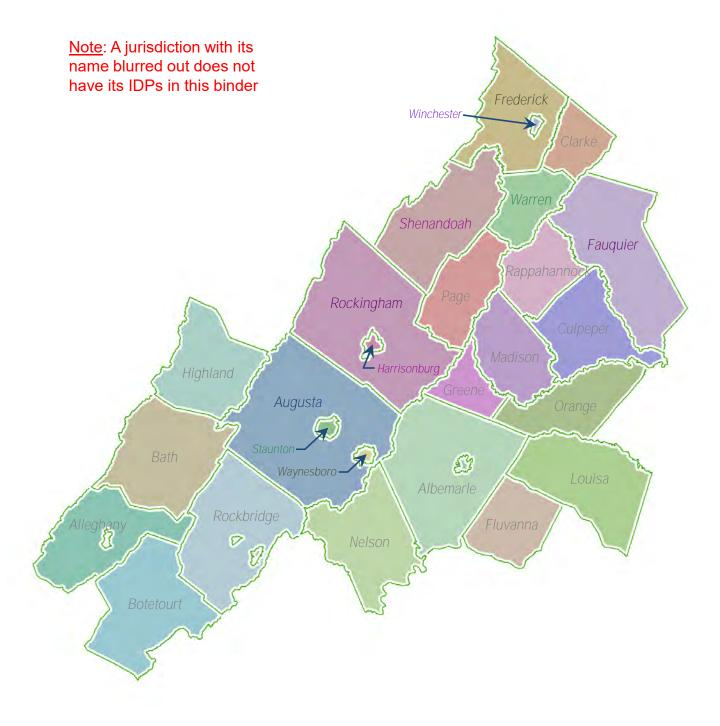
AFFECTED CORRIDOR	INCIDENT LOCATION	INSTRUCTIONS PAGE	MAP VIEW
I-95	BETWEEN EXIT 148 & EXIT 150	(i)	
I-95	BETWEEN RAMPS AT EXIT 148	i	
I-95	BETWEEN EXIT 143 & EXIT 148	i	
I-95	BETWEEN RAMPS AT EXIT 143	i	
I-95	BETWEEN EXIT 140 & EXIT 143	i	
I-95	BETWEEN RAMPS AT EXIT 140	i	
I-95	BETWEEN EXIT 136 & EXIT 140		
I-95	BETWEEN RAMPS AT EXIT 136	i	
I-95	BETWEEN EXIT 133 & EXIT 136		
I-95	BETWEEN EXIT 130 & EXIT 136	i	
I-95	BETWEEN EXIT 130 & EXIT 133	i	
I-95	BETWEEN EXIT 126 & EXIT 133	i	
I-95	BETWEEN EXIT 126 & EXIT 130		





### Northwestern Region Operations

Select a Jurisdiction:







# Augusta County

Select a Route:





## City of Harrisonburg

Select a Route:





## City of Staunton

Select a Route:





## City of Waynesboro

Select a Route:





## City of Winchester

Select a Route:





# **Fauquier County**

Select a Route:





## Frederick County

Select a Route:





## **Rockingham County**

Select a Route:





## Shenandoah County

Select a Route:





# Warren County

Select a Route:





### Northwestern Region Operations

### Emergency Telephone Numbers

#### **VDOT**

NWRO TRAFFIC OPERATIONS CENTER	TELEPHONE
VDOT TOC (Staunton)	(540) 332-9500

#### **VIRGINIA STATE POLICE**

AGENCY	TELEPHONE
VSP Division 2 (Counties of Rockingham, Shenandoah, Warren, and Frederick	(800) 572-2260
VSP Division 3 (County of Augusta)	(800) 552-0962

#### **WEST VIRGINIA**

AGENCY	TELEPHONE
WVDOT Transportation Management Center	(304) 558-3028
WV State Police Troop 2 (Counties of Martinsburg and Berkeley)	(304) WV DOT W267-0001
Berkeley County	
Sheriff's Office	(304) 267-7000
Central Dispatch	(304) 263-5271





### Northwestern Region Operations

### **Emergency Telephone Numbers**

#### **COUNTIES AND CITIES**

AGENCY	TELEPHONE
AUGUSTA COUNTY	
Augusta County Emergency Communications Center (ECC)	(540) 245-5500
CITY OF HARRISONBURG	
University of Designation Francisco Communications Contact (UDECC)	(540) 434-9991
Harrisonburg-Rockingham Emergency Communications Center (HRECC)	(540) 434-4436
Harrisonburg Public Works	(540) 434-5928
CITY OF STAUNTON	
Traffic (douting)	(540) 490-1101 or
Traffic (daytime)	(540) 490-1103
Traffic (after hours)	(540) 332-3961
Staunton Police	(540) 332-3842
CITY OF WAYNESBORO	
Waynesboro Emergency Operations Center (EOC)	(540) 942-6701
CITY OF WINCHESTER	
Winchester Emergency Communications Center (ECC)	(540) 662-4131
Winchester Department of Public Works	(540) 667-1815
FREDERICK COUNTY	
Frederick Emergency Communications Center (ECC)	(540) 662-6162
ROCKINGHAM COUNTY	
Ularia de Dadia de Companya de Contra (UDECO)	(540) 434-9991
Harrisonburg-Rockingham Emergency Communications Center (HRECC)	(540) 434-4436
SHENANDOAH COUNTY	
Shenandoah Emergency Communications Center (ECC)	(540) 459-6101
WARREN COUNTY	
Warren Emergency Communications Center (ECC)	(540) 635-4128





## **Augusta County**

### Select an Incident Location:

AFFECTED CORRIDOR	INCIDENT LOCATION	INSTRUCTIONS PAGE	MAP VIEW
I-81	BETWEEN EXIT 220 & EXIT 221		
I-81	BETWEEN EXIT 221 & EXIT 222 - Primary		
I-81	BETWEEN EXIT 221 & EXIT 222 - Secondary		
I-81	EXIT 221 - Total Loss of Interchange		
I-81	BETWEEN RAMPS AT EXIT 222		
I-81	BETWEEN EXIT 222 & EXIT 225	i	
I-81	BETWEEN RAMPS AT EXIT 225	i	
I-81	BETWEEN EXIT 225 & EXIT 227	i	
I-81	BETWEEN RAMPS AT EXIT 227	i	
I-81	BETWEEN EXIT 227 & EXIT 235	i	
I-81	BETWEEN RAMPS AT EXIT 235	(i)	
I-81	BETWEEN EXIT 235 & EXIT 240		





## City of Harrisonburg

### Select an Incident Location:

AFFECTED CORRIDOR	INCIDENT LOCATION	INSTRUCTIONS PAGE	MAP VIEW
I-81	BETWEEN EXIT 240 & EXIT 243		
I-81	BETWEEN RAMPS AT EXIT 243		
I-81	BETWEEN EXIT 243 & EXIT 245 - Primary		
I-81	BETWEEN EXIT 243 & EXIT 245 - Secondary		
I-81	BETWEEN RAMPS AT EXIT 245		
I-81	BETWEEN EXIT 245 & EXIT 247 - Primary	i	
I-81	BETWEEN EXIT 245 & EXIT 247 - Secondary		
I-81	BETWEEN RAMPS AT EXIT 247		
I-81	BETWEEN EXIT 247 & EXIT 251		
I-81	BETWEEN RAMPS AT EXIT 251		





# City of Staunton

### Select an Incident Location:

AFFECTED CORRIDOR	INCIDENT LOCATION	INSTRUCTIONS PAGE	MAP VIEW
I-81	BETWEEN EXIT 220 & EXIT 221		
I-81	BETWEEN EXIT 221 & EXIT 222 – Primary	i	
I-81	BETWEEN EXIT 221 & EXIT 222 – Secondary		
I-81	EXIT 221 - Total Loss of Interchange	i	
I-81	BETWEEN EXIT 222 & EXIT 225		
I-81	BETWEEN RAMPS AT EXIT 225	i	
I-81	BETWEEN EXIT 225 & EXIT 227		
I-81	BETWEEN RAMPS AT EXIT 227		





## City of Waynesboro

### Select an Incident Location:

AFFECTED CORRIDOR	INCIDENT LOCATION	INSTRUCTIONS PAGE	MAP VIEW
I-81	BETWEEN EXIT 220 & EXIT 221		
I-81	BETWEEN EXIT 221 & EXIT 222 - Primary		
I-81	BETWEEN EXIT 221 & EXIT 222 - Secondary		
I-81	EXIT 221 - Total Loss of Interchange	(i)	





## City of Winchester

### Select an Incident Location:

AFFECTED CORRIDOR	INCIDENT LOCATION	INSTRUCTIONS PAGE	MAP VIEW
I-81	BETWEEN EXIT 298 & EXIT 300		
I-81	EXIT 300 – Total Loss of Interchange		
I-81	BETWEEN EXIT 300 & EXIT 302		
I-81	BETWEEN EXIT 310 & EXIT 313		
I-81	BETWEEN EXIT 313 & EXIT 315	<u>i</u>	





## **Fauquier County**

### Select an Incident Location:

AFFECTED	INCIDENT LOCATION	INSTRUCTIONS	MAP
CORRIDOR		PAGE	VIEW
I-66	BETWEEN EXIT 31 & EXIT 40		





## Frederick County

### Select an Incident Location:

AFFECTED CORRIDOR	INCIDENT LOCATION	INSTRUCTIONS PAGE	MAP VIEW
I-81	BETWEEN EXIT 291 & EXIT 296		
I-81	BETWEEN EXIT 296 & EXIT 298	i	
I-81	BETWEEN EXIT 298 & EXIT 300	i	
I-81	EXIT 300 - Total Loss of Interchange	i	
I-81	BETWEEN EXIT 300 & EXIT 302	i	
I-81	BETWEEN RAMPS AT EXIT 302	i	
I-81	BETWEEN EXIT 302 & EXIT 307	i	
I-81	BETWEEN RAMPS AT EXIT 307	i	
I-81	BETWEEN EXIT 307 & EXIT 310	i	
I-81	BETWEEN RAMPS AT EXIT 310	i	
I-81	BETWEEN EXIT 310 & EXIT 313	i	
I-81	BETWEEN EXIT 313 & EXIT 315	i	
I-81	BETWEEN EXIT 315 & EXIT 317	i	
I-81	BETWEEN RAMPS AT EXIT 317	i	
I-81	BETWEEN EXIT 317 & EXIT 321	i	







## Frederick County

### Select an Incident Location:

AFFECTED CORRIDOR	INCIDENT LOCATION	INSTRUCTIONS PAGE	MAP VIEW
I-81	BETWEEN RAMPS AT EXIT 321		
I-81	BETWEEN EXIT 321 & EXIT 323		
I-81	BETWEEN RAMPS AT EXIT 323		
I-81	BETWEEN VA EXIT 323 & WV EXIT 5		







## **Rockingham County**

### Select an Incident Location:

AFFECTED CORRIDOR	INCIDENT LOCATION	INSTRUCTIONS PAGE	MAP VIEW
I-81	BETWEEN EXIT 235 & EXIT 240		
I-81	BETWEEN RAMPS AT EXIT 240	i	
I-81	BETWEEN EXIT 240 & EXIT 243		
I-81	BETWEEN RAMPS AT EXIT 243		
I-81	BETWEEN EXIT 243 & EXIT 245 – Primary		
I-81	BETWEEN EXIT 243 & EXIT 245 – Secondary		
I-81	BETWEEN EXIT 245 & EXIT 247 – Primary		
I-81	BETWEEN EXIT 245 & EXIT 247 – Secondary	i	
I-81	BETWEEN RAMPS AT EXIT 247		
I-81	BETWEEN EXIT 247 & EXIT 251		
I-81	BETWEEN RAMPS AT EXIT 251		
I-81	BETWEEN EXIT 251 & EXIT 257		
I-81	BETWEEN RAMPS AT EXIT 257		
I-81	BETWEEN EXIT 257 & EXIT 264		







# **Rockingham County**

### Select an Incident Location:

AFFECTED CORRIDOR	INCIDENT LOCATION	INSTRUCTIONS PAGE	MAP VIEW
I-81	BETWEEN EXIT 264 & EXIT 269		
I-81	BETWEEN EXIT 269 & EXIT 273		







### **Shenandoah County**

### Select an Incident Location:

AFFECTED CORRIDOR	INCIDENT LOCATION	INSTRUCTIONS PAGE	MAP VIEW
I-81	BETWEEN EXIT 257 & EXIT 264		
I-81	BETWEEN RAMPS AT EXIT 264	i	
I-81	BETWEEN EXIT 264 & EXIT 269	i	
I-81	BETWEEN RAMPS AT EXIT 269	i	
I-81	BETWEEN EXIT 269 & EXIT 273	i	
I-81	BETWEEN RAMPS AT EXIT 273	i	
I-81	BETWEEN EXIT 273 & EXIT 277	(i)	
I-81	BETWEEN EXIT 277 & EXIT 279	i	
I-81	BETWEEN RAMPS AT EXIT 279	i	
I-81	BETWEEN EXIT 279 & EXIT 283	i	
I-81	BETWEEN RAMPS AT EXIT 283	i	
I-81	BETWEEN EXIT 283 & EXIT 291	i	
I-81	BETWEEN RAMPS AT EXIT 291	i	
I-81	BETWEEN EXIT 291 & EXIT 296	i	
I-81	BETWEEN RAMPS AT EXIT 296	(i)	







### Shenandoah County

### Select an Incident Location:

AFFECTED CORRIDOR	INCIDENT LOCATION	INSTRUCTIONS PAGE	MAP VIEW
I-81	BETWEEN EXIT 296 & EXIT 298		
I-81	BETWEEN RAMPS AT EXIT 298		
I-81	BETWEEN EXIT 298 & EXIT 300		
I-81	EXIT 300 - Total Loss of Interchange		
I-81	BETWEEN EXIT 300 & EXIT 302		







## Warren County

### Select an Incident Location:

AFFECTED CORRIDOR	INCIDENT LOCATION	INSTRUCTIONS PAGE	MAP VIEW
I-81	BETWEEN EXIT 291 & EXIT 296		
I-81	BETWEEN EXIT 296 & EXIT 298		
I-81	BETWEEN EXIT 298 & EXIT 300		
I-81	EXIT 300 - Total Loss of Interchange		
I-81	BETWEEN EXIT 300 & EXIT 302		





### Plans Have Not Been Developed For This Region



### Plans Have Not Been Developed For This Region



## INCIDENT RESPONSE REMINDERS (page 1 of 2)

#### **Verification:**

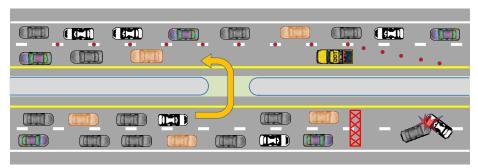
- ☐ Upon notification from 911 Center, VSP, or the TOC in your region, verify the incident information and obtain relevant details.
- ☐ If you are unable to verify or determine the estimated incident duration, you (as the Supervisor) should go to the scene to verify and assess the situation.

#### **Upon verification:**

- □ Notify the TOC in your region to activate motorist information devices (CMS or HAR, or both).
- Notify adjacent TOCs if the estimated duration or the incident location dictates that devices be activated in other regions.
- □ Notify needed VDOT forces to respond with required equipment.
- ☐ If more than one county or region is affected or their assistance is required, notify your TOC with the resource needs request.
- □ Supervisor reports to the scene and joins the Unified Command, if one is already established; if not, establish command.

#### Response:

- □ VDOT incident-response units, when *en route*, report to the VDOT Supervisor with estimated arrival time and equipment they are bringing.
- □ VDOT incident-response units, upon arrival to their assignment, shall check in with the VDOT Supervisor.
- ☐ The VDOT Supervisor directs responding VDOT units to their assigned locations with their associated mission, including:
  - Close off the main line and direct traffic to the selected alternate route;
  - · Close off entrance ramps located between the closure and the incident;
  - Maintain any traffic control posts that may be needed as determined by the VDOT Supervisor; and
  - If needed, close the left lane of opposing traffic and use the crossover to turn trapped traffic around (see diagram below).







## INCIDENT RESPONSE REMINDERS (page 2 of 2)

Cle	earance:
	Determine if trapped traffic between the closure and incident scene should wait or be turned around based on the estimated incident duration, the time it will take to get traffic moving past the scene, and the length and travel time of the detour.
	If the decision is to clear the trapped traffic, can a lane or traffic-bearing shoulder be temporarily reopened to accomplish this?
	Is there an available crossover to use? This will require closing the left lane of the opposing direction if there is still traffic flowing.
	Is it possible to turn vehicles around and send them back to the closure point? This may require having large vehicles move to the right shoulder and park.
Re	opening:
	lane or traffic-bearing shoulder can be opened while the incident clearance ocess is still in progress:
	Set up lane closure traffic control at the scene.
	Stop any turning around of traffic. If the crossover was used, the left lane closure can be picked up.
	Have VSP respond to the main line closure to hold traffic while closure equipment is picked up.
	Work with VSP in conducting a rolling roadblock to slowly bring traffic to the scene and the new traffic control setup.
	Reopen any closed entrance ramps that will not interfere with established traffic control.
	Notify the TOC to adjust motorist information accordingly.
If a	Ill lanes are to be opened at the same time:
	Stop any turning around of traffic. If the crossover was used, the left lane closure can be picked up.
	Have VSP respond to the main line closure to hold traffic while closure equipment is picked up.
	Before releasing traffic, verify that the incident scene is clear of all personnel and equipment.
	Work with VSP in conducting a rolling roadblock to slowly bring traffic to the scene if needed.
	Reopen any closed entrance ramps or other traffic control points.
П	Notify the TOC to adjust motorist information accordingly

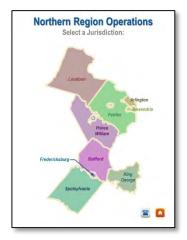





#### NAVIGATION – DOCUMENT ORGANIZATION

The IDP maps are grouped by VDOT Region Operations, then by individual jurisdictions. From the Main Menu page, select one of the VDOT regions to proceed to the *Jurisdiction View* to display the jurisdictions within the selected region.

Once a jurisdiction is selected, the *Route View* will display the routes. Click on the affected route to see *Table View* of all potential incident locations. From this page, you may click on the Instructions or Map Icon to view set-up details for the selected incident location in *Instructions View* or *Map View*.



Jurisdiction View
Displays map of all jurisdictions
within the selected region.



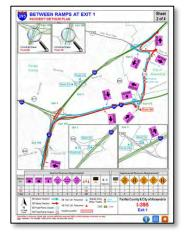
Route View
Displays routes in the selected jurisdiction.



Table View
Displays list of detour plans
for the selected route.

## Instructions View Displays detailed instructions of selected incident location.





Map View
Displays detour route setup
and resource requirements of
selected incident location.

Main Menu

You can switch between Instructions View or Map View or return to the Table View or Main Menu by clicking on the following navigation icons at the bottom right corner on the IDP Instructions or Map page:



**NOTE**: Since this is a PDF document, you may use the document navigation feature of your device to go to the next page or the previous page.

### NAVIGATION - ICON AND SEARCH FUNCTIONS

#### **Action Icons**

Action icons are enabled to navigate through the document. Below are common action icons:



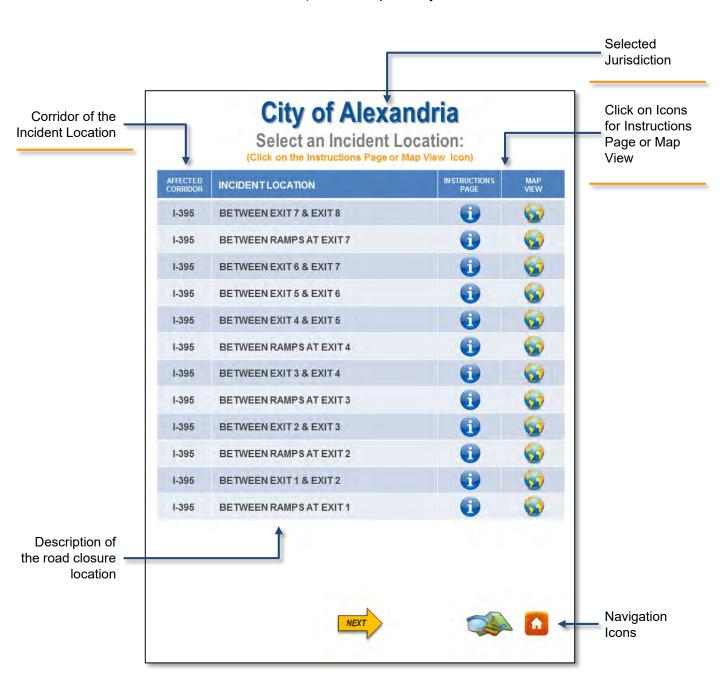
### Adobe PDF Built-in "Search" Function





#### **NAVIGATION – TABLE VIEW**

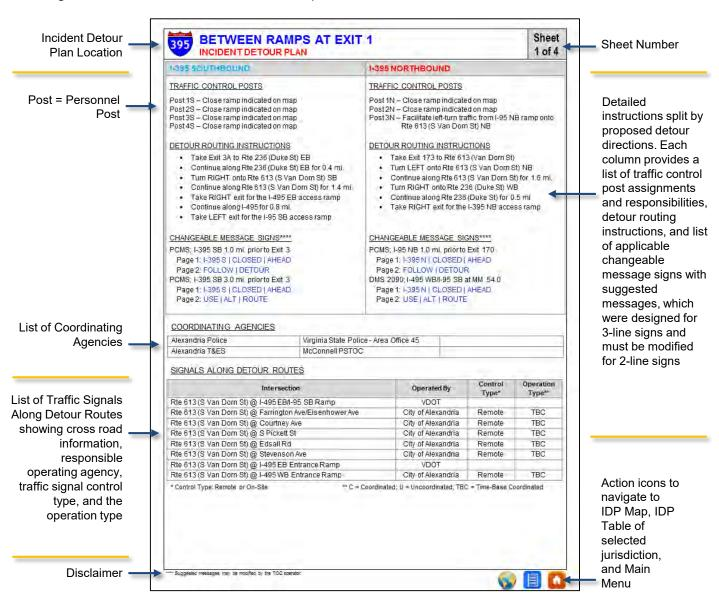
The IDP Instructions Page and IDP Map for the selected incident location can also be selected from a table. From this page, you may click on the Instructions or Map Icon to view details for the selected incident location in *Instructions View* or *Map View*, respectively.





#### IDP INSTRUCTIONS PAGE

An IDP Instructions Page(s), see the figure below as an example, includes information on a freeway closure location—between ramps or between freeway exits—traffic control post identification and personnel responsibilities, detour routing instructions, suggested fixed or portable Changeable Message Sign (CMS) locations and messages, name of coordinating agencies, and traffic signals along the detour route. This information is specific for each detour direction.



The details of the above elements are as follows.

1. The IDP Location Name combined with the Sheet Number (as shown in the title block) are unique. Thus, if clarification is needed during incident response coordination, this combination of IDP name and sheet number should be used.





## **IDP INSTRUCTIONS PAGE (Cont.)**

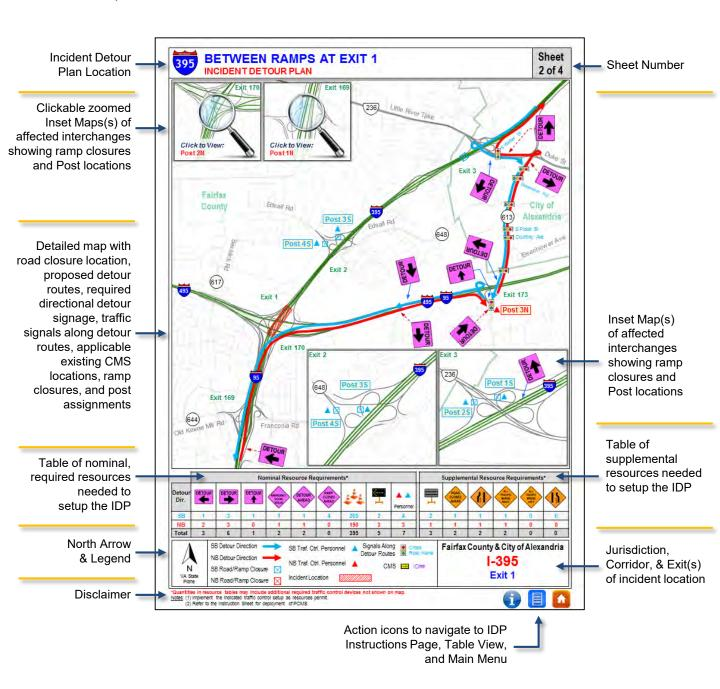
- 2. The locations of the traffic control posts were based on a <u>minimum</u> requirement for setting up the detour routes. Traffic control posts were identified for ramp closures and at locations where detour traffic turns left. Although some agencies have expressed a desire to include additional traffic control posts along the detour routes based on their local knowledge, such inclusion has not been made in the current version of the IDPs.
- 3. Each traffic control post was assumed to be staffed by one law enforcement officer though some locations may require more than one officer. Where the required number of personnel per post is provided to the project team by local law-enforcement agencies, this number is shown in parentheses after the post name. For example, "Post 3N (2)" means that Post 3 North requires two personnel.
- 4. The suggested routing instructions may be used to create Highway Advisory Radio (HAR) messages in regions where HAR is used. VDOT Transportation Operations Center (TOC) personnel may modify the suggested messages as needed.
- Similar to the suggested HAR message, VDOT TOC personnel may modify the suggested CMS/PCMS messages as needed to suit the situation. VDOT personnel may also change the suggested location of the PCMS.
- 6. The ID of existing CMSs was obtained from the VDOT 511 System. The CMS ID format is not the same in all regions.
- 7. In most cases, only the name of the primary coordinating agency in a jurisdiction or department is included in the instructions. Primary agencies with a 24x7 operation is preferred (such as an Emergency Communication Center). The telephone numbers of coordinating agencies (primary and others) are provided in a separate section for each region.
- For the traffic signal information, a blank entry in the "SIGNALS ALONG DETOUR ROUTE" table means that the information for that entry was not provided the signaloperating jurisdiction at the time the plan was developed.





## **INCIDENT DETOUR PLAN (IDP) MAP**

An IDP Map includes setup details at specific incident locations. Each map contains proposed detour routes, required directional signage, affected traffic signals with corresponding cross road information, applicable existing dynamic message sign locations, and recommended post assignments. Elements of an IDP Map are as follows:







## **INCIDENT DETOUR PLAN (IDP) MAP (Cont.)**

Other notes on reading the IDP Map:

1. The road closure symbol (☒ or ☒) typically represents a ramp closure. Sometimes it is used to show the interchange from where the mainline closure begins (not necessarily the actual start of the closure) if the closure does not begin at the nearest interchange. The figure below is an example of such an application.



2. When a ramp closure requires traffic control devices to channelize traffic, the road closure symbol is annotated with "Channelization Required," as shown in the example to the right. The resources required for the channelization are accounted for in the resource summary table near the bottom of the IDP map.

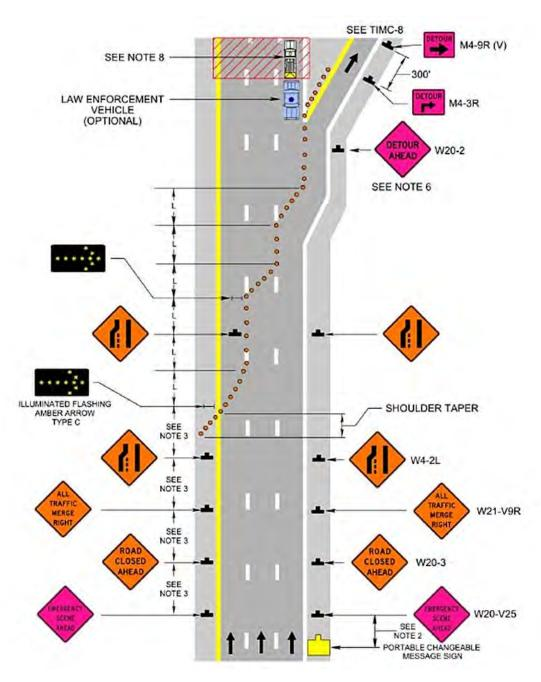






## **INCIDENT DETOUR PLAN (IDP) MAP (Cont.)**

3. All temporary traffic control (TTC) setups must comply with the *Virginia Work Area Protection Manual* (VWAPM). The IDPs provided herein represent minimum solutions. Additional TTC resources should be provided as conditions warrant. Below is an excerpt from the VWAPM for typical freeway closures involved in the IDPs.




Incident Closing a Highway (Figure TIMC-7.0), Page 6I-23, VWAPM, August 2011





## **INCIDENT DETOUR PLAN (IDP) MAP (Cont.)**

- 4. In the resource requirement summary table near the bottom of the IDP map, each Portable Changeable Message Sign (PCMS) is assumed to include <u>one sign and four drums</u> as required in Section 6F of the *Virginia Work Area Protection Manual*. The quantity of drums is not included in the summary for simplicity.
- 5. The resource requirement summary table also includes traffic control devices for closing the left-turn lane(s) from the cross road onto the closed on-ramp of the "incident road," as illustrated in the Figure (A) below. A note for such a left-turn lane closure is provided only when there is a hard median between the left-turn lane(s) and the through lane(s) or a wide chevron marking zone separating the two traffic movements, as shown in Figure (B) below. The omission of a note in Figure (A) is to minimize the complexity of the map.



(A) A note for closing the left-turn lane on the cross road is NOT provided.



(B) A note for closing the left-turn lane on the cross road is provided (note the chevron marking).

- 6. All detour sign locations are approximate. The actual sign locations must comply with the requirements described in the *Virginia Work Area Protection Manual*.
- 7. <u>Primary and Secondary Detour Routes</u>. A <u>primary</u> route is a <u>preferred</u> detour route. A <u>secondary</u> route is a <u>backup</u> detour route. It is possible that the primary route may not be feasible for detouring traffic during an incident due to, for example, work zones, special events, other incidents, etc. In such cases, the secondary detour route will be considered. Note that when an IDP is not designated as "primary" or "secondary", this means that a feasible secondary detour route does not exist.
- 8. <u>Detour Options</u>. When there are multiple options for detouring traffic, the designation of Option A, Option B, etc. will be used. Unlike the primary or secondary designation, all detour options are primary. They have been used in this document to show: (a) toll or no-toll options; and (b) peak or off-peak hours.





## I-395 SOUTHBOUND

#### TRAFFIC CONTROL POSTS

Post 1S – Close ramp indicated on map Post 2S – Close ramp indicated on map

Post 3S – Close ramp indicated on map

#### **DETOUR ROUTING INSTRUCTIONS**

- Take Exit 8C to US 1 (Jefferson Davis Hwy) SB
- Continue along US 1 (Jefferson Davis Hwy) for 1.4 mi
- Turn RIGHT onto Rte 120 (S Glebe Rd) WB
- Continue along Rte 120 (S Glebe Rd) for 1.5 mi.
- Take RIGHT exit for the I-395 SB access ramp

#### CHANGEABLE MESSAGE SIGNS\*\*\*\*

PCMS; I-395 SB 1.0 mi. prior to Exit 8
Page 1: I-395 S | CLOSED | AHEAD
Page 2: FOLLOW | DETOUR

PCMS; I-395 SB 3.0 mi. prior to Exit 8
Page 1: I-395 S | CLOSED | AT EX 8

Page 2: USE | ALT | ROUTE

#### **I-395 NORTHBOUND**

TRAFFIC CONTROL POSTS

Post 1N – Close ramp indicated on map

Post 2N - Close ramp indicated on map

Post 3N – Facilitate left-turn traffic from Rte 120 (S Glebe Rd) EB onto US 1 (Jefferson Davis Hwy) NB

#### **DETOUR ROUTING INSTRUCTIONS**

- Take Exit 7 to Rte 120 (S Glebe Rd)
- Turn RIGHT onto Rte 120 (S Glebe Rd) WB
- Continue along Rte 120 (S Glebe Rd) for 1.5 mi.
- Turn LEFT onto US 1 (Jefferson Davis Hwy) NB
- Continue along US 1 (Jefferson Davis Hwy) for 1.4 mi.
- Take RIGHT exit for the I-395 NB access ramp

#### CHANGEABLE MESSAGE SIGNS\*\*\*\*

PCMS; I-395 NB 2.5 mi. prior to Exit 7
Page 1: I-395 N | CLOSED | AHEAD
Page 2: FOLLOW | DETOUR

DMS 980; I-395 NB at MM 1.6

Page 1: I-395 N | CLOSED | AT EXIT 7

Page 2: USE | ALT | ROUTE

#### COORDINATING AGENCIES

Alexandria Police	Arlington County TMC	Metropolitan Police Department	
Alexandria T&ES	DDOT TMC	US Park Police - GWMP	
Arlington County Police	McConnell PSTOC	Virginia State Police - Area Office 45	

Intersection	Operated By	Control Type*	Operation Type**
Rte 120 (S Glebe Rd) @ 26th Rd			
Rte 120 (S Glebe Rd) @ S Four Mile Run Dr			
Rte 120 (S Glebe Rd) @ S Meade St			
Rte 120 (S Glebe Rd) @ S Arlington Ridge Rd			
Rte 120 (S Glebe Rd) @ S Eads St			
US 1 (Jefferson Davis Hwy) @ Rte 120 (S Glebe Rd)			
US 1 (Jefferson Davis Hwy) @ 33rd St			
US 1 (Jefferson Davis Hwy) @ 27th St			
US 1 (Jefferson Davis Hwy) @ 20th St			
Rte 3 (Plank Rd) @ Gateway Blvd			

<sup>\*</sup> Control Type: Remote or On-Site

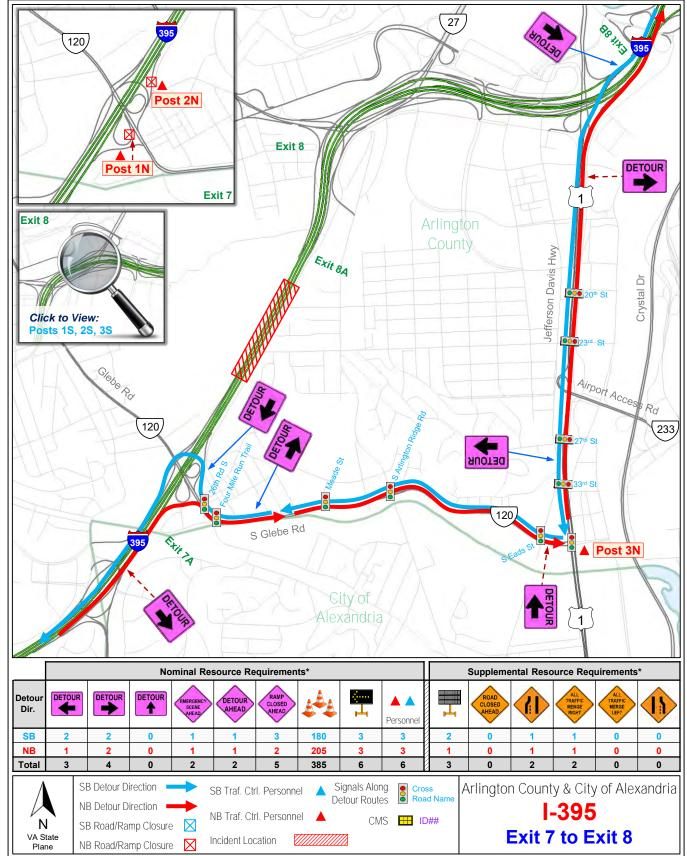






<sup>\*\*</sup> C = Coordinated; U = Uncoordinated; TBC = Time-Base Coordinated

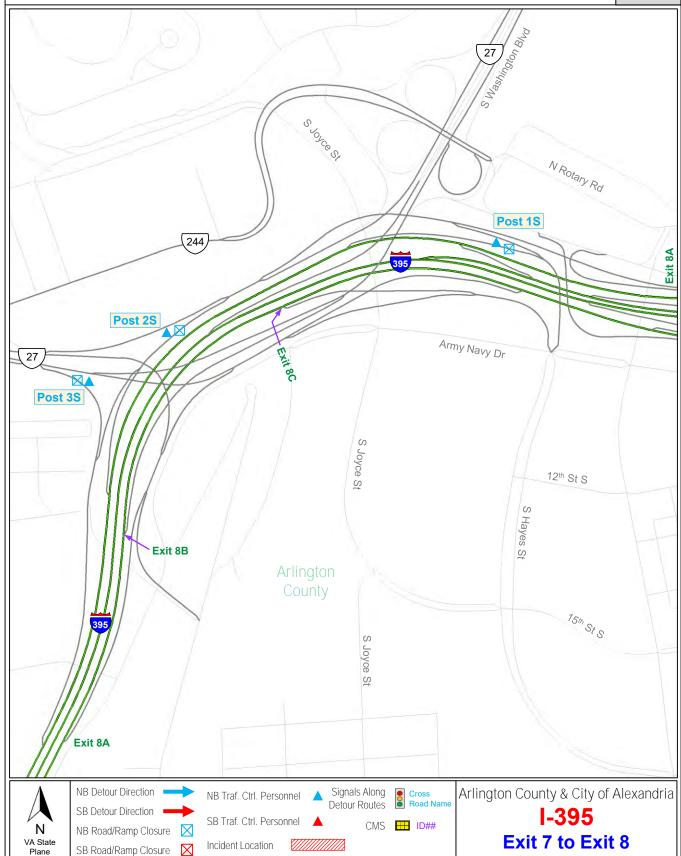
Sheet 2 of 3

















I-395 SOUTHBOUND	I-395 NORTHBOUND
TRAFFIC CONTROL POSTS	TRAFFIC CONTROL POSTS
NONE	Post 1N – Close ramp indicated on map Post 2N – Close ramp indicated on map Post 3N – Facilitate left-turn traffic from Rte 120 (S Glebe Rd) EB onto US 1 (Jefferson Davis Hwy) NB
DETOUR ROUTING INSTRUCTIONS	DETOUR ROUTING INSTRUCTIONS
<ul> <li>Take Exit 7 to Rte 120 (Glebe Rd) WB</li> <li>Take LEFT exit for the I-395 SB access ramp</li> </ul>	<ul> <li>Take Exit 7 to Rte 120 (S Glebe Rd)</li> <li>Turn RIGHT onto Rte 120 (S Glebe Rd) WB</li> <li>Continue along Rte 120 (S Glebe Rd) for 1.5 mi.</li> <li>Turn LEFT onto US 1 (Jefferson Davis Hwy) NB</li> <li>Continue along US 1 (Jefferson Davis Hwy) for 1.4 mi.</li> <li>Take RIGHT exit for the I-395 NB access ramp</li> </ul>
CHANGEABLE MESSAGE SIGNS****	CHANGEABLE MESSAGE SIGNS****
PCMS; I-395 SB 1.0 mi. prior to Exit 7	PCMS; I-395 NB 1.0 mi. prior to Exit 7
Page 1: I-395 S   CLOSED   AHEAD	Page 1: I-395 N   CLOSED   AHEAD
Page 2: FOLLOW   DETOUR	Page 2: FOLLOW   DETOUR
PCMS; I-395 SB 3.0 mi. prior to Exit 7	DMS 980; I-395 NB at MM 1.6
Page 1: I-395 S   CLOSED   AHEAD	Page 1: I-395 N   CLOSED   AT EXIT 7
Page 2: USE   ALT   ROUTE	Page 2: USE   ALT   ROUTE

#### **COORDINATING AGENCIES**

Alexandria Police	Arlington County TMC	Virginia State Police - Area Office 45
Alexandria T&ES	DDOT TMC	
Arlington County Police	McConnell PSTOC	

Intersection	Operated By	Control Type*	Operation Type**
Rte 120 (S Glebe Rd) @ 26th Rd			
Rte 120 (S Glebe Rd) @ S Four Mile Run Dr			
Rte 120 (S Glebe Rd) @ S Meade St			
Rte 120 (S Glebe Rd) @ S Arlington Ridge Rd			
Rte 120 (S Glebe Rd) @ S Eads St			
US 1 (Jefferson Davis Hwy) @ Rte 120 (S Glebe Rd)			
US 1 (Jefferson Davis Hwy) @ 33rd St			
US 1 (Jefferson Davis Hwy) @ 27th St			
US 1 (Jefferson Davis Hwy) @ 20th St			
Rte 3 (Plank Rd) @ Gateway Blvd			

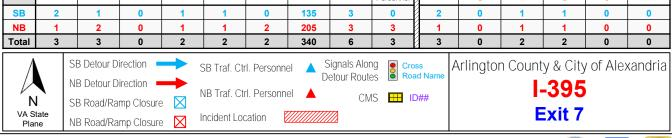
<sup>\*</sup> Control Type: Remote or On-Site







<sup>\*\*</sup> C = Coordinated; U = Uncoordinated; TBC = Time-Base Coordinated









#### **I-395 NORTHBOUND I-395 SOUTHBOUND** TRAFFIC CONTROL POSTS TRAFFIC CONTROL POSTS Post 1S – Close ramp indicated on map Post 1N – Close ramp indicated on map **DETOUR ROUTING INSTRUCTIONS DETOUR ROUTING INSTRUCTIONS** • Take Exit 7 to Rte 120 (Glebe Rd) WB • Take Exit 6 to S Shirlington Rd NB • Take RIGHT exit for the I-395 SB access ramp • Continue along S Shirlington Rd for 0.4 mi. • Turn RIGHT onto 24th Rd SB • Continue along 24th Rd for 0.2 mi. • Turn RIGHT onto Rte 120 (S Glebe Rd) EB Continue along Rte 120 (S Glebe Rd) for 0.1 mi. • Take RIGHT exit for the I-395 NB access ramp CHANGEABLE MESSAGE SIGNS\*\*\*\* CHANGEABLE MESSAGE SIGNS\*\*\*\* PCMS; I-395 SB 1.0 mi. prior to Exit 7 PCMS; I-395 NB 1.0 mi. prior to Exit 6 Page 1: I-395 S | CLOSED | AHEAD Page 1: I-395 N | CLOSED | AHEAD Page 2: FOLLOW | DETOUR Page 2: FOLLOW | DETOUR PCMS; I-395 SB 3.0 mi. prior to Exit 7 DMS 980; I-395 NB at MM 1.6 Page 1: I-395 S | CLOSED | AHEAD Page 1: I-395 N | CLOSED | AT EXIT 6 Page 2: USE | ALT | ROUTE Page 2: USE | ALT | ROUTE

#### **COORDINATING AGENCIES**

Alexandria Police	Arlington County TMC	Virginia State Police - Area Office 45
Alexandria T&ES	DDOT TMC	
Arlington County Police	McConnell PSTOC	

Intersection	Operated By	Control Type*	Operation Type**
S Shirlington Dr @ S Arlington Mill Dr			
S Shirlington Dr @ S Four Mile Run Dr			
S Shirlington Dr @ 24th Rd S			
Rte 120 (S Glebe Rd) @ 24th Rd S			

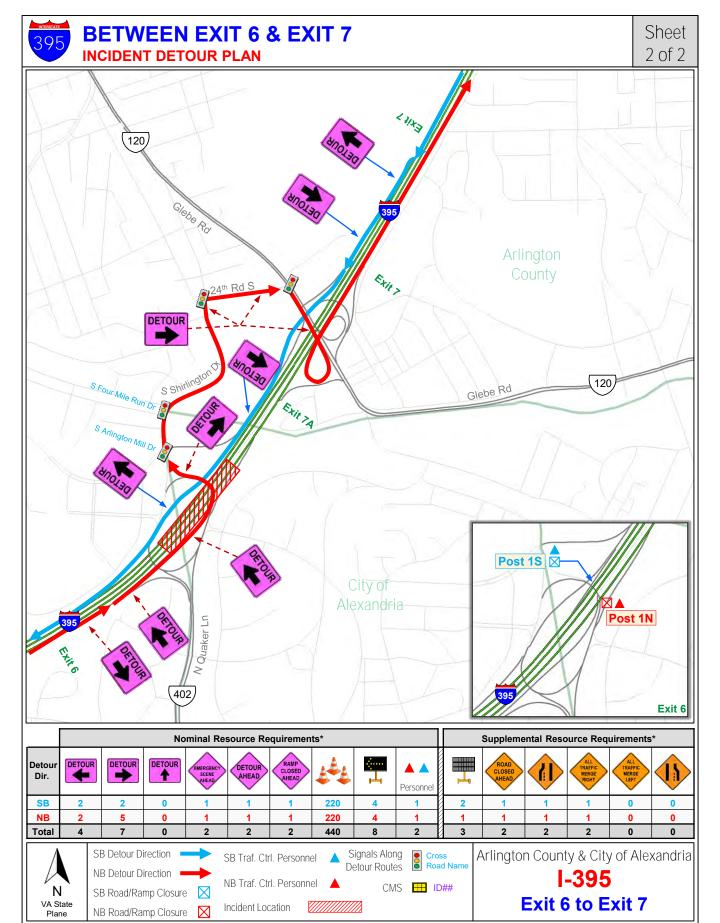
<sup>\*</sup> Control Type: Remote or On-Site







<sup>\*\*</sup> C = Coordinated; U = Uncoordinated; TBC = Time-Base Coordinated









# **I-395 SOUTHBOUND**

#### TRAFFIC CONTROL POSTS

Post 1S - Close ramp indicated on map Post 2S - Close ramp indicated on map

#### **DETOUR ROUTING INSTRUCTIONS**

- Take Exit 7 to Rte 120 (Glebe Rd) WB
- Take Exit to Rte 402 (Quaker Ln) SB
- Continue along Rte 402 (N Quaker Ln) for 0.8 mi.
- Turn RIGHT onto Rte 7 (King St) WB
- Continue along Rte 7 (King St) for 0.6 mi.
- Take RIGHT exit for the I-395 SB access ramp

#### CHANGEABLE MESSAGE SIGNS\*\*\*\*

PCMS; I-395 SB 1.0 mi. prior to Exit 7 Page 1: I-395 S | CLOSED | AHEAD Page 2: FOLLOW | DETOUR PCMS; I-395 SB 3.0 mi. prior to Exit 7

Page 1: I-395 S | CLOSED | AHEAD Page 2: USE | ALT | ROUTE

#### **I-395 NORTHBOUND**

TRAFFIC CONTROL POSTS Post 1N – Close ramp indicated on map

Post 2N - Close ramp indicated on map

Post 3N – Facilitate left-turn traffic from Rte 7 (King St) EB onto Rte 402 (N Quaker Ln) NB

#### **DETOUR ROUTING INSTRUCTIONS**

- Take Exit 5 to Rte 7 (King St) EB
- Continue along Rte 7 (King St) for 0.6 mi.
- Turn LEFT onto Rte 402 (N Quaker Ln) NB
- Continue along Rte 402 (N Quaker Ln) for 0.8 mi.
- Take RIGHT exit for the I-395 NB access ramp

#### CHANGEABLE MESSAGE SIGNS\*\*\*\*

PCMS; I-395 NB 1.0 mi. prior to Exit 5 Page 1: I-395 N | CLOSED | AHEAD Page 2: FOLLOW | DETOUR

DMS 980; I-395 NB at MM 1.6

Page 1: I-395 N | CLOSED | AT EXIT 5

Page 2: USE | ALT | ROUTE

#### **COORDINATING AGENCIES**

Alexandria Police	Arlington County TMC	
Alexandria T&ES	McConnell PSTOC	
Arlington County Police	Virginia State Police - Area Office 45	

Intersection	Operated By	Control Type*	Operation Type**
Rte 7 (King St) @ Menokin Dr			
Rte 7 (King St) @ N Dearing St			
Rte 7 (King St) @ S Taylor St			
Rte 7 (King St) @ Rte 402 (N Quaker Ln)			
Rte 402 (N Quaker Ln) @ Fern St			
Rte 402 (N Quaker Ln) @ 32nd Rd			

<sup>\*</sup> Control Type: Remote or On-Site

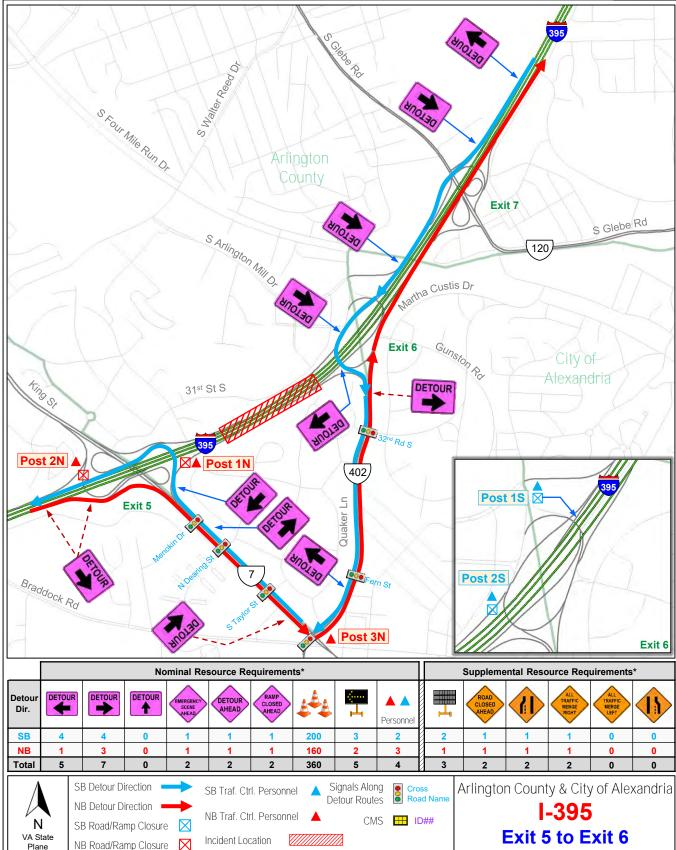






<sup>\*\*</sup> C = Coordinated; U = Uncoordinated; TBC = Time-Base Coordinated

Sheet 2 of 2









#### **I-395 SOUTHBOUND**

#### I-395 NORTHBOUND

#### TRAFFIC CONTROL POSTS

#### Post 1S – Close ramp indicated on map

Post 2S - Close ramp indicated on map

Post 3S – Facilitate left-turn traffic from Rte 7 (King St Rd) WB onto N Beauregard St SB

Post 4S – Facilitate left-turn traffic from N Beauregard St SB onto Rte 420 (Seminary Rd) SB

## TRAFFIC CONTROL POSTS

Post 1N – Close ramp indicated on map

Post 2N – Close ramp indicated on map and facilitate leftturn traffic from I-395 NB ramp onto Rte 420 (Seminary Rd) NB

#### **DETOUR ROUTING INSTRUCTIONS**

- Take Exit 5 to Rte 7 (King St) WB
- Continue along Rte 7 (King St) for 0.8 mi.
- Turn LEFT onto N Beauregard St SB
- Continue along N Beauregard St for 0.8 mi.
- Turn LEFT onto Seminary Rd SB
- Take RIGHT exit for the I-395 SB access ramp

#### **DETOUR ROUTING INSTRUCTIONS**

- Take Exit 4 to Rte 420 (Seminary Rd) NB
- Continue along Rte 420 (Seminary Rd) for 0.3 mi.
- Turn RIGHT onto N Beauregard St NB
- Continue along N Beauregard St for 0.8 mi.
- Turn RIGHT onto Rte 7 (King St) NB
- Continue along Rte 7 (King St) for 0.5 mi.
- Take RIGHT exit for the I-395 NB access ramp

#### CHANGEABLE MESSAGE SIGNS\*\*\*\*

PCMS; I-395 SB 1.0 mi. prior to Exit 5 Page 1: I-395 S | CLOSED | AHEAD

Page 2: FOLLOW | DETOUR
PCMS; I-395 SB 1.0 mi. prior to Exit 5

Page 1: I-395 S | CLOSED | AHEAD Page 2: USE | ALT | ROUTE

#### CHANGEABLE MESSAGE SIGNS\*\*\*\*

PCMS; I-395 NB 1.0 mi. prior to Exit 4 Page 1: I-395 N | CLOSED | AHEAD

Page 2: FOLLOW | DETOUR DMS 980; I-395 NB at MM 1.6

Page 1: I-395 N | CLOSED | AT EXIT 6

Page 2: USE | ALT | ROUTE

#### **COORDINATING AGENCIES**

Alexandria Police	Arlington County TMC	
Alexandria T&ES	McConnell PSTOC	
Arlington County Police	Virginia State Police - Area Office 45	

Intersection	Operated By	Control Type*	Operation Type**
Rte 420 (Seminary Rd) @ I-395 Exit Ramp	City of Alexandria	Remote	TBC
Rte 420 (Seminary Rd) @ I-395 Entrance Ramp	City of Alexandria	Remote	TBC
Rte 420 (Seminary Rd) @ I-395 Exit Ramp	City of Alexandria	Remote	TBC
Rte 420 (Seminary Rd) @ Mark Center Ave	City of Alexandria	Remote	TBC
Rte 420 (Seminary Rd) @ N Beauregard St	City of Alexandria	Remote	TBC
N Beauregard St @ Filmore Ave	City of Alexandria	Remote	TBC
N Beauregard St @ W Braddock St	City of Alexandria	Remote	TBC
Rte 7 (King St) @ N Beauregard St	City of Alexandria	Remote	TBC
Rte 7 (King St) @ S 28th St	City of Alexandria	Remote	TBC
Rte 7 (King St) @ N Hampton Dr	City of Alexandria	Remote	TBC
Rte 7 (King St)	City of Alexandria	Remote	TBC
Rte 7 (King St) @ Park Center Dr	City of Alexandria	Remote	TBC

<sup>\*</sup> Control Type: Remote or On-Site

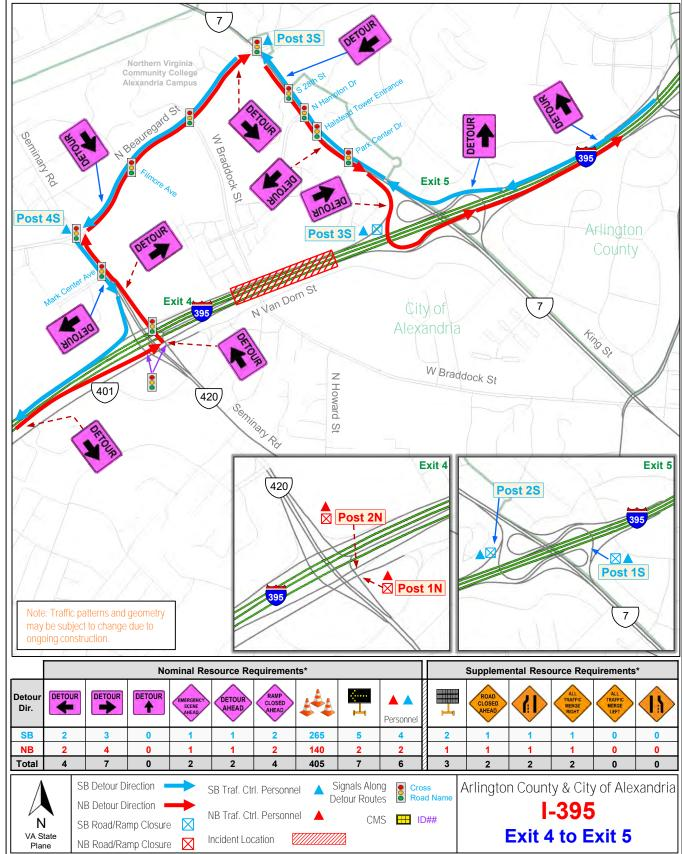
<sup>\*\*</sup> C = Coordinated; U = Uncoordinated; TBC = Time-Base Coordinated







Sheet 2 of 2









#### **I-395 SOUTHBOUND**

#### TRAFFIC CONTROL POSTS

Post 1S – Facilitate thru traffic from I-395 SB off-ramp onto the I-395 SB on-ramp

#### DETOUR ROUTING INSTRUCTIONS

- Take Exit 4 to Rte 420 (Seminary Rd) WB
- Continue STRAIGHT onto the I-395 SB access ramp

#### CHANGEABLE MESSAGE SIGNS\*\*\*\*

PCMS; I-395 SB 1.0 mi. prior to Exit 4
Page 1: I-395 S | CLOSED | AHEAD
Page 2: FOLLOW | DETOUR
PCMS; I-395 SB 3.0 mi. prior to Exit 4
Page 1: I-395 S | CLOSED | AHEAD

Page 2: USE | ALT | ROUTE

#### **I-395 NORTHBOUND**

#### TRAFFIC CONTROL POSTS

Post 1N – Facilitate thru traffic from I-395 NB off-ramp onto the I-395 NB on-ramp

#### **DETOUR ROUTING INSTRUCTIONS**

- Take Exit 4 to Rte 420 (Seminary Rd) EB
- Continue STRAIGHT onto the I-395 NB access ramp

#### CHANGEABLE MESSAGE SIGNS\*\*\*\*

DMS 980; I-395 NB at MM 1.6

Page 1: I-395 N | CLOSED | AHEAD

Page 2: FOLLOW | DETOUR

PCMS; I-395 NB 3.0 mi. prior to Exit 4
Page 1: I-395 N | CLOSED | AHEAD

Page 2: USE | ALT | ROUTE

#### **COORDINATING AGENCIES**

Alexandria Police	Virginia State Police - Area Office 45	
Alexandria T&ES	McConnell PSTOC	

Intersection	Operated By	Control Type*	Operation Type**
I-395 Exit Ramp @ Rte 420 (Seminary Rd)	VDOT		
I-395 Entrance Ramp @ Rte 420 (Seminary Rd)	VDOT		
I-395 Exit Ramp @ Rte 420 (Seminary Rd)	VDOT		
I-395 Entrance Ramp @ Rte 420 (Seminary Rd)	VDOT		

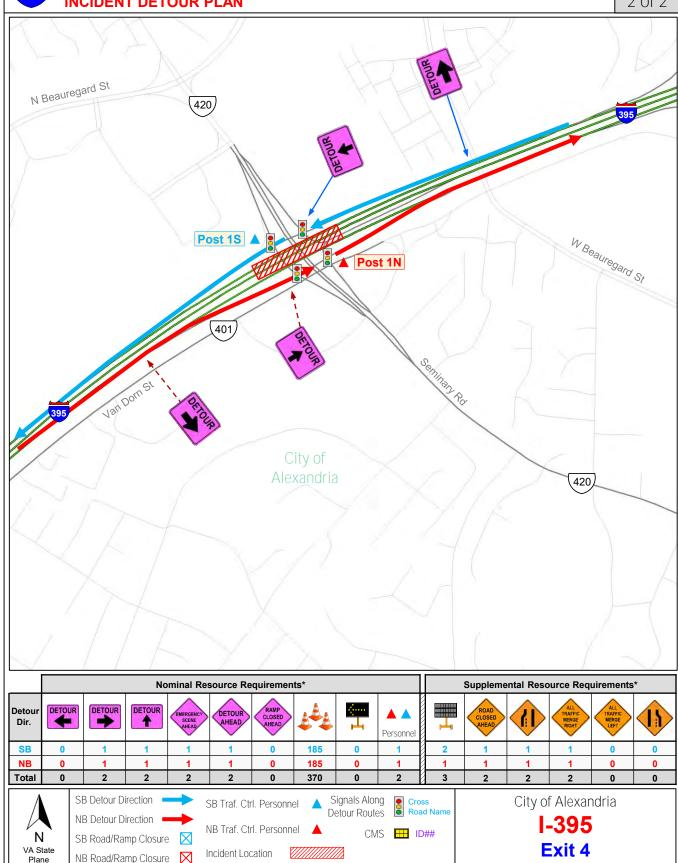
<sup>\*</sup> Control Type: Remote or On-Site







<sup>\*\*</sup> C = Coordinated; U = Uncoordinated; TBC = Time-Base Coordinated









#### **I-395 NORTHBOUND I-395 SOUTHBOUND** TRAFFIC CONTROL POSTS TRAFFIC CONTROL POSTS Post 1S – Close ramp indicated on map Post 1N – Close ramp indicated on map Post 2S - Close ramp indicated on map Post 2N - Close ramp indicated on map Post 3S – Facilitate left-turn traffic from Rte 420 (Seminary Post 3N – Facilitate left-turn traffic from Rte 236 (Duke St) Rd) WB onto N Beauregard St SB EB onto Rte 401 (N Van Dorn St) NB Post 4S – Facilitate left-turn traffic from N Beauregard St SB onto Rte 236 (Duke St) EB **DETOUR ROUTING INSTRUCTIONS DETOUR ROUTING INSTRUCTIONS** • Take Exit 4 to Rte 420 (Seminary Rd) EB • Take Exit 3 to Rte 236 (Duke St) EB • Continue along Rte 420 (Seminary Rd) for 0.2 mi. • Continue along Rte 236 (Duke St) for 0.2 mi. Turn LEFT onto N Beauregard St SB • Take Exit to Rte 401 (N Van Dorn St) • Continue along N Beauregard St for 2.0 mi. • Turn LEFT onto Rte 401 (N Van Dorn St) NB • Turn LEFT onto Rte 236 (Duke St) EB • Continue along Rte 401 (N Van Dorn St) for 1.7 mi. Continue along Rte 236 (Duke St) for 0.2 mi. Take RIGHT onto Kenmore Ave NB • Take RIGHT exit for the I-395 SB access ramp • Continue along Kenmore Ave for 0.1 mi. Take RIGHT exit for the I-395 NB access ramp **CHANGEABLE MESSAGE SIGNS\*\*\*\*** CHANGEABLE MESSAGE SIGNS\*\*\*\* PCMS; I-395 SB 1.0 mi. prior to Exit 4 DMS 980; I-395 NB at MM 1.6 Page 1: I-395 S | CLOSED | AHEAD Page 1: I-395 N | CLOSED | AHEAD Page 2: FOLLOW | DETOUR Page 2: FOLLOW | DETOUR

#### **COORDINATING AGENCIES**

Page 2: USE | ALT | ROUTE

PCMS; I-395 SB 3.0 mi. prior to Exit 4

Page 1: I-395 S | CLOSED | AHEAD

Alexandria Police	Virginia State Police - Area Office 45	
Alexandria T&ES	McConnell PSTOC	

PCMS; I-395 NB 3.0 mi. prior to Exit 3

Page 2: USE | ALT | ROUTE

Page 1: I-395 N | CLOSED | AHEAD









Intersection	Operated By	Control Type*	Operation Type**
Rte 236 (Duke St) @ N Beauregard St	VDOT		
Rte 236 (Duke St) @ Oasis Dr	VDOT		
Rte 236 (Duke St) @ S Walker St	City of Alexandria	Remote	TBC
Rte 236 (Duke St) @ Rte 401 (N Van Dorn St)	City of Alexandria	Remote	TBC
Rte 401 (N Van Dorn St) @ Holmes Run Pkwy	City of Alexandria	Remote	TBC
Rte 401 (N Van Dorn St) @ Taney Ave	City of Alexandria	Remote	TBC
Rte 401 (N Van Dorn St) @ Richenbacher Ave	City of Alexandria	Remote	TBC
Rte 401 (N Van Dorn St) @ Maris Ave	City of Alexandria	On-Site	Hawk Signal
Rte 401 (N Van Dorn St) @ Kenmore Ave	City of Alexandria	Remote	TBC
Rte 420 (Seminary Rd) Exit Ramp @ Kenmore Ave	VDOT		
Rte 420 (Seminary Rd) @ Mark Center Ave	City of Alexandria	Remote	TBC
Rte 420 (Seminary Rd) @ N Beauregard St	City of Alexandria	Remote	TBC
N Beauregard St @ Mark Center Dr	City of Alexandria	Remote	TBC
N Beauregard St @ N Highview Ln	City of Alexandria	Remote	TBC
N Beauregard St @ Rayburn Ave	City of Alexandria	Remote	TBC
N Beauregard St @ Reading Ave	City of Alexandria	Remote	TBC
N Beauregard St @ Sanger Ave	City of Alexandria	Remote	TBC
N Beauregard St @ N Morgan St	City of Alexandria	On-Site	U
N Beauregard St @ N Armistead St	City of Alexandria	On-Site	U
N Beauregard St @ Quantrell Ave	City of Alexandria	On-Site	U
N Beauregard St @ Lincolnia Rd	VDOT	Yes	
N Beauregard St @ N Chambliss St	VDOT	Yes	

<sup>\*</sup> Control Type: Remote or On-Site

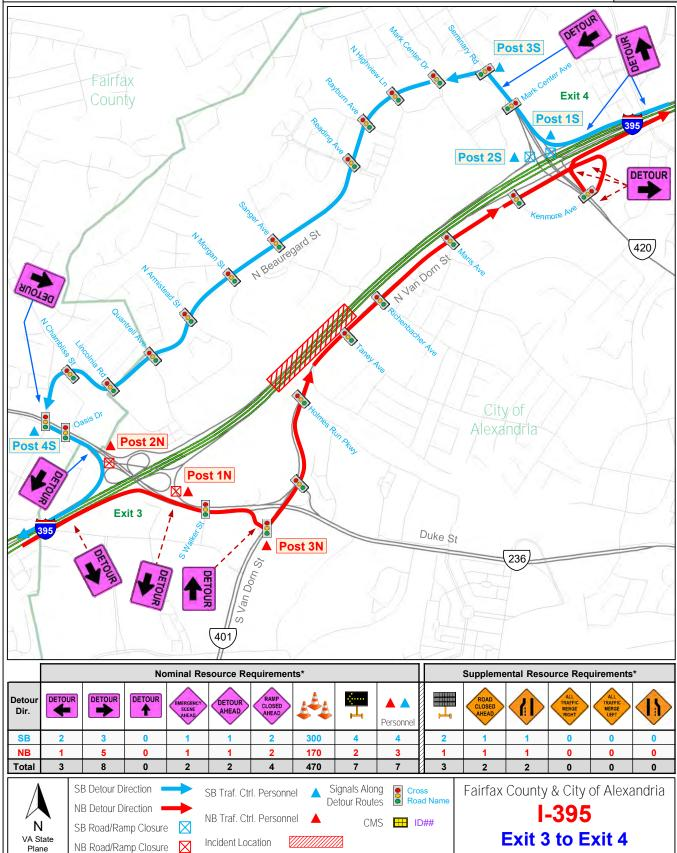






<sup>\*\*</sup> C = Coordinated; U = Uncoordinated; TBC = Time-Base Coordinated

Sheet 3 of 3









#### **I-395 NORTHBOUND I-395 SOUTHBOUND** TRAFFIC CONTROL POSTS TRAFFIC CONTROL POSTS Post 1N – Facilitate left-turn traffic from Rte 236 (Duke St) Post 1S – Close ramp indicated on map EB onto Rte 401(N Van Dorn St) NB Post 2S - Facilitate left-turn traffic from Quantrell Ave WB onto N Beauregard St SB Post 3S – Facilitate left-turn traffic from N Beauregard St SB onto Rte 236 (Little River Tpke) EB **DETOUR ROUTING INSTRUCTIONS DETOUR ROUTING INSTRUCTIONS** Take Exit 3 to Quantrell Ave NB Take Exit 3A to Rte 236 (Duke St) EB • Continue along Quantrell Ave for 0.2 mi. • Continue along Rte 236 (Duke St) for 0.2 mi. • Take Exit to Rte 401 (N Van Dorn St) NB Turn LEFT onto N Beauregard St SB • Continue along N Beauregard St for 0.5 mi. • Turn LEFT onto Rte 401 (N Van Dorn St) NB Turn LEFT onto Rte 236 (Duke St) EB Continue along Rte 401 (N Van Dorn St) for 0.2 mi. • Continue along Rte 236 (Duke St) for 0.2 mi. • Take Exit to Rte 236 (Duke St) WB • Take RIGHT exit for the I-395 SB access ramp • Continue along Rte 236 (Duke St) for 0.3 mi. • Take RIGHT exit for the I-395 NB access ramp CHANGEABLE MESSAGE SIGNS\*\*\*\* CHANGEABLE MESSAGE SIGNS\*\*\*\*

PCMS; I-395 SB 1.0 mi. prior to Exit 3
Page 1: I-395 S | CLOSED | AHEAD
Page 2: FOLLOW | DETOUR
PCMS; I-395 SB 3.0 mi. prior to Exit 3
Page 1: I-395 S | CLOSED | AHEAD
Page 2: USE | ALT | ROUTE

DMS 980; I-395 NB at MM 1.6

Page 1: I-395 N | CLOSED | AHEAD Page 2: FOLLOW | DETOUR

PCMS; I-395 NB 3.0 mi. prior to Exit 3 Page 1: I-395 N | CLOSED | AHEAD

Page 2: USE | ALT | ROUTE

#### **COORDINATING AGENCIES**

Alexandria Police	Virginia State Police - Area Office 45	
Alexandria T&ES	McConnell PSTOC	

Intersection	Operated By	Control Type*	Operation Type**
Rte 236 (Duke St) @ N Beauregard St	VDOT		
Rte 236 (Duke St) @ Oasis Dr	VDOT		
Rte 236 (Duke St) @ S Walker St	City of Alexandria	Remote	TBC
Rte 236 (Duke St) @ Rte 401 (N Van Dorn St)	City of Alexandria	Remote	TBC
Quantrell Ave @ N Armistead St	City of Alexandria	On-Site	U
N Beauregard St @ Quantrell Ave	City of Alexandria	On-Site	U
N Beauregard St @ Lincolnia Rd	VDOT		
N Beauregard St @ N Chambliss St	VDOT		

<sup>\*</sup> Control Type: Remote or On-Site

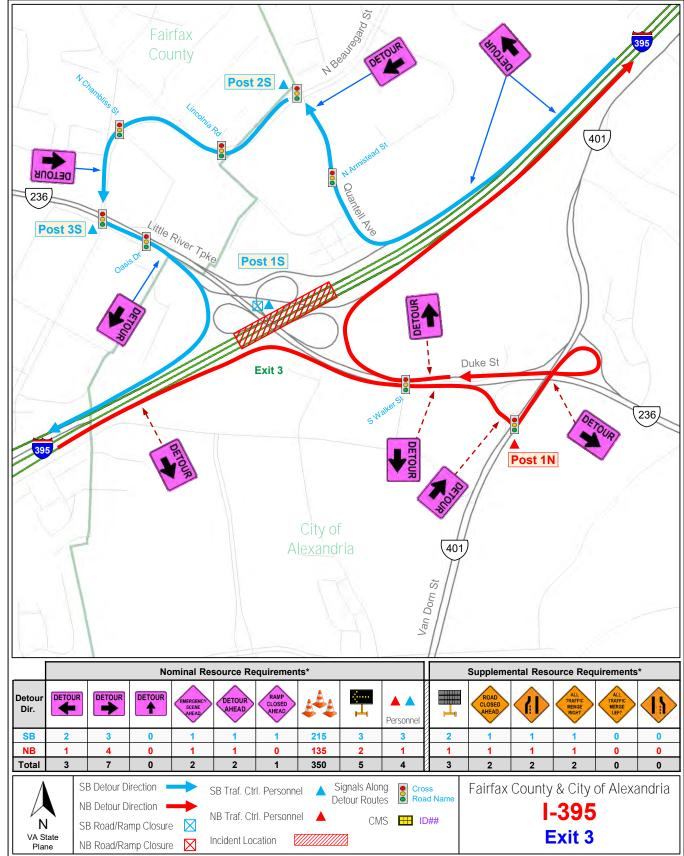






<sup>\*\*</sup> C = Coordinated; U = Uncoordinated; TBC = Time-Base Coordinated

Sheet 2 of 2









#### **I-395 SOUTHBOUND**

TRAFFIC CONTROL POSTS

Post 1S - Close ramp indicated on map Post 2S - Close ramp indicated on map

Post 3S - Close ramp indicated on map

Post 4S - Close ramp indicated on map

#### **DETOUR ROUTING INSTRUCTIONS**

- Take Exit 3A to Rte 236 (Duke St) EB
- Continue along Rte 236 (Duke St) EB for 0.4 mi.
- Turn RIGHT onto Rte 613 (S Van Dorn St) SB
- Continue along Rte 613 (S Van Dorn St) for 1.4 mi.
- Take RIGHT exit for the I-495 EB access ramp
- Continue along I-495 for 0.8 mi.
- Take LEFT exit for the I-95 SB access ramp

#### **I-395 NORTHBOUND**

TRAFFIC CONTROL POSTS

Post 1N – Close ramp indicated on map

Post 2N - Close ramp indicated on map

Post 3N - Close ramp indicated on map

Post 4N - Close ramp indicated on map

Post 5N – Facilitate left-turn traffic from I-95 NB ramp onto Rte 613 (S Van Dorn St) NB

#### DETOUR ROUTING INSTRUCTIONS (I-395 NB)\*\*\*

- Take Exit 173 to Rte 613 (Van Dorn St)
- Turn LEFT onto Rte 613 (S Van Dorn St) NB
- Continue along Rte 613 (S Van Dorn St) for 1.6 mi.
- Turn RIGHT onto Rte 236 (Duke St) WB
- Continue along Rte 236 (Duke St) for 0.5 mi
- Take RIGHT exit for the I-395 NB access ramp

#### DETOUR ROUTING INSTRUCTIONS (I-495 WB/I-95 SB)\*\*\*

- Take Exit 173 to Rte 613 (Van Dorn St)
- Turn LEFT onto Rte 613 (S Van Dorn St) NB
- Continue along Rte 613 (S Van Dorn St) for 1.6 mi.
- Turn RIGHT onto Rte 236 (Duke St) WB
- Continue along Rte 236 (Duke St) for 0.5 mi
- Take RIGHT exit for the I-395 NB access ramp

#### **DETOUR ROUTING INSTRUCTIONS (I-495 EB)\*\*\***

- Take Exit 173 to Rte 613 (Van Dorn St)
- Turn LEFT onto Rte 613 (S Van Dorn St) NB
- Continue along Rte 613 (S Van Dorn St) for 1.6 mi.
- Turn RIGHT onto Rte 236 (Duke St) WB
- Continue along Rte 236 (Duke St) for 0.5 mi
- Take RIGHT exit for the I-395 NB access ramp

#### \*\*\*DETOURS OCCUR SIMULTANEOUSLY

#### CHANGEABLE MESSAGE SIGNS\*\*\*\*

PCMS; I-395 SB 1.0 mi. prior to Exit 3 Page 1: I-395 S | CLOSED | AHEAD Page 2: FOLLOW | DETOUR PCMS; I-395 SB 3.0 mi. prior to Exit 3

Page 1: I-395 S | CLOSED | AHEAD

Page 2: USE | ALT | ROUTE

#### OTHER CHANGEABLE MESSAGE SIGNS\*\*\*\*

NONF

#### CHANGEABLE MESSAGE SIGNS\*\*\*\*

PCMS; I-95 NB 1.0 mi. prior to Exit 170 Page 1: I-395 N | CLOSED | AHEAD

Page 2: FOLLOW | DETOUR

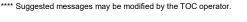
DMS 2090; I-495 WB/I-95 SB at MM 54.0 Page 1: I-395 N | CLOSED | AHEAD Page 2: USE | ALT | ROUTE

#### OTHER CHANGEABLE MESSAGE SIGNS\*\*\*\*

CMS 3060, 2060

Page 1: I-395 N | CLOSED AT | I-95

Page 2: EXPECT | DELAYS | USE ALT ROUTE











#### **COORDINATING AGENCIES**

Alexandria Police	Virginia State Police - Area Office 45	
Alexandria T&ES	McConnell PSTOC	

Intersection	Operated By	Control Type*	Operation Type**
Rte 613 (S Van Dorn St) @ I-495 EB/I-95 SB Ramp	VDOT		
Rte 613 (S Van Dorn St) @ Farrington Ave/Eisenhower Ave	City of Alexandria	Remote	TBC
Rte 613 (S Van Dorn St) @ Courtney Ave	City of Alexandria	Remote	TBC
Rte 613 (S Van Dorn St) @ S Pickett St	City of Alexandria	Remote	TBC
Rte 613 (S Van Dorn St) @ Edsall Rd	City of Alexandria	Remote	TBC
Rte 613 (S Van Dorn St) @ Stevenson Ave	City of Alexandria	Remote	TBC
Rte 613 (S Van Dorn St) @ I-495 EB Entrance Ramp	VDOT		
Rte 613 (S Van Dorn St) @ I-495 WB Entrance Ramp	City of Alexandria	Remote	TBC

<sup>\*</sup> Control Type: Remote or On-Site



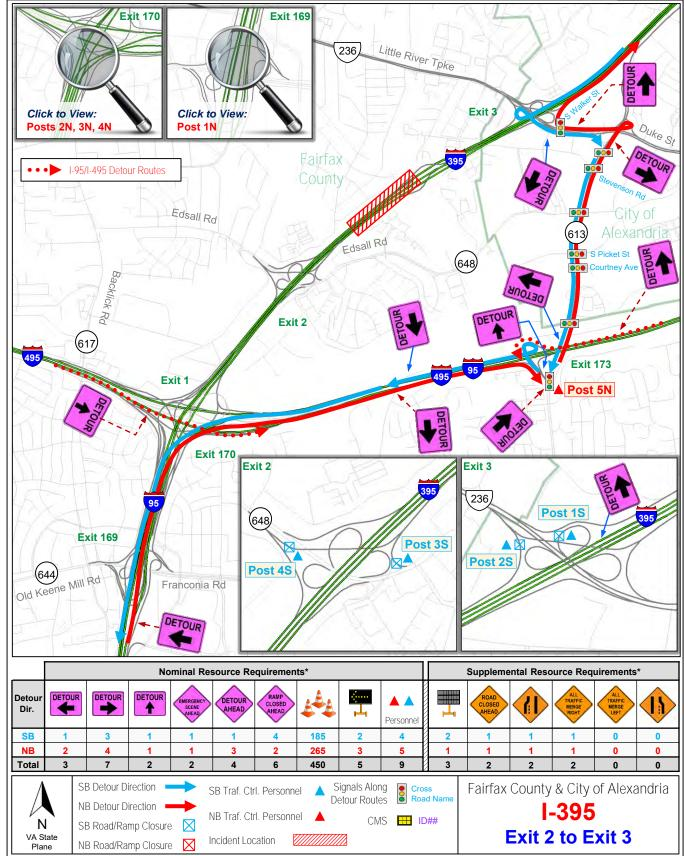






<sup>\*\*</sup> C = Coordinated; U = Uncoordinated; TBC = Time-Base Coordinated

Sheet 3 of 5











Exit 2 to Exit 3





Incident Location

Ν

VA State

Plane

SB Road/Ramp Closure

NB Road/Ramp Closure

**Detour Routes** 

CMS

**Ⅲ** ID##



**I-395** 

Exit 2 to Exit 3





NB Traf. Ctrl. Personnel

Incident Location

NB Detour Direction

VA State

Plane

SB Road/Ramp Closure

NB Road/Ramp Closure

#### **I-395 NORTHBOUND I-395 SOUTHBOUND** TRAFFIC CONTROL POSTS TRAFFIC CONTROL POSTS Post 1S - Close ramp indicated on map Post 1N - Close ramp indicated on map Post 2S - Close ramp indicated on map Post 2N - Close ramp indicated on map Post 3S - Close ramp indicated on map Post 3N - Close ramp indicated on map Post 4N - Close ramp indicated on map Post 5N – Facilitate left-turn traffic from I-95 NB ramp onto Rte 613 (S Van Dorn St) NB DETOUR ROUTING INSTRUCTIONS (I-395 NB)\*\*\* **DETOUR ROUTING INSTRUCTIONS** • Take Exit 173 to Rte 613 (Van Dorn St) • Take Exit 3A to Rte 236 (Duke St) EB • Continue along Rte 236 (Duke St) EB for 0.4 mi. • Turn LEFT onto Rte 613 (S Van Dorn St) NB • Turn RIGHT onto Rte 613 (S Van Dorn St) SB • Continue along Rte 613 (S Van Dorn St) for 1.6 mi. • Continue along Rte 613 (S Van Dorn St) for 1.4 mi. • Turn RIGHT onto Rte 236 (Duke St) WB • Take RIGHT exit for the I-495 EB access ramp • Continue along Rte 236 (Duke St) for 0.5 mi • Continue along I-495 for 0.8 mi. • Take RIGHT exit for the I-395 NB access ramp • Take LEFT exit for the I-95 SB access ramp DETOUR ROUTING INSTRUCTIONS (I-495 WB/I-95 SB)\*\*\* • Take Exit 173 to Rte 613 (Van Dorn St) • Turn LEFT onto Rte 613 (S Van Dorn St) NB • Continue along Rte 613 (S Van Dorn St) for 1.6 mi. • Turn RIGHT onto Rte 236 (Duke St) WB Continue along Rte 236 (Duke St) for 0.5 mi • Take RIGHT exit for the I-395 NB access ramp **DETOUR ROUTING INSTRUCTIONS (I-495 EB)\*\*\*** • Take Exit 173 to Rte 613 (Van Dorn St) • Turn LEFT onto Rte 613 (S Van Dorn St) NB • Continue along Rte 613 (S Van Dorn St) for 1.6 mi. • Turn RIGHT onto Rte 236 (Duke St) WB





Continue along Rte 236 (Duke St) for 0.5 mi
Take RIGHT exit for the I-395 NB access ramp

\*\*\*DETOURS OCCUR SIMULTANEOUSLY





I-395 SOUTHBOUND	I-395 NORTHBOUND
CHANGEABLE MESSAGE SIGNS****	CHANGEABLE MESSAGE SIGNS****
PCMS; I-395 SB 1.0 mi. prior to Exit 3 Page 1: I-395 S   CLOSED   AHEAD Page 2: FOLLOW   DETOUR PCMS; I-395 SB 3.0 mi. prior to Exit 3 Page 1: I-395 S   CLOSED   AHEAD Page 2: USE   ALT   ROUTE	PCMS; I-95 NB 1.0 mi. prior to Exit 170 Page 1: I-395 N   CLOSED   AHEAD Page 2: FOLLOW   DETOUR  DMS 2090; I-495 WB/I-95 SB at MM 54.0 Page 1: I-395 N   CLOSED   AHEAD Page 2: USE   ALT   ROUTE
OTHER CHANGEABLE MESSAGE SIGNS**** NONE	OTHER CHANGEABLE MESSAGE SIGNS****  CMS 3060, 2060  Page 1: I-395 N   CLOSED AT   I-95  Page 2: EXPECT   DELAYS   USE ALT ROUTE

#### **COORDINATING AGENCIES**

Alexandria Police	Virginia State Police - Area Office 45	
Alexandria T&ES	McConnell PSTOC	

Intersection	Operated By	Control Type*	Operation Type**
Rte 613 (S Van Dorn St) @ I-495 EB/I-95 SB Ramp	VDOT		
Rte 613 (S Van Dorn St) @ Farrington Ave/Eisenhower Ave	City of Alexandria	Remote	TBC
Rte 613 (S Van Dorn St) @ Courtney Ave	City of Alexandria	Remote	TBC
Rte 613 (S Van Dorn St) @ S Pickett St	City of Alexandria	Remote	TBC
Rte 613 (S Van Dorn St) @ Edsall Rd	City of Alexandria	Remote	TBC
Rte 613 (S Van Dorn St) @ Stevenson Ave	City of Alexandria	Remote	TBC
Rte 613 (S Van Dorn St) @ I-495 EB Entrance Ramp	VDOT		
Rte 613 (S Van Dorn St) @ I-495 WB Entrance Ramp	City of Alexandria	Remote	TBC

<sup>\*</sup> Control Type: Remote or On-Site

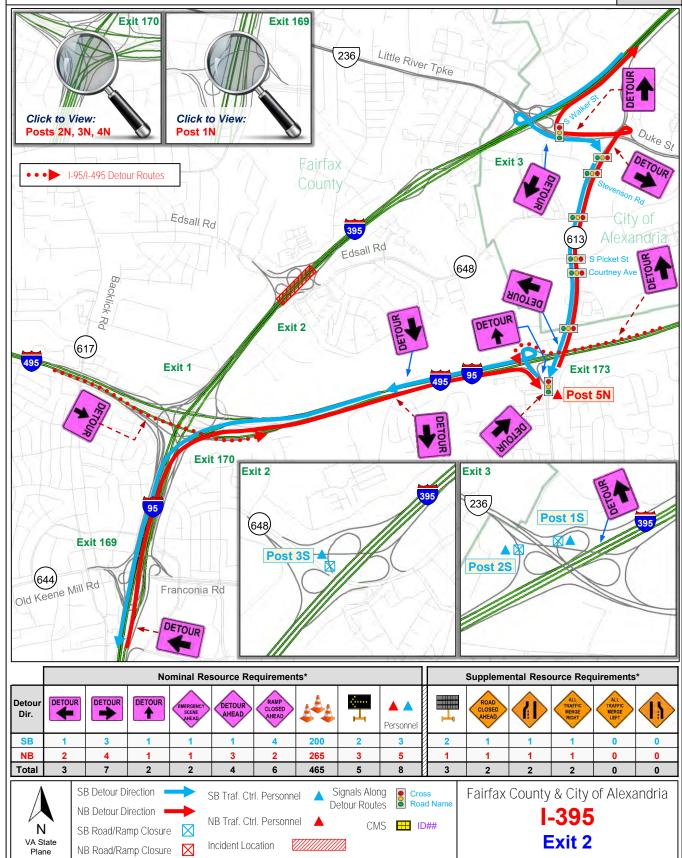






<sup>\*\*</sup> C = Coordinated; U = Uncoordinated; TBC = Time-Base Coordinated

Sheet 3 of 5















NB Road/Ramp Closure

Plane







#### **I-395 SOUTHBOUND**

#### TRAFFIC CONTROL POSTS

Post 1S – Close ramp indicated on map Post 2S – Close ramp indicated on map

Post 3S – Close ramp indicated on map

Post 4S – Close ramp indicated on map

#### **DETOUR ROUTING INSTRUCTIONS**

- Take Exit 3A to Rte 236 (Duke St) EB
- Continue along Rte 236 (Duke St) EB for 0.4 mi.
- Turn RIGHT onto Rte 613 (S Van Dorn St) SB
- Continue along Rte 613 (S Van Dorn St) for 1.4 mi.
- Take RIGHT exit for the I-495 EB access ramp
- Continue along I-495 for 0.8 mi.
- Take LEFT exit for the I-95 SB access ramp

#### **I-395 NORTHBOUND**

TRAFFIC CONTROL POSTS

Post 1N – Close ramp indicated on map

Post 2N - Close ramp indicated on map

Post 3N - Close ramp indicated on map

Post 4N - Close ramp indicated on map

Post 5N – Facilitate left-turn traffic from I-95 NB ramp onto Rte 613 (S Van Dorn St) NB

#### DETOUR ROUTING INSTRUCTIONS (I-395 NB)\*\*\*

- Take Exit 173 to Rte 613 (Van Dorn St)
- Turn LEFT onto Rte 613 (S Van Dorn St) NB
- Continue along Rte 613 (S Van Dorn St) for 1.6 mi.
- Turn RIGHT onto Rte 236 (Duke St) WB
- Continue along Rte 236 (Duke St) for 0.5 mi
- Take RIGHT exit for the I-395 NB access ramp

#### DETOUR ROUTING INSTRUCTIONS (I-495 WB/I-95 SB)\*\*\*

- Take Exit 173 to Rte 613 (Van Dorn St)
- Turn LEFT onto Rte 613 (S Van Dorn St) NB
- Continue along Rte 613 (S Van Dorn St) for 1.6 mi.
- Turn RIGHT onto Rte 236 (Duke St) WB
- Continue along Rte 236 (Duke St) for 0.5 mi
- Take RIGHT exit for the I-395 NB access ramp

#### **DETOUR ROUTING INSTRUCTIONS (I-495 EB)\*\*\***

- Take Exit 173 to Rte 613 (Van Dorn St)
- Turn LEFT onto Rte 613 (S Van Dorn St) NB
- Continue along Rte 613 (S Van Dorn St) for 1.6 mi.
- Turn RIGHT onto Rte 236 (Duke St) WB
- Continue along Rte 236 (Duke St) for 0.5 mi
- Take RIGHT exit for the I-395 NB access ramp

#### \*\*\*DETOURS OCCUR SIMULTANEOUSLY

#### **CHANGEABLE MESSAGE SIGNS\*\*\*\***

PCMS; I-395 SB 1.0 mi. prior to Exit 3
Page 1: I-395 S | CLOSED | AHEAD
Page 2: FOLLOW | DETOUR

PCMS; I-395 SB 3.0 mi. prior to Exit 3 Page 1: I-395 S | CLOSED | AHEAD

Page 2: USE | ALT | ROUTE

#### OTHER CHANGEABLE MESSAGE SIGNS\*\*\*\*

NONE

#### **CHANGEABLE MESSAGE SIGNS\*\*\*\***

PCMS; I-95 NB 1.0 mi. prior to Exit 170 Page 1: I-395 N | CLOSED | AHEAD

Page 2: FOLLOW | DETOUR

DMS 2090; I-495 WB/I-95 SB at MM 54.0 Page 1: I-395 N | CLOSED | AHEAD Page 2: USE | ALT | ROUTE

# OTHER CHANGEABLE MESSAGE SIGNS\*\*\*\*

CMS 3060, 2060

Page 1: I-395 N | CLOSED AT | I-95

Page 2: EXPECT | DELAYS | USE ALT ROUTE









### **COORDINATING AGENCIES**

Alexandria Police	Virginia State Police - Area Office 45	
Alexandria T&ES	McConnell PSTOC	

Intersection	Operated By	Control Type*	Operation Type**
Rte 613 (S Van Dorn St) @ I-495 EB/I-95 SB Ramp	VDOT		
Rte 613 (S Van Dorn St) @ Farrington Ave/Eisenhower Ave	City of Alexandria	Remote	TBC
Rte 613 (S Van Dorn St) @ Courtney Ave	City of Alexandria	Remote	TBC
Rte 613 (S Van Dorn St) @ S Pickett St	City of Alexandria	Remote	TBC
Rte 613 (S Van Dorn St) @ Edsall Rd	City of Alexandria	Remote	TBC
Rte 613 (S Van Dorn St) @ Stevenson Ave	City of Alexandria	Remote	TBC
Rte 613 (S Van Dorn St) @ I-495 EB Entrance Ramp	VDOT		
Rte 613 (S Van Dorn St) @ I-495 WB Entrance Ramp	City of Alexandria	Remote	TBC

<sup>\*</sup> Control Type: Remote or On-Site



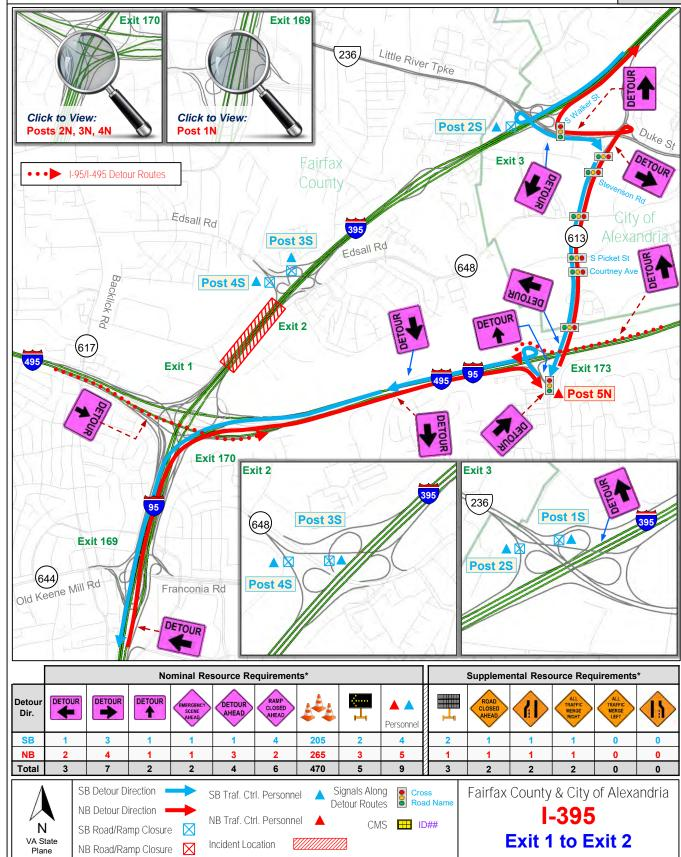






<sup>\*\*</sup> C = Coordinated; U = Uncoordinated; TBC = Time-Base Coordinated

Sheet 3 of 5











Exit 1 to Exit 2





Incident Location

SB Road/Ramp Closure

NB Road/Ramp Closure

VA State

Plane

Signals Along

**Detour Routes** 

CMS

**Ⅲ** ID##



Fairfax County & City of Alexandria

**I-395** 

Exit 1 to Exit 2





SB Traf. Ctrl. Personnel

NB Traf. Ctrl. Personnel

Incident Location

SB Detour Direction

NB Detour Direction

SB Road/Ramp Closure

NB Road/Ramp Closure

Ν

VA State

Plane

# L 20E SOUTHBOUND

# I-395 SOUTHBOUND

# TRAFFIC CONTROL POSTS

Post 1S – Close ramp indicated on map Post 2S – Close ramp indicated on map Post 3S – Close ramp indicated on map

Post 4S - Close ramp indicated on map

#### **DETOUR ROUTING INSTRUCTIONS**

- Take Exit 3A to Rte 236 (Duke St) EB
- Continue along Rte 236 (Duke St) EB for 0.4 mi.
- Turn RIGHT onto Rte 613 (S Van Dorn St) SB
- Continue along Rte 613 (S Van Dorn St) for 1.4 mi.
- Take RIGHT exit for the I-495 EB access ramp
- Continue along I-495 for 0.8 mi.
- Take LEFT exit for the I-95 SB access ramp

#### CHANGEABLE MESSAGE SIGNS\*\*\*\*

PCMS; I-395 SB 1.0 mi. prior to Exit 3
Page 1: I-395 S | CLOSED | AHEAD
Page 2: FOLLOW | DETOUR

PCMS; I-395 SB 3.0 mi. prior to Exit 3 Page 1: I-395 S | CLOSED | AHEAD Page 2: USE | ALT | ROUTE

#### **I-395 NORTHBOUND**

Post 1N – Close ramp indicated on map

TRAFFIC CONTROL POSTS

Post 2N - Close ramp indicated on map

Post 3N – Facilitate left-turn traffic from I-95 NB ramp onto Rte 613 (S Van Dorn St) NB

#### **DETOUR ROUTING INSTRUCTIONS**

- Take Exit 173 to Rte 613 (Van Dorn St)
- Turn LEFT onto Rte 613 (S Van Dorn St) NB
- Continue along Rte 613 (S Van Dorn St) for 1.6 mi.
- Turn RIGHT onto Rte 236 (Duke St) WB
- Continue along Rte 236 (Duke St) for 0.5 mi
- Take RIGHT exit for the I-395 NB access ramp

#### CHANGEABLE MESSAGE SIGNS\*\*\*\*

PCMS; I-95 NB 1.0 mi. prior to Exit 170 Page 1: I-395 N | CLOSED | AHEAD Page 2: FOLLOW | DETOUR

DMS 2090; I-495 WB/I-95 SB at MM 54.0 Page 1: I-395 N | CLOSED | AHEAD Page 2: USE | ALT | ROUTE

#### **COORDINATING AGENCIES**

Alexandria Police	Virginia State Police - Area Office 45	
Alexandria T&ES	McConnell PSTOC	

Intersection	Operated By	Control Type*	Operation Type**
Rte 613 (S Van Dorn St) @ I-495 EB/I-95 SB Ramp	VDOT		
Rte 613 (S Van Dorn St) @ Farrington Ave/Eisenhower Ave	City of Alexandria	Remote	TBC
Rte 613 (S Van Dorn St) @ Courtney Ave	City of Alexandria	Remote	TBC
Rte 613 (S Van Dorn St) @ S Pickett St	City of Alexandria	Remote	TBC
Rte 613 (S Van Dorn St) @ Edsall Rd	City of Alexandria	Remote	TBC
Rte 613 (S Van Dorn St) @ Stevenson Ave	City of Alexandria	Remote	TBC
Rte 613 (S Van Dorn St) @ I-495 EB Entrance Ramp	VDOT		
Rte 613 (S Van Dorn St) @ I-495 WB Entrance Ramp	City of Alexandria	Remote	TBC

<sup>\*</sup> Control Type: Remote or On-Site

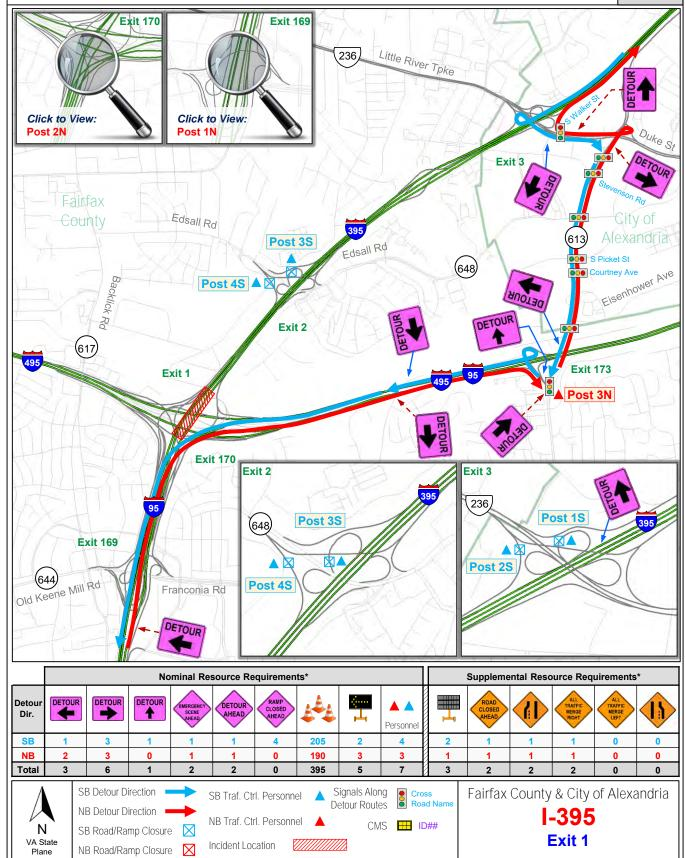






<sup>\*\*</sup> C = Coordinated; U = Uncoordinated; TBC = Time-Base Coordinated

Sheet 2 of 4















Incident Location

VA State

Plane

SB Road/Ramp Closure



Fairfax County & City of Alexandria

**I-395** 

Exit 1





NB Detour Direction

SB Detour Direction

NB Road/Ramp Closure

SB Road/Ramp Closure

Ν

VA State

Plane

Exit 170

NB Traf. Ctrl. Personnel

SB Traf. Ctrl. Personnel

Incident Location

Signals Along

**Detour Routes** 

CMS Ⅲ ID##

#### **I-495 EASTBOUND**

#### **I-495 WESTBOUND**

#### TRAFFIC CONTROL POSTS

#### 11011110 0011111011

Post 1E – Close ramp indicated on map Post 2E – Close ramp indicated on map

Post 3E – Facilitate left-turn traffic from Huntington Ave EB onto US 1 (Richmond Hwy) NB

#### **DETOUR ROUTING INSTRUCTIONS\*\*\***

- Take Exit 176A to Huntington Ave EB
- Continue along Huntington Ave for 1.0 mi.
- Turn LEFT onto US 1 (Richmond Hwy) NB
- Continue along US 1 (Richmond Hwy) for 0.3 mi.
- Take RIGHT Exit for the I-495 EB access ramp

#### \*\*\*DETOUR TRAFFIC USE C/D LANES IF POSSIBLE

#### **CHANGEABLE MESSAGE SIGNS\*\*\*\***

DMS TBD10; I-495 EB at MM 175.2

Page 1: I-495 EAST | CLOSED AHEAD | FOLLOW

**DETOUR** 

DMS TBD3

Page 1: I-495 EAST | CLOSED AT EX 176 | USE ALT

ROUTE

#### TRAFFIC CONTROL POSTS

Post 1W – Facilitate left-turn traffic from US 1 (Richmond Hwy) NB onto Rte 236 (Duke St) WB

#### **DETOUR ROUTING INSTRUCTIONS\*\*\***

- Take Exit 177B to US 1 (Richmond Hwy) NB
- Continue along US 1 (Richmond Hwy) for 0.5 mi.
- Take LEFT onto Rte 236 (Duke St) WB
- Continue along Rte 236 (Duke St) for 1.0 mi.
- Take RIGHT Exit for the Rte 241 (Telegraph Rd) SB access ramp
- Continue along Rte 241 (Telegraph Rd) for 0.4 mi.
- Take RIGHT Exit for the I-495 WB access ramp

#### \*\*\*DETOUR TRAFFIC USE C/D LANES IF POSSIBLE

#### **CHANGEABLE MESSAGE SIGNS\*\*\*\***

PCMS; I-495 WB 3.0 mi. prior to Exit 177 Page 1: I-495 W | CLOSED | AHEAD

Tage 1. 1-495 W | CLOSED | ATTEAL

Page 2: USE | ALT | ROUTE

MD SIGNS

3333; 3323; 3313

Page 1: I-95 SOUTH | CLOSED IN VA | AT EX 177 US 1

Page 2: USE | ALT | ROUTES

3331, 3332, 3328, 3318

Page 1: I-95 SOUTH | CLOSED IN VA | AT EX 177 US 1 Page 2: ALL TRAFFIC | USE LOCAL LANES | OR ALT

**ROUTES** 

Alexandria Police	Virginia State Police - Area Office 45	
Alexandria T&ES	Maryland SHA SOC	
McConnell PSTOC	DDOT TMC	









Intersection	Operated By	Control Type*	Operation Type**
Huntington Ave @ Metroview Pkwy	VDOT	Remote	TBC
Huntington Ave @ Biscayne Dr	VDOT	Remote	TBC
Huntington Ave @ US 1 (Richmond Hwy)	VDOT	Remote	TBC
US 1 (Richmond Hwy) @ Rte 629 (Fort Hunt Rd)	VDOT	Remote	TBC
US 1 (Richmond Hwy) @ Franklin St	VDOT	Remote	
US 1 (Richmond Hwy) @ Gibbon St	City of Alexandria	Remote	TBC
US 1 (Richmond Hwy) @ Wilkes St	City of Alexandria	Remote	TBC
Rte 236 (Duke St) @ Patrick St	City of Alexandria	Remote	TBC
Rte 236 (Duke St) @ Henry St	City of Alexandria	Remote	TBC
Rte 236 (Duke St) @ West St	City of Alexandria	Remote	TBC
Rte 236 (Duke St) @ Peyton St	City of Alexandria	Remote	TBC
Rte 236 (Duke St) @ Daingerfield Rd	City of Alexandria	Remote	TBC
Rte 236 (Duke St) @ Holland Ln	City of Alexandria	Remote	TBC
Rte 236 (Duke St) @ Reinekers Ln	City of Alexandria	Remote	TBC
Rte 236 (Duke St) @ John Carlyle St	City of Alexandria	Remote	TBC
Rte 236 (Duke St) @ Dulany St	City of Alexandria	Remote	TBC
Rte 236 (Duke St) @ Callahan Dr	City of Alexandria	Remote	TBC
Rte 236 (Duke St) @ Dove St	City of Alexandria	Remote	TBC

<sup>\*</sup> Control Type: Remote or On-Site

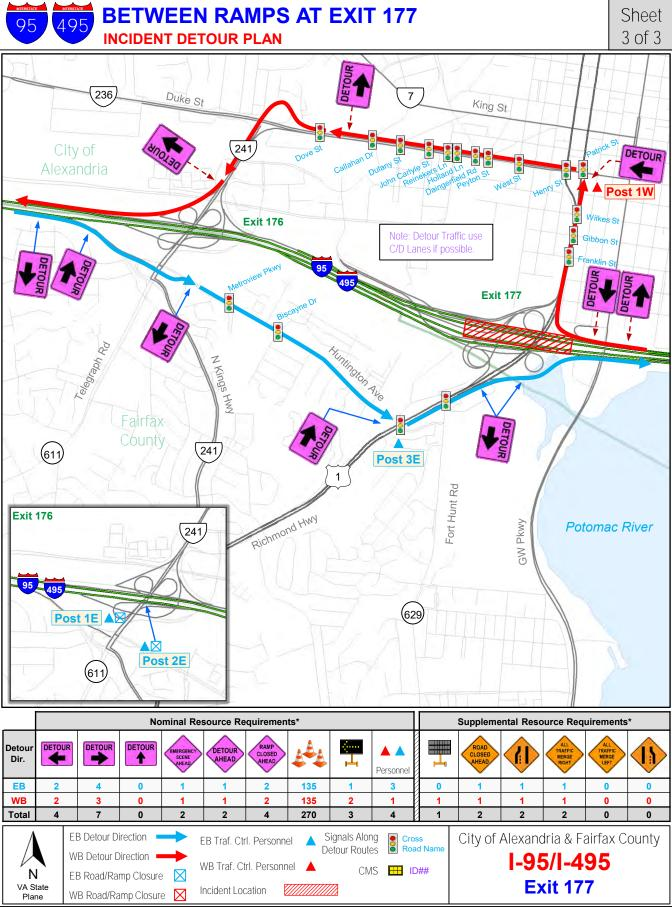








<sup>\*\*</sup> C = Coordinated; U = Uncoordinated; TBC = Time-Base Coordinated









#### **I-495 EASTBOUND**

#### **I-495 WESTBOUND**

TRAFFIC CONTROL POSTS

#### TRAFFIC CONTROL POSTS

# Post 1E – Close ramp indicated on map

Post 2E – Close ramp indicated on map

Post 3E – Facilitate left-turn traffic from Huntington Ave EB onto US 1 (Richmond Hwy) NB

# DETOUR ROUTING INSTRUCTIONS

DETOOK ROOTING INOTROCTIONS

Post 1W - Close ramp indicated on map

Post 2W - Close ramp indicated on map

• Continue along US 1 (Richmond Hwy) for 0.6 mi.

Take Exit 177A to US 1 (Richmond Hwy) SB

- Take RIGHT onto Huntington Ave WB
- Continue along Huntington Ave for 1.1 mi.
- Take RIGHT onto Rte 611 (Telegraph Rd) NB
- Continue along Rte 611 (Telegraph Rd) for 0.2 mi.
- Take RIGHT Exit for the I-495 WB access ramp

#### **DETOUR ROUTING INSTRUCTIONS**

- Take Exit 176A to Huntington Ave EB
- Continue along Huntington Ave for 1.0 mi.
- Turn LEFT onto US 1 (Richmond Hwy) NB
- Continue along US 1 (Richmond Hwy) for 0.3 mi.
- Take RIGHT Exit for the I-495 EB access ramp

#### **CHANGEABLE MESSAGE SIGNS\*\*\*\***

DMS TBD10; I-495 EB at MM 175.2

Page 1: I-495 EAST | CLOSED AHEAD | FOLLOW

**DETOUR** 

DMS TBD3

Page 1: I-495 EAST | CLOSED AT EX 176 | USE ALT

**ROUTE** 

#### CHANGEABLE MESSAGE SIGNS\*\*\*\*

PCMS; I-495 WB 3.0 mi. prior to Exit 177 Page 1: I-495 W | CLOSED | AHEAD

Page 2: USE | ALT | ROUTE

MD SIGNS

3333: 3323: 3313

Page 1: I-95 SOUTH | CLOSED IN VA | AT EX 177 US 1

Page 2: USE | ALT | ROUTES

3331, 3332, 3328, 3318

Page 1: I-95 SOUTH | CLOSED IN VA | AT EX 177 US 1 Page 2: ALL TRAFFIC | USE LOCAL LANES | OR ALT

**ROUTES** 

#### **COORDINATING AGENCIES**

Alexandria Police	Virginia State Police - Area Office 45	
Alexandria T&ES	Maryland SHA SOC	
McConnell PSTOC	DDOT TMC	

Intersection	Operated By	Control Type*	Operation Type**
Huntington Ave @ Rte 611 (Telegraph Rd)	VDOT	Remote	TBC
Huntington Ave @ Metroview Pkwy	VDOT	Remote	TBC
Huntington Ave @ Biscayne Dr	VDOT	Remote	TBC
Huntington Ave @ US 1 (Richmond Hwy)	VDOT	Remote	TBC
US 1 (Richmond Hwy) @ Rte 629 (Fort Hunt Rd)	VDOT	Remote	TBC

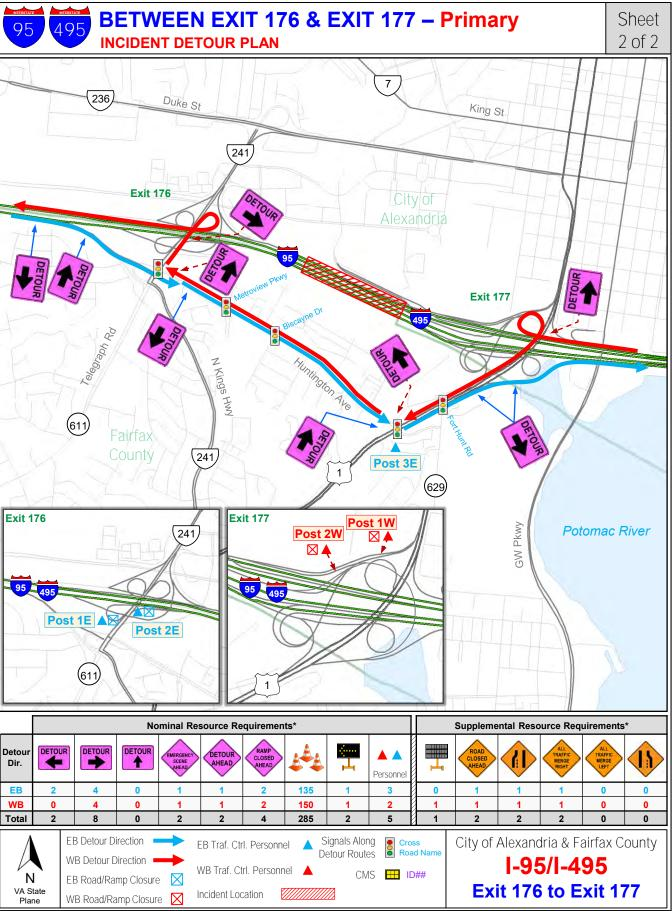
<sup>\*</sup> Control Type: Remote or On-Site







<sup>\*\*</sup> C = Coordinated; U = Uncoordinated; TBC = Time-Base Coordinated









#### **I-495 EASTBOUND**

#### TRAFFIC CONTROL POSTS

Post 1E – Close ramp indicated on map

Post 2E - Close ramp indicated on map

#### **DETOUR ROUTING INSTRUCTIONS**

- Take Exit 176A to Rte 241 (Telegraph Rd) NB
- Continue along Rte 241 (Telegraph Rd) for 0.2 mi.
- Take RIGHT Exit for the Rte 236 (Duke St) EB access ramp
- Continue along Rte 236 (Duke St) for 1.0 mi.
- Take RIGHT Exit for the US 1 (Richmond Hwy) SB access ramp
- Continue along US 1 (Richmond Hwy) for 0.3 mi.
- Take RIGHT Exit for the I-495 EB access ramp

#### **CHANGEABLE MESSAGE SIGNS\*\*\*\***

DMS TBD10; I-495 EB at MM 175.2

Page 1: I-495 EAST | CLOSED AHEAD | FOLLOW

DETOUR

DMS TBD3

Page 1: I-495 EAST | CLOSED AT EX 176 | USE ALT

**ROUTE** 

#### **I-495 WESTBOUND**

Post 1W – Close ramp indicated on map

TRAFFIC CONTROL POSTS

Post 2W – Close ramp indicated on map

Post 3W – Facilitate left-turn traffic from US 1 (Richmond Hwy) NB onto Rte 236 (Duke St) WB

#### **DETOUR ROUTING INSTRUCTIONS**

- Take Exit 177B to US 1 (Richmond Hwy) NB
- Continue along US 1 (Richmond Hwy) for 0.5 mi.
- Take LEFT onto Rte 236 (Duke St) WB
- Continue along Rte 236 (Duke St) for 1.0 mi.
- Take RIGHT Exit for the Rte 241 (Telegraph Rd) SB access ramp
- Continue along Rte 241 (Telegraph Rd) for 0.4 mi.
- Take RIGHT Exit for the I-495 WB access ramp

#### CHANGEABLE MESSAGE SIGNS\*\*\*\*

PCMS; I-495 WB 3.0 mi. prior to Exit 177

Page 1: I-495 W | CLOSED | AHEAD

Page 2: USE | ALT | ROUTE

MD SIGNS

3333; 3323; 3313

Page 1: I-95 SOUTH | CLOSED IN VA | AT EX 177 US 1

Page 2: USE | ALT | ROUTES

3331, 3332, 3328, 3318

Page 1: I-95 SOUTH | CLOSED IN VA | AT EX 177 US 1

Page 2: ALL TRAFFIC | USE LOCAL LANES | OR ALT

**ROUTES** 

	Alexandria Police	Virginia State Police - Area Office 45	
l	Alexandria T&ES	Maryland SHA SOC	
١	McConnell PSTOC	DDOT TMC	









Sheet 2 of 3

Intersection	Operated By	Control Type*	Operation Type**
US 1 (Richmond Hwy) @ Franklin St	VDOT	Remote	
US 1 (Richmond Hwy) @ Gibbon St	City of Alexandria	Remote	TBC
US 1 (Richmond Hwy) @ Wilkes St	City of Alexandria	Remote	TBC
Rte 236 (Duke St) @ Patrick St	City of Alexandria	Remote	TBC
Rte 236 (Duke St) @ Henry St	City of Alexandria	Remote	TBC
Rte 236 (Duke St) @ West St	City of Alexandria	Remote	TBC
Rte 236 (Duke St) @ Peyton St	City of Alexandria	Remote	TBC
Rte 236 (Duke St) @ Daingerfield Rd	City of Alexandria	Remote	TBC
Rte 236 (Duke St) @ Holland Ln	City of Alexandria	Remote	TBC
Rte 236 (Duke St) @ Reinekers Ln	City of Alexandria	Remote	TBC
Rte 236 (Duke St) @ John Carlyle St	City of Alexandria	Remote	TBC
Rte 236 (Duke St) @ Dulany St	City of Alexandria	Remote	TBC
Rte 236 (Duke St) @ Callahan Dr	City of Alexandria	Remote	TBC
Rte 236 (Duke St) @ Dove St	City of Alexandria	Remote	TBC

<sup>\*</sup> Control Type: Remote or On-Site

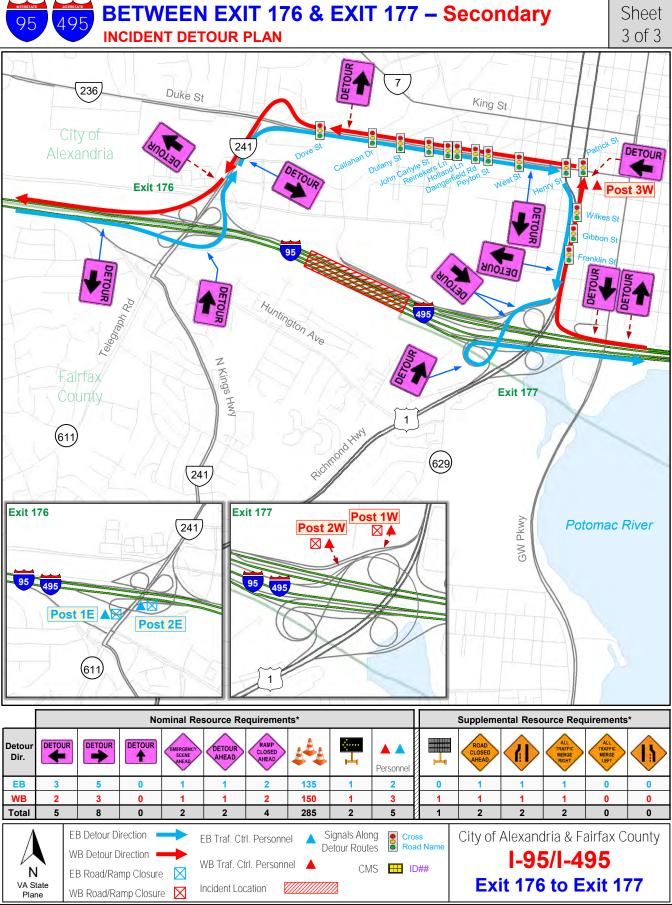








<sup>\*\*</sup> C = Coordinated; U = Uncoordinated; TBC = Time-Base Coordinated









# **I-495 EASTBOUND**

#### **I-495 WESTBOUND**

#### TRAFFIC CONTROL POSTS TRAFFIC CONTROL POSTS

Post 1E - Facilitate left-turn traffic from Huntington Ave EB onto US 1 (Richmond Hwy) NB

Post 2W - Close ramp indicated on map Post 3W - Facilitate left-turn traffic from US 1 (Richmond Hwy) NB onto Rte 236 (Duke St) WB

#### **DETOUR ROUTING INSTRUCTIONS\*\*\***

#### **DETOUR ROUTING INSTRUCTIONS\*\*\***

Post 1W – Close ramp indicated on map

• Take Exit 176A to Huntington Ave EB

- Take Exit 177B to US 1 (Richmond Hwy) NB
- Continue along Huntington Ave for 1.0 mi.
- Continue along US 1 (Richmond Hwy) for 0.5 mi.
- Turn LEFT onto US 1 (Richmond Hwy) NB • Continue along US 1 (Richmond Hwy) for 0.3 mi.
- Take LEFT onto Rte 236 (Duke St) WB • Continue along Rte 236 (Duke St) for 1.0 mi.
- Take RIGHT Exit for the I-495 EB access ramp
- Take RIGHT Exit for the Rte 241 (Telegraph Rd) SB access ramp
- Continue along Rte 241 (Telegraph Rd) for 0.4 mi.
- Take RIGHT Exit for the I-495 WB access ramp

#### \*\*\*DETOUR TRAFFIC USE C/D LANES IF POSSIBLE

# \*\*\*DETOUR TRAFFIC USE C/D LANES IF POSSIBLE

#### **CHANGEABLE MESSAGE SIGNS\*\*\*\***

#### DMS TBD10: I-495 EB at MM 175.2

Page 1: I-495 EAST | CLOSED AHEAD | FOLLOW **DETOUR** 

DMS TBD3

Page 1: I-495 EAST | CLOSED AT EX 176 | USE ALT **ROUTE** 

# CHANGEABLE MESSAGE SIGNS\*\*\*\*

PCMS: I-495 WB 3.0 mi, prior to Exit 177 Page 1: I-495 W | CLOSED | AHEAD

Page 2: USE | ALT | ROUTE

MD SIGNS

3333; 3323; 3313

Page 1: I-95 SOUTH | CLOSED IN VA | AT EX 177 US 1

Page 2: USE | ALT | ROUTES

3331, 3332, 3328, 3318

Page 1: I-95 SOUTH | CLOSED IN VA | AT EX 177 US 1 Page 2: ALL TRAFFIC | USE LOCAL LANES | OR ALT

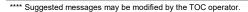
ROUTES

Alexandria Police	Virginia State Police - Area Office 45	
Alexandria T&ES	Maryland SHA SOC	
McConnell PSTOC	DDOT TMC	









Intersection	Operated By	Control Type*	Operation Type**
Huntington Ave @ Metroview Pkwy	VDOT	Remote	TBC
Huntington Ave @ Biscayne Dr	VDOT	Remote	TBC
Huntington Ave @ US 1 (Richmond Hwy)	VDOT	Remote	TBC
US 1 (Richmond Hwy) @ Rte 629 (Fort Hunt Rd)	VDOT	Remote	TBC
US 1 (Richmond Hwy) @ Franklin St	VDOT	Remote	
US 1 (Richmond Hwy) @ Gibbon St	City of Alexandria	Remote	TBC
US 1 (Richmond Hwy) @ Wilkes St	City of Alexandria	Remote	TBC
Rte 236 (Duke St) @ Patrick St	City of Alexandria	Remote	TBC
Rte 236 (Duke St) @ Henry St	City of Alexandria	Remote	TBC
Rte 236 (Duke St) @ West St	City of Alexandria	Remote	TBC
Rte 236 (Duke St) @ Peyton St	City of Alexandria	Remote	TBC
Rte 236 (Duke St) @ Daingerfield Rd	City of Alexandria	Remote	TBC
Rte 236 (Duke St) @ Holland Ln	City of Alexandria	Remote	TBC
Rte 236 (Duke St) @ Reinekers Ln	City of Alexandria	Remote	TBC
Rte 236 (Duke St) @ John Carlyle St	City of Alexandria	Remote	TBC
Rte 236 (Duke St) @ Dulany St	City of Alexandria	Remote	TBC
Rte 236 (Duke St) @ Callahan Dr	City of Alexandria	Remote	TBC
Rte 236 (Duke St) @ Dove St	City of Alexandria	Remote	TBC

<sup>\*</sup> Control Type: Remote or On-Site

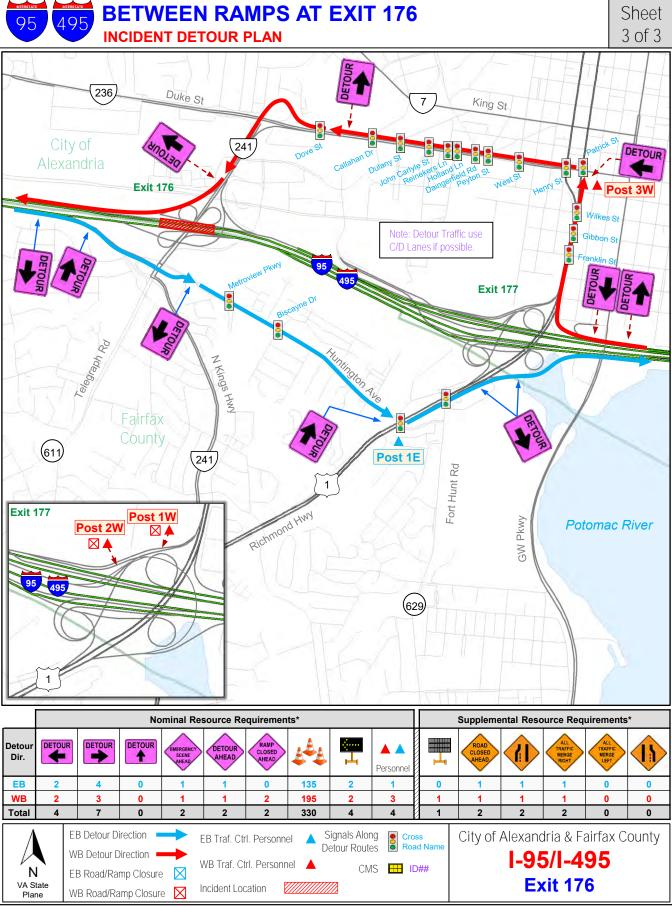








<sup>\*\*</sup> C = Coordinated; U = Uncoordinated; TBC = Time-Base Coordinated









#### **I-495 EASTBOUND**

#### TRAFFIC CONTROL POSTS

Post 1E – Close ramp indicated on map / Facilitate left-turn traffic from I-495 EB ramp onto Eisenhower Ave Connector NB

Post 2E – Facilitate left-turn traffic from Eisenhower Ave EB onto Stovall St NB

Post 3E – Facilitate left-turn traffic from Stovall St NB onto Mill Rd WB

Post 4E – Facilitate left-turn traffic from Mill Rd WB onto Rte 611 (Telegraph Rd) SB

#### **DETOUR ROUTING INSTRUCTIONS**

- Take Exit 174 to Eisenhower Ave Connector
- Turn LEFT onto Eisenhower Ave Connector NB
- Continue along Eisenhower Ave Connector for 0.2 mi.
- Turn RIGHT onto Eisenhower Ave EB
- Continue along Eisenhower Ave for 2.2 mi.
- Turn LEFT onto Stovall St NB
- Continue along Stovall St for 0.2 mi.
- Turn LEFT onto Mill Rd WB
- Continue along Mill Rd for 0.2 mi.
- Turn LEFT onto Rte 611 (Telegraph Rd) SB
- Continue along Rte 611 (Telegraph Rd) for 0.3 mi.
- Take RIGHT Exit for the I-495 EB access ramp

#### **CHANGEABLE MESSAGE SIGNS\*\*\*\***

DMS TBD3; I-495 EB at MM 174.0

Page 1: I-495 EAST | CLOSED AHEAD | FOLLOW DETOUR

PCMS; I-495 EB 3.0 mi. prior to Exit 174 Page 1: I-495 E | CLOSED | AHEAD

Page 2: USE | ALT | ROUTE

#### **I-495 WESTBOUND**

#### TRAFFIC CONTROL POSTS

Post 1W – Close ramp indicated on map

Post 2W - Close ramp indicated on map

Post 3W – Close ramp indicated on map

Post 4W – Facilitate left-turn traffic from Eisenhower Ave WB onto Eisenhower Ave Connector SB

#### **DETOUR ROUTING INSTRUCTIONS**

- Take Exit 176B to Pershing Ave
- Turn RIGHT onto Pershing Ave EB
- Continue along Pershing Ave for 0.1 mi.
- Turn RIGHT onto Stovall St SB
- · Continue along Stovall St for 0.1 mi.
- Turn RIGHT onto Eisenhower Ave WB
- Continue along Eisenhower Ave for 2.2 mi.
- Turn LEFT onto Eisenhower Ave Connector SB
- Continue along Eisenhower Ave Connector for 0.1 mi.
- Take RIGHT Exit for the I-495 WB access ramp

#### CHANGEABLE MESSAGE SIGNS\*\*\*\*

DMS 3020; I-495 WB at MM 176.4

Page 1: I-495 WEST | CLOSED AHEAD | FOLLOW

DETOUR

DMS 3050; DMS 3060

Page 1: I-495 W | CLOSED | AT EX 176 | TELEGRAPH

ΚD

Page 2: USE | ALT | ROUTE

MD SIGNS

3333; 3323; 3313

Page 1: I-95 S CLOSED IN VA | AT EX 176 |

**TELEGRAPH RD** 

Page 2: USE | ALT | ROUTES

3331, 3332, 3328, 3318

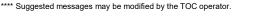
Page 1: I-95 S CLOSED IN VA | AT EX 176 |

**TELEGRAPH RD** 

Page 2: ALL TRAFFIC | USE LOCAL LANES | OR ALT

ROUTES

Alexandria Police	Virginia State Police - Area Office 45	
Alexandria T&ES	Maryland SHA SOC	
McConnell PSTOC	DDOT TMC	











Sheet 2 of 4

Intersection	Operated By	Control Type*	Operation Type**
Eisenhower Ave Connector @ I-495 Exit Ramp	City of Alexandria	On-site	U
Eisenhower Ave Connector @ Eisenhower Ave	City of Alexandria	On-site	U
Eisenhower Ave @ Cameron Parke Ct	City of Alexandria	On-site	U
Eisenhower Ave @ Bluestone Rd	City of Alexandria	On-site	U
Eisenhower Ave @ Mill Rd	City of Alexandria	Remote	TBC
Eisenhower Ave @ Stovall St	City of Alexandria	On-site	U
Stovall St @ Pershing Ave	City of Alexandria	Remote	TBC
Stovall St @ Mill Rd	City of Alexandria	On-site	U

<sup>\*</sup> Control Type: Remote or On-Site

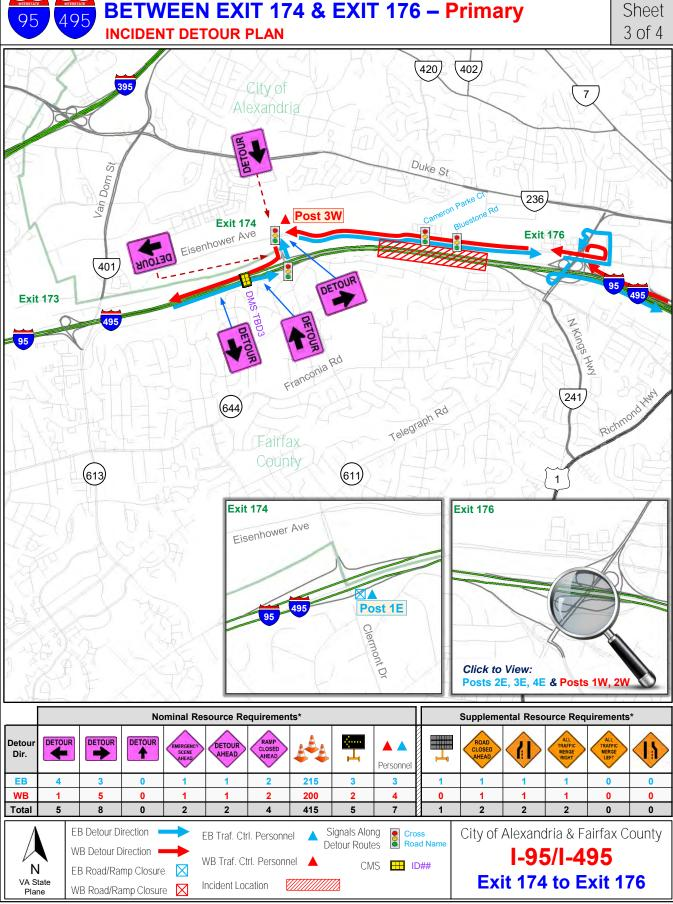








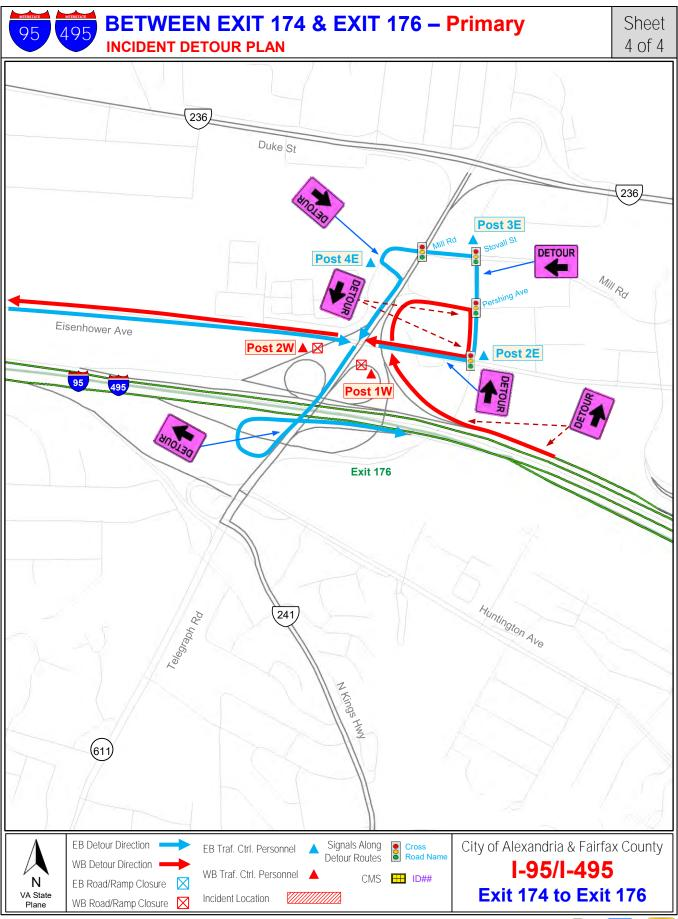
<sup>\*\*</sup> C = Coordinated; U = Uncoordinated; TBC = Time-Base Coordinated

















#### **I-495 EASTBOUND**

#### TRAFFIC CONTROL POSTS

Post 1E – Close ramp indicated on map

Post 2E – Facilitate left-turn traffic from Rte 613 (Van Dorn St) SB onto Rte 644 (Franconia Rd) WB

Post 3E – Facilitate left-turn traffic from Rte 644 (Franconia Rd) WB onto Rte 611 (Telegraph Rd) NB

#### **DETOUR ROUTING INSTRUCTIONS**

- Take Exit 173 to Rte 613 (Van Dorn St)
- Turn RIGHT onto Rte 613 (Van Dorn St) SB
- Continue along Rte 613 (Van Dorn St) for 0.7 mi.
- Turn LEFT onto Rte 644 (Franconia Rd) WB
- Continue along Rte 644 (Franconia Rd) for 3.0 mi.
- Turn LEFT onto Rte 611 (Telegraph Rd) NB
- Continue along Rte 611 (Telegraph Rd) for 0.6 mi.
- Take RIGHT Exit for the I-495 EB access ramp

#### CHANGEABLE MESSAGE SIGNS\*\*\*\*

PCMS; I-495 EB 1.0 mi. prior to Exit 173 Page 1: I-495 E | CLOSED | AHEAD Page 2: FOLLOW | DETOUR

PCMS; I-495 EB 3.0 mi. prior to Exit 173

Page 1: I-495 E | CLOSED | AHEAD

Page 2: USE | ALT | ROUTE

#### **I-495 WESTBOUND**

#### TRAFFIC CONTROL POSTS

Post 1W – Close ramp indicated on map

Post 2W - Close ramp indicated on map

Post 3W – Facilitate left-turn traffic from Rte 613 (Van Dorn St) NB onto I-495 WB ramp

#### **DETOUR ROUTING INSTRUCTIONS**

- Take Exit 176A to Rte 611 (Telegraph Rd) SB
- Continue along Rte 611 (Telegraph Rd) for 0.7 mi.
- Turn RIGHT onto Rte 644 (Franconia Rd) WB
- Continue along Rte 644 (Franconia Rd) for 3.0 mi.
- Turn RIGHT onto Rte 613 (Van Dorn St) NB
- Continue along Rte 613 (Van Dorn St) for 0.7 mi.
- Take LEFT Exit for the I-495 WB access ramp

#### CHANGEABLE MESSAGE SIGNS\*\*\*\*

DMS 3020; I-495 WB at MM 176.4

Page 1: I-495 WEST | CLOSED AHEAD | FOLLOW DETOUR

DMS 3050; DMS 3060

Page 1: I-495 W | CLOSED | AT EX 176 | TELEGRAPH

ΚD

Page 2: USE | ALT | ROUTE

MD SIGNS

3333; 3323; 3313

Page 1: I-95 S CLOSED IN VA | AT EX 176 |

TELEGRAPH RD

Page 2: USE | ALT | ROUTES

3331, 3332, 3328, 3318

Page 1: I-95 S CLOSED IN VA | AT EX 176 |

TELEGRAPH RD

Page 2: ALL TRAFFIC | USE LOCAL LANES | OR ALT

**ROUTES** 

ı			
	Alexandria Police	Virginia State Police - Area Office 45	
	Alexandria T&ES	Maryland SHA SOC	
ı	McConnell PSTOC	DDOT TMC	









Intersection	Operated By	Control Type*	Operation Type**
Rte 613 (Van Dorn St) @ I-495 Exit Ramp	VDOT	Remote	
Rte 613 (Van Dorn St) @ Oakwood Rd	VDOT	Remote	TBC
Rte 613 (Van Dorn St) @ Crown Royal Dr	VDOT	Remote	TBC
Rte 613 (Van Dorn St) @ Chrysanthemum Dr	VDOT	Remote	TBC
Rte 613 (Van Dorn St) @ Rte 644 (Franconia Rd)	VDOT	Remote	TBC
Rte 644 (Franconia Rd) @ Wellington Commons Dr	VDOT	Remote	
Rte 644 (Franconia Rd) @ Rose Hill Dr	VDOT	Remote	U
Rte 644 (Franconia Rd) @ Rte 611 (Telegraph Rd)	VDOT	Remote	TBC
Rte 611 (Telegraph Rd) @ Farmington Dr	VDOT	Remote	TBC
Rte 611 (Telegraph Rd) @ Rte 241 (N Kings Hwy)	VDOT	Remote	TBC
Rte 611 (Telegraph Rd) @ Huntington Ave	VDOT	Remote	TBC

<sup>\*</sup> Control Type: Remote or On-Site

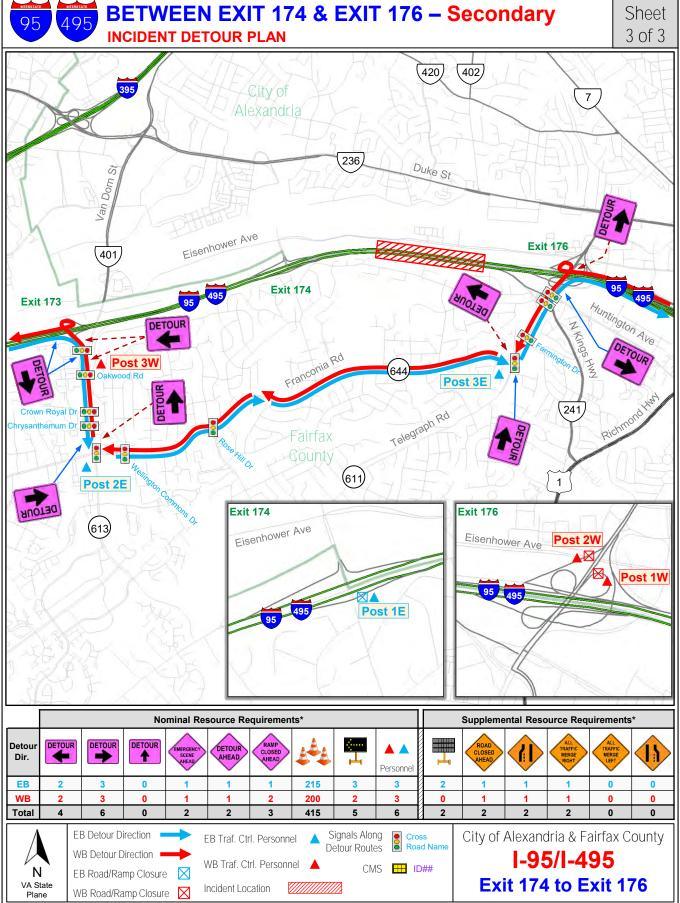








<sup>\*\*</sup> C = Coordinated; U = Uncoordinated; TBC = Time-Base Coordinated









#### **I-495 EASTBOUND**

#### TRAFFIC CONTROL POSTS

Post 1E – Facilitate thru traffic from I-495 EB off-ramp onto the I-495 EB on-ramp

#### **DETOUR ROUTING INSTRUCTIONS**

- Take Exit 174 to Eisenhower Ave Connector
- Continue STRAIGHT to the exit for the I-495 EB access ramp

#### CHANGEABLE MESSAGE SIGNS\*\*\*\*

DMS TBD3; I-495 EB at MM 174.0

Page 1: I-495 EAST | CLOSED AHEAD | FOLLOW

DETOUR

PCMS; I-495 EB 3.0 mi. prior to Exit 174 Page 1: I-495 E | CLOSED | AHEAD

Page 2: USE | ALT | ROUTE

#### **I-495 WESTBOUND**

#### TRAFFIC CONTROL POSTS

Post 1W – Facilitate left-turn traffic from Eisenhower Ave Connector NB onto Eisenhower Ave WB Post 2W – Facilitate left-turn traffic from Eisenhower Ave WB onto Rte 401 (Van Dorn St) SB

#### **DETOUR ROUTING INSTRUCTIONS**

- Take Exit 174 to Eisenhower Ave Connector NB
- Continue along Eisenhower Ave Connector for 0.1 mi.
- Take LEFT onto Eisenhower Ave WB
- Continue along Eisenhower Ave for 1.2 mi.
- Take LEFT onto Rte 401 (Van Dorn St) SB
- Continue along Rte 401 (Van Dorn St) for 0.4 mi.
- Take RIGHT exit for the I-495 WB access ramp

#### CHANGEABLE MESSAGE SIGNS\*\*\*\*

PCMS; I-495 WB 1.0 mi. prior to Exit 174 Page 1: I-495 W | CLOSED | AHEAD

Page 2: FOLLOW | DETOUR

DMS 3020

Page 1: I-495 WEST | CLOSED AHEAD | USE ALT

ROUTE

DMS 3050; DMS 3060

Page 1: I-495 SOUTH | CLOSED | AT EX 174 |

**EISENHOWER AVE** 

Page 2: USE | ALT | ROUTE

MD SIGNS

3333; 3323; 3313, 3331, 3332, 3328, 3318 Page 1: I-95 S CLOSED IN VA | AT EX 174 |

EISENHOWER AVE
Page 2: USE | ALT | ROUTES

#### **COORDINATING AGENCIES**

ı	Alexandria Police	Virginia State Police - Area Office 45	
ı	Alexandria i olice	Vilginia State i Olice - Area Office 45	
l	Alexandria T&ES	Maryland SHA SOC	
ı	McConnell PSTOC	DDOT TMC	

Intersection	Operated By	Control Type*	Operation Type**
Rte 613 (Van Dorn St) @ I-495 Exit Ramp	VDOT	Remote	TBC
Rte 401 (Van Dorn St) @ Eisenhower Ave	City of Alexandria	Remote	TBC
Eisenhower Ave @ Metro Rd	City of Alexandria	Remote	TBC
Eisenhower Ave @ Eisenhower Ave Connector	City of Alexandria	On-site	U
Eisenhower Ave Connector @ I-495 Exit Ramp			

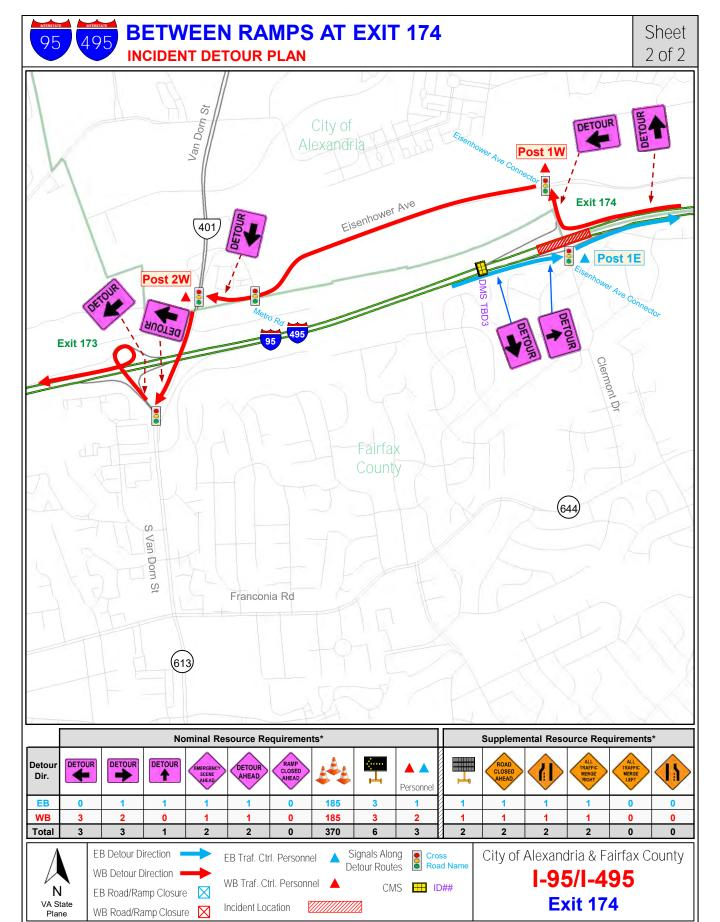
<sup>\*</sup> Control Type: Remote or On-Site

<sup>\*\*</sup> C = Coordinated; U = Uncoordinated; TBC = Time-Base Coordinated















#### **I-495 EASTBOUND**

#### TRAFFIC CONTROL POSTS

Post 1E – Close ramp indicated on map

Post 2E - Close ramp indicated on map

Post 3E – Facilitate left-turn traffic from I-495 EB ramp onto Rte 613 (Van Dorn St) NB

Post 4E – Facilitate left-turn traffic from Eisenhower Ave Connector SB onto I-495 EB ramp

#### **DETOUR ROUTING INSTRUCTIONS**

- Take Exit 173 to Rte 613 (Van Dorn St)
- Turn RIGHT onto Rte 613 (Van Dorn St) NB
- Continue along Rte 613 (Van Dorn St) for 0.4 mi.
- Turn RIGHT onto Eisenhower Ave EB
- Continue along Eisenhower Ave for 1.2 mi.
- Turn RIGHT onto Eisenhower Ave Connector SB
- Continue along Eisenhower Ave Connector for 0.2 mi.
- Take LEFT Exit for the I-495 EB access ramp

#### **CHANGEABLE MESSAGE SIGNS\*\*\*\***

PCMS; I-495 EB 3.0 mi. prior to Exit 173 Page 1: I-495 E | CLOSED | AHEAD

Page 2: USE | ALT | ROUTE

DMS 2060

Page 1: I-495 E | CLOSED | AHEAD

Page 2: FOLLOW | DETOUR

#### **I-495 WESTBOUND**

#### TRAFFIC CONTROL POSTS

Post 1W – Close ramp indicated on map

Post 2W – Facilitate left-turn traffic from Eisenhower Ave Connector NB onto Eisenhower Ave WB

Post 3W – Facilitate left-turn traffic from Eisenhower Ave WB onto Rte 401 (Van Dorn St) SB

#### **DETOUR ROUTING INSTRUCTIONS**

- Take Exit 174 to Eisenhower Ave Connector NB
- Continue along Eisenhower Ave Connector for 0.1 mi.
- Take LEFT onto Eisenhower Ave WB
- Continue along Eisenhower Ave for 1.2 mi.
- Take LEFT onto Rte 401 (Van Dorn St) SB
- Continue along Rte 401 (Van Dorn St) for 0.4 mi.
- Take RIGHT Exit for the I-495 WB access ramp

#### CHANGEABLE MESSAGE SIGNS\*\*\*\*

PCMS; I-495 WB 1.0 mi. prior to Exit 174

Page 1: I-495 W | CLOSED | AHEAD

Page 2: FOLLOW | DETOUR

DMS 3020

Page 1: I-495 WEST | CLOSED AHEAD | USE ALT

ROUTE

DMS 3050; DMS 3060

Page 1: I-495 SOUTH | CLOSED | AT EX 174 |

**EISENHOWER AVE** 

Page 2: USE | ALT | ROUTE

MD SIGNS

3333; 3323; 3313, 3331, 3332, 3328, 3318

Page 1: I-95 S CLOSED IN VA | AT EX 174 |

**EISENHOWER AVE** 

Page 2: USE | ALT | ROUTES









Sheet 2 of 3

# **COORDINATING AGENCIES**

Alexandria Police	Virginia State Police - Area Office 45	
Alexandria T&ES	Maryland SHA SOC	
McConnell PSTOC	DDOT TMC	

Intersection	Operated By	Control Type*	Operation Type**
Rte 613 (Van Dorn St) @ I-495 Exit Ramp	VDOT	Remote	TBC
Rte 401 (Van Dorn St) @ Eisenhower Ave	City of Alexandria	Remote	TBC
Eisenhower Ave @ Metro Rd	City of Alexandria	Remote	TBC
Eisenhower Ave @ Eisenhower Ave Connector	City of Alexandria	On-site	U
Eisenhower Ave Connector @ I-495 Exit Ramp	City of Alexandria	Remote	TBC

<sup>\*</sup> Control Type: Remote or On-Site

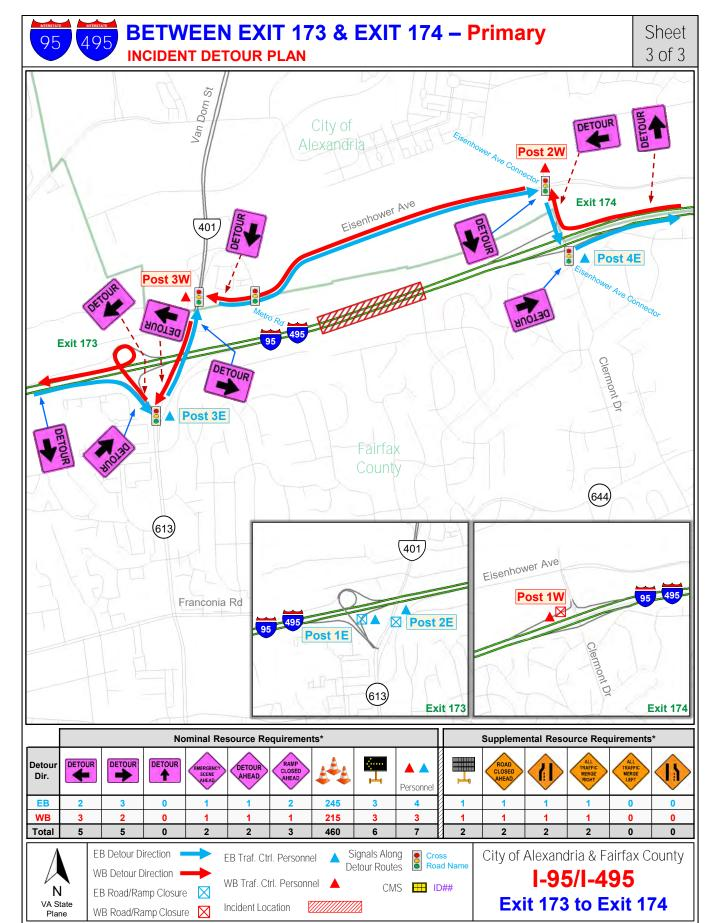








<sup>\*\*</sup> C = Coordinated; U = Uncoordinated; TBC = Time-Base Coordinated









#### **I-495 EASTBOUND**

#### TRAFFIC CONTROL POSTS

Post 1E – Close ramp indicated on map

Post 2E – Facilitate left-turn traffic from Rte 613 (Van Dorn St) SB onto Rte 644 (Franconia Rd) WB

Post 3E – Facilitate left-turn traffic from Rte 644 (Franconia Rd) WB onto Rte 611 (Telegraph Rd) NB

#### **DETOUR ROUTING INSTRUCTIONS**

- Take Exit 173 to Rte 613 (Van Dorn St)
- Turn RIGHT onto Rte 613 (Van Dorn St) SB
- Continue along Rte 613 (Van Dorn St) for 0.7 mi.
- Turn LEFT onto Rte 644 (Franconia Rd) WB
- Continue along Rte 644 (Franconia Rd) for 3.0 mi.
- Turn LEFT onto Rte 611 (Telegraph Rd) NB
- Continue along Rte 611 (Telegraph Rd) for 0.6 mi.
- Take RIGHT Exit for the I-495 EB access ramp

#### CHANGEABLE MESSAGE SIGNS\*\*\*\*

PCMS; I-495 EB 1.0 mi. prior to Exit 173 Page 1: I-495 E | CLOSED | AHEAD

Page 2: FOLLOW | DETOUR

PCMS; I-495 EB 3.0 mi. prior to Exit 173 Page 1: I-495 E | CLOSED | AHEAD

Page 2: USE | ALT | ROUTE

#### **I-495 WESTBOUND**

TRAFFIC CONTROL POSTS

Post 1W – Close ramp indicated on map

Post 2W - Close ramp indicated on map

Post 3W – Facilitate left-turn traffic from Rte 613 (Van Dorn St) NB onto I-495 WB ramp

#### **DETOUR ROUTING INSTRUCTIONS**

- Take Exit 176A to Rte 611 (Telegraph Rd) SB
- Continue along Rte 611 (Telegraph Rd) for 0.7 mi.
- Turn RIGHT onto Rte 644 (Franconia Rd) WB
- Continue along Rte 644 (Franconia Rd) for 3.0 mi.
- Turn RIGHT onto Rte 613 (Van Dorn St) NB
- Continue along Rte 613 (Van Dorn St) for 0.7 mi.
- Take LEFT Exit for the I-495 WB access ramp

#### CHANGEABLE MESSAGE SIGNS\*\*\*\*

DMS 3020; I-495 WB at MM 176.4

Page 1: I-495 WEST | CLOSED AHEAD | FOLLOW DETOUR

PCMS; I-495 WB 3.0 mi. prior to Exit 176 Page 1: I-495 W | CLOSED | AHEAD

Page 2: USE | ALT | ROUTE

DMS 3050; DMS 3060

Page 1: I-95 SOUTH | CLOSED | AT EX 176 |

TELEGRAPH RD

Page 2: USE | ALT | ROUTE

MD SIGNS

3333; 3323; 3313

Page 1: I-95 S CLOSED IN VA | AT EX 176 |

TELEGRAPH RD

Page 2: USE | ALT | ROUTES

3331, 3332, 3328, 3318

Page 1: I-95 S CLOSED IN VA | AT EX 176 |

**TELEGRAPH RD** 

Page 2: ALL TRAFFIC | USE LOCAL LANES | OR ALT

**ROUTES** 

Alexandria Police	Virginia State Police - Area Office 45	
Alexandria T&ES	Maryland SHA SOC	
McConnell PSTOC	DDOT TMC	









Sheet 2 of 3

Intersection	Operated By	Control Type*	Operation Type**
Rte 613 (Van Dorn St) @ I-495 Exit Ramp	VDOT	Remote	
Rte 613 (Van Dorn St) @ Oakwood Rd	VDOT	Remote	TBC
Rte 613 (Van Dorn St) @ Crown Royal Dr	VDOT	Remote	TBC
Rte 613 (Van Dorn St) @ Chrysanthemum Dr	VDOT	Remote	TBC
Rte 613 (Van Dorn St) @ Rte 644 (Franconia Rd)	VDOT	Remote	TBC
Rte 644 (Franconia Rd) @ Wellington Commons Dr	VDOT	Remote	
Rte 644 (Franconia Rd) @ Rose Hill Dr	VDOT	Remote	U
Rte 644 (Franconia Rd) @ Rte 611 (Telegraph Rd)	VDOT	Remote	TBC
Rte 611 (Telegraph Rd) @ Farmington Dr	VDOT	Remote	TBC
Rte 611 (Telegraph Rd) @ Rte 241 (N Kings Hwy)	VDOT	Remote	TBC
Rte 611 (Telegraph Rd) @ Huntington Ave	VDOT	Remote	TBC

<sup>\*</sup> Control Type: Remote or On-Site

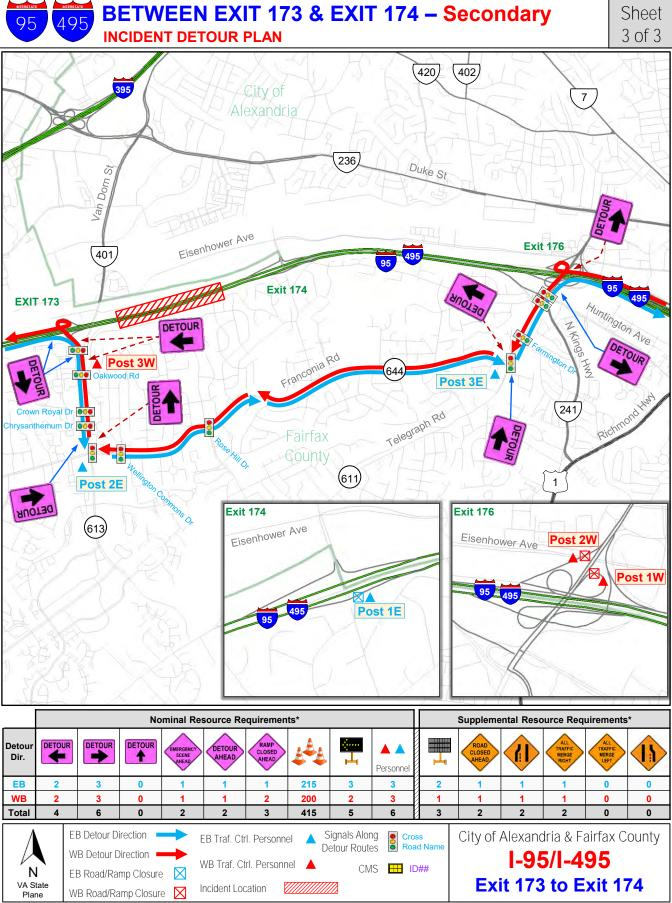








<sup>\*\*</sup> C = Coordinated; U = Uncoordinated; TBC = Time-Base Coordinated









Sheet 1 of 2

# **I-495 EASTBOUND**

# TRAFFIC CONTROL POSTS

Post 1E - Close ramp indicated on map

Post 2E – Facilitate left-turn traffic from I-495 EB ramp onto Rte 613 (Van Dorn St) NB

Post 3E – Facilitate left-turn traffic from Eisenhower Ave Connector SB onto I-495 EB ramp

#### **DETOUR ROUTING INSTRUCTIONS**

- Take Exit 173 to Rte 613 (Van Dorn St)
- Turn RIGHT onto Rte 613 (Van Dorn St) NB
- Continue along Rte 613 (Van Dorn St) for 0.4 mi.
- Turn RIGHT onto Eisenhower Ave EB
- Continue along Eisenhower Ave for 1.2 mi.
- Turn RIGHT onto Eisenhower Ave Connector SB
- Continue along Eisenhower Ave Connector for 0.2 mi.
- Take LEFT Exit for the I-495 EB access ramp

# CHANGEABLE MESSAGE SIGNS\*\*\*\*

**I-495 WESTBOUND** 

TRAFFIC CONTROL POSTS

Post 1W – Close ramp indicated on map

**DETOUR ROUTING INSTRUCTIONS** 

• Take Exit 173 to Rte 613 (Van Dorn St)

on the west side of the interchange

Continue STRAIGHT to I-495 WB

Post 2W – Facilitate thru traffic from I-495 WB off-ramp onto

• Allow traffic to pass through truck inspection station

the I-495 WB on-ramp at truck inspection station

PCMS; I-495 WB 1.0 mi. prior to Exit 173
Page 1: I-495 W | CLOSED | AHEAD

Page 2: FOLLOW | DETOUR

PCMS; I-495 WB 3.0 mi. prior to Exit 173 Page 1: I-495 W | CLOSED | AHEAD

Page 2: USE | ALT | ROUTE

# CHANGEABLE MESSAGE SIGNS\*\*\*\*

PCMS; I-495 EB 1.0 mi. prior to Exit 173 Page 1: I-495 E | CLOSED | AHEAD Page 2: FOLLOW | DETOUR

PCMS; I-495 EB 3.0 mi. prior to Exit 173 Page 1: I-495 E | CLOSED | AHEAD

Page 2: USE | ALT | ROUTE

# **COORDINATING AGENCIES**

Alexandria Police	Virginia State Police - Area Office 45	
Alexandria T&ES	Maryland SHA SOC	
McConnell PSTOC	DDOT TMC	

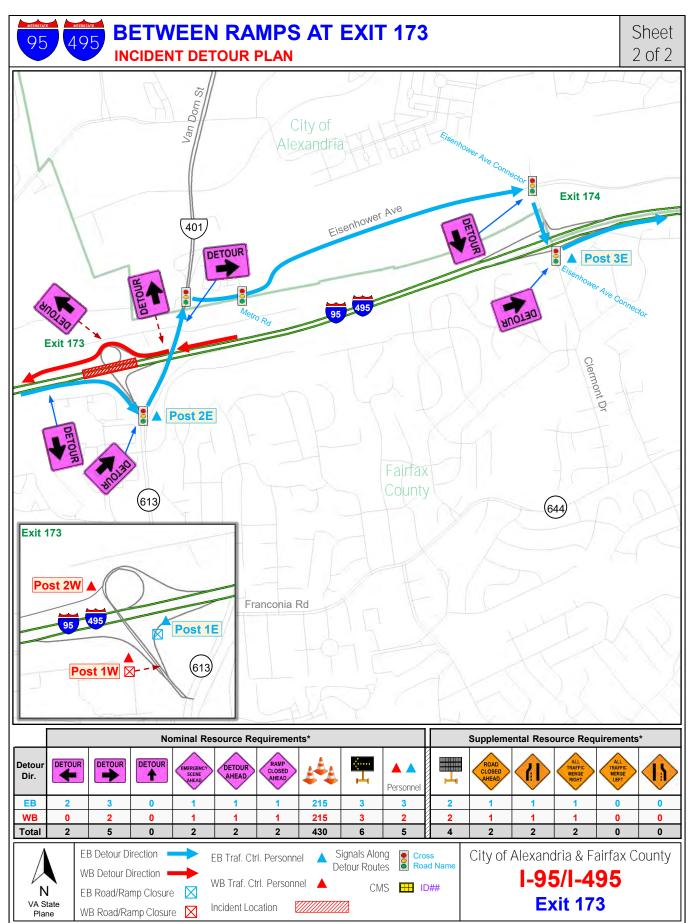
Intersection	Operated By	Control Type*	Operation Type**
Rte 613 (Van Dorn St) @ I-495 Exit Ramp	VDOT	Remote	TBC
Rte 401 (Van Dorn St) @ Eisenhower Ave	City of Alexandria	Remote	TBC
Eisenhower Ave @ Metro Rd	City of Alexandria	Remote	TBC
Eisenhower Ave @ Eisenhower Ave Connector	City of Alexandria	On-site	U
Eisenhower Ave Connector @ I-495 Exit Ramp	City of Alexandria	Remote	TBC

<sup>\*</sup> Control Type: Remote or On-Site





<sup>\*\*</sup> C = Coordinated; U = Uncoordinated; TBC = Time-Base Coordinated









Sheet 1 of 5

# **I-495 EASTBOUND**

# TRAFFIC CONTROL POSTS

Post 1E - Close ramp indicated on map

Post 2E - Close ramp indicated on map

Post 3E – Facilitate left-turn traffic from Frontier Dr SB onto Rte 613 (Franconia-Springfield Pkwy) EB

Post 4E – Facilitate left-turn traffic from Rte 613 (Manchester Blvd) EB onto Rte 613 (Van Dorn St) NR

Post 5E – Facilitate left-turn traffic from Rte 644 (Franconia Rd) EB onto Rte 613 (Van Dorn St) NB

# DETOUR ROUTING INSTRUCTIONS (I-495 EB)\*\*\*

- Take Exit 57A to I-95 SB
- Take Exit 169A to Rte 644 (Franconia Rd) EB
- Continue along Rte 644 (Franconia Rd) for 2.5 mi.
- Turn LEFT onto Rte 613 (Van Dorn St) NB
- Continue along Rte 613 (Van Dorn St) for 0.6 mi.
- Take RIGHT Exit for the I-495 EB access ramp

# **DETOUR ROUTING INSTRUCTIONS (I-95 NB)\*\*\***

- Take Exit 169A to Spring Mall Rd EB
- Continue along Spring Mall Rd for 0.5 mi.
- Turn LEFT onto Frontier Dr SB
- Continue along Frontier Dr for 0.2 mi.
- Turn LEFT onto Rte 613 (Franconia-Springfield Pkwy) EB
- Continue along Rte 613 (Franconia-Springfield Pkwy) for 2.1 mi.
- Turn LEFT onto Rte 613 (Van Dorn St) NB
- Continue along Rte 613 (Van Dorn St) for 1.4 mi.
- Take RIGHT Exit for the I-495 EB access ramp

#### **DETOUR ROUTING INSTRUCTIONS (I-395 SB)\*\*\***

- Take Exit 3A to Rte 613 (Duke St) EB
- Continue along Rte 613 (Duke St) for 0.4 mi.
- Turn RIGHT onto Rte 401 (Van Dorn St) SB
- Continue along Rte 401 (Van Dorn St) for 1.4 mi.
- Take RIGHT Exit for the I-495 EB access ramp

\*\*\*DETOURS OCCUR SIMULTANEOUSLY

# **I-495 WESTBOUND**

# TRAFFIC CONTROL POSTS

Post 1W – Close ramp indicated on map

#### DETOUR ROUTING INSTRUCTIONS (I-495 WB)\*\*\*

- Take Exit 173 to Rte 613 (Van Dorn St)
- Turn RIGHT onto Rte 613 (Van Dorn St) SB
- Continue along Rte 613 (Van Dorn St) for 0.7 mi.
- Turn RIGHT onto Rte 644 (Franconia Rd) WB
- Continue along Rte 644 (Franconia Rd) for 2.2 mi.
- Turn RIGHT onto Commerce St NB
- Continue along Commerce St for 0.3 mi.
- Take RIGHT Exit for the I-495 WB access ramp

#### DETOUR ROUTING INSTRUCTIONS (I-95 SB)\*\*\*

- Take Exit 173 to Rte 613 (Van Dorn St)
- Turn RIGHT onto Rte 613 (Van Dorn St) SB
- Continue along Rte 613 (Van Dorn St) for 0.7 mi.
- Turn RIGHT onto Rte 644 (Franconia Rd) WB
- Continue along Rte 644 (Franconia Rd) for 2.3 mi.
- Take RIGHT Exit for the I-95 SB access ramp

#### DETOUR ROUTING INSTRUCTIONS (I-395 NB)\*\*\*

- Take Exit 173 to Rte 613 (Van Dorn St)
- Turn LEFT onto Rte 613 (Van Dorn St) NB
- Continue along Rte 613 (Van Dorn St) for 1.5 mi.
- Turn RIGHT onto Rte 613 (Duke St) WB
- Continue along Rte 613 (Duke St) for 0.3 mi.
- Take RIGHT Exit for the I-395 NB access ramp

\*\*\*DETOURS OCCUR SIMULTANEOUSLY









Sheet 2 of 5

# **I-495 EASTBOUND**

# **CHANGEABLE MESSAGE SIGNS\*\*\*\***

DMS 2090; I-495 EB at MM 54.0

Page 1: I-495 EAST | CLOSED AHEAD | FOLLOW

**DETOUR** 

PCMS; I-495 EB 3.0 mi. prior to Exit 57 Page 1: I-495 E | CLOSED | AHEAD

Page 2: USE | ALT | ROUTE DMS 920; I-95 NB at MM 169.0

Page 1: I-495 WEST | CLOSED AT EXIT 57 | FOLLOW

**DETOUR** 

DMS 1210; I-95 NB at MM 166.7

Page 1: I-495 WEST | CLOSED AT EXIT 57 | FOLLOW

**DETOUR** 

DMS 1290; I-395 SB at MM 3.0

Page 1: I-495 WEST | CLOSED AT EXIT 57 | FOLLOW

**DETOUR** 

PCMS; I-395 SB 3.0 mi. prior to Exit 3 Page 1: I-495 E | CLOSED | AHEAD

Page 2: USE | ALT | ROUTE

#### **I-495 WESTBOUND**

CHANGEABLE MESSAGE SIGNS\*\*\*\*

PCMS; I-495 WB 1.0 mi. prior to Exit 173

Page 1: I-495 W | CLOSED | AHEAD

Page 2: FOLLOW | DETOUR

PCMS; I-495 WB 3.0 mi. prior to Exit 173 Page 1: I-495 W | CLOSED | AHEAD

Page 2: USE | ALT | ROUTE

PCMS-WB1; Rte 644 (Franconia Rd) WB, 0.25 mi. prior to I-

495 WB and I-95 SB access ramps

Page 1: I-495 W | TAKE | CMRCE ST

Page 1: I-95 S | NEXT | EXIT

PCMS-WB2; Rte 613 (Van Dorn St) NB, 0.25 mi. prior to

Oakwood Rd

Page 1: I-395 N | TURN | LEFT Page 2: I-95 S | 1-495 W | RIGHT

# **COORDINATING AGENCIES**

Alexandria Police	Virginia State Police - Area Office 45	
Alexandria T&ES	Maryland SHA SOC	
McConnell PSTOC	DDOT TMC	









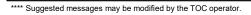
Intersection	Operated By	Control Type*	Operation Type**
Spring Mall Rd @ Loisdale Rd	VDOT	Remote	
Spring Mall Rd @ Junction Blvd	VDOT	Remote	
Spring Mall Rd @ Frontier Dr	VDOT	Remote	
Frontier Dr @ Rte 613 (Franconia-Springfield Pkwy) Entrance Ramp	VDOT	Remote	
Frontier Dr @ Rte 613 (Franconia-Springfield Pkwy) Exit Ramp	VDOT	Remote	
Rte 613 (Franconia-Springfield Pkwy) @ Beulah St			
Rte 613 (Franconia-Springfield Pkwy) @ Silver Lake Blvd	VDOT	Remote	
Rte 613 (Franconia-Springfield Pkwy) @ Hayfield Rd	VDOT	Remote	
Rte 613 (Manchester Blvd) @ Manchester Lakes Dr	VDOT	Remote	
Rte 613 (Manchester Blvd) @ Kingstowne Village Pkwy			
Rte 613 (Manchester Blvd) @ Kingstowne Center			
Rte 613 (Manchester Blvd) @ Sir Viceroy Dr			
Rte 613 (Manchester Blvd) @ Rte 613 (Van Dorn St)			
Rte 613 (Van Dorn St) @ Kingstowne Village Pkwy			
Rte 613 (Van Dorn St) @ Castlewellan Dr			
Commerce St @ I-95 Entrance Ramp	VDOT	Remote	
Commerce St @ Bowie Dr	VDOT	Remote	U
Rte 644 (Franconia Rd) @ Loisdale Rd	VDOT	Remote	
Rte 644 (Franconia Rd) @ Frontier Dr	VDOT	Remote	TBC
Rte 644 (Franconia Rd) @ Elder Ave	VDOT	Remote	
Rte 644 (Franconia Rd) @ Thomas Dr	VDOT	Remote	TBC
Rte 644 (Franconia Rd) @ Willowfield Way	VDOT	Remote	TBC
Rte 644 (Franconia Rd) @ Fleet Dr	VDOT	Remote	TBC
Rte 644 (Franconia Rd) @ Grovedale Dr	VDOT	Remote	TBC
Rte 644 (Franconia Rd) @ Beulah St	VDOT	Remote	TBC
Rte 644 (Franconia Rd) @ Rte 613 (Van Dorn St)	VDOT	Remote	TBC
Rte 613 (Van Dorn St) @ Chrysanthemum Dr	VDOT	Remote	TBC
Rte 613 (Van Dorn St) @ Crown Royal Dr	VDOT	Remote	TBC
Rte 613 (Van Dorn St) @ Oakwood Rd	VDOT	Remote	TBC
Rte 613 (Van Dorn St) @ I-495 Ramps	VDOT	Remote	
Rte 401 (Van Dorn St) @ Eisenhower Ave	VDOT	Remote	
Rte 401 (Van Dorn St) @ Courtney Ave	City of Alexandria	Remote	TBC
Rte 401 (Van Dorn St) @ S Pickett St	City of Alexandria	Remote	TBC
Rte 401 (Van Dorn St) @ Rte 648 (Edsall Rd)	City of Alexandria	Remote	TBC
Rte 401 (Van Dorn St) @ Van Dorn Plaza Entrance	City of Alexandria	Remote	TBC
Rte 401 (Van Dorn St) @ Stevenson Ave	City of Alexandria	Remote	TBC
Rte 401 (Van Dorn St) @ Rte 613 (Duke St)	City of Alexandria	Remote	TBC
Rte 613 (Duke St) @ S Walker St	City of Alexandria	Remote	TBC

<sup>\*</sup> Control Type: Remote or On-Site



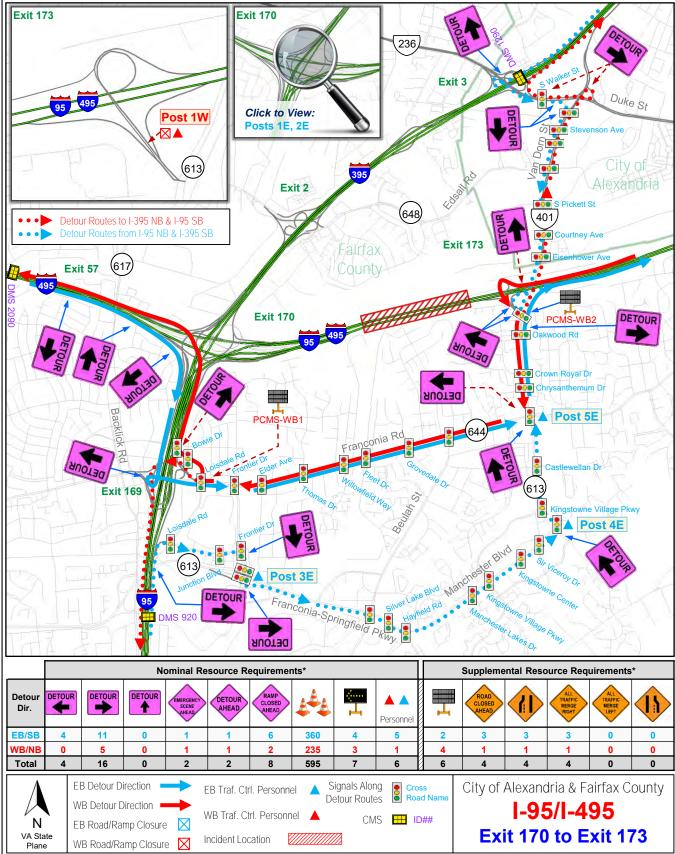






<sup>\*\*</sup> C = Coordinated; U = Uncoordinated; TBC = Time-Base Coordinated

Sheet 4 of 5















# **I-495 EASTBOUND**

# TRAFFIC CONTROL POSTS

Post 1E – Facilitate left-turn traffic from Rte 644 (Franconia Rd) EB onto Rte 613 (S Van Dorn St) NB

# **DETOUR ROUTING INSTRUCTIONS**

- Take Exit 57A to I-395 SB
- Continue for 0.6 mi.
- Take RIGHT exit for Rte 644 (Franconia Rd) EB
- Continue along Rte 644 (Franconia Rd) for 2.5 mi.
- Turn LEFT at traffic signal onto Rte 613 (S Van Dorn St) NB
- Continue along Rte 613 (S Van Dorn St) for 0.6 mi.
- Take RIGHT exit for the I-495 access ramp

#### CHANGEABLE MESSAGE SIGNS\*\*\*\*

DMS-2190; I-495 EB, MM 55.5

Page 1: I-495 SOUTH | CLOSED AHEAD | FOLLOW

DETOUR

DMS-2090; DMS-2180

Page 1:I-495 SOUTH | CLOSED AT EXIT 57 |

**USE ALT ROUTE** 

# **I-495 WESTBOUND**

# TRAFFIC CONTROL POSTS

Post 1W – Close indicated ramp on map Post 2W – Close Indicated ramp on map

# **DETOUR ROUTING INSTRUCTIONS**

- Take Exit 173 to Rte 613 (S Van Dorn St) SB
- Continue along Rte 613 (S Van Dorn St) for 0.5 mi.
- Turn RIGHT on Rte 644 (Franconia Rd) WB
- Continue along Rte 644 (Franconia Rd) for 2.4mi.
- Turn RIGHT on Commerce St
- Continue along Commerce St for 0.1 mi.
- Take RIGHT exit for I-495 WB access ramp

# CHANGEABLE MESSAGE SIGNS\*\*\*\*

DMS-2170; I-495 WB, MM 171.6

Page 1: I-495 WEST | CLOSED AHEAD | FOLLOW

DETOUR

DMS-2160; DMS-2150

Page 1:I-495 WEST | CLOSED AT EXIT 173 |

**USE ALT ROUTE** 

#### COORDINATING AGENCIES

	McConnell PSTOC	Maryland SHA SOC	
l	Virginia State Police - Area Office 45		
l	DDOT TMC		

Intersection	Operated By	Control Type*	Operation Type**
Commerce St @ Bowie Dr	VDOT	Yes	TBC
Rte 644 (Franconia Rd) @ Commerce St	VDOT	Yes	TBC
Rte 644 (Franconia Rd) @ Frontier Rd	VDOT	Yes	TBC
Rte 644 (Franconia Rd) @ Elder Ave			
Rte 644 (Franconia Rd) @ Thomas Dr	VDOT	Yes	TBC
Rte 644 (Franconia Rd) @ Seatrend Way	VDOT	Yes	TBC
Rte 644 (Franconia Rd) @ Fleet Dr	VDOT	Yes	TBC
Rte 644 (Franconia Rd) @ Grovedale Dr	VDOT	Yes	TBC
Rte 644 (Franconia Rd) @ Beulah St	VDOT	Yes	TBC
Rte 644 (Franconia Rd) @ Rte 613 (S Van Dorn St)	VDOT	Yes	TBC
Rte 613 (S Van Dorn St) @ Chrisanthemum Dr	VDOT	Yes	TBC
Rte 613 (S Van Dorn St) @ Crown Royal Dr	VDOT	Yes	TBC
Rte 613 (S Van Dorn St) @ Oakwood Dr	VDOT	Yes	TBC
Rte 613 (S Van Dorn St) @ I-495 EB/WB off ramp	VDOT	Yes	TBC

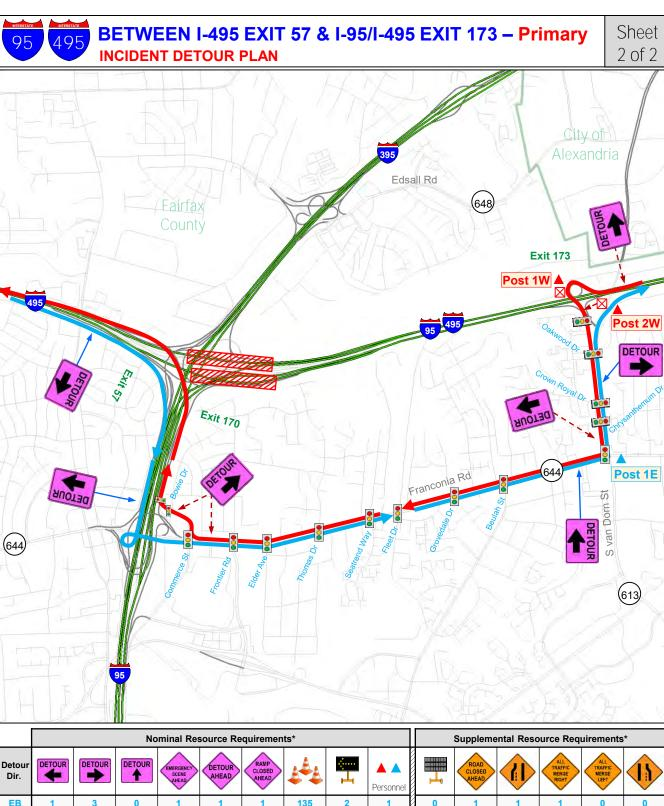
<sup>\*</sup> Control Type: Remote or On-Site

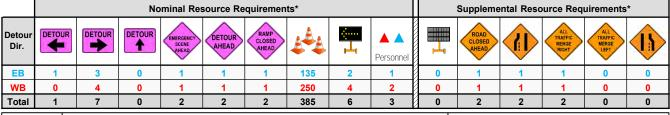
<sup>\*\*</sup> C = Coordinated; U = Uncoordinated; TBC = Time-Base Coordinated













**EB** Detour Direction WB Detour Direction

WB Road/Ramp Closure

WB Traf. Ctrl. Personnel EB Road/Ramp Closure

Incident Location





**Ⅲ** ID##

CMS

Fairfax County 1-95/1-495

**Exit 57 to Exit 173** 







Sheet 1 of 2

Van Dorn

INCIDENT DETOUR PLAN	
I-495 EASTBOUND	I-495 WESTBOUND
TRAFFIC CONTROL POSTS	TRAFFIC CONTROL POSTS
NONE	Post 1W – Close indicated ramp on map Post 2W – Close Indicated ramp on map Post 3W – Facilitate left-turn lane from Rte 613 (S St) NB onto Rte 648 (Edsall Rd) WB
DETOUR ROUTING INSTRUCTIONS	DETOUR ROUTING INSTRUCTIONS
<ul> <li>Take Exit 57B to I-395 NB</li> <li>Continue for 0.6 mi.</li> </ul>	<ul> <li>Take Exit 173 to Rte 613 (S Van Dorn St)</li> <li>Turn LEFT at the traffic signal onto Rte 613</li> </ul>

- Take Exit 2 to Rte 648 ( Edsall Rd) EB
- Continue along Rte 648 (Edsall Rd) for 1.7 mi.
- Turn RIGHT on Rte 613 (S Van Dorn St) SB
- Continue along Rte 613 (S Van Dorn St) for 1.0 mi.
- Turn RIGHT at traffic signal and enter exit for the I-495 EB access ramp

# CHANGEABLE MESSAGE SIGNS\*\*\*\*

DMS-2190; I-495 EB, MM 55.5

Page 1: I-495 SOUTH | CLOSED AHEAD | FOLLOW

DETOUR DMS-2090; DMS-2180

Page 1: I-495 SOUTH | CLOSED AT EXIT 57 |

**USE ALT ROUTE** 

- Turn LEFT at the traffic signal onto Rte 613 (S Van Dorn St) NB
- Continue along Rte 613 (S Van Dorn St) for 1.0 mi.
- Turn LEFT onto Rte 648 (Edsall Rd) WB
- Continue along Rte 648 (Edsall Rd) for 1.7 mi.
- Take RIGHT exit for the I-395 SB
- Continue along I-395 for 0.6 mi.
- Take Exit 1 D to I-495 WB access ramp

#### CHANGEABLE MESSAGE SIGNS\*\*\*\*

DMS-2170; I-495 WB, MM 171.6

Page 1: I-495 WEST | CLOSED AHEAD | FOLLOW

DETOUR DMS-2160; DMS-2150

Page 1: I-495 WEST | CLOSED AT EXIT 173 |

USE ALT ROUTE

#### COORDINATING AGENCIES

Alexandria Police	Virginia State Police - Area Office 45	
Alexandria T&ES	Maryland SHA SOC	
McConnell PSTOC	DDOT TMC	

Intersection	Operated By	Control Type*	Operation Type**
Rte 613 (S Van Dorn St) @ I-495 EB/WB access ramp	VDOT	Yes	TBC
Rte 613 (S Van Dorn St) @ Eisenhower Ave	City of Alexandria	Remote	TBC
Rte 613 (S Van Dorn St) @ Courtney Ave	City of Alexandria	Remote	TBC
Rte 613 (S Van Dorn St) @ S Pickett St	City of Alexandria	Remote	TBC
Rte 613 (S Van Dorn St) @ Rte 648 (Edsall Rd)	City of Alexandria		
Rte 648 (Edsall Rd) @ Yoakum Pkwy	City of Alexandria	Remote	TBC
Rte 648 (Edsall Rd) @ Winter View Dr	VDOT	Yes	TBC
Rte 648 (Edsall Rd) @ Indian Run Pkwy	VDOT	Yes	TBC
Rte 648 (Edsall Rd) @ Beryl Rd	VDOT	Yes	TBC
Rte 648 (Edsall Rd) @ Bloomfield Dr	VDOT	Yes	TBC
Rte 648 (Edsall Rd) @ Bren Mar Dr	VDOT	Yes	TBC

<sup>\*</sup> Control Type: Remote or On-Site

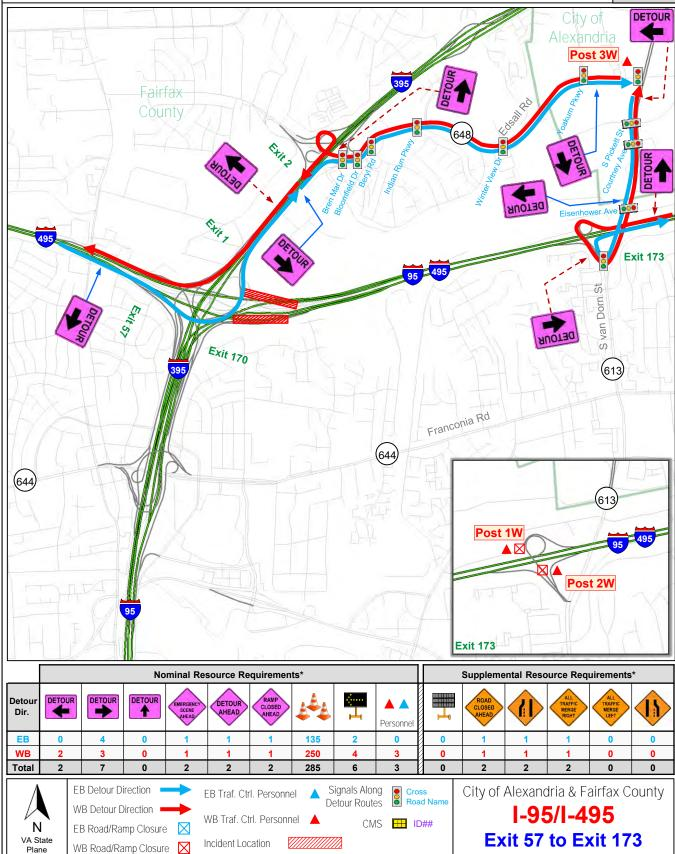
<sup>\*\*</sup> C = Coordinated; U = Uncoordinated; TBC = Time-Base Coordinated







Sheet 2 of 2









Sheet 1 of 2

I-395 SOUTHBOUND	I-395 NORTHBOUND
TRAFFIC CONTROL POSTS  NONE	TRAFFIC CONTROL POSTS  Post 1N – Close ramp indicated on map Post 2N – Facilitate U-Turn traffic from Rte 644 EB (off-ramp) to I-395 NB ramp
DETOUR ROUTING INSTRUCTIONS  NONE	<ul> <li>DETOUR ROUTING INSTRUCTIONS</li> <li>Take Exit 169B-A to Rte 644 toward Springfield</li> <li>Continue for 1.3 mi.</li> <li>Take Exit 169A to Rte 644 (Franconia Rd) EB</li> <li>Continue along Rte 644 (Franconia Rd) for 0.2 mi.</li> <li>Take exit to Commerce St/Loisdale Rd/Frontier Dr</li> <li>Turn LEFT onto Commerce St NB and take immediate LEFT onto Rte 644 (Franconia Rd) WB</li> <li>Keep RIGHT to access the ramp to I-95 NB/I-395 NB/I-495 EB</li> </ul>
CHANGEABLE MESSAGE SIGNS**** NONE	CHANGEABLE MESSAGE SIGNS****  DMS 3020; I-495 WB at MM 174.0  Page 1: I-395 NORTH   CLOSED AHEAD   FOLLOW DETOUR  DMS 2150; I-495 WB, MM 172.4  Page 1: I-395 NORTH   CLOSED AHEAD   FOLLOW DETOUR

# **COORDINATING AGENCIES**

McConnell PSTOC	Maryland SHA SOC	
Virginia State Police – Area Office 48		
DDOT TMC		

Intersection	Operated By	Control Type*	Operation Type**
Rte 644 @ Commerce St/Loisdale Rd	VDOT		

<sup>\*</sup> Control Type: Remote or On-Site







<sup>\*\*</sup> C = Coordinated; U = Uncoordinated; TBC = Time-Base Coordinated

Signals Along

**Detour Routes** 

CMS

**Ⅲ** ID##



Fairfax County

1-95/1-495

**Exit 170B** 





SB Traf. Ctrl. Personnel

NB Traf. Ctrl. Personnel

Incident Location

SB Detour Direction

NB Detour Direction

SB Road/Ramp Closure

NB Road/Ramp Closure

Ν

VA State

Plane

I-395 SOUTHBOUND	I-395 NORTHBOUND
TRAFFIC CONTROL POSTS NONE	TRAFFIC CONTROL POSTS  Post 1N – Close ramp indicated on map Post 2N – Facilitate left-turn to Rte 613 NB
DETOUR ROUTING INSTRUCTIONS NONE	<ul> <li>DETOUR ROUTING INSTRUCTIONS</li> <li>Take Exit 173 to Rte 613 (S Van Dorn St)</li> <li>Turn LEFT onto Rte 613 (S Van Dorn St) NB</li> <li>Continue along Rte 613 for 1.5 mi.</li> <li>Take RIGHT exit to Rte 236 (Duke St) WB</li> <li>Continue along Rte 236 (Duke St) for 0.3 mi.</li> <li>Take RIGHT exit for the I-395 NB access ramp</li> </ul>
CHANGEABLE MESSAGE SIGNS**** NONE	CHANGEABLE MESSAGE SIGNS****  DMS 3020; I-495 WB at MM 174.0  Page 1: I-395 NORTH   CLOSED AHEAD   FOLLOW DETOUR

# **COORDINATING AGENCIES**

McConnell PSTOC	Alexandria T& ES	
Virginia State Police – Area Office 48	DDOT TMC	
Alexandria Police	Maryland SHA SOC	

Intersection Operated By		Control Type*	Operation Type**
Rte 613 @ I-495	VDOT		
Rte 613 @ Farrington Ave/Eisenhower Av	VDOT		
Rte 613 @ Courtney Ave	City of Alexandria		
Rte 613 @ S Pickett St	City of Alexandria		
Rte 613 @ Edsall Rd	City of Alexandria		
Rte 613 @ Stevenson Ave	City of Alexandria		
Rte 613 @ Rte 236 E Ramp	VDOT		
Rte 613 @ Rte 235 W Ramp	City of Alexandria		
Edsall Rd @ S Whiting St	City of Alexandria		
Edsall Rd @ Yoakum Pkwy	City of Alexandria		
Edsall Rd @ Winter View Dr	City of Alexandria		
Edsall Rd @ Timber View Dr	City of Alexandria		
Edsall Rd @ Timber Forest Dr	City of Alexandria	·	
Edsall Rd @ Beryl Dr	City of Alexandria		
Edsall Rd @ Bloomfield Dr	City of Alexandria		

<sup>\*</sup> Control Type: Remote or On-Site

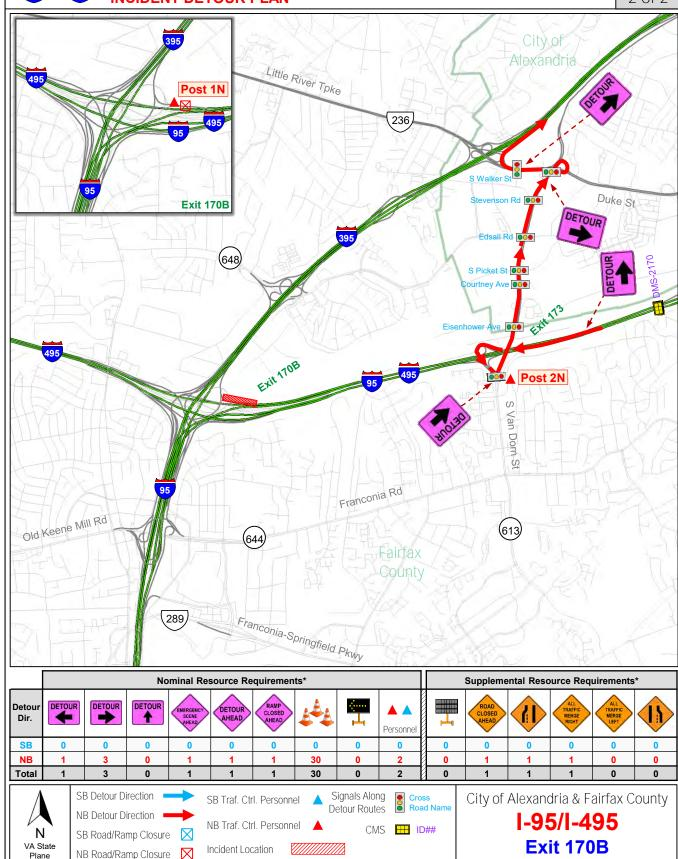






<sup>\*\*</sup> C = Coordinated; U = Uncoordinated; TBC = Time-Base Coordinated

Sheet 2 of 2









# TRAFFIC CONTROL POSTS

Post 1E – Close ramp indicated on map

Post 2E – Facilitate left-turn traffic from Fort Myer Dr SB onto US 50 (Arlington Blvd) EB

#### **DETOUR ROUTING INSTRUCTIONS**

- Take Exit 73 to US 29 (Lee Hwy) EB
- Continue along US 29 (Lee Hwy) for 0.5 mi.
- Turn RIGHT onto Fort Myer Dr SB
- Continue along Fort Myer Dr for 0.5 mi.
- Turn LEFT onto US 50 (Arlington Blvd) EB
- Continue along US 50 (Arlington Blvd) for 0.1 mi.
- Take LEFT exit for the I-66 EB access ramp

# CHANGEABLE MESSAGE SIGNS\*\*\*\*

DMS 320; I-66 EB at MM 72.0

Page 1: I-66 EAST | CLOSED AHEAD | FOLLOW DETOUR

DMS 300; DMS 280; DMS 290; DMS 1770; DMS 1980; DMS 1780; DMS 1460; DMS 1470; DMS 1480; DMS 1970;

DMS 2020; DMS 2030

Page 1: I-66 EAST | CLOSED AT EXIT 73 | USE ALT

ROUTE

# **I-66 WESTBOUND**

TRAFFIC CONTROL POSTS

Post 1W – Close ramp indicated on map

Post 2W – Facilitate left-turn traffic from US 29 (Lee Hwy)
WB onto the ramp to I-66 WB

#### **DETOUR ROUTING INSTRUCTIONS**

- Take Exit 75 to George Washington Memorial Pkwy NR
- Continue along George Washington Memorial Pkwy for 1.0 mi.
- Take LEFT exit for Rte 124 (N Spout Run Pkwy)
- Continue along Rte 124 (N Spout Run Pkwy) for 1.0 mi.
- Turn RIGHT onto US 29 (Lee Hwy) WB
- Continue along US 29 (Lee Hwy) for 0.2 mi.
- Take LEFT exit for the I-66 WB access ramp

#### CHANGEABLE MESSAGE SIGNS\*\*\*\*

DMS 390; I-66 WB at MM 75.4

Page 1: I-66 WEST | CLOSED AHEAD | FOLLOW DETOUR

DMS 380; DMS 350; DMS 360; DMS 370

Page 1: I-66 WEST | CLOSED AT EXIT 75 | USE ALT

**ROUTE** 

# **COORDINATING AGENCIES**

A	Arlington County Police	McConnell PSTOC	Virginia State Police - Area Office 45
	Arlington County TMC	Metropolitan Police Department	
	DDOT TMC	US Park Police - GWMP	

Intersection	Operated By	Control Type*	Operation Type**
US 29 (Lee Hwy) @ I-66 Entrance Ramp	Arlington County		
US 29 (Lee Hwy) @ I-66 Exit Ramp	Arlington County		
US 29 (Lee Hwy) @ Rte 124 (N Spout Run Pkwy)	Arlington County		
Rte 124 (N Spout Run Pkwy) @ Lorcom Ln	Arlington County		
US 29 (Lee Hwy) @ Scott St	Arlington County		
US 29 (Lee Hwy) @ Nash St	Arlington County		
US 29 (Lee Hwy) @ Fort Myer Dr	Arlington County		
Fort Myer Dr @ 19th St	Arlington County		
Fort Myer Dr @ Wilson Blvd	Arlington County		
Fort Myer Dr @ Fairfax Dr	Arlington County		









Exit 73 to Exit 75





WB Road/Ramp Closure

Incident Location

VA State

Plane

# TRAFFIC CONTROL POSTS

NONE

#### **DETOUR ROUTING INSTRUCTIONS**

- Take Exit 73 to US 29 (Lee Hwy) EB
- Continue along US 29 (Lee Hwy) for 0.6 mi.
- Continue STRAIGHT onto I-66 EB

#### CHANGEABLE MESSAGE SIGNS\*\*\*\*

DMS 320; I-66 EB at MM 72.0

Page 1: I-66 EAST | CLOSED AHEAD | FOLLOW

**DETOUR** 

DMS 300; DMS 280; DMS 290; DMS 1770; DMS 1980; DMS 1780; DMS 1590; DMS 1450; DMS 1460; DMS 1470; DMS 1480; DMS 310; DMS 1970; DMS 2020; DMS 2030

Page 1: I-66 EAST | CLOSED AT EXIT 73 | USE ALT

**ROUTE** 

# **I-66 WESTBOUND**

#### TRAFFIC CONTROL POSTS

NONE

#### **DETOUR ROUTING INSTRUCTIONS**

- Take Exit 73 to US 29 (Lee Hwy) WB
- Continue along US 29 (Lee Hwy) for 0.6 mi.
- Take LEFT exit for the I-66 WB access ramp

### CHANGEABLE MESSAGE SIGNS\*\*\*\*

DMS 400; I-66 WB at MM 74.8

Page 1: I-66 WEST | CLOSED AHEAD | FOLLOW

DETOUR

DMS 390; DMS 350; DMS 360; DMS 370; DMS 380; DMS

390

Page 1: I-66 WEST | CLOSED AT EXIT 73 | USE ALT

**ROUTE** 

# **COORDINATING AGENCIES**

Arlington County Police	McConnell PSTOC	Virginia State Police - Area Office 45
Arlington County TMC	Metropolitan Police Departmen	nt
DDOT TMC	US Park Police - GWMP	

Intersection	Operated By	Control Type*	Operation Type**
US 29 (Lee Hwy) @ Scott St	Arlington County		
US 29 (Lee Hwy) @ Scott St	Arlington County		
US 29 (Lee Hwy) @ Oak St	Arlington County		
US 29 (Lee Hwy) @ Nash St	Arlington County		
US 29 (Lee Hwy) @ Nash St	Arlington County		
US 29 (Lee Hwy) @ Fort Myer Dr	Arlington County		
US 29 (Lee Hwy) @ Fort Myer Dr	Arlington County		
US 29 (Lee Hwy) @ Lynn St	Arlington County		
US 29 (Lee Hwy) @ Lynn St	Arlington County		

<sup>\*</sup> Control Type: Remote or On-Site



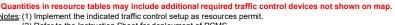




<sup>\*\*</sup> C = Coordinated; U = Uncoordinated; TBC = Time-Base Coordinated

CMS

**Ⅲ** ID##



WB Traf. Ctrl. Personnel

Incident Location



**Exit 73** 





EB Road/Ramp Closure

WB Road/Ramp Closure

Ν

VA State

Plane

# **I-66 EASTBOUND I-66 WESTBOUND** TRAFFIC CONTROL POSTS TRAFFIC CONTROL POSTS NONE Post 1W – Close ramp indicated on map Post 2W – Facilitate left-turn traffic from US 29 (Lee Hwy) WB onto the ramp to I-66 WB **DETOUR ROUTING INSTRUCTIONS DETOUR ROUTING INSTRUCTIONS** • Take Exit 72 to US 29 (Lee Hwy) EB • Take Exit 73 to US 29 (Lee Hwy) WB • Turn RIGHT onto US 29 (Lee Hwy) EB • Continue along US 29 (Lee Hwy) for 1.6 mi. • Continue along US 29 (Lee Hwy) for 1.6 mi. • Take LEFT exit for the I-66 WB access ramp • Continue STRAIGHT onto I-66 EB

#### CHANGEABLE MESSAGE SIGNS\*\*\*\*

DMS 320; I-66 EB at MM 72.0

Page 1: I-66 EAST | CLOSED AHEAD | FOLLOW DETOUR

DMS 300; DMS 280; DMS 290; DMS 1770; DMS 1980; DMS 1780; DMS 1590; DMS 1450; DMS 1460; DMS 1470; DMS 1480; DMS 310; DMS 1970; DMS 2020; DMS 2030 Page 1: I-66 EAST | CLOSED AT EXIT 72 | USE ALT

#### CHANGEABLE MESSAGE SIGNS\*\*\*\*

DMS 400; I-66 WB at MM 74.8

Page 1: I-66 WEST | CLOSED AHEAD | FOLLOW DETOUR

DMS 390 350; DMS 360; DMS 370; DMS 380; DMS 410
Page 1: I-66 WEST | CLOSED AT EXIT 73 | USE ALT ROUTE

# **COORDINATING AGENCIES**

**ROUTE** 

Arlington County Police	McConnell PSTOC	Virginia State Police - Area Office 45
Arlington County TMC	Metropolitan Police Department	
DDOT TMC	US Park Police - GWMP	

Intersection	Intersection Operated By		Operation Type**
US 29 (Lee Hwy) @ I-66 Entrance Ramp	Arlington County		
US 29 (Lee Hwy) @ I-66 Exit Ramp	Arlington County		
US 29 (Lee Hwy) @ Rte 124 (N Spout Run Pkwy)	Arlington County		
US 29 (Lee Hwy) @ Highland St	Arlington County		
US 29 (Lee Hwy) @ Danville St	Arlington County		
US 29 (Lee Hwy) @ Cleveland St	Arlington County		
US 29 (Lee Hwy) @ Adams St	Arlington County		
US 29 (Lee Hwy) @ Veitch St	Arlington County		
US 29 (Lee Hwy) @ Scott St	Arlington County		
US 29 (Lee Hwy) @ Scott St	Arlington County		
US 29 (Lee Hwy) @ Oak St	Arlington County		
US 29 (Lee Hwy) @ Nash St	Arlington County		
US 29 (Lee Hwy) @ Nash St	Arlington County		
US 29 (Lee Hwy) @ Fort Myer Dr	Arlington County		
US 29 (Lee Hwy) @ Fort Myer Dr	Arlington County		
US 29 (Lee Hwy) @ Lynn St	Arlington County		
US 29 (Lee Hwy) @ Lynn St	Arlington County		

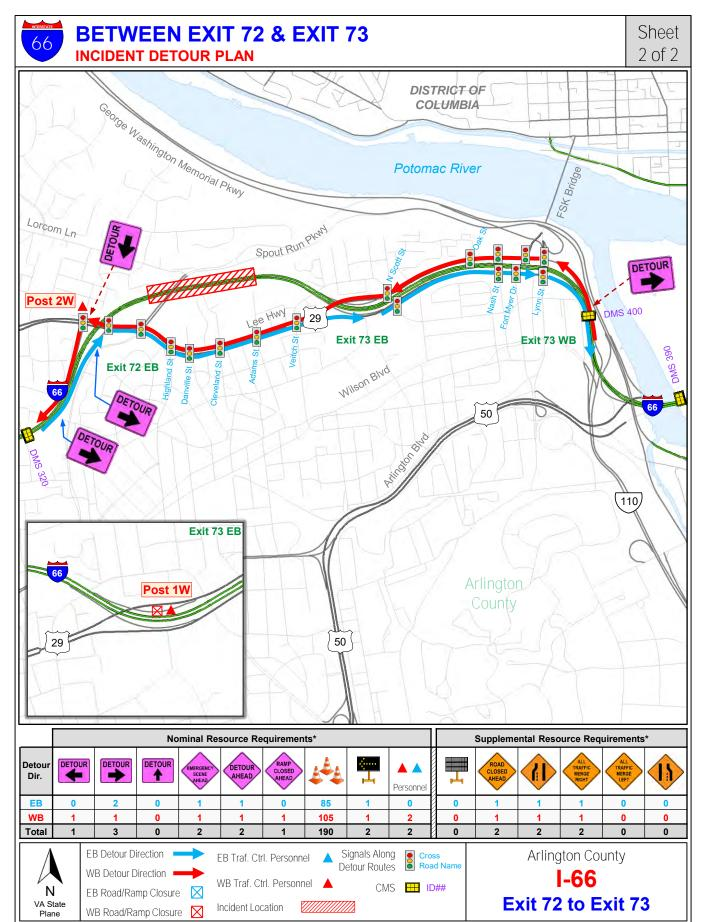
<sup>\*</sup> Control Type: Remote or On-Site

<sup>\*\*</sup> C = Coordinated; U = Uncoordinated; TBC = Time-Base Coordinated















# **I-66 WESTBOUND**

#### TRAFFIC CONTROL POSTS

#### Post 1E - Close ramp indicated on map

Post 2E – Facilitate left-turn traffic from Washington Blvd SB onto Pershing Dr EB

Post 3E – Facilitate left-turn traffic from Pershing Dr EB onto US 50 (Arlington Blvd) EB

# TRAFFIC CONTROL POSTS

Post 1W – Close ramp indicated on map

Post 2W – Close ramp indicated on map

Post 3W – Facilitate left-turn traffic from US 29 (Lee Hwy) WB onto Rte 120 (Glebe Rd) SB

#### **DETOUR ROUTING INSTRUCTIONS**

- Take Exit 71 to Rte 237 (Fairfax Dr) EB
- Continue along Rte 237 (Fairfax Dr) for 1.0 mi.
- Turn RIGHT onto Rte 237 (10th St) EB
- Continue along Rte 237 (10th St) for 0.4 mi.
- Turn RIGHT onto Washington Blvd SB
- Continue along Washington Blvd for 0.3 mi.
- Turn LEFT onto Pershing Dr EB
- Continue along Pershing Dr for 0.3 mi.
- Turn LEFT onto US 50 (Arlington Blvd) EB
- Continue along US 50 (Arlington Blvd) for 1.3 mi.
- Take LEFT exit for the I-66 EB access ramp

# **DETOUR ROUTING INSTRUCTIONS**

- Take Exit 73 to US 29 (Lee Hwy) WB
- Continue along US 29 (Lee Hwy) for 3.0 mi.
- Turn LEFT onto Rte 120 (Glebe Rd) SB
- Continue along Rte 120 (Glebe Rd) for 1.2 mi.
- Turn RIGHT onto Fairfax Dr WB
- Continue along Fairfax Dr for 0.1 mi.
- Take RIGHT exit for the I-66 WB access ramp

#### **CHANGEABLE MESSAGE SIGNS\*\*\*\***

DMS 300; I-66 EB at MM 70.6

Page 1: I-66 EAST | CLOSED AHEAD | FOLLOW DETOUR

DMS 280; DMS 290; DMS 1770; DMS 1980; DMS 1780; DMS 1450; DMS 1460; DMS 1470; DMS 1480; DMS 310;

DMS 1970; DMS 2020; DMS 2030

Page 1: I-66 EAST | CLOSED AT EXIT 71 | USE ALT ROUTE

# CHANGEABLE MESSAGE SIGNS\*\*\*\*

DMS 400; I-66 WB at MM 74.8

Page 1: I-66 WEST | CLOSED AHEAD | FOLLOW DETOUR

DMS 350; DMS 360; DMS 370; DMS 380; DMS 390; DMS

1580; DMS 1590; DMS 410

Page 1: I-66 WEST | CLOSED AT EXIT 72 | USE ALT

**ROUTE** 

# **COORDINATING AGENCIES**

Arlington County Police	McConnell PSTOC	Virginia State Police - Area Office 45
Arlington County TMC	Metropolitan Police Department	
DDOT TMC	US Park Police - GWMP	









Intersection	Operated By	Control Type*	Operation Type**
Rte 237 (Fairfax Dr) @ Wakefield St	Arlington County		
Rte 237 (Fairfax Dr) @ Rte 120 (Glebe Rd)	Arlington County		
Rte 237 (Fairfax Dr) @ Taylor St	Arlington County		
Rte 237 (Fairfax Dr) @ Stuart St	Arlington County		
Rte 237 (Fairfax Dr) @ Stafford St	Arlington County		
Rte 237 (Fairfax Dr) @ Randolph St	Arlington County		
Rte 237 (Fairfax Dr) @ Quincy St	Arlington County		
Rte 237 (Fairfax Dr) @ Nelson St	Arlington County		
Rte 237 (Fairfax Dr) @ Monroe St	Arlington County		
Rte 237 (Fairfax Dr) @ Kirkwood Rd	Arlington County		
Rte 237 (10th St) @ Wilson Blvd	Arlington County		
Rte 237 (10th St) @ Highland St	Arlington County		
Rte 237 (10th St) @ Rte 237 (Washington Blvd)	Arlington County		
Rte 237 (Washington Blvd) @ Pershing Dr	Arlington County		
US 50 (Arlington Blvd) @ Pershing Dr	Arlington County		
Rte 120 (Glebe Rd) @ 11th St	Arlington County		
Rte 120 (Glebe Rd) @ Rte 237 (Washington Blvd)	Arlington County		
Rte 120 (Glebe Rd) @ I-66 Exit Ramp	Arlington County		
Rte 120 (Glebe Rd) @ 15th St	Arlington County		
Rte 120 (Glebe Rd) @ 16th St	Arlington County		
Rte 120 (Glebe Rd) @ 18th St	Arlington County		
US 29 (Lee Hwy) @ Rte 120 (Glebe Rd)	Arlington County		
US 29 (Lee Hwy) @ Old Dominion Dr	Arlington County		
US 29 (Lee Hwy) @ Wakefield St	Arlington County		
US 29 (Lee Hwy) @ Lorcom Ln	Arlington County		
US 29 (Lee Hwy) @ Military Rd	Arlington County		
US 29 (Lee Hwy) @ Pollard St	Arlington County		
US 29 (Lee Hwy) @ Monroe St	Arlington County		
US 29 (Lee Hwy) @ I-66 Entrance Ramp	Arlington County		
US 29 (Lee Hwy) @ I-66 Exit Ramp	Arlington County		
US 29 (Lee Hwy) @ Rte 124 (N Spout Run Pkwy)	Arlington County		
US 29 (Lee Hwy) @ Highland St	Arlington County		
US 29 (Lee Hwy) @ Danville St	Arlington County		
US 29 (Lee Hwy) @ Cleveland St	Arlington County		
US 29 (Lee Hwy) @ Adams St	Arlington County		
US 29 (Lee Hwy) @ Veitch St	Arlington County		
US 29 (Lee Hwy) @ Scott St	Arlington County		
US 29 (Lee Hwy) @ Oak St	Arlington County		
US 29 (Lee Hwy) @ Nash St	Arlington County		
US 29 (Lee Hwy) @ Fort Myer Dr	Arlington County		
US 29 (Lee Hwy) @ Lynn St	Arlington County		


<sup>\*</sup> Control Type: Remote or On-Site







<sup>\*\*</sup> C = Coordinated; U = Uncoordinated; TBC = Time-Base Coordinated





Exit 71 to Exit 72





Incident Location

WB Road/Ramp Closure

VA State

Plane

#### TRAFFIC CONTROL POSTS

Post 1E – Facilitate left-turn traffic from Fairfax Dr EB onto Rte 120 (Glebe Rd) NB

#### **DETOUR ROUTING INSTRUCTIONS**

- Take Exit 71 to Fairfax Dr EB
- Continue along Fairfax Dr for 0.1 mi.
- Turn LEFT onto Rte 120 (Glebe Rd) NB
- Continue along Rte 120 (Glebe Rd) for 0.3 mi.
- Take RIGHT exit for the I-66 EB access ramp

# **CHANGEABLE MESSAGE SIGNS\*\*\*\***

DMS 300; I-66 EB at MM 70.6

Page 1: I-66 EAST | CLOSED AHEAD | FOLLOW DETOUR

DMS 280; DMS 290; DMS 1770; DMS 1980; DMS 1780; DMS 1460; DMS 1470; DMS 1480; DMS 1970; DMS 2020;

DMS 2030

Page 1: I-66 EAST | CLOSED AT EXIT 71 | USE ALT ROUTE

# **I-66 WESTBOUND**

#### TRAFFIC CONTROL POSTS

Post 1W – Facilitate left-turn traffic from I-66 Exit Ramp onto Rte 120 (Glebe Rd) SB

#### **DETOUR ROUTING INSTRUCTIONS**

- Take Exit 71 to Rte 120 (Glebe Rd) SB
- Turn LEFT onto Rte 120 (Glebe Rd) SB
- Continue along Rte 120 (Glebe Rd) for 0.4 mi.
- Turn RIGHT onto Fairfax Dr WB
- Continue along Fairfax Dr for 0.1 mi.
- Take RIGHT exit for the I-66 WB access ramp

#### CHANGEABLE MESSAGE SIGNS\*\*\*\*

DMS 420; I-66 WB at MM 72.4

Page 1: I-66 WEST | CLOSED AHEAD

Page 2: FOLLOW | DETOUR

DMS 350; DMS 360; DMS 370; DMS 380; DMS 390; DMS

400; DMS 1580; DMS 1590; DMS 410

Page 1: I-66 WEST | CLOSED AT EXIT 71 | USE ALT

**ROUTE** 

# COORDINATING AGENCIES

Arlington County Police	McConnell PSTOC	Virginia State Police - Area Office 45
Arlington County TMC	Metropolitan Police Department	
DDOT TMC	US Park Police - GWMP	

Intersection	Operated By	Control Type*	Operation Type**
Fairfax Dr @ Wakefield St	Arlington County		
Fairfax Dr @ Rte 120 (Glebe Rd)	Arlington County		
Rte 120 (Glebe Rd) @ 11th St	Arlington County		
Rte 120 (Glebe Rd) @ Rte 237 (Washington Blvd)	Arlington County		
Rte 120 (Glebe Rd) @ I-66 Exit Ramp	Arlington County		

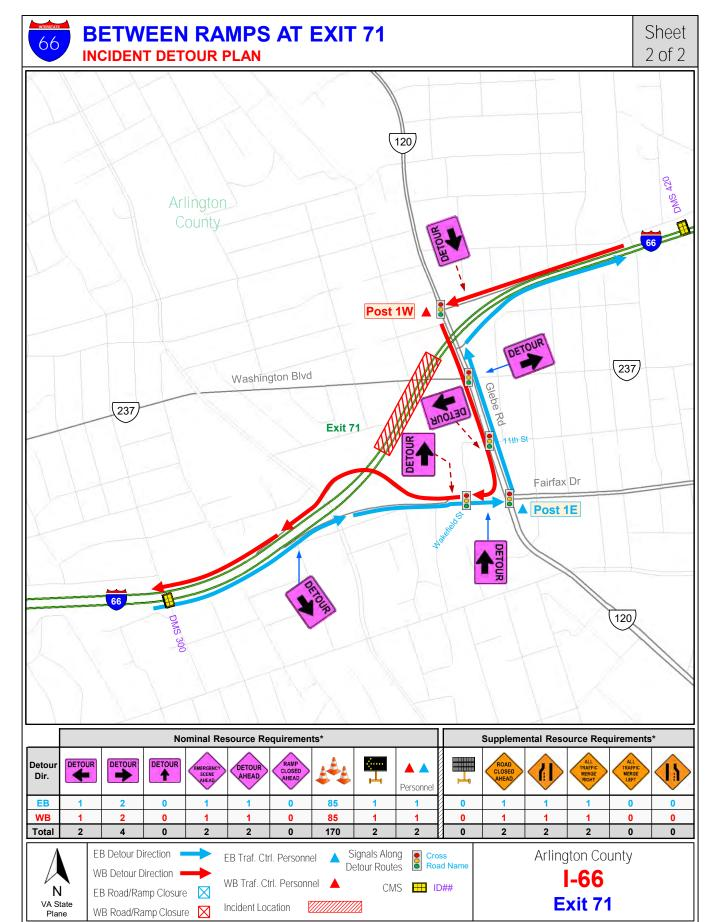
<sup>\*</sup> Control Type: Remote or On-Site







<sup>\*\*</sup> C = Coordinated; U = Uncoordinated; TBC = Time-Base Coordinated









TRAFFIC CONTROL POSTS

Post 1E – Close ramp indicated on map

Post 2E – Facilitate left-turn traffic from Rte 237 (Washington Blvd) EB onto Rte 120 (Glebe Rd) TRAFFIC CONTROL POSTS

**I-66 WESTBOUND** 

Post 1W - Close ramp indicated on map

Post 2W – Facilitate left-turn traffic from I-66 Exit Ramp onto Rte 120 (Glebe Rd) SB

Post 3W – Facilitate left-turn traffic from Rte 237 (Washington Blvd) WB onto the ramp to I-66 WB

#### **DETOUR ROUTING INSTRUCTIONS**

- Take Exit 69 to Fairfax Dr
- Continue along Fairfax Dr for 0.3 mi.
- Go STRAIGHT onto Rte 237 (Washington Blvd) EB
- Continue along Rte 237 (Washington Blvd) for 2.3 mi.
- Turn LEFT onto Rte 120 (Glebe Rd) NB
- Continue along Rte 120 (Glebe Rd) for 0.1 mi.
- Take RIGHT exit for the I-66 EB access ramp

# **DETOUR ROUTING INSTRUCTIONS**

- Take Exit 71 to Rte 120 (Glebe Rd) SB
- Turn LEFT onto Rte 120 (Glebe Rd) SB
- Continue along Rte 120 (Glebe Rd) for 0.1 mi.
- Turn RIGHT onto Rte 237 (Washington Blvd) WB
- Continue along Rte 237 (Washington Blvd) for 2.7 mi.
- Take LEFT exit for the I-66 WB access ramp

#### CHANGEABLE MESSAGE SIGNS\*\*\*\*

DMS 290; I-66 EB at MM 68.1

Page 1: I-66 EAST | CLOSED AHEAD | FOLLOW DETOUR

DMS 280; DMS 1770; DMS 1980; DMS 1780; DMS 1460; DMS 1470; DMS 1480; DMS 1970; DMS 2020; DMS 2030

Page 1: I-66 EAST | CLOSED AT EXIT 69 | USE ALT

**ROUTE** 

# CHANGEABLE MESSAGE SIGNS\*\*\*\*

DMS 420; I-66 WB at MM 72.4

Page 1: I-66 WEST | CLOSED AHEAD

Page 2: FOLLOW | DETOUR

DMS 350; DMS 360; DMS 370; DMS 380; DMS 390; DMS

400; DMS 1580; DMS 1590; DMS 410

Page 1: I-66 WEST | CLOSED AT EXIT 71 | USE ALT

**ROUTE** 

#### **COORDINATING AGENCIES**

Arlington County Police	McConnell PSTOC	Virginia State Police - Area Office 45
Arlington County TMC	Metropolitan Police Department	
DDOT TMC	US Park Police - GWMP	

Intersection	Operated By	Control Type*	Operation Type**
US 29 (Lee Hwy) @ Fairfax Dr	Arlington County		
US 29 (Lee Hwy) @ Rte 237 (Washington Blvd)	Arlington County		
Rte 237 (Washington Blvd) @ N Sycamore St	Arlington County		
Rte 237 (Washington Blvd) @ Ohio St	Arlington County		
Rte 237 (Washington Blvd) @ McKinley Rd	Arlington County		
Rte 237 (Washington Blvd) @ Longfellow St	Arlington County		
Rte 237 (Washington Blvd) @ Patrick Henry Dr	Arlington County		
Rte 237 (Washington Blvd) @ George Mason Dr	Arlington County		
Rte 120 (Glebe Rd) @ Rte 237 (Washington Blvd)	Arlington County		
Rte 120 (Glebe Rd) @ I-66 Exit Ramp	Arlington County		

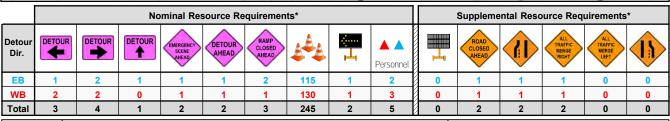
<sup>\*</sup> Control Type: Remote or On-Site

<sup>\*\*</sup> C = Coordinated; U = Uncoordinated; TBC = Time-Base Coordinated











Exit 69

**EB** Detour Direction WB Detour Direction EB Road/Ramp Closure

WB Road/Ramp Closure



Incident Location

Exit 71



CMS



**Arlington County I-66** Exit 69 to Exit 71









# **I-66 WESTBOUND**

TRAFFIC CONTROL POSTS

# TRAFFIC CONTROL POSTS

Post 1W – Facilitate left-turn traffic from N Sycamore St NB

Post 1E – Facilitate left-turn traffic from N Sycamore St SB to the I-66 EB access ramp

onto Rte 237 (Washington Blvd) WB
Post 2W – Facilitate left-turn traffic from N Westmoreland St
NB onto the ramp to I-66 WB

#### **DETOUR ROUTING INSTRUCTIONS**

#### **DETOUR ROUTING INSTRUCTIONS**

• Take Exit 69 to Fairfax Dr

Take Exit 69 to N Sycamore St NB

Continue along Fairfax Dr for 0.3 mi.

- Turn RIGHT onto N Sycamore St NB
- Go STRAIGHT onto Rte 237 (Washington Blvd) EB
   Continue along Rte 237 (Washington Blvd) for 0.1 mi.
- Continue along N Sycamore St for 0.1 mi.

Turn RIGHT onto N Sycamore St SB

- Turn LEFT onto Rte 237 (Washington Blvd) WB
- Continue along N Sycamore St for 0.2 mi.
- Continue along Rte 237 (Washington Blvd) for 0.4 mi.
- Take LEFT exit for the I-66 EB access ramp
- Take LEFT exit for the I-66 WB access ramp

# **CHANGEABLE MESSAGE SIGNS\*\*\*\***

# CHANGEABLE MESSAGE SIGNS\*\*\*\*

DMS 290; I-66 EB at MM 68.1

DMS 430; I-66 WB at MM 69.9

Page 1: I-66 EAST | CLOSED AHEAD | FOLLOW DETOUR

Page 1: I-66 WEST | CLOSED AHEAD | FOLLOW DETOUR

DMS 280; DMS 1770; DMS 1980; DMS 1780; DMS 1460;

DMS 420; DMS 350; DMS 360; DMS 370; DMS 380; DMS

DMS 1470; DMS 1480; DMS 1970; DMS 2020; DMS 2030

390; DMS 1580; DMS 1590; DMS 1390

Page 1: I-66 EAST | CLOSED AT EXIT 69 | USE ALT ROUTE

Page 1: I-66 WEST | CLOSED AT EXIT 69 | USE ALT ROUTE

# **COORDINATING AGENCIES**

Arlington County Police	McConnell PSTOC	Virginia State Police - Area Office 45
Arlington County TMC	Metropolitan Police Department	
DDOT TMC	US Park Police - GWMP	

Intersection	Operated By	Control Type*	Operation Type**
US 29 (Lee Hwy) @ Fairfax Dr	Arlington County		
US 29 (Lee Hwy) @ Rte 237 (Washington Blvd)	Arlington County		
Rte 237 (Washington Blvd) @ N Sycamore St	Arlington County		
N Sycamore St @ I-66 Exit Ramp	Arlington County		
N Sycamore St @ 19th St	Arlington County		
N Sycamore St @ N Westmoreland St	Arlington County		

<sup>\*</sup> Control Type: Remote or On-Site







<sup>\*\*</sup> C = Coordinated; U = Uncoordinated; TBC = Time-Base Coordinated

Signals Along

**Detour Routes** 

CMS

**Ⅲ** ID##



WB Detour Direction

EB Road/Ramp Closure

Ν

VA State

EB Traf. Ctrl. Personnel

WB Traf. Ctrl. Personnel



**I-66** 

Exit 69





# TRAFFIC CONTROL POSTS

Post 1E – Facilitate left-turn traffic from Westmoreland St SB onto Fairfax Dr EB

Post 2E – Facilitate left-turn traffic from N Sycamore St SB onto the ramp to I-66 EB

#### **DETOUR ROUTING INSTRUCTIONS**

- Take Exit 68 to Westmoreland St SB
- Continue along Westmoreland St for 0.1 mi.
- Turn LEFT onto Fairfax Dr
- Continue along Fairfax Dr for 0.3 mi.
- Go STRAIGHT onto Rte 237 (Washington Blvd) EB
- Continue along Rte 237 (Washington Blvd) for 0.3 mi.
- Turn RIGHT onto N Sycamore St
- Continue along N Sycamore St for 0.2 mi.
- Take LEFT exit for the I-66 EB access ramp

# **CHANGEABLE MESSAGE SIGNS\*\*\*\***

DMS 290; I-66 EB at MM 68.1

Page 1: I-66 EAST | CLOSED AHEAD | FOLLOW DETOUR

PCMS; I-66 EB 3.0 mi. prior to Exit 68 Page 1: I-66 E | CLOSED | AT EX 68

Page 2: USE | ALT | ROUTE

DMS 1770; DMS 1980; DMS 1780; DMS 1460; DMS 1470;

DMS 1480; DMS 1970; DMS 2020; DMS 2030

Page 1: I-66 EAST | CLOSED AT EXIT 68 | USE ALT

**ROUTE** 

#### **I-66 WESTBOUND**

# TRAFFIC CONTROL POSTS

Post 1W – Facilitate left-turn traffic from N Sycamore St NB onto Rte 237 (Washington Blvd) WB

Post 2W – Facilitate left-turn traffic from N Westmoreland St NB onto the ramp to I-66 WB

#### **DETOUR ROUTING INSTRUCTIONS**

- Take Exit 69 to N Sycamore St NB
- Continue along N Sycamore St for 0.1 mi.
- Turn LEFT onto Rte 237 (Washington Blvd)
- Continue along Rte 237 (Washington Blvd) for 0.5 mi.
- Take LEFT exit for the I-66 WB access ramp

# **CHANGEABLE MESSAGE SIGNS\*\*\*\***

DMS 450; I-66 WB at MM 69.6

Page 1: I-66 WEST | CLOSED AHEAD | FOLLOW DETOUR

DMS 420; DMS 350; DMS 360; DMS 370; DMS 380; DMS

390; DMS 1580; DMS 1590; DMS 1390

Page 1: I-66 WB | CLOSED AT EXIT 69 | USE ALT

ROUTE

#### **COORDINATING AGENCIES**

Arlington County Police	McConnell PSTOC	Virginia State Police - Area Office 45
Arlington County TMC	Metropolitan Police Department	
DDOT TMC	US Park Police - GWMP	

Intersection	Operated By	Control Type*	Operation Type**
US 29 (Lee Hwy) @ Fairfax Dr	Arlington County		
US 29 (Lee Hwy) @ Rte 237 (Washington Blvd)	Arlington County		
Rte 237 (Washington Blvd) @ N Sycamore St	Arlington County		
N Sycamore St @ I-66 Exit Ramp	Arlington County		
N Sycamore St @ Westmoreland St	Arlington County		
Westmoreland St @ I-66 Entrance Ramp	Arlington County		

<sup>\*</sup> Control Type: Remote or On-Site

<sup>\*\*</sup> C = Coordinated; U = Uncoordinated; TBC = Time-Base Coordinated







CMS

**Ⅲ** ID##



Exit 68 to Exit 69





Incident Location

EB Road/Ramp Closure

WB Road/Ramp Closure

Ν

VA State

Plane

# TRAFFIC CONTROL POSTS

Post 1E – Close ramp indicated on map

Post 2E - Close ramp indicated on map

Post 3E - Close ramp indicated on map

Post 4E – Close ramp indicated on map

Post 5E - Close ramp indicated on map

Post 6E – Facilitate left-turn traffic from Rte 7 (Leesburg Pk) EB onto US 29 (Washington St) NB

Post 7E – Facilitate left-turn traffic from N Sycamore St SB onto the ramp to I-66 EB

# DETOUR ROUTING INSTRUCTIONS (To I-66 EB)\*\*\*

- Take Exit 66 to Rte 7 (Leesburg Pk) EB
- Continue along Rte 7 (Leesburg Pk) for 1.6 mi.
- Note that Rte 7 (Leesburg Pk) becomes Rte 7 (Broad St) in City of Falls Church
- Turn LEFT onto US 29 (Washington St) NB
- Continue along US 29 (Washington St) for 0.4 mi.
- Note that US 29 (Washington St) becomes US 29 (Lee Hwy) outside City of Falls Church limits
- Turn RIGHT onto Rte 237 (Washington Blvd) EB
- Continue along Rte 237 (Washington Blvd) for 0.1 mi.
- Turn RIGHT onto N Sycamore St SB
- Continue along N Sycamore St for 0.2 mi.
- Take LEFT exit for the I-66 EB access ramp

#### DETOUR ROUTING INSTRUCTIONS (From Rte 267 EB)\*\*\*

- Take Exit 18 to I-495 SB
- Continue along I-495 SB for 1.0 mi.
- Take Exit 47B to Rte 7 (Leesburg Pk) EB
- Continue along Rte 7 (Leesburg Pk) for 3.2 mi.
- Note that Rte 7 (Leesburg Pk) becomes Rte 7 (Broad St) in City of Falls Church
- Turn LEFT onto US 29 (Washington St) NB
- Continue along US 29 (Washington St) for 0.4 mi.
- Note that US 29 (Washington St) becomes US 29 (Lee Hwy) outside City of Falls Church limits
- Turn RIGHT onto Rte 237 (Washington Blvd) EB
- Continue along Rte 237 (Washington Blvd) for 0.1 mi.
- Turn RIGHT onto N Sycamore St SB
- Continue along N Sycamore St for 0.2 mi.

\*\*\*DETOURS OCCUR SIMULTANEOUSLY

• Take LEFT exit for the I-66 EB access ramp

# **I-66 WESTBOUND**

# TRAFFIC CONTROL POSTS

Post 1W - Close ramp indicated on map

Post 2W – Facilitate left-turn traffic from N Sycamore St NB onto Rte 237 (Washington Blvd) WB

Post 3W – Facilitate left-turn traffic from Rte 237 (Washington Blvd) WB onto US 29 (Lee Hwy) WB

# DETOUR ROUTING INSTRUCTIONS (To I-66 WB)\*\*\*

- Take Exit 69 to N Sycamore St NB
- Turn RIGHT onto N Sycamore St NB
- Continue along N Sycamore St for 0.1 mi.
- Turn LEFT onto Rte 237 (Washington Blvd) WB
- Continue along Rte 237 (Washington Blvd) for 0.1 mi.
- Turn LEFT onto US 29 (Lee Hwy) WB
- Continue along US 29 (Lee Hwy) for 0.7 mi.
- Note that US 29 (Lee Hwy) becomes US 29 (Washington St) in City of Falls Church
- Turn RIGHT onto Rte 7 (Broad St) WB
- Continue along Rte 7 (Broad St) for 1.8 mi.
- Note that Rte 7 (Broad St) becomes Rte 7 (Leesburg Pk) outside City of Falls Church limits
- Take RIGHT exit for the I-66 WB access ramp

#### DETOUR ROUTING INSTRUCTIONS (To Rte 267 WB)\*\*\*

- Take Exit 69 to N Sycamore St NB
- Turn RIGHT onto N Sycamore St NB
- Continue along N Sycamore St for 0.1 mi.
- Turn LEFT onto Rte 237 (Washington Blvd) WB
- Continue along Rte 237 (Washington Blvd) for 0.1 mi
- Turn LEFT onto US 29 (Lee Hwy) WB
- Continue along US 29 (Lee Hwy) for 0.7 mi.
- Note that US 29 (Lee Hwy) becomes US 29 (Washington St) in City of Falls Church
- Turn RIGHT onto Rte 7 (Broad St) WB
- Continue along Rte 7 (Broad St) for 3.1 mi.
- Note that Rte 7 (Broad St) becomes Rte 7 (Leesburg Pk) outside City of Falls Church limits
- Take RIGHT exit for the I-495 NB access ramp
- Continue along I-495 NB for 1.1 mi.
- Take RIGHT exit for the Rte 267 (Dulles Toll Rd) access ramp

\*\*\*DETOURS OCCUR SIMULTANEOUSLY

\*\*\*\* Suggested messages may be modified by the TOC operator.









# CHANGEABLE MESSAGE SIGNS\*\*\*\*

DMS 280; I-66 EB at MM 66.5

Page 1: I-66 EAST | CLOSED AHEAD | FOLLOW

DETOUR

DMS 230; DMS 1780; DMS 1770; DMS1980; DMS 1460;

DMS 1470; DMS 1480; DMS 1970; DMS 2020; DMS 2030;

**DMS 180** 

Page 1: I-66 EAST | CLOSED AT EXIT 66 | USE ALT

**ROUTE** 

PCMS; Rte 267 (Dulles Toll Rd) EB 1.0 mi. prior to Exit 18

Page 1: I-66 E | CLOSED | AHEAD

Page 2: FOLLOW | DETOUR

PCMS; Rte 267 (Dulles Toll Rd) EB 4.0 mi. prior to Exit 18

Page 1: I-66 E | CLOSED | AT EX 66

Page 2: USE | ALT | ROUTE

#### **I-66 WESTBOUND**

CHANGEABLE MESSAGE SIGNS\*\*\*\*

DMS 430; I-66 WB at MM 69.9

Page 1: I-66 WEST | CLOSED AHEAD | FOLLOW

**DETOUR** 

DMS 420; DMS 450; DMS 350; DMS 360; DMS 370; DMS

380; DMS 390; DMS 1580; DMS 1590; DMS 1390

Page 1: I-66 WEST | CLOSED AT EXIT 69 | USE ALT

**ROUTE** 

PCMS-WB; Rte 7 (Leesburg Pk) WB 0.25 mi. prior to Exit 66

Page 1: I-66 W | EXIT | RIGHT

Page 2: RTE 267 | STRAIGHT | AHEAD

# **COORDINATING AGENCIES**

Arlington County Police	DDOT TMC	US Park Police - GWMP
Arlington County TMC	McConnell PSTOC	Virginia State Police - Area Office 45
City of Falls Church Police	Metropolitan Police Department	











Intersection	Operated By	Control Type*	Operation Type**
Rte 7 (Leesburg Pk) @ Lisle Ave	VDOT	Remote	TBC
Rte 7 (Leesburg Pk) @ George C Marshall Dr	VDOT	Remote	TBC
Rte 7 (Leesburg Pk) @ Evans Ct	VDOT	Remote	
Rte 7 (Leesburg Pk) @ Pimmit Dr	VDOT	Remote	TBC
Rte 7 (Leesburg Pk) @ Idylwood Rd	VDOT	Remote	TBC
Rte 7 (Leesburg Pk) @ I-66 Exit Ramp	VDOT	Remote	TBC
Rte 7 (Broad St) @ Shreve Rd	VDOT	Remote	TBC
Rte 7 (Broad St) @ Birch St	City of Falls Church	On-Site	С
Rte 7 (Broad St) @ West St	City of Falls Church	On-Site	С
Rte 7 (Broad St) @ Spring St	City of Falls Church	On-Site	С
Rte 7 (Broad St) @ Lee St	City of Falls Church	On-Site	С
Rte 7 (Broad St) @ Virginia Ave	City of Falls Church	On-Site	С
Rte 7 (Broad St) @ Annandale Rd	City of Falls Church	On-Site	С
Rte 7 (Broad St) @ Little Falls St	City of Falls Church	On-Site	С
Rte 7 (Broad St) @ Maple Ave	City of Falls Church	On-Site	С
Rte 7 (Broad St) @ US 29 (Washington St)	City of Falls Church	On-Site	С
US 29 (Washington St) @ Park Ave	City of Falls Church	On-Site	С
US 29 (Washington St) @ Columbia St	City of Falls Church	On-Site	С
US 29 (Washington St) @ Gresham PI	City of Falls Church	On-Site	С
US 29 (Lee Hwy) @ Fairfax Dr			
US 29 (Lee Hwy) @ Rte 237 (Washington Blvd)			
Rte 237 (Washington Blvd) @ N Sycamore St			
N Sycamore St @ I-66 Exit Ramp			
N Sycamore St @ 19th St			


<sup>\*</sup> Control Type: Remote or On-Site







<sup>\*\*</sup> C = Coordinated; U = Uncoordinated; TBC = Time-Base Coordinated



7

2

2







0

0

EB/SB

NB/NE

2

3

0

2

5

420

115

# TRAFFIC CONTROL POSTS

Post 1S – Close ramp indicated on map

Post 2S – Close ramp indicated on map

Post 3S – Close ramp indicated on map Post 4S – Close ramp indicated on map

Post 5S – Facilitate thru traffic from Washington Blvd NB onto roundabout

Post 6S – Facilitate thru traffic from roundabout onto S Arlington Blvd SB

Post 7S - Close ramp indicated on map

## **DETOUR ROUTING INSTRUCTIONS**

- Take Exit 10C to GW Pkwy NB
- Continue along GW Pkwy for 0.6 mi.
- Take LEFT onto S Arlington Blvd NB
- Continue along S Arlington Blvd for 0.1 mi.
- · Take LEFT onto S Washington Blvd SB
- Continue along S Washington Blvd for 1.7 mi
- Take LEFT exit for the I-395 SB access ramp

## CHANGEABLE MESSAGE SIGNS\*\*\*\*

PCMS; I-395 SB 1.0 mi prior to Exit 10 Page 1: I-395 S | CLOSED | AHEAD

Page 2: FOLLOW | DETOUR

PCMS; I-395 SB 3.0 mi prior to Exit 10 Page 1: I-395 S | CLOSED | AT EX 10

Page 2: USE | ALT | ROUTE

#### **I-395 NORTHBOUND**

TRAFFIC CONTROL POSTS

Post 1N – Close ramp indicated on map Post 2N – Close ramp indicated on map

Post 3N - Close ramp indicated on map

Post 4N – Close ramp indicated on map

Post 5N - Close ramp indicated on map

#### **DETOUR ROUTING INSTRUCTIONS**

- Take Exit 8B to Rte 27 (Washington Blvd) EB
- Continue along Rte 27 (Washington Blvd) EB for 1.1 mi.
- Take RIGHT onto GW Pkwy SB
- Continue along GW Pkwy for 0.8 mi.
- Take RIGHT exit for the I-395 NB access ramp

#### CHANGEABLE MESSAGE SIGNS\*\*\*\*

PCMS; I-395 NB 1.0 mi prior to Exit 8

Page 1: I-395 N | CLOSED | AHEAD

Page 2: FOLLOW | DETOUR

PCMS; I-395 NB 3.0 mi prior to Exit 8

Page 1: I-395 N | CLOSED | AT EX 8

Page 2: USE | ALT | ROUTE

#### COORDINATING AGENCIES

Arlington County Police	McConnell PSTOC	Virginia State Police - Area Office 45
Arlington County TMC	Metropolitan Police Department	
DDOT TMC	US Park Police - GWMP	







**Detour Routes** 

CMS

**Ⅲ** ID##



**I-395** 

Exit 8 to Exit 10





NB Traf. Ctrl. Personnel

Incident Location

NB Detour Direction

SB Road/Ramp Closure

NB Road/Ramp Closure

Ν

VA State

Plane

I-395 SOUTHBOUND	I-395 NORTHBOUND
TRAFFIC CONTROL POSTS	TRAFFIC CONTROL POSTS
Post 1S – Close ramp indicated on map Post 2S – Close ramp indicated on map	NONE
<ul> <li>DETOUR ROUTING INSTRUCTIONS</li> <li>Take Exit 8A to Rte 27 (Washington Blvd) SB</li> <li>Continue along Rte 27 (Washington Blvd) for 0.7 mi.</li> <li>Take LEFT exit for the I-395 SB access ramp</li> <li>Continue along the ramp for 0.1 mi.</li> <li>Take RIGHT exit for the I-395 SB access ramp</li> </ul>	<ul> <li>DETOUR ROUTING INSTRUCTIONS</li> <li>Take Exit 8A to Rte 27 (Washington Blvd) NB</li> <li>Continue along Rte 27 (Washington Blvd) for 0.1 mi.</li> <li>Take LEFT exit for the I-395 NB access ramp</li> </ul>
CHANGEABLE MESSAGE SIGNS****  DMS 1050; I-395 SB at MM 9.1  Page 1: I-395 S   CLOSED   AHEAD  Page 2: FOLLOW   DETOUR  PCMS; I-395 SB 3.0 mi prior to Exit 8	CHANGEABLE MESSAGE SIGNS****  PCMS; I-395 NB 1.0 mi. prior to Exit 8  Page 1: I-395 N   CLOSED   AHEAD  Page 2: FOLLOW   DETOUR  PCMS; I-395 NB 3.0 mi. prior to Exit 8
Page 1: I-395 S   CLOSED   AT EX 8	Page 1: I-395 N   CLOSED   AT EX 8

## **COORDINATING AGENCIES**

Page 2: USE | ALT | ROUTE

Arlington County Police	McConnell PSTOC	Virginia State Police - Area Office 45
Arlington County TMC	Metropolitan Police Department	
DDOT TMC	US Park Police - GWMP	

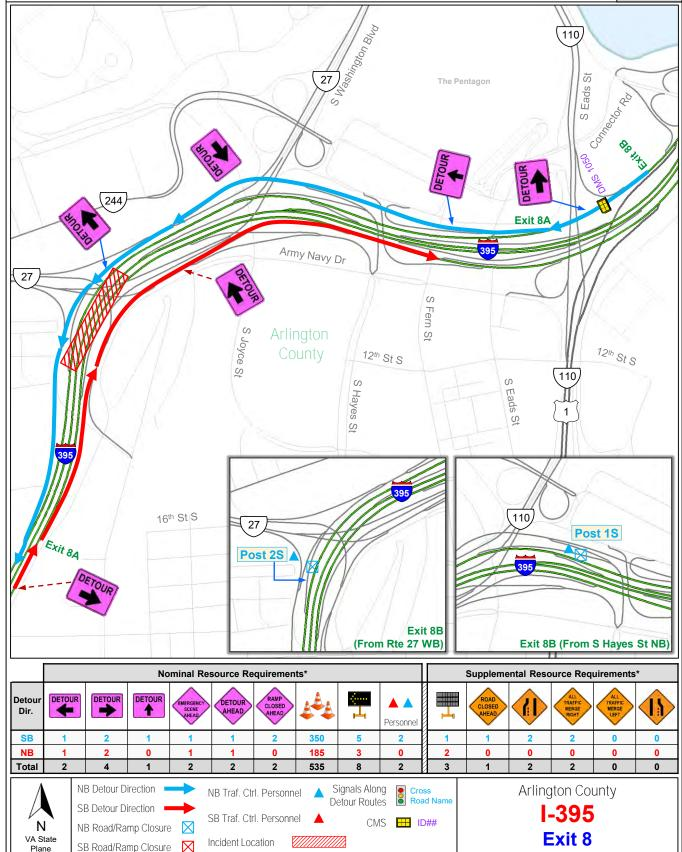
Page 2: USE | ALT | ROUTE

















## I-395 SOUTHBOUND

#### TRAFFIC CONTROL POSTS

Post 1S – Close ramp indicated on map Post 2S – Close ramp indicated on map

Post 3S - Close ramp indicated on map

#### **DETOUR ROUTING INSTRUCTIONS**

- Take Exit 8C to US 1 (Jefferson Davis Hwy) SB
- Continue along US 1 (Jefferson Davis Hwy) for 1.4 mi.
- Turn RIGHT onto Rte 120 (S Glebe Rd) WB
- Continue along Rte 120 (S Glebe Rd) for 1.5 mi.
- Take RIGHT exit for the I-395 SB access ramp

#### CHANGEABLE MESSAGE SIGNS\*\*\*\*

PCMS; I-395 SB 1.0 mi. prior to Exit 8 Page 1: I-395 S | CLOSED | AHEAD Page 2: FOLLOW | DETOUR

PCMS; I-395 SB 3.0 mi. prior to Exit 8
Page 1: I-395 S | CLOSED | AT EX 8

Page 2: USE | ALT | ROUTE

#### **I-395 NORTHBOUND**

TRAFFIC CONTROL POSTS

Post 1N – Close ramp indicated on map

Post 2N – Close ramp indicated on map

Post 3N – Facilitate left-turn traffic from Rte 120 (S Glebe Rd) EB onto US 1 (Jefferson Davis Hwy) NB

#### **DETOUR ROUTING INSTRUCTIONS**

- Take Exit 7 to Rte 120 (S Glebe Rd)
- Turn RIGHT onto Rte 120 (S Glebe Rd) WB
- Continue along Rte 120 (S Glebe Rd) for 1.5 mi.
- Turn LEFT onto US 1 (Jefferson Davis Hwy) NB
- Continue along US 1 (Jefferson Davis Hwy) for 1.4 mi.
- Take RIGHT exit for the I-395 NB access ramp

#### CHANGEABLE MESSAGE SIGNS\*\*\*\*

PCMS; I-395 NB 2.5 mi. prior to Exit 7
Page 1: I-395 N | CLOSED | AHEAD
Page 2: FOLLOW | DETOUR

DMS 980; I-395 NB at MM 1.6

Page 1: I-395 N | CLOSED | AT EXIT 7

Page 2: USE | ALT | ROUTE

#### COORDINATING AGENCIES

Alexandria Police	Arlington County TMC	Metropolitan Police Department
Alexandria T&ES	DDOT TMC	US Park Police - GWMP
Arlington County Police	McConnell PSTOC	Virginia State Police - Area Office 45

Intersection	Operated By	Control Type*	Operation Type**
Rte 120 (S Glebe Rd) @ 26th Rd			
Rte 120 (S Glebe Rd) @ S Four Mile Run Dr			
Rte 120 (S Glebe Rd) @ S Meade St			
Rte 120 (S Glebe Rd) @ S Arlington Ridge Rd			
Rte 120 (S Glebe Rd) @ S Eads St			
US 1 (Jefferson Davis Hwy) @ Rte 120 (S Glebe Rd)			
US 1 (Jefferson Davis Hwy) @ 33rd St			
US 1 (Jefferson Davis Hwy) @ 27th St			
US 1 (Jefferson Davis Hwy) @ 20th St			
Rte 3 (Plank Rd) @ Gateway Blvd			

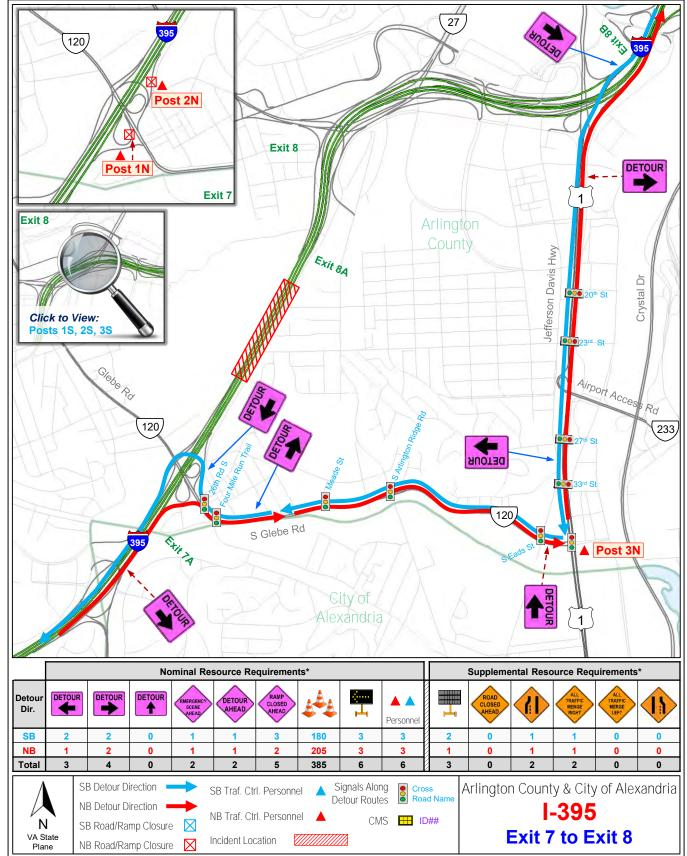
<sup>\*</sup> Control Type: Remote or On-Site








<sup>\*\*</sup> C = Coordinated; U = Uncoordinated; TBC = Time-Base Coordinated

















I-395 SOUTHBOUND	I-395 NORTHBOUND
TRAFFIC CONTROL POSTS	TRAFFIC CONTROL POSTS
NONE	Post 1N – Close ramp indicated on map Post 2N – Close ramp indicated on map Post 3N – Facilitate left-turn traffic from Rte 120 (S Glebe Rd) EB onto US 1 (Jefferson Davis Hwy) NB
DETOUR ROUTING INSTRUCTIONS	DETOUR ROUTING INSTRUCTIONS
<ul> <li>Take Exit 7 to Rte 120 (Glebe Rd) WB</li> <li>Take LEFT exit for the I-395 SB access ramp</li> </ul>	<ul> <li>Take Exit 7 to Rte 120 (S Glebe Rd)</li> <li>Turn RIGHT onto Rte 120 (S Glebe Rd) WB</li> <li>Continue along Rte 120 (S Glebe Rd) for 1.5 mi.</li> <li>Turn LEFT onto US 1 (Jefferson Davis Hwy) NB</li> <li>Continue along US 1 (Jefferson Davis Hwy) for 1.4 mi.</li> <li>Take RIGHT exit for the I-395 NB access ramp</li> </ul>
CHANGEABLE MESSAGE SIGNS****	CHANGEABLE MESSAGE SIGNS****
PCMS; I-395 SB 1.0 mi. prior to Exit 7 Page 1: I-395 S   CLOSED   AHEAD Page 2: FOLLOW   DETOUR PCMS; I-395 SB 3.0 mi. prior to Exit 7 Page 1: I-395 S   CLOSED   AHEAD Page 2: USE   ALT   ROUTE	PCMS; I-395 NB 1.0 mi. prior to Exit 7 Page 1: I-395 N   CLOSED   AHEAD Page 2: FOLLOW   DETOUR DMS 980; I-395 NB at MM 1.6 Page 1: I-395 N   CLOSED   AT EXIT 7 Page 2: USE   ALT   ROUTE

## **COORDINATING AGENCIES**

Alexandria Police	Arlington County TMC	Virginia State Police - Area Office 45
Alexandria T&ES	DDOT TMC	
Arlington County Police	McConnell PSTOC	

Intersection	Operated By	Control Type*	Operation Type**
Rte 120 (S Glebe Rd) @ 26th Rd			
Rte 120 (S Glebe Rd) @ S Four Mile Run Dr			
Rte 120 (S Glebe Rd) @ S Meade St			
Rte 120 (S Glebe Rd) @ S Arlington Ridge Rd			
Rte 120 (S Glebe Rd) @ S Eads St			
US 1 (Jefferson Davis Hwy) @ Rte 120 (S Glebe Rd)			
US 1 (Jefferson Davis Hwy) @ 33rd St			
US 1 (Jefferson Davis Hwy) @ 27th St			
US 1 (Jefferson Davis Hwy) @ 20th St			
Rte 3 (Plank Rd) @ Gateway Blvd			

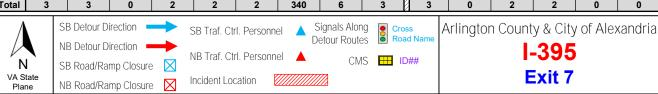
<sup>\*</sup> Control Type: Remote or On-Site







<sup>\*\*</sup> C = Coordinated; U = Uncoordinated; TBC = Time-Base Coordinated









#### **I-395 NORTHBOUND I-395 SOUTHBOUND** TRAFFIC CONTROL POSTS TRAFFIC CONTROL POSTS Post 1S – Close ramp indicated on map Post 1N – Close ramp indicated on map **DETOUR ROUTING INSTRUCTIONS DETOUR ROUTING INSTRUCTIONS** • Take Exit 7 to Rte 120 (Glebe Rd) WB • Take Exit 6 to S Shirlington Rd NB • Take RIGHT exit for the I-395 SB access ramp • Continue along S Shirlington Rd for 0.4 mi. • Turn RIGHT onto 24th Rd SB • Continue along 24th Rd for 0.2 mi. • Turn RIGHT onto Rte 120 (S Glebe Rd) EB Continue along Rte 120 (S Glebe Rd) for 0.1 mi. • Take RIGHT exit for the I-395 NB access ramp CHANGEABLE MESSAGE SIGNS\*\*\*\* CHANGEABLE MESSAGE SIGNS\*\*\*\* PCMS; I-395 SB 1.0 mi. prior to Exit 7 PCMS; I-395 NB 1.0 mi. prior to Exit 6 Page 1: I-395 S | CLOSED | AHEAD Page 1: I-395 N | CLOSED | AHEAD Page 2: FOLLOW | DETOUR Page 2: FOLLOW | DETOUR PCMS; I-395 SB 3.0 mi. prior to Exit 7 DMS 980; I-395 NB at MM 1.6 Page 1: I-395 S | CLOSED | AHEAD Page 1: I-395 N | CLOSED | AT EXIT 6 Page 2: USE | ALT | ROUTE Page 2: USE | ALT | ROUTE

## **COORDINATING AGENCIES**

Alexandria Police	Arlington County TMC	Virginia State Police - Area Office 45
Alexandria T&ES	DDOT TMC	
Arlington County Police	McConnell PSTOC	

Intersection	Operated By	Control Type*	Operation Type**
S Shirlington Dr @ S Arlington Mill Dr			
S Shirlington Dr @ S Four Mile Run Dr			
S Shirlington Dr @ 24th Rd S			
Rte 120 (S Glebe Rd) @ 24th Rd S			


<sup>\*</sup> Control Type: Remote or On-Site







<sup>\*\*</sup> C = Coordinated; U = Uncoordinated; TBC = Time-Base Coordinated









# **I-395 SOUTHBOUND**

## TRAFFIC CONTROL POSTS

Post 1S - Close ramp indicated on map Post 2S - Close ramp indicated on map

#### **DETOUR ROUTING INSTRUCTIONS**

- Take Exit 7 to Rte 120 (Glebe Rd) WB
- Take Exit to Rte 402 (Quaker Ln) SB
- Continue along Rte 402 (N Quaker Ln) for 0.8 mi.
- Turn RIGHT onto Rte 7 (King St) WB
- Continue along Rte 7 (King St) for 0.6 mi.
- Take RIGHT exit for the I-395 SB access ramp

#### CHANGEABLE MESSAGE SIGNS\*\*\*\*

PCMS; I-395 SB 1.0 mi. prior to Exit 7 Page 1: I-395 S | CLOSED | AHEAD Page 2: FOLLOW | DETOUR PCMS; I-395 SB 3.0 mi. prior to Exit 7

Page 1: I-395 S | CLOSED | AHEAD

Page 2: USE | ALT | ROUTE

#### **I-395 NORTHBOUND**

TRAFFIC CONTROL POSTS

Post 1N – Close ramp indicated on map

Post 2N - Close ramp indicated on map

Post 3N – Facilitate left-turn traffic from Rte 7 (King St) EB onto Rte 402 (N Quaker Ln) NB

#### **DETOUR ROUTING INSTRUCTIONS**

- Take Exit 5 to Rte 7 (King St) EB
- Continue along Rte 7 (King St) for 0.6 mi.
- Turn LEFT onto Rte 402 (N Quaker Ln) NB
- Continue along Rte 402 (N Quaker Ln) for 0.8 mi.
- Take RIGHT exit for the I-395 NB access ramp

#### CHANGEABLE MESSAGE SIGNS\*\*\*\*

PCMS; I-395 NB 1.0 mi. prior to Exit 5 Page 1: I-395 N | CLOSED | AHEAD Page 2: FOLLOW | DETOUR

DMS 980; I-395 NB at MM 1.6

Page 1: I-395 N | CLOSED | AT EXIT 5

Page 2: USE | ALT | ROUTE

#### COORDINATING AGENCIES

Alexandria Police	Arlington County TMC	
Alexandria T&ES	McConnell PSTOC	
Arlington County Police	Virginia State Police - Area Office 45	

Intersection	Operated By	Control Type*	Operation Type**
Rte 7 (King St) @ Menokin Dr			
Rte 7 (King St) @ N Dearing St			
Rte 7 (King St) @ S Taylor St			
Rte 7 (King St) @ Rte 402 (N Quaker Ln)			
Rte 402 (N Quaker Ln) @ Fern St			
Rte 402 (N Quaker Ln) @ 32nd Rd			

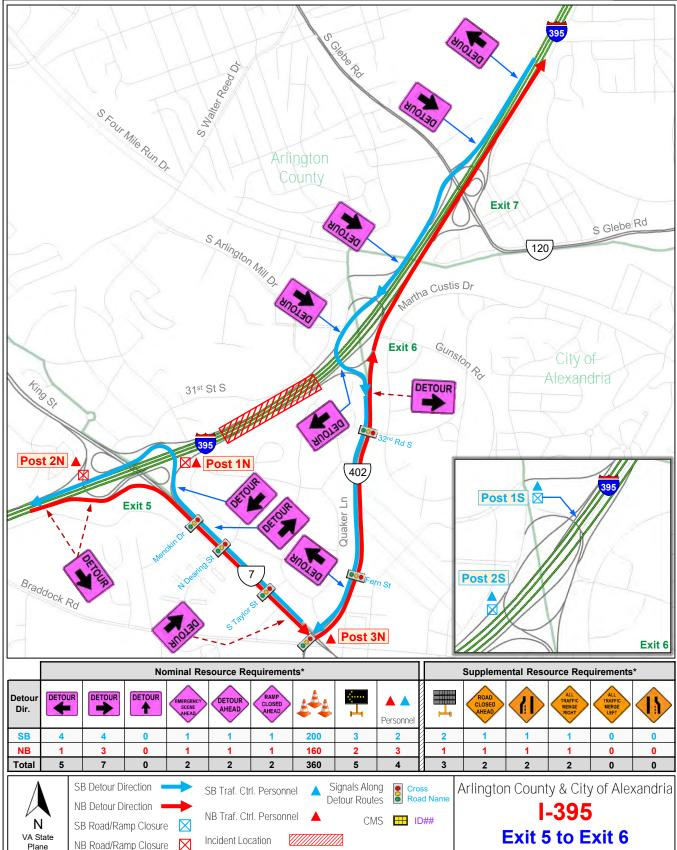
<sup>\*</sup> Control Type: Remote or On-Site







<sup>\*\*</sup> C = Coordinated; U = Uncoordinated; TBC = Time-Base Coordinated









#### **I-395 SOUTHBOUND**

#### TRAFFIC CONTROL POSTS

Post 1S - Close ramp indicated on map

Post 2S - Close ramp indicated on map

Post 3S – Facilitate left-turn traffic from Rte 7 (King St Rd) WB onto N Beauregard St SB

Post 4S – Facilitate left-turn traffic from N Beauregard St SB onto Rte 420 (Seminary Rd) SB

#### **DETOUR ROUTING INSTRUCTIONS**

- Take Exit 5 to Rte 7 (King St) WB
- Continue along Rte 7 (King St) for 0.8 mi.
- Turn LEFT onto N Beauregard St SB
- Continue along N Beauregard St for 0.8 mi.
- Turn LEFT onto Seminary Rd SB
- Take RIGHT exit for the I-395 SB access ramp

#### **CHANGEABLE MESSAGE SIGNS\*\*\*\***

PCMS; I-395 SB 1.0 mi. prior to Exit 5 Page 1: I-395 S | CLOSED | AHEAD

Page 2: FOLLOW | DETOUR

PCMS; I-395 SB 1.0 mi. prior to Exit 5 Page 1: I-395 S | CLOSED | AHEAD

Page 2: USE | ALT | ROUTE

#### **I-395 NORTHBOUND**

TRAFFIC CONTROL POSTS

Post 1N – Close ramp indicated on map Post 2N – Close ramp indicated on map and facilitate left-

(Seminary Rd) NB

#### **DETOUR ROUTING INSTRUCTIONS**

- Take Exit 4 to Rte 420 (Seminary Rd) NB
- Continue along Rte 420 (Seminary Rd) for 0.3 mi.

turn traffic from I-395 NB ramp onto Rte 420

- Turn RIGHT onto N Beauregard St NB
- Continue along N Beauregard St for 0.8 mi.
- Turn RIGHT onto Rte 7 (King St) NB
- Continue along Rte 7 (King St) for 0.5 mi.
- Take RIGHT exit for the I-395 NB access ramp

#### CHANGEABLE MESSAGE SIGNS\*\*\*\*

PCMS; I-395 NB 1.0 mi. prior to Exit 4

Page 1: I-395 N | CLOSED | AHEAD

Page 2: FOLLOW | DETOUR DMS 980; I-395 NB at MM 1.6

Page 1: I-395 N | CLOSED | AT EXIT 6

Page 2: USE | ALT | ROUTE

#### **COORDINATING AGENCIES**

Alexandria Police	Arlington County TMC	
Alexandria T&ES	McConnell PSTOC	
Arlington County Police	Virginia State Police - Area Office 45	

Intersection	Operated By	Control Type*	Operation Type**
Rte 420 (Seminary Rd) @ I-395 Exit Ramp	City of Alexandria	Remote	TBC
Rte 420 (Seminary Rd) @ I-395 Entrance Ramp	City of Alexandria	Remote	TBC
Rte 420 (Seminary Rd) @ I-395 Exit Ramp	City of Alexandria	Remote	TBC
Rte 420 (Seminary Rd) @ Mark Center Ave	City of Alexandria	Remote	TBC
Rte 420 (Seminary Rd) @ N Beauregard St	City of Alexandria	Remote	TBC
N Beauregard St @ Filmore Ave	City of Alexandria	Remote	TBC
N Beauregard St @ W Braddock St	City of Alexandria	Remote	TBC
Rte 7 (King St) @ N Beauregard St	City of Alexandria	Remote	TBC
Rte 7 (King St) @ S 28th St	City of Alexandria	Remote	TBC
Rte 7 (King St) @ N Hampton Dr	City of Alexandria	Remote	TBC
Rte 7 (King St)	City of Alexandria	Remote	TBC
Rte 7 (King St) @ Park Center Dr	City of Alexandria	Remote	TBC

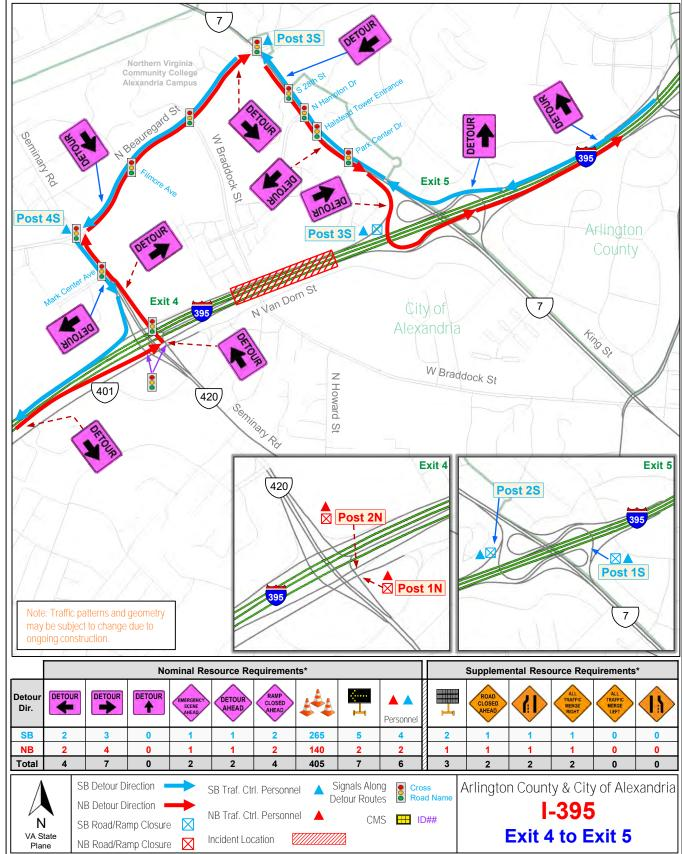
<sup>\*</sup> Control Type: Remote or On-Site

<sup>\*\*</sup> C = Coordinated; U = Uncoordinated; TBC = Time-Base Coordinated















#### **I-81 SOUTHBOUND**

## TRAFFIC CONTROL POSTS

Post 1S - Facilitate left-turn traffic from I-64 WB off-ramp onto US 340 (Stuarts Draft Hwy) SB

Post 2S – Facilitate left-turn traffic from I-64 WB off-ramp onto US 340 (Stuarts Draft Hwy) SB

Post 3S – Direct traffic at intersection with flashing beacons

Post 4S – Direct traffic at intersection with flashing beacons

Post 5S – Facilitate left-turn traffic from US 11 (Lee Jackson Hwy) NB onto I-81 SB access ramp

Post 6S - Facilitate left-turn traffic from US 11 (Lee Jackson Hwy) NB onto I-81 SB access ramp

#### DETOUR ROUTING INSTRUCTIONS (From I-81 SB)\*\*\*

- Take Exit 225 to Rte 262 (Woodrow Wilson Pkwy) SB
- Continue along Rte 262 (Woodrow Wilson Pkwy) for
- Take RIGHT exit for the I-81 SB access ramp

#### DETOUR ROUTING INSTRUCTIONS (From I-64 WB)\*\*\*

- Take Exit 94 to US 340 (Stuarts Draft Hwy) SB
- Continue along US 340 (Stuarts Draft Hwy) for 12.2
- Turn RIGHT onto US 11 (Lee Jackson Hwy) NB
- Continue along US 11 (Lee Jackson Hwy) for 0.4 mi.
- Turn LEFT onto I-81 SB access ramp

#### \*\*\*DETOURS OCCUR SIMULTANEOUSLY

#### CHANGEABLE MESSAGE SIGNS\*\*\*\*

CMS ST-I-81 S 224; 1-81 SB at MM 224.0

Page 1: ROAD | CLOSED | AHEAD

Page 2: USE | ALTERNATE | ROUTE

PCMS; I-81 SB, 1.0 mi. prior to Exit 225

Page 1: ROAD | CLOSED | AHEAD

Page 2: FOLLOW | DETOUR

PCMS; I-81 SB, 3.0 mi. prior to Exit 227

Page 1: ACCIDENT | ROAD | CLOSED

Page 2: USE | ALT | ROUTE

PCMS; I-64 WB, 1.0 mi. prior to Exit 94

Page 1: ACCIDENT | I-81 S | CLOSED

Page 2: DETOUR | AT EX 94 | US 340 S

CMS: I-64 WB at MM 104.0

Page 1: ACCIDENT | I-81 SOUTH | CLOSED

Page 2: USE | ALTERNATE | ROUTE

#### **I-81 NORTHBOUND**

## TRAFFIC CONTROL POSTS

Post 1N – Facilitate left-turn traffic from Rte 262 (Woodrow Wilson Pkwy) NB onto I-81 NB access ramp

Post 2N – Direct traffic at intersection with flashing beacons

Post 3N – Direct traffic at intersection with flashing beacons

Post 4N – Facilitate left-turn traffic from US 11 (Lee Jackson Hwy) SB onto US 340 (Stuarts Draft Hwy) NB

#### **DETOUR ROUTING INSTRUCTIONS (From I-81 NB)\*\*\***

- Take Exit 220 to Rte 262 (Woodrow Wilson Pkwy) SB
- Continue along Rte 262 (Woodrow Wilson Pkwy) for 12.3 mi.
- Take LEFT exit for the I-81 NB access ramp

#### DETOUR ROUTING INSTRUCTIONS (To I-64 EB)\*\*\*

- Take Exit 213 to US 11 (Lee Jackson Hwy) SB
- Continue along US 11 (Lee Jackson Hwy) for 0.1 mi.
- Turn LEFT onto US 340 (Stuarts Draft Hwy) NB
- Continue along US 340 (Stuarts Draft Hwy) for 11.9
- Take RIGHT exit for the I-64 EB access ramp

#### \*\*\* DETOURS OCCUR SIMULTANEOUSLY

#### CHANGEABLE MESSAGE SIGNS\*\*\*\*

PCMS; I-81 NB, 1.0 mi. prior to Exit 220 Page 1: ROAD | CLOSED | AHEAD

Page 2: FOLLOW | DETOUR

CMS ST-I-81 N 216; I-81 NB at MM 216.0

Page 1: ACCIDENT | ROAD CLOSED | AT EXIT 220

Page 2: USE | ALTERNATE | ROUTE PCMS-NB; I-81 NB, 2.0 mi. prior to Exit 213 Page 1: ROAD | CLOSED | AT EX220 Page 2: TO I-64E | TAKE | EXIT 213









## **COORDINATING AGENCIES**

VDOT TOC, Staunton	Staunton Police Department	
VSP Division 3	Waynesboro EOC	
Augusta County ECC		

Intersection	Operated By	Control Type*	Operation Type**
Rte 262 (Woodrow Wilson Pkwy) @ US 11 (Commerce Rd)	VDOT	Remote	U
US 340 (Stuarts Draft Hwy) @ US 11 (Lee Jackson Hwy)	VDOT	Remote	U
US 340 (Stuarts Draft Hwy) @ Rte 657 (Indian Ridge Rd)	VDOT	Remote	С
US 340 (Stuarts Draft Hwy) @ Windmill Shopping Center	VDOT	Remote	С
US 340 (Stuarts Draft Hwy) @ Rte 654 (White Hill Rd)	VDOT	Remote	С
US 340 (Stuarts Draft Hwy) @ Rte 608 (Tinkling Spring Rd)	VDOT	Remote	С
US 340 (Stuarts Draft Hwy) @ Rte 1512 (Gloucester Rd)	VDOT	Remote	С
US 340 (Stuarts Draft Hwy) @ Rte 649 (Augusta Farms Rd)	VDOT	Remote	С
US 340 (Stuarts Draft Hwy) @ Rte 9030 (School Blvd)	VDOT	Remote	С
US 340 (Stuarts Draft Hwy) @ Rte 635 (Mt Vernon Rd)	VDOT	Remote	С
US 340 (Stuarts Draft Hwy) @ Rte 631 (Ladd Rd)	VDOT	On-Site	U
US 340 (Stuarts Draft Hwy) @ I-64 EB (on/off ramp)	VDOT	Remote	С
US 340 (Stuarts Draft Hwy) @ I-64 WB (on/off ramp)	VDOT	Remote	С

<sup>\*</sup> Control Type: Remote or On-Site



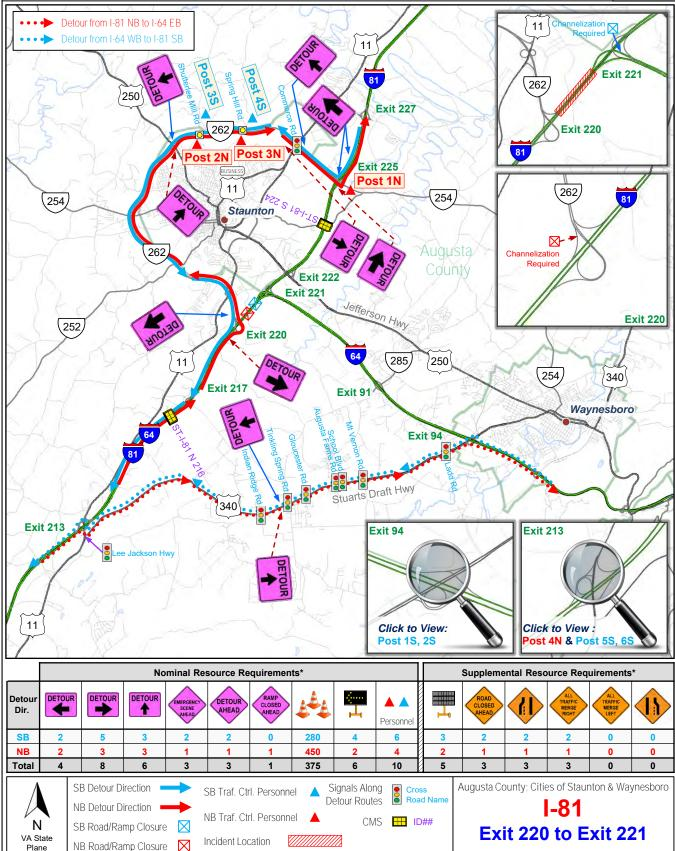






<sup>\*\*</sup> C = Coordinated; U = Uncoordinated; TBC = Time-Base Coordinated

Sheet 3 of 5











**Exit 220 to Exit 221** 





Incident Location

Ν

VA State

Plane

SB Road/Ramp Closure

NB Road/Ramp Closure







Incident Location

VA State

Plane

NB Road/Ramp Closure

## I-81 SOUTHBOUND

#### TRAFFIC CONTROL POSTS

Post 1S – Close ramp indicated on map

Post 2S – Close ramp indicated on map

Post 3S - Close ramp indicated on map

Post 4S - Close ramp indicated on map

Post 5S - Direct traffic at intersection with flashing beacons

Post 6S - Direct traffic at intersection with flashing beacons

#### DETOUR ROUTING INSTRUCTIONS (From I-81 SB)\*\*\*

- Take Exit 225 to Rte 262 (Woodrow Wilson Pkwy) SB
- Continue along Rte 262 (Woodrow Wilson Pkwy) for 12.1 mi.
- Take RIGHT exit for the I-81 SB access ramp

#### **DETOUR ROUTING INSTRUCTIONS (To I-64 EB)\*\*\***

- Take Exit 225 to Rte 262 (Woodrow Wilson Pkwy) SB
- Continue along Rte 262 (Woodrow Wilson Pkwy) for 12.1 mi
- Keep STRAIGHT for the I-81 NB access ramp
- Continue along I-81 for 1.0 mi.
- Take RIGHT exit for the I-64 EB access ramp

#### \*\*\*DETOURS OCCUR SIMULTANEOUSLY

#### CHANGEABLE MESSAGE SIGNS\*\*\*\*

PCMS; I-81 SB, 1.0 mi. prior to Exit 225 Page 1: ROAD | CLOSED | AHEAD Page 2: FOLLOW | DETOUR

PCMS; I-81 SB, 3.0 mi. prior to Exit 227
Page 1: ACCIDENT | ROAD | CLOSED

Page 2: USE | ALT | ROUTE

#### **I-81 NORTHBOUND**

## TRAFFIC CONTROL POSTS

Post 1N – Facilitate left-turn traffic from Rte 262 (Woodrow Wilson Pkwy) NB onto I-81 NB access ramp

Post 2N – Close ramp indicated on map

Post 3N – Direct traffic at intersection with flashing beacons

Post 4N – Direct traffic at intersection with flashing beacons

#### DETOUR ROUTING INSTRUCTIONS (From I-81 NB)\*\*\*

- Take Exit 220 to Rte 262 (Woodrow Wilson Pkwy) SB
- Continue along Rte 262 (Woodrow Wilson Pkwy) for 12.3 mi.
- Take LEFT exit for the I-81 NB access ramp

#### DETOUR ROUTING INSTRUCTIONS (From I-64 WB)\*\*\*

- Keep STRAIGHT for I-64 WB / I-81 SB towards Lexington/Roanoke
- Continue along I-64 WB / I-81 SB for 0.6 mi.
- Take RIGHT exit for the Rte 262 (Woodrow Wilson Pkwy) NB access ramp
- Continue along Rte 262 (Woodrow Wilson Pkwy) for 12.3 mi.
- Take LEFT exit for the I-81 NB access ramp

#### \*\*\* DETOURS OCCUR SIMULTANEOUSLY

#### CHANGEABLE MESSAGE SIGNS\*\*\*\*

PCMS; I-81 NB, 1.0 mi. prior to Exit 220
Page 1: ROAD | CLOSED | AHEAD
Page 2: FOLLOW | DETOUR

CMS ST-I-81 N 216; I-81 NB at MM 216.0

Page 1: ACCIDENT | ROAD CLOSED | AT EXIT 221

Page 2: USE | ALTERNATE | ROUTE PCMS; I-64 WB, 1.0 mi. prior to Exit 91 Page 1: ACCIDENT | I-81 N | CLOSED

Page 2: DETOUR | AHEAD CMS; I-64 WB at MM 104.0

Page 1: ACCIDENT | I-81 NORTH | CLOSED

Page 2: USE | ALTERNATE | ROUTE

#### **COORDINATING AGENCIES**

VDOT TOC, Staunton	Staunton Police Department	
VSP Division 3		
Augusta County ECC		

Intersection	Operated By	Control Type*	Operation Type**
Rte 262 (Woodrow Wilson Pkwy) @ US 11 (Commerce Rd)	VDOT	Remote	U

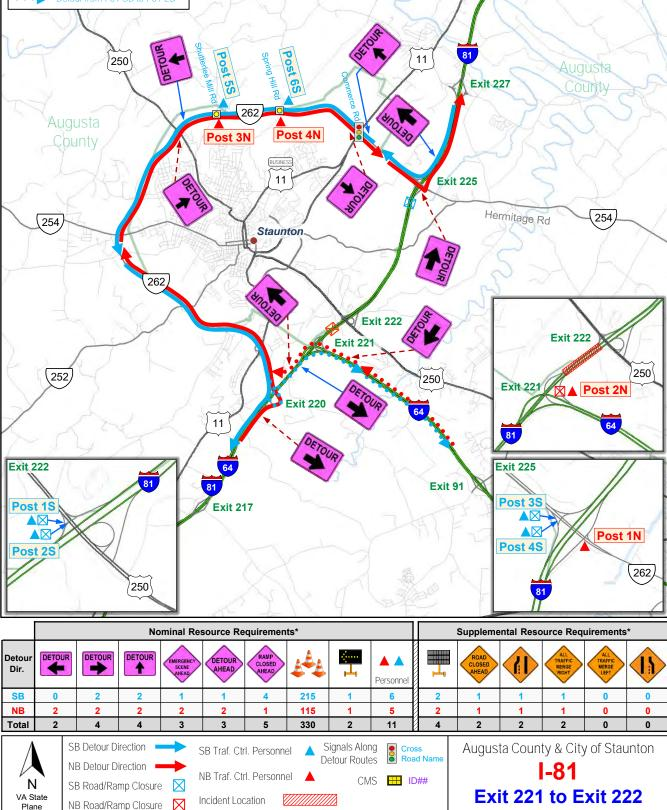
<sup>\*</sup> Control Type: Remote or On-Site

<sup>\*\*</sup> C = Coordinated; U = Uncoordinated; TBC = Time-Base Coordinated















#### **I-81 SOUTHBOUND**

#### TRAFFIC CONTROL POSTS

Post 1S - Close ramp indicated on map

Post 2S - Close ramp indicated on map

Post 3S - Close ramp indicated on map

Post 4S - Close ramp indicated on map

Post 5S – Direct traffic at intersection with flashing beacons

Post 6S - Direct traffic at intersection with flashing beacons

#### DETOUR ROUTING INSTRUCTIONS (From I-81 SB)\*\*\*

- Take Exit 225 to Rte 262 (Woodrow Wilson Pkwy) SB
- Continue along Rte 262 (Woodrow Wilson Pkwy) for
- Take RIGHT exit for the I-81 SB access ramp

#### DETOUR ROUTING INSTRUCTIONS (To I-64 EB)\*\*\*

- Take Exit 225 to Rte 262 (Woodrow Wilson Pkwy) SB
- Continue along Rte 262 (Woodrow Wilson Pkwy) for
- Keep STRAIGHT for the I-81 NB access ramp
- Continue along I-81 for 1.0 mi.
- Take RIGHT exit for the I-64 EB access ramp

#### \*\*\*DETOURS OCCUR SIMULTANEOUSLY

#### CHANGEABLE MESSAGE SIGNS\*\*\*\*

PCMS; I-81 SB, 1.0 mi. prior to Exit 225 Page 1: ROAD | CLOSED | AHEAD Page 2: FOLLOW | DETOUR

PCMS; I-81 SB, 3.0 mi. prior to Exit 227 Page 1: ACCIDENT | ROAD | CLOSED

Page 2: USE | ALT | ROUTE

#### **I-81 NORTHBOUND**

#### TRAFFIC CONTROL POSTS

Post 1N – Facilitate left-turn traffic from Rte 262 (Woodrow Wilson Pkwy) NB onto I-81 NB access ramp

Post 2N - Close ramp indicated on map

Post 3N – Direct traffic at intersection with flashing beacons

Post 4N – Direct traffic at intersection with flashing beacons

Post 5N - Facilitate left-turn traffic from US 340 (Rosser Ave) NB onto Lew Dewitt Blvd NB

Post 6N – Facilitate left-turn traffic from Lew Dewitt Blvd NB onto US 250 (Jefferson Hwy) WB

## DETOUR ROUTING INSTRUCTIONS (From I-81 NB)\*\*\*

- Take Exit 220 to Rte 262 (Woodrow Wilson Pkwy) SB
- Continue along Rte 262 (Woodrow Wilson Pkwy) for 12.3 mi.
- Take LEFT exit for the I-81 NB access ramp

#### DETOUR ROUTING INSTRUCTIONS (From I-64 WB)\*\*\*

- Take Exit 94 to US 340 (Rosser Ave) NB
- Continue along US 340 (Rosser Ave) for 0.2 mi.
- Turn LEFT onto Lew Dewitt Blvd NB
- Continue along Lew Dewitt Blvd for 1.5 mi.
- Turn LEFT onto US 250 (Jefferson Hwy) WB
- Continue along US 250 (Jefferson Hwy) for 6.5 mi.
- Take RIGHT exit for the I-81 NB access ramp

#### \*\*\* DETOURS OCCUR SIMULTANEOUSLY

#### CHANGEABLE MESSAGE SIGNS\*\*\*\*

PCMS; I-81 NB, 1.0 mi. prior to Exit 220 Page 1: ROAD | CLOSED | AHEAD Page 2: FOLLOW | DETOUR

CMS ST-I-81 N 216; I-81 NB at MM 216.0

Page 1: ACCIDENT | ROAD CLOSED | AT EXIT 221

Page 2: USE | ALTERNATE | ROUTE PCMS; I-64 WB, 1.0 mi. prior to Exit 94 Page 1: ACCIDENT | I-81 N | CLOSED

Page 2: DETOUR | AHEAD CMS; I-64 WB at MM 104.0

Page 1: ACCIDENT | I-81 NORTH | CLOSED

Page 2: USE | ALTERNATE | ROUTE









## **COORDINATING AGENCIES**

VDOT TOC, Staunton	Staunton Police Department	
VSP Division 3	City of Waynesboro PD	
Augusta County ECC	City of Waynesboro DPW	

Intersection	Operated By	Control Type*	Operation Type**
Rte 262 (Woodrow Wilson Pkwy) @ US 11 (Commerce Rd)	VDOT	Remote	U
US 340 (Rosser Ave) @ I-64 WB (on/off ramp)	VDOT	Remote	С
US 340 (Rosser Ave) @ Lew Dewitt Blvd	City of Waynesboro		
Lew Dewitt Blvd @ Apple Tree Ln	City of Waynesboro		
Lew Dewitt Blvd @ Bryan Dr	City of Waynesboro		
Lew Dewitt Blvd @ Sheppard Ct	City of Waynesboro		
US 250 (W Main St/Jefferson Hwy) @ Lew Dewitt Blvd	City of Waynesboro		
US 250 (Jefferson Hwy) @ Goose Creek Rd	VDOT	On-Site	U
US 250 (Jefferson Hwy) @ Rte 285/805 (Tinkling Spring Rd)	VDOT	Remote	С
US 250 (Jefferson Hwy) @ Long Meadow Rd	VDOT	Remote	С
US 250 (Jefferson Hwy) @ Windward Dr	VDOT	Remote	С
US 250 (Jefferson Hwy) @ Barren Ridge Rd	VDOT	Remote	С
US 250 (Jefferson Hwy) @ Lifecore Dr	VDOT	Remote	U
US 250 (Jefferson Hwy) @ Desper Hollow Rd	VDOT	Remote	U
US 250 (Jefferson Hwy) @ Sangers Ln	VDOT	Remote	С

<sup>\*</sup> Control Type: Remote or On-Site









<sup>\*\*</sup> C = Coordinated; U = Uncoordinated; TBC = Time-Base Coordinated

CMS

**Ⅲ** ID##



Ν

VA State

Plane

SB Road/Ramp Closure

NB Road/Ramp Closure

NB Traf. Ctrl. Personnel

Incident Location

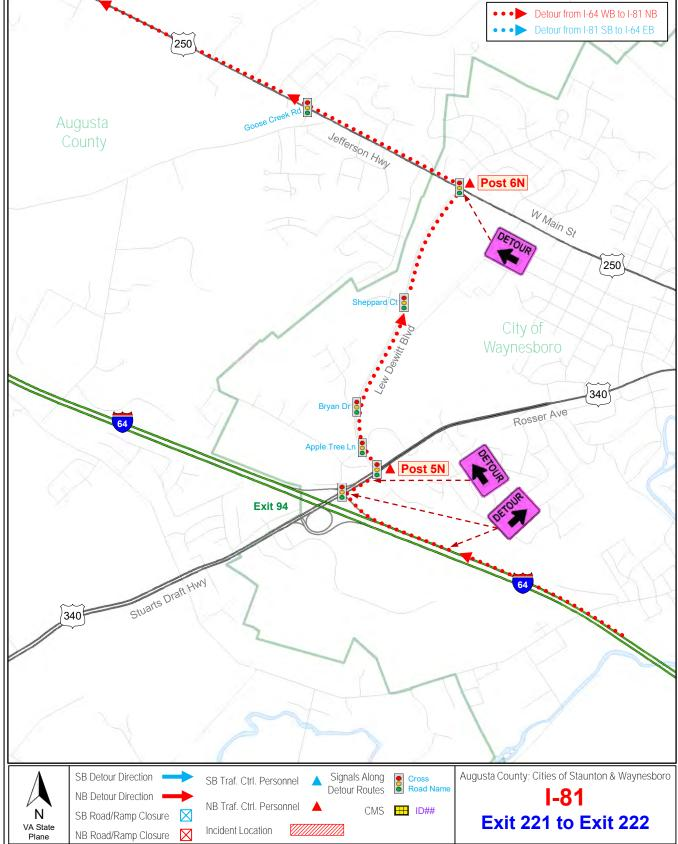


**Exit 221 to Exit 222** 





Sheet 4 of 4









Sheet 1 of 6

#### **I-81 SOUTHBOUND**

## TRAFFIC CONTROL POSTS

Post 1S – Close ramp indicated on map

Post 2S - Close ramp indicated on map

Post 3S – Direct traffic at intersection with flashing beacons

Post 4S – Direct traffic at intersection with flashing beacons

Post 5S - Close ramp indicated on map

Post 6S – Close ramp indicated on map and facilitate leftturn traffic from I-81 SB off-ramp onto US 250 (Jefferson Hwy) EB

Post 7S – Facilitate left-turn traffic from US 11 (Lee Jackson Hwy) SB onto US 340 (Stuarts Draft Hwy) EB

Post 8S – Facilitate left-turn traffic from US 340 (Stuarts Draft Hwy) SB onto I-64 EB access ramp

#### DETOUR ROUTING INSTRUCTIONS (From I-81 SB)\*\*\*

- Take Exit 225 to Rte 262 (Woodrow Wilson Pkwy) SB
- Continue along Rte 262 (Woodrow Wilson Pkwy) for 12 1 mi
- Take RIGHT exit for the I-81 SB access ramp

#### DETOUR ROUTING INSTRUCTIONS (I-81 NB to I-64 EB)\*\*\*

- Take Exit 213 to US 11 (Lee Jackson Hwy) SB
- Continue along US 11 (Lee Jackson Hwy) for 0.1 mi.
- Turn LEFT onto US 340 (Stuarts Draft Hwy) NB
- Continue along US 340 (Stuarts Draft Hwy) for 11.9
- Take RIGHT exit for the I-64 EB access ramp

#### DETOUR ROUTING INSTRUCTIONS (I-81 SB to I-64 EB)\*\*\*

- Take Exit 222 and keep LEFT for US 250 (Jefferson Hwy) EB
- Continue along US 250 (Jefferson Hwy) for 6.8 mi.
- Turn RIGHT onto Lew Dewitt Blvd SB
- Continue along Lew Dewitt Blvd for 1.5 mi.
- Turn RIGHT onto US 340 (Rosser Ave) SB
- Continue along US 340 (Rosser Ave) for 0.4 mi.
- Turn LEFT onto I-64 EB access ramp

#### \*\*\*DETOURS OCCUR SIMULTANEOUSLY

#### CHANGEABLE MESSAGE SIGNS\*\*\*\*

CMS ST-I-81 S 224; 1-81 SB at MM 224.0

Page 1: ROAD | CLOSED | AHEAD

Page 2: FOLLOW | DETOUR

PCMS; I-81 SB, 1.0 mi. prior to Exit 225

Page 1: ROAD | CLOSED | AHEAD

Page 2: FOLLOW | DETOUR

PCMS; I-81 SB, 3.0 mi. prior to Exit 227

Page 1: ACCIDENT | ROAD | CLOSED

Page 2: USE | ALT | ROUTE

PCMS-SB; I-81 NB, 2.0 mi. prior to Exit 213

Page 1: ROAD | CLOSED | AT EX220

Page 2: TO I-64E | TAKE | EXIT 213

#### **I-81 NORTHBOUND**

#### TRAFFIC CONTROL POSTS

Post 1N – Facilitate left-turn traffic from Rte 262 (Woodrow Wilson Pkwy) NB onto I-81 NB access ramp

Post 2N – Close ramp indicated on map

Post 3N – Direct traffic at intersection with flashing beacons

Post 4N – Direct traffic at intersection with flashing beacons

Post 5N – Facilitate left-turn traffic from US 11 (Lee Jackson Hwy) NB onto I-81 SB access ramp

Post 6N – Facilitate left-turn traffic from US 340 (Rosser Ave) NB onto Lew Dewitt Blvd NB

Post 7N – Facilitate left-turn traffic from Lew Dewitt Blvd NB onto US 250 (Jefferson Hwy) WB

## DETOUR ROUTING INSTRUCTIONS (From I-81 NB)\*\*\*

- Take Exit 220 to Rte 262 (Woodrow Wilson Pkwy) SB
- Continue along Rte 262 (Woodrow Wilson Pkwy) for 12.3 mi.
- Take LEFT exit for the I-81 NB access ramp

#### DETOUR ROUTING INSTRUCTIONS (I-64 WB to I-81 SB)\*\*\*

- Take Exit 94 to US 340 (Stuarts Draft Hwy) SB
- Continue along US 340 (Stuarts Draft Hwy) for 12.2 mi.
- Turn RIGHT onto US 11 (Lee Jackson Hwy) NB
- Continue along US 11 (Lee Jackson Hwy) for 0.4 mi.
- Turn LEFT onto I-81 SB access ramp

#### DETOUR ROUTING INSTRUCTIONS (I-64 WB to I-81 NB)\*\*\*

- Take Exit 94 to US 340 (Rosser Ave) NB
- Continue along US 340 (Rosser Ave) for 0.2 mi.
- Turn LEFT onto Lew Dewitt Blvd NB
- · Continue along Lew Dewitt Blvd for 1.5 mi.
- Turn LEFT onto US 250 (Jefferson Hwy) WB
- Continue along US 250 (Jefferson Hwy) for 6.5 mi.
- Take RIGHT exit for the I-81 NB access ramp

#### \*\*\* DETOURS OCCUR SIMULTANEOUSLY

#### CHANGEABLE MESSAGE SIGNS\*\*\*\*

PCMS; I-81 NB, 1.0 mi. prior to Exit 220

Page 1: ROAD | CLOSED | AHEAD

Page 2: FOLLOW | DETOUR

CMS ST-I-81 N 216; I-81 NB at MM 216.0

Page 1: ACCIDENT | ROAD CLOSED | AT EXIT 221

Page 2: USE | ALTERNATE | ROUTE

PCMS; I-64 WB, 1.0 mi. prior to Exit 94

Page 1: ROAD | CLOSED | AHEAD

Page 2: FOLLOW | DETOUR

CMS; I-64 WB at MM 104.0

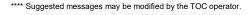
Page 1: ACCIDENT | ROAD CLOSED | AT EXIT 87

Page 2: USE | ALTERNATE | ROUTE









## **COORDINATING AGENCIES**

VDOT TOC, Staunton	Staunton Police Department	
VSP Division 3	City of Waynesboro PD	
Augusta County ECC	City of Waynesboro DPW	

Intersection	Operated By	Control Type*	Operation Type**
Rte 262 (Woodrow Wilson Pkwy) @ US 11 (Commerce Rd)	VDOT	Remote	U
US 340 (Stuarts Draft Hwy) @ US 11 (Lee Jackson Hwy)	VDOT	Remote	U
US 340 (Stuarts Draft Hwy) @ Rte 657 (Indian Ridge Rd)	VDOT	Remote	С
US 340 (Stuarts Draft Hwy) @ Windmill Shopping Center	VDOT	Remote	С
US 340 (Stuarts Draft Hwy) @ Rte 654 (White Hill Rd)	VDOT	Remote	С
US 340 (Stuarts Draft Hwy) @ Rte 608 (Tinkling Spring Rd)	VDOT	Remote	С
US 340 (Stuarts Draft Hwy) @ Rte 1512 (Gloucester Rd)	VDOT	Remote	С
US 340 (Stuarts Draft Hwy) @ Rte 649 (Augusta Farms Rd)	VDOT	Remote	С
US 340 (Stuarts Draft Hwy) @ Rte 9030 (School Blvd)	VDOT	Remote	С
US 340 (Stuarts Draft Hwy) @ Rte 635 (Mt Vernon Rd)	VDOT	Remote	С
US 340 (Stuarts Draft Hwy) @ Rte 631 (Ladd Rd)	VDOT	On-Site	U
US 340 (Stuarts Draft Hwy) @ I-64 EB (on/off ramp)	VDOT	Remote	С
US 340 (Rosser Ave) @ I-64 WB (on/off ramp)	VDOT	Remote	С
US 340 (Rosser Ave) @ Lew Dewitt Blvd	tt Blvd City of Waynesboro		
Lew Dewitt Blvd @ Apple Tree Ln	City of Waynesboro		
Lew Dewitt Blvd @ Bryan Dr	City of Waynesboro		
Lew Dewitt Blvd @ Sheppard Ct	City of Waynesboro		
US 250 (W Main St/Jefferson Hwy) @ Lew Dewitt Blvd	City of Waynesboro		
US 250 (Jefferson Hwy) @ Goose Creek Rd	VDOT	On-Site	U
US 250 (Jefferson Hwy) @ Rte 285/805 (Tinkling Spring Rd)	VDOT	Remote	С
US 250 (Jefferson Hwy) @ Long Meadow Rd	VDOT	Remote	С
US 250 (Jefferson Hwy) @ Windward Dr	VDOT	Remote	С
US 250 (Jefferson Hwy) @ Barren Ridge Rd	VDOT	Remote	С
US 250 (Jefferson Hwy) @ Lifecore Dr	VDOT	Remote	U
US 250 (Jefferson Hwy) @ Desper Hollow Rd	VDOT	Remote	U
US 250 (Jefferson Hwy) @ Sangers Ln	VDOT	Remote	С
US 250 (Richmond Ave) @ I-81 SB (on/off ramp)	VDOT	Remote	С

<sup>\*</sup> Control Type: Remote or On-Site

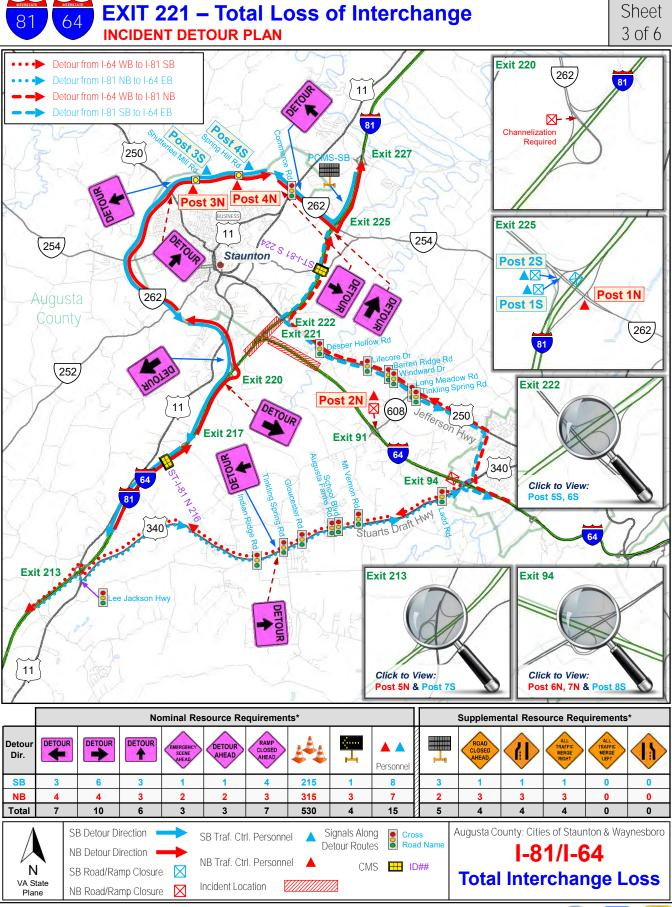








<sup>\*\*</sup> C = Coordinated; U = Uncoordinated; TBC = Time-Base Coordinated





















Signals Along

**Detour Routes** 

CMS

Road Name

**Ⅲ** ID##



Augusta County; Cities of Staunton & Waynesboro

I-81/I-64

**Total Interchange Loss** 





SB Traf. Ctrl. Personnel

NB Traf. Ctrl. Personnel

Incident Location

SB Detour Direction

NB Detour Direction

VA State

Plane

SB Road/Ramp Closure

NB Road/Ramp Closure

## I-81 SOUTHBOUND

## TRAFFIC CONTROL POSTS

Post 1S – Facilitate thru traffic from the I-81 SB off-ramp onto I-81 SB access ramp

Post 2S – Facilitate thru traffic from the I-81 SB off-ramp onto I-81 SB access ramp

#### **DETOUR ROUTING INSTRUCTIONS**

- Take Exit 222 to US 250 (Jefferson Hwy)
- Proceed STRAIGHT onto I-81 SB access ramp

#### CHANGEABLE MESSAGE SIGNS\*\*\*\*

PCMS; I-81 SB, 1.0 mi. prior to Exit 222
Page 1: ROAD | CLOSED | AHEAD
Page 2: FOLLOW | DETOUR

CMS ST-I-81 S 224; I-81 SB at MM 224.0

Page 1: ACCIDENT | ROAD CLOSED | AT EXIT 222

Page 2: DETOUR | AHEAD

#### **I-81 NORTHBOUND**

#### TRAFFIC CONTROL POSTS

Post 1N – Facilitate left-turn traffic from the I-81 NB off-ramp onto US 250 (Jefferson Hwy) EB

Post 2N – Facilitate left-turn traffic from the I-81 NB off-ramp onto US 250 (Jefferson Hwy) EB

Post 3N – Facilitate left-turn traffic from US 250 (Jefferson Hwy) EB onto I-81 NB access ramp

#### **DETOUR ROUTING INSTRUCTIONS**

- Take Exit 222 to US 250 (Jefferson Hwy)
- Turn LEFT onto US 250 (Jefferson Hwy) EB
- Continue along US 250 (Jefferson Hwy) for 300 ft.
- Turn LEFT for the I-81 NB access ramp

#### CHANGEABLE MESSAGE SIGNS\*\*\*\*

PCMS; I-81 NB, 1.0 mi. prior to Exit 222 Page 1: ROAD | CLOSED | AHEAD Page 2: FOLLOW | DETOUR

PCMS; I-81 NB, 3.0 mi. prior to Exit 222 Page 1: ACCIDENT | ROAD | CLOSED

Page 2: DETOUR | AHEAD

CMS ST-I-81 N 216; I-81 NB at MM 216.0

Page 1: ACCIDENT | ROAD CLOSED | AT EXIT 222

Page 2: DETOUR | AHEAD

#### COORDINATING AGENCIES

VDOT TOC, Staunton	Staunton Police Department	
VSP Division 3		
Augusta County ECC		

Intersection	Operated By	Control Type*	Operation Type**
I-81 SB (on/off ramp) @ US 250 (Richmond Ave)	VDOT	Remote	С

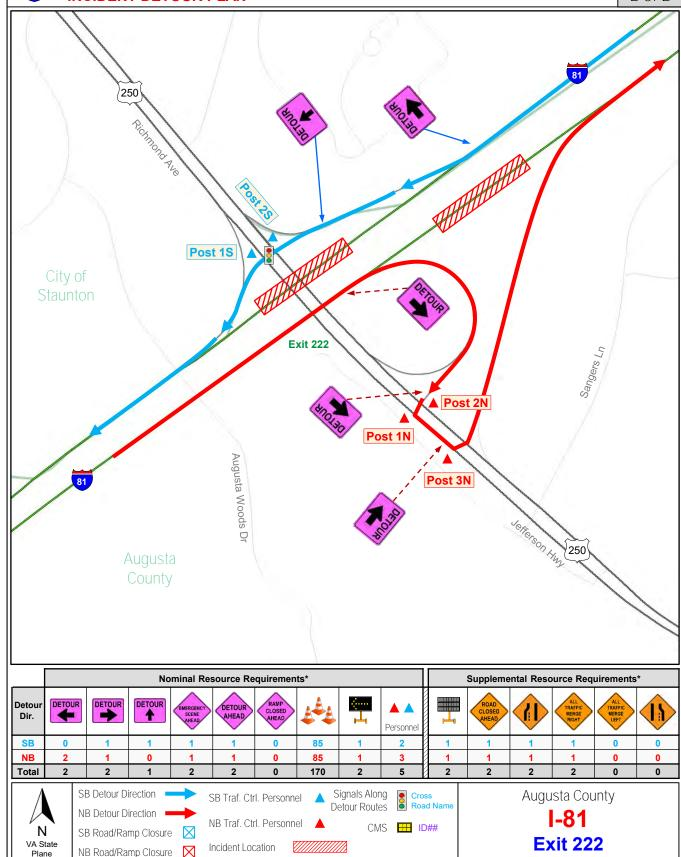
<sup>\*</sup> Control Type: Remote or On-Site







<sup>\*\*</sup> C = Coordinated; U = Uncoordinated; TBC = Time-Base Coordinated









## I-81 SOUTHBOUND

## TRAFFIC CONTROL POSTS

Post 1S – Close ramp indicated on map

Post 2S – Close ramp indicated on map

Post 3S - Close ramp indicated on map

Post 4S - Close ramp indicated on map

Post 5S – Direct traffic at intersection with flashing beacons

Post 6S – Direct traffic at intersection with flashing beacons

## **DETOUR ROUTING INSTRUCTIONS (From I-81 SB)\*\*\***

- Take Exit 225 to Rte 262 (Woodrow Wilson Pkwy) SB
- Continue along Rte 262 (Woodrow Wilson Pkwy) for 12.1 mi.
- Take RIGHT exit for the I-81 SB access ramp

#### DETOUR ROUTING INSTRUCTIONS (To I-64 EB)\*\*\*

- Take Exit 225 to Rte 262 (Woodrow Wilson Pkwy) SB
- Continue along Rte 262 (Woodrow Wilson Pkwy) for 12.1 mi.
- Keep STRAIGHT for the I-81 NB access ramp
- Continue along I-81 for 1.0 mi.
- Take RIGHT exit for the I-64 EB access ramp

#### \*\*\*DETOURS OCCUR SIMULTANEOUSLY

## **CHANGEABLE MESSAGE SIGNS\*\*\*\***

PCMS; I-81 SB, 1.0 mi. prior to Exit 225 Page 1: ROAD | CLOSED | AHEAD Page 2: FOLLOW | DETOUR

PCMS; I-81 SB, 3.0 mi. prior to Exit 227 Page 1: ACCIDENT | ROAD | CLOSED

Page 2: USE | ALT | ROUTE

### **I-81 NORTHBOUND**

## TRAFFIC CONTROL POSTS

Post 1N – Facilitate left-turn traffic from Rte 262 (Woodrow Wilson Pkwy) NB onto I-81 NB access ramp

Post 2N – Close ramp indicated on map

Post 3N – Direct traffic at intersection with flashing beacons

Post 4N – Direct traffic at intersection with flashing beacons

Post 5N – Close ramp indicated on map

#### DETOUR ROUTING INSTRUCTIONS (From I-81 NB)\*\*\*

- Take Exit 220 to Rte 262 (Woodrow Wilson Pkwy) SB
- Continue along Rte 262 (Woodrow Wilson Pkwy) for 12.3 mi.
- Take LEFT exit for the I-81 NB access ramp

#### DETOUR ROUTING INSTRUCTIONS (From I-64 WB)\*\*\*

- Take Exit 94 to US 340 (Rosser Ave) NB
- Continue along US 340 (Rosser Ave) for 0.2 mi.
- Turn LEFT onto Lew Dewitt Blvd NB
- Continue along Lew Dewitt Blvd for 1.5 mi.
- Turn LEFT onto US 250 (Jefferson Hwy) WB
- Continue along US 250 (Jefferson Hwy) for 6.5 mi.
- · Take RIGHT exit for the I-81 NB access ramp

#### \*\*\* DETOURS OCCUR SIMULTANEOUSLY

#### CHANGEABLE MESSAGE SIGNS\*\*\*\*

PCMS; I-81 NB, 1.0 mi. prior to Exit 220 Page 1: ROAD | CLOSED | AHEAD

Page 2: FOLLOW | DETOUR

CMS ST-I-81 N 216; I-81 NB at MM 216.0

Page 1: ACCIDENT | ROAD CLOSED | AT EXIT 221

Page 2: USE | ALTERNATE | ROUTE PCMS; I-64 WB, 1.0 mi. prior to Exit 91 Page 1: ACCIDENT | I-81 N | CLOSED

Page 2: DETOUR | AHEAD CMS; I-64 WB at MM 104.0

Page 1: ACCIDENT | I-81 NORTH | CLOSED

Page 2: USE | ALTERNATE | ROUTE

## **COORDINATING AGENCIES**

VDOT TOC, Staunton	Staunton Police Department	
VSP Division 3		
Augusta County ECC		

Intersection	Operated By	Control Type*	Operation Type**
Rte 262 (Woodrow Wilson Pkwy) @ US 11 (Commerce Rd)	VDOT	Remote	U

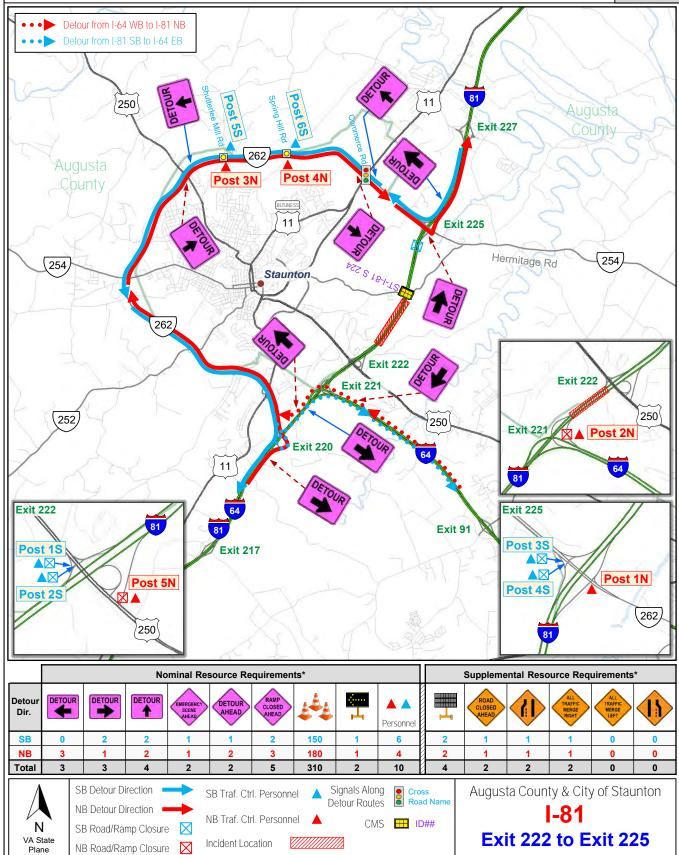
<sup>\*</sup> Control Type: Remote or On-Site

<sup>\*\*</sup> C = Coordinated; U = Uncoordinated; TBC = Time-Base Coordinated















## **I-81 SOUTHBOUND**

#### TRAFFIC CONTROL POSTS

Post 1S – Facilitate thru traffic from the I-81 SB off-ramp onto I-81 SB on-ramp

Post 2S – Facilitate thru traffic from the I-81 SB off-ramp onto I-81 SB on-ramp

#### **DETOUR ROUTING INSTRUCTIONS**

- Take Exit 225 to Rte 262 (Woodrow Wilson Pkwy)
- Proceed STRAIGHT onto I-81 SB access ramp

### **CHANGEABLE MESSAGE SIGNS\*\*\*\***

PCMS; I-81 SB, 1.0 mi. prior to Exit 225 Page 1: ROAD | CLOSED | AHEAD Page 2: FOLLOW | DETOUR

PCMS; I-81 SB, 1.0 mi. prior to Exit 227 Page 1: ACCIDENT | ROAD | CLOSED

Page 2: DETOUR | AHEAD

### **I-81 NORTHBOUND**

#### TRAFFIC CONTROL POSTS

Post 1N – Facilitate thru traffic from the I-81 NB off-ramp onto I-81 NB on-ramp

Post 2N – Facilitate thru traffic from the I-81 NB off-ramp onto I-81 NB on-ramp

#### **DETOUR ROUTING INSTRUCTIONS**

- Take Exit 225 to Rte 262 (Woodrow Wilson Pkwy)
- Proceed STRAIGHT onto I-81 NB access ramp

## CHANGEABLE MESSAGE SIGNS\*\*\*\*

PCMS; I-81 NB, 1.0 mi. prior to Exit 225 Page 1: ROAD | CLOSED | AHEAD Page 2: FOLLOW | DETOUR

PCMS; I-81 NB, 3.0 mi. prior to Exit 225 Page 1: ACCIDENT | ROAD | CLOSED

Page 2: DETOUR | AHEAD

CMS ST-I-81 N 216; I-81 NB at MM 216.0

Page 1: ACCIDENT | ROAD CLOSED | AT EXIT 225

Page 1: DETOUR | AHEAD

## **COORDINATING AGENCIES**

VDOT TOC, Staunton	Staunton Police Department	
VSP Division 3		
Augusta County ECC		









**Exit 225** 





Incident Location

Ν

VA State

Plane

SB Road/Ramp Closure

NB Road/Ramp Closure

Sheet 1 of 2

#### **I-81 SOUTHBOUND**

#### TRAFFIC CONTROL POSTS

Post 1S - Close ramp indicated on map

Post 2S - Close ramp indicated on map

Post 3S – Facilitate left-turn traffic from Rte 612 (Laurel Hill Rd) WB onto US 11 (Commerce Blvd) SB

Post 4S – Facilitate left-turn traffic from US 11 (Commerce Blvd) SB onto Rte 262 (Woodrow Wilson Pkwy) NB

#### **DETOUR ROUTING INSTRUCTIONS**

- Take Exit 227 to Rte 612 (Laurel Hill Rd) WB
- Continue along Rte 612 (Laurel Hill Rd) for 0.8 mi.
- Turn LEFT onto US 11 (Commerce Blvd) SB
- Continue along US 11 (Commerce Blvd) for 2.0 mi.
- Turn LEFT onto Rte 262 (Woodrow Wilson Pkwy) NB
- Continue along Rte 262 (Woodrow Wilson Pkwy) for 1.4 mi
- Take RIGHT exit for the I-81 SB access ramp

### CHANGEABLE MESSAGE SIGNS\*\*\*\*

PCMS; I-81 SB, 1.0 mi. prior to Exit 227 Page 1: ROAD | CLOSED | AHEAD Page 2: FOLLOW | DETOUR

PCMS; I-81 SB, 5.0 mi. prior to Exit 227
Page 1: ACCIDENT | ROAD | CLOSED

Page 2: DETOUR | AHEAD

#### I-81 NORTHBOUND

## TRAFFIC CONTROL POSTS

Post 1N – Close ramp indicated on map and facilitate leftturn traffic from I-81 NB off-ramp onto Rte 262 (Woodrow Wilson Pkwy) SB

Post 2N - Close ramp indicated on map

Post 3N – Facilitate left-turn traffic from Rte 612 (Laurel Hill Rd) EB onto I-81 NB access ramp

#### **DETOUR ROUTING INSTRUCTIONS**

- Take Exit 225 to Rte 262 (Woodrow Wilson Pkwy) SB
- Continue along Rte 262 (Woodrow Wilson Pkwy) for 1.6 mi.
- Turn RIGHT onto US 11 (Commerce Blvd) NB
- Continue along US 11 (Commerce Blvd) for 2.0 mi.
- Turn RIGHT onto Rte 612 (Laurel Hill Rd) EB
- Continue along Rte 612 (Laurel Hill Rd) for 1.1 mi.
- Turn LEFT onto I-81 NB access ramp

### CHANGEABLE MESSAGE SIGNS\*\*\*\*

PCMS; I-81 NB, 1.0 mi. prior to Exit 225 Page 1: ROAD | CLOSED | AHEAD Page 2: FOLLOW | DETOUR

CMS ST-I-81 N 216; I-81 NB at MM 216.0

Page 1: ACCIDENT | ROAD CLOSED | AT EXIT 225

Page 2: USE | ALTERNATE | ROUTE

## **COORDINATING AGENCIES**

VDOT TOC, Staunton	Staunton Police Department	
VSP Division 3		
Augusta County ECC		

Intersection	Operated By	Control Type*	Operation Type**
US 11 (Commerce Blvd) @ Rte 262 (Woodrow Wilson Pkwy)	VDOT	Remote	U
US 11 (Commerce Blvd) @ Technology Dr	City of Staunton	On-Site	U
US 11 (Commerce Blvd) @ Gov Center Ln	VDOT	On-Site	U
US 11 (Commerce Blvd) @ Rte 612 (Laurel Hill Rd)	VDOT	On-Site	U
Rte 612 (Laurel Hill Rd) @ Rte 1906 (Mill Pl Pkwy)	VDOT	Remote	U

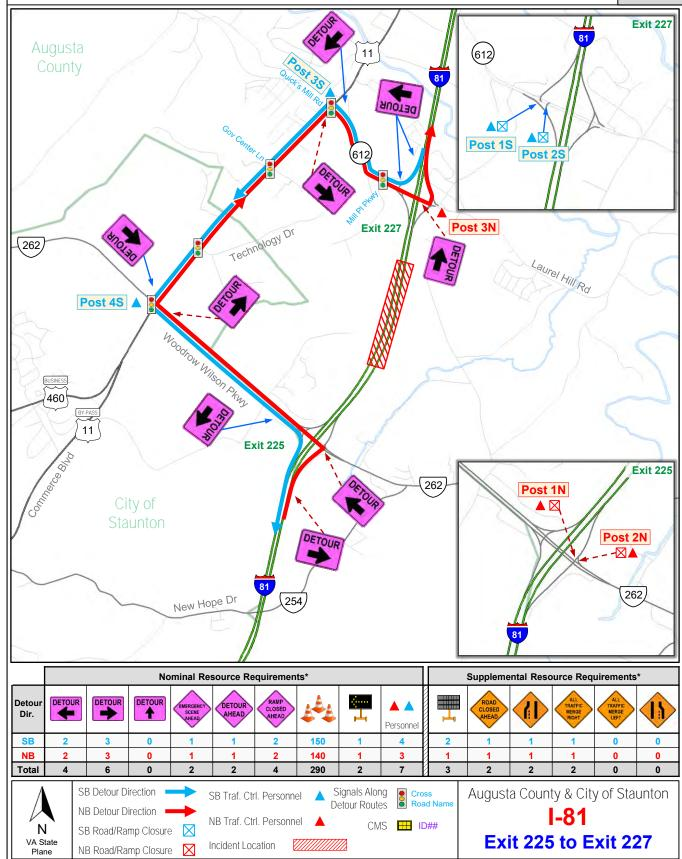
<sup>\*</sup> Control Type: Remote or On-Site







<sup>\*\*</sup> C = Coordinated; U = Uncoordinated; TBC = Time-Base Coordinated









## I-81 SOUTHBOUND

TRAFFIC CONTROL POSTS

#### 1-01 300 THEOONE

Post 1S – Facilitate left-turn traffic from Rte 612 (Laurel Hill Rd) WB onto US 11 (Commerce Blvd) SB

Post 2S – Facilitate left-turn traffic from US 11 (Commerce Blvd) SB onto Rte 262 (Woodrow Wilson Pkwy) NB

### **I-81 NORTHBOUND**

TRAFFIC CONTROL POSTS

Post 1N – Facilitate thru traffic from the I-81 NB off-ramp onto I-81 NB on-ramp

Post 2N – Facilitate thru traffic from the I-81 NB off-ramp onto I-81 NB on-ramp

#### **DETOUR ROUTING INSTRUCTIONS**

- Take Exit 227 to Rte 612 (Laurel Hill Rd) WB
- Continue along Rte 612 (Laurel Hill Rd) for 0.8 mi.
- Turn LEFT onto US 11 (Commerce Blvd) SB
- Continue along US 11 (Commerce Blvd) for 2.0 mi.
- Turn LEFT onto Rte 262 (Woodrow Wilson Pkwy) NB
- Continue along Rte 262 (Woodrow Wilson Pkwy) for 1.4 mi
- Take RIGHT exit for the I-81 SB access ramp

## **DETOUR ROUTING INSTRUCTIONS**

- Take Exit 227 to Rte 612 (Laurel Hill Rd)
- Proceed STRAIGHT onto I-81 NB access ramp

#### CHANGEABLE MESSAGE SIGNS\*\*\*\*

PCMS; I-81 SB, 1.0 mi. prior to Exit 227 Page 1: ROAD | CLOSED | AHEAD Page 2: FOLLOW | DETOUR

PCMS; I-81 SB, 5.0 mi. prior to Exit 227
Page 1: ACCIDENT | ROAD | CLOSED

Page 2: DETOUR | AHEAD

#### CHANGEABLE MESSAGE SIGNS\*\*\*\*

PCMS; I-81 NB, 1.0 mi. prior to Exit 227 Page 1: ROAD | CLOSED | AHEAD Page 2: FOLLOW | DETOUR

CMS ST-I-81 N 216; I-81 NB at MM 216.0

Page 1: ACCIDENT | ROAD CLOSED | AT EXIT 227

Page 2: USE | ALTERNATE | ROUTE

#### **COORDINATING AGENCIES**

VDOT TOC, Staunton	St	taunton Police Department	
VSP Division 3			
Augusta County ECC			

Intersection	Operated By	Control Type*	Operation Type**
US 11 (Commerce Blvd) @ Rte 262 (Woodrow Wilson Pkwy)	VDOT	Remote	U
US 11 (Commerce Blvd) @ Technology Dr	City of Staunton	On-Site	U
US 11 (Commerce Blvd) @ Gov Center Ln	VDOT	On-Site	U
US 11 (Commerce Blvd) @ Rte 612 (Laurel Hill Rd)	VDOT	On-Site	U
Rte 612 (Laurel Hill Rd) @ Rte 1906 (Mill Pl Pkwy)	VDOT	Remote	U

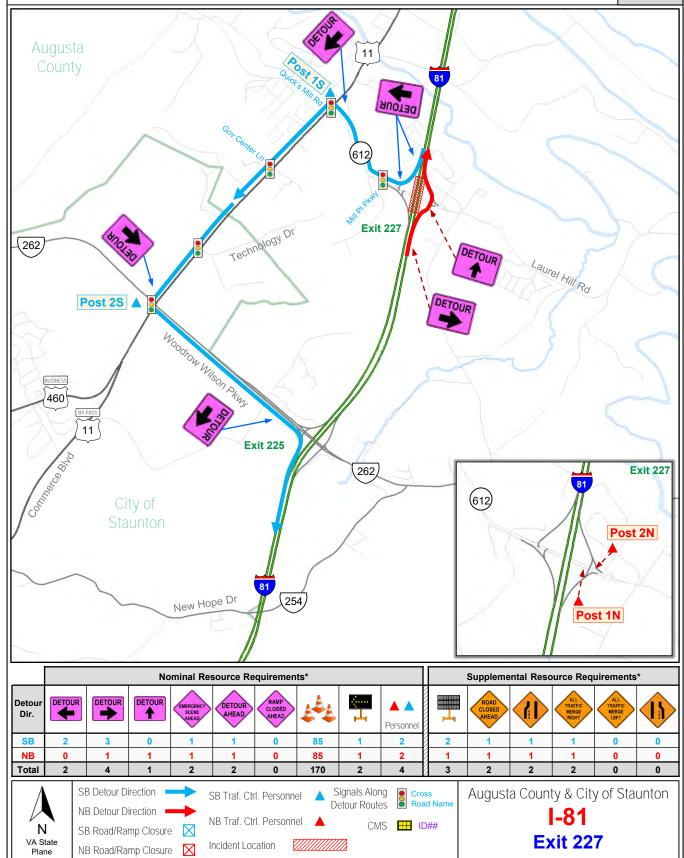
<sup>\*</sup> Control Type: Remote or On-Site







<sup>\*\*</sup> C = Coordinated; U = Uncoordinated; TBC = Time-Base Coordinated









#### **I-81 SOUTHBOUND**

### TRAFFIC CONTROL POSTS

Post 1S - Close ramp indicated on map

Post 2S – Facilitate left-turn traffic from Rte 256 (Weyers Cave Rd) WB onto US 11 SB

Post 3S – Facilitate left-turn traffic from US 11 SB onto Rte 612 (Laurel Hill Rd) EB

#### DETOUR ROUTING INSTRUCTIONS (From I-81 SB)\*\*\*

- Take Exit 235 to Rte 256 (Weyers Cave Rd) WB
- Continue along Rte 256 (Weyers Cave Rd) for 400 ft.
- Turn LEFT onto US 11 SB
- Continue along US 11 SB for 7.3 mi.
- Turn LEFT onto Rte 612 (Laurel Hill Rd) EB
- Continue along Rte 612 (Laurel Hill Rd) for 0.8 mi.
- Take RIGHT exit for the I-81 SB access ramp

### CHANGEABLE MESSAGE SIGNS\*\*\*\*

PCMS; I-81 SB, 1.0 mi. prior to Exit 235 Page 1: ROAD | CLOSED | AHEAD Page 2: FOLLOW | DETOUR

PCMS; I-81 SB, 1.0 mi. prior to Exit 240 Page 1: ACCIDENT | ROAD | CLOSED

Page 2: USE | ALT | ROUTE

## I-81 NORTHBOUND

### TRAFFIC CONTROL POSTS

Post 1N – Close ramp indicated on map and facilitate leftturn traffic from I-81 NB off-ramp onto Rte 612 (Laurel Hill Rd) WB

Post 2N - Close ramp indicated on map

Post 3N – Facilitate left-turn traffic from Rte 256 (Weyers Cave Rd) EB onto I-81 NB access ramp

### DETOUR ROUTING INSTRUCTIONS (From I-81 NB)\*\*\*

- Take Exit 227 to Rte 612 (Laurel Hill Rd) WB
- Continue along Rte 612 (Laurel Hill Rd) for 1.1 mi.
- Turn RIGHT onto US 11 NB
- Continue along US 11 NB for 7.3 mi.
- Turn RIGHT onto Rte 256 (Weyers Cave Rd) EB
- Continue along Rte 256 (Weyers Cave Rd) for 0.2 mi.
- Turn LEFT onto I-81 NB access ramp

### CHANGEABLE MESSAGE SIGNS\*\*\*\*

PCMS; I-81 NB, 1.0 mi. prior to Exit 227 Page 1: ROAD | CLOSED | AHEAD Page 2: FOLLOW | DETOUR

CMS ST-I-81 N 216; I-81 NB at MM 216.0

Page 1: ACCIDENT | ROAD CLOSED | AT EXIT 227

Page 2: USE | ALTERNATE | ROUTE

## **COORDINATING AGENCIES**

VDOT TOC, Staunton	
VSP Division 3	
Augusta County ECC	

Intersection	Operated By	Control Type*	Operation Type**
Rte 612 (Laurel Hill Rd) @ Rte 1906 (Lodge Ln)	VDOT	Remote	U
Rte 612 (Laurel Hill Rd) @ US 11	VDOT	On-Site	U
US 11 @ Rte 854 (Skyview Cir)	VDOT	Remote	U
US 11 @ Rte 616 (Fort Defiance Rd)	VDOT	Remote	U
US 11 @ Rte 256 (Weyers Cave Rd)	VDOT	Remote	С
Rte 256 (Weyers Cave Rd) @ I-81 SB (on/off ramp)	VDOT	Remote	С
Rte 256 (Weyers Cave Rd) @ I-81 NB (on/off ramp)	VDOT	Remote	С

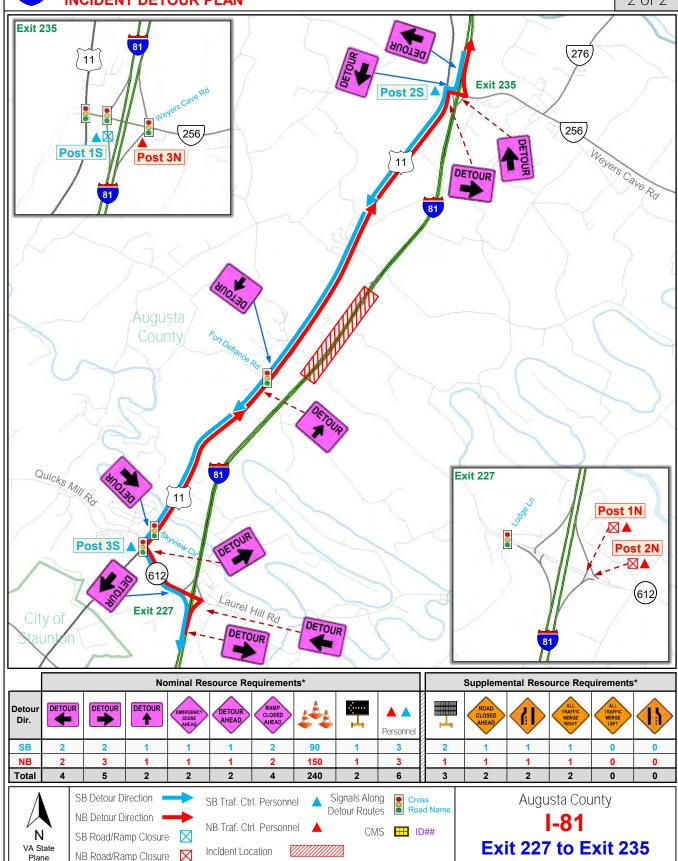
<sup>\*</sup> Control Type: Remote or On-Site







<sup>\*\*</sup> C = Coordinated; U = Uncoordinated; TBC = Time-Base Coordinated









#### **I-81 SOUTHBOUND**

## TRAFFIC CONTROL POSTS

Post 1S – Facilitate thru traffic from the I-81 SB off-ramp onto I-81 SB on-ramp

#### **DETOUR ROUTING INSTRUCTIONS**

- Take Exit 235 to Rte 256 (Weyers Cave Rd)
- Proceed STRAIGHT onto I-81 SB access ramp

#### CHANGEABLE MESSAGE SIGNS\*\*\*\*

PCMS; I-81 SB, 1.0 mi. prior to Exit 235 Page 1: ROAD | CLOSED | AHEAD Page 2: FOLLOW | DETOUR

PCMS; I-81 SB, 3.0 mi. prior to Exit 235
Page 1: ACCIDENT | ROAD | CLOSED

Page 2: DETOUR | AHEAD

### **I-81 NORTHBOUND**

### TRAFFIC CONTROL POSTS

Post 1N – Facilitate thru traffic from the I-81 NB off-ramp onto I-81 NB on-ramp

#### **DETOUR ROUTING INSTRUCTIONS**

- Take Exit 235 to Rte 256 (Weyers Cave Rd)
- Proceed STRAIGHT onto I-81 NB access ramp

## **CHANGEABLE MESSAGE SIGNS\*\*\*\***

PCMS; I-81 NB, 1.0 mi. prior to Exit 235 Page 1: ROAD | CLOSED | AHEAD Page 2: FOLLOW | DETOUR

PCMS; I-81 NB, 3.0 mi. prior to Exit 235 Page 1: ACCIDENT | ROAD | CLOSED

Page 2: DETOUR | AHEAD

CMS ST-I-81 N 230; I-81 NB at MM 230.0

Page 1: ACCIDENT | ROAD CLOSED | AT EXIT 235

Page 2: DETOUR | AHEAD

### **COORDINATING AGENCIES**

VDOT TOC, Staunton	
VSP Division 3	
Augusta County ECC	

Intersection	Operated By	Control Type*	Operation Type**
I-81 SB @ Rte 256 (Weyers Cave Rd)	VDOT	Remote	С
I-81 NB @ Rte 256 (Weyers Cave Rd)	VDOT	Remote	С

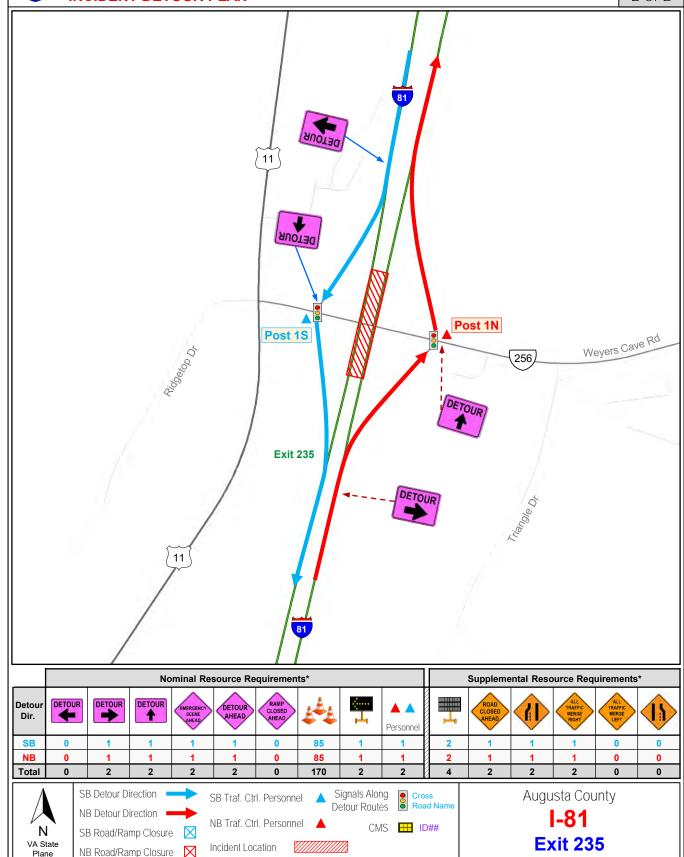
<sup>\*</sup> Control Type: Remote or On-Site







<sup>\*\*</sup> C = Coordinated; U = Uncoordinated; TBC = Time-Base Coordinated









#### **I-81 SOUTHBOUND**

#### TRAFFIC CONTROL POSTS

Post 1S - Close ramp indicated on map

Post 2S – Facilitate left-turn traffic from Rte 257 (Friedens Church Rd) WB onto US 11 (S Valley Pk) SB

Post 3S – Facilitate left-turn traffic from US 11 (S Valley Pk) SB onto Rte 256 (Weyers Cave Rd) EB

#### **DETOUR ROUTING INSTRUCTIONS**

- Take Exit 240 to Rte 257 (Friedens Church Rd) WB
- Continue along Rte 257 (Friedens Church Rd) for 0.8 mi
- Turn LEFT onto US 11 (S Valley Pk) SB
- Continue along US 11 (S Valley Pk) for 5.5 mi.
- Turn LEFT onto Rte 256 (Weyers Cave Rd) EB
- Continue along Rte 256 (Weyers Cave Rd) for 400 ft.
- Take immediate RIGHT for the I-81 SB access ramp

#### CHANGEABLE MESSAGE SIGNS\*\*\*\*

PCMS; I-81 SB, 1.0 mi. prior to Exit 240 Page 1: ROAD | CLOSED | AHEAD Page 2: FOLLOW | DETOUR

PCMS; I-81 SB, 1.0 mi. prior to Exit 245.0 Page 1: ACCIDENT | ROAD | CLOSED

Page 2: USE | ALT | ROUTE

### **I-81 NORTHBOUND**

# TRAFFIC CONTROL POSTS

Post 1N – Close ramp indicated on map and facilitate leftturn traffic from I-81 NB off-ramp onto Rte 256 (Weyers Cave Rd) WB

Post 2N – Facilitate left-turn traffic from Rte 682 (Friedens Church Rd) EB onto I-81 NB access ramp

#### **DETOUR ROUTING INSTRUCTIONS**

- Take Exit 235 to Rte 256 (Weyers Cave Rd) WB
- Continue along Rte 256 (Weyers Cave Rd) for 0.2 mi.
- Turn RIGHT onto US 11 (S Valley Pk) NB
- Continue along US 11 (S Valley Pk) for 5.5 mi.
- Turn RIGHT onto Rte 257 (Friedens Church Rd) EB
- Continue along Rte 257 (Friedens Church Rd) for 0.9 mi.
- Turn LEFT for the I-81 NB access ramp

#### CHANGEABLE MESSAGE SIGNS\*\*\*\*

PCMS; I-81 NB, 1.0 mi. prior to Exit 235 Page 1: ROAD | CLOSED | AHEAD Page 2: FOLLOW | DETOUR

CMS ST-I-81 N 230; I-81 NB at MM 230.0

Page 1: ACCIDENT | ROAD CLOSED | AT EXIT 235

Page 2: DETOUR | AHEAD

#### **COORDINATING AGENCIES**

VDOT TOC, Staunton	Augusta County ECC	
VSP Division 2	Harrisonburg and Rockingham ECC	
VSP Division 3		

Intersection	Operated By	Control Type*	Operation Type**
I-81 NB (on/off ramp) @ Rte 256 (Weyers Cave Rd)	VDOT	Remote	С
I-81 SB (on/off ramp) @ Rte 256 (Weyers Cave Rd)	VDOT	Remote	С
US 11 (N Main St / S Valley Pk) @ Rte 256 (Weyers Cave Rd)	VDOT	Remote	С
US 11 (S Valley Pk) @ Rte 257 (Friedens Church Rd)	VDOT	Remote	U
Rte 257 (Friedens Church Rd) @ I-81 SB (on/off ramp)	VDOT	Remote	С
Rte 682 (Friedens Church Rd) @ I-81 NB (on/off ramp)	VDOT	Remote	С

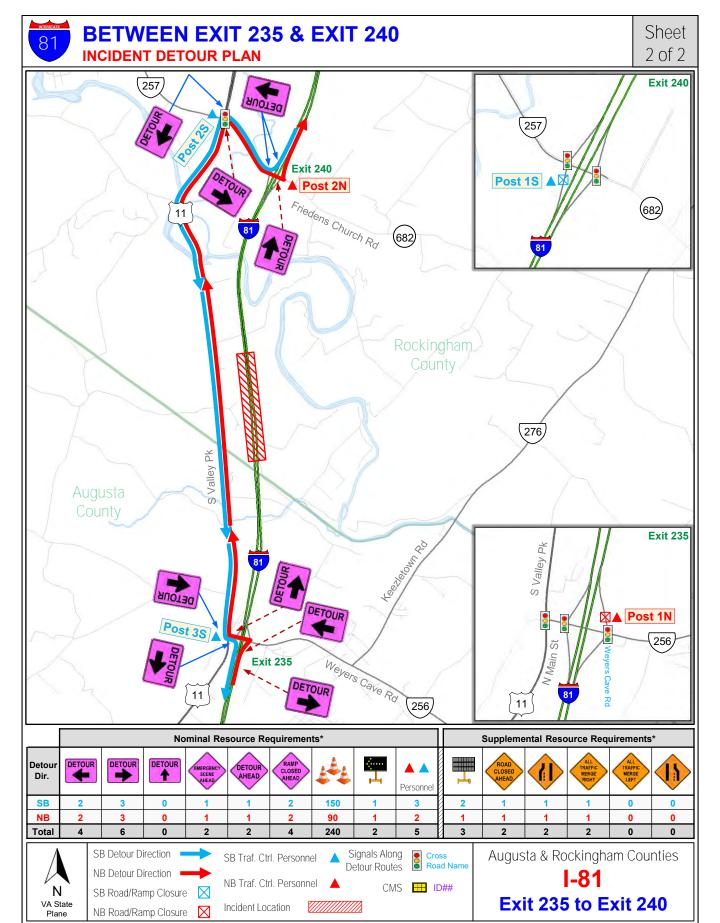
<sup>\*</sup> Control Type: Remote or On-Site







<sup>\*\*</sup> C = Coordinated; U = Uncoordinated; TBC = Time-Base Coordinated









### **I-95 SOUTHBOUND**

#### **I-95 NORTHBOUND**

TRAFFIC CONTROL POSTS

#### TRAFFIC CONTROL POSTS

Post 1S – Close ramp indicated on map

Post 2S – Facilitate left-turn traffic from Rte 606 (Morris Rd) WB onto US 1 (Jefferson Davis Hwy) SB

Post 3S – Facilitate left-turn traffic from US 1 (Jefferson Davis Hwy) SB onto Rte 639 (Ladysmith Rd) EB

(Ladysmith Rd) WB

DETOUR ROUTING INSTRUCTIONS
 Take Exit 110 for Rte 639 (Ladysmith Rd) WB

EB onto the I-95 NB access ramp

- Continue along Rte 639 (Ladysmith Rd) for 0.9 mi.
- Turn RIGHT onto US 1(Jefferson Davis Hwy) NB

Post 1N - Close ramp indicated on map and facilitate left-

Post 2N – Facilitate left-turn traffic from Rte 606 (Morris Rd)

turn traffic from I-95 NB off-ramp onto Rte 639

- Continue along US 1(Jefferson Davis Hwy) for 8.2 mi.
- Turn RIGHT onto Rte 606 (Mudd Tavern Rd) EB
- Continue along Rte 606 (Mudd Tavern Rd) for 0.6 mi.
- Turn LEFT onto the I-95 NB access ramp

#### **DETOUR ROUTING INSTRUCTIONS**

- Take Exit 118 to Rte 606 (Morris Rd) WB
- Continue along Rte 606 (Morris Rd) for 0.5 mi.
- Turn LEFT onto US 1 (Jefferson Davis Hwy) SB
- Continue along US 1 (Jefferson Davis Hwy) for 8.2 mi.
- Turn LEFT onto Rte 639 (Ladysmith Rd) EB
- Continue along Rte 639 (Ladysmith Rd) for 0.8 mi.
- Take RIGHT exit onto the I-95 SB access ramp

#### CHANGEABLE MESSAGE SIGNS\*\*\*\*

DMS 4155; I-95 SB at MM 122.4 Page 1: ROAD | CLOSED | AHEAD

Page 2: FOLLOW | DETOUR

DMS 4165; DMS 1670; DMS 1810; DMS 4185; DMS 4175

Page 1: ACCIDENT | ROAD CLOSED | AT EXIT 118

Page 2: USE | ALTERNATE | ROUTE

## CHANGEABLE MESSAGE SIGNS\*\*\*\*

PCMS; I-95 NB, 1.0 mi prior to Exit 110 Page 1: ROAD | CLOSED | AHEAD

Page 2: FOLLOW | DETOUR

CMS I-95 NB MM 100.0

Page 1: ACCIDENT | ROAD | CLOSED

Page 2: USE | ALTERNATE | ROUTE

CMS I-295 NB MM 39.6

Page 1: ACCIDENT | I-95 N CLOSED | AT EXIT 110

Page 2: USE | ALTERNATE | ROUTE

## **COORDINATING AGENCIES**

Richmond TOC	Virginia State Police – Area Office 2	
Caroline County ECC	Spotsylvania Utilities/Public Works	
Virginia State Police – Area Office 1	Spotsylvania County Sherriff's Office	

Intersection	Operated By	Control Type*	Operation Type**
US 1 (Jefferson Davis Hwy) @ Rte 639 (Ladysmith Rd)	VDOT	Remote	
US 1 (Jefferson Davis Hwy) @ Rte 606 (Morris Rd)	VDOT	Remote	

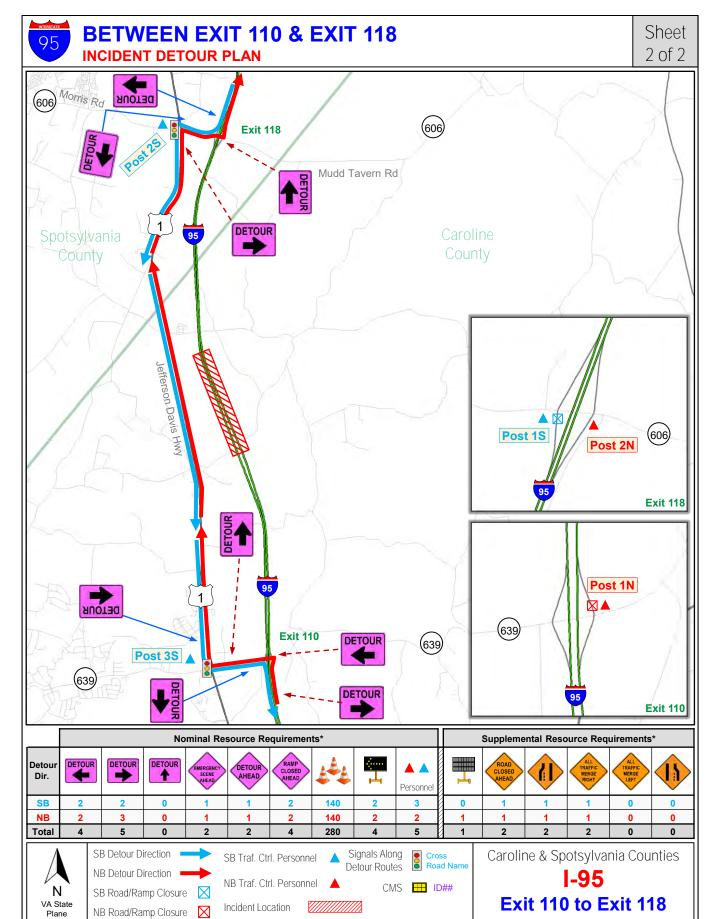
<sup>\*</sup> Control Type: Remote or On-Site







<sup>\*\*</sup> C = Coordinated; U = Uncoordinated; TBC = Time-Base Coordinated









## I-95 SOUTHBOUND

TRAFFIC CONTROL POSTS

Post 1S – Facilitate traffic from the I-95 SB off-ramp onto the I-95 SB on-ramp

#### **DETOUR ROUTING INSTRUCTIONS**

- Take Exit 110 to Rte 639 (Ladysmith Rd)
- Proceed STRAIGHT onto the I-95 SB access ramp

### CHANGEABLE MESSAGE SIGNS\*\*\*\*

PCMS; I-95 SB, 1.0 mi prior to Exit 110
Page 1: ROAD | CLOSED | AHEAD
Page 2: FOLLOW | DETOUR

DMS 1670; DMS 1810; DMS 4185; DMS 4175; DMS 4165;

DMS 4155

Page 1: ACCIDENT | ROAD CLOSED | AT EXIT 110

Page 2: DETOUR | AHEAD

### **I-95 NORTHBOUND**

## TRAFFIC CONTROL POSTS

Post 1N – Facilitate traffic from the I-95 NB off-ramp onto the I-95 NB on-ramp

#### **DETOUR ROUTING INSTRUCTIONS**

- Take Exit 110 to Rte 639 (Ladysmith Rd)
- Proceed STRAIGHT onto the I-95 NB access ramp

## **CHANGEABLE MESSAGE SIGNS\*\*\*\***

PCMS; I-95 NB, 1.0 mi prior to Exit 110
Page 1: ROAD | CLOSED | AHEAD
Page 2: FOLLOW | DETOUR

CMS I-95 NB MM 100.0

Page 1: ACCIDENT | ROAD | CLOSED

Page 2: DETOUR | AHEAD CMS I-295 NB MM 39.6

Page 1: ACCIDENT | I-95 N CLOSED | AT EXIT 110

Page 2: USE | ALTERNATE | ROUTE

#### **COORDINATING AGENCIES**

Richmond TOC	
Virginia State Police – Area Office 1	
Caroline County ECC	









**Exit 110** 





Incident Location

VA State

Plane

NB Road/Ramp Closure

## **I-95 SOUTHBOUND**

## TRAFFIC CONTROL POSTS

Post 1S – Close ramp indicated on map

Post 2S – Facilitate left-turn traffic from Rte 639 (Ladysmith Rd) WB onto US 1 (Jefferson Davis Hwy) SB

Post 3S – Facilitate left-turn traffic from Jefferson Davis Hwy SB onto Rte 207 (Rogers-Clark Blvd) EB

#### **DETOUR ROUTING INSTRUCTIONS**

- Take Exit 110 to Rte 639 (Ladysmith Rd) WB
- Continue along Rte 639 (Ladysmith Rd) for 0.8 mi.
- Turn LEFT onto US 1 (Jefferson Davis Hwy) SB
- Continue along US 1 (Jefferson Davis Hwy) for 6.3 mi
- Turn LEFT onto Rte 207 (Rogers-Clark Blvd) EB
- Continue along Rte 207 (Rogers-Clark Blvd) for 0.5 mi.
- Take RIGHT exit for the I-95 SB access ramp

#### CHANGEABLE MESSAGE SIGNS\*\*\*\*

PCMS; I-95 SB,1.0 mi. prior to Exit 110
Page 1: ROAD | CLOSED | AHEAD
Page 2: FOLLOW | DETOUR

PCMS; I-95 SB,5.5 mi. prior to Exit 110
Page 1: ACCIDENT | ROAD | CLOSED

Page 2: DETOUR | AHEAD CMS I-95 SB MM 122.4

Page 1: ACCIDENT | ROAD CLOSED | AT EXIT 110

Page 2: USE | ALTERNATE | ROUTE

#### **I-95 NORTHBOUND**

TRAFFIC CONTROL POSTS

Posts 1N & 2N – Close ramp indicated on map Post 3N – Facilitate left-turn traffic from from Rte 639 (Ladysmith Rd) EB onto I-95 NB access ramp

#### **DETOUR ROUTING INSTRUCTIONS**

- Take Exit 105 to Rte 207 (Rogers-Clark Blvd) WB
- Continue along Rte 207 (Rogers-Clark Blvd) WB for 0.7 mi.
- Take RIGHT onto US 1 (Jefferson Davis Hwy) NB
- Continue along Jefferson Davis Hwy for 6.3 mi.
- Turn RIGHT onto Rte 639 (Ladysmith Rd) EB
- Continue along Ladysmith Rd for 0.9 mi.
- Take LEFT exit for the I-95 NB access ramp

#### CHANGEABLE MESSAGE SIGNS\*\*\*\*

PCMS; I-95 NB,1.0 mi. prior to Exit 104 Page 1: ROAD | CLOSED | AHEAD Page 2: FOLLOW | DETOUR

PCMS; I-95 NB,4.0 mi. prior to Exit 104
Page 1: ACCIDENT | ROAD | CLOSED

Page 2: DETOUR | AHEAD

PCMS; I-95 NB,2.0 mi. prior to Exit 98
Page 1: ROAD | CLOSED | AT EX 104

Page 2: ALT | ROUTE | US 1 N

#### COORDINATING AGENCIES

VDOT TOC – Richmond	VDOT PSTOC – Northern Virginia	Caroline County ECC
Virginia State Police – Division 1		

Intersection	Operated By	Control Type*	Operation Type**
US 1 (Washington Hwy) @ Rte 207 (Rogers-Clark Blvd)	VDOT	Remote	С
Rte 207 (Rogers Clark Blvd) @ Flying J	VDOT	Remote	С
Rte 207 (Rogers Clark Blvd) @ I-95 NB Ramp	VDOT	Remote	С
US 1 (Washington Hwy) @ Rte 639 (Ladysmith Rd)	VDOT	Remote	U

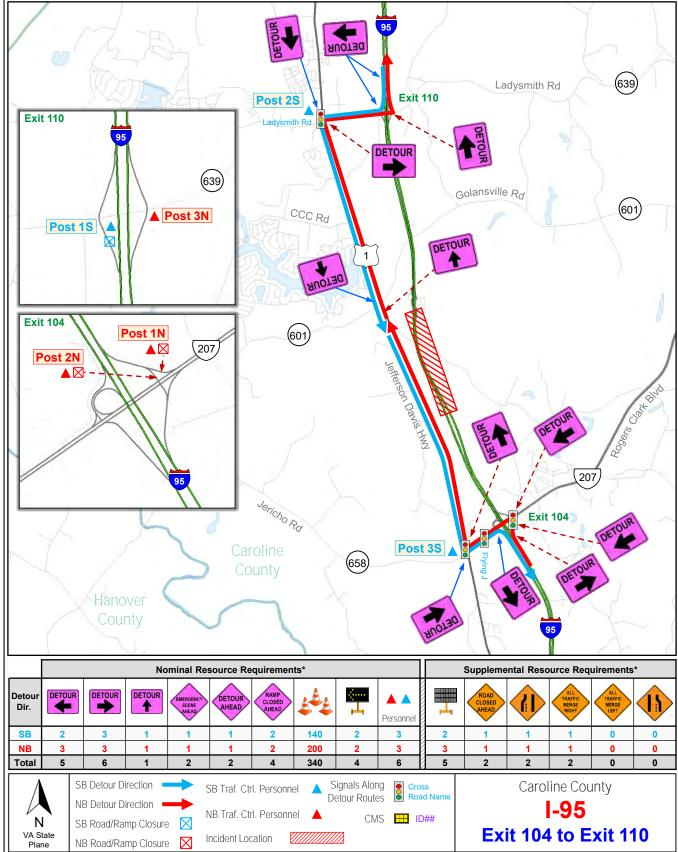
<sup>\*</sup> Control Type: Remote or On-Site







<sup>\*\*</sup> C = Coordinated; U = Uncoordinated; TBC = Time-Base Coordinated









#### **I-95 SOUTHBOUND**

#### TRAFFIC CONTROL POSTS

Post 1S - Close ramp indicated on map

Post 2S – Facilitate left-turn traffic from Rte 207 (Roger Clark Blvd) WB onto US 1 (Jefferson Davis Hwy)

Post 3S – Facilitate left-turn traffic from US 1 (Jefferson Davis Hwy) SB onto Rte 30 (Kings Dominion Blvd) EB

### **I-95 NORTHBOUND**

TRAFFIC CONTROL POSTS

Post 1N – Facilitate traffic on the I-95 off-ramp to keep left to access the I-95 on-ramp

Post 2N – Facilitate thru traffic from I-95 off-ramp onto the I-95 NB on-ramp

#### **DETOUR ROUTING INSTRUCTIONS**

- Take Exit 104 to Rte 207 (Roger Clark Blvd)
- Turn RIGHT onto Rte 207 (Roger Clark Blvd) WB
- Continue along Rte 207 (Roger Clark Blvd) for 0.4 mi.
- Turn LEFT onto US 1 (Jefferson Davis Hwy) SB
- Continue along US 1 (Jefferson Davis Hwy) for 6.0 mi
- Turn LEFT onto Rte 30 (Kings Dominion Blvd) EB
- Continue along Rte 30 (Kings Dominion Blvd) for 0.6
- Turn RIGHT onto the I-95 SB access ramp

## **DETOUR ROUTING INSTRUCTIONS**

- Take Exit 104 to Rte 207 (Roger Clark Blvd)
- Keep LEFT at the fork
- Proceed STRAIGHT onto the I-95 NB access ramp

### CHANGEABLE MESSAGE SIGNS\*\*\*\*

PCMS; I-95 SB, 1.0 mi prior to Exit 104 Page 1: ROAD | CLOSED | AHEAD Page 2: FOLLOW | DETOUR

PCMS; I-95 SB, 5.0 mi prior to Exit 104
Page 1: ACCIDENT | ROAD | CLOSED

Page 2: USE | ALT | ROUTE

DMS 1670; DMS 1810; DMS 4185; DMS 4175; DMS 4165;

DMS 4155

Page 1: ACCIDENT | ROAD CLOSED | AT EXIT 104

Page 2: USE | ALTERNATE | ROUTE

#### CHANGEABLE MESSAGE SIGNS\*\*\*\*

CMS I-95 NB MM 100.0

Page 1: ROAD | CLOSED | AHEAD Page 2: FOLLOW | DETOUR

PCMS; I-95 NB, 1.0 mi prior to Exit 98
Page 1: ACCIDENT | ROAD | CLOSED

Page 2: DETOUR | AHEAD

CMS I-295 NB MM 39.6

Page 1: ACCIDENT | I-95 N CLOSED | AT EXIT 104

Page 2: USE | ALTERNATE | ROUTE

#### COORDINATING AGENCIES

Richmond TOC	
Virginia State Police – Area Office 1	
Caroline County ECC	

Intersection	Operated By	Control Type*	Operation Type**
I-95 NB off-ramp @ Rte 207 (Roger Clark Blvd)	VDOT	Remote	
Rte 207(Roger Clark Blvd) @ State Rte F-160	VDOT	Remote	
US 1 (Jefferson Davis Hwy) @ Rte 207 (Roger Clark Blvd)	VDOT	Remote	
US 1 (Jefferson Davis Hwy) @ Rte 30 (Kings Dominion Blvd)	VDOT	Remote	

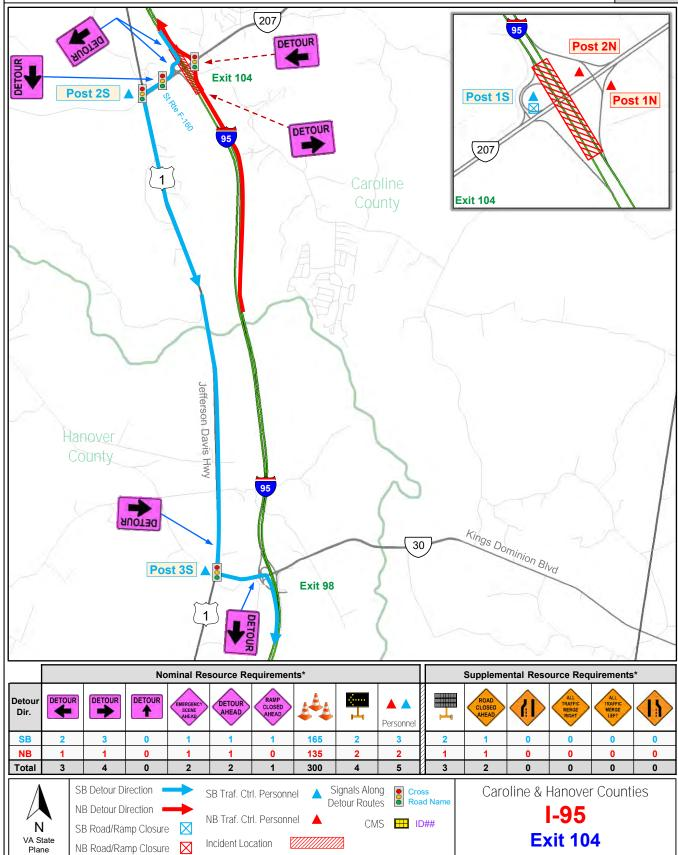
<sup>\*</sup> Control Type: Remote or On-Site

<sup>\*\*</sup> C = Coordinated; U = Uncoordinated; TBC = Time-Base Coordinated















## **I-95 SOUTHBOUND**

#### TRAFFIC CONTROL POSTS

Posts 1S-2S – Close ramp indicated on map

Post 3S – Facilitate left-turn traffic from Rte 207 (Rogers-Clark Blvd) WB onto US 1 (Jefferson Davis Hwy)

Post 4S – Facilitate left-turn traffic from Jefferson Davis Hwy SB onto Rte 30 (Kings Dominion Blvd) EB

### **I-95 NORTHBOUND**

TRAFFIC CONTROL POSTS

Posts 1N-2N – Close ramp indicated on map Post 3N – Facilitate left-turn traffic from Rte 207 (Rogers Clark Blvd) EB onto I-95 NB access ramp

Post 4N – Direct traffic at intersection with flashing beacons

#### **DETOUR ROUTING INSTRUCTIONS**

- Take Exit 104 to Rte 207 (Rogers-Clark Blvd) WB
- Continue along Rte 207 (Rogers-Clark Blvd) WB for 0.6 mi.
- Turn LEFT onto US 1 (Jefferson Davis Hwy) SB
- Continue along Jefferson Davis Hwy for 6.0 mi.
- Turn LEFT onto Rte 30 (Kings Dominion Blvd) EB
- Continue along Kings Dominion Blvd EB for 0.6 mi.
- · Take RIGHT exit for the I-95 SB access ramp

## **DETOUR ROUTING INSTRUCTIONS**

- Take Exit 98 to Rte 30 (Kings Dominion Blvd) WB
- Continue along Rte 30 (Kings Dominion Blvd) for 0.6 mi.
- Turn RIGHT onto US 1 (Jefferson Davis Hwy) NB
- Continue along Jefferson Davis Hwy for 6.0 mi
- Turn RIGHT onto Rte 207 (Rogers-Clark Blvd) EB
- Continue on Rte 207 (Rogers-Clark Blvd) for 0.7 mi.
- Take LEFT exit for the I-95 NB access ramp

#### CHANGEABLE MESSAGE SIGNS\*\*\*\*

PCMS; I-95 SB,1.0 mi. prior to Exit 104
Page 1: ROAD | CLOSED | AHEAD
Page 2: FOLLOW | DETOUR

PCMS; I-95 SB, 4.0 mi. prior to Exit 104 Page 1: ACCIDENT | ROAD | CLOSED

Page 2: DETOUR | AHEAD

PCMS; I-95 SB, 2.5 mi. south of Exit 118 Page 1: ROAD | CLOSED | AT EX104

Page 2: ALT | ROUTE | US 1 S

CMS I-95 SB MM 122.4

Page 1: ACCIDENT | ROAD CLOSED | AT EXIT 104

Page 2: USE | ALTERNATE | ROUTE

#### CHANGEABLE MESSAGE SIGNS\*\*\*\*

PCMS; I-95 NB,1.0 mi. prior to Exit 98
Page 1: ROAD | CLOSED | AHEAD
Page 2: FOLLOW | DETOUR

PCMS; I-95 NB, 4.0 mi. prior to Exit 98 Page 1: ACCIDENT | ROAD | CLOSED

Page 2: DETOUR | AHEAD

PCMS; I-95 NB, 3.0 mi. prior to Exit 92 Page 1: ROAD | CLOSED | AT EX 98

Page 2: ALT | ROUTE | US 1 N

CMS I-95 NB MM 59.3

Page 1: ACCIDENT | ROAD CLOSED | AT EXIT 98

Page 2: USE | ALTERNATE | ROUTE

#### COORDINATING AGENCIES

VDOT TOC – Richmond	VDOT PSTOC – Northern Virginia	Caroline County ECC
Virginia State Police – Division 1	Hanover Co. Communications Center	

Intersection	Operated By	Control Type*	Operation Type**
US 1 (Washington Hwy) @ Rte 207 (Rogers-Clark Blvd)	VDOT	Remote	С
Rte 207 (Rogers Clark Blvd) @ Flying J	VDOT	Remote	С
Rte 207 (Rogers Clark Blvd) @ I-95 NB off-ramp	VDOT	Remote	С

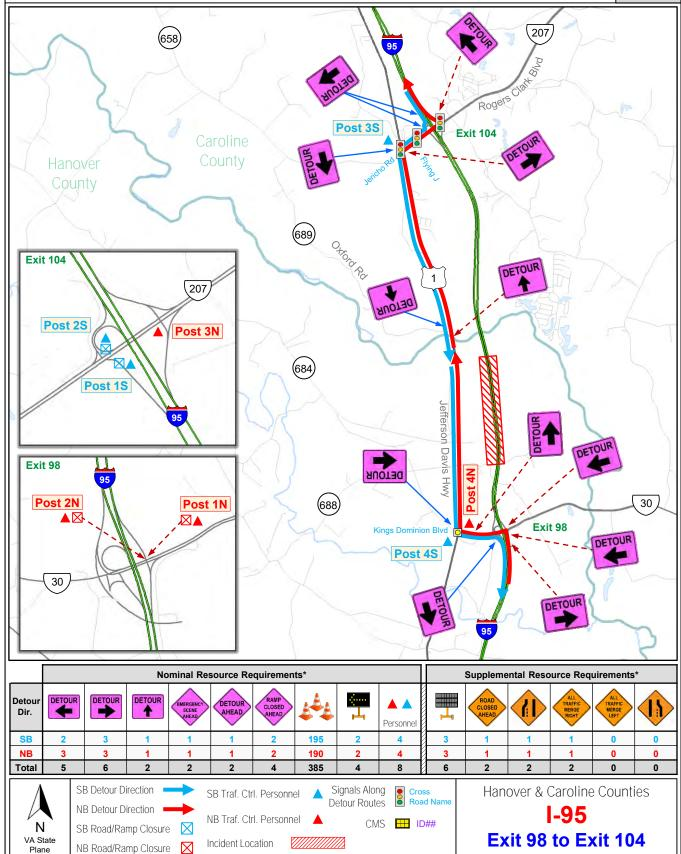
<sup>\*</sup> Control Type: Remote or On-Site

<sup>\*\*</sup> C = Coordinated; U = Uncoordinated; TBC = Time-Base Coordinated















## **I-64 EASTBOUND**

TRAFFIC CONTROL POSTS

## Post 1E – Close ramp indicated on map

Post 2E - Close ramp indicated on map

Post 3E – Facilitate left-turn traffic from Rte 407 (Indian River Rd) WB onto US 13 (N Military Hwy) SB

Post 4E – Facilitate left-turn traffic from US 13 (N Military Hwy) SB onto Greenbrier Pkwy SB

## **DETOUR ROUTING INSTRUCTIONS**

- Take Exit 286A onto Rte 407 (Indian River Rd) NB
- Continue along Rte 407 (Indian River Rd) for 1.0 mi.
- Turn LEFT onto US 13 (S Military Hwy) SB
- Continue along US 13 (S Military Hwy) for 2.3 mi.
- Turn LEFT onto Greenbrier Pkwy SB
- Continue along Greenbrier Pkwy for 0.5 mi.
- Take RIGHT exit for the I-64 EB access ramp

### CHANGEABLE MESSAGE SIGNS\*\*\*\*

CMS 64-I11, 64-I12, 64-I13, 64-I14

Page 1: ROAD | CLOSED | AHEAD Page 2: FOLLOW | DETOUR

CMS 64-I15, 64-I16, 64-I17

Page 1: ACCIDENT | ROAD CLOSED | AT EXIT 286

Page 2: USE | ALTERNATE | ROUTE

CMS NH-S1, NH-N1, 264-W9, 264-W10, 264-W12, 264-

W13, 264-E5, 264-E6, 264-E7

Page 1: ACCIDENT | I-64 E CLOSED | AT EXIT 286

Page 2: USE | ALTERNATE | ROUTE

### **I-64 WESTBOUND**

TRAFFIC CONTROL POSTS

Post 1W - Close ramp indicated on map

Post 2W - Close ramp indicated on map

### **DETOUR ROUTING INSTRUCTIONS**

- Take Exit 289A onto Greenbrier Pkwy NB
- Continue along Greenbrier Pkwy for 0.7 mi.
- Turn RIGHT onto US 13 (S Military Hwy) NB
- Continue along US 13 (S Military Hwy) for 2.3 mi
- Turn RIGHT onto Rte 407 (Indian River Rd) SB
- Continue along Rte 407 (Indian River Rd) for 1.3 mi
- Take RIGHT exit for the I-64 WB access ramp

#### CHANGEABLE MESSAGE SIGNS\*\*\*\*

CMS 64-O4, 64-O4A, 64-O4B

Page 1: ACCIDENT | ROAD CLOSED | AT EXIT 289

Page 2: FOLLOW | DETOUR

CMS 64-O1, 64-O2, 64-O3

Page 1: ACCIDENT | ROAD CLOSED | AT EXIT 289

Page 2: USE | ALTERNATE | ROUTE

CMS 464-S1, 464-S2, 464-S3, 464-S4, PD-E1, PD-W1,

MIL-S1, 168BY-N1, DOMIN-N1, BF-S1, BF-S2, BF-N1, BF-

Page 1: ACCIDENT | I-64 W CLOSED | AT EXIT 289

Page 2: USE | ALTERNATE | ROUTE

CMS GBP-S1, GBP-N2

Page 1: ACCIDENT | RAMP TO I-64 W | CLOSED

**AHEAD** 

Page 2: USE | ALTERNATE | ROUTE

## **COORDINATING AGENCIES**

VDOT TOC – Hampton Roads	City of Virginia Beach Emergency Communications	
Virginia State Police – Division 5		
City of Chesapeake Emergency		
Communications		









Intersection	Operated By	Control Type*	Operation Type**
US 13 (S Military Hwy) @ Sparrow Rd	City of Chesapeake	Remote	U
US 13 (S Military Hwy) @ Paramont Ave	City of Chesapeake	Remote	U
US 13 (S Military Hwy) @ Old Greenbrier Pkwy	City of Chesapeake	Remote	U
US 13 (S Military Hwy) @ Greenbrier Pkwy	City of Chesapeake	Remote	U
Greenbrier Pkwy @ Woodlake Dr	City of Chesapeake	Remote	U
US 13 (S Military Hwy) @ Auburn Dr	City of VA Beach	Remote	С
US 13 (S Military Hwy) @ Providence Rd	City of VA Beach	Remote	С
US 13 (S Military Hwy) @ Burlington Plaza	City of VA Beach	Remote	С
US 13 (S Military Hwy) @ Rte 407 (Indian River Rd)	City of VA Beach	Remote	С
Rte 407 (Indian River Rd) @ Sunny Side Dr	City of VA Beach	Remote	С
Rte 407 (Indian River Rd) @ Providence Rd	City of VA Beach	Remote	С
Rte 407 (Indian River Rd) @ Level Green Blvd	City of VA Beach	Remote	С
Rte 407 (Indian River Rd) @ Reon Dr	City of VA Beach	Remote	С

<sup>\*</sup> Control Type: Remote or On-Site

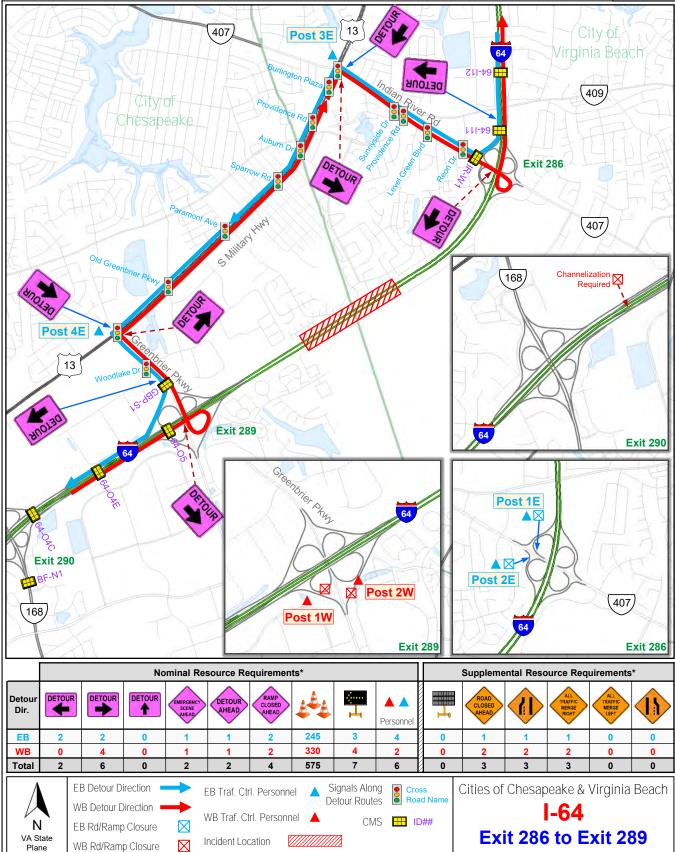






<sup>\*\*</sup> C = Coordinated; U = Uncoordinated; TBC = Time-Base Coordinated

Sheet 3 of 3









### **I-64 EASTBOUND**

#### TRAFFIC CONTROL POSTS

Post 1E – Close ramp indicated on map

Post 2E - Close ramp indicated on map

Post 3E – Facilitate left-turn traffic from Greenbrier Pkwy NB onto US 13 (N Military Hwy) SB

## **DETOUR ROUTING INSTRUCTIONS**

- Take Exit 289A onto Greenbrier Pkwy NB
- Continue along Greenbrier Pkwy for 0.5 mi.
- Turn LEFT onto US 13 (S Military Hwy) SB
- Continue along US 13 (S Military Hwy) for 1.1 mi
- Turn LEFT onto Rte 168 (N Battle Field Blvd) SB
- Continue along Rte 168 (N Battle Field Blvd) for 0.4 mi.
- Take RIGHT exit for the I-64 EB access ramp

### CHANGEABLE MESSAGE SIGNS\*\*\*\*

CMS 64-I6, 64-I7, 64-I9, 64-I10

Page 1: ROAD | CLOSED | AHEAD

Page 2: FOLLOW | DETOUR

CMS 64-I11, 64-I12, 64-I13, 64-I14, 64-I15, 64-I16

Page 1: ACCIDENT | ROAD CLOSED | AT EXIT 289

Page 2: USE | ALTERNATE | ROUTE

CMS NH-S1, NH-N1, 264-W9, 264-W10, 264-W12, 264-

W13, 264-E5, 264-E6, 264-E7

Page 1: ACCIDENT | I-64 E CLOSED | AT EXIT 289

Page 2: USE | ALTERNATE | ROUTE

CMS GBP-S1, GBP-N2

Page 1: ACCIDENT | RAMP TO I-64 E | CLOSED AHEAD

Page 2: USE | ALTERNATE | ROUTE

### **I-64 WESTBOUND**

TRAFFIC CONTROL POSTS

Post 1W – Close ramp indicated on map Post 2W – Close ramp indicated on map

#### **DETOUR ROUTING INSTRUCTIONS**

- Take Exit 290A onto Rte 168 (N Battle Field Blvd) NB
- Continue along Rte 168 (N Battle Field Blvd) for 0.5
- Turn RIGHT onto US 13 (S Military Hwy) NB
- Continue along US 13 (S Military Hwy) for 1.0 mi
- Turn RIGHT onto Greenbrier Pkwy SB
- Continue along Greenbrier Pkwy for 0.7 mi.
- Take RIGHT exit for the I-64 WB access ramp

### CHANGEABLE MESSAGE SIGNS\*\*\*\*

CMS 64-O4, 64-O3

Page 1: ACCIDENT | ROAD CLOSED | AT EXIT 290

Page 2: FOLLOW | DETOUR

CMS 64-O1, 64-O2

Page 1: ACCIDENT | ROAD CLOSED | AT EXIT 290

Page 2: USE | ALTERNATE | ROUTE

CMS 464-S1, 464-S2, 464-S3, 464-S4, PD-E1, PD-W1,

MIL-S1, 168BY-N1, DOMIN-N1

Page 1: ACCIDENT | I-64 W CLOSED | AT EXIT 290

Page 2: USE | ALTERNATE | ROUTE

CMS BF-S1, BF-S2, BF-N1, BF-N2

Page 1: ACCIDENT | RAMP TO I-64 W | CLOSED

AHEAD

Page 2: USE | ALTERNATE | ROUTE

#### COORDINATING AGENCIES

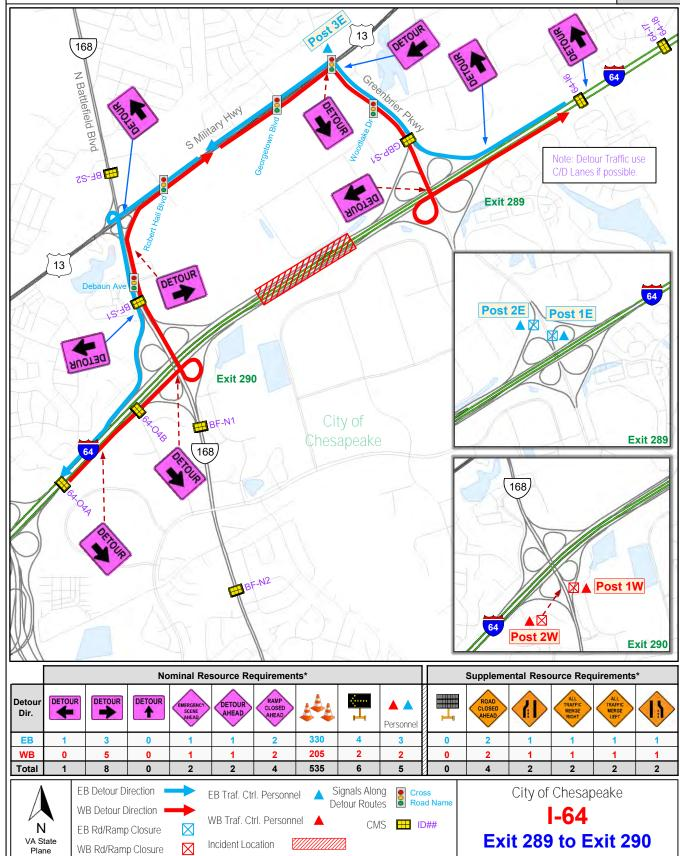
VDOT TOC – Hampton Roads	
Virginia State Police – Division 5	
City of Chesapeake Emergency	
Communications	

Intersection	Operated By	Control Type*	Operation Type**
Greenbrier Pkwy @ Woodlake Dr	City of Chesapeake	Remote	U
US 13 (S Military Hwy) @ Greenbrier Pkwy	City of Chesapeake	Remote	U
US 13 (S Military Hwy) @ Georgetown Blvd	City of Chesapeake	Remote	U
US 13 (S Military Hwy) @ Robert Hall Blvd	City of Chesapeake	Remote	U
Rte 168 Battlefield Blvd @ Debaun Ave	City of Chesapeake	Remote	U















## **I-64 EASTBOUND**

## **I-64 WESTBOUND**

#### TRAFFIC CONTROL POSTS

## Post 1E – Close ramp indicated on map

Post 2E - Close ramp indicated on map

Post 3E – Close ramp indicated on map

Post 4E – Facilitate left-turn traffic from I-464 off-ramp onto US 13 (S Military Hwy) NB

# TRAFFIC CONTROL POSTS

Post 1W – Close ramp indicated on map

Post 2W - Close ramp indicated on map

Post 3W – Facilitate left-turn traffic from US 13 (S Military Hwy) SB onto the I-464 SB access ramp

#### **DETOUR ROUTING INSTRUCTIONS\*\*\***

- Take Exit 291A to I-464 NB
- Continue along I-464 for 0.7 mi.
- Take Exit 2 to US 13 (S Military Hwy) NB
- Continue along US 13 (S Military Hwy) for 0.9 mi.
- Take RIGHT exit onto Rte 168 (N Battle Field Blvd)
- Continue along Rte 168 (N Battle Field Blvd) for 0.6
- Take RIGHT exit for the I-64 EB access ramp

### DETOUR ROUTING INSTRUCTIONS (From I-464 SB)\*\*\*

- Take Exit 2 to US 13 (S Military Hwy) NB
- Continue along US 13 (S Military Hwy) for 1.2 mi.
- Take RIGHT exit onto Rte 168 (N Battle Field Blvd)
- Continue along Rte 168 (N Battle Field Blvd) for 0.6

DETOUR ROUTING INSTRUCTIONS (From Rte 168 NB)\*\*\*

Take RIGHT exit for the I-64 EB access ramp

## DETOUR ROUTING INSTRUCTIONS (To Rte 168 SB)\*\*\*

- Take Exit 290A onto Rte 168 (N Battle Field Blvd) NB
- Continue along Rte 168 (N Battle Field Blvd) for 0.4
- Take RIGHT exit onto US 13 (S Military Hwy) SB
- Continue along US 13 (S Military Hwy) for 1.1 mi
- Turn LEFT onto the I-464 SB access ramp
- Continue along I-464 for 1.0 mi.
- Keep LEFT to merge onto Rte 168 (S Battle Field Blvd) SB

#### \*\*\*DETOURS OCCUR SIMULTANEOUSLY

## **DETOUR ROUTING INSTRUCTIONS\*\*\***

- Take Exit 290A onto Rte 168 (N Battle Field Blvd) NB
- Continue along Rte 168 (N Battle Field Blvd) for 0.4
- Take RIGHT exit onto US 13 (S Military Hwy) SB
- Continue along US 13 (S Military Hwy) for 1.1 mi.
- Turn LEFT onto the I-464 SB access ramp
- Continue along I-464 for 0.5 mi.
- Take Exit 1B for the I-64 WB access ramp

## DETOUR ROUTING INSTRUCTIONS (To I-464 NB)\*\*\*

- Take Exit 290A onto Rte 168 (N Battle Field Blvd) NB
- Continue along Rte 168 (N Battle Field Blvd) for 0.4
- Take RIGHT exit onto US 13 (S Military Hwy) SB
- Continue along US 13 (S Military Hwy) for 1.0 mi.
- Take RIGHT exit for the I-464 NB access ramp

• Keep LEFT to merge onto I-464 NB

- Continue along I-464 for 1.1 mi.
- Take Exit 2 to US 13 (S Military Hwy) NB
- Continue along US 13 (S Military Hwy) for 0.9 mi.
- Take RIGHT exit onto Rte 168 (N Battle Field Blvd)
- Continue along Rte 168 (N Battle Field Blvd) for 0.6
- Take RIGHT exit for the I-64 EB access ramp

\*\*\*DETOURS OCCUR SIMULTANEOUSLY







## **I-64 EASTBOUND**

## CHANGEABLE MESSAGE SIGNS\*\*\*\*

CMS 64-O4, 64-O3

Page 1: ROAD | CLOSED | AHEAD Page 2: FOLLOW | DETOUR

CMS 64-O1, 64-O2

Page 1: ACCIDENT | ROAD CLOSED | AT EXIT 291

Page 2: USE | ALTERNATE | ROUTE

CMS 168BY-N1, 464-S2, 464-S3

Page 1: ACCIDENT | I-64 W CLOSED | AT EXIT 291

Page 2: DETOUR | AHEAD

CMS 464-S4, PD-E1, PD-W1, MIL-S1, DOMIN-N1

Page 1: ACCIDENT | I-64 W CLOSED | AT EXIT 291

Page 2: USE | ALTERNATE | ROUTE

CMS 464-S1

Page 1: ACCIDENT | RAMP TO I-64 W | CLOSED

**AHEAD** 

Page 2: USE | ALTERNATE | ROUTE

### **I-64 WESTBOUND**

CHANGEABLE MESSAGE SIGNS\*\*\*\*

CMS 64-I6, 64-I7, 64-I9, 64-I10

Page 1: ROAD | CLOSED | AHEAD

Page 2: FOLLOW | DETOUR

CMS 64-I11, 64-I12, 64-I13, 64-I14, 64-I15, 64-I16

Page 1: ACCIDENT | ROAD CLOSED | AT EXIT 290

Page 2: USE | ALTERNATE | ROUTE

CMS NH-S1, NH-N1, 264-W9, 264-W10, 264-W12, 264-

W13, 264-E5, 264-E6, 264-E7, GBP-S1, GBP-N2

Page 1: ACCIDENT | I-64 E CLOSED | AT EXIT 290

Page 2: USE | ALTERNATE | ROUTE CMS BF-S1, BF-S2, BF-N1, BF-N2

Page 1: ACCIDENT | RAMP TO I-64 E | CLOSED AHEAD

Page 2: USE | ALTERNATE | ROUTE

## **COORDINATING AGENCIES**

VDOT TOC – Hampton Roads	
Virginia State Police – Division 5	
City of Chesapeake Emergency	
Communications	

Intersection	Operated By	Control Type*	Operation Type**
Rte 168 Battlefield Blvd @ Debaun Ave	City of Chesapeake	Remote	U
US 13 (S Military Hwy) @ Campostella Rd	City of Chesapeake	Remote	U
US 13 (S Military Hwy) @ Kelland Dr	City of Chesapeake	Remote	U
US 13 (S Military Hwy) @ I-464 on/off ramp	City of Chesapeake	Remote	U
US 13 (S Military Hwy) @ I-464 on/off ramp	City of Chesapeake	Remote	U

<sup>\*</sup> Control Type: Remote or On-Site



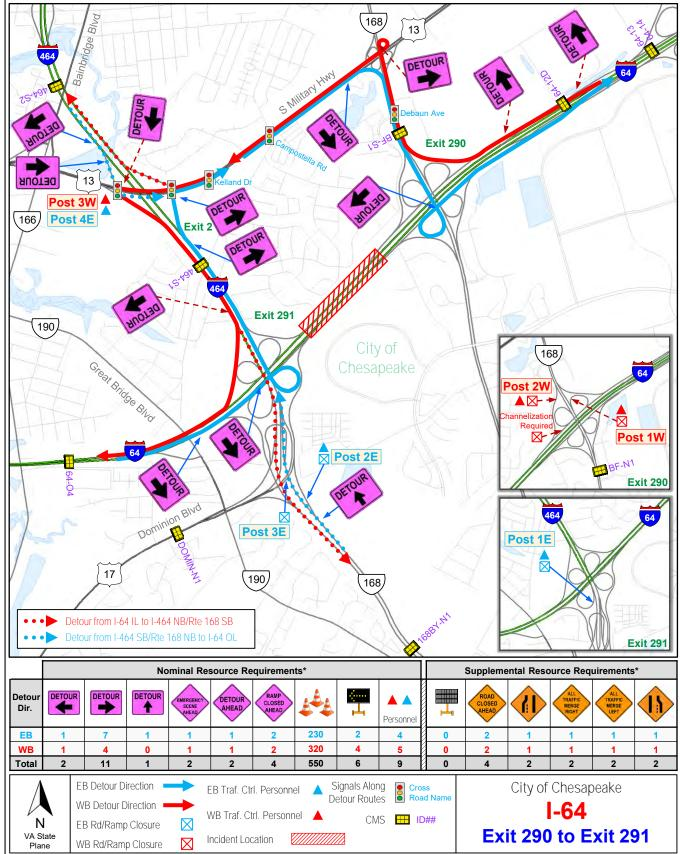






<sup>\*\*</sup> C = Coordinated; U = Uncoordinated; TBC = Time-Base Coordinated

Sheet 3 of 3









## **I-64 EASTBOUND**

## TRAFFIC CONTROL POSTS

Post 1E – Facilitate left-turn traffic from I-64 EB off-ramp onto Rte 17 (N George Washington Hwy) NB

Post 2E - Close ramp indicated on map

Post 3E - Close ramp indicated on map

#### DETOUR ROUTING INSTRUCTIONS\*\*\*

- Take Exit 296 to Rte 17 (N George Washington Hwy) NB
- Continue along Rte 17 (N George Washington Hwy) for 1.2 mi.
- Turn RIGHT onto US 460 (S Military Hwy) EB
- Continue along US 460 (S Military Hwy) for 3.4 mi.
- Take RIGHT exit onto I-464 SB
- Continue along I-464 for 0.6 mi.
- Take RIGHT exit for the I-64 EB access ramp

#### DETOUR ROUTING INSTRUCTIONS (To I-464 NB)\*\*\*

- Take Exit 296 to Rte 17 (N George Washington Hwy) NB
- Continue along Rte 17 (N George Washington Hwy) for 1.2 mi.
- Turn RIGHT onto US 460 (S Military Hwy) EB
- Continue along US 460 (S Military Hwy) for 3.7 mi.
- Take LEFT exit for the I-464 NB access ramp

### DETOUR ROUTING INSTRUCTIONS (To Rte 168 SB)\*\*\*

- Take Exit 296 to Rte 17 (N George Washington Hwy) NR
- Continue along Rte 17 (N George Washington Hwy) for 1.2 mi.
- Turn RIGHT onto US 460 (S Military Hwy) EB
- Continue along US 460 (S Military Hwy) for 3.4 mi
- Take RIGHT exit onto I-464 SB
- Continue along I-464 for 1.0 mi.
- Keep LEFT to merge onto Rte 168 (S Battle Field Blvd) SB

\*\*\*DETOURS OCCUR SIMULTANEOUSLY

#### **I-64 WESTBOUND**

TRAFFIC CONTROL POSTS

Post 1W - Close ramp indicated on map

Post 2W – Close ramp indicated on map

Post 3W – Facilitate left-turn traffic from I-464 NB off-ramp onto US 13 / US 460 (S Military Hwy) WB

Post 4W – Facilitate left-turn traffic from US 13 / US 460 (S Military Hwy) WB onto Rte 17 (N George Washington Hwy) SB

### **DETOUR ROUTING INSTRUCTIONS\*\*\***

- Take Exit 291A onto I-464 NB
- Continue along I-464 for 0.4 mi.
- Take Exit 2 to US 460 (S Military Hwy) WB
- Continue along US 460 (S Military Hwy) for 3.7 mi
- Turn LEFT onto Rte 17 (N George Washington Hwy)
   SB
- Continue along Rte 17 (N George Washington Hwy) for 0.9 mi.
- Take RIGHT exit for the I-64 WB access ramp

#### DETOUR ROUTING INSTRUCTIONS (From I-464 SB)\*\*\*

- Take Exit 2 to US 460 (S Military Hwy) WB
- Continue along US 460 (S Military Hwy) for 3.4 mi
- Turn LEFT onto Rte 17 (N George Washington Hwy)
   SB
- Continue along Rte 17 (N George Washington Hwy) for 0.9 mi.
- Take RIGHT exit for the I-64 WB access ramp

### DETOUR ROUTING INSTRUCTIONS (From Rte 168 NB)\*\*\*

- Keep LEFT to merge onto I-464 NB
- Continue along I-464 NB for 1.0 mi.
- Take Exit 2 to US 460 (S Military Hwy) WB
- Continue along US 460 (S Military Hwy) for 3.7 mi
- Turn LEFT onto Rte 17 (N George Washington Hwy)
   SB
- Continue along Rte 17 (N George Washington Hwy) for 0.9 mi.
- Take RIGHT exit for the I-64 WB access ramp

\*\*\*DETOURS OCCUR SIMULTANEOUSLY









#### **I-64 EASTBOUND**

## CHANGEABLE MESSAGE SIGNS\*\*\*\*

CMS 64-O1, 64-O2

Page 1: ROAD | CLOSED | AHEAD Page 2: FOLLOW | DETOUR

CMS 264-W1, 264-W1A, 264-W2, PRTB-W2, R58-E1, 664-

O1, 664-O2, 664-O3

Page 1: ACCIDENT | I-64 W CLOSED | AT EXIT 296

Page 2: USE | ALTERNATE | ROUTE

CMS R17-N1, R17-N2

Page 1: ACCIDENT | RAMP TO I-64 W | CLOSED

**AHEAD** 

Page 2: USE | ALTERNATE | ROUTE

### **I-64 WESTBOUND**

CHANGEABLE MESSAGE SIGNS\*\*\*\*

CMS 64-I2B

Page 1: ROAD | CLOSED | AHEAD

Page 2: FOLLOW | DETOUR

CMS 64-I2C, 64-I2D, 64-I3, 64-I5, 64-I6, 64-I7, 64-I9, 64-

110, 64-111, 64-112, 64-113, 64-114, 64-115, 64-116

Page 1: ACCIDENT | ROAD CLOSED | AT EXIT 291

Page 2: USE | ALTERNATE | ROUTE

CMS NH-S1, NH-N1, GBP-S1, GBP-N2, BF-S1, BF-S2, BF-

N1, BF-N2

Page 1: ACCIDENT | I-64 E CLOSED | AT EXIT 291

Page 2: USE | ALTERNATE | ROUTE

CMS 168BY-N1, 464-S2, 464-S3

Page 1: ACCIDENT | I-64 EAST | CLOSED

Page 2: DETOUR | AHEAD

CMS 464-S4, PD-E1, PD-W1, MIL-S1, DOMIN-N1

Page 1: ACCIDENT | I-64 EAST | CLOSED

Page 2: USE | ALTERNATE | ROUTE

CMS 464-S1

Page 1: ACCIDENT | RAMP TO I-64 E | CLOSED AHEAD

Page 2: USE | ALTERNATE | ROUTE

### **COORDINATING AGENCIES**

VDOT TOC – Hampton Roads	
Virginia State Police – Division 5	
City of Chesapeake Emergency	
Communications	

Intersection	Operated By	Control Type*	Operation Type**
US 13 (S Military Hwy) @ I-464 on/off ramp	City of Chesapeake	Remote	U
US 13 (S Military Hwy) @ I-464 on/off ramp	City of Chesapeake	Remote	U
US 13 (S Military Hwy) @ Shell Rd	City of Chesapeake	Remote	U
US 13 (S Military Hwy) @ Willis St	City of Chesapeake	Remote	U
US 13 (S Military Hwy) @ Canal Dr	City of Chesapeake	Remote	U
US 13 (S Military Hwy) @ Rte 17 (N George Washington Hwy)	City of Chesapeake	Remote	U
Rte 17 (N George Washington Hwy) @ Yadkin	City of Chesapeake	Remote	U
Rte 17 (N George Washington Hwy) @ Trade St	City of Chesapeake	Remote	U

<sup>\*</sup> Control Type: Remote or On-Site

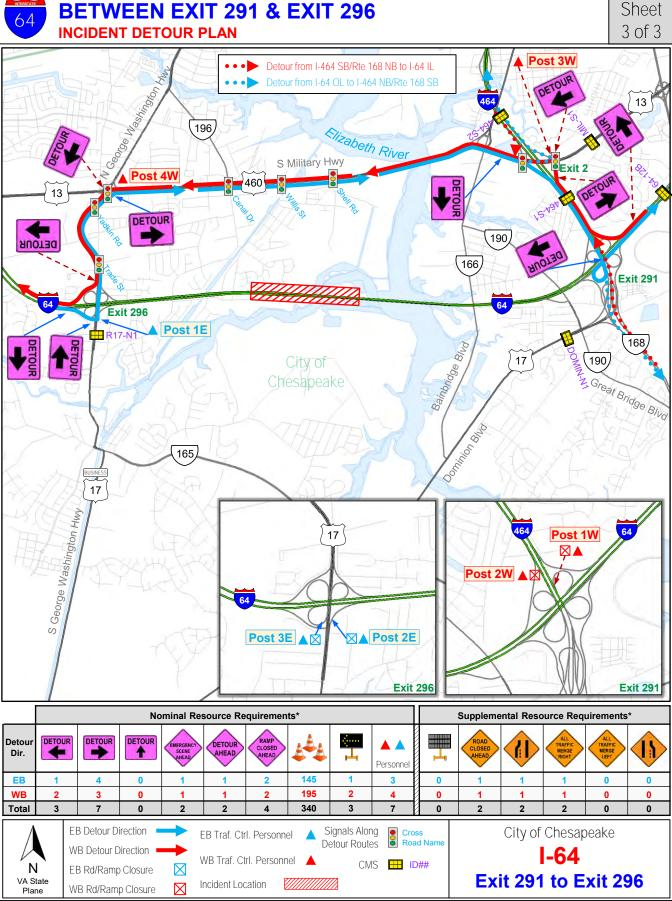








<sup>\*\*</sup> C = Coordinated; U = Uncoordinated; TBC = Time-Base Coordinated









Sheet 1 of 3

## **I-64 EASTBOUND**

## TRAFFIC CONTROL POSTS

Post 1E – Facilitate left-turn traffic from I-64 EB off-ramp onto US 13 / US 460 (S Military Hwy) EB

Post 2E - Close ramp indicated on map

#### **DETOUR ROUTING INSTRUCTIONS**

- Take Exit 297 onto US 13 / US 460 (S Military Hwy)
   EB
- Continue along US 13 (S Military Hwy) for 1.3 mi.
- Turn RIGHT onto Rte 17 (N George Washington Hwy) SB
- Continue along Rte 17 (N George Washington Hwy) for 1.0 mi.
- Take RIGHT exit for I-64 towards Virginia Beach

#### CHANGEABLE MESSAGE SIGNS\*\*\*\*

PCMS I-64 EB, 1.25 mi. prior to Exit 297 Page 1: ROAD | CLOSED | AHEAD

Page 2: FOLLOW | DETOUR

CMS 264-W1, 264-W1A, 264-W2, PRTB-W2, R58-E1, 664-

O1, 664-O2, 664-O3

Page 1: ACCIDENT | I-64 W CLOSED | AT EXIT 297

Page 2: USE | ALTERNATE | ROUTE

### **I-64 WESTBOUND**

#### TRAFFIC CONTROL POSTS

Post 1W – Close ramp indicated on map

Post 2W – Close ramp indicated on map

Post 3W – Facilitate left-turn traffic from Rte 17 (N George Washington Hwy) NB onto US 13 / US 460 (S Military Hwy) WB

#### **DETOUR ROUTING INSTRUCTIONS**

- Take Exit 296A onto Rte 17 (N George Washington Hwy) NB
- Continue along Rte 17 (N George Washington Hwy) for 0.8 mi.
- Turn LEFT onto US 13 / US 460 (S Military Hwy) WB
- Continue along US 13 (S Military Hwy) for 1.0 mi.
- Take RIGHT exit for I-64 towards Suffolk

#### CHANGEABLE MESSAGE SIGNS\*\*\*\*

CMS 64-I2, 64-I2A1

Page 1: ROAD | CLOSED | AHEAD

Page 2: FOLLOW | DETOUR

CMS 64-I2B, 64-I2C, 64-I2D, 64-I3, 64-I5, 64-I6, 64-I7, 64-I9, 64-I10, 64-I11, 64-I12, 64-I13, 64-I14, 64-I15, 64-I16

Page 1: ACCIDENT | ROAD CLOSED | AT EXIT 296

Page 2: USE | ALTERNATE | ROUTE

CMS NH-S1, NH-N1, GBP-S1, GBP-N2, BF-S1, BF-S2, BF-N1, BF-N2, 168BY-N1, 464-S1, 464-S2, 464-S3, 464-S4,

PD-E1, PD-W1, MIL-S1, DOMIN-N1

Page 1: ACCIDENT | I-64 E CLOSED | AT EXIT 296

Page 2: USE | ALTERNATE | ROUTE

CMS R17-N1, R17-N2

Page 1: ACCIDENT | RAMP TO I-64 E | CLOSED AHEAD

Page 2: USE | ALTERNATE | ROUTE

## **COORDINATING AGENCIES**

VDOT TOC – Hampton Roads	
Virginia State Police – Division 5	
City of Chesapeake Emergency	
Communications	









Intersection	Operated By	Control Type*	Operation Type**
I-64 Off-Ramp @ US 13 (S Military Hwy)	City of Chesapeake	Remote	U
US 13 (S Military Hwy) @ Cavalier Blvd	City of Chesapeake	Remote	U
US 13 (S Military Hwy) @ Rte 17 (N George Washington Hwy)	City of Chesapeake	Remote	U
Rte 17 (N George Washington Hwy) @ Yadkin	City of Chesapeake	Remote	U
Rte 17 (N George Washington Hwy) @ Trade St	City of Chesapeake	Remote	U

<sup>\*</sup> Control Type: Remote or On-Site

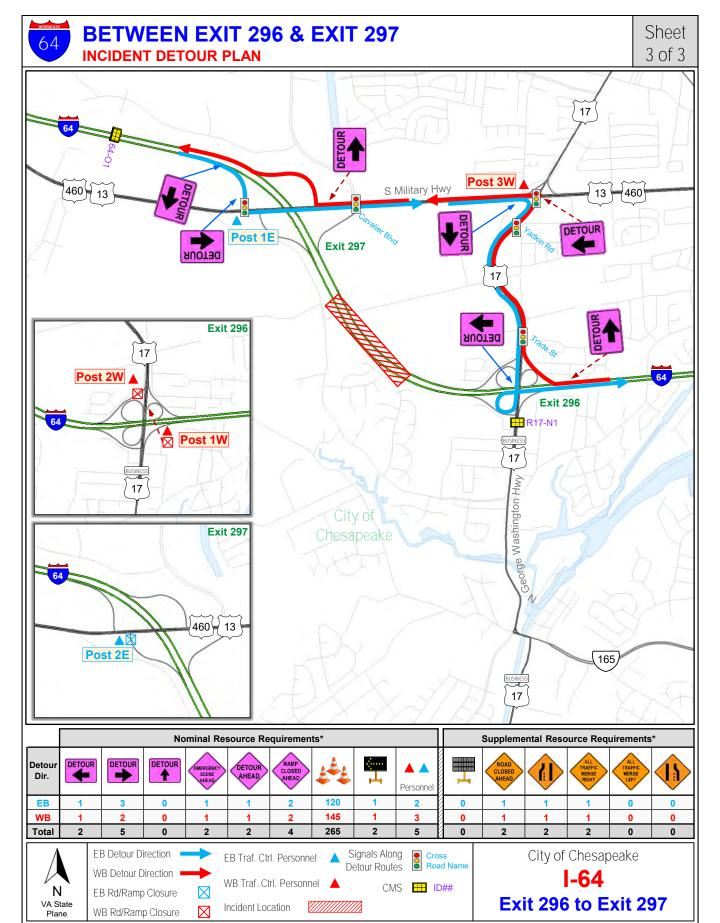








<sup>\*\*</sup> C = Coordinated; U = Uncoordinated; TBC = Time-Base Coordinated









# **I-64 EASTBOUND**

#### TRAFFIC CONTROL POSTS

Post 1E - Close ramp indicated on map

Post 2E – Facilitate left-turn traffic from Greenwood Dr NB onto Rte 58/US 460 ALT (Airline Blvd) WB

Post 3E – Facilitate left-turn traffic from Rte 58 / US 460 (Airline Blvd) WB onto US 13 / US 460 (W Military Hwy) WB

Post 4E – Facilitate left-turn traffic from US 13 / US 460 (W Military Hwy) WB onto US 13 SB / US 460 (S Military Hwy) EB

#### **DETOUR ROUTING INSTRUCTIONS\*\*\***

- Take Exit 14
- Turn LEFT onto US 13 / US 460 (S Military Hwy) EB
- Continue along US 13 / US 460 (S Military Hwy) for 2.1 mi.
- Take RIGHT exit for the I-64 EB access ramp

#### DETOUR ROUTING INSTRUCTIONS (From I-262 WB)\*\*\*

- Take Exit 2B to Greenwood Dr NB
- Continue along Greenwood Dr for 0.3 mi.
- Turn LEFT onto Rte 58/ US 460 ALT (Airline Blvd)
   WB
- Continue along Rte 58/ US 460 ALT (Airline Blvd) for 2.0 mi
- Turn LEFT onto US 13 (W Military Hwy) SB
- Continue along US 13 (W Military Hwy) for 0.1 mi.
- Turn LEFT onto US 13 / US 460 (S Military Hwy) EB
- Continue along US 13 / US 460 (S Military Hwy) for 2.6 mi.
- Take RIGHT exit for the I-64 EB access ramp

\*\*\*DETOURS OCCUR SIMULTANEOUSLY

#### **I-64 WESTBOUND**

TRAFFIC CONTROL POSTS

Post 1W – Facilitate left-turn traffic from I-64 off-ramp onto US 13 / US 460 (S Military Hwy) WB

Post 2W - Close ramp indicated on map

Post 3W – Facilitate left-turn traffic from US 13 / US 460 (W Military Hwy) EB onto Rte 58 / US 460 ALT (W Military Hwy) WB

#### DETOUR ROUTING INSTRUCTIONS (To I-664 NB)\*\*\*

- Take Exit 297 to US 13 / US 460 (S Military Hwy) WB
- Continue along US 13 (S Military Hwy) for 3.3 mi.
- Turn RIGHT onto US 13 (W Military Hwy) NB
- Continue along US 13 (W Military Hwy) for 0.1 mi.
- Turn LEFT onto Rte 58/ US 460 ALT (W Military Hwy)
   WB
- Continue along Rte 58/ US 460 ALT (W Military Hwy) for 0.3 mi.
- Take RIGHT exit for the I-664 NB access ramp

# **DETOUR ROUTING INSTRUCTIONS (To I-264 EB)\*\*\***

- Take Exit 297 to US 13 / US 460 (S Military Hwy) WB
- Continue along US 13 (S Military Hwy) for 3.3 mi.
- Turn RIGHT onto US 13 (W Military Hwy) NB
- Continue along US 13 (W Military Hwy) for 0.1 mi.
- Turn RIGHT onto Rte 58 / US 460 ALT (Airline Blvd)
   FR
- Continue along Rte 58 / US 460 ALT (Airline Blvd) for 2.2 mi.
- Turn RIGHT onto Greenwood Dr SB
- Continue along Greenwood Dr for 0.5 mi.
- Take RIGHT exit for the I-264 EB access ramp

\*\*\*DETOURS OCCUR SIMULTANEOUSLY









#### I-64 EASTBOUND

#### CHANGEABLE MESSAGE SIGNS\*\*\*\*

CMS 264-W1; I-264 WB before Greenwood Dr Page 1: ACCIDENT | I-64 CLOSED | AHEAD

Page 2: DETOUR | USE | EXIT 2B CMS 664-O2; I-664 SB at MM 17.5 Page 1: ROAD | CLOSED | AHEAD Page 2: FOLLOW | DETOUR

CMS 264-W1A, 264-W2, PRTB-W2, R58-E1, 664-O2, 664-

O3

Page 1: ACCIDENT | I-64 CLOSED | CLOSED

Page 2: USE | ALTERNATE | ROUTE

#### **I-64 WESTBOUND**

#### CHANGEABLE MESSAGE SIGNS\*\*\*\*

CMS 64-I1, I-64 EB MM 296.9

Page 1: ROAD | CLOSED | AHEAD

Page 2: FOLLOW | DETOUR

CMS 64-I2, 64-I2A1, 64-I2B, 64-I2C, 64-I2D, 64-I3, 64-I5,

64-16

Page 1: ACCIDENT | ROAD CLOSED | AT EXIT 296

Page 2: USE | ALTERNATE | ROUTE

CMS 168BY-N1, 464-S1, 464-S2, 464-S3, 464-S4, PD-E1,

PD-W1, MIL-S1, DOMIN-N1, R17-N1, R17-N2

Page 1: ACCIDENT | I-64 E CLOSED | AT EXIT 296

Page 2: USE | ALTERNATE | ROUTE

PCMS-WB; US 13 / US 460 (W Military Hwy) EB, 1000 ft.

prior to US 58 / US 460 ALT (Airline Blvd)
Page 1: I-664 N | LEFT AT | SIGNAL
Page 2: I-264 E | RT AT | SIGNAL

#### **COORDINATING AGENCIES**

VDOT TOC – Hampton Roads	Portsmouth ECC	
Virginia State Police – Division 5		
City of Chesapeake Emergency		
Communications		

Intersection	Operated By	Control Type*	Operation Type**
US 13 / US 460 (S Military Hwy) @ I-64 on/off ramp	City of Chesapeake	Remote	U
US 13 / US 460 (S Military Hwy) @ I-64 on/off ramp	City of Chesapeake	Remote	U
US 13 (S Military Hwy) @ Rte 58 / US 460 ALT (Airline Blvd)	City of Chesapeake	Remote	U
Rte 58 / US 460 ALT (Airline Blvd) @ Holy Cove Dr	City of Chesapeake	Remote	U
Rte 58 / US 460 ALT (Airline Blvd) @ Ahoy Dr	City of Chesapeake	Remote	U
Rte 58 / US 460 ALT (Airline Blvd) @ Greenwood Dr	City of Portsmouth		
Greenwood Dr @ Garwood Ave	City of Portsmouth		

<sup>\*</sup> Control Type: Remote or On-Site



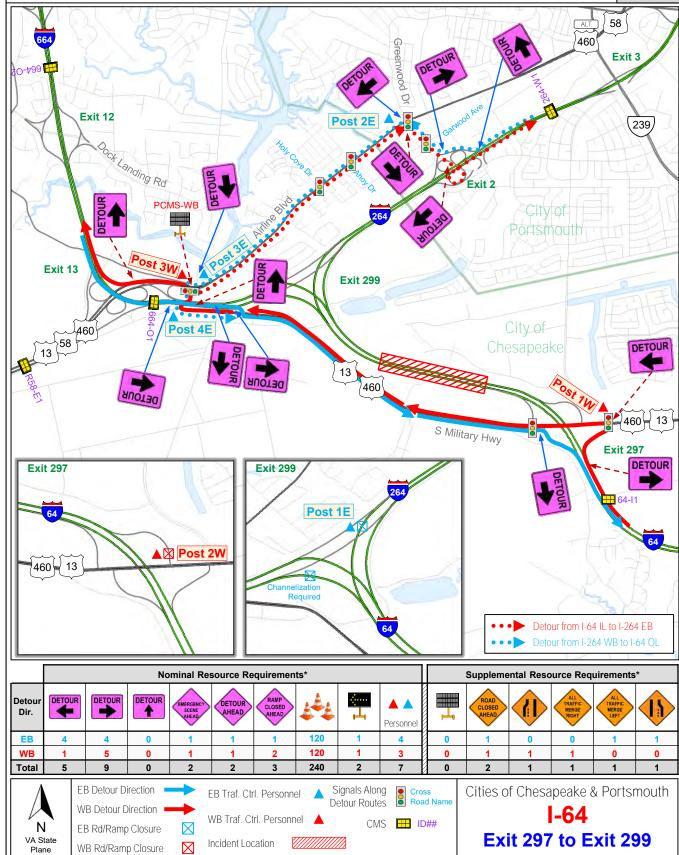






<sup>\*\*</sup> C = Coordinated; U = Uncoordinated; TBC = Time-Base Coordinated

Sheet 3 of 3









#### **I-264 EASTBOUND**

#### TRAFFIC CONTROL POSTS

Post 1E - Close ramp indicated on map

Post 2E - Close ramp indicated on map

Post 3E - Close ramp indicated on map

# DETOUR ROUTING INSTRUCTIONS (I-664 SB to I-264 EB) \*\*\*

- Take Exit 13B to US 58 (W Military Hwy) EB
- Continue along US 58 (W Military Hwy) for 0.6 mi.
- US 58 (W Military Hwy) becomes US 58 (Airline Blvd); continue along US 58 (Airline Blvd) EB for 2.0 mi.
- Turn RIGHT onto Greenwood Dr SB
- Continue along Greenwood Dr for 0.5 mi.
- Take RIGHT exit for the I-264 EB access ramp

#### DETOUR ROUTING INSTRUCTIONS (I-64 IL to I-264 NB) \*\*\*

- Take Exit 299B to I-664 NB
- Continue along I-664 for 0.7 mi.
- Take RIGHT exit 13B for US 58 (Airline Blvd) EB
- Continue along US 58 (Airline Blvd) for 2.3 mi.
- Turn RIGHT onto Greenwood Dr SB
- Continue along Greenwood Dr for 0.5 mi.
- Take RIGHT exit for the I-264 EB access ramp

#### **DETOURS OCCUR SIMULTANEOUSLY \*\*\***

#### CHANGEABLE MESSAGE SIGNS\*\*\*\*

CMS 664-O2, 64-I1

Page 1: ACCIDENT | I-264 EAST | CLOSED

Page 2: FOLLOW | DETOUR | AHEAD

CMS 664-O3, 664-O4, 664-O5, 664-O6, 664-O7, 64-E1, 64-

E2, 23RD-N1, 34TH-RP, HUNT-S1, HUNT-S2, R17-S4,

ABDN-N1, ABDN-S1, POW-N1, POW-S1

Page 1: ACCIDENT | I-264 E CLOSED | AT EXIT 1

Page 2: USE | ALTERNATE | ROUTE

64-I2, 64-I2A1, 64-I2B, 64-I2C, 64-I2D

Page 1: ACCIDENT | I-264 E CLOSED | AT EXIT 299

Page 2: USE | ALTERNATE | ROUTE

R58-E1; US 58/US 460 (S Military Hwy) EB, prior to I-64/I-

264/I-664

Page 1: ACCIDENT | I-264 E CLOSED | AHEAD

Page 2: USE | ALTERNATE | ROUTE

# **I-264 WESTBOUND**

#### TRAFFIC CONTROL POSTS

Post 1W - Close ramp indicated on map

Post 2W – Close ramp indicated on map

Post 3W – Facilitate left-turn traffic from Greenwood Dr NB onto US 58 (Airline Blvd) WB

#### DETOUR ROUTING INSTRUCTIONS (I-264 WB to I-664 NB) \*\*\*

- Take Exit 2B to Greenwood Dr NB
- Continue along Greenwood Dr for 0.3 mi.
- Turn LEFT onto US 58 (Airline Blvd) WB
- Continue along US 58 (Airline Blvd) for 2.0 mi.
- US 58 (Airline Blvd) becomes US 58 (W Military Hwy); continue along US 58 (W Military Hwy) WB for 0.4 mi.
- Take RIGHT exit for the I-664 NB access ramp

#### DETOUR ROUTING INSTRUCTIONS (I-264 WB to I-64 OL) \*\*\*

- Take Exit 2B to Greenwood Dr NB
- Continue along Greenwood Dr for 0.3 mi.
- Turn LEFT onto US 58 (Airline Blvd) WB
- Continue along US 58 (Airline Blvd) for 2.0 mi.
- US 58 (Airline Blvd) becomes US 58 (W Military Hwy); continue along US 58 (W Military Hwy) WB for 0.6 mi
- Take RIGHT exit for the I-664 SB access ramp
- Continue along I-664 SB for 1.2 mi.
- Take RIGHT exit for the I-64 SB access ramp

#### **DETOURS OCCUR SIMULTANEOUSLY \*\*\***

#### CHANGEABLE MESSAGE SIGNS\*\*\*\*

CMS 264-W1; I-264 WB at MM 2.35

Page 1: ROAD | CLOSED | AHEAD

Page 2: FOLLOW | DETOUR

CMS 264-W1A, 264-W2, 264-W3, 264-W4, 264-W4A, 264-

W5, 264-W6, 264-W7, 264-W8

Page 1: ACCIDENT | ROAD CLOSED | AT EXIT 2

Page 2: USE | ALTERNATE | ROUTE

CMS PRTB-W2, R17-N2

Page 1: ACCIDENT | I-264 W CLOSED | AT EXIT 2

Page 2: USE | ALTERNATE | ROUTE









# **COORDINATING AGENCIES**

VDOT TOC – Hampton Roads	Portsmouth ECC	
Virginia State Police – Division 5		
City of Chesapeake Emergency		
Communications		

Intersection	Operated By	Control Type*	Operation Type**
US 58 (Airline Blvd) @ Jolliff Rd	City of Chesapeake	Remote	U
US 58 (Airline Blvd) @ Holly Cove Dr	City of Chesapeake	Remote	U
US 58 (Airline Blvd) @ Ahoy Dr	City of Chesapeake	Remote	U
US 58 (Airline Blvd) @ Greenwood Dr	City of Portsmouth		

<sup>\*</sup> Control Type: Remote or On-Site



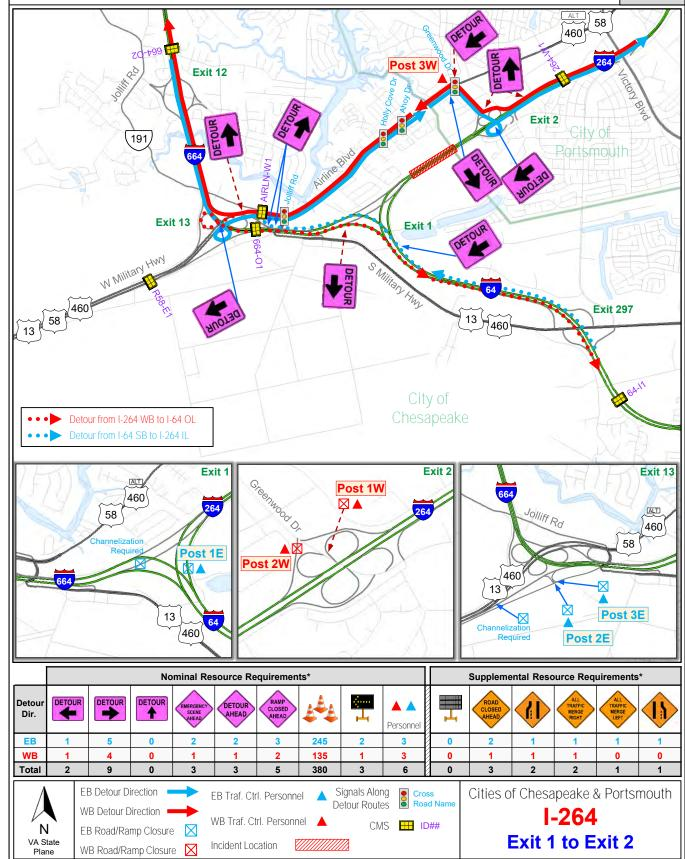






<sup>\*\*</sup> C = Coordinated; U = Uncoordinated; TBC = Time-Base Coordinated

Sheet 3 of 3









#### **I-264 EASTBOUND**

#### TRAFFIC CONTROL POSTS

Post 1E - Close ramp indicated on map

Post 2E - Close ramp indicated on map

Post 3E - Close ramp indicated on map

Post 4E – Facilitate left-turn traffic from the I-264 EB offramp onto US 17 (Frederick Blvd) NB

Post 5E – Facilitate left-turn traffic from Rte 407 (E Berkley Ave) WB onto S Main St SB

Post 6E – Facilitate left-turn traffic from S Main St SB onto the I-464 SB access ramp

#### DETOUR ROUTING INSTRUCTIONS (To I-264 EB) \*\*\*

- Take Exit 5 and keep LEFT to US 17 (Frederick Blvd) NB
- Continue along US 17 (Frederick Blvd) for 1.0 mi.
- Turn RIGHT onto US 58 (Airline Blvd) EB
- Continue along US 58 (Airline Blvd) for 0.9 mi.
- Take RIGHT exit for US 58 (Martin Luther King Fwy)
   FB
- Continue along US 58 (Martin Luther King Fwy) for 0.4 mi.
- Take exit for US 58 (Midtown Tunnel to Norfolk) EB
- Continue along US 58 (Midtown Tunnel to Norfolk) for 2 0 mi
- Take RIGHT exit for US 58/US 460/Rte 337 (Brambleton Ave) EB
- Continue along US 58/US 460/Rte 337 (Brambleton Ave) for 2.6 mi.
- Take RIGHT exit for the I-264 EB access ramp

# **I-264 WESTBOUND**

TRAFFIC CONTROL POSTS

- Post 1W Close ramp indicated on map
- Post 2W Close ramp indicated on map
- Post 3W Close ramp indicated on map
- Post 4W Facilitate left-turn traffic from US 58 (Airline Blvd) WB onto US 17 (Frederick Blvd) SB
- Post 5W Facilitate left-turn traffic from Rte 407 (E Indian River Rd) EB onto Wilson Rd EB
- Post 6W Facilitate left-turn traffic from Wilson Rd EB onto US 460 (Compostella Rd) WB

#### DETOUR ROUTING INSTRUCTIONS (To I-264 WB) \*\*\*

- Take Exit 11B to US 58/US460/Rte 337
- (Brambleton Ave) WB
- Continue along US 58/US 460/Rte 337 (Brambleton Ave) for 2.6 mi.
- Take RIGHT exit for US 58 (Midtown Tunnel to Portsmouth) WB
- Continue along US 58 (Midtown Tunnel to Portsmouth) for 1.4 mi.
- Take LEFT exit for US 58 (Martin Luther King Fwy)
   SB and keep LEFT to remain on US 58 (Martin Luther King Fwy)
   SB
- Continue along US 58 (Martin Luther King Fwy) for 0.7 mi.
- Take RIGHT exit for US 58 (London Blvd) WB
- Continue along US 58 (London Blvd) for 0.9 mi.
- Turn LEFT onto US 17 (Frederick Blvd) SB
- Continue along US 17 (Frederick Blvd) for 0.7 mi.
- Take RIGHT exit and keep RIGHT for the I-264 WB access ramp









# **I-264 EASTBOUND**

#### DETOUR ROUTING INSTRUCTIONS (I-264 EB to I-464 SB) \*\*\*

- Take Exit 5 and keep LEFT to US 17 (Frederick Blvd)
- Continue along US 17 (Frederick Blvd) for 1.0 mi.
- Turn RIGHT onto US 58 (Airline Blvd) EB
- Continue along US 58 (Airline Blvd) for 0.9 mi.
- Take RIGHT exit for US 58 (Martin Luther King Fwy)
- Continue along US 58 (Martin Luther King Fwy) for
- Take exit for US 58 (Midtown Tunnel to Norfolk) EB
- Continue along US 58 (Midtown Tunnel to Norfolk) for 2.0 mi.
- Take RIGHT exit for US 58/US 460/Rte 337 (Brambleton Ave) EB
- Continue along US 58/US 460/Rte 337 (Brambleton Ave) for 2.7 mi.
- US 58/US 460/Rte 337 (Brambleton Ave) becomes US 460 (Campostella Rd); continue along US 460 (Campostella Rd) EB for 0.9 mi.
- · Turn RIGHT onto Wilson Rd SB
- Continue along Wilson Rd for 0.2 mi.
- Turn RIGHT onto Rte 407 (E Indian River Rd) WB
- Continue along Rte 407 (E Indian River Rd) for 0.4
- Rte 407 (E Indian River Rd) becomes Rte 407 (E Berkley Ave); continue along Rte 407 (E Berkley Ave) WB for 0.9 mi.
- Turn LEFT onto the I-464 SB access ramp

#### **DETOURS OCCUR SIMULTANEOUSLY \*\*\***

#### **CHANGEABLE MESSAGE SIGNS\*\*\*\***

PCMS; I-264 EB, 1.0 mi. prior to Exit 5 Page 1: ROAD | CLOSED | AHEAD Page 2: FOLLOW | DETOUR

CMS 264-E0, 264-E1, 264-E2

Page 1: ACCIDENT | ROAD CLOSED | AT EXIT 8

Page 2: USE | ALTERNATE | ROUTE

CMS 464-N3, 464-N2, 464-N1

Page 1: ACCIDENT | ROAD CLOSED| AT I-264 EAST

Page 2: USE | ALTERNATE | ROUTE

CMS R58-E1, 664-O2, 664-O3, 64-I1, 64-I2, PRTB-W2, R17-N2, 64-I2B, 64-I2C, 64-I2D, 64-O1, 64-O2, 64-O3, 64-O4, 64-I2B, 64-I2C, 64-I2D168BY-N1, DOMIN-N1

Page 1: ACCIDENT | I-264 E CLOSED | AT EXIT 8

Page 2: USE | ALTERNATE | ROUTE

# **I-264 WESTBOUND**

#### DETOUR ROUTING INSTRUCTIONS (I-464 NB to I-264 WB) \*\*\*

- Take Exit 5 to S Main St NB
- Continue along S Main St for 0.3 mi.
- Turn RIGHT onto Rte 407 (E Berkley Ave) EB
- Continue along Rte 407 (E Berkley Ave) for 0.7 mi.
- Rte 407 (E Berkley Ave) becomes Rte 407 (E Indian River Rd); continue along Rte 407 (E Indian River Rd) EB for 0.4 mi.
- Turn LEFT onto Wilson Rd EB
- · Continue along Wilson Rd for 0.2 mi.
- Turn LEFT onto US 460 (Compostella Rd) WB
- Continue along US 460 (Campostella Rd) for 0.9 mi.
- US 460 (Campostella Rd) becomes US 58/US 460/Rte 337 (Brambleton Ave); continue along US 58/US460/Rte 337 (Brambletone Ave) WB for 2.8 mi.
- Take RIGHT exit for US 58 (Midtown Tunnel to Portsmouth) WB
- Continue along US 58 (Midtown Tunnel to Portsmouth) for 1.4 mi.
- Take LEFT exit for US 58 (Martin Luther King Fwy) SB and keep LEFT to remain on US 58 (Martin Luther King Fwy) SB
- Continue along US 58 (Martin Luther King Fwy) for
- Take RIGHT exit for US 58 (London Blvd) WB
- Continue along US 58 (London Blvd) for 0.9 mi.
- Turn LEFT onto US 17 (Frederick Blvd) SB
- Continue along US 17 (Frederick Blvd) for 0.7 mi.
- Take RIGHT exit and keep RIGHT for the I-264 WB access ramp

#### **DETOURS OCCUR SIMULTANEOUSLY \*\*\***

# CHANGEABLE MESSAGE SIGNS\*\*\*\*

CMS 264-W4, 264-W4A

Page 1: ROAD | CLOSED | AHEAD

Page 2: FOLLOW | DETOUR

CMS 264-W3, 264-W5, 264-W6, 264-W7, 264-W8

Page 1: ACCIDENT | ROAD CLOSED | AT EXIT 9

Page 2: USE | ALTERNATE | ROUTE

CMS 64-O13, 64-O14, 64-O15, 64-O16, 64-I15, 64-I16

Page 1: ACCIDENT | I-264 W CLOSED | AT EXIT 9

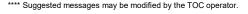
Page 2: USE | ALTERNATE | ROUTE













# **COORDINATING AGENCIES**

VDOT TOC – Hampton Roads	Portsmouth ECC	
Virginia State Police – Division 5	City of Norfolk Emergency	
Virginia State i Gilce – Division 5	Communications	
City of Chesapeake Emergency		
Communications		

Intersection	Operated By	Control Type*	Operation Type**
US 17 (Frederick Blvd) @ I-264 EB off-ramp	City of Portsmouth		
US 17 (Frederick Blvd) @ Rte 337 (Turnpike Rd)	City of Portsmouth		
US 17 (Frederick Blvd) @ Scott St	City of Portsmouth		
US 17 (Frederick Blvd) @ Hamilton Ave	City of Portsmouth		
US 17 (Frederick Blvd) @ Bart St	City of Portsmouth		
US 17 (Frederick Blvd) @ US 58 (Airline Blvd)	City of Portsmouth		
US 58 (Airline Blvd) @ High St	City of Portsmouth		
US 58 (London Blvd) @ Mount Vernon Ave	City of Portsmouth		
US 58 (London Blvd) @ Broad St	City of Portsmouth		
US 58/US 460/Rte 337 (Brambleton Ave) @ Colley Ave	City of Norfolk	Remote	С
US 58/US 460/Rte 337 (Brambleton Ave) @ 2nd St	City of Norfolk	Remote	С
US 58/US 460/Rte 337 (Brambleton Ave) @ Botetourt St	City of Norfolk	Remote	С
US 58/US 460/Rte 337 (Brambleton Ave) @ Yarmouth St	City of Norfolk	Remote	С
US 58/US 460/Rte 337 (Brambleton Ave) @ Duke St	City of Norfolk	Remote	С
US 58/US 460/Rte 337 (Brambleton Ave) @ Boush St	City of Norfolk	Remote	С
US 58/US 460/Rte 337 (Brambleton Ave) @ Granby St	City of Norfolk	Remote	С
US 58/US 460/Rte 337 (Brambleton Ave) @ Monticello Ave	City of Norfolk	Remote	С
US 58/US 460/Rte 337 (Brambleton Ave) @ St Pauls Blvd	City of Norfolk	Remote	С
US 58/US 460/Rte 337 (Brambleton Ave) @ Church St	City of Norfolk	Remote	С
US 58/US 460/Rte 337 (Brambleton Ave) @Tidewater Dr	City of Norfolk	Remote	С
US 58/US 460/Rte 337 (Brambleton Ave) @ Park Ave	City of Norfolk	Remote	С
S Main St @ W Berkley Ave	City of Norfolk	Remote	С
Rte 407 (E Berkley Ave) @ Fauquier St	City of Norfolk	Remote	С
Rte 407 (E Berkley Ave) @ Marsh St	City of Norfolk	Remote	С
Rte 407 (E Indian River Rd) @ Wilson Rd	City of Norfolk	Remote	С
Wilson Rd @ US 460 (Campostella Rd)	City of Norfolk	Remote	С
US 460 (Campostella Rd) @ Fillmore St	City of Norfolk	Remote	С
US 460 (Campostella Rd) @ Kimball Ter	City of Norfolk	Remote	С

<sup>\*</sup> Control Type: Remote or On-Site



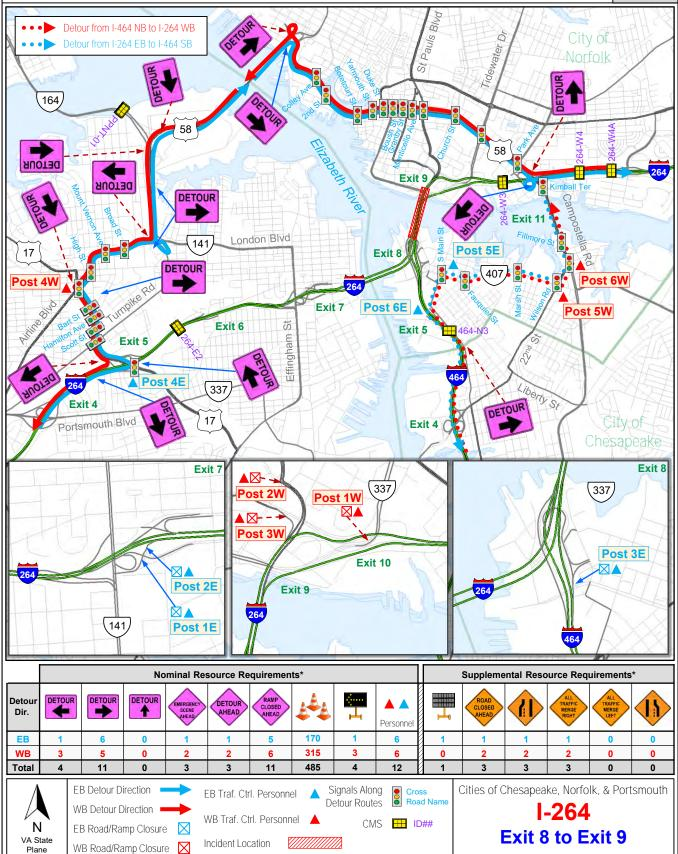






<sup>\*\*</sup> C = Coordinated; U = Uncoordinated; TBC = Time-Base Coordinated

Sheet 4 of 4









#### **I-264 EASTBOUND**

#### TRAFFIC CONTROL POSTS

Posts 1E, 2E – Close ramp indicated on map

Post 3E – Facilitate left-turn traffic from US 460/Rte 168 (Campostella Rd) EB onto Rte 407 (Indian River Rd) EB

Post 4E – Facilitate left-turn traffic from Rte 407 (Indian River Rd) EB onto US 13 (S Military Hwy) NB

Posts 5E, 6E - Close ramp indicated on map

#### **I-264 WESTBOUND**

TRAFFIC CONTROL POSTS

Post 1W – Close ramp indicated on map

Post 3W – Facilitate left-turn traffic from Rte 405 (Ballentine Blvd) NB onto US 58 (E Virginia Beach Blvd) WB

Post 4W – Facilitate left-turn traffic from US 58 (E Virginia Beach Blvd) WB onto Rte 168 (Tidewater Dr) SB

#### **DETOUR ROUTING INSTRUCTIONS**

- Take Exit 11 to US 460/Rte 168 (Campostella Rd) SB
- Continue along US 460/Rte 168 (Campostella Rd) for 1.0 mi.
- Turn LEFT onto Rte 407 (Indian River Rd) EB
- Continue along Rte 407 (Indian River Rd) for 2.8 mi.
- Turn LEFT onto US 13 (S Military Hwy) NB
- Continue along US 13 (S Military Hwy) for 1.7 mi.
- Take RIGHT exit for the I-264 EB access ramp

#### **DETOUR ROUTING INSTRUCTIONS**

- Take Exit 12 to Rte 405 (Ballentine Blvd) NB
- Continue along Rte 405 (Ballentine Blvd) for 0.6 mi.
- Turn LEFT onto US 58 (E Virginia Beach Blvd) WB
- Continue along US 58 (E Virginia Beach Blvd) for 1.5 mi.
- Turn LEFT onto Rte 168 (Tidewater Dr) SB
- Continue along Rte 168 (Tidewater Dr) for 0.7 mi.
- Take RIGHT exit for the I-264 WB access ramp

#### CHANGEABLE MESSAGE SIGNS\*\*\*\*

CMS; I-264 NB on Berkley Bridge

Page 1: ACCIDENT | I-264 CLOSED | AT EXIT 11

Page 2: FOLLOW | DETOUR

CMS 264-E3 at MM 9.5

Page 1: ROAD | CLOSED | AHEAD Page 2: ALL TRAFFIC | MUST EXIT

CMS; I-464-N3 prior to Exit 5

Page 1: ACCIDENT | I-264 CLOSED | AT EXIT 11

Page 2: USE | ALTERNATE | ROUTE

CMS 264-E2 at MM 5.6

Page 1: ACCIDENT | ROAD CLOSED | AT EXIT 11

Page 2: USE | ALTERNATE | ROUTE

#### CHANGEABLE MESSAGE SIGNS\*\*\*\*

CMS 264-W5, prior to Exit 12

Page 1: ROAD | CLOSED | AHEAD Page 2: ALL TRAFFIC | MUST EXIT CMS 264-W6; I-264 WB prior to Exit 12

Page 1: ACCIDENT | ROAD CLOSED | AT EXIT 12

Page 2: FOLLOW | DETOUR

CMS 264-W7, 264-W8, 264-W9, 264-W11

Page 1: ACCIDENT | ROAD CLOSED | AT EXIT 12

Page 2: USE | ALTERNATE | ROUTE CMS 64-I15, 64-I16, 64-O16, 64-O15, 64-O14

Page 1: ACCIDENT | I-264 W CLOSED | AT EXIT 12

Page 2: USE | ALTERNATE | ROUTE

# **COORDINATING AGENCIES**

VDOT TOC - Hampton Roads	Virginia State Police – Division 5	
City of Norfolk Emergency	City of Virginia Beach Emergency	City of Chesapeake Emergency
Communications	Communications	Communications









Intersection	Operated By	Control Type*	Operation Type**
Rte 168 (Tidewater Dr) @ US 460 (E Brambleton Ave)	City of Norfolk	Remote	С
US 58 (E Virginia Beach Blvd) @ Rte 168 (Tidewater Dr)	City of Norfolk	Remote	С
US 58 (E Virginia Beach Blvd) @ Rte 166 (Park Ave)	City of Norfolk	Remote	С
US 58 (E Virginia Beach Blvd) @ Merrimac Ave	City of Norfolk	Remote	С
US 58 (E Virginia Beach Blvd @ Rte 405 (Ballentine Blvd)	City of Norfolk	Remote	С
Rte 405 (Ballentine Blvd) @ S Stonebridge Dr	City of Norfolk	Remote	С
Rte 405 (Ballentine Blvd) @ N Lakebridge Dr	City of Norfolk	Remote	С
Rte 405 (Ballentine Blvd) @ I-264 WB on/off-ramp	City of Norfolk	Remote	С
US 460/Rte 168 (Campostella Rd) @ Kimball Ter	City of Norfolk	Remote	С
US 460/Rte 168 (Campostella Rd) @ US 460 (Wilson Rd)	City of Norfolk	Remote	С
US 460/Rte 168 (Campostella Rd) @ Rte 407 (Indian River Rd)	City of Norfolk	Remote	С
US 460/Rte 168 (Campostella Rd) @ Fillmore St	City of Norfolk	Remote	С
Rte 407 (Indian River Rd) @ Ford Dr	City of Norfolk	Remote	С
Rte 407 (Indian River Rd) @ Tatemstown Rd	City of Chesapeake	Remote	U
Rte 407 (Indian River Rd) @ Hazel Ct	City of Chesapeake	Remote	U
Rte 407 (Indian River Rd) @ Sparrow Rd	City of Chesapeake	Remote	U
Rte 407 (Indian River Rd) @ MacDonald Rd	City of Chesapeake	Remote	U
Rte 407 (Indian River Rd) @ Leland Cir	City of VA Beach	Remote	С
Rte 407 (Indian River Rd) @ US 13 (S Military Hwy)	City of VA Beach	Remote	С
US 13 (S Military Hwy) @ Drift Tide Rd	City of VA Beach	Remote	С
US 13 (S Military Hwy) @ Brockman Ave	City of VA Beach	Remote	С
US 13 (S Military Hwy) @ Solace Apt Entrance	City of VA Beach	Remote	С
US 13 (S Military Hwy) @ Corporate Blvd	City of VA Beach	Remote	С

<sup>\*</sup> Control Type: Remote or On-Site



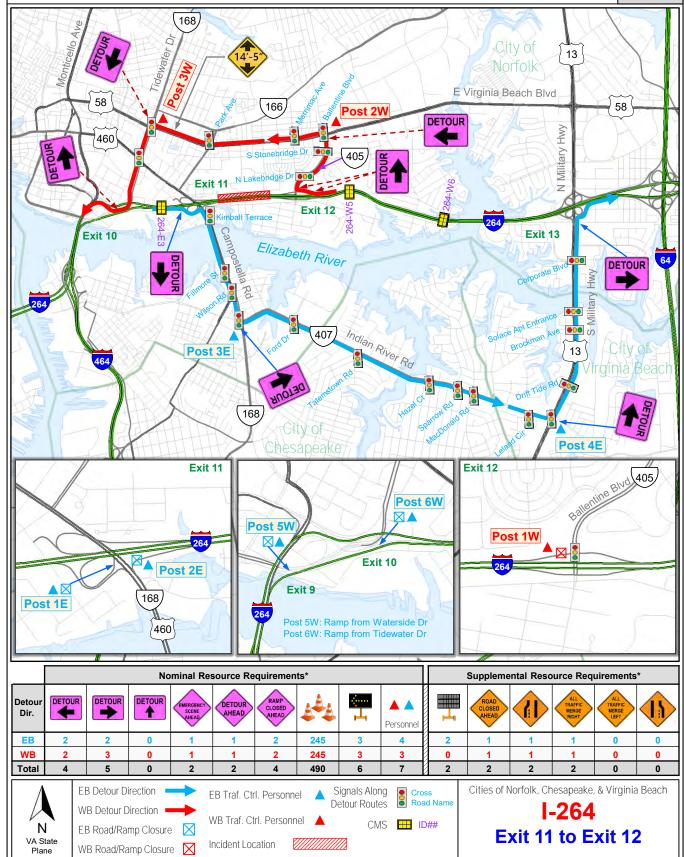






<sup>\*\*</sup> C = Coordinated; U = Uncoordinated; TBC = Time-Base Coordinated

Sheet 3 of 3









Sheet 1 of 3

#### **I-664 SOUTHBOUND**

# TRAFFIC CONTROL POSTS

Post 1S – Close ramp indicated on map

Post 2S - Close ramp indicated on map

Post 3S - Close ramp indicated on map

Post 4S – Facilitate left-turn traffic from US 17 (Bridge Rd) WB onto Rte 626 (Shoulders Hill Rd) SB

Post 5S – Facilitate left-turn traffic from Rte 626 (Shoulders Hill Rd) SB onto Rte 659 (Pughsville Rd) EB

#### **DETOUR ROUTING INSTRUCTIONS**

- Take Exit 9 to US 17 (Bridge Rd) WB
- Continue along US 17 (Bridge Rd) for 1.3 mi.
- Turn LEFT onto Rte 626 (Shoulders Hill Rd) SB
- Continue along Rte 626 (Shoulders Hill Rd) for 1.5
- Turn LEFT onto Rte 659 (Pughsville Rd) EB
- Continue on Rte 659 (Pughsville Rd) for 1.5 mi.
- Take RIGHT exit for the I-664 SB access ramp

#### **CHANGEABLE MESSAGE SIGNS\*\*\*\***

CMS 664-O4; I-664 SB at MM 11.4

Page 1: ROAD | CLOSED | AHEAD

Page 2: FOLLOW | DETOUR

CMS 664-O5, 664-O6, 664-O7, MBT SB MM 7.3, MBT SB

MM 9.7

Page 1: ACCIDENT | ROAD CLOSED | AT EXIT 9

Page 2: DETOUR | AHEAD

CMS 64-E1, 64-E2, 64-O25, 64-O26, 164-W1, 164-W2, 164-

W3, MAG-S1, HRCP-W1, LSAL-N1, LSAL-S1, ARM-N1,

ABDN-N1, ABDN-S1, R17-S4

Page 1: ACCIDENT | I-664 S CLOSED | AT EXIT 9

Page 2: USE | ALTERNATE | ROUTE

#### **I-664 NORTHBOUND**

TRAFFIC CONTROL POSTS

Post 1N - Close ramp indicated on map

Post 2N - Close ramp indicated on map

Post 3N - Facilitate left-turn traffic from the I-664 NB offramp onto Rte 659 (Pughsville Rd) WB

#### **DETOUR ROUTING INSTRUCTIONS**

- Take Exit 10B and keep LEFT to Rte 659 (Pughsville Rd) WB
- Continue on Rte 659 (Pughsville Rd) for 2.0 mi.
- Turn RIGHT onto Rte 626 (Shoulders Hill Rd) NB
- Continue along Rte 626 (Shoulders Hill Rd) for 1.5
- Turn RIGHT onto US 17 (Bridge Rd) EB
- Continue along US 17 (Bridge Rd) for 1.0 mi.
- Take RIGHT exit for Rte 167 (Western Fwy) EB
- Continue along Rte 167 (Western Fwy) for 1.1 mi.
- Take RIGHT exit for the I-664 NB access ramp

### CHANGEABLE MESSAGE SIGNS\*\*\*\*

CMS 664-I2; I-664 NB at MM 15.9

Page 1: ROAD | CLOSED | AHEAD

Page 2: FOLLOW | DETOUR

CMS 664-I1 mm 18.6

Page 1: ACCIDENT | ROAD CLOSED | AT EXIT 10

Page 2: USE | ALTERNATE | ROUTE

CMS R58-E1, AIRLN-W1, 264-W1, 264-W1A, 264-W2, 64-

I1, 64-I2

Page 1: ACCIDENT | I-664 N CLOSED | AT EXIT 10

Page 2: USE | ALTERNATE | ROUTE

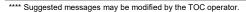
#### COORDINATING AGENCIES

VDOT TOC - Hampton Roads	Virginia State Police – Division 5	City of Suffolk ECC
City of Chesapeake Emergency		
Communications		









Intersection	Operated By	Control Type*	Operation Type**
Pughsville Rd @ I-664 SB off-ramp	City of Chesapeake	Remote	U
Pughsville Rd @ I-664 NB off-ramp	City of Chesapeake	Remote	U
Pughsville Rd @ Rte 626 (Shoulders Hill Rd)	City of Suffolk		
Rte 626 (Shoulders Hill Rd) @ Bennetts Creek Park Rd	City of Suffolk		
Rte 626 (Shoulders Hill Rd) @ US 17 (Bridge Rd)	City of Suffolk		
US 17 (Bridge Rd) @ Suffolk Fire & Rescue Station 5	City of Suffolk		
US 17 (Bridge Rd) @ Bernhowe Manor Ln	City of Suffolk		
US 17 (Bridge Rd) @ Plummer Blvd	City of Suffolk		
US 17 (Bridge Rd) @ Harbour View Blvd	City of Suffolk		

<sup>\*</sup> Control Type: Remote or On-Site

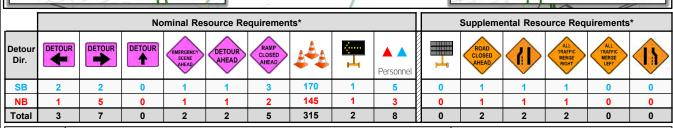








<sup>\*\*</sup> C = Coordinated; U = Uncoordinated; TBC = Time-Base Coordinated





17

Post 2S

SB Detour Direction NB Detour Direction SB Road/Ramp Closure

NB Road/Ramp Closure



Incident Location



CMS



**Ⅲ** ID##

Cities of Chesapeake & Suffolk

**I-664** Exit 9 to Exit 10







Post 2N



Post 3S

Sheet 1 of 3

#### **I-664 SOUTHBOUND**

# TRAFFIC CONTROL POSTS

Post 1S – Close ramp indicated on map

Post 2S - Close ramp indicated on map

Post 3S – Close ramp indicated on map

Post 4S – Facilitate left-turn traffic from Rte 135 (College Dr) SB onto US 17 (Western Branch Blvd) EB

Post 5S – Facilitate left-turn traffic from Rte 659 (Pughsville Rd) WB onto the I-664 SB access ramp

#### **DETOUR ROUTING INSTRUCTIONS**

- Take Exit 8B onto Rte 135 (College Dr) SB
- Continue along Rte 135 (College Dr) for 1.6 mi.
- Turn LEFT onto US 17 (Western Branch Blvd) EB
- Continue along US 17 (Western Branch Blvd) for 1.0 mi.
- Turn RIGHT onto Taylor Rd SB
- Continue along Taylor Rd for 1.7 mi.
- Taylor Rd becomes Rte 659 (Pughsville Rd); continue along Rte 659 (Pughsville Rd) WB for 0.5 mi.
- Take LEFT exit for the I-664 SB access ramp

#### CHANGEABLE MESSAGE SIGNS\*\*\*\*

CMS 664-O4; I-664 SB at MM 11.4 Page 1: ROAD | CLOSED | AHEAD Page 2: FOLLOW | DETOUR

CMS 664-O5, 664-O6, 664-O7, MBT SB MM 7.3, MBT SB

MM 9.7

Page 1: ACCIDENT | ROAD CLOSED | AT EXIT 9

Page 2: DETOUR | AHEAD

CMS 64-E1, 64-E2, 64-O25, 64-O26, 164-W1, 164-W2, 164-

W3, MAG-S1, HRCP-W1, LSAL-N1, LSAL-S1, ARM-N1,

ABDN-N1, ABDN-S1, R17-S4

Page 1: ACCIDENT | I-664 S CLOSED | AT EXIT 9

Page 2: USE | ALTERNATE | ROUTE

#### **I-664 NORTHBOUND**

Post 1N – Close ramp indicated on map

TRAFFIC CONTROL POSTS

Post 2N – Close ramp indicated on map

Post 3N – Facilitate left-turn traffic from Taylor Rd NB onto US 17 (Western Branch Blvd) WB

#### **DETOUR ROUTING INSTRUCTIONS**

- Take Exit 10 and keep RIGHT to Rte 659 (Pughsville Rd) EB
- Continue along Rte 659 (Pughsville Rd) for 0.1 mi.
- Rte 659 (Pughsville Rd) becomes Taylor Rd; continue along Taylor NB for 1.7 mi.
- Turn LEFT onto US 17 (Western Branch Blvd) WB
- Continue along US 17 (Western Branch Blvd) for 1.0 mi.
- Turn RIGHT onto Rte 135 (College Dr) NB
- Continue along Rte 135 (College Dr) for 1.4 mi.
- Take RIGHT exit for the I-664 NB access ramp

#### CHANGEABLE MESSAGE SIGNS\*\*\*\*

CMS 664-I2; I-664 NB at MM 15.9

Page 1: ROAD | CLOSED | AHEAD

Page 2: FOLLOW | DETOUR

CMS 664-I1 mm 18.6

Page 1: ACCIDENT | ROAD CLOSED | AT EXIT 10

Page 2: USE | ALTERNATE | ROUTE

CMS R58-E1, AIRLN-W1, 264-W1, 264-W1A, 264-W2, 64-

11, 64-12

Page 1: ACCIDENT | I-664 N CLOSED | AT EXIT 10

Page 2: USE | ALTERNATE | ROUTE

#### COORDINATING AGENCIES

VDOT TOC - Hampton Roads	Virginia State Police – Division 5	City of Suffolk ECC
City of Chesapeake Emergency		
Communications		









Intersection	Operated By	Control Type*	Operation Type**
Pughsville Rd @ I-664 SB on/off-ramp	City of Chesapeake	Remote	U
Pughsville Rd @ I-664 NB off-ramp	City of Chesapeake	Remote	U
Taylor Rd @ Lynnhurst Blvd	City of Chesapeake	Remote	U
Taylor Rd @ Chesapeake Fire Department	City of Chesapeake	Remote	U
Taylor Rd @ Bangor Dr	City of Chesapeake	Remote	U
Taylor Rd @ Bruin Dr	City of Chesapeake	Remote	U
Taylor Rd @ US 17 (Western Branch Blvd)	City of Chesapeake	Remote	U
US 17 (Western Branch Blvd) @ Churchland Blvd	City of Chesapeake	Remote	U
US 17 (Western Branch Blvd) @ Forest Haven Ln	City of Chesapeake	Remote	U
US 17 (Western Branch Blvd) @ Churchland Sq. Shopping Ctr.	City of Chesapeake	Remote	U
US 17 (Western Branch Blvd) @ Rte 135 (College Dr)	City of Suffolk		
Rte 135 (College Dr) @ Rte 164 (Western Fwy) EB On-Ramp	City of Suffolk		
Rte 135 (College Dr) @ Rte 164 (Western Fwy) WB off-ramp	City of Suffolk		
Rte 135 (College Dr) @ University Blvd	City of Suffolk		
Rte 135 (College Dr) @ Hampton Roads Crossing Entrance	City of Suffolk		
Rte 135 (College Dr) @ Hampton Roads Pkwy	City of Suffolk		
Rte 135 (College Dr) @ Burbage Rd	City of Suffolk		
Rte 135 (College Dr) @ Lake View Pkwy	City of Suffolk		

<sup>\*</sup> Control Type: Remote or On-Site



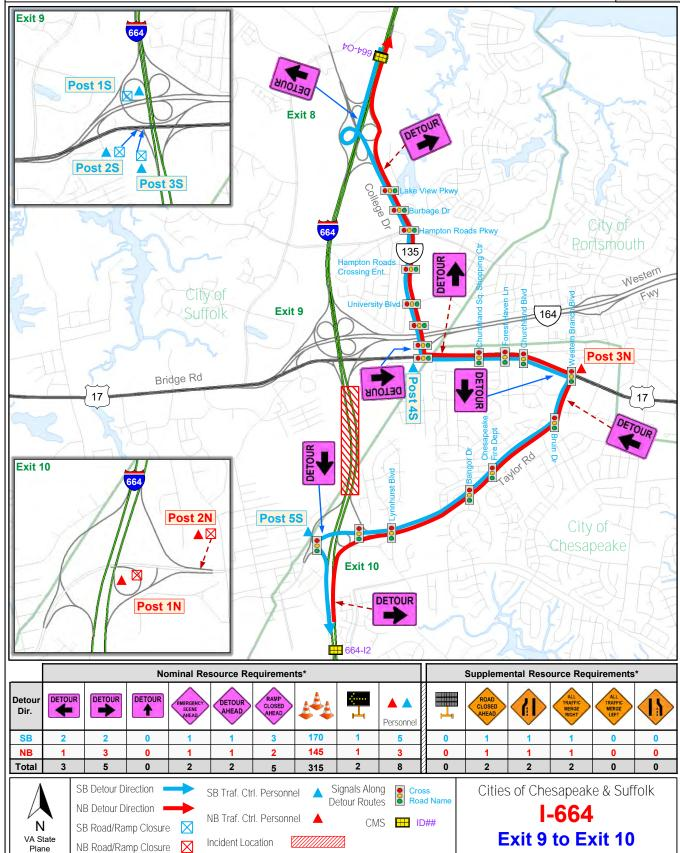






<sup>\*\*</sup> C = Coordinated; U = Uncoordinated; TBC = Time-Base Coordinated

Sheet 3 of 3









#### **I-664 SOUTHBOUND**

# TRAFFIC CONTROL POSTS

Post 1S - Close ramp indicated on map

Post 2S – Close ramp indicated on map and facilitate leftturn traffic from the I-664 SB off-ramp onto Rte 659 (Pughsville Rd) EB

# TRAFFIC CONTROL POSTS

I-664 NORTHBOUND

Post 1N – Close ramp indicated on map

Post 2N – Close ramp indicated on map

Post 3N – Facilitate left-turn traffic from Rte 337 (Portsmouth Blvd) EB onto Taylor Rd NB

Post 4N – Facilitate left-turn traffic from Taylor Rd NB onto Rte 659 (Pughsville Rd) WB

#### **DETOUR ROUTING INSTRUCTIONS**

- Take Exit 10B and keep LEFT to Rte 659 (Pughsville Rd) EB
- Continue along Rte 659 (Pughsville Rd) for 0.5 mi.
- Turn RIGHT onto Taylor Rd SB
- · Continue along Taylor Rd for 2.0 mi.
- Turn RIGHT onto Rte 337 (Portsmouth Blvd) WB
- Continue along Rte 337 (Portsmouth Blvd) for 1.4 mi.
- Take RIGHT exit for the I-664 SB access ramp

# **DETOUR ROUTING INSTRUCTIONS**

- Take Exit 11A to Rte 337 (Portsmouth Blvd) EB
- Continue along Rte 337 (Portsmouth Blvd) for 1.0 mi.
- Turn LEFT onto Taylor Rd NB
- Continue along Taylor Rd for 2.0 mi.
- Turn LEFT onto Rte 659 (Pughsville Rd) WB
- Take immediate RIGHT exit for the I-664 NB access ramp

#### **CHANGEABLE MESSAGE SIGNS\*\*\*\***

CMS 664-O3; I-664 SB at MM 14.0 Page 1: ROAD | CLOSED | AHEAD

Page 2: FOLLOW | DETOUR

CMS 664-O4, MBT SB MM 7.3, MBT SB MM 9.7, 664-O5,

664-06, 664-07

Page 1: ACCIDENT | ROAD CLOSED | AT EXIT 10

Page 2: DETOUR | AHEAD

CMS 64-E1, 64-E2, 64-O25, 64-O26,164-W1, 164-W2, 164-

W3, MAG-S1, HRCP-W1, LSAL-N1, LSAL-S1, ARM-N1,

ABDN-N1, ABDN-S1, R17-S4

Page 1: ACCIDENT | I-664 S CLOSED | AT EXIT 10

Page 2: USE | ALTERNATE | ROUTE

#### **CHANGEABLE MESSAGE SIGNS\*\*\*\***

CMS 664-I1; I-664 NB at MM 18.6

Page 1: ROAD | CLOSED | AHEAD

Page 2: FOLLOW | DETOUR

PCMS I-664; 0.4 mi. prior to Exit 13 A

Page 1: ACCIDENT | I-664 N | CLOSED

Page 2: DETOUR | AHEAD

CMS AIRLN-W1

Page 1: ACCIDENT | I-664 N CLOSED | AT EXIT 11

Page 2: DETOUR | AHEAD

CMS R58-E1, 264-W1, 264-W1A, 264-W2, 64-I1, 64-I2

Page 1: ACCIDENT | I-664 N CLOSED | AT EXIT 11

Page 2: USE | ALTERNATE | ROUTE

#### **COORDINATING AGENCIES**

VDOT TOC - Hampton Roads	Virginia State Police – Division 5	City of Chesapeake Emergency Communications









Intersection	Operated By	Control Type*	Operation Type**
Rte 337 (Portsmouth Blvd) @ Gum Rd	City of Chesapeake	Remote	U
Rte 337 (Portsmouth Blvd) @ Capri Cir	City of Chesapeake	Remote	U
Rte 337 (Portsmouth Blvd) @ Capri Cir	City of Chesapeake	Remote	U
Rte 337 (Portsmouth Blvd) @ Coffman Blvd	City of Chesapeake	Remote	U
Rte 337 (Portsmouth Blvd) @ Chesapeake Sq. Ring Rd Access Rd	City of Chesapeake	Remote	U
Rte 337 (Portsmouth Blvd) @ Taylor Rd	City of Chesapeake	Remote	U
Taylor Rd @ Raintree Rd	City of Chesapeake	Remote	U
Taylor Rd @ Denning Ln	City of Chesapeake	Remote	U
Taylor Rd @ Walmart Entrance	City of Chesapeake	Remote	U
Taylor Rd @ Elizabeth Harbor Dr	City of Chesapeake	Remote	U
Taylor Rd @ Bugle Dr E	City of Chesapeake	Remote	U
Taylor Rd @ Taylorwood Blvd	City of Chesapeake	Remote	U
Taylor Rd @ Bruce Rd	City of Chesapeake	Remote	U
Taylor Rd @ Pughsville Rd	City of Chesapeake	Remote	U
Pughsville Rd @ I-664 NB off-ramp	City of Chesapeake	Remote	U
Pughsville Rd @ I-664 SB on/off-ramp	City of Chesapeake	Remote	U

<sup>\*</sup> Control Type: Remote or On-Site



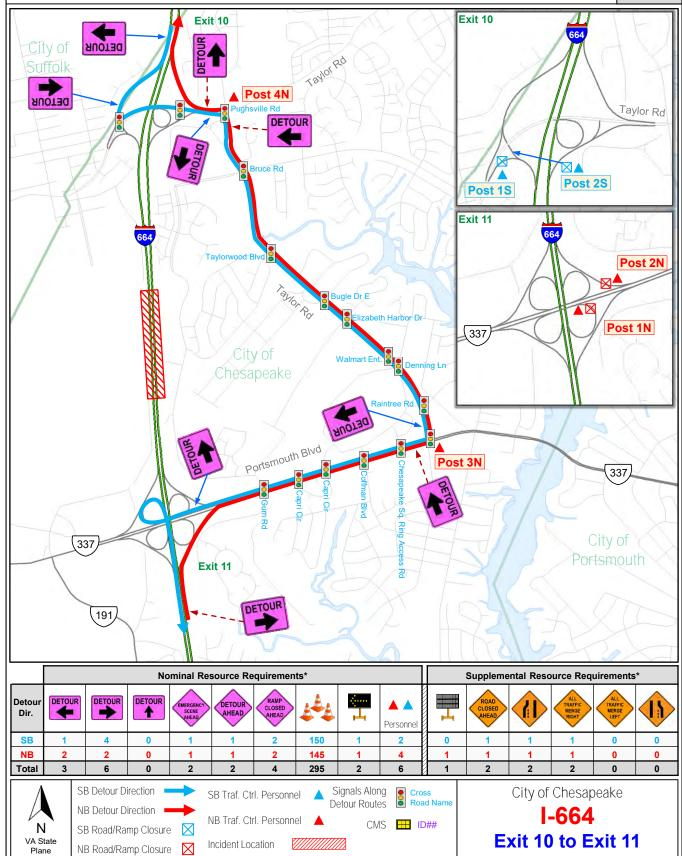






<sup>\*\*</sup> C = Coordinated; U = Uncoordinated; TBC = Time-Base Coordinated

Sheet 3 of 3









#### **I-664 SOUTHBOUND**

#### TRAFFIC CONTROL POSTS

Posts 1S, 2S - Close ramp indicated on map

Post 3S – Facilitate left-turn traffic from Rte 337 (Portsmouth Blvd) WB onto Rte 191 (Jolliff Rd) SB

Post 4S – Facilitate left-turn traffic from Rte 191 (Jolliff Rd) SB onto Dock Landing Rd EB

#### **DETOUR ROUTING INSTRUCTIONS**

- Take Exit 11A to Rte 337 (Portsmouth Blvd) WB
- Continue along Rte 337 (Portsmouth Blvd) for 0.3 mi.
- Turn LEFT onto Rte 191 (Jolliff Rd) SB
- Continue along Rte 191 (Jolliff Rd) for 0.9 mi.
- Turn LEFT onto Dock Landing Rd EB
- Continue along Dock Landing Rd for 0.2 mi.
- Take RIGHT exit for the I-664 SB access ramp

#### CHANGEABLE MESSAGE SIGNS\*\*\*\*

CMS 664-O3; I-664 SB at MM 14.0

Page 1: ACCIDENT | ROAD CLOSED | AT EXIT 11

Page 2: DETOUR | AHEAD

PCMS I-664 SB, 1.0 mi. prior to Exit 11 Page 1: ROAD | CLOSED | AHEAD

Page 2: FOLLOW | DETOUR

CMS 664-O5, 664-O6, 664-O7, 664-O4, MBT SB MM 7.3,

MBT SB MM 9.7

Page 1: ACCIDENT | ROAD CLOSED | AT EXIT 11 Page 2: ALT ROUTE | USE EX 9 | TO RTE 164 E

CMS 64-E1, 64-E2, 64-O25, 64-O26, 164-W1, 164-W2, 164-W3, MAG-S1, HRCP-W1, LSAL-N1, LSAL-S1, ARM-N1,

ABDN-N1, ABDN-S1, R17-S4

Page 1: ACCIDENT | I-664 S CLOSED | AT EXIT 11

Page 2: ALTERNATE | ROUTE | USE I-64 HRBT

#### **I-664 NORTHBOUND**

TRAFFIC CONTROL POSTS

Post 1N – Close ramp indicated on map

Post 2N – Close ramp indicated on map and facilitate leftturn traffic from the I-664 NB off-ramp onto Dock Landing Rd WB

#### **DETOUR ROUTING INSTRUCTIONS**

- Take Exit 12 and keep LEFT to Dock Landing Rd WB
- Turn LEFT onto Dock Landing Rd WB
- Continue along Dock Landing Rd for 0.5 mi.
- Turn RIGHT onto Rte 191 (Jolliff Rd) NB
- Continue along Rte 191 (Jolliff Rd) for 0.9 mi.
- Turn RIGHT onto Rte 337 (Portsmouth Blvd) EB
- Continue along Rte 337 (Portsmouth Blvd) for 0.7 mi.
  Take RIGHT exit for the I-664 NB access ramp

#### CHANGEABLE MESSAGE SIGNS\*\*\*\*

PCMS I-664 NB, 1.0 mi. prior to Exit 12

Page 1: ROAD | CLOSED | AHEAD

Page 2: FOLLOW | DETOUR

CMS 664-I1; I-664 NB at MM 18.6

Page 1: ROAD | CLOSED | AHEAD

Page 2: FOLLOW | DETOUR

CMS AIRLN-W1

Page 1: ACCIDENT | I-664 N CLOSED | AT EXIT 12

Page 2: FOLLOW | DETOUR

CMS R58-E1, 264-W1, 264-W1A, 264-W2, 64-I1, 64-I2

Page 1: ACCIDENT | I-664 N CLOSED | AT EXIT 12

Page 2: ALTERNATE | ROUTE | USE I-64 HRBT

#### COORDINATING AGENCIES

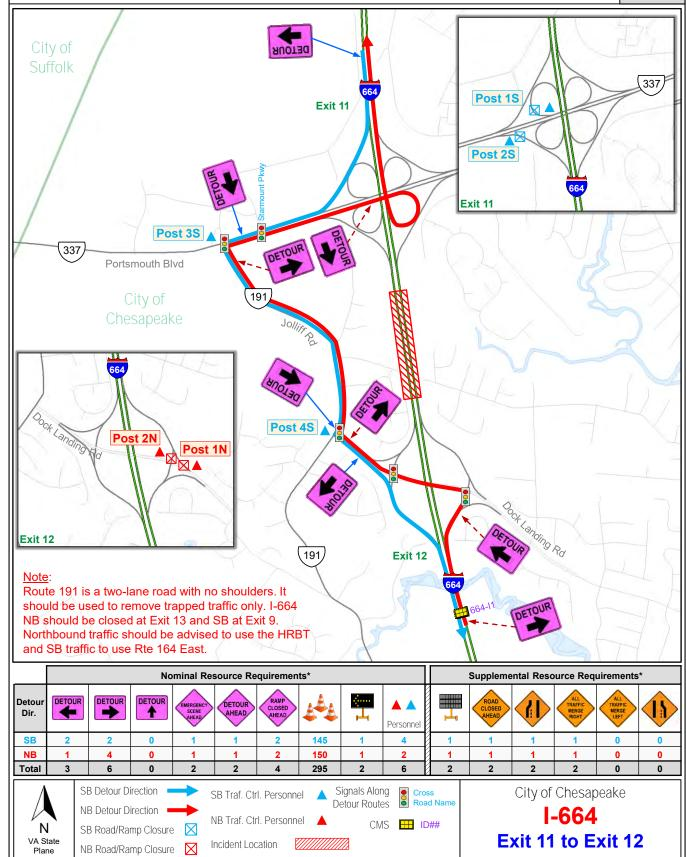
VDOT TOC - Hampton Roads	Virginia State Police – Division 5	City of Chesapeake Emergency
		Communications

Intersection	Operated By	Control Type*	Operation Type**
Dock Landing Rd @ I-664 NB on/off-ramp	City of Chesapeake	Remote	U
Dock Landing Rd @ I-664 SB on/off-ramp	City of Chesapeake	Remote	U
Dock Landing Rd @ Rte 191 (Jolliff Rd)	City of Chesapeake	Remote	U
Rte 191 (Jolliff Rd) @ Rte 337 (Portsmouth Blvd)	City of Chesapeake	Remote	U
Rte 337 (Portsmouth Blvd) @ Starmount Pkwy	City of Chesapeake	Remote	U















#### **I-664 SOUTHBOUND**

#### TRAFFIC CONTROL POSTS

Post 1S - Close ramp indicated on map

Post 2S - Close ramp indicated on map

Post 3S – Facilitate left-turn traffic from Dock Landing Rd WB onto Rte 191 (Jolliff Rd) SB

### **I-664 NORTHBOUND**

TRAFFIC CONTROL POSTS

Post 1N – Close ramp indicated on map

Post 2N – Close ramp indicated on map

Post 3N – Facilitate left-turn traffic from US 13 NB/US 58 EB (Military Hwy) onto Rte 191 (Jolliff Rd) NB

Post 4N – Facilitate left-turn traffic from Dock Landing Rd EB onto the I-664 NB access ramp

#### **DETOUR ROUTING INSTRUCTIONS**

- Take Exit 12 and keep RIGHT to Dock Landing Rd WB
- Continue along Dock Landing Rd for 0.1 mi.
- Turn LEFT onto Rte 191 (Jolliff Rd) SB
- Continue along Rte 191 (Jolliff Rd) for 2.2 mi.
- Turn RIGHT onto US 13 / US 58 (W Military Hwy) WB
- Continue along US 13 / US 58 (W Military Hwy) for 0.6 mi
- Take RIGHT exit for the I-64 SB / I-264 EB access ramp towards Norfolk / VA Beach

# DETOUR ROUTING INSTRUCTIONS

- Take Exit 13B and keep RIGHT to US 13 / US 58 (W Military Hwy) EB
- Turn LEFT onto Rte 191 (Jolliff Rd) NB
- Continue along Rte 191 (Jolliff Rd) for 2.2 mi.
- Turn RIGHT onto Dock Landing Rd EB
- Continue along Dock Landing Rd for 0.5 mi.
  Take LEFT exit for the I-664 NB access ramp

# CHANGEABLE MESSAGE SIGNS\*\*\*\*

CMS 664-O2; I-664 SB at MM 17.5

Page 1: ROAD | CLOSED | AHEAD

Page 2: FOLLOW | DETOUR

CMS 664-O3, 664-O4, 664-O5, 664-O6, 664-O7, MBT SB

MM 7.3, MBT SB MM 9.7

Page 1: ACCIDENT | ROAD CLOSED | AT EXIT 12

Page 2: USE | ALTERNATE | ROUTE

CMS 64-E1, 64-E2, 64-O25, 64-O26,164-W1, 164-W2, 164-W3, MAG-S1, HRCP-W1, LSAL-N1, LSAL-S1, ARM-N1,

ABDN-N1, ABDN-S1, R17-S4

Page 1: ACCIDENT | I-664 S CLOSED | AT EXIT 12

Page 2: USE | ALTERNATE | ROUTE

#### CHANGEABLE MESSAGE SIGNS\*\*\*\*

PCMS I-664 NB, 1.0 mi. prior to Exit 13A

Page 1: ROAD | CLOSED | AHEAD

Page 2: ALL TRAF | MUST | EXIT

CMS AIRLN-W1

Page 1: ACCIDENT I-664N | RAMP CLOSED | AHEAD

CMS 264-W1; I-264 WB before Greenwood Dr

Page 1: ACCIDENT | I-664 N CLOSED | AHEAD

Page 2: EXPECT | DELAY

CMS 264-W1A, 264-W2

Page 1: ACCIDENT | I-664 N CLOSED | AT EXIT 13

Page 2: USE | ALTERNATE | ROUTE

CMS R58-E1, 64-I1, 64-I2, 64-I2A1, 168BY-N1

Page 1: ACCIDENT | I-664 N CLOSED | AT EXIT 13

Page 2: ALTERNATE | ROUTE | USE HRBT

#### COORDINATING AGENCIES

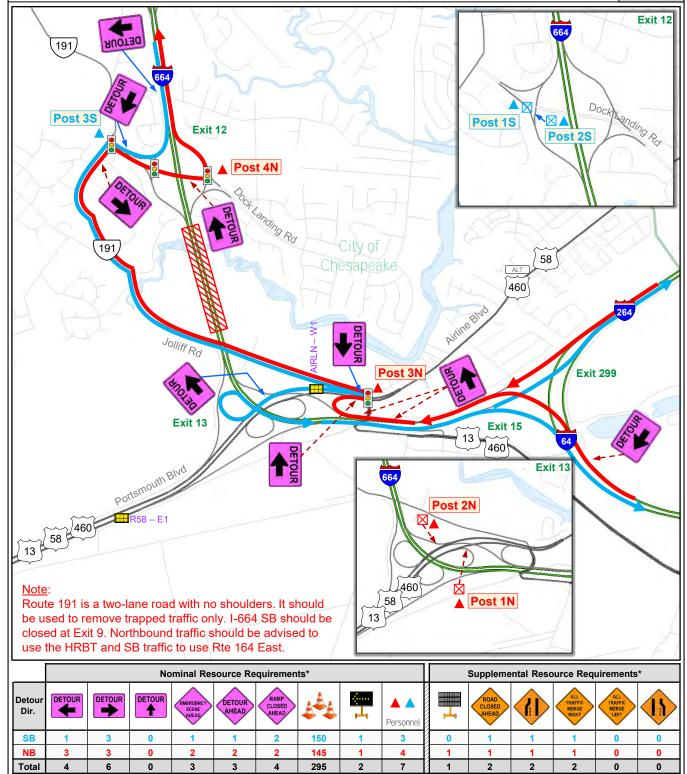
	VDOT TOC - Hampton Roads	Virginia State Police – Division 5	City of Chesapeake Emergency
l			Communications

Intersection	Operated By	Control Type*	Operation Type**
Rte 191 (Jolliff Rd) @ US 58 (Airline Blvd)	City of Chesapeake	Remote	U
Rte 191 (Jolliff Rd) @ Dock Landing Rd	City of Chesapeake	Remote	U
Dock Landing Rd @ I-664 SB on/off-ramp	City of Chesapeake	Remote	U
Dock Landing Rd @ I-664 NB on/off-ramp	City of Chesapeake	Remote	U









Signals Along

**Detour Routes** 

CMS

Cross

**Ⅲ** ID##



City of Chesapeake

**I-664** 

Exit 12 to Exit 13





SB Traf. Ctrl. Personnel

NB Traf. Ctrl. Personnel

Incident Location

SB Detour Direction

NB Detour Direction

SB Road/Ramp Closure

NB Road/Ramp Closure

Ν

VA State

Plane

#### **I-664 SOUTHBOUND**

#### TRAFFIC CONTROL POSTS

Post 1S – Close ramp indicated on map Post 2S – Close ramp indicated on map

Post 3S – Close ramp indicated on map

Post 4S – Facilitate left-turn traffic from US 13 NB/US 460 ALT (W Military Way) WB onto US 13 NB/US 460 (S Military Hwy) EB

# DETOUR ROUTING INSTRUCTIONS (To I-64 EB)\*\*\*

- Take Exit 13B to US 13 / US 58 (W Military Hwy) EB
- Continue along US 13 / US 58 (W Military Hwy) for 0.6 mi.
- Turn RIGHT onto US 13 / US 460 ALT (W Military Hwy) WB
- Continue along W Military Way for 0.2 mi.
- Turn LEFT onto US 13 / US 460 (S Military Hwy) EB
- Continue along S Military Hwy for 2.9 mi.
- Turn RIGHT onto the I-64 EB access ramp

#### DETOUR ROUTING INSTRUCTIONS (To I-264 EB)\*\*\*

- Take Exit 13B to US 13 / US 58 (W Military Hwy) EB
- Continue along W Military Hwy for 0.6 mi.
- US 13 / US 58 (W Military Hwy) EB becomes US 58 (Airline Blvd); continue along Airline Blvd for 2.0 mi.
- Turn RIGHT onto Greenwood Dr EB
- Continue along Greenwood Dr EB for 0.5 mi.
- Take RIGHT exit for the I-264 EB access ramp

#### \*\*\* DETOUR OCCURS SIMULTANEOUSLY

### **CHANGEABLE MESSAGE SIGNS\*\*\*\***

CMS 664-O2; I-664 SB at MM 17.5

Page 1: ROAD | CLOSED | AHEAD

Page 2: FOLLOW | DETOUR

CMS 664-O3, 664-O4, 664-O5, 664-O6, 664-O7, MBT SB

MM 7.3, MBT SB MM 9.7

Page 1: ACCIDENT | ROAD CLOSED | AT EXIT 13

Page 2: USE | ALTERNATE | ROUTE

CMS 64-E1, 64-E2, 64-O25, 64-O26,164-W1, 164-W2, 164-W3, MAG-S1, HRCP-W1, LSAL-N1, LSAL-S1, ARM-N1,

ABDN-N1, ABDN-S1, R17-S4

Page 1: ACCIDENT | I-664 S CLOSED | AT EXIT 13

Page 2: USE | ALTERNATE | ROUTE

CMS R58-E1

Page 1: ACCIDENT | I-664 S CLOSED | AHEAD

Page 2: FOLLOW | DETOUR

#### **I-664 NORTHBOUND**

#### TRAFFIC CONTROL POSTS

Post 1N – Facilitate left-turn traffic from US 13 / US 460 ALT (W Military Hwy) EB onto US 13 / US 58 WB (W Military Hwy)

Post 2N – Facilitate left-turn traffic from the I-64 NB off-ramp onto US 13 / US 460 (S Military Hwy) WB

Post 3N – Facilitate left-turn traffic from Greenwood Dr NB onto US 58 (Airline Blvd) WB

#### **DETOUR ROUTING INSTRUCTIONS (From I-64 NB)\*\*\***

- Take Exit 297 to US 13 / US 460 (S Military Hwy) WB
- Continue along US 13 / US 460 (S Military Hwy) for 3.3 mi.
- Turn RIGHT onto US 13 / US 460 ALT (W Military Hwy) EB
- Continue along W Military Hwy for 0.2 mi.
- Turn LEFT onto US 13 / US 58 (W Military Hwy) WB
- Continue along W Military Hwy for 0.4 mi.
- Take RIGHT exit for the I-664 NB access ramp

# DETOUR ROUTING INSTRUCTIONS (From I-264 SB)\*\*\*

- Take Exit 2A to Greenwood Dr NB
- Continue along Greenwood Dr for 0.3 mi.
- Turn LEFT onto US 58 (Airline Blvd) WB
- Continue along US 58 (Airline Blvd) which becomes US 13 / US 58 (W Military Hwy) for 2.5 mi.
- Take RIGHT exit for the I-664 NB access ramp

#### \*\*\* DETOUR OCCURS SIMULTANEOUSLY

### CHANGEABLE MESSAGE SIGNS\*\*\*\*

PCMS I-664 NB, 1.5 mi. prior to Exit 13A

Page 1: ROAD | CLOSED | AHEAD

Page 2: FOLLOW | DETOUR

CMS 264-W1; 64-I1

Page 1: ACCIDENT | I-664 N CLOSED | AHEAD

Page 2: DETOUR | USE | EXIT 2B

CMS AIRLN-W1

Page 1: ACCIDENT | I-664 N CLOSED | AT EXIT 15

Page 2: USE | ALTERNATE | ROUTE

CMS 64-W1A, 264-W2, 64-I2

Page 1: ACCIDENT | I-664 N CLOSED | AT EXIT 15

Page 2: USE | ALTERNATE | ROUTE

CMS AIRLN-W1, 264-W1, 264-W1A, 264-W2, 64-I2

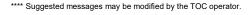
Page 1: ACCIDENT | I-664 N CLOSED | AT EXIT 15

Page 2: USE | ALTERNATE | ROUTE









# **COORDINATING AGENCIES**

VDOT TOC - Hampton Roads	Portsmouth ECC	
Virginia State Police – Division 5		
City of Chesapeake Emergency		
Communications		

Intersection	Operated By	Control Type*	Operation Type**
US 58 (Airline Blvd) @ Rte 191 (Jolliff Rd)	City of Chesapeake	Remote	U
US 58 (Airline Blvd) @ Maplefield Dr	City of Chesapeake	Remote	U
US 58 (Airline Blvd) @ Ahoy Dr	City of Chesapeake	Remote	U
US 58 (Airline Blvd) @ Greenwood Dr	City of Portsmouth		
Greenwood Dr @ Garwood Ave	City of Portsmouth		
US 13/US 460 (S Military Hwy) @ US 460 (W Military Hwy)	City of Chesapeake	Remote	U
US 13/US 460 (S Military Hwy) @ I-64 SB off-ramp	City of Chesapeake	Remote	U
US 13/US 460 (S Military Hwy) @ Cavalier Blvd	City of Chesapeake	Remote	U

<sup>\*</sup> Control Type: Remote or On-Site

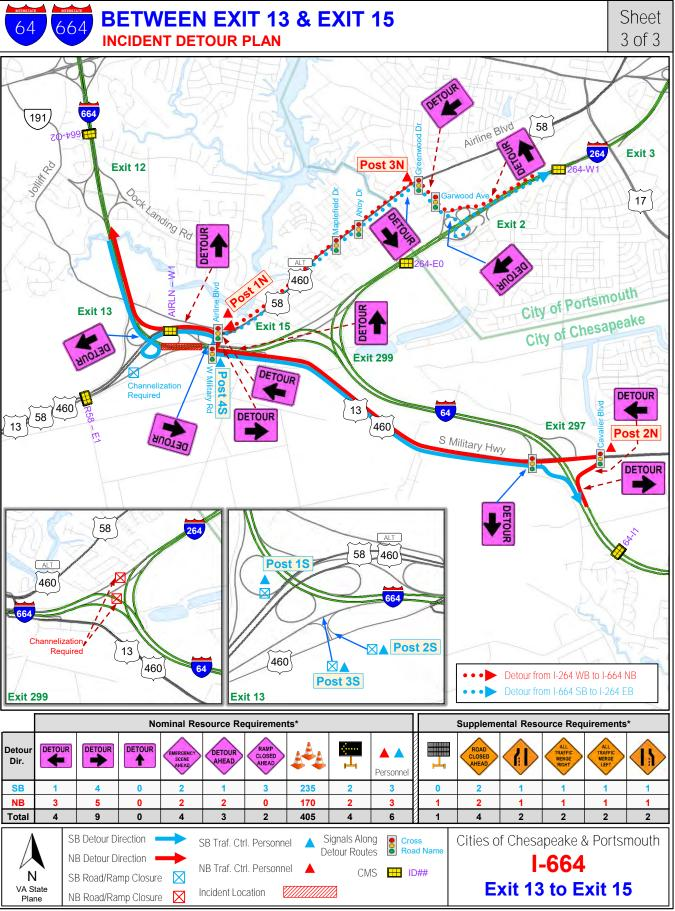








<sup>\*\*</sup> C = Coordinated; U = Uncoordinated; TBC = Time-Base Coordinated









# 164 BETV

# **BETWEEN COLLEGE DR & TOWNE POINT RD**

**INCIDENT DETOUR PLAN** 

Sheet 1 of 3

#### **RTE 164 EASTBOUND**

#### TRAFFIC CONTROL POSTS

Post 1E - Close ramp indicated on map

Post 2E - Close ramp indicated on map

Post 3E - Close ramp indicated on map

Post 4E – Facilitate left-turn traffic from Rte 135 (College Dr) SB onto US 17 (Western Branch Blvd) EB

Post 5E – Facilitate left-turn traffic from US 17 (Western Branch Blvd) EB onto Poplar Hill Rd NB

#### DETOUR ROUTING INSTRUCTIONS (From US 17 SB)\*\*\*

- Stay on US 17 (Bridge Rd) SB; US 17 (Bridge Rd) becomes US 17 (Western Branch Blvd)
- Continue along US 17 (Bridge Rd/Western Branch Blvd) for 2.4 mi.
- Turn LEFT onto Poplar Hill Rd NB; Poplar Hill Rd becomes Towne Point Rd
- Continue along Poplar Hill Rd/Towne Point Rd for 0.5 mi.
- Take RIGHT exit for the Rte 164 (Western Fwy) EB access ramp

#### DETOUR ROUTING INSTRUCTIONS (From I-664 SB)\*\*\*

- Take Exit 8B to Rte 135 (College Dr) SB
- Continue along Rte 135 (College Dr) for 1.5 mi.
- Turn LEFT onto US 17 (Western Branch Blvd) SB
- Continue along US 17 (Western Branch Blvd) for 1.2 mi.
- Turn LEFT onto Poplar Hill Rd NB; Poplar Hill Rd becomes Towne Point Rd
- Continue along Poplar Hill Rd/Towne Point Rd for 0.5 mi
- Take RIGHT exit for the Rte 164 (Western Fwy) EB access ramp

#### **DETOUR ROUTING INSTRUCTIONS (From I-664 NB)\*\*\***

- Take Exit 9B to US 17 (Bridge Rd); keep RIGHT at fork to US 17 (Bridge Rd) SB
- US 17 (Bridge Rd) becomes US 17 (Western Branch Blvd); continue along US 17 (Bridge Rd/Western Branch Blvd) for 1.5 mi.
- Turn LEFT onto Poplar Hill Rd NB; Poplar Hill Rd becomes Towne Point Rd
- Continue along Poplar Hill Rd/Towne Point Rd for 0.5 mi.
- Take RIGHT exit for the Rte 164 (Western Fwy) EB access ramp

\*\*\*DETOURS OCCUR SIMULTANEOUSLY

#### **RTE 164 WESTBOUND**

TRAFFIC CONTROL POSTS

Post 1W – Close ramp indicated on map

Post 2W – Close ramp indicated on map and facilitate leftturn traffic from Rte 164 (Western Fwy) WB offramp onto Towne Point Rd SB

Post 3W – Facilitate left-turn traffic from US 17 (Bridge Rd) NB onto the I-664 SB on-ramp

#### DETOUR ROUTING INSTRUCTIONS (To US 17 NB)\*\*\*

- Take RIGHT exit for Towne Point Rd; keep LEFT at fork for Towne Point Rd SB
- Towne Point Rd becomes Poplar Hill Rd; continue along Towne Point Rd / Poplar Hill Rd for 0.6 mi.
- Turn RIGHT onto US 17 (Western Branch Blvd) NB
- US 17 (Western Branch) becomes US 17 (Bridge Rd)

#### **DETOUR ROUTING INSTRUCTIONS (To I-664 SB)\*\*\***

- Take RIGHT exit for Towne Point Rd; keep LEFT at fork for Towne Point Rd SB
- Towne Point Rd becomes Poplar Hill Rd; continue along Towne Point Rd / Poplar Hill Rd for 0.6 mi.
- Turn RIGHT onto US 17 (Western Branch Blvd) NB
- US 17 (Western Branch Blvd) becomes US 17 (Bridge Rd); continue along US 17 (Bridge Rd/Western Branch Blvd) for 1.8 mi.
- Turn LEFT for the I-664 SB access ramp

# DETOUR ROUTING INSTRUCTIONS (To I-664 NB)\*\*\*

- Take RIGHT exit for Towne Point Rd; keep LEFT at fork for Towne Point Rd SB
- Towne Point Rd becomes Poplar Hill Rd; continue along Towne Point Rd / Poplar Hill Rd for 0.6 mi.
- Turn RIGHT onto US 17 (Western Branch Blvd) NB
- Continue along US 17 (Western Branch Blvd) for 1.2 mi.
- Turn RIGHT onto Rte 135 (College Dr) NB
- Continue along Rte 135 (College Dr) for 1.4 mi.
- Take RIGHT exit for the I-664 NB access ramp

\*\*\* DETOURS OCCUR SIMULTANEOUSLY









# **BETWEEN COLLEGE DR & TOWNE POINT RD**

**INCIDENT DETOUR PLAN** 

Sheet 2 of 3

#### **RTE 164 EASTBOUND**

CHANGEABLE MESSAGE SIGNS\*\*\*\*

PCMS; Rte 164 EB, 0.5 mi. prior to Rte 135

Page 1: ROAD | CLOSED | AHEAD

Page 2: FOLLOW | DETOUR

PCMS; US 17 SB, 0.5 mi. prior to Rte 626

Page 1: ACCIDENT | RTE 164 | CLOSED

Page 2: USE | ALT | ROUTE

CMS 664-I1, 664-I2

Page 1: RTE 164 E | CLOSED | AT EXIT 9

Page 2: RAMP | TO RTE 164 E | CLOSED

CMS 664-I3

Page 1: RTE 164 E | CLOSED | AHEAD

Page 2: FOLLOW | DETOUR | ON EXIT RAMP

CMS 664-O4, 664-O5

Page 1: RTE 164 E | CLOSED | AT EXIT 9

Page 2: ALT ROUTE | USE EXIT 8B | TO RTE 135 S

#### **RTE 164 WESTBOUND**

CHANGEABLE MESSAGE SIGNS\*\*\*\*

CMS 164-W2; Rte 164 WB prior to Cedar Ln

Page 1: ROAD | CLOSED | AHEAD

Page 2: FOLLOW | DETOUR

CMS 164-W3; Rte 164 WB prior to W Norfolk Rd

Page 1: ACCIDENT | ROAD CLOSED | AT TOWNE

**POINT** 

Page 2: USE | ALTERNATE | ROUTE

# **COORDINATING AGENCIES**

VDOT TOC - Hampton Roads	Portsmouth ECC	
Virginia State Police – Division 5	City of Suffolk ECC	
City of Chesapeake Emergency	Elizabeth River Midtown Tunnel	
Communications		

Intersection	Operated By	Control Type*	Operation Type**
Rte 135 (College Dr) @ Rte 164 (Western Fwy) EB on-ramp	City of Suffolk	Remote	U
Rte 135 (College Dr) @ Rte 164 (Western Fwy) WB off-ramp	City of Suffolk	Remote	U
Rte 135 (College Dr) @ University Blvd	City of Suffolk	Remote	U
Rte 135 (College Dr) @ Hampton Roads Pkwy	City of Suffolk	Remote	U
Rte 135 (College Dr) @ Burbage Rd	City of Suffolk	Remote	U
Rte 135 (College Dr) @ Lake View Pkwy	City of Suffolk	Remote	U
US 17 (Bridge Rd) @ Harbour View Blvd	City of Suffolk	Remote	TBC
US 17 (Bridge Rd) @ Rte 135 (College Dr)	City of Suffolk	Remote	U
US 17 (Western Branch Blvd) @ Churchland Square Entrance	City of Chesapeake	Remote	С
US 17 (Western Branch Blvd) @ Forest Haven Ln	City of Chesapeake	Remote	С
US 17 (Western Branch Blvd) @ Churchland Blvd / Collins Blvd	City of Chesapeake	Remote	С
US 17 (Western Branch Blvd) @ Taylor Rd	City of Chesapeake	Remote	С
US 17 (Western Branch Blvd) @ Poplar Hill Rd	City of Chesapeake	Remote	С
Poplar Hill Rd @ Churchland Blvd	City of Chesapeake	Remote	U
Towne Point Rd @ Dunkirk St	City of Chesapeake	Remote	U
Towne Point Rd @ Rte 164 (Western Fwy) EB on-ramp	VDOT		
Towne Point Rd @ Rte 164 (Western Fwy( WB off-ramp	VDOT		

<sup>\*</sup> Control Type: Remote or On-Site

<sup>\*\*</sup> C = Coordinated; U = Uncoordinated; TBC = Time-Base Coordinated

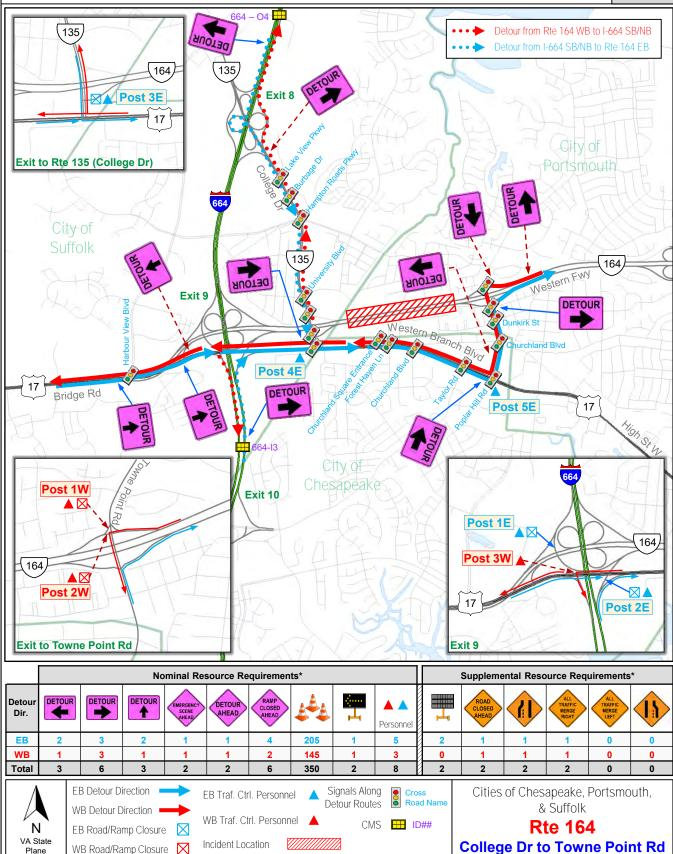








Sheet 3 of 3









# 164 BETWEEN TOWNE POINT RD & CEDAR LN INCIDENT DETOUR PLAN

Sheet 1 of 3

#### **RTE 164 EASTBOUND**

TRAFFIC CONTROL POSTS

# Doct 15 Class rown indicated on mor

Post 1E – Close ramp indicated on map

Post 2E – Facilitate left-turn traffic from Poplar Hill Rd SB onto US 17 (High St W) SB

Post 3E – Facilitate left-turn traffic from US 17 (High St W) SB onto Cedar Ln NB

#### **DETOUR ROUTING INSTRUCTIONS**

- Take RIGHT exit for Towne Point Rd; keep RIGHT at fork for Poplar Hill Rd towards Churchland Blvd
- Continue along Poplar Hill Rd for 0.5 mi.
- Turn LEFT onto US 17 (High St W) SB
- Continue along US 17 (High St W) for 1.5 mi.
- Turn LEFT onto Cedar Ln NB
- Continue along Cedar Ln for 1.4 mi.
- Take RIGHT exit for the Rte 164 (Western Fwy) EB access ramp

#### CHANGEABLE MESSAGE SIGNS\*\*\*\*

CMS 164-E1; Rte 164 EB prior to Towne Point Rd

Page 1: ROAD | CLOSED | AHEAD Page 2: FOLLOW | DETOUR

PCMS; Rte 164 EB, 3.0 mi. prior to Towne Point Rd

Page 1: ACCIDENT | RTE 164 | CLOSED

Page 2: USE | ALT | ROUTE CMS 664-I2, 664-I3, 664-O4

Page 1: ACCIDENT | RTE 164 CLOSED | AT TOWNE

**POINT** 

Page 2: USE | ALTERNATE | ROUTE

# **RTE 164 WESTBOUND**

TRAFFIC CONTROL POSTS

Post 1W – Close ramp indicated on map

Post 2W - Close ramp indicated on map

Post 3W – Facilitate left-turn traffic from Towne Point Rd NB onto the Rte 164 (Western Fwy) WB on-ramp

#### DETOUR ROUTING INSTRUCTIONS

- Take RIGHT exit for Cedar Ln SB
- Continue along Cedar Ln for 1.5 mi.
- Turn RIGHT onto US 17 (High St W) NB
- Continue along US 17 (High St W) for 1.4 mi.
- Turn RIGHT onto Poplar Hill Rd; Poplar Hill Rd becomes Towne Point Rd
- Continue along Poplar Hill Rd / Towne Point Rd for 0.6 mi.
- Take LEFT exit for the Rte 164 (Western Fwy) WB access ramp

#### CHANGEABLE MESSAGE SIGNS\*\*\*\*

CMS 164-W3; Rte 164 WB prior to W Norfolk Rd

Page 1: ROAD | CLOSED | AHEAD Page 2: FOLLOW | DETOUR

PCMS; US 58 EB, 0.5 mi. prior to Rte 164 WB exit

Page 1: ACCIDENT | RTE 164 | CLOSED

Page 2: USE | ALT | ROUTE

#### COORDINATING AGENCIES

VDOT TOC - Hampton Roads	Portsmouth ECC	
Virginia State Police – Division 5	Elizabeth River Midtown Tunnel	
City of Chesapeake Emergency		
Communications		









Intersection	Operated By	Control Type*	Operation Type**
Towne Point Rd @ Rte 164 (Western Fwy) WB on-ramp			
Towne Point Rd @ Rte 164 (Western Fwy) EB off-ramp			
Towne Point Rd @ Dunkirk St	City of Chesapeake	Remote	U
Poplar Hill Rd @ Churchland Blvd	City of Portsmouth		
Poplar Hill Rd @ US 17 (Western Branch Blvd)	City of Portsmouth		
US 17 (High St W) @ Academy Ave	City of Portsmouth		
US 17 (High St W) @ Tyre Neck Rd	City of Portsmouth		
US 17 (High St W) @ Churchland Blvd	City of Portsmouth		
US 17 (High St W) @ Laurel Ln	City of Portsmouth		
US 17 (High St W) @ Sterling Point Dr	City of Portsmouth		
Cedar Ln @ Hatton Point Rd	City of Portsmouth		
Cedar Ln @ W Norfolk Rd	City of Portsmouth		
Cedar Ln @ Rte 164 (Western Fwy) on-ramp			
Cedar Ln @ Rte 164 (Western Fwy) off-ramp			

<sup>\*</sup> Control Type: Remote or On-Site





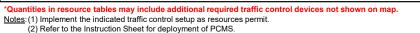




<sup>\*\*</sup> C = Coordinated; U = Uncoordinated; TBC = Time-Base Coordinated

CMS

**Ⅲ** ID##



WB Traf. Ctrl. Personnel

Incident Location

WB Detour Direction

EB Road/Ramp Closure

WB Road/Ramp Closure

Ν

VA State

Plane



Rte 164

**Towne Point Rd to Cedar Ln** 





#### **I-95 SOUTHBOUND**

#### TRAFFIC CONTROL POSTS

Post 1S - Close ramp indicated on map

Post 2S – Facilitate left-turn traffic from Rte 620 (Woods Edge Rd) WB onto US 301/US 1 (Jefferson Davis Hwy) SB

Post 3S – Facilitate left-turn traffic from US 301/US 1 (Jefferson Davis Hwy) SB onto Rte 144 (Temple Ave) EB

### DETOUR ROUTING INSTRUCTIONS

- Take Exit 58 to Rte 620 (Woods Edge Rd) WB
- Continue along Rte 620 (Woods Edge Rd) for 0.8 mi.
- Turn LEFT onto US 301/US 1 (Jefferson Davis Hwy) SB
- Continue along US 301/US 1 (Jefferson Davis Hwy) for 3.3 mi.
- Turn LEFT onto Rte 144 (Temple Ave) EB
- Continue along Rte 144 (Temple Ave) for 0.5 mi.
- Take RIGHT exit for the I-95 SB access ramp

#### CHANGEABLE MESSAGE SIGNS\*\*\*\*

PCMS; I-95 SB, 1.0 mi. prior to Exit 58 Page 1: ROAD | CLOSED | AHEAD Page 2: FOLLOW | DETOUR

PCMS; I-95 SB, 1.0 mi. prior to Exit 61
Page 1: ACCIDENT | ROAD | CLOSED

Page 2: USE | ALT | ROUTE

#### **I-95 NORTHBOUND**

TRAFFIC CONTROL POSTS

Post 1N – Close ramp indicated on map

Post 2N – Facilitate left-turn traffic from I-95 NB off-ramp onto Rte 144 (Temple Ave) EB

Post 3N – Close ramp indicated on map

#### **DETOUR ROUTING INSTRUCTIONS**

- Take Exit 54 to Rte 144 (Temple Ave) WB
- Continue along Rte 144 (Temple Ave) for 0.5 mi.
- Turn RIGHT onto US 301/US 1 (Boulevard) NB
- Continue along US 301/US 1 (Boulevard) for 3.3 mi.
- Turn RIGHT onto Rte 620 (Woods Edge Rd) EB
- Take RIGHT exit for the I-95 NB access ramp

#### CHANGEABLE MESSAGE SIGNS\*\*\*\*

PCMS; I-95 NB, 1.0 mi. prior to Exit 54 Page 1: ROAD | CLOSED | AHEAD Page 2: FOLLOW | DETOUR

CMS I-95 NB MM 46.1

Page 1: ACCIDENT | ROAD CLOSED | AT EXIT 54

Page 2: USE | ALTERNATE | ROUTE

#### COORDINATING AGENCIES

VDOT TOC – Richmond	City of Colonial Heights ECC	
Chesterfield County ECC		
Virginia State Police – Division 1		

Intersection	Operated By	Control Type*	Operation Type**
Rte 144 (Temple Ave) @ I-95 SB off-ramp	City of Colonial Heights		
Rte 144 (Temple Ave) @ US 1/US 301 (Jefferson Davis Hwy)	VDOT	Remote	С
US 1/US 301 (Jefferson Davis Hwy) @ Newcastle Dr	VDOT	Remote	С
US 1/US 301 (Jefferson Davis Hwy) @ Rte 626 (Lakeview Ave)	VDOT	Remote	С
US 1/US 301 (Jefferson Davis Hwy) @ E Ellerslie Ave	VDOT	Remote	С
US 1/US 301 (Jefferson Davis Hwy) @ Sherwood Dr	VDOT	Remote	С
US 1/US 301 (Jefferson Davis Hwy) @ Rte 144 (Harrowgate Rd)	VDOT	Remote	С
US 1/US 301 (Jefferson Davis Hwy) @ Rte 620 (Woods Edge Rd)	VDOT	Remote	С

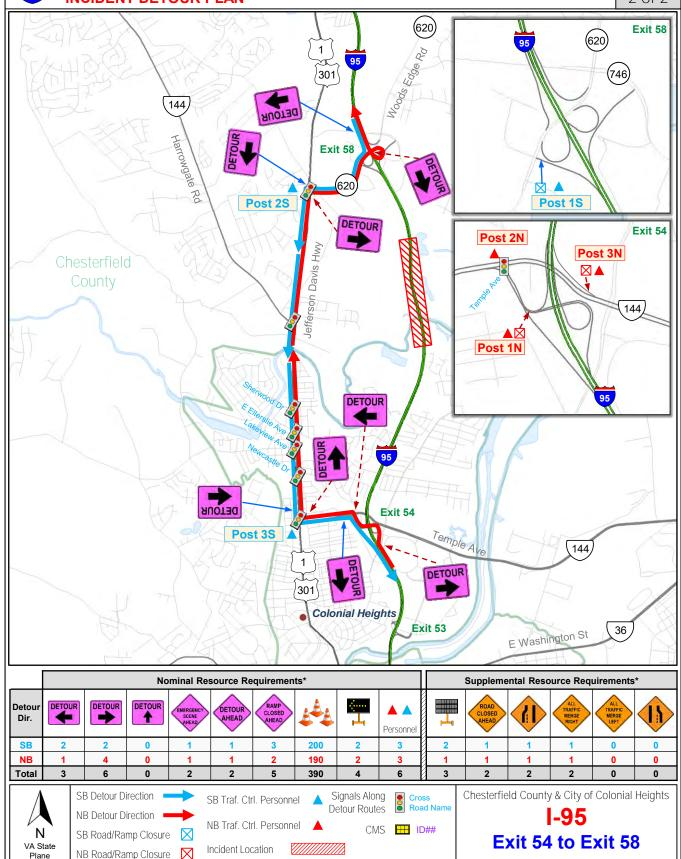
<sup>\*</sup> Control Type: Remote or On-Site

<sup>\*\*</sup> C = Coordinated; U = Uncoordinated; TBC = Time-Base Coordinated















#### **I-95 SOUTHBOUND**

### TRAFFIC CONTROL POSTS

Posts 1S & 2S - Close ramp indicated on map

Post 3S – Facilitate left turns from Rte 10 (W Hundred Rd)
WB onto US1/US301 (Jefferson Davis Hwy) SB

Post 4S – Facilitate left-turn traffic from Jefferson Davis Hwy SB onto Rte 746 (Ruffin Mill Rd) EB

Post 5S – Facilitate left-turn traffic from Rte 620 (Woods Edge Rd) WB onto the I-95 SB access ramp

#### **DETOUR ROUTING INSTRUCTIONS**

- Take Exit 61 to Rte 10 (W Hundred Rd) WB
- Continue along Rte 10 (W Hundred Rd) for 0.3 mi.
- Turn LEFT onto US Jefferson Davis Hwy SB
- Continue along Jefferson Davis Hwy for 3.0 mi.
- Turn LEFT onto Rte 746 (Ruffin Mill Rd) EB
- Continue along Rte 746 (Ruffin Mill Rd) for 0.7 mi.
- Turn RIGHT onto Rte 620 (Woods Edge Rd) WB
- Continue along Rte 620 (Woods Edge Rd) for 0.4 mi.
- Turn LEFT onto the I-95 SB access ramp

#### CHANGEABLE MESSAGE SIGNS\*\*\*\*

PCMS; I-95 SB,1.0 mi. prior to Exit 61 Page 1: ROAD | CLOSED | AHEAD Page 2: FOLLOW | DETOUR

PCMS; I-95 SB,1.5 mi. prior to Exit 64

Page 1: ACCIDENT | ROAD | CLOSED

Page 2: USE | ALT | ROUTE

PCMS; I-95 SB,1.25 mi. prior to Exit 67 Page 1: ROAD | CLOSED | AT EX 61

Page 2: USE | ALT | ROUTE

CMS I-95 SB MM 88.4

Page 1: ACCIDENT | ROAD CLOSED | AT EXIT 61

Page 2: USE | ALTERNATE | ROUTE

#### **I-95 NORTHBOUND**

#### TRAFFIC CONTROL POSTS

Post 1N - Close ramp indicated on map

Post 2N - Close ramp indicated on map

Post 3N – Facilitate left-turn traffic from I-95 NB off-ramp onto Rte 746 (Ruffin Mill Rd) WB

#### **DETOUR ROUTING INSTRUCTIONS**

- Take Exit 58 to Rte 746 (Ruffin Mill Rd) WB
- Continue along Rte 746 (Ruffin Mill Rd) for 0.9 mi.
- Turn RIGHT onto US 1/US 301 (Jefferson Davis Hwy) NB
- Continue along Jefferson Davis Hwy for 2.9 mi.
- Turn RIGHT onto Rte 10 (W Hundred Rd) EB
- Continue along Rte 10 (W Hundred Rd) for 0.5 mi.
- Take RIGHT exit for the I-95 NB access ramp

#### CHANGEABLE MESSAGE SIGNS\*\*\*\*

PCMS; I-95 NB,1.0 mi. prior to Exit 58

Page 1: ROAD | CLOSED | AHEAD

Page 2: FOLLOW | DETOUR

PCMS; I-95 NB, 0.4 mi. after Exit 54

Page 1: ACCIDENT | ROAD | CLOSED

Page 2: DETOUR | AHEAD

CMS I-95 NB MM 46.1; CMS I-95 NB MM 41.9

Page 1: ACCIDENT | ROAD CLOSED | AT EXIT 58

Page 2: USE | ALTERNATE | ROUTE

#### **COORDINATING AGENCIES**

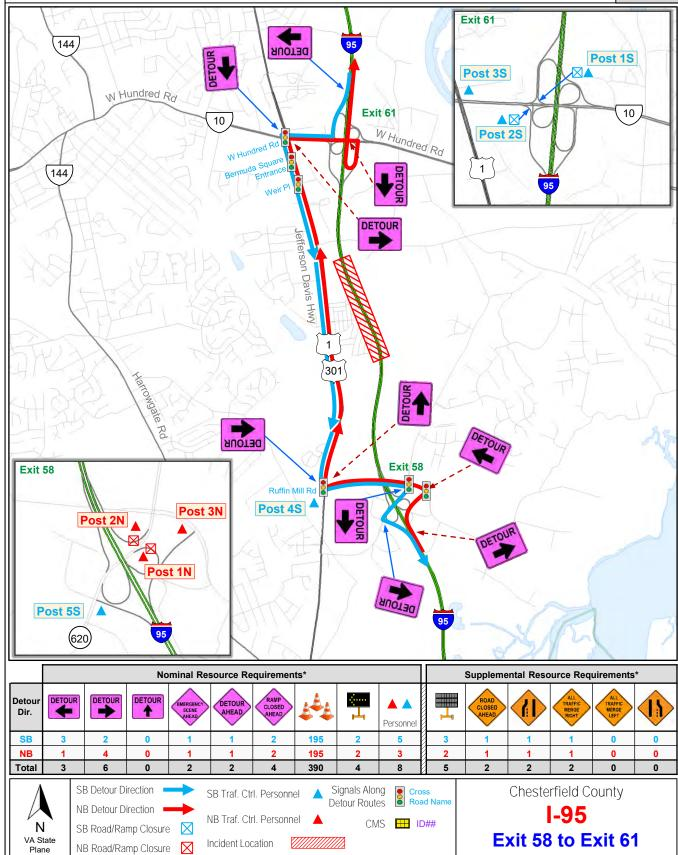
VDOT TOC – Richmond Virginia State Police – Division 1 Chesterfield County ECC

Intersection	Operated By	Control Type*	Operation Type**
Rte 746 (Ruffin Mill Rd) @ I-95 Ramp	VDOT	Remote	С
Rte 746 (Ruffin Mill Rd) @ Woods Edge Rd	VDOT	Remote	С
US 301/US 1 (Jefferson Davis Hwy) @ Rte 746 (Ruffin Mill Rd)	VDOT	Remote	С
US 301/US 1 (Jefferson Davis Hwy) @ Weir PI	VDOT	Remote	С
US 301/US 1 (Jefferson Davis Hwy) @ Bermuda Square Entrance	VDOT	Remote	С
US 301/US 1 (Jefferson Davis Hwy) @ Rte 10 (W Hundred Rd)	VDOT	Remote	С















#### **I-95 SOUTHBOUND**

## TRAFFIC CONTROL POSTS

Post 1S - Close ramp indicated on map

Post 2S – Facilitate left-turn traffic from US 1/US 301 (Jefferson Davis Hwy) SB onto Rte 10 (W Hundred Rd) EB

#### **DETOUR ROUTING INSTRUCTIONS**

- Take Exit 62 to Rte 288 (WWII Veterans Memorial Hwy) WB
- Continue along Rte 288 (WWII Veterans Memorial Hwy) for 0.5 mi.
- Take RIGHT exit for US 1/US 301 (Jefferson Davis Hwy) SB
- Continue along US 1/US 301 (Jefferson Davis Hwy) for 1.7 mi.
- Turn LEFT onto Rte 10 (W Hundred Rd) EB
- Continue along Rte 10 (W Hundred Rd) for 0.3 mi.
- Take RIGHT exit for the I-95 SB access ramp

#### CHANGEABLE MESSAGE SIGNS\*\*\*\*

PCMS; I-95 SB,1.0 mi. prior to Exit 62 Page 1: ROAD | CLOSED | AHEAD Page 2: FOLLOW | DETOUR PCMS; I-95 SB,1.5 mi. prior to Exit 64

Page 1: ACCIDENT | ROAD | CLOSED

Page 2: USE | ALT | ROUTE

PCMS; I-95 SB, 2.0 mi. prior to Exit 69 Page 1: ROAD | CLOSED | AT EX 62

Page 2: USE | ALT | ROUTE

CMS I-95 SB MM 88.4

Page 1: ACCIDENT | ROAD CLOSED | AT EXIT 62

Page 2: USE | ALTERNATE | ROUTE

#### TRAFFIC CONTROL POSTS

**I-95 NORTHBOUND** 

Post 1N – Close ramp indicated on map Post 2N – Close ramp indicated on map

#### **DETOUR ROUTING INSTRUCTIONS**

- Take Exit 61 to Rte 10 (W Hundred Rd) WB
- Continue along Rte 10 (W Hundred Rd) for 0.5 mi.
- Turn RIGHT onto US 1/US 301 (Jefferson Davis Hwy) NR
- Continue along US 1/US 301 (Jefferson Davis Hwy) for 1.3 mi.
- Take RIGHT exit for Rte 288 (WWII Veterans Memorial Hwy) EB
- Continue along Rte 288 (WWII Veterans Memorial Hwy) for 0.8 mi.
- Proceed STRAIGHT onto I-95 NB

#### CHANGEABLE MESSAGE SIGNS\*\*\*\*

PCMS; I-95 NB,1.0 mi. prior to Exit 61 Page 1: ROAD | CLOSED | AHEAD Page 2: FOLLOW | DETOUR PCMS; I-95 NB, 2.5 mi. prior to Exit 58

Page 1: ACCIDENT | ROAD | CLOSED Page 2: USE | ALT | ROUTE

CMS I-95 NB MM 46.1; CMS I-95 NB MM 41.9

Page 1: ACCIDENT | ROAD CLOSED | AT EXIT 61

Page 2: USE | ALTERNATE | ROUTE

#### **COORDINATING AGENCIES**

VDOT TOC – Richmond	Virginia State Police – Division 1	Chesterfield County ECC

Intersection	Operated By	Control Type*	Operation Type**
US 301/US 1 (Jefferson Davis Hwy) @ Rte 10 (W Hundred Rd)	VDOT	Remote	С
US 301/US 1 (Jefferson Davis Hwy) @ Redwater Creek Rd	VDOT	Remote	С
US 301/US 1 (Jefferson Davis Hwy) @ Osborne Rd	VDOT	Remote	С

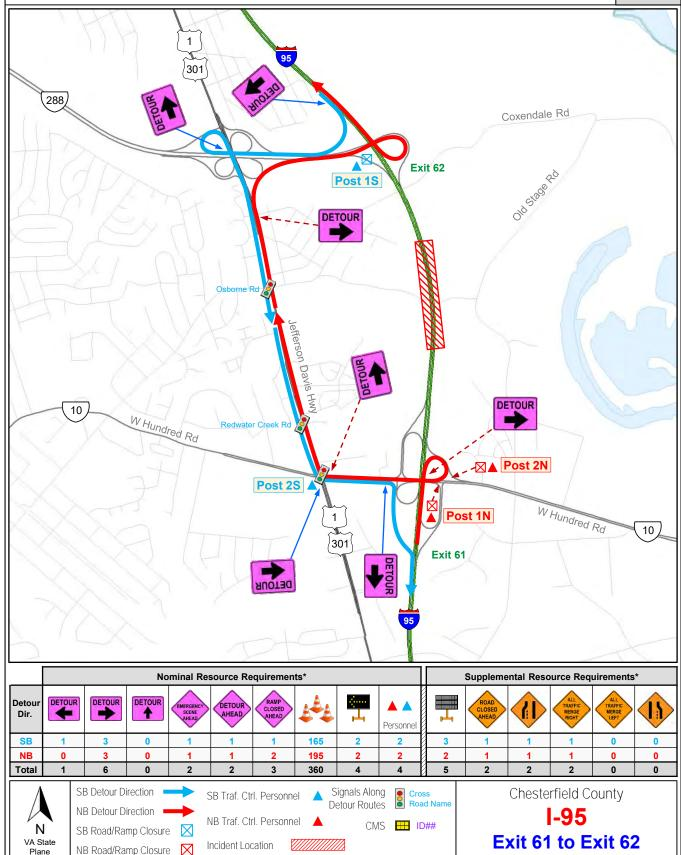
<sup>\*</sup> Control Type: Remote or On-Site

<sup>\*\*</sup> C = Coordinated; U = Uncoordinated; TBC = Time-Base Coordinated















#### **I-95 SOUTHBOUND**

#### TRAFFIC CONTROL POSTS

Post 1S - Close ramp indicated on map

Post 2S – Facilitate left-turn traffic from Rte 613 (Willis Rd) SB onto US 1 (Jefferson Davis Hwy) SB

#### **DETOUR ROUTING INSTRUCTIONS**

- Take Exit 64 to Rte 613 (Willis Rd) SB
- Continue along Rte 613 (Willis Rd) for 0.4 mi.
- Turn LEFT onto US 1 (Jefferson Davis Hwy) SB
- Continue along US 1 (Jefferson Davis Hwy) for 1.7
- Take RIGHT exit for Rte 288 (WWII Veterans Memorial Hwy) EB
- Continue along Rte 288 (WWII Veterans Memorial Hwy) for 0.5 mi.
- Take RIGHT exit for the I-95 SB access ramp

#### CHANGEABLE MESSAGE SIGNS\*\*\*\*

PCMS; I-95 SB,1.0 mi. prior to Exit 64
Page 1: ROAD | CLOSED | AHEAD
Page 2: FOLLOW | DETOUR

PCMS; I-95 SB, 2.0 mi. prior to Exit 64
Page 1: ACCIDENT | ROAD | CLOSED

Page 2: DETOUR | AHEAD

PCMS; I-95 SB, 2.0 mi. prior to Exit 69 Page 1: ACCIDENT | AT | EXIT 64

Page 2: ROAD | CLOSED CMS I-95 SB MM 88.4

Page 1: ACCIDENT | ROAD CLOSED | AT EXIT 64

Page 2: USE | ALTERNATE | ROUTE

#### **I-95 NORTHBOUND**

#### TRAFFIC CONTROL POSTS

Post 1N – Facilitate left-turn traffic from Rte 613 (Willis Rd) NB onto the I-95 NB access ramp

#### **DETOUR ROUTING INSTRUCTIONS**

- Take Exit 62 to Rte 288 (WWII Veterans Memorial Hwy) WB
- Continue along Rte 288 (WWII Veterans Memorial Hwy) for 1.8 mi.
- Take RIGHT exit for US 1 (Jefferson Davis Hwy) NB
- Continue along US 1 (Jefferson Davis Hwy) for 1.5 mi.
- Turn RIGHT onto Rte 613 (Willis Rd) NB
- Continue along Rte 613 (Willis Rd) for 0.4 mi.
- Turn LEFT onto the I-95 NB access ramp

#### CHANGEABLE MESSAGE SIGNS\*\*\*\*

PCMS; I-95 NB,1.0 mi. prior to Exit 62 Page 1: ROAD | CLOSED | AHEAD Page 2: FOLLOW | DETOUR

CMS I-95 NB MM 59.3; CMS I-95 NB MM 46.1; CMS I-95

NB MM 41.9

Page 1: ACCIDENT | ROAD CLOSED | AT EXIT 62

Page 2: USE | ALTERNATE | ROUTE

#### **COORDINATING AGENCIES**

l	VDOT TOC – Richmond	Virginia State Police – Division 1	Chesterfield County ECC
l			

Intersection	Operated By	Control Type*	Operation Type**
US 301/US 1 (Jefferson Davis Hwy) @ Rte 608 (Reymet Rd)	VDOT	Remote	С
US 301/US 1 (Jefferson Davis Hwy) @ Kingsdale Rd	VDOT	Remote	С
US 301/US 1 (Jefferson Davis Hwy) @ Rte 613 (Willis Rd)	VDOT	Remote	С
Rte 613 (Willis Rd) @ I-95 SB access ramp	VDOT	Remote	С
Rte 613 (Willis Rd) @ I-95 NB access ramp	VDOT	Remote	С

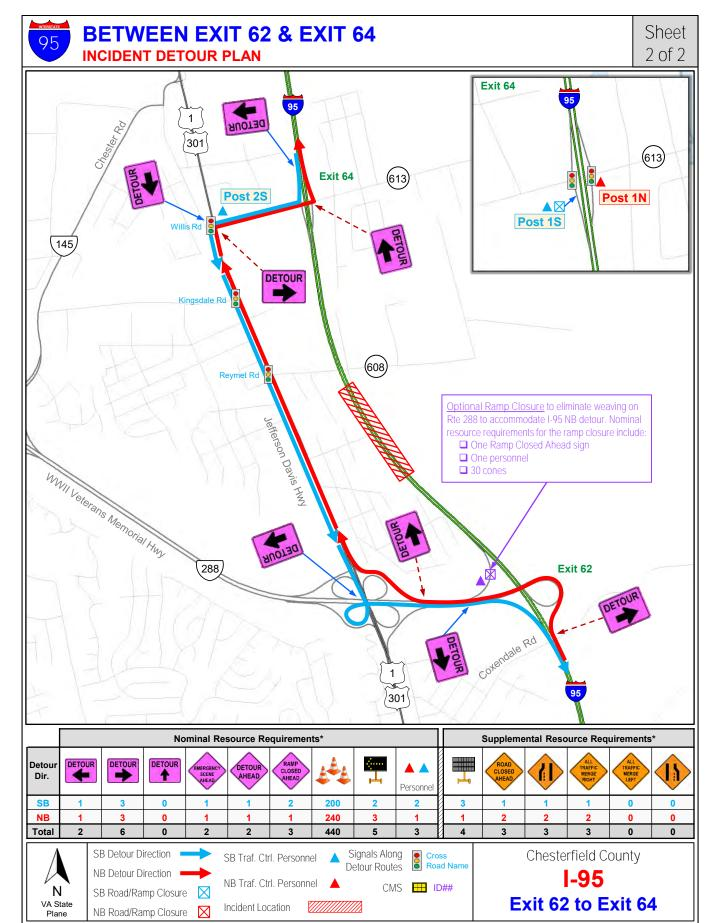
<sup>\*</sup> Control Type: Remote or On-Site

<sup>\*\*</sup> C = Coordinated; U = Uncoordinated; TBC = Time-Base Coordinated















#### **I-95 SOUTHBOUND**

### I-95 NORTHBOUND

#### TRAFFIC CONTROL POSTS

#### Post 1S – Close ramp indicated on map

Post 2S – Close ramp indicated on map

Post 3S – Facilitate left-turn traffic from US 1/US 301 (Jefferson Davis Hwy) SB onto Rte 613 (Willis Rd) NB

### TRAFFIC CONTROL POSTS

Post 1N – Close ramp indicated on map and facilitate leftturn traffic from the I-95 NB off-ramp onto Rte 613 (Willis Rd) SB

#### **DETOUR ROUTING INSTRUCTIONS**

- Take Exit 67 to Rte 150 (Chippenham Pkwy) WB
- Continue along Chippenham Pkwy for 0.3 mi.
- Take RIGHT exit for US 1/US 301 (Jefferson Davis Hwy) SB
- Continue along US 1/US 301 (Jefferson Davis Hwy) for 3.1 mi.
- Turn LEFT onto Rte 613 (Willis Rd) NB
- Continue along Rte 613 (Willis Rd) for 0.4 mi.
- Take RIGHT exit for the I-95 SB access ramp

#### **DETOUR ROUTING INSTRUCTIONS**

- Take Exit 64 to Rte 613 (Willis Rd) SB
- Continue along Rte 613 (Willis Rd) for 0.4 mi.
- Turn RIGHT onto US 1/US 301 (Jefferson Davis Hwy) NB
- Continue along Jefferson Davis Hwy for 3.0 mi.
- Take RIGHT exit for Rte 150 (Chippenham Pkwy) EB
- Continue along Chippenham Pkwy for 0.1 mi.
- Take RIGHT exit for the I-95 NB/SB access ramp
- Continue along I-95 NB/SB access ramp for 0.3 mi.
- Proceed STRAIGHT onto the I-95 NB access ramp

#### CHANGEABLE MESSAGE SIGNS\*\*\*\*

PCMS; I-95 SB,1.0 mi. prior to Exit 67 Page 1: ROAD | CLOSED | AHEAD Page 2: FOLLOW | DETOUR

PCMS; I-95 SB, 2.0 mi. prior to Exit 69
Page 1: ACCIDENT | ROAD | CLOSED

Page 2: DETOUR | AHEAD

CMS I-95 SB MM 88.4

Page 1: ACCIDENT | ROAD CLOSED | AT EXIT 67

Page 2: USE | ALTERNATE | ROUTE

#### CHANGEABLE MESSAGE SIGNS\*\*\*\*

PCMS; I-95 NB,1.0 mi. prior to Exit 64 Page 1: ROAD | CLOSED | AHEAD Page 2: FOLLOW | DETOUR PCMS; I-95 NB,1.0 mi. prior to Exit 62

Page 1: ACCIDENT | ROAD | CLOSED

Page 2: USE | ALT | ROUTE

CMS I-95 NB MM 59.3; CMS I-95 NB MM 46.1; CMS I-95

NB MM 41.9

Page 1: ACCIDENT | ROAD CLOSED | AT EXIT 64

Page 2: USE | ALTERNATE | ROUTE

#### **COORDINATING AGENCIES**

VDOT TOC – Richmond	Virginia State Police – Division 1	Chesterfield County ECC
Henrico County Police Division		

Intersection	Operated By	Control Type*	Operation Type**
Rte 613 (Willis Rd) @ I-95 SB access ramp	VDOT	Remote	С
US 301/US 1 (Jefferson Davis Hwy) @ Rte 613 (Willis Rd)	VDOT	Remote	С
US 301/US 1 (Jefferson Davis Hwy) @ Rte 145 (Chester Rd)	VDOT	Remote	С
US 301/US 1 (Jefferson Davis Hwy) @ DGSC (Dwight Ave)	VDOT	Remote	С
US 301/US 1 (Jefferson Davis Hwy) @ Dundas Rd	VDOT	Remote	С

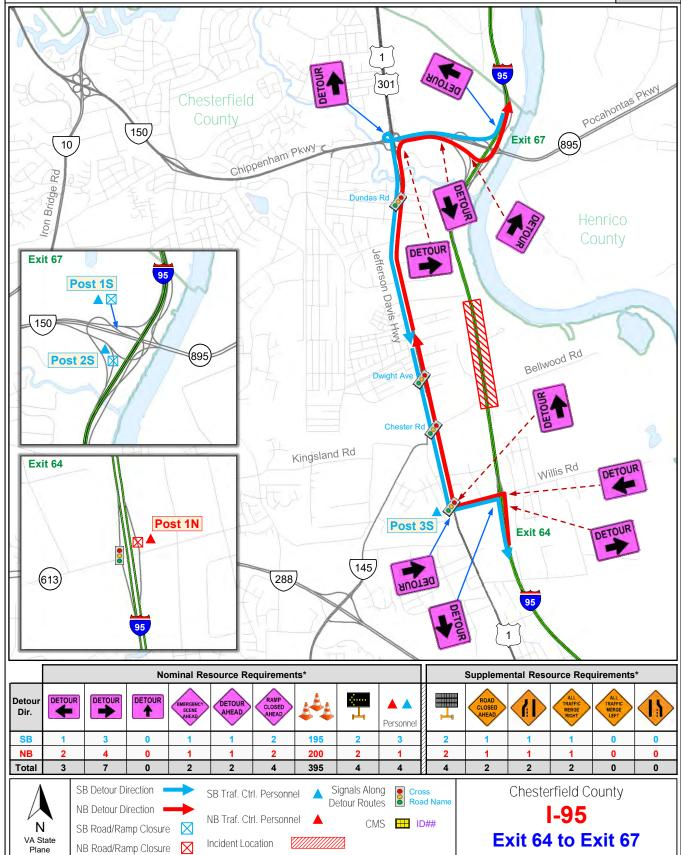
<sup>\*</sup> Control Type: Remote or On-Site

<sup>\*\*</sup> C = Coordinated; U = Uncoordinated; TBC = Time-Base Coordinated















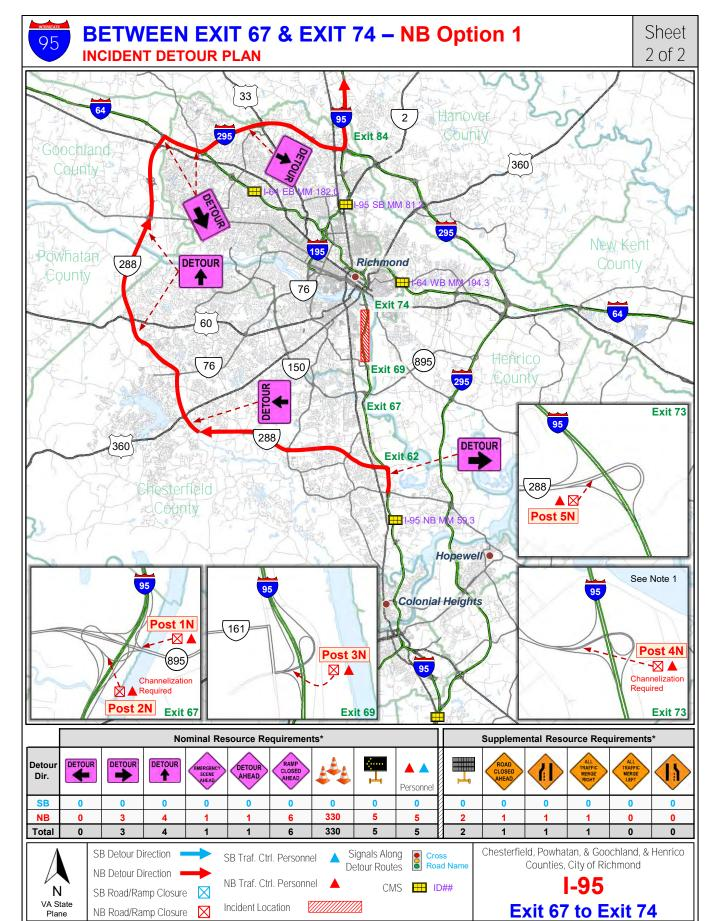
I-95 SOUTHBOUND	I-95 NORTHBOUND
TRAFFIC CONTROL POSTS	TRAFFIC CONTROL POSTS
NONE	Posts 1N-5N – Close ramp indicated on map
DETOUR ROUTING INSTRUCTIONS NONE	<ul> <li>DETOUR ROUTING INSTRUCTIONS</li> <li>Take Exit 62 to Rte 288 (World War II Veterans Memorial Hwy)</li> <li>Continue along Rte 288 (World War II Veterans Memorial Hwy) for 32.1 mi.</li> <li>Keep RIGHT to merge onto I-64 EB</li> <li>Continue along I-64 EB for 2.4 mi.</li> <li>Take Exit 177 to merge onto I-295 SB</li> <li>Continue along I-295 SB for 9.8 mi.</li> <li>Take Exit 43B to I-95 NB</li> </ul>
CHANGEABLE MESSAGE SIGNS**** NONE	CHANGEABLE MESSAGE SIGNS****  PCMS I-95 NB 1.0 mi. prior to Exit 62 Page 1: ROAD   CLOSED   AHEAD Page 2: FOLLOW   DETOUR  CMS I-95 NB MM 59.3 Page 1: ACCIDENT   ROAD CLOSED   AT EXIT 62 Page 2: DETOUR   AHEAD  PCMS; I-95 NB, 1.0 mi. prior to Exit 54 Page 1: ACCIDENT   ROAD   CLOSED Page 2: DETOUR   AHEAD  CMS I-95 NB MM 46.1, CMS I-95 NB MM 41.9 Page 1: ACCIDENT   I-95 N CLOSED   AT EXIT 62 Page 2: USE   ALTERNATE   ROUTE

VDOT TOC – Richmond	Powhatan County ECC	City of Richmond Department of
		Emergency Communications
Virginia State Police – Division 1	Goochland County Sheriff's Dispatch	
Chesterfield County ECC	Henrico County Police Division	















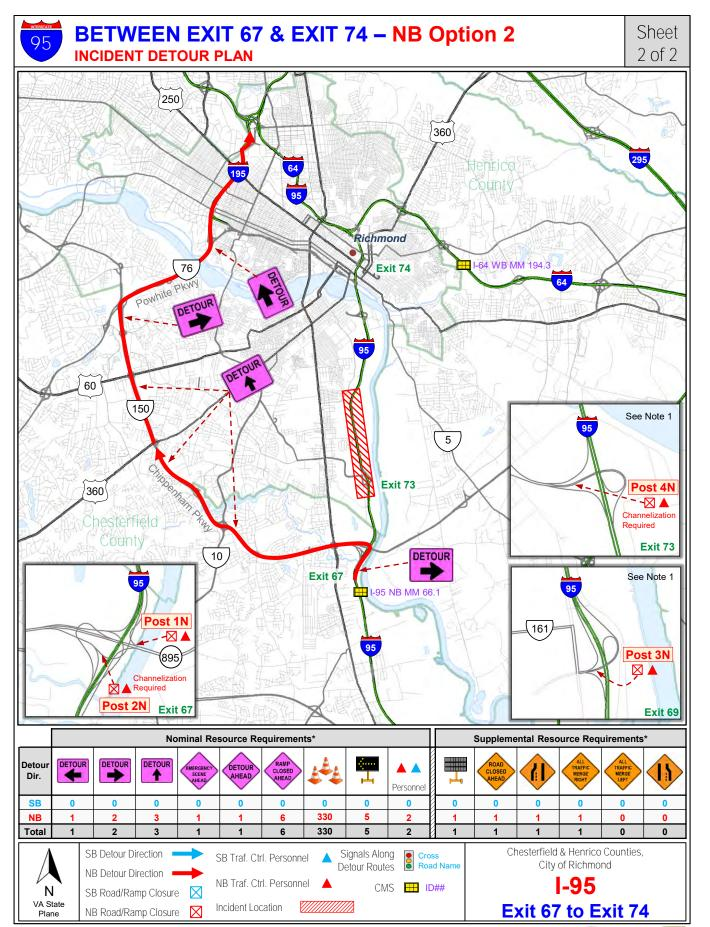
I-95 SOUTHBOUND	I-95 NORTHBOUND
1-33 CCC TTIDOCKD	1-30 NORTHBOOKB
TRAFFIC CONTROL POSTS	TRAFFIC CONTROL POSTS
NONE	Posts 1N-4N – Close ramp indicated on map
DETOUR ROUTING INSTRUCTIONS NONE	<ul> <li>DETOUR ROUTING INSTRUCTIONS</li> <li>Take Exit 67A to merge onto Rte 150 (Chippenham Pkwy) WB</li> <li>Continue along Rte 150 (Chippenham) Pkwy for 10.0 mi.</li> <li>Take RIGHT exit at Rte 76 (Powhite Pkwy)</li> <li>Continue along Rte76 (Powhite Pkwy) for 2.6 mi.</li> <li>Follow signs for I-95 North</li> </ul>
CHANGEABLE MESSAGE SIGNS**** NONE	CHANGEABLE MESSAGE SIGNS****  PCMS I-95 NB 1.0 mi. prior to Exit 67  Page 1: ROAD   CLOSED   AHEAD  Page 2: FOLLOW   DETOUR  CMS I-95 NB MM 66.1  Page 1: DETOUR   USE   EXIT 67 B  CMS I-95 NB MM 59.3  Page 1: ACCIDENT   ROAD CLOSED   AT EXIT 67  Page 2: USE   ALTERNATE   ROUTE  CMS I-95 NB MM 46.1, I-95 NB MM 41.9  Page 1: ACCIDENT   I-95 N CLOSED   AT EXIT 67  Page 2: USE   ALTERNATE   ROUTE

VDOT TOC – Richmond	Virginia State Police – Division 1	Henrico County Police Division
Chesterfield County ECC	City of Richmond Department of	
	Emergency Communications	















### **I-95 SOUTHBOUND I-95 NORTHBOUND** TRAFFIC CONTROL POSTS TRAFFIC CONTROL POSTS Posts 1S-4S - Close ramp indicated on map NONE DETOUR ROUTING INSTRUCTIONS (From Exit 74A) **DETOUR ROUTING INSTRUCTIONS** Take Exit 74A to Rte 195 (Downtown Expy) WB NONE • Continue along Rte 195 (Downtown Expy) for 3.0 mi. • Take LEFT exit for Rte 146 • Follow signs to Rte 76 (Powhite Pkwy) SB • Continue along Rte 76 (Powhite Pkwy) SB for 3.4 mi. • Take LEFT exit for Rte 150 (Chippenham Pkwy) SB Continue along Rte 150 (Chippenham Pkwy) for 9.1 • Follow signs for I-95 SB **DETOUR ROUTING INSTRUCTIONS (From Exit 79)** Take Exit 79 to 195 SB Continue along I-195 SB which becomes Rte 76 (Powhite Pkwy) SB for 6.0 mi. • Take LEFT exit for Rte 150 (Chippenham Pkwy) SB • Continue along Rte 150 (Chippenham Pkwy) for 9.1 Follow signs for I-95 SB **CHANGEABLE MESSAGE SIGNS\*\*\*\*** CHANGEABLE MESSAGE SIGNS\*\*\*\* PCMS; I-95 SB, 1.3 mi. prior to Exit 74A NONE Page 1: ROAD | CLOSED | AHEAD Page 2: FOLLOW | DETOUR PCMS; I-95 SB, 0.7 mi. prior to Exit 76B Page 1: ACCIDENT | ROAD | CLOSED Page 2: DETOUR | AHEAD PCMS; I-95 SB / I-64 EB, 0.2 mi prior to Exit 78 Page 1: I-95 S | CLOSED | AT EX 74

#### **COORDINATING AGENCIES**

Page 2: USE | ALTERNATE | ROUTE

Page 2: USE | ALT | ROUTE

EB MM 182.0

CMS I-64 WB MM 194.3, CMS I-95 SB MM 81.2, CMS I-64

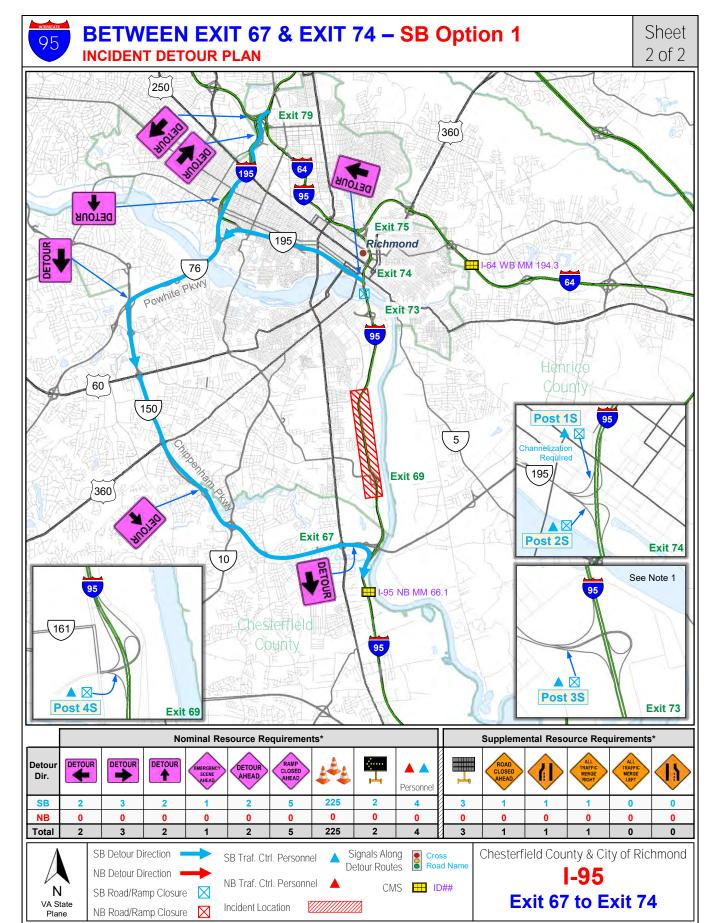
Page 1: ACCIDENT | I-95 S CLOSED | AT EXIT 74

VDOT TOC – Richmond	Virginia State Police – Division 1	Chesterfield County ECC
City of Richmond Department of		
Emergency Communications		















Sheet 1 of 2

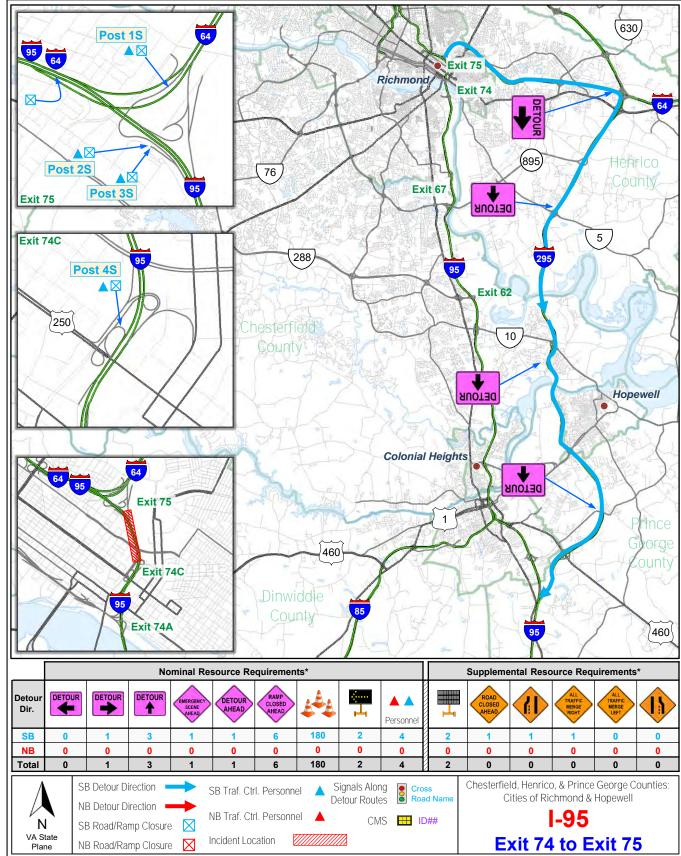
INCIDENT DETOUR PLAN	
I-95 SOUTHBOUND	I-95 NORTHBOUND
TRAFFIC CONTROL POSTS	TRAFFIC CONTROL POSTS
Post 1S – Close ramp indicated on map Post 2S – Close ramp indicated on map Post 3S – Close ramp indicated on map Post 4S – Close ramp indicated on map	NONE
DETOUR ROUTING INSTRUCTIONS	DETOUR ROUTING INSTRUCTIONS
<ul> <li>Take Exit 75 to I-64 WB</li> <li>Continue along I-64 WB for 9.5 mi.</li> <li>Take Exit 200 to I-295 SB</li> <li>Continue along I-295 SB for 28.9 mi.</li> <li>Keep STRAIGHT to merge onto I-95 SB</li> </ul>	NONE
CHANGEABLE MESSAGE SIGNS****	CHANGEABLE MESSAGE SIGNS****
PCMS; I-95 SB, 1.2 mi. prior to Exit 75	NONE
Page 1: I-95 S   CLOSED   AT EX 75	
Page 2: ALT RTE   I-64E TO   I-295 S	
PCMS; I-95 SB / I-64 EB, 0.2 mi prior to Exit 78	
Page 1: I-95 S   CLOSED   AT EX 75	
Page 2: ALT RTE   I-64E TO   I-295 S	
CMS I-64 WB MM 194.3, CMS I-95 SB MM 81.2, CMS I-64	
EB MM 182.0	
Page 1: ACCIDENT   I-95 S CLOSED   AT EXIT 75 Page 2: USE   ALTERNATE   ROUTE	
PCMS; I-64 WB, 2.0 mi prior to Exit 200	
Page 1: EXIT 190   TO I-95S   CLOSED	
Page 2: ALT RTE   USE   I-295 S	
CMS; I-64 WB MM 207	
Page 1: ACCIDENT   I-95 S   CLOSED	
Page 2: ALT RTE   USE   I-295 S	

VDOT TOC – Richmond	Henrico County Police Division	City of Hopewell Communications Center
Virginia State Police – Division 1	Prince George County ECC	
Chesterfield County ECC	City of Richmond Department of	
	Emergency Communications	















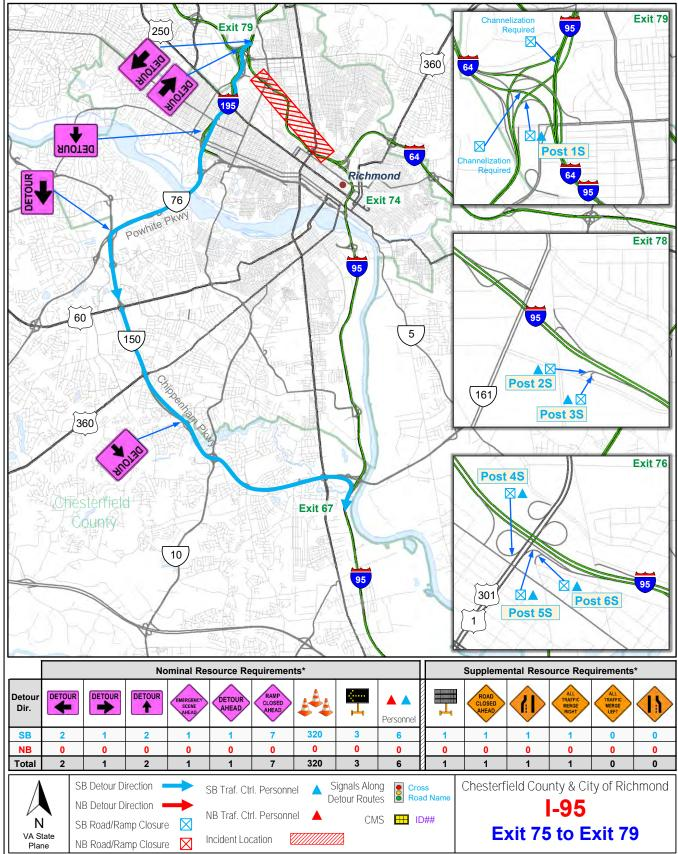
I-95 SOUTHBOUND	I-95 NORTHBOUND
TRAFFIC CONTROL POSTS	TRAFFIC CONTROL POSTS
Post 1S – Close ramp indicated on map Post 2S – Close ramp indicated on map Post 3S – Close ramp indicated on map Post 4S – Close ramp indicated on map Post 5S – Close ramp indicated on map Post 6S – Close ramp indicated on map	NONE
<ul> <li>DETOUR ROUTING INSTRUCTIONS</li> <li>Take Exit 79 to 195 SB</li> <li>Continue along I-195 SB which becomes Rte 76 (Powhite Pkwy) SB for 6.0 mi.</li> <li>Take LEFT exit for Rte 150 (Chippenham Pkwy)</li> <li>Continue along Rte 150 (Chippenham Pkwy) SB for 9.1 mi.</li> <li>Follow signs for I-95 SB</li> </ul>	DETOUR ROUTING INSTRUCTIONS
CHANGEABLE MESSAGE SIGNS****	CHANGEABLE MESSAGE SIGNS****
PCMS; I-95 SB / I-64 EB, 1.0 mi prior to Exit 79 Page 1: ROAD   CLOSED   AHEAD Page 2: DETOUR   USE   I-195 S  CMS I-95 SB MM 81.2, CMS I-64 EB MM 182.0 Page 1: ACCIDENT   I-95 S CLOSED   AT EXIT 79 Page 2: DETOUR   USE   I-195 S  CMS I-95 SB 88.4 Page 1: ACCIDENT   95 S CLOSED   AT EXIT 79 Page 2: USE   ALTERNATE   ROUTE	NONE

VDOT TOC – Richmond	Virginia State Police – Division 1	Chesterfield County ECC
City of Richmond Department of		
Emergency Communications		















#### **I-295 SOUTHBOUND**

### **I-295 NORTHBOUND**

TRAFFIC CONTROL POSTS

#### TRAFFIC CONTROL POSTS

#### Post 1S – Close ramp indicated on map

Post 2S - Close ramp indicated on map

Post 3S – Facilitate left-turn traffic from Rte 144 (Temple Ave) SB to Rte 36 (Oaklawn Blvd) EB

#### **DETOUR ROUTING INSTRUCTIONS**

- Take Exit 15 to Rte 10 (Hundred Rd) WB
- Continue along Rte 10 (Hundred Rd) WB for 3.7 mi.
- Take RIGHT exit onto I-95 SB access ramp
- Continue along I-95 for 7.1 mi.
- Take Exit 54
- Turn RIGHT onto Rte 144 (Temple Ave) SB
- Continue along Rte144 (Temple Ave) for 4.0 mi.
- Turn LEFT onto Rte 36 (Oaklawn Blvd) EB
- Continue along Rte 36 (Oaklawn Blvd) for 0.9 mi.
- Take RIGHT exit for the I-295 SB access ramp

# Post 2N - Close ramp indicated on map

Post 1N - Close ramp indicated on map

#### **DETOUR ROUTING INSTRUCTIONS**

- Take Exit 9 onto Rte 36 (Oaklawn Blvd) WB
- Continue along Rte 36 (Oaklawn Blvd) for 0.8 mi.
- Take RIGHT exit onto Rte 144 (Temple Ave) NB
- Continue along Rte 144 (Temple Ave) for 3.9 mi. • Take RIGHT exit onto I-95 NB access ramp
- Continue along I-95 for 6.3 mi.
- Take Exit 61 onto Rte 10 (Hundred Rd) EB
- Continue along Rte 10 (Hundred Rd) for 4.0 mi.
- Take RIGHT exit for the I-295 NB access ramp

#### CHANGEABLE MESSAGE SIGNS\*\*\*\*

PCMS; I-295 SB, 1.0 mi. prior to Exit 15 Page 1: ROAD | CLOSED | AHEAD Page 2: FOLLOW | DETOUR

PCMS; I-295 SB, 5.0 mi. prior to Exit 15 Page 1: ACCIDENT | ROAD | CLOSED

Page 2: DETOUR | AHEAD CMS I-295 SB MM 36.1

Page 1: ACCIDENT | ROAD CLOSED | AT EXIT 15

Page 2: USE | ALTERNATE | ROUTE

CMS I-95 SB MM 88.4

Page 1: ACCIDENT I-295S | ROAD CLOSED | AT EXIT

Page 2: USE | ALTERNATE | ROUTE

#### CHANGEABLE MESSAGE SIGNS\*\*\*\*

PCMS; I-295 NB, 1.0 mi. prior to Exit 9 Page 1: ROAD | CLOSED | AHEAD Page 2: FOLLOW | DETOUR PCMS; I-295 NB, 5.0 mi. prior to Exit 9

Page 1: ACCIDENT | ROAD | CLOSED

Page 2: DETOUR | AHEAD

CMS I-95 NB MM 46.1

Page 1: ACCIDENT I-295N | ROAD CLOSED | AT EXIT 9

Page 2: DETOUR | STRAIGHT | ON I-95

CMS I-95 NB MM 41.9

Page 1: ACCIDENT I-295N | ROAD CLOSED | AT EXIT 9

Page 2: USE | ALTERNATE | ROUTE

VDOT TOC – Richmond	Prince George ECC	
Virginia State Police – Division 1	Chesterfield County ECC	
Colonial Heights ECC	City of Hopewell Communications	
	Center	









Intersection	Operated By	Control Type*	Operation Type**
Rte 36 (Oaklawn Blvd) WB @ Jefferspn Park Rd	VDOT	Remote	С
Rte 36 (Oaklawn Blvd) WB @ Tri-Cities Blvd	VDOT	Remote	С
Rte 36 (Oaklawn Blvd) WB @ Crossing Blvd	VDOT	Remote	С
Rte 36 (Oaklawn Blvd) EB @ Rte 144 (Temple Ave) Off-Ramp	VDOT	Remote	С
Rte 36 (Oaklawn Blvd) EB @ Temple Ave On Ramp/Sisisky Blvd	VDOT	Remote	С
Rte 144 (Temple Ave) NB @ River Rd	VDOT	Remote	С
Rte 144 (Temple Ave) WB @ Puddledock Rd	VDOT	Remote	С
Rte 144 (Temple Ave) WB @ Charles H Dimmock Pkwy	City of Petersburg		
Rte 144 (Temple Ave) WB @ Southpark Blvd	City of Petersburg		
Rte 144 (Temple Ave) WB @ Conduit Rd	City of Petersburg		
Rte 144 (Temple Ave) WB @ I-95 SB access ramp	City of Petersburg		
Rte 10 (Hundred Rd) EB @ Old Stage Rd	VDOT	Remote	С
Rte 10 (Hundred Rd) EB @ Rivers Bend Blvd	VDOT	Remote	С
Rte 10 (Hundred Rd) EB @ Bermuda Orchard Ln	VDOT	Remote	С
Rte 10 (Hundred Rd) EB @ Kingston Ave	VDOT	Remote	С

<sup>\*</sup> Control Type: Remote or On-Site



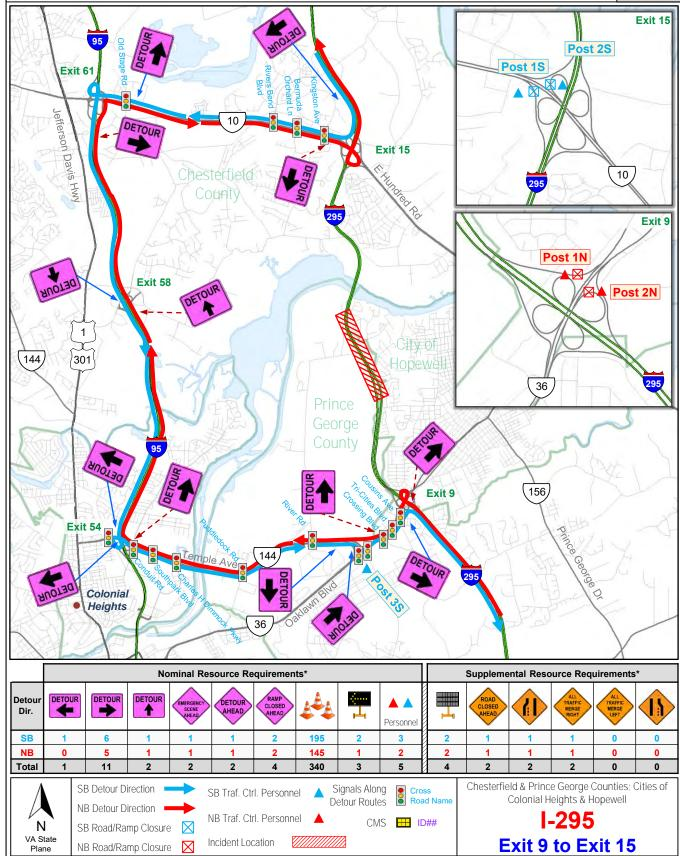






<sup>\*\*</sup> C = Coordinated; U = Uncoordinated; TBC = Time-Base Coordinated

Sheet 3 of 3









#### **I-295 SOUTHBOUND**

#### TRAFFIC CONTROL POSTS

Posts 1S-8S – Close ramp indicated on map

#### **DETOUR ROUTING INSTRUCTIONS**

- Take Exit 28B towards Richmond
- Take RIGHT exit for I-64 WB
- Continue along I-64 for 9.5 mi.
- Take Exit 190 for 5<sup>th</sup> Street
- Turn LEFT onto the I-95 SB access ramp
- Continue along I-95 for 13.9 mi.
- Take Exit 61A for Rte 10 (Hundred Rd) EB
- Continue along Rte 10 (Hundred Rd) for 3.7 mi.
- Take RIGHT exit for I-295 SB access ramp

#### CHANGEABLE MESSAGE SIGNS\*\*\*\*

PCMS; I-295 SB, 1.0 mi. prior to Exit 28A Page 1: ROAD | CLOSED | AHEAD

Page 2: FOLLOW | DETOUR

CMS I-295 SB MM 36.1

Page 1: ACCIDENT | ROAD CLOSED | AT EXIT 28A

Page 2: DETOUR | USE I-64 WEST | TO I-95 SOUTH

CMS I-95 SB MM 88.4

Page 1: ACCIDENT I-295S | ROAD CLOSED | AT EXIT

28A

Page 2: USE | ALTERNATE | ROUTE

#### **I-295 NORTHBOUND**

TRAFFIC CONTROL POSTS

Posts 1N & 2N - Close ramp indicated on map

#### **DETOUR ROUTING INSTRUCTIONS**

- Take Exit 15B onto Rte 10 (Hundred Rd) WB
- Continue along Rte10 (Hundred Rd) for 3.8 mi.
- Turn RIGHT onto I-95 NB access ramp
- Continue along I-95 for 13.7 mi.
- Take Exit 75 for I-64 EB
- Continue along I-64 for 8.9 mi.
- Take Exit 200 for I-295
- · Keep LEFT at the fork
- Take RIGHT exit onto I-295 NB access ramp

#### CHANGEABLE MESSAGE SIGNS\*\*\*\*

PCMS; I-295 NB, 1.0 mi. prior to Exit 15

Page 1: ROAD | CLOSED | AHEAD

Page 2: FOLLOW | DETOUR

PCMS; I-295 NB, 5.0 mi. prior to Exit 15 Page 1: ACCIDENT | ROAD | CLOSED

Page 2: DETOUR | AHEAD

CMS I-95 NB MM 41.9

Page 1: ACCIDENT I-295N | ROAD CLOSED | AT EXIT

15

Page 2: USE | ALTERNATE | ROUTE

CMS I-95 NB MM 46.1

Page 1: ACCIDENT I-295N | ROAD CLOSED | AT EXIT

15

Page 2: USE | ALTERNATE | ROUTE

#### COORDINATING AGENCIES

VDOT TOC – Richmond	Henrico County Police Division	
Virginia State Police – Division 1	Chesterfield County ECC	
City of Richmond Department of		
Emergency Communications		

Intersection	Operated By	Control Type*	Operation Type**
Rte 10 (Hundred Rd) @ Kingston Ave	VDOT	Remote	С
Rte 10 (Hundred Rd) @ Bermuda Orchard Ln	VDOT	Remote	С
Rte 10 (Hundred Rd) @ Rivers Bend Blvd	VDOT	Remote	С
Rte 10 (Hundred Rd) @ Old Stage Rd	VDOT	Remote	С

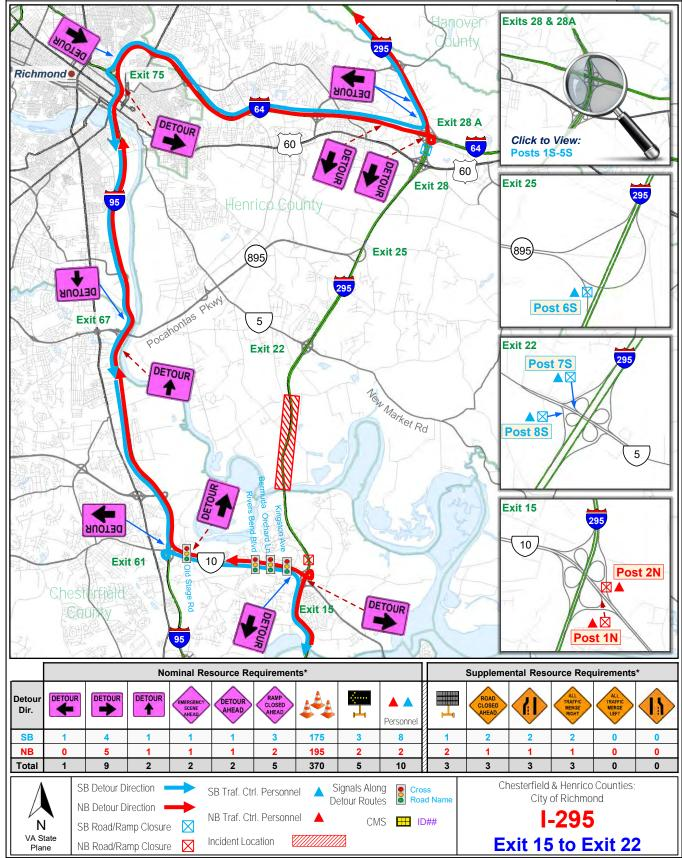
<sup>\*</sup> Control Type: Remote or On-Site







<sup>\*\*</sup> C = Coordinated; U = Uncoordinated; TBC = Time-Base Coordinated











Exit 15 to Exit 22





Incident Location

SB Road/Ramp Closure

NB Road/Ramp Closure

Ν

VA State

Plane

Sheet 1 of 3

#### **I-295 SOUTHBOUND**

#### TRAFFIC CONTROL POSTS

Post 1S - Close ramp indicated on map

Post 2S - Close ramp indicated on map

Post 3S – Facilitate left-turn traffic from Rte 5 (New Market Rd) WB onto S Laburnum Ave SB

#### **DETOUR ROUTING INSTRUCTIONS**

- Take Exit 22B onto Rte 5 (New Market Rd)
- Continue along Rte 5 (New Market Rd) for 3.2 mi.
- Turn LEFT onto S Laburnum Ave
- Continue along S Laburnum Ave for 0.4 mi.
- Take RIGHT exit onto Rte 895 (Pocahontas Pkwy) WB
- Continue along Rte 895 (Pocahontas Pkwy) for 2.6
- Take RIGHT exit onto I-95 SB
- Continue along I-95 for 6.3 mi.
- Take Exit 61A onto Rte 10 (Hundred Rd)
- Continue along Rte 10 (Hundred Rd) for 3.7 mi.
- Take RIGHT exit for the I-295 SB access ramp

### CHANGEABLE MESSAGE SIGNS\*\*\*\*

PCMS; I-295 SB, 1.0 mi. prior to Exit 22 Page 1: ROAD | CLOSED | AHEAD Page 2: FOLLOW | DETOUR

PCMS; I-295 SB, 2.0 mi. prior to Exit 25 Page 1: ACCIDENT | ROAD | CLOSED

Page 2: USE | ALT | ROUTE

CMS I-295 SB MM 36.1

Page 1: ACCIDENT | ROAD CLOSED | AT EXIT 22

Page 2: USE | ALTERNATE | ROUTE

CMS I-95 SB MM 88.4

Page 1: ACCIDENT I-295S | ROAD CLOSED | AT EXIT

Page 2: USE | ALTERNATE | ROUTE

#### **I-295 NORTHBOUND**

TRAFFIC CONTROL POSTS

Post 1N - Close ramp indicated on map

Post 2N - Close ramp indicated on map

Post 3N - Close ramp indicated on map

Post 4N - Close ramp indicated on map

#### **DETOUR ROUTING INSTRUCTIONS**

- Take Exit 15B onto Rte 10 (Hundred Rd) WB
- Continue along Rte 10 (Hundred Rd) for 3.8 mi.
- Take RIGHT exit for the I-95 NB access ramp
- Continue along I-95 for 5.5 mi.
- Take Exit 67A onto Rte 895 (Pocahontas Pkwy) EB
- Continue along Rte 895 (Pocahontas Pkwy) for 2.2
- Take RIGHT exit onto S Laburnum Ave
- Continue along S Laburnum Ave for 0.9 mi.
- Turn RIGHT onto Rte 5 (New Market Rd)
- Continue along Rte 5 (New Market Rd) for 3.5 mi.
- Take RIGHT exit for the I-295 NB access ramp

#### CHANGEABLE MESSAGE SIGNS\*\*\*\*

PCMS; I-295 NB, 1.0 mi. prior to Exit 15

Page 1: ROAD | CLOSED | AHEAD

Page 2: FOLLOW | DETOUR

PCMS; I-295 NB, 5.0 mi. prior to Exit 15 Page 1: ACCIDENT | ROAD | CLOSED

Page 2: DETOUR | AHEAD

CMS I-95 NB MM 41.9

Page 1: ACCIDENT I-295N | ROAD CLOSED | AT EXIT

Page 2: USE | ALTERNATE | ROUTE

CMS I-95 NB MM 46.1

Page 1: ACCIDENT I-295N | ROAD CLOSED | AT EXIT

Page 2: USE | ALTERNATE | ROUTE

VDOT TOC – Richmond	Henrico County Police Division	
Virginia State Police – Division 1	Chesterfield County ECC	









Intersection	Operated By	Control Type*	Operation Type**
Rte 10 (Hundred Rd) @ Kingston Ave	VDOT	Remote	С
Rte 10 (Hundred Rd) @ Bermuda Orchard Ln	VDOT	Remote	С
Rte 10 (Hundred Rd) @ Rivers Bend Blvd	VDOT	Remote	С
Rte 10 (Hundred Rd) @ Old Stage Rd	VDOT	Remote	С
Rte 5 (New Market Rd) @ S Laburnum Ave	VDOT	On-Site	U
Rte 5 (New Market Rd) @ Wilson Rd	VDOT	On-Site	U
Rte 5 (New Market Rd) @ Strath Rd	VDOT	On-Site	U

<sup>\*</sup> Control Type: Remote or On-Site



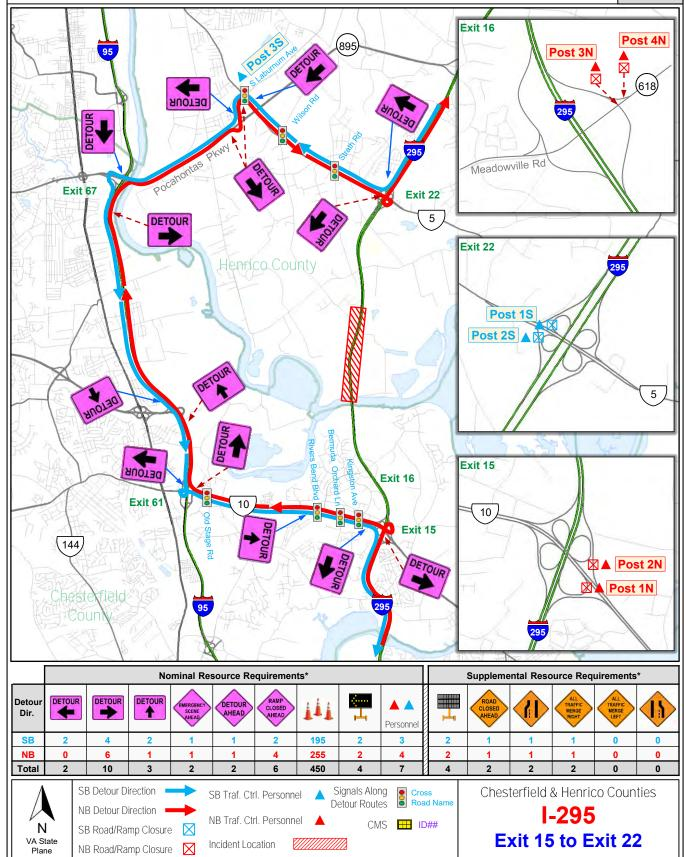






<sup>\*\*</sup> C = Coordinated; U = Uncoordinated; TBC = Time-Base Coordinated

Sheet 3 of 3









#### **I-295 SOUTHBOUND**

### TRAFFIC CONTROL POSTS

Posts 1S-6S – Close ramp indicated on map

#### **DETOUR ROUTING INSTRUCTIONS**

- Take Exit 28B towards Richmond
- Take RIGHT exit for I-64 WB
- Continue along I-64 for 9.5 mi.
- Take Exit 190 for 5<sup>th</sup> Street
- Turn LEFT onto the I-95 SB access ramp
- Continue along I-95 for 13.9 mi.
- Take Exit 61A onto Rte 10 (Hundred Rd) EB
- Continue along Rte 10 (Hundred Rd) for 3.7 mi.
- Take RIGHT exit for the I-295 SB access ramp

#### CHANGEABLE MESSAGE SIGNS\*\*\*\*

PCMS; I-295 SB, 1.0 mi. prior to Exit 28A Page 1: ROAD | CLOSED | AHEAD Page 2: FOLLOW | DETOUR

CMS I-295 SB MM 36.1

Page 1: ACCIDENT | ROAD CLOSED | AT EXIT 28A

Page 2: DETOUR | USE I-64 WEST | TO I-95 SOUTH

CMS I-95 SB MM 88.4

Page 1: ACCIDENT I-295S | ROAD CLOSED | AT EXIT

28A

Page 2: USE | ALTERNATE | ROUTE

#### **I-295 NORTHBOUND**

TRAFFIC CONTROL POSTS

Post 1N-4N - Close ramp indicated on map

#### **DETOUR ROUTING INSTRUCTIONS**

- Take Exit 15B onto Rte 10 (Hundred Rd) WB
- Continue along Rte10 (Hundred Rd) for 3.8 mi.
- Turn RIGHT onto I-95 NB access ramp
- Continue along I-95 for 13.7 mi.
- Take Exit 75 for I-64 EB
- Continue along I-64 for 8.9 mi.
- Take Exit 200 for I-295
- Keep LEFT at the fork
- Take RIGHT exit for the I-295 NB access ramp

#### CHANGEABLE MESSAGE SIGNS\*\*\*\*

PCMS; I-295 NB, 1.0 mi. prior to Exit 15 Page 1: ROAD | CLOSED | AHEAD

Page 2: FOLLOW | DETOUR

PCMS; I-295 NB, 5.0 mi. prior to Exit 15 Page 1: ACCIDENT | ROAD | CLOSED

Page 2: DETOUR | AHEAD

CMS I-95 NB MM 41.9

Page 1: ACCIDENT I-295N | ROAD CLOSED | AT EXIT

15

Page 2: USE | ALTERNATE | ROUTE

CMS I-95 NB MM 46.1

Page 1: ACCIDENT I-295N | ROAD CLOSED | AT EXIT

15

Page 2: USE | ALTERNATE | ROUTE

#### COORDINATING AGENCIES

VDOT TOC – Richmond	Henrico County Police Division	
Virginia State Police – Division 1	Chesterfield County ECC	
City of Richmond Department of		
Emergency Communications		

Intersection	Operated By	Control Type*	Operation Type**
Rte 10 (Hundred Rd) @ Kingston Ave	VDOT	Remote	С
Rte 10 (Hundred Rd) @ Bermuda Orchard Ln	VDOT	Remote	С
Rte 10 (Hundred Rd) @ Rivers Bend Blvd	VDOT	Remote	С
Rte 10 (Hundred Rd) @ Old Stage Rd	VDOT	Remote	С

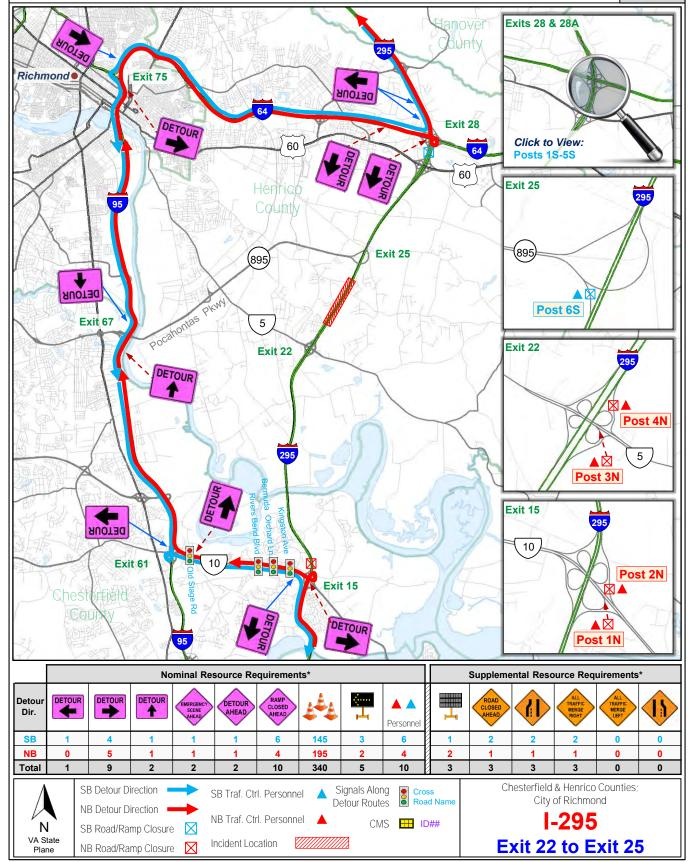
<sup>\*</sup> Control Type: Remote or On-Site







<sup>\*\*</sup> C = Coordinated; U = Uncoordinated; TBC = Time-Base Coordinated











Exit 22 to Exit 25





Incident Location

VA State

Plane

NB Road/Ramp Closure

Sheet 1 of 4

#### **I-295 SOUTHBOUND**

#### TRAFFIC CONTROL POSTS

Post 1S-5S - Close ramp indicated on map

Post 6S – Facilitate left-turn traffic from US 60 (Hwy 60) WB onto S Laburnum Ave SB

Post 7S – Direct traffic at intersection with flashing beacons

Post 8S – Facilitate left-turn traffic from S Laburnum Ave SB onto Rte 5 (New Market Rd) EB

Post 9S - Close ramp indicated on map

#### **DETOUR ROUTING INSTRUCTIONS**

- Take Exit 28B onto US 64 WB
- Continue along US 64 for 2.4 mi.
- Take Exit 197A onto Rte 156 (Airport Dr) SB
- Continue along Rte 156 (Airport Dr) for 0.4 mi.
- Turn RIGHT onto US 60 (Hwy 60) WB
- Continue along US 60 (Hwy 60) for 1.2 mi.
- Turn LEFT onto S Laburnum Ave
- Continue along S Laburnum Ave for 4.3 mi.
- Turn LEFT onto Rte 5 (New Market Rd) EB
- Continue along Rte 5 (New Market Rd) for 3.0 mi.
- Take RIGHT exit for the I-295 SB access ramp

### CHANGEABLE MESSAGE SIGNS\*\*\*\*

PCMS; I-295 SB, 1.0 mi. prior to Exit 28A Page 1: ROAD | CLOSED | AHEAD

Page 2: FOLLOW | DETOUR

CMS I-295 SB MM 36.1

Page 1: ACCIDENT | ROAD CLOSED | AT EXIT 28A

Page 2: DETOUR | USE I-64 WEST | TO I-95 SOUTH

CMS I-95 SB MM 88.4

Page 1: ACCIDENT I-295S | ROAD CLOSED | AT EXIT

28A

Page 2: USE | ALTERNATE | ROUTE

#### **I-295 NORTHBOUND**

TRAFFIC CONTROL POSTS

Post 1N – Close ramp indicated on map

Post 2N - Close ramp indicated on map

Post 3N – Direct traffic at intersection with flashing beacons

Post 4N – Facilitate left-turn traffic from US 60 (Hwy 60) EB onto S Airport Dr NB

#### **DETOUR ROUTING INSTRUCTIONS**

- Take Exit 22B onto Rte 5 (New Market Rd) WB
- Continue along Rte 5 (New Market Rd) for 3.5 mi.
- Turn RIGHT on S Laburnum Ave
- Continue along S Laburnum Ave for 4.3 mi.
- Turn RIGHT on US 60 (Hwy 60) EB
- Continue along US 60 (Hwy 60) for 1.2 mi.
- Take LEFT onto VA 156 (Airport Dr) NB
- Continue along VA 156 (Airport Dr) for 0.4 mi.
- Take RIGHT exit onto I-64 EB
- Continue along I-64 for 1.9 mi.
- Take Exit 200 for I-295
- Keep LEFT at fork towards Washington
- Take RIGHT exit for I-295 NB access ramp

#### CHANGEABLE MESSAGE SIGNS\*\*\*\*

PCMS; I-295 NB, 1.0 mi. prior to Exit 15

Page 1: ROAD | CLOSED | AHEAD

Page 2: FOLLOW | DETOUR

PCMS; I-295 NB, 5.0 mi. prior to Exit 15 Page 1: ACCIDENT | ROAD | CLOSED

Tage 1. ACCIDENT | NOAD | CLOC

Page 2: DETOUR | AHEAD

CMS I-95 NB MM 41.9

Page 1: ACCIDENT I-295N | ROAD CLOSED | AT EXIT

15

Page 2: USE | ALTERNATE | ROUTE

CMS I-95 NB MM 46.1

Page 1: ACCIDENT I-295N | ROAD CLOSED | AT EXIT

15

Page 2: USE | ALTERNATE | ROUTE

VDOT TOC – Richmond	Henrico County Police Division	
Virginia State Police – Division 1		









Intersection	Operated By	Control Type*	Operation Type**
Strath Rd @ Rte 5 (New Market Rd)	VDOT	On-Site	U
Varina Rd @ Rte 5 (New Market Rd)	VDOT	On-Site	U
Rte 5 (New Market Rd) @ S Laburnum Ave	VDOT	On-Site	U
Darbytown Rd @ S Laburnum Ave	Henrico County	Remote	U
7 Hills Blvd @ S Laburnum Ave	Henrico County	Remote	U
Charles City Rd @ S Laburnum Ave	Henrico County	Remote	U
Eubank Rd @ S Laburnum Ave	Henrico County	Remote	U
S Laburnum Ave @ US 60 (Hwy 60)	VDOT	Remote	С
Oakleys Ln @ US 60 (Hwy 60)	VDOT	Remote	С
Lewis Rd @ US 60 (Hwy 60)	VDOT	Remote	С
S Airport Dr @ US 60 (Hwy 60)	VDOT	Remote	С
Rte 156 (S Airport Dr) @ Audubon Dr	VDOT	Remote	С

<sup>\*</sup> Control Type: Remote or On-Site



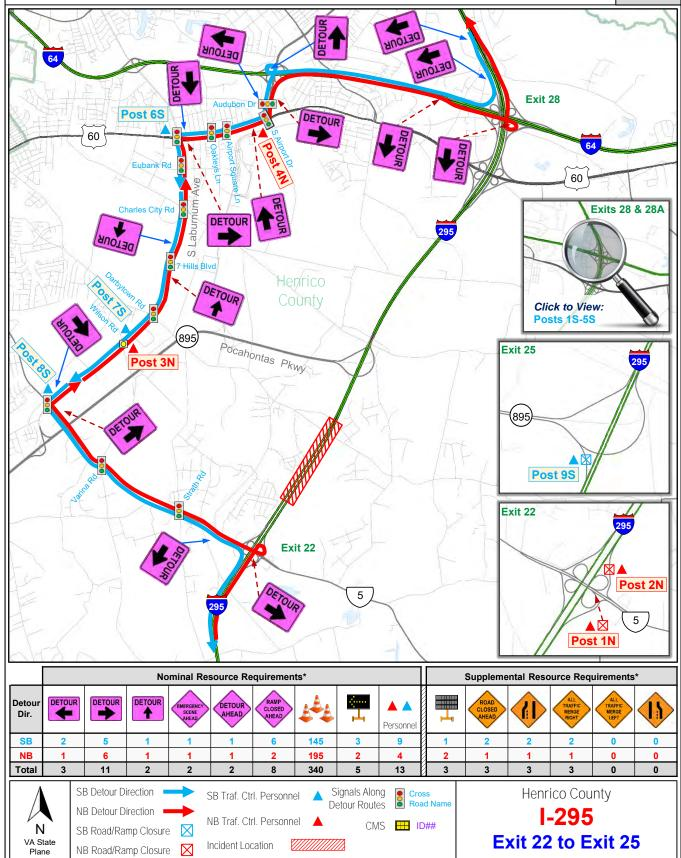






<sup>\*\*</sup> C = Coordinated; U = Uncoordinated; TBC = Time-Base Coordinated

Sheet 3 of 4











Exit 22 to Exit 25





Incident Location

NB Road/Ramp Closure

VA State

Plane

## **I-295 SOUTHBOUND**

# TRAFFIC CONTROL POSTS

Posts 1S-5S – Close ramp indicated on map

#### **DETOUR ROUTING INSTRUCTIONS**

- Take Exit 28B towards Richmond
- Take RIGHT exit for I-64 WB
- Continue along I-64 for 9.5 mi.
- Take Exit 190 for 5<sup>th</sup> Street
- Turn LEFT onto the I-95 SB access ramp
- Continue along I-95 for 13.9 mi.
- Take Exit 61A for Rte 10 (Hundred Rd) EB
- Continue along Rte 10 (Hundred Rd) for 3.7 mi.
- Take RIGHT exit for I-295 SB access ramp

# CHANGEABLE MESSAGE SIGNS\*\*\*\*

PCMS; I-295 SB, 1.0 mi. prior to Exit 28A Page 1: ROAD | CLOSED | AHEAD

Page 2: FOLLOW | DETOUR

CMS I-295 SB MM 36.1

Page 1: ACCIDENT | ROAD CLOSED | AT EXIT 28A

Page 2: DETOUR | USE I-64 WEST | TO I-95 SOUTH

CMS I-95 SB MM 88.4

Page 1: ACCIDENT I-295S | ROAD CLOSED | AT EXIT

28A

Page 2: USE | ALTERNATE | ROUTE

#### **I-295 NORTHBOUND**

TRAFFIC CONTROL POSTS

#### **DETOUR ROUTING INSTRUCTIONS**

Posts 1N-5N – Close ramp indicated on map

- Take Exit 15B onto Rte 10 (Hundred Rd) WB
- Continue along Rte 10 (Hundred Rd) for 3.8 mi.
- Turn RIGHT onto I-95 NB access ramp
- Continue along I-95 for 13.7 mi.
- Take Exit 75 for I-64 EB
- Continue along I-64 for 8.9 mi.
- Take Exit 200 for I-295
- Keep LEFT at the fork
- Take RIGHT exit onto I-295 NB access ramp

# CHANGEABLE MESSAGE SIGNS\*\*\*\*

PCMS; I-295 NB, 1.0 mi. prior to Exit 15

Page 1: ROAD | CLOSED | AHEAD

Page 2: FOLLOW | DETOUR

PCMS; I-295 NB, 5.0 mi. prior to Exit 15 Page 1: ACCIDENT | ROAD | CLOSED

Page 2: DETOUR | AHEAD

CMS I-95 NB MM 41.9

Page 1: ACCIDENT I-295N | ROAD CLOSED | AT EXIT

15

Page 2: USE | ALTERNATE | ROUTE

CMS I-95 NB MM 46.1

Page 1: ACCIDENT I-295N | ROAD CLOSED | AT EXIT

15

Page 2: USE | ALTERNATE | ROUTE

## COORDINATING AGENCIES

VDOT TOC – Richmond	Henrico County Police Division	
Virginia State Police – Division 1	Chesterfield County ECC	
City of Richmond Department of		
Emergency Communications		

Intersection	Operated By	Control Type*	Operation Type**
Rte 10 (Hundred Rd) @ Kingston Ave	VDOT	Remote	С
Rte 10 (Hundred Rd) @ Bermuda Orchard Ln	VDOT	Remote	С
Rte 10 (Hundred Rd) @ Rivers Bend Blvd	VDOT	Remote	С
Rte 10 (Hundred Rd) @ Old Stage Rd	VDOT	Remote	С

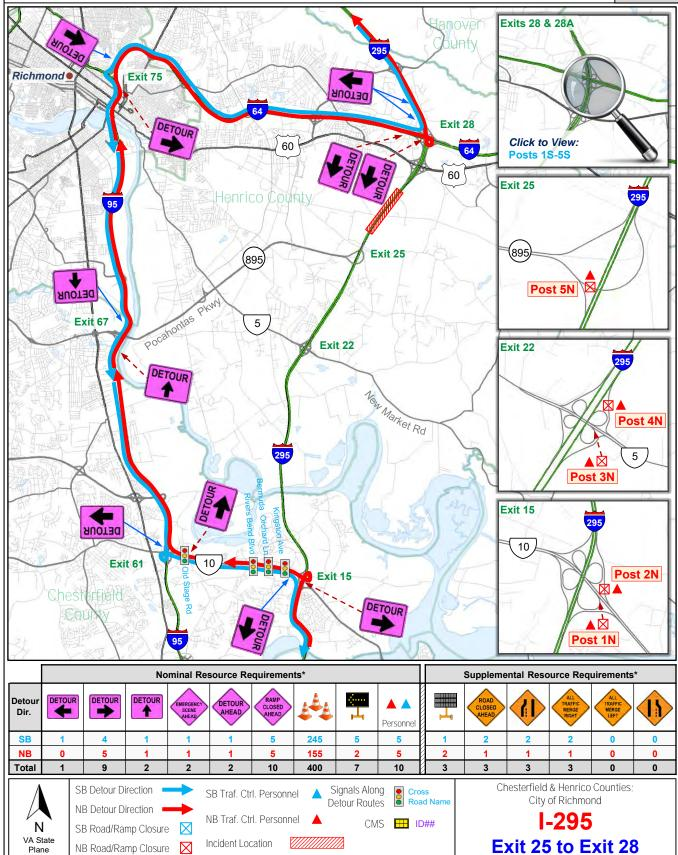
<sup>\*</sup> Control Type: Remote or On-Site







<sup>\*\*</sup> C = Coordinated; U = Uncoordinated; TBC = Time-Base Coordinated











Exit 25 to Exit 28





Incident Location

SB Road/Ramp Closure

NB Road/Ramp Closure

VA State

Plane

Sheet 1 of 4

# **I-295 SOUTHBOUND**

# TRAFFIC CONTROL POSTS

Posts 1S-5S - Close ramp indicated on map

Post 6S – Facilitate left-turn traffic from US 60 (Hwy 60) WB onto S Laburnum Ave SB

Post 7S – Direct traffic at intersection with flashing beacons

Post 8S – Facilitate left-turn traffic from S Laburnum Ave SB onto Rte 5 (New Market Rd) EB

# **DETOUR ROUTING INSTRUCTIONS**

- Take Exit 28B onto US 64 WB
- Continue along US 64 for 2.4 mi.
- Take Exit 197A onto Rte 156 (Airport Dr) SB
- Continue along Rte 156 (Airport Dr) for 0.4 mi.
- Turn RIGHT onto US 60 (Hwy 60) WB
- Continue along US 60 (Hwy 60) for 1.2 mi.
- Turn LEFT onto S Laburnum Ave
- Continue along S Laburnum Ave for 4.3 mi.
- Turn LEFT onto Rte 5 (New Market Rd) EB
- Continue along Rte 5 (New Market Rd) for 3.0 mi.
- Take RIGHT exit for the I-295 SB access ramp

# **CHANGEABLE MESSAGE SIGNS\*\*\*\***

PCMS; I-295 SB, 1.0 mi. prior to Exit 28A  $\,$ 

Page 1: ROAD | CLOSED | AHEAD

Page 2: FOLLOW | DETOUR

CMS I-295 SB MM 36.1

Page 1: ACCIDENT | ROAD CLOSED | AT EXIT 28A

Page 2: DETOUR | USE I-64 WEST | TO I-95 SOUTH

CMS I-95 SB MM 88.4

Page 1: ACCIDENT I-295S | ROAD CLOSED | AT EXIT

28A

Page 2: USE | ALTERNATE | ROUTE

# **I-295 NORTHBOUND**

TRAFFIC CONTROL POSTS

Post 1N - Close ramp indicated on map

Post 2N - Close ramp indicated on map

Post 3N – Close ramp indicated on map

Post 4N – Direct traffic at intersection with flashing beacons

Post 5N – Facilitate left-turn traffic from US 60 (Hwy 60) WB onto S Airport Dr NB

# **DETOUR ROUTING INSTRUCTIONS**

- Take Exit 22B onto Rte 5 (New Market Rd) WB
- Continue along Rte 5 (New Market Rd) for 3.5 mi.
- Turn RIGHT on S Laburnum Ave
- Continue along S Laburnum Ave for 4.3 mi.
- Turn RIGHT on US 60 (Hwy 60) EB
- Continue along US 60 (Hwy 60) for 1.2 mi.
- Take LEFT onto Airport Dr (VA 156) NB
- Continue along Airport Dr (VA 156) for 0.4 mi.
- Take RIGHT exit onto I-64 EB
- Continue along I-64 for 1.9 mi.
- Take Exit 200 for I-295
- · Keep LEFT at fork towards Washington
- Take RIGHT exit for I-295 NB access ramp

#### CHANGEABLE MESSAGE SIGNS\*\*\*\*

PCMS; I-295 NB, 1.0 mi. prior to Exit 15

Page 1: ROAD | CLOSED | AHEAD

Page 2: FOLLOW | DETOUR

PCMS; I-295 NB, 5.0 mi. prior to Exit 15

Page 1: ACCIDENT | ROAD | CLOSED

Page 2: DETOUR | AHEAD

CMS I-95 NB MM 41.9

Page 1: ACCIDENT I-295N | ROAD CLOSED | AT EXIT

15

Page 2: USE | ALTERNATE | ROUTE

CMS I-95 NB MM 46.1

Page 1: ACCIDENT I-295N | ROAD CLOSED | AT EXIT

15

Page 2: USE | ALTERNATE | ROUTE

#### **COORDINATING AGENCIES**

VDOT TOC – Richmond	Henrico County Police Division	
Virginia State Police – Division 1		









Intersection	Operated By	Control Type*	Operation Type**
Strath Rd @ Rte 5 (New Market Rd)	VDOT	On-Site	U
Varina Rd @ Rte 5 (New Market Rd)	VDOT	On-Site	U
Rte 5 (New Market Rd) @ S Laburnum Ave	VDOT	On-Site	U
Darbytown Rd @ S Laburnum Ave	Henrico County	Remote	U
7 Hills Blvd @ S Laburnum Ave	Henrico County	Remote	U
Charles City Rd @ S Laburnum Ave	Henrico County	Remote	U
Eubank Rd @ S Laburnum Ave	Henrico County	Remote	U
S Laburnum Ave @ US 60 (Hwy 60)	VDOT	Remote	С
Oakleys Ln @ US 60 (Hwy 60)	VDOT	Remote	С
Lewis Rd @ US 60 (Hwy 60)	VDOT	Remote	С
S Airport Dr @ US 60 (Hwy 60)	VDOT	Remote	С
Rte 156 (S Airport Dr) @ Audubon Dr	VDOT	Remote	С

<sup>\*</sup> Control Type: Remote or On-Site



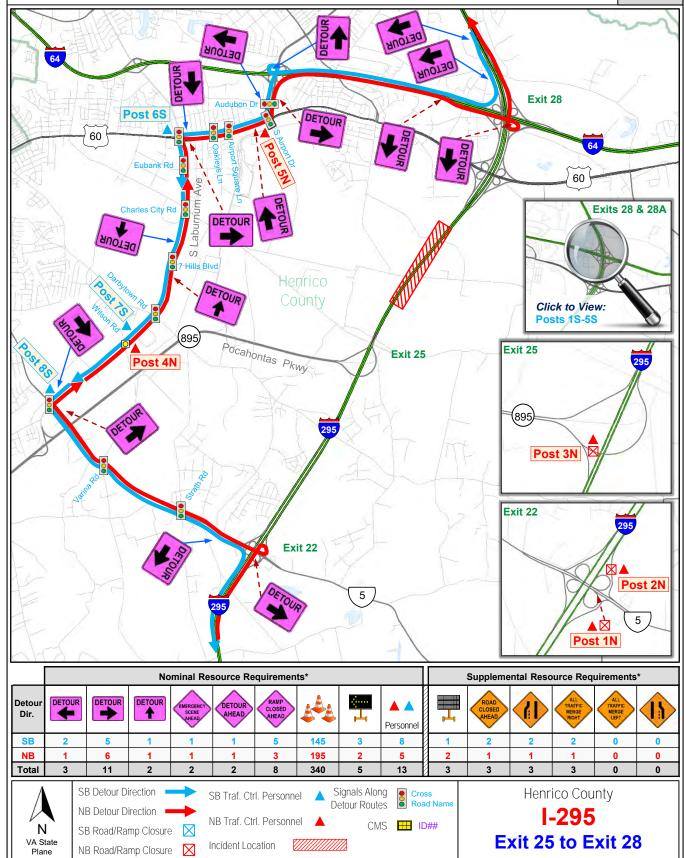






<sup>\*\*</sup> C = Coordinated; U = Uncoordinated; TBC = Time-Base Coordinated

Sheet 3 of 4











Exit 25 to Exit 28





Incident Location

Ν

VA State

Plane

SB Road/Ramp Closure

NB Road/Ramp Closure

## **I-95 SOUTHBOUND**

# TRAFFIC CONTROL POSTS

Post 1S - Close ramp indicated on map

Post 2S - Close ramp indicated on map

Post 3S – Facilitate left-turn traffic from US 460 BUS/US 301 (E Washington St) WB onto the I-95 SB access ramp

# I-95 NORTHBOUND

# TRAFFIC CONTROL POSTS

Post 1N – Close ramp indicated on map

Post 2N – Facilitate left-turn traffic from Rte 36 (E Bank St) EB onto Rte 36 (E Washington St) EB

Post 3N – Facilitate left-turn traffic from Rte 36 (Oaklawn Blvd) EB onto Rte 144 (Temple Ave) WB

Post 4N - Close ramp indicated on map

#### **DETOUR ROUTING INSTRUCTIONS**

- Take Exit 54 to Rte 144 (Temple Ave) EB
- Continue along Rte 144 (Temple Ave) for 3.9 mi.
- Take RIGHT exit for Rte 36 (Oaklawn Blvd) WB
- Continue along Rte 36 (Oaklawn Blvd) for 3.8 mi.
- Take LEFT exit for the I-95 SB access ramp

# **DETOUR ROUTING INSTRUCTIONS**

- Take Exit 52 to Rte 36 (E Bank St) EB
- Continue along Rte 36 (E Bank St) for 0.5 mi.
- Turn LEFT onto Rte 36 (E Washington St) EB
- Continue along Rte 36 (E Washington St) for 3.3 mi.
- Turn LEFT onto Rte 144 (Temple Ave) WB
- Continue along Rte 144 (Temple Ave) for 3.4 mi
- Take RIGHT exit for the I-95 NB access ramp

## CHANGEABLE MESSAGE SIGNS\*\*\*\*

PCMS; I-95 SB, 1.0 mi. prior to Exit 54
Page 1: ROAD | CLOSED | AHEAD
Page 2: FOLLOW | DETOUR

PCMS; I-95 SB, 1.0 mi. prior to Exit 58
Page 1: ACCIDENT | ROAD | CLOSED

Page 2: USE | ALT | ROUTE

# CHANGEABLE MESSAGE SIGNS\*\*\*\*

PCMS; I-95 NB, 1.0 mi. prior to Exit 52 Page 1: ROAD | CLOSED | AHEAD Page 2: FOLLOW | DETOUR

CMS I-95 NB MM 46.1

Page 1: ACCIDENT | ROAD CLOSED | AT EXIT 52

Page 2: USE | ALTERNATE | ROUTE

# **COORDINATING AGENCIES**

VDOT TOC – Richmond	City of Colonial Heights ECC	
Prince George County ECC	Petersburg Communications Center	
Virginia State Police – Division 1		

Intersection	Operated By	Control Type*	Operation Type**
US 301/US 460 BUS (E Washington St) @ US 301 (S Crater Rd)	City of Petersburg		
Rte 36 (E Bank St) @ Rte 36 (E Washington St)	City of Petersburg		
Rte 36 (E Washington St) @ Courthouse Rd	City of Petersburg		
Rte 36 (Oaklawn Blvd) @ Lee Ave	VDOT		
Rte 36 (Oaklawn Blvd) @ Rte 144 EB off-ramp	VDOT		
Rte 36 (Oaklawn Blvd) @ Sisisky Blvd	VDOT		
Rte 144 (Temple Ave) @ Rte 645 (River Rd)	VDOT		
Rte 144 (Temple Ave) @ Rte 645 (Puddledock Rd)	VDOT		
Rte 144 (Temple Ave) @ Charles H Dimmock Pkwy	City of Colonial Heights		
Rte 144 (Temple Ave) @ Southpark Blvd	City of Colonial Heights		
Rte 144 (Temple Ave) @ Conduit Rd	City of Colonial Heights		

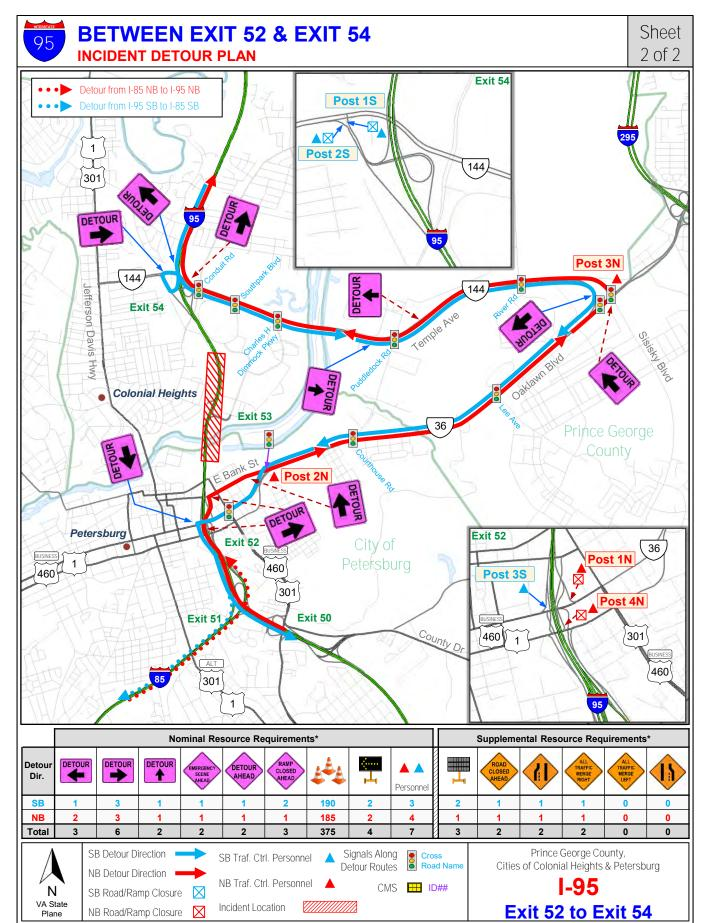
<sup>\*</sup> Control Type: Remote or On-Site

<sup>\*\*</sup> C = Coordinated; U = Uncoordinated; TBC = Time-Base Coordinated















## **I-95 SOUTHBOUND**

# TRAFFIC CONTROL POSTS

Post 1S - Close ramp indicated on map

Post 2S – Facilitate left-turn traffic from Rte 620 (Woods Edge Rd) WB onto US 301/US 1 (Jefferson Davis Hwy) SB

Post 3S – Facilitate left-turn traffic from US 301/US 1 (Jefferson Davis Hwy) SB onto Rte 144 (Temple Ave) EB

# **I-95 NORTHBOUND**

TRAFFIC CONTROL POSTS

Post 1N – Close ramp indicated on map

Post 2N – Facilitate left-turn traffic from I-95 NB off-ramp onto Rte 144 (Temple Ave) EB

Post 3N – Close ramp indicated on map

#### **DETOUR ROUTING INSTRUCTIONS**

- Take Exit 58 to Rte 620 (Woods Edge Rd) WB
- Continue along Rte 620 (Woods Edge Rd) for 0.8 mi.
- Turn LEFT onto US 301/US 1 (Jefferson Davis Hwy) SB
- Continue along US 301/US 1 (Jefferson Davis Hwy) for 3.3 mi.
- Turn LEFT onto Rte 144 (Temple Ave) EB
- Continue along Rte 144 (Temple Ave) for 0.5 mi.
- Take RIGHT exit for the I-95 SB access ramp

# **DETOUR ROUTING INSTRUCTIONS**

- Take Exit 54 to Rte 144 (Temple Ave) WB
- Continue along Rte 144 (Temple Ave) for 0.5 mi.
- Turn RIGHT onto US 301/US 1 (Boulevard) NB
- Continue along US 301/US 1 (Boulevard) for 3.3 mi.
- Turn RIGHT onto Rte 620 (Woods Edge Rd) EB
- Take RIGHT exit for the I-95 NB access ramp

## CHANGEABLE MESSAGE SIGNS\*\*\*\*

PCMS; I-95 SB, 1.0 mi. prior to Exit 58
Page 1: ROAD | CLOSED | AHEAD
Page 2: FOLLOW | DETOUR
PCMS; I-95 SB, 1.0 mi. prior to Exit 61

PCMS; I-95 SB, 1.0 mi. prior to Exit 61

Page 1: ACCIDENT | ROAD | CLOSED

Page 2: USE | ALT | ROUTE

# CHANGEABLE MESSAGE SIGNS\*\*\*\*

PCMS; I-95 NB, 1.0 mi. prior to Exit 54 Page 1: ROAD | CLOSED | AHEAD Page 2: FOLLOW | DETOUR

CMS I-95 NB MM 46.1

Page 1: ACCIDENT | ROAD CLOSED | AT EXIT 54

Page 2: USE | ALTERNATE | ROUTE

#### COORDINATING AGENCIES

VDOT TOC – Richmond	City of Colonial Heights ECC	
Chesterfield County ECC		
Virginia State Police – Division 1		

Intersection	Operated By	Control Type*	Operation Type**
Rte 144 (Temple Ave) @ I-95 SB off-ramp	City of Colonial Heights		
Rte 144 (Temple Ave) @ US 1/US 301 (Jefferson Davis Hwy)	VDOT	Remote	С
US 1/US 301 (Jefferson Davis Hwy) @ Newcastle Dr	VDOT	Remote	С
US 1/US 301 (Jefferson Davis Hwy) @ Rte 626 (Lakeview Ave)	VDOT	Remote	С
US 1/US 301 (Jefferson Davis Hwy) @ E Ellerslie Ave	VDOT	Remote	С
US 1/US 301 (Jefferson Davis Hwy) @ Sherwood Dr	VDOT	Remote	С
US 1/US 301 (Jefferson Davis Hwy) @ Rte 144 (Harrowgate Rd)	VDOT	Remote	С
US 1/US 301 (Jefferson Davis Hwy) @ Rte 620 (Woods Edge Rd)	VDOT	Remote	С


<sup>\*</sup> Control Type: Remote or On-Site

<sup>\*\*</sup> C = Coordinated; U = Uncoordinated; TBC = Time-Base Coordinated















## **I-295 SOUTHBOUND**

# TRAFFIC CONTROL POSTS

Post 1S - Close ramp indicated on map

Post 2S - Close ramp indicated on map

Post 3S – Facilitate left-turn traffic from Rte 144 (Temple Ave) WB onto I-95 SB access ramp

## **DETOUR ROUTING INSTRUCTIONS**

- Take Exit 9 onto Rte 36 (Oaklawn Blvd) WB
- Continue along Rte 36 (Oaklawn Blvd) for 0.6 mi.
- Take RIGHT exit onto Rte 144 (Temple Ave) NB
- Continue along Rte 144 (Temple Ave) for 4.2 mi.
- Take LEFT onto I-95 SB access ramp
- · Continue along I-95 for 3.2 mi.
- Take Exit 50
- Continue along exit ramp for 0.6 mi.
- Take LEFT exit onto US 460 (County Dr) EB
- Continue along US 460 (County Dr) for 3.2 mi.
- Take RIGHT exit for the I-295 access ramp

# CHANGEABLE MESSAGE SIGNS\*\*\*\*

PCMS; I-295 SB, 1.0 mi. prior to Exit 9 Page 1: ROAD | CLOSED | AHEAD Page 2: FOLLOW | DETOUR

PCMS; I-295 SB, 1.0 mi. prior to Exit 15 Page 1: ACCIDENT | ROAD | CLOSED

Page 2: USE | ALT | ROUTE

CMS I-295 SB MM 36.1

Page 1: ACCIDENT | ROAD CLOSED | AT EXIT 9

Page 2: USE | ALTERNATE | ROUTE

CMS I-95 SB MM 88.4

Page 1: ACCIDENT I-295S | ROAD CLOSED | AT EXIT 9

Page 2: USE | ALTERNATE | ROUTE

# **I-295 NORTHBOUND**

TRAFFIC CONTROL POSTS

Post 1N – Close ramp indicated on map Post 2N – Close ramp indicated on map

Post 3N – Facilitate left-turn traffic from Rte 144 (Temple

Ave) EB onto Rte 36 (Oaklawn Blvd) EB

## **DETOUR ROUTING INSTRUCTIONS**

- Take Exit 3 for US 460 (County Dr) WB
- Continue along US 460 (County Dr) for 3.2 mi.
- · Keep LEFT at fork to I-95 NB
- Continue along I-95 for 3.6 mi.
- Take Exit 54 onto Rte144 (Temple Ave) NB
- Continue along Rte 144 (Temple Ave) for 4.0 mi.
- Turn LEFT at Rte 36 (Oaklawn Blvd) EB
- Continue along Rte 36 (Oaklawn Blvd) for 1.2 mi.
- Take RIGHT exit for the I-295 NB access ramp

# CHANGEABLE MESSAGE SIGNS\*\*\*\*

PCMS; I-295 NB, MM 1.2

Page 1: ROAD | CLOSED | AHEAD Page 2: FOLLOW | DETOUR

CMS I-95 NB MM 41.9

Page 1: ACCIDENT I-295N | ROAD CLOSED | AT EXIT 3

Page 2: USE | ALTERNATE | ROUTE

CMS I-95 NB MM 46.1

Page 1: ACCIDENT I-295N | ROAD CLOSED | AT EXIT 3

Page 2: DETOUR | USE | I-95 EXIT 54

#### COORDINATING AGENCIES

VDOT TOC – Richmond	Prince George ECC	
Virginia State Police – Division 1	City of Petersburg Communications	
	Center	
Colonial Heights ECC		







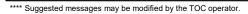


Intersection	Operated By	Control Type*	Operation Type**
US 460 (County Dr) @ Wagner Road	City of Petersburg		
US 460 (County Dr) @ Hickory Hill Road	City of Petersburg		
Rte 144 (Temple Ave) @ I-95 SB Ramp	City of Petersburg		
Rte 144 (Temple Ave) @ Conduit Rd	City of Petersburg		
Rte 144 (Temple Ave) @ Southpark Blvd	City of Petersburg		
Rte 144 (Temple Ave) @ Dimmock Ct	City of Petersburg		
Rte 144 (Temple Ave) @ Puddledock Rd	VDOT	On-Site	U
Rte 144 (Temple Ave) @ River Rd	VDOT	On-site	U
Rte 36 (Oaklawn Blvd) @ Rte 144 (Temple Ave) Off Ramp	VDOT	Remote	С
Rte 36 (Oaklawn Blvd) @ Temple Ave On Ramp/Sisisky Blvd	VDOT	Remote	С
Rte 36 (Oaklawn Blvd) @ Crossing Blvd	VDOT	Remote	С
Rte 36 (Oaklawn Blvd) @ Tri-Cities Blvd	VDOT	Remote	С
Rte 36 (Oaklawn Blvd) @ Jefferson Park Rd	VDOT	Remote	С

<sup>\*</sup> Control Type: Remote or On-Site

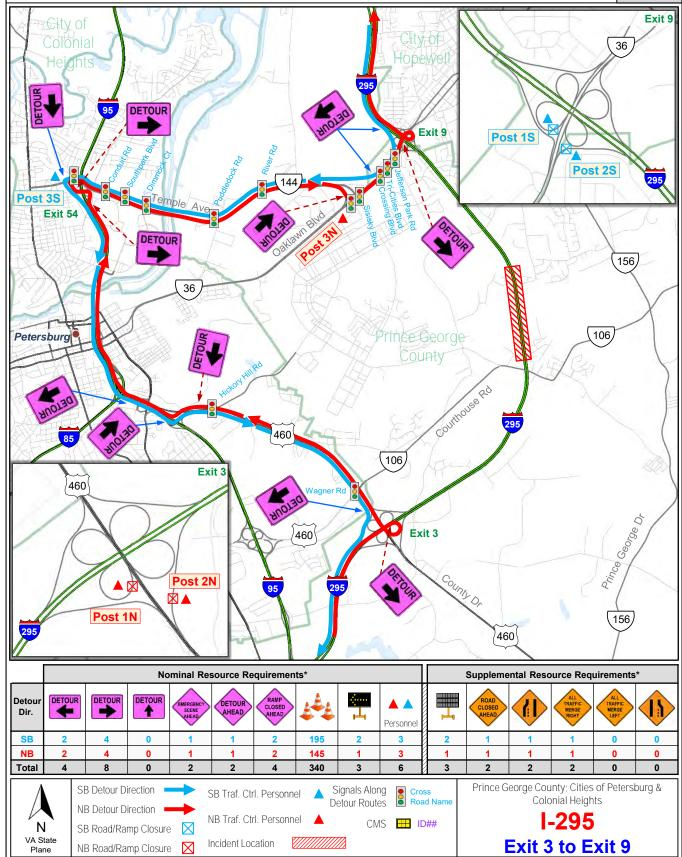






<sup>\*\*</sup> C = Coordinated; U = Uncoordinated; TBC = Time-Base Coordinated

Sheet 3 of 3









## **I-295 SOUTHBOUND**

# TRAFFIC CONTROL POSTS

Post 1S – Close ramp indicated on map

Post 2S - Close ramp indicated on map

Post 3S – Facilitate left-turn traffic from Rte 144 (Temple Ave) SB to Rte 36 (Oaklawn Blvd) EB

## **DETOUR ROUTING INSTRUCTIONS**

- Take Exit 15 to Rte 10 (Hundred Rd) WB
- Continue along Rte 10 (Hundred Rd) WB for 3.7 mi.
- Take RIGHT exit onto I-95 SB access ramp
- Continue along I-95 for 7.1 mi.
- Take Exit 54
- Turn RIGHT onto Rte 144 (Temple Ave) SB
- Continue along Rte144 (Temple Ave) for 4.0 mi.
- Turn LEFT onto Rte 36 (Oaklawn Blvd) EB
- Continue along Rte 36 (Oaklawn Blvd) for 0.9 mi.
- Take RIGHT exit for the I-295 SB access ramp

# **CHANGEABLE MESSAGE SIGNS\*\*\*\***

PCMS; I-295 SB, 1.0 mi. prior to Exit 15 Page 1: ROAD | CLOSED | AHEAD Page 2: FOLLOW | DETOUR

PCMS; I-295 SB, 5.0 mi. prior to Exit 15 Page 1: ACCIDENT | ROAD | CLOSED

Page 2: DETOUR | AHEAD CMS I-295 SB MM 36.1

Page 1: ACCIDENT | ROAD CLOSED | AT EXIT 15

Page 2: USE | ALTERNATE | ROUTE

CMS I-95 SB MM 88.4

Page 1: ACCIDENT I-295S | ROAD CLOSED | AT EXIT

Page 2: USE | ALTERNATE | ROUTE

# **I-295 NORTHBOUND**

## TRAFFIC CONTROL POSTS

Post 1N - Close ramp indicated on map

Post 2N - Close ramp indicated on map

#### **DETOUR ROUTING INSTRUCTIONS**

- Take Exit 9 onto Rte 36 (Oaklawn Blvd) WB
- Continue along Rte 36 (Oaklawn Blvd) for 0.8 mi.
- Take RIGHT exit onto Rte 144 (Temple Ave) NB
- Continue along Rte 144 (Temple Ave) for 3.9 mi.
- Take RIGHT exit onto I-95 NB access ramp
- Continue along I-95 for 6.3 mi.
- Take Exit 61 onto Rte 10 (Hundred Rd) EB
- Continue along Rte 10 (Hundred Rd) for 4.0 mi.
- Take RIGHT exit for the I-295 NB access ramp

#### CHANGEABLE MESSAGE SIGNS\*\*\*\*

PCMS; I-295 NB, 1.0 mi. prior to Exit 9 Page 1: ROAD | CLOSED | AHEAD Page 2: FOLLOW | DETOUR PCMS; I-295 NB, 5.0 mi. prior to Exit 9 Page 1: ACCIDENT | ROAD | CLOSED

Page 2: DETOUR | AHEAD

CMS I-95 NB MM 46.1

Page 1: ACCIDENT I-295N | ROAD CLOSED | AT EXIT 9

Page 2: DETOUR | STRAIGHT | ON I-95

CMS I-95 NB MM 41.9

Page 1: ACCIDENT I-295N | ROAD CLOSED | AT EXIT 9

Page 2: USE | ALTERNATE | ROUTE

# COORDINATING AGENCIES

VDOT TOC – Richmond	Prince George ECC	
Virginia State Police – Division 1	Chesterfield County ECC	
Colonial Heights ECC	City of Hopewell Communications	
	Center	









Intersection	Operated By	Control Type*	Operation Type**
Rte 36 (Oaklawn Blvd) WB @ Jefferspn Park Rd	VDOT	Remote	С
Rte 36 (Oaklawn Blvd) WB @ Tri-Cities Blvd	VDOT	Remote	С
Rte 36 (Oaklawn Blvd) WB @ Crossing Blvd	VDOT	Remote	С
Rte 36 (Oaklawn Blvd) EB @ Rte 144 (Temple Ave) Off-Ramp	VDOT	Remote	С
Rte 36 (Oaklawn Blvd) EB @ Temple Ave On Ramp/Sisisky Blvd	VDOT	Remote	С
Rte 144 (Temple Ave) NB @ River Rd	VDOT	Remote	С
Rte 144 (Temple Ave) WB @ Puddledock Rd	VDOT	Remote	С
Rte 144 (Temple Ave) WB @ Charles H Dimmock Pkwy	City of Petersburg		
Rte 144 (Temple Ave) WB @ Southpark Blvd	City of Petersburg		
Rte 144 (Temple Ave) WB @ Conduit Rd	City of Petersburg		
Rte 144 (Temple Ave) WB @ I-95 SB access ramp	City of Petersburg		
Rte 10 (Hundred Rd) EB @ Old Stage Rd	VDOT	Remote	С
Rte 10 (Hundred Rd) EB @ Rivers Bend Blvd	VDOT	Remote	С
Rte 10 (Hundred Rd) EB @ Bermuda Orchard Ln	VDOT	Remote	С
Rte 10 (Hundred Rd) EB @ Kingston Ave	VDOT	Remote	С

<sup>\*</sup> Control Type: Remote or On-Site










<sup>\*\*</sup> C = Coordinated; U = Uncoordinated; TBC = Time-Base Coordinated

Sheet 3 of 3









# I-95 SOUTHBOUND

# TRAFFIC CONTROL POSTS

Post 1S - Close ramp indicated on map

Post 2S – Close ramp indicated on map and facilitate leftturn traffic from I-95 off-ramp onto US 460 BUS/US 1/US 301 (E Wythe St) EB

Post 3S – Facilitate left-turn traffic from US 460 BUS/US 1/US 301 (E Wythe St) EB onto US 460 BUS/US 301 (S Crater Rd) NB

# DETOUR ROUTING INSTRUCTIONS (From I-95 SB)\*\*\*

- Take 52 to US 460 BUS/US 1(E Wythe St) EB
- Continue along US 460 BUS/US 1(E Wythe St) for 0.3 mi.
- Turn RIGHT onto US 460 BUS/US 301 (S Crater Rd) SB
- Continue along US 460 BUS/US 301 (S Crater Rd) for 1.1 mi.
- Take RIGHT exit for the I-95 SB access ramp

## DETOUR ROUTING INSTRUCTIONS (I-85 NB to I-95 NB)\*\*\*

- Take Exit 63 to US 460 BUS/US 1 (Boydton Plank Rd) EB
- Continue along US 460 BUS/US 1 (Boydton Plank Rd) for 1.2 mi.
- Turn RIGHT onto US 460 BUS/US 1 (E Washington St) EB
- Continue along US 460 BUS/US 1 (E Washington St) for 3.7 mi.
- Turn LEFT onto US 460 BUS/US 301 (S Crater Rd) NR
- Continue along US 460 BUS/US 301 (S Crater Rd) for 0.1 mi.
- Turn LEFT onto US 460 BUS/US 301 (E Washington St) WB
- Continue along US 460 BUS/US 301 (E Washington St) for 0.1 mi.
- Take RIGHT exit for the I-85 NB access ramp

\*\*\*DETOURS OCCUR SIMULTANEOUSLY

#### **I-95 NORTHBOUND**

#### TRAFFIC CONTROL POSTS

Post 1N - Close ramp indicated on map

Post 2N – Facilitate left-turn traffic from US 460 BUS/US 301 (S Crater Rd) NB onto US 460 BUS/US 1/US 301 (E Washington St) WB

Post 3N – Facilitate left-turn traffic from US 460 BUS/US 1/US 301 (E Washington Rd) WB onto US 460 BUS/US 1 (Boydton Plank Rd) SB

Post 4N - Close ramp indicated on map

# **DETOUR ROUTING INSTRUCTIONS (From I-95 NB)\*\*\***

- Take Exit 50B to US 460 BUS/US 301 (S Crater Rd) NB
- Continue along US 460 BUS/US 301 (S Crater Rd) for 1.1 mi.
- Turn LEFT onto US 460 BUS/US 301 (E Washington St) WB
- Continue along US 460 BUS/US 301 (E Washington St) for 0.1 mi.
- Take RIGHT exit for the I-95 NB access ramp

## DETOUR ROUTING INSTRUCTIONS (I-95 SB TO I-85 SB)\*\*\*

- Take 52 to US 460 BUS/US 1 (E Washington St) WB
- Continue along US 460 BUS/US 1 (E Washington St) for 3.4 mi.
- Turn LEFT onto US 460 BUS/US 1 (Boydton Plank Rd) SB
- Continue along US 460 BUS/US 1 (Boydton Plank Rd) for 1.1 mi.
- Take RIGHT exit for the I-85 SB access ramp

\*\*\*DETOURS OCCUR SIMULTANEOUSLY









# **I-95 SOUTHBOUND**

# DETOUR ROUTING INSTRUCTIONS (I-85 NB to I-95 SB)\*\*\*

- Take Exit 63 to US 460 BUS/US 1 (Boydton Plank Rd) EB
- Continue along Boydton Plank Rd for 1.2 mi.
- Turn RIGHT onto US 460 BUS/US 1 (E Washington St) EB
- Continue along E Washington St for 3.7 mi.
- Turn RIGHT onto US 460 BUS/US 301 (S Crater Rd) SB
- Continue along S Crater Rd for 1.1 mi.
- Take RIGHT exit for the I-95 SB access ramp

#### \*\*\*DETOURS OCCUR SIMULTANEOUSLY

#### CHANGEABLE MESSAGE SIGNS\*\*\*\*

PCMS; I-95 SB, 0.5 mi. prior to Exit 52
Page 1: TO I-95 S | USE | US 301 S
Page 2: TO I-85 S | USE | US 301 N
PCMS; I-95 SB, 2.0 mi. prior to Exit 54
Page 1: ACCIDENT | ROAD | CLOSED

Page 2: USE | ALT | ROUTE

PCMS-SB; US 460 BUS (E Wythe St) EB, at the end of the

ramp from I-95 N to E Wythe St

Page 1: TO I-95S | RIGHT AT | US 301

#### **I-95 NORTHBOUND**

# DETOUR ROUTING INSTRUCTIONS (I-95 NB to I-85 SB)\*\*\*

- Take Exit 50B to US 460 BUS/US 301 (S Crater Rd)
   NB
- Continue along S Crater Rd for 1.1 mi.
- Turn LEFT onto US 460 BUS/US 1 (E Washington St)
   WB
- Continue along E Washington St for 3.5 mi.
- Turn LEFT onto US 460 BUS/US 1 (Boydton Plank Rd) SB
- Continue along Boydton Plank Rd for 1.1 mi.
- Take RIGHT exit for the I-85 SB access ramp

#### \*\*\*DETOURS OCCUR SIMULTANEOUSLY

#### CHANGEABLE MESSAGE SIGNS\*\*\*\*

PCMS; I-95 NB, 1.0 mi. prior to Exit 50 Page 1: ROAD | CLOSED | AHEAD Page 2: FOLLOW | DETOUR

CMS I-95 NB MM 46.1

Page 1: ACCIDENT | ROAD CLOSED | AT EXIT 50

Page 2: USE | ALTERNATE | ROUTE PCMS; I-85 NB 1.0 mi. prior to Exit 63 Page 1: I-85 N | CLOSED | AT EX 65 Page 2: TO I-95 | FOLLOW | DETOUR

CMS I-85 NB MM 60.3

Page 1: ACCIDENT | ROAD CLOSED | AT EXIT 65
Page 2: DETOUR TO I-95 | USE EXIT 63A | TO US 1

PCMS-NB1; US 460 BUS (E Washington St) WB, 500 ft.

prior to I-95 NB access ramp

Page 1: SB RAMP | CLOSED | AHEAD Page 2: TO I-85 S | FOLLOW | DETOUR

PCMS-NB2; Rte 36 (E Washington St) WB, 500 ft. east of

Eastover Ave

Page 1: ROAD | CLOSED | AHEAD Page 2: USE RTE | BUS 460 | EAST

## COORDINATING AGENCIES

VDOT TOC – Richmond	Dinwiddie ECC	
Virginia State Police – Division 1		
Petersburg Communications Center		











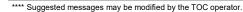
Intersection	Operated By	Control Type*	Operation Type**
US 1/US 460 BUS (W Washington St) @ US 1/US 460 BUS (Boydton Plank Rd)	VDOT	Remote	С
US 1/US 460 BUS (W Washington St) @ Elm St	City of Petersburg		
US 1/US 460 BUS (W Washington St) @ N West St	City of Petersburg		
US 1/US 460 BUS (W Wythe St) @ S West St	City of Petersburg		
US 1/US 460 BUS (W Washington St) @ N South St	City of Petersburg		
US 1/US 460 BUS (W Wythe St) @ S South St	City of Petersburg		
US 1/US 460 BUS (W Washington St) @ N Market St	City of Petersburg		
US 1/US 460 BUS (W Wythe St) @ S Market St	City of Petersburg		
US 1/US 460 BUS (W Washington St) @ N Union St	City of Petersburg		
US 1/US 460 BUS (W Wythe St) @ S Union St	City of Petersburg		
US 1/US 460 BUS (W Washington St) @ US 301 ALT (S Sycamore St)	City of Petersburg		
US 1/US 460 BUS (W Wythe St) @ US 301 ALT (S Sycamore St)	City of Petersburg		
US 1/US 460 BUS (E Washington St) @ US 1 (N Adams St)	City of Petersburg		
US 1/US 460 BUS (E Wythe St) @ US 1 (S Adams St)	City of Petersburg		
US 1/US 460 BUS (E Washington St) @ N Jefferson St	City of Petersburg		
US 1/US 460 BUS (E Wythe St) @ S Jefferson St	City of Petersburg		
US 301/US 460 BUS (E Wythe St) @ I-95 SB off-ramp	City of Petersburg		
US 301 (E Washington St) @ US 301/US 460 BUS (N Crater Rd)	City of Petersburg		
US 301/US 460 BUS (E Wythe St) @ US 301/US 460 BUS (S Crater Rd)	City of Petersburg		
US 301/US 460 BUS (S Crater Rd) @ Windham St	City of Petersburg		

<sup>\*</sup> Control Type: Remote or On-Site

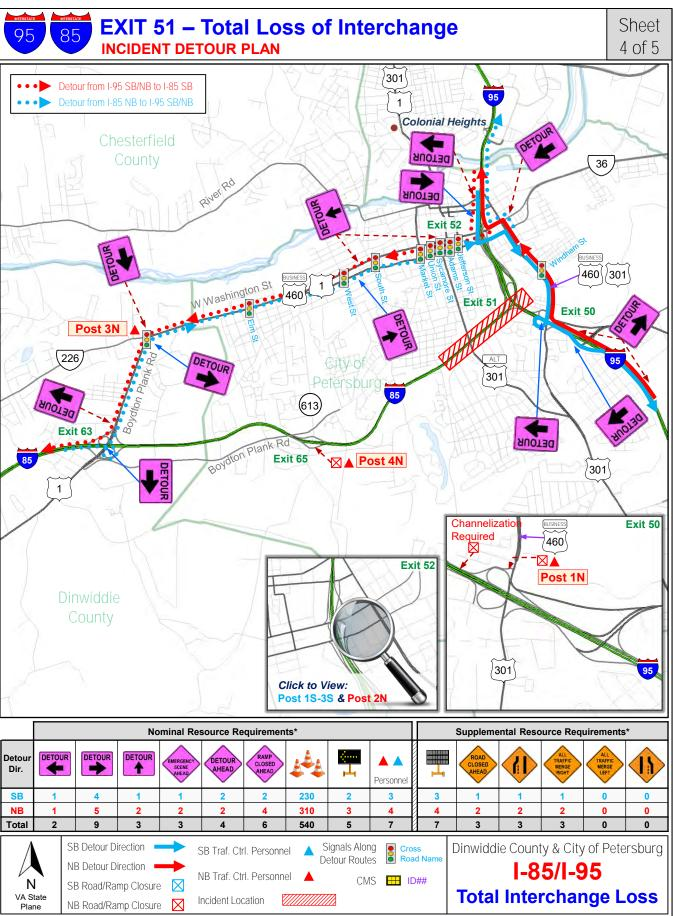








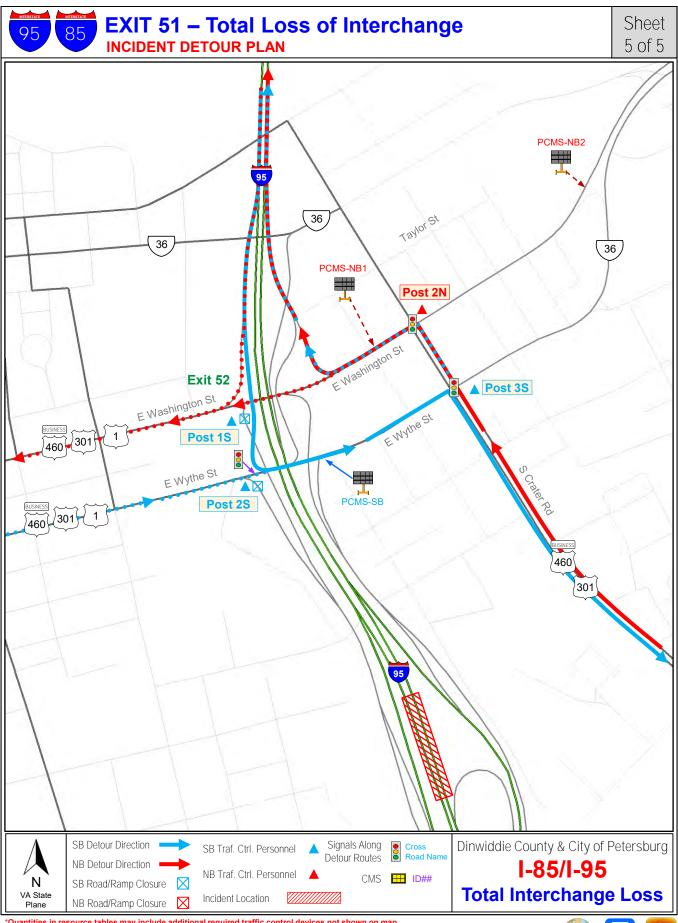
<sup>\*\*</sup> C = Coordinated; U = Uncoordinated; TBC = Time-Base Coordinated

















# **I-95 SOUTHBOUND** TRAFFIC CONTROL POSTS Post 1S - Close ramp indicated on map Post 2S - Close ramp indicated on map

# **I-95 NORTHBOUND**

# TRAFFIC CONTROL POSTS

- Post 1N Close ramp indicated on map
- Post 2N Facilitate left-turn traffic from the I-95 NB off-ramp onto US 301 (Skippers Rd) NB
- Post 3N Facilitate left-turn traffic from US 301 (Skippers Rd) NB onto US 58 Bypass (W Atlantic St) WB
- Post 4N Facilitate left-turn traffic from US 58 Bypass (W Atlantic St) WB onto US 58 (W Atlantic St) WB

#### **DETOUR ROUTING INSTRUCTIONS**

- Take Exit 11 to US 58 (W Atlantic St) EB
- Continue along US 58 (W Atlantic St) for 0.4 mi.
- Turn RIGHT onto US 58 Bypass (W Atlantic St) EB
- Continue along US 58 Bypass (W Atlantic St) for 0.7
- Turn RIGHT onto US 301 (S Main St) SB
- Continue along US 301 (S Main St) for 2.2 mi.
- Take RIGHT exit for the I-95 SB access ramp

# **DETOUR ROUTING INSTRUCTIONS**

- Take Exit 8 to US 301 (Skippers Rd) NB
- Continue along US 301 (Skippers Rd) for 2.2 mi.
- Turn LEFT onto US 58 Bypass (W Atlantic St) WB
- Continue along US 58 Bypass (W Atlantic St) for 0.7
- Turn LEFT onto US 58 (W Atlantic St) WB
- Continue along US 58 (W Atlantic St) for 0.2 mi.
- Take RIGHT exit for the I-95 NB access ramp

# CHANGEABLE MESSAGE SIGNS\*\*\*\*

PCMS; I-95 SB, 1.0 mi. prior to Exit 11 Page 1: ROAD | CLOSED | AHEAD Page 2: FOLLOW | DETOUR PCMS; I-95 SB, 2.0 mi. prior to Exit 13 Page 1: ACCIDENT | ROAD | CLOSED

Page 2: USE | ALT | ROUTE

# CHANGEABLE MESSAGE SIGNS\*\*\*\*

PCMS; I-95 NB, 1.0 mi. prior to Exit 8 Page 1: ROAD | CLOSED | AHEAD Page 2: FOLLOW | DETOUR

PCMS; I-95 NB, 3.0 mi. prior to Exit 4 Page 1: ACCIDENT | ROAD | CLOSED

Page 2: USE | ALT | ROUTE

## COORDINATING AGENCIES

VDOT TOC – Richmond	Greenville County ECC	
VDOT TOC – Hampton Roads	City of Emporia Police Department	
Virginia State Police – Division 5		

Intersection	Operated By	Control Type*	Operation Type**
US 301 (Skippers Rd) @ Laurel St	City of Emporia		
US 301 (Skippers Rd) @ Rte 611 (Brunswick Ave)	City of Emporia		
US 301 (Skippers Rd) @ Battery Ave	City of Emporia		
US 301 (Skippers Rd) @ West End Blvd	City of Emporia		
US 301 (Skippers Rd) @ US 58 Bypass (E Atlantic St)	City of Emporia		
US 58 Bypass (E Atlantic St) @ Belfield Dr	City of Emporia		
US 58 Bypass (E Atlantic St) @ US 58 (W Atlantic St)	VDOT		

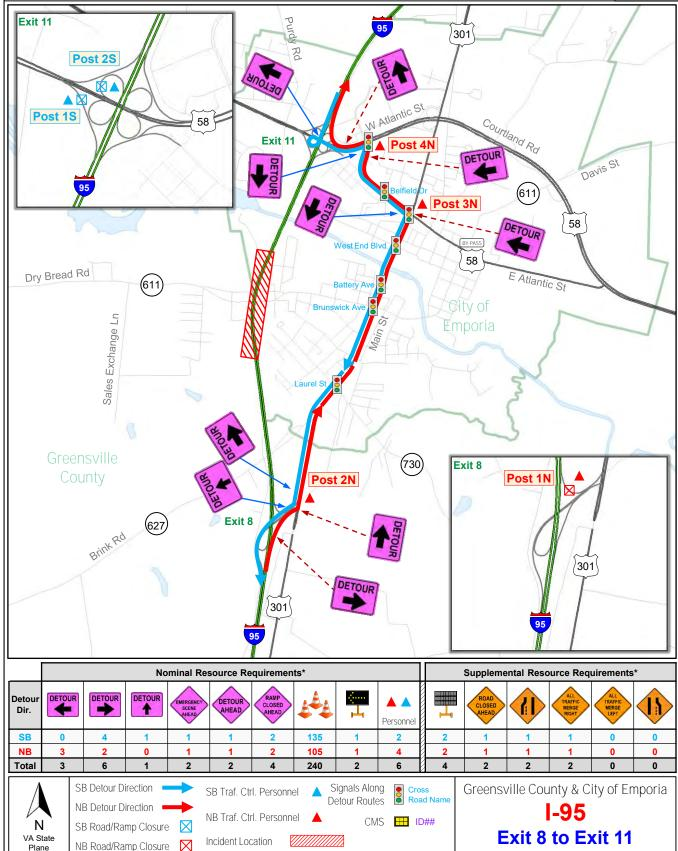
<sup>\*</sup> Control Type: Remote or On-Site







<sup>\*\*</sup> C = Coordinated; U = Uncoordinated; TBC = Time-Base Coordinated









# **I-95 SOUTHBOUND**

# TRAFFIC CONTROL POSTS

Post 1S – Close ramp indicated on map and facilitate leftturn traffic from I-95 SB off-ramp onto Rte 614 (Otterdam Rd) EB

# **DETOUR ROUTING INSTRUCTIONS**

- Take Exit 13 to Rte 614 (Otterdam Rd) EB
- Continue along Rte 614 (Otterdam Rd) for 0.3 mi.
- Turn RIGHT onto US 301 (Sussex Dr) SB
- Continue along US 301 (Sussex Dr) for 2.0 mi.
- Take RIGHT exit for US 58 (W Atlantic St) WB
- Continue along US 58 (W Atlantic St) for 0.7 mi.
- Take RIGHT exit for the I-95 SB access ramp

# **CHANGEABLE MESSAGE SIGNS\*\*\*\***

PCMS; I-95 SB, 1.0 mi. prior to Exit 13 Page 1: ROAD | CLOSED | AHEAD Page 2: FOLLOW | DETOUR

PCMS; I-95 SB, 1.0 mi. prior to Exit 17
Page 1: ACCIDENT | ROAD | CLOSED

Page 2: USE | ALT | ROUTE

#### I-95 NORTHBOUND

TRAFFIC CONTROL POSTS

Post 1N – Close ramp indicated on map

Post 2N – Close ramp indicated on map

Post 3N – Facilitate left-turn traffic from US 58 (W Atlantic St) EB off-ramp onto US 301 (N Main St) NB

Post 4N – Facilitate left-turn traffic from US 301 (Sussex St) NB onto Rte 614 (Otterdam Rd) WB

#### **DETOUR ROUTING INSTRUCTIONS**

- Take Exit 11 to US 58 (W Atlantic St) EB
- Continue along US 58 (W Atlantic St) for 0.5 mi.
- Take RIGHT exit for US 301 (N Main St) NB
- Continue along US 301 (N Main St) for 2.2 mi.
- Turn LEFT onto Otterdam Rd WB
- Continue along Otterdam Rd for 0.1 mi.
- Turn RIGHT onto the I-95 NB access ramp

## CHANGEABLE MESSAGE SIGNS\*\*\*\*

PCMS; I-95 NB, 1.0 mi. prior to Exit 11
Page 1: ROAD | CLOSED | AHEAD
Page 2: FOLLOW | DETOUR
PCMS; I-95 NB, 2.0 mi. prior to Exit 8

Page 1: ACCIDENT | ROAD | CLOSED

Page 2: USE | ALT | ROUTE

#### **COORDINATING AGENCIES**

VDOT TOC – Richmond	Greenville County ECC	
VDOT TOC – Hampton Roads	City of Emporia Police Department	
Virginia State Police – Division 5		

	Intersection	Operated By	Control Type*	Operation Type**
	US 58 (W Atlantic St) @ US 58 Bypass (W Atlantic St)	VDOT		
	US 301 (N Main St) @ Commonwealth Blvd			
l	US 301 (N Main St) @ Rte 614 (Otterdam Rd)	VDOT		

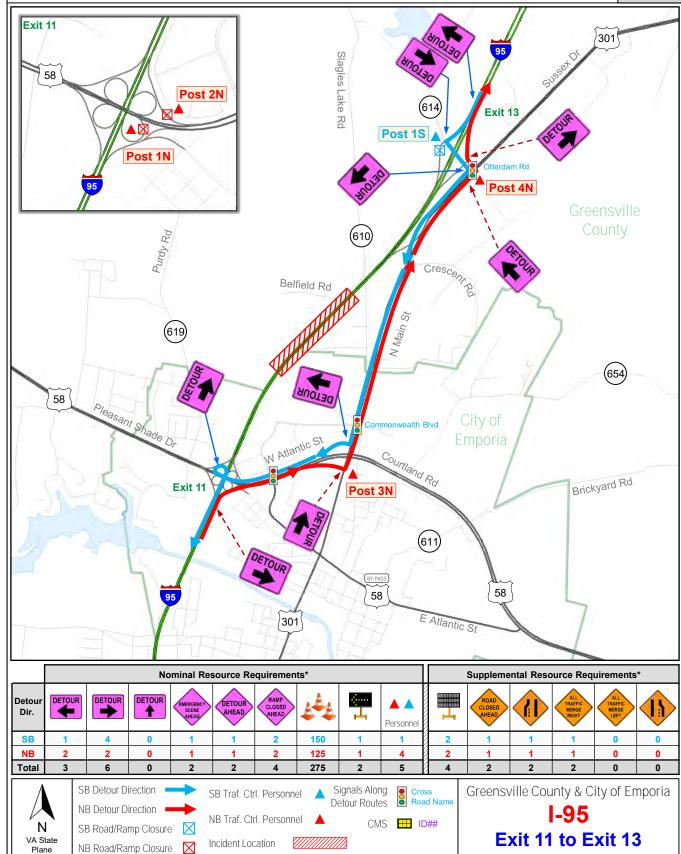
<sup>\*</sup> Control Type: Remote or On-Site







<sup>\*\*</sup> C = Coordinated; U = Uncoordinated; TBC = Time-Base Coordinated









Sheet 1 of 2

I-95 SOUTHBOUND	I-95 NORTHBOUND
TRAFFIC CONTROL POSTS  Post 1S – Close ramp indicated on map and facilitate left-turn traffic from I-95 SB off-ramp onto Rte 614 (Otterdam Rd) EB	TRAFFIC CONTROL POSTS  NONE
<ul> <li>DETOUR ROUTING INSTRUCTIONS</li> <li>Take Exit 13 to Rte 614 (Otterdam Rd) EB</li> <li>Continue along Rte 614 (Otterdam Rd) for 0.3 mi.</li> <li>Turn RIGHT onto US 301 (Sussex Dr) SB</li> <li>Continue along US 301 (Sussex Dr) for 2.0 mi.</li> <li>Take RIGHT exit for US 58 (W Atlantic St) WB</li> <li>Continue along US 58 (W Atlantic St) for 0.7 mi.</li> <li>Take RIGHT exit for the I-95 SB access ramp</li> </ul>	DETOUR ROUTING INSTRUCTIONS  None
CHANGEABLE MESSAGE SIGNS****  PCMS; I-95 SB, 1.0 mi. prior to Exit 13  Page 1: ROAD   CLOSED   AHEAD  Page 2: FOLLOW   DETOUR  PCMS; I-95 SB, 1.0 mi. prior to Exit 17  Page 1: ACCIDENT   ROAD   CLOSED  Page 2: USE   ALT   ROUTE	CHANGEABLE MESSAGE SIGNS**** NONE

# **COORDINATING AGENCIES**

VDOT TOC – Richmond	Greenville County ECC	
VDOT TOC – Hampton Roads	City of Emporia Police Department	
Virginia State Police – Division 5		

Intersection	Operated By	Control Type*	Operation Type**
US 58 (W Atlantic St) @ US 58 Bypass (W Atlantic St)	VDOT		
US 301 (N Main St) @ Commonwealth Blvd			
US 301 (N Main St) @ Rte 614 (Otterdam Rd)	VDOT		

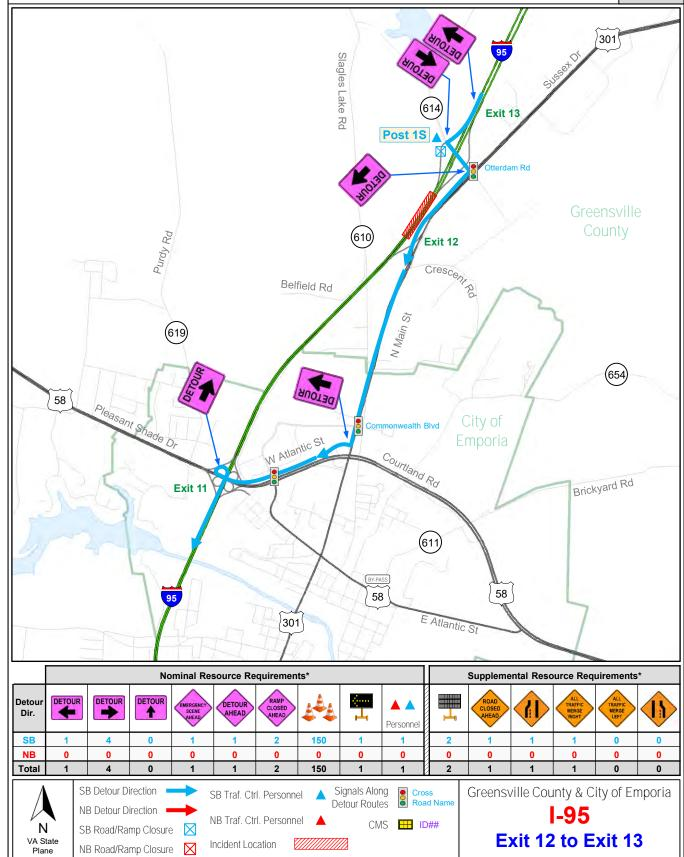
<sup>\*</sup> Control Type: Remote or On-Site







<sup>\*\*</sup> C = Coordinated; U = Uncoordinated; TBC = Time-Base Coordinated









# **I-66 EASTBOUND**

# TRAFFIC CONTROL POSTS

Post 1E - Close ramp indicated on map

Post 2E - Close ramp indicated on map

Post 3E - Close ramp indicated on map

Post 4E – Close ramp indicated on map

Post 5E - Close ramp indicated on map

Post 6E – Facilitate left-turn traffic from Rte 7 (Leesburg Pk) EB onto US 29 (Washington St) NB

Post 7E – Facilitate left-turn traffic from N Sycamore St SB onto the ramp to I-66 EB

# DETOUR ROUTING INSTRUCTIONS (To I-66 EB)\*\*\*

- Take Exit 66 to Rte 7 (Leesburg Pk) EB
- Continue along Rte 7 (Leesburg Pk) for 1.6 mi.
- Note that Rte 7 (Leesburg Pk) becomes Rte 7 (Broad St) in City of Falls Church
- Turn LEFT onto US 29 (Washington St) NB
- Continue along US 29 (Washington St) for 0.4 mi.
- Note that US 29 (Washington St) becomes US 29 (Lee Hwy) outside City of Falls Church limits
- Turn RIGHT onto Rte 237 (Washington Blvd) EB
- Continue along Rte 237 (Washington Blvd) for 0.1 mi.
- Turn RIGHT onto N Sycamore St SB
- Continue along N Sycamore St for 0.2 mi.
- Take LEFT exit for the I-66 EB access ramp

#### DETOUR ROUTING INSTRUCTIONS (From Rte 267 EB)\*\*\*

- Take Exit 18 to I-495 SB
- Continue along I-495 SB for 1.0 mi.
- Take Exit 47B to Rte 7 (Leesburg Pk) EB
- Continue along Rte 7 (Leesburg Pk) for 3.2 mi.
- Note that Rte 7 (Leesburg Pk) becomes Rte 7 (Broad St) in City of Falls Church
- Turn LEFT onto US 29 (Washington St) NB
- Continue along US 29 (Washington St) for 0.4 mi.
- Note that US 29 (Washington St) becomes US 29 (Lee Hwy) outside City of Falls Church limits
- Turn RIGHT onto Rte 237 (Washington Blvd) EB
- Continue along Rte 237 (Washington Blvd) for 0.1 mi.
- Turn RIGHT onto N Sycamore St SB
- Continue along N Sycamore St for 0.2 mi.
- · Take LEFT exit for the I-66 EB access ramp

# **I-66 WESTBOUND**

TRAFFIC CONTROL POSTS

Post 1W - Close ramp indicated on map

Post 2W – Facilitate left-turn traffic from N Sycamore St NB onto Rte 237 (Washington Blvd) WB

Post 3W – Facilitate left-turn traffic from Rte 237 (Washington Blvd) WB onto US 29 (Lee Hwy) WB

# DETOUR ROUTING INSTRUCTIONS (To I-66 WB)\*\*\*

- Take Exit 69 to N Sycamore St NB
- Turn RIGHT onto N Sycamore St NB
- Continue along N Sycamore St for 0.1 mi.
- Turn LEFT onto Rte 237 (Washington Blvd) WB
- Continue along Rte 237 (Washington Blvd) for 0.1 mi.
- Turn LEFT onto US 29 (Lee Hwy) WB
- Continue along US 29 (Lee Hwy) for 0.7 mi.
- Note that US 29 (Lee Hwy) becomes US 29 (Washington St) in City of Falls Church
- Turn RIGHT onto Rte 7 (Broad St) WB
- Continue along Rte 7 (Broad St) for 1.8 mi.
- Note that Rte 7 (Broad St) becomes Rte 7 (Leesburg Pk) outside City of Falls Church limits
- Take RIGHT exit for the I-66 WB access ramp

#### DETOUR ROUTING INSTRUCTIONS (To Rte 267 WB)\*\*\*

- Take Exit 69 to N Sycamore St NB
- Turn RIGHT onto N Sycamore St NB
- Continue along N Sycamore St for 0.1 mi.
- Turn LEFT onto Rte 237 (Washington Blvd) WB
- Continue along Rte 237 (Washington Blvd) for 0.1 mi
- Turn LEFT onto US 29 (Lee Hwy) WB
- Continue along US 29 (Lee Hwy) for 0.7 mi.
- Note that US 29 (Lee Hwy) becomes US 29 (Washington St) in City of Falls Church
- Turn RIGHT onto Rte 7 (Broad St) WB
- Continue along Rte 7 (Broad St) for 3.1 mi.
- Note that Rte 7 (Broad St) becomes Rte 7 (Leesburg Pk) outside City of Falls Church limits
- Take RIGHT exit for the I-495 NB access ramp
- Continue along I-495 NB for 1.1 mi.
- Take RIGHT exit for the Rte 267 (Dulles Toll Rd) access ramp

\*\*\*DETOURS OCCUR SIMULTANEOUSLY

\*\*\*DETOURS OCCUR SIMULTANEOUSLY









# **I-66 EASTBOUND**

# CHANGEABLE MESSAGE SIGNS\*\*\*\*

DMS 280; I-66 EB at MM 66.5

Page 1: I-66 EAST | CLOSED AHEAD | FOLLOW

**DETOUR** 

DMS 230; DMS 1780; DMS 1770; DMS1980; DMS 1460;

DMS 1470; DMS 1480; DMS 1970; DMS 2020; DMS 2030;

DMS 180

Page 1: I-66 EAST | CLOSED AT EXIT 66 | USE ALT

**ROUTE** 

PCMS; Rte 267 (Dulles Toll Rd) EB 1.0 mi. prior to Exit 18

Page 1: I-66 E | CLOSED | AHEAD

Page 2: FOLLOW | DETOUR

PCMS; Rte 267 (Dulles Toll Rd) EB 4.0 mi. prior to Exit 18

Page 1: I-66 E | CLOSED | AT EX 66

Page 2: USE | ALT | ROUTE

#### **I-66 WESTBOUND**

CHANGEABLE MESSAGE SIGNS\*\*\*\*

DMS 430; I-66 WB at MM 69.9

Page 1: I-66 WEST | CLOSED AHEAD | FOLLOW

**DETOUR** 

DMS 420; DMS 450; DMS 350; DMS 360; DMS 370; DMS

380; DMS 390; DMS 1580; DMS 1590; DMS 1390

Page 1: I-66 WEST | CLOSED AT EXIT 69 | USE ALT

**ROUTE** 

PCMS-WB; Rte 7 (Leesburg Pk) WB 0.25 mi. prior to Exit 66

Page 1: I-66 W | EXIT | RIGHT

Page 2: RTE 267 | STRAIGHT | AHEAD

# **COORDINATING AGENCIES**

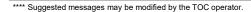
Arlington County Police	DDOT TMC	US Park Police - GWMP
Arlington County TMC	McConnell PSTOC	Virginia State Police - Area Office 45
City of Falls Church Police	Metropolitan Police Department	











Intersection	Operated By	Control Type*	Operation Type**
Rte 7 (Leesburg Pk) @ Lisle Ave	VDOT	Remote	TBC
Rte 7 (Leesburg Pk) @ George C Marshall Dr	VDOT	Remote	TBC
Rte 7 (Leesburg Pk) @ Evans Ct	VDOT	Remote	
Rte 7 (Leesburg Pk) @ Pimmit Dr	VDOT	Remote	TBC
Rte 7 (Leesburg Pk) @ Idylwood Rd	VDOT	Remote	TBC
Rte 7 (Leesburg Pk) @ I-66 Exit Ramp	VDOT	Remote	TBC
Rte 7 (Broad St) @ Shreve Rd	VDOT	Remote	TBC
Rte 7 (Broad St) @ Birch St	City of Falls Church	On-Site	С
Rte 7 (Broad St) @ West St	City of Falls Church	On-Site	С
Rte 7 (Broad St) @ Spring St	City of Falls Church	On-Site	С
Rte 7 (Broad St) @ Lee St	City of Falls Church	On-Site	С
Rte 7 (Broad St) @ Virginia Ave	City of Falls Church	On-Site	С
Rte 7 (Broad St) @ Annandale Rd	City of Falls Church	On-Site	С
Rte 7 (Broad St) @ Little Falls St	City of Falls Church	On-Site	С
Rte 7 (Broad St) @ Maple Ave	City of Falls Church	On-Site	С
Rte 7 (Broad St) @ US 29 (Washington St)	City of Falls Church	On-Site	С
US 29 (Washington St) @ Park Ave	City of Falls Church	On-Site	С
US 29 (Washington St) @ Columbia St	City of Falls Church	On-Site	С
US 29 (Washington St) @ Gresham PI	City of Falls Church	On-Site	С
US 29 (Lee Hwy) @ Fairfax Dr			
US 29 (Lee Hwy) @ Rte 237 (Washington Blvd)			
Rte 237 (Washington Blvd) @ N Sycamore St			
N Sycamore St @ I-66 Exit Ramp			
N Sycamore St @ 19th St			

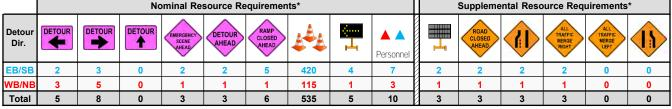
<sup>\*</sup> Control Type: Remote or On-Site







<sup>\*\*</sup> C = Coordinated; U = Uncoordinated; TBC = Time-Base Coordinated





EB Detour Direction

WB Detour Direction

EB Road/Ramp Closure

WB Road/Ramp Closure



Incident Location



CMS



**Ⅲ** ID##

Arlington & Fairfax Counties, City of Falls Church

Exit 66 to Exit 69









# **I-66 EASTBOUND**

# **I-66 WESTBOUND**

# TRAFFIC CONTROL POSTS

# TRAFFIC CONTROL POSTS

Post 1E – Close ramp indicated on map Post 2E - Close ramp indicated on map Post 3E - Close ramp indicated on map Post 4E - Close ramp indicated on map

Post 1W – Close ramp indicated on map Post 2W - Close ramp indicated on map

## **DETOUR ROUTING INSTRUCTIONS**

## **DETOUR ROUTING INSTRUCTIONS**

Take Exit 64B to I-495 NB

Take Exit 67 to Rte 267 (Dulles Toll Rd) NB

Continue along I-495 for 2.2 mi.

- Continue along Rte 267 (Dulles Toll Rd) for 2.1 mi.
- Take Exit 46B to Rte 123 (Dolley Madison Blvd) NB
- Take Exit 19A to Rte 123 (Dolley Madison Blvd) SB
- Continue along Rte 123 (Dolley Madison Blvd) for 0.5
- Continue along Rte 123 (Dolley Madison Blvd) for 0.9
- Take RIGHT exit for the Rte 267 (Dulles Toll Rd) SB access ramp
- Take RIGHT exit for the I-495 SB access ramp
- Continue along Rte 267 (Dulles Toll Rd) for 1.9 mi.
- Continue along I-495 for 1.9 mi.

Continue STRAIGHT onto I-66 EB

Take RIGHT exit for the I-66 WB access ramp

# **CHANGEABLE MESSAGE SIGNS\*\*\*\***

# CHANGEABLE MESSAGE SIGNS\*\*\*\*

DMS 230; I-66 EB at MM 63.9

PCMS; I-66 WB 1.0 mi. prior to Exit 67 Page 1: I-66 W | CLOSED | AHEAD

Page 1: I-66 EAST | CLOSED AHEAD | FOLLOW **DETOUR** 

Page 2: FOLLOW | DETOUR

DMS 450; DMS 490; DMS 1980; DMS 480; DMS 1960; DMS 350; DMS 360; DMS 370; DMS 380; DMS 390; DMS

DMS 1460; DMS 160; DMS 1850; DMS 140; DMS 1860;

DMS 180; DMS 1540; DMS 1490; DMS 1480; DMS 1470;

Page 1: I-66 EAST | CLOSED AT EXIT 64 | USE ALT

1580; DMS 1590; DMS 1390; DMS 450

**DMS 120** 

Page 1: I-66 WEST | CLOSED AT EXIT 67 | USE ALT **ROUTE** 

ROUTE

# COORDINATING AGENCIES

McConnell PSTOC	
Virginia State Police - Area Office 45	

Intersection	Operated By	Control Type*	Operation Type**
Rte 123 (Dolley Madison Blvd) @ Old Meadow Rd	VDOT	Remote	
Rte 123 (Dolley Madison Blvd) @ Colshire Dr	VDOT	Remote	
Rte 123 (Dolley Madison Blvd) @ Anderson Rd	VDOT	Remote	

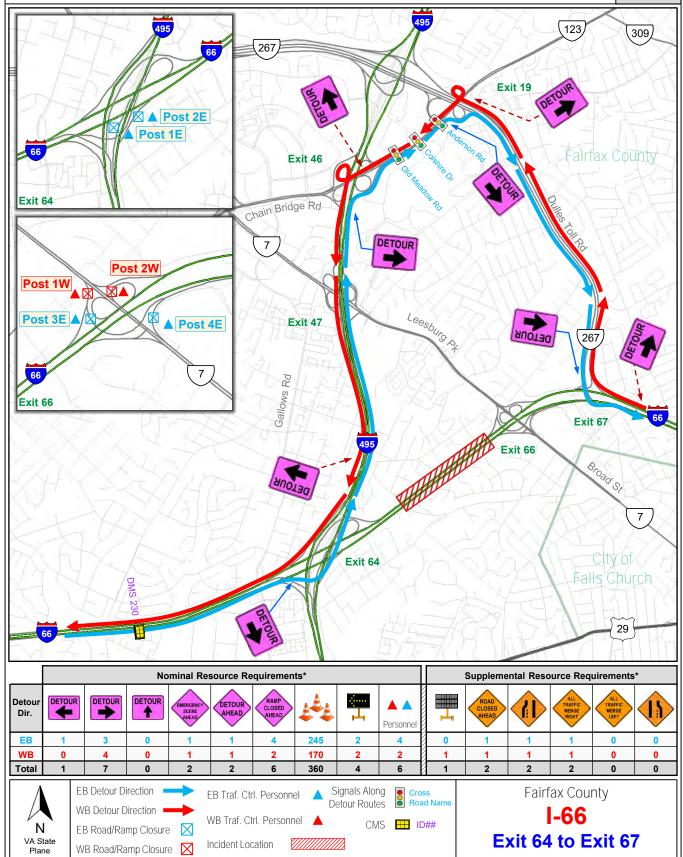
<sup>\*</sup> Control Type: Remote or On-Site







<sup>\*\*</sup> C = Coordinated; U = Uncoordinated; TBC = Time-Base Coordinated









# **I-66 EASTBOUND**

# TRAFFIC CONTROL POSTS

Post 1E – Close ramp indicated on map

#### **DETOUR ROUTING INSTRUCTIONS**

- Take Exit 64B to I-495 (Capital Beltway) NB
- Continue along I-495 (Capital Beltway) for 1.2 mi.
- Take Exit 47B towards Rte 7 (Leesburg Pk) EB
- Continue along Rte 7 (Leesburg Pk) for 1.1 mi.
- Take RIGHT exit for I-66 EB access ramp

#### CHANGEABLE MESSAGE SIGNS\*\*\*\*

DMS 230; I-66 EB at MM 63.9

Page 1: I-66 EAST | CLOSED AHEAD | FOLLOW DETOUR

DMS TBD7; DMS 1480; DMS 1470; DMS 1540; DMS 1490; DMS 1480; DMS 1470; DMS 1460; DMS 160; DMS 1850; DMS 140; DMS 1860; DMS 120

Page 1: I-66 EAST | CLOSED AT EXIT 64 | USE ALT ROUTE

# **I-66 WESTBOUND**

TRAFFIC CONTROL POSTS

Post 1W – Close ramp indicated on map Post 2W – Close ramp indicated on map

#### **DETOUR ROUTING INSTRUCTIONS**

- Take Exit 66B to Rte 7 (Leesburg Pk) WB
- Continue along Rte 7 (Leesburg Pk) for 1.4 mi.
- Take RIGHT Exit for I-495 (Capital Beltway) SB
- Continue along I-495 (Capital Beltway) for 1.4 mi.
- Take Exit 49 for I-66 WB access ramp

#### CHANGEABLE MESSAGE SIGNS\*\*\*\*

PCMS; I-66 WB, 1.0 mi prior to Exit 66
Page 1: I-66 W | CLOSED | AHEAD
Page 2: FOLLOW | DETOUR

DMS 430; DMS TBD8; DMS 490; DMS 1980; DMS 480; DMS 1960; DMS 350; DMS 360; DMS 370; DMS 380; DMS

390; DMS 1580; DMS 1590; DMS 1390; DMS 450
Page 1: I-66 WEST | CLOSED AT EXIT 66 | USE ALT ROUTE

#### **COORDINATING AGENCIES**

McConnell PSTOC	
Virginia State Police - Area Office 9	

Intersection	Operated By	Control Type*	Operation Type**
Rte 7 (Leesburg Pk) @ Lisle Ave	VDOT	Remote	TBC
Rte 7 (Leesburg Pk) @ George Marshall Dr	VDOT	Remote	TBC
Rte 7 (Leesburg Pk) @ Patterson Dr	VDOT	Remote	TBC
Rte 7 (Leesburg Pk) @ Pimmit Dr	VDOT	Remote	TBC
Rte 7 (Leesburg Pk) @ Idylwood Rd	VDOT	Remote	TBC
Rte 7 I-66 EB Ramp @ I-66 EB	VDOT	Remote	TBC

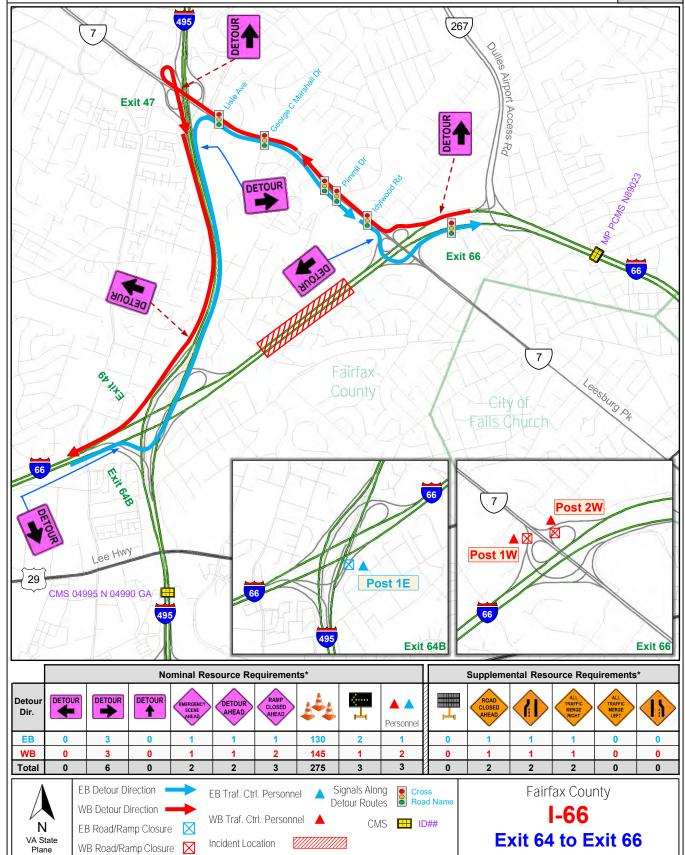
<sup>\*</sup> Control Type: Remote or On-Site







<sup>\*\*</sup> C = Coordinated; U = Uncoordinated; TBC = Time-Base Coordinated









# TRAFFIC CONTROL POSTS

Post 1E – Close ramp indicated on map

Post 2E - Close ramp indicated on map

Post 3E – Facilitate left-turn traffic from Rte 243 (Nutley St) SB onto US 29 (Lee Hwy) EB

Post 4E – Facilitate left-turn traffic from Rte 650 (Gallows Rd) SB onto US 50 (Arlington Blvd) EB

# **DETOUR ROUTING INSTRUCTIONS**

- Take Exit 62 to Rte 243 (Nutley St) SB
- Continue along Rte 243 (Nutley St) for 0.3 mi.
- Turn LEFT onto US 29 (Lee Hwy) EB
- Continue along US 29 (Lee Hwy) for 2.0 mi.
- Turn RIGHT onto Rte 650 (Gallows Rd) SB
- Continue along Rte 650 (Gallows Rd) for 0.6 mi.
- Turn LEFT onto US 50 (Arlington Blvd) EB
- Continue along US 50 (Arlington Blvd) for 0.4 mi.
- Take RIGHT exit towards I-495 (Capital Beltway) NB
- Continue along I-495 (Capital Beltway) for 0.8 mi.
- Take exit 49B for the I-66 EB access ramp

#### CHANGEABLE MESSAGE SIGNS\*\*\*\*

DMS-180; I-66 EB at MM 60.1

Page 1: I-66 EAST | CLOSED AHEAD | FOLLOW DETOUR

DMS 160; DMS TBD8; DMS 1540; DMS 1850; DMS 1860; DMS 140; DMS 120; DMS 1920; DMS 1910; DMS 80; DMS

1360; DMS 50; DMS 2120

Page 1: I-66 EAST | CLOSED AT EXIT 62 | USE ALT ROUTE

# **I-66 WESTBOUND**

TRAFFIC CONTROL POSTS

Post 1W - Close ramp indicated on map

Post 2W - Close ramp indicated on map

Post 3W – Facilitate left-turn traffic from Rte 650 (Gallows Rd) NB onto US 29 (Lee Hwy) WB

#### **DETOUR ROUTING INSTRUCTIONS**

- From I-66 WB, take Exit 64 to I-495 (Capital Beltway) SB
- Continue along I-495 (Capital Beltway) SB for 0.9 mi.
- From I-495 NB/SB, take Exit 50A towards US 50 (Arlington Blvd) WB
- Take immediate RIGHT onto Rte 650 (Gallows Rd) NB
- Continue along Rte 650 (Gallows Rd) for 0.6 mi.
- Turn LEFT onto US 29 (Lee Hwy) WB
- Continue along US 29 (Lee Hwy ) for 2.0 mi.
- Turn RIGHT onto Rte 243 (Nutley St) NB
- Continue along Rte 243 (Nutley St) for 0.5 mi.
- Take RIGHT exit for the I-66 WB access ramp

#### CHANGEABLE MESSAGE SIGNS\*\*\*\*

PCMS; I-66 WB, 1.0 mi. prior to Exit 64

Page 1: I-66 W | CLOSED | AHEAD

Page 2: FOLLOW | DETOUR

DMS 430; DMS 1540; DMS 1490; DMS 1480; DMS 1470; DMS 1460; DMS 350; DMS 360; DMS 370; DMS 380; DMS

390; DMS 1580; DMS 1590; DMS 1390; DMS 450

Page 1: I-66 WEST | CLOSED AT EXIT 64 | USE ALT ROUTE

McConnell PSTOC	
Virginia State Police - Area Office 9	









Intersection	Operated By	Control Type*	Operation Type**
Rte 234 (Nutley St) @ Saintsbury Dr			
Rte 234 (Nutley St) @ Hermosa Dr	VDOT	Remote	TBC
Rte 234 (Nutley St) @ US 29 (Lee Hwy)	VDOT	Remote	TBC
US 29 (Lee Hwy) @ Hunter Rd	VDOT	Remote	TBC
US 29 (Lee Hwy) @ Mainstone Dr	VDOT	Remote	TBC
US 29 (Lee Hwy) @ Cedars Rd	VDOT	Remote	
US 29 (Lee Hwy) @ Royal Worcester Ln	VDOT	Remote	
US 29 (Lee Hwy) @ Cedar Ln	VDOT	Remote	TBC
US 29 (Lee Hwy) @ Rte 699 (Prosperity Ave)	VDOT	Remote	TBC
US 29 (Lee Hwy) @ Hilltop Rd	VDOT	Remote	TBC
US 29 (Lee Hwy) @ Merrilee Dr	VDOT	Remote	TBC
US 29 (Lee Hwy) @ Rte 650 (Gallows Rd)	VDOT	Remote	TBC

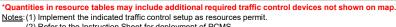
<sup>\*</sup> Control Type: Remote or On-Site







<sup>\*\*</sup> C = Coordinated; U = Uncoordinated; TBC = Time-Base Coordinated



Incident Location



Exit 62 to Exit 64





Ν

VA State

Plane

EB Road/Ramp Closure

WB Road/Ramp Closure

Sheet 1 of 2

# I-66 EASTBOUND

TRAFFIC CONTROL POSTS

# Post 1E – Close ramp indicated on map

Post 2E - Close ramp indicated on map

#### **DETOUR ROUTING INSTRUCTIONS**

- Take Exit 60 towards Rte 123 (Chain Bridge Rd)
- Continue along CD lane for 0.5 mi.
- Take RIGHT exit for onto Rte 123 (Chain Bridge Rd)
- Continue along onto Rte 123 (Chain Bridge Rd) for
- Turn RIGHT onto Rte 243 (Nutley St) SB
- Continue along Rte 243 (Nutley St) for 1.2 mi.
- Take RIGHT exit for the I-66 EB access ramp

#### CHANGEABLE MESSAGE SIGNS\*\*\*\*

DMS 160; I-66 EB at MM 59

Page 1: I-66 EAST | CLOSED AHEAD | FOLLOW **DETOUR** 

DMS 140; DMS 1850; DMS 1860; DMS 140; DMS 120; DMS 1920; DMS 1910; DMS 80; DMS 1360; DMS 50; DMS

Page 1: I-66 EAST | CLOSED AT EXIT 60 | USE ALT ROUTE

#### **I-66 WESTBOUND**

TRAFFIC CONTROL POSTS

Post 1W – Close ramp indicated on map

Post 2W - Close ramp indicated on map

Post 3W - Close ramp indicated on map Post 4W – Facilitate left-turn lane from Rte 243 (Nutley St)

NB onto Rte 123 (Chain Bridge Rd) WB

# **DETOUR ROUTING INSTRUCTIONS**

- Take Exit 62 towards Rte 243 (Nutley St) NB
- Continue along Rte 243 (Nutley St) for 1.0 mi.
- Turn LEFT onto Rte 123 (Chain Bridge Rd) WB
- Continue along Rte 123 (Chain Bridge Rd) for 2.5 mi.
- Take RIGHT exit for I-66 WB access ramp

#### CHANGEABLE MESSAGE SIGNS\*\*\*\*

DMS 500; I-66 WB at MM 63.9

Page 1: I-66 WEST | CLOSED AHEAD | FOLLOW **DETOUR** 

DMS 430; DMS 1540; DMS 1490; DMS 1480; DMS 1470;

DMS 1460; DMS TBD8

Page 1: I-66 EAST | CLOSED AT EXIT 62 | USE ALT **ROUTE** 

#### COORDINATING AGENCIES

McConnell PSTOC	
Virginia State Police - Area Office 9	

Intersection	Operated By	Control Type*	Operation Type**
Rte 123 (Chain Bridge Rd) @ White Granite Dr	VDOT	Remote	TBC
Rte 123 (Chain Bridge Rd) @ Jermantown Rd	VDOT	Remote	TBC
Rte 123 (Chain Bridge Rd) @ Rte 655 (Blake Ln)	VDOT	Remote	
Rte 123 (Chain Bridge Rd) @ Hunter Mill Rd	VDOT	Remote	
Rte 123 (Chain Bridge Rd) @ Oakton Shopping Center?	VDOT	Remote	
Rte 123 (Chain Bridge Rd) @ Courthouse Rd	VDOT	Remote	
Rte 123 (Chain Bridge Rd) @ Oak Valley Dr	VDOT	Remote	
Rte 123 (Chain Bridge Rd) @ 5 Oaks Rd	VDOT	Remote	
Rte 123 (Chain Bridge Rd) @ Flint Hill Rd	VDOT	Remote	
Rte 123 (Chain Bridge Rd) @ Rte 243 (Nutley St)	VDOT	On-Site	

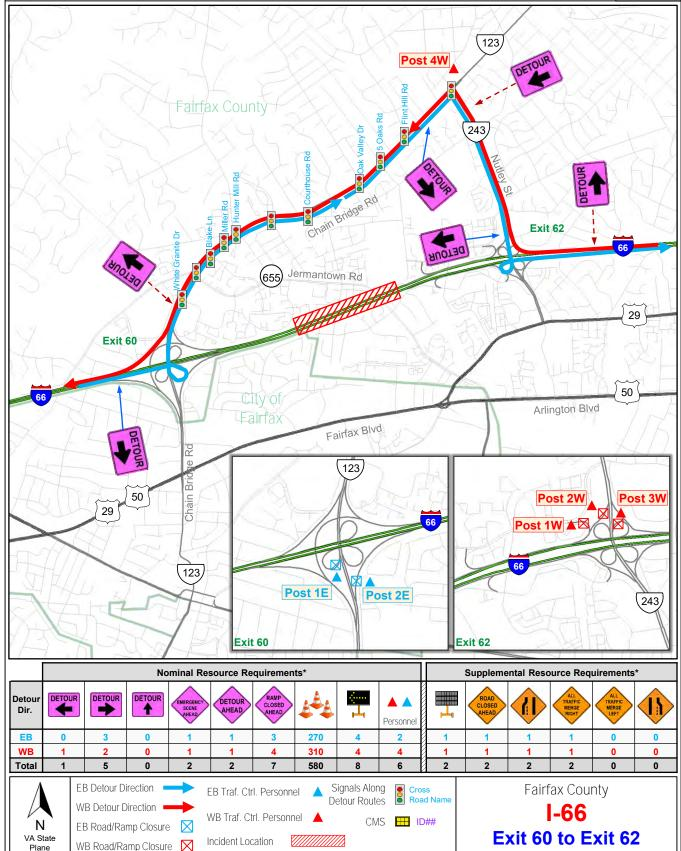
<sup>\*</sup> Control Type: Remote or On-Site

<sup>\*\*</sup> C = Coordinated; U = Uncoordinated; TBC = Time-Base Coordinated















Sheet 1 of 3

# **I-66 EASTBOUND**

# TRAFFIC CONTROL POSTS

Post 1E - Close ramp indicated on map

Post 2E - Close ramp indicated on map

Post 3E – Facilitate left-turn traffic from Rte 123 (Chain Bridge Rd) SB onto US 29 /US 50 (Fairfax Blvd)

Post 4E – Facilitate traffic from US 29/US 50 (Fairfax Blvd)
EB through traffic circle towards US 29 (Lee Hwy)
EB

Post 5E – Facilitate left-turn traffic from traffic circle onto US 29 (Lee Hwy) EB

Post 6E – Facilitate left-turn traffic from US 29 (Lee Hwy) EB onto Rte 243 (Nutley St) NB

# **DETOUR ROUTING INSTRUCTIONS**

• Take Exit 60 towards Rte 123 (Chain Bridge Rd) SB

- Take immediate LEFT onto US 29/US 50 (Fairfax Blvd) FB
- Continue along onto US 29/US 50 (Fairfax Blvd) for 1.75 mi.
- Turn LEFT onto US 29 (Lee Hwy) EB
- Continue along US 29 (Lee Hwy ) for 0.9 mi.
- Turn LEFT onto Rte 243 (Nutley St) NB
- Continue along Rte 243 (Nutley St) for 0.3 mi.
- Take RIGHT exit for the I-66 EB access ramp

## CHANGEABLE MESSAGE SIGNS\*\*\*\*

DMS 160; I-66 EB at MM 59.1

Page 1: I-66 EAST | CLOSED AHEAD | FOLLOW DETOUR

DMS 140; DMS 1850; DMS 1860; DMS 140; DMS 120; DMS 1920; DMS 1910; DMS 80; DMS 1360; DMS 50; DMS 2120

Page 1: I-66 EAST | CLOSED AT EXIT 60 | USE ALT ROUTE

# **I-66 WESTBOUND**

TRAFFIC CONTROL POSTS

Post 1W – Close ramp indicated on map Post 2W – Close ramp indicated on map Post 3W – Close ramp indicated on map

# **DETOUR ROUTING INSTRUCTIONS**

- Take Exit 62 towards Rte 243 (Nutley St) SB
- Continue along Rte 243 (Nutley St) for 0.5 mi.
- Turn RIGHT onto US 29 (Lee Hwy) WB
- Continue along US 29 (Lee Hwy) for 0.9 mi.
- Turn RIGHT onto US 29/US 50 (Fairfax Blvd) WB
- Continue along US 29/US 50 (Fairfax Blvd) for 1.8 mi.
- Turn RIGHT onto Rte 123 (Chain Bridge Rd) NB
- Continue along Rte 123 (Chain Bridge Rd) for 0.8 mi.
- Take RIGHT exit for I-66 WB access ramp

# **CHANGEABLE MESSAGE SIGNS\*\*\*\***

DMS 500; I-66 WB at MM 63.9

Page 1: I-66 WEST | CLOSED AHEAD | FOLLOW DETOUR

DMS TBD8; DMS 1540; DMS 1490; DMS 1480; DMS 1470;

DMS 1460; DMS 430

Page 1: I-66 WEST | CLOSED AT EXIT 62 | USE ALT ROUTE

ı		
	McConnell PSTOC	
	Virginia State Police - Area Office 9	
ı	City of Fairfax Police	









Intersection	Operated By	Control Type*	Operation Type**
Rte 123 (Chain Bridge Rd) @ Eaton Pl	City of Fairfax	Remote	TBC
US 29 / US 50 (Fairfax Blvd) @ Rte 123 (Chain Bridge Rd)	City of Fairfax	Remote	TBC
US 29 / US 50 (Fairfax Blvd) @ University Dr	City of Fairfax	Remote	TBC
US 29 / US 50 (Fairfax Blvd) @ Eaton Pl	City of Fairfax	Remote	TBC
US 29 / US 50 (Fairfax Blvd) @ Stafford Blvd	City of Fairfax	Remote	TBC
US 29 / US 50 (Fairfax Blvd) @ Plantation Pkwy	City of Fairfax	Remote	TBC
US 29 / US 50 (Fairfax Blvd) @ Stafford Dr	City of Fairfax	Remote	TBC
US 29 / US 50 (Fairfax Blvd) @ Rebel Run	City of Fairfax	Remote	TBC
US 29 / US 50 (Fairfax Blvd) @ Draper Dr	City of Fairfax	Remote	TBC
US 29 / US 50 (Fairfax Blvd) @ US 29 (Lee Hwy)	City of Fairfax	Remote	TBC
US 29 (Lee Hwy) @ Rte 655 (Blake Ln)	City of Fairfax	Remote	U
US 29 (Lee Hwy) @ Circle Woods Dr	VDOT	Remote	
US 29 (Lee Hwy) @ Vaden Dr			
US 29 (Lee Hwy) @ Hunters Glen Way	VDOT	Remote	TBC
US 29 (Lee Hwy) @ Rte 243 (Nutley St)	VDOT	Remote	TBC
Rte 243 (Nutley St) @ Hermosa Dr	VDOT	Remote	TBC
Rte 243 (Nutley St) @ Swanee Ln	VDOT	Remote	TBC

<sup>\*</sup> Control Type: Remote or On-Site



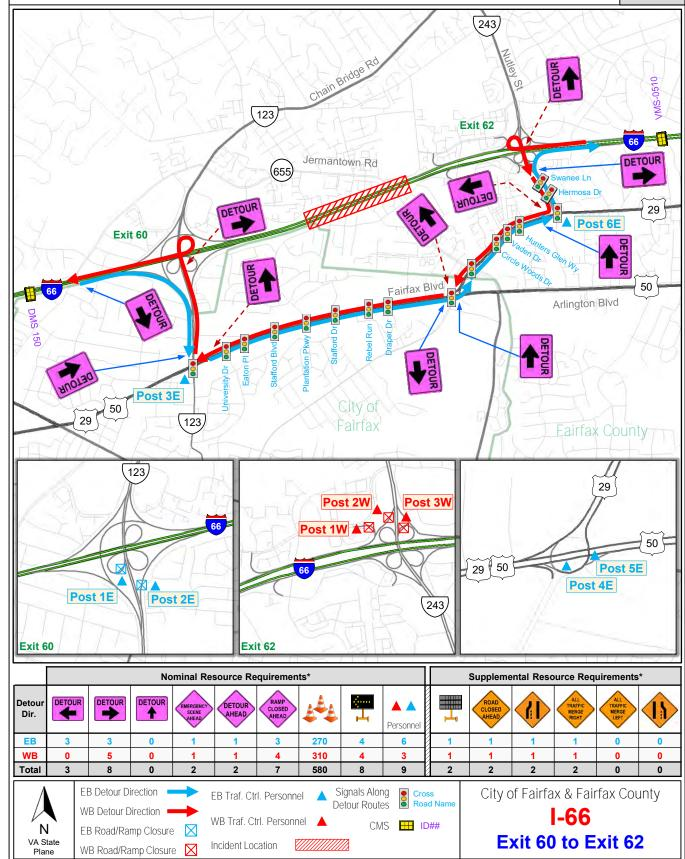






<sup>\*\*</sup> C = Coordinated; U = Uncoordinated; TBC = Time-Base Coordinated

Sheet 3 of 3









TRAFFIC CONTROL POSTS

Post 1E – Close ramp indicated on map

Post 2E - Close ramp indicated on map

Post 3E – Facilitate left-turn traffic from US 50 (Lee Jackson Memorial Hwy) EB onto US 29/US 50 (Fairfax Blvd) EB

Post 4E – Facilitate left-turn traffic from US 29/US 50 (Fairfax Blvd) EB onto Rte 123 (Chain Bridge Rd)

# **I-66 WESTBOUND**

TRAFFIC CONTROL POSTS

Post 1W – Close ramp indicated on map Post 2W – Close ramp indicated on map

# **DETOUR ROUTING INSTRUCTIONS**

- Take Exit 57A towards US 50 (Lee Jackson Memorial Hwy) EB
- Continue along US 50 (Lee Jackson Memorial Hwy) for 1.2 mi.
- Turn LEFT onto US 29/US 50 (Fairfax Blvd) EB
- Continue along US 29/US 50 (Fairfax Blvd) for 1.0 mi.
- Turn LEFT onto Rte 123 (Chain Bridge Rd) NB
- Continue along Rte 123 (Chain Bridge Rd) for 0.5 mi.
- Take RIGHT exit for the I-66 EB access ramp

## **DETOUR ROUTING INSTRUCTIONS**

- Take Exit 60 towards Rte 123 (Chain Bridge Rd) SB
- Immediately turn RIGHT onto US 29/US 50 (Fairfax Blvd) WB
- Continue along US 29/US 50 (Fairfax Blvd) for 1.0 mi.
- Turn RIGHT onto US 50 (Lee Jackson Memorial Hwy) WB
- Continue along US 50 (Lee Jackson Memorial Hwy) for 1.0 mi.
- Take RIGHT exit for the I-66 WB access ramp

# **CHANGEABLE MESSAGE SIGNS\*\*\*\***

DMS 140; I-66 EB at MM 57.4

Page 1: I-66 EAST | CLOSED AHEAD | FOLLOW DETOUR

DMS 80; 1860; DMS 1850; DMS 120; DMS 1920; DMS 1910; DMS 80; DMS 1360; DMS 2120; DMS 50

Page 1: I-66 EAST | CLOSED AT EXIT 57 | USE ALT ROUTE

# CHANGEABLE MESSAGE SIGNS\*\*\*\*

DMS-530; I-66 WB at MM 61.3

Page 1: I-66 WEST | CLOSED AHEAD | FOLLOW DETOUR

DMS TBD7; DMS 500; DMS 1540; DMS 1490; DMS 1480;

DMS 1470; DMS 1460; DMS 430

Page 1: I-66 WEST | CLOSED AT EXIT 60 | USE ALT ROUTE

McConnell PSTOC	City of Fairfax Police	
Virginia State Police - Area Office 9		









Intersection	Operated By	Control Type*	Operation Type**
US 50 (Lee Jackson Memorial Hwy) @ Rte 665 (Waples Mill Rd)	City of Fairfax	Remote	TBC
US 50 (Lee Jackson Memorial Hwy) @ Rte 655 (Jermantown Rd)	City of Fairfax	Remote	TBC
US 50 (Lee Jackson Memorial Hwy) @ Bevan Dr	City of Fairfax	Remote	TBC
US 50 (Lee Jackson Memorial Hwy) @ US 29 / US 50 (Fairfax Blvd)	City of Fairfax	Remote	TBC
US 29 / US 50 (Fairfax Blvd) @ Fairchester Dr	City of Fairfax	Remote	TBC
US 29 / US 50 (Fairfax Blvd) @ Oak St	City of Fairfax	Remote	TBC
US 29 / US 50 (Fairfax Blvd) @ Petco shopping center entrance	City of Fairfax	Remote	TBC
US 29 / US 50 (Fairfax Blvd) @ McLean Ave	City of Fairfax	Remote	TBC
US 29 / US 50 (Fairfax Blvd) @ Rte 123 (Chain Bridge Rd)	City of Fairfax	Remote	TBC
Rte 123 (Chain Bridge Rd) @ Eaton Pl	City of Fairfax	Remote	TBC

<sup>\*</sup> Control Type: Remote or On-Site



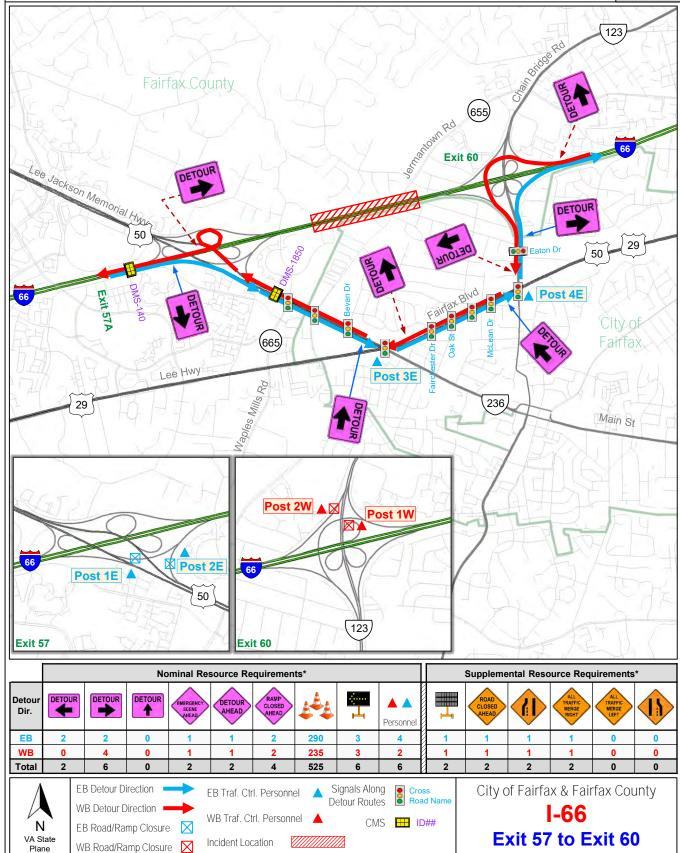






<sup>\*\*</sup> C = Coordinated; U = Uncoordinated; TBC = Time-Base Coordinated

Sheet 3 of 3









TRAFFIC CONTROL POSTS

Post 1E – Close ramp indicated on map Post 2E - Close ramp indicated on map

#### **DETOUR ROUTING INSTRUCTIONS**

- Take Exit 55 towards Rte 286 (Fairfax County Pkwy)
- Continue along Rte 286 (Fairfax County Pkwy) for 1.4
- Take RIGHT exit for US 50 (Lee Jackson Memorial Hwy) EB
- Continue along US 50 (Lee Jackson Memorial Hwy) for 2.0 mi.
- Take LEFT exit for the I-66 EB access ramp

#### CHANGEABLE MESSAGE SIGNS\*\*\*\*

DMS 80: I-66 EB at MM 54.5

Page 1: I-66 EAST | CLOSED AHEAD | FOLLOW **DETOUR** 

DMS 50; DMS 1860; DMS 1910; DMS 1920; DMS 1360;

DMS 2120

Page 1: I-66 EAST | CLOSED AT EXIT 55 | USE ALT **ROUTE** 

# **I-66 WESTBOUND**

TRAFFIC CONTROL POSTS

Post 1W – Close ramp indicated on map

Post 2W - Close ramp indicated on map

Post 3W - Facilitate traffic from US 50 (Lee Jackson Memorial Hwy) WB off-ramp onto Rte 286 (Fairfax County Pkwy) SB

# **DETOUR ROUTING INSTRUCTIONS**

- Take Exit 57 towards US 50 (Lee Jackson Memorial Hwy) WB
- Continue along US 50 (Lee Jackson Memorial Hwy) for 1.7 mi.
- Take RIGHT exit for Rte 286 (Fairfax County Pkwy)
- Turn LEFT onto Rte 286 (Fairfax County Pkwy) SB
- Continue along Rte 286 (Fairfax County Pkwy) for 1.6
- Take RIGHT exit for the I-66 WB access ramp

#### CHANGEABLE MESSAGE SIGNS\*\*\*\*

DMS 540: I-66 WB at MM 59.4

Page 1: I-66 WEST | CLOSED AHEAD | FOLLOW **DETOUR** 

DMS 530; DMS TBD7; DMS 1850; DMS 1540; DMS 1490; DMS 1480; DMS 1470; DMS 1460; DMS 430; DMS 1850; DMS 1860

Page 1: I-66 WEST | CLOSED AT EXIT 57 | USE ALT ROUTE

# COORDINATING AGENCIES

McConnell PSTOC	
Virginia State Police - Area Office 9	

Intersection	Operated By	Control Type*	Operation Type**
US 50 (Lee Jackson Memorial Hwy) @ Dorforth Rd	VDOT	Remote	TBC
US 50 (Lee Jackson Memorial Hwy) @ Fair Ridge Dr	VDOT	Remote	TBC
US 50 (Lee Jackson Memorial Hwy) @ Fair Ridge Dr	VDOT	Remote	TBC
Rte 286 (Fairfax County Pkwy) @ Monument Dr			
Rte 286 (Fairfax County Pkwy) @ Fair Lakes Pkwy			

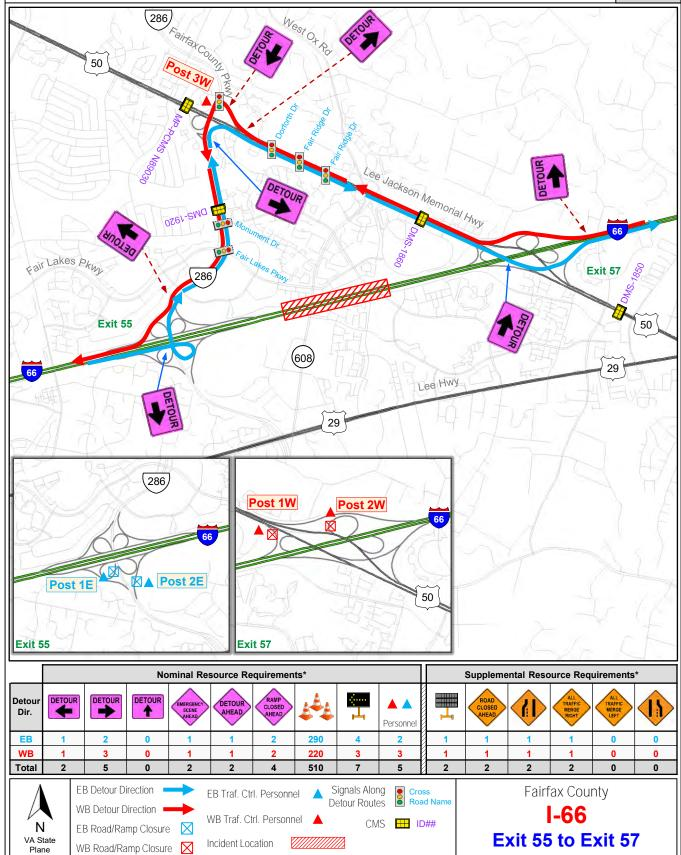
<sup>\*</sup> Control Type: Remote or On-Site







<sup>\*\*</sup> C = Coordinated; U = Uncoordinated; TBC = Time-Base Coordinated









# TRAFFIC CONTROL POSTS

**I-66 EASTBOUND** 

NONE

#### **DETOUR ROUTING INSTRUCTIONS**

- Take Exit 55 towards Rte 286 (Fairfax County Pkwy)
- Continue STRAIGHT for 0.9 mi.
- Merge onto I-66 EB

#### CHANGEABLE MESSAGE SIGNS\*\*\*\*

DMS 80; I-66 EB at MM 54.5

Page 1: I-66 EAST | CLOSED AHEAD | FOLLOW

**DETOUR** 

DMS 50; DMS 1920; DMS 1360; DMS 2120

Page 1: I-66 EAST | CLOSED AT EXIT 55 | USE ALT

**ROUTE** 

# **I-66 WESTBOUND**

TRAFFIC CONTROL POSTS

NONE

#### **DETOUR ROUTING INSTRUCTIONS**

- Take Exit 55 towards Rte 286 (Fairfax County Pkwy)
- Continue STRAIGHT for 0.9 mi.
- Merge onto I-66 WB

# **CHANGEABLE MESSAGE SIGNS\*\*\*\***

DMS 590; I-66 WB at MM 56.7

Page 1: I-66 WEST | CLOSED AHEAD | FOLLOW **DETOUR** 

DMS 540; DMS 1910; DMS 1540; DMS 1490; DMS 1480; DMS 1470; DMS 1460; DMS 430; DMS 1850; DMS 530; DMS 1860

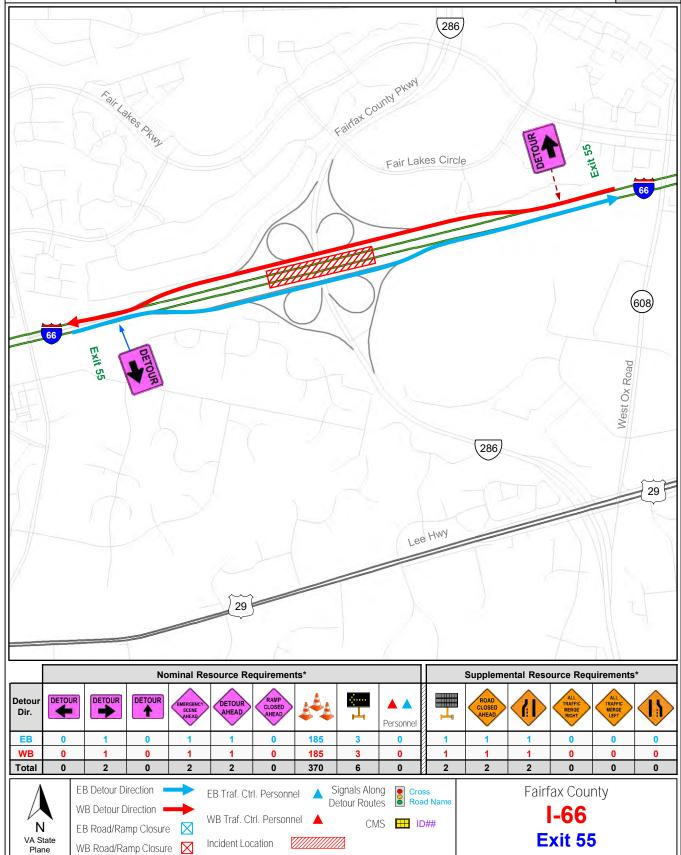
Page 1: I-66 WEST | CLOSED AT EXIT 55 | USE ALT **ROUTE** 

- 1		
	McConnell PSTOC	
	Virginia State Police – Area Office 9	
١		















# **I-66 WESTBOUND**

#### TRAFFIC CONTROL POSTS

# D--+ 45 Ol--- ----- in di--+- d --- ---

Post 1E – Close ramp indicated on map Post 2E – Close ramp indicated on map Post 3E – Close ramp indicated on map Post 4E – Close ramp indicated on map

Post 5E – Facilitate left-turn traffic from US 29 (Lee Hwy) EB onto Rte 286 (Fairfax County Pkwy) NB

# TRAFFIC CONTROL POSTS Post 1W – Close ramp indicat

Post 1W – Close ramp indicated on map Post 2W – Close ramp indicated on map Post 3W – Close ramp indicated on map

#### **DETOUR ROUTING INSTRUCTIONS**

- Take Exit 52 to US 29 (Lee Hwy) EB
- Continue along US 29 (Lee Hwy) for 3.8 mi.
- Turn LEFT onto Rte 286 (Fairfax County Pkwy) NB
- Continue along Rte 286 (Fairfax County Pkwy) for 0.7 mi
- Take RIGHT exit for the I-66 EB access ramp

# **DETOUR ROUTING INSTRUCTIONS**

- Take Exit 55 to Rte 286 (Fairfax County Pkwy) SB
- Continue along Rte 286 (Fairfax County Pkwy) for 1.0 mi.
- Turn RIGHT onto US 29 (Lee Hwy) WB
- Continue along US 29 (Lee Hwy) for 3.8 mi.
- Take RIGHT exit for the I-66 WB access ramp

# CHANGEABLE MESSAGE SIGNS\*\*\*\*

DMS 50; I-66 EB at MM 51.4

Page 1: I-66 EAST | CLOSED AHEAD | FOLLOW DETOUR

PCMS; I-66 EB 1.0 mi. prior to Exit 47 Page 1: I-66 E | CLOSED | AT EX 52

Page 2: USE | ALT | ROUTE

DMS 2120

Page 1: I-66 EAST | AT EXIT 52 | USE ALT ROUTE

# **CHANGEABLE MESSAGE SIGNS\*\*\*\***

DMS 590; I-66 WB at MM 56.7

Page 1: I-66 WEST | CLOSED AHEAD | FOLLOW DETOUR

DMS 540; DMS 1910; DMS 1920; DMS 1540; DMS 1490; DMS 1480; DMS 1470; DMS 1460; DMS 430; DMS 1850;

DMS 530; DMS 1860

Page 1: I-66 WEST | CLOSED AT EXIT 55 | USE ALT

**ROUTE** 

l	McConnell PSTOC	
	Virginia State Police – Area Office 9	
l		









Intersection	Operated By	Control Type*	Operation Type**
I-66 EB Ramp Exit 52 & US 29 (Lee Hwy)	VDOT	Remote	
US 29 (Lee Hwy) @ Trinity Pkwy	VDOT	Remote	TBC
US 29 (Lee Hwy) @ Centrewood Pkwy	VDOT	Remote	TBC
US 29 (Lee Hwy) EB @ Rte 28 (Sully Rd) SB exit ramp	VDOT	Remote	
US 29 (Lee Hwy) WB @ Rte 28 (Sully Rd) NB exit ramp	VDOT	Remote	
US 29 (Lee Hwy) EB @ Rte 898 (Old Centreville Rd)	VDOT	Remote	TBC
US 29 (Lee Hwy) @ Pickwick Rd	VDOT	Remote	TBC
US 29 (Lee Hwy) @ Centreville Farms Rd	VDOT	Remote	TBC
US 29 (Lee Hwy) @ Rte 645 (Stringfellow Rd)	VDOT	Remote	TBC
US 29 (Lee Hwy) @ Hampton Forest Way	VDOT	Remote	TBC
US 29 (Lee Hwy) @ Summit Dr	VDOT	Remote	TBC
US 29 (Lee Hwy) @ Rte 286 (Fairfax County Pkwy)	VDOT	Remote	

<sup>\*</sup> Control Type: Remote or On-Site



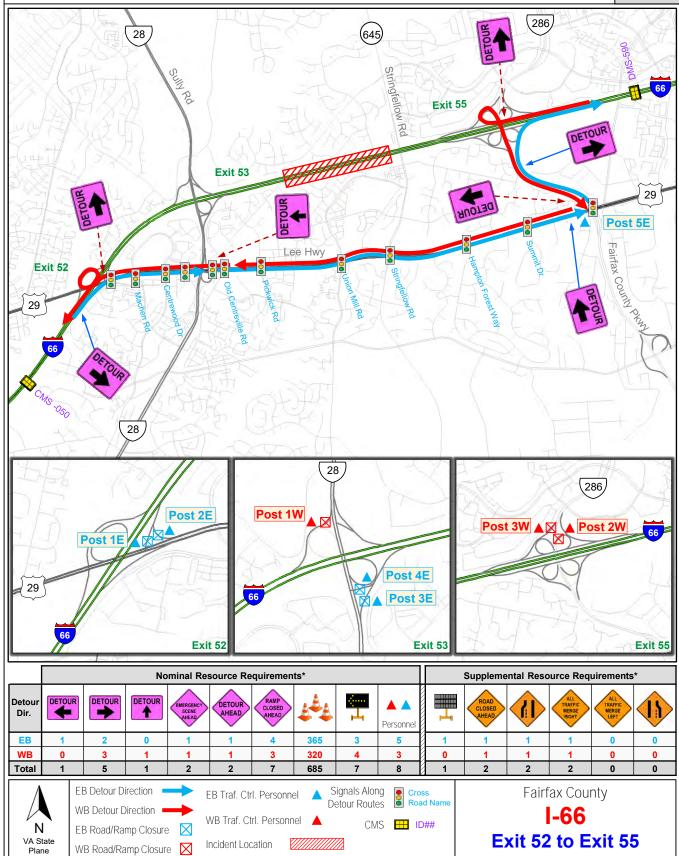






<sup>\*\*</sup> C = Coordinated; U = Uncoordinated; TBC = Time-Base Coordinated

Sheet 3 of 3









# TRAFFIC CONTROL POSTS

Post 1E - Close ramp indicated on map Post 2E - Close ramp indicated on map

#### DETOUR ROUTING INSTRUCTIONS

- Take Exit 52 to US 29 (Lee Hwy) EB
- Continue along to US 29 (Lee Hwy) for 0.66 mi.
- Take RIGHT exit onto Rte 28 (Sully Rd) NB
- Continue along to Rte 28 (Sully Rd) for 0.3 mi
- Take RIGHT exit for the I-66 EB access ramp

### CHANGEABLE MESSAGE SIGNS\*\*\*\*

DMS 50; I-66 EB at MM 51.4

Page 1: I-66 EAST | CLOSED AHEAD | FOLLOW **DETOUR** 

PCMS; I-66 EB 1.0 mi. prior to Exit 47 Page 1: I-66 E | CLOSED | AT EX 52

Page 2: USE | ALT | ROUTE

DMS 2120

Page 1: I-66 EAST | CLOSED AT EXIT 52 | USE ALT

ROUTE

#### **I-66 WESTBOUND**

TRAFFIC CONTROL POSTS Post 1W - Close ramp indicated on map

# **DETOUR ROUTING INSTRUCTIONS**

- Take Exit 53 to Rte 28 (Sully Rd) SB
- Continue along Rte 28 (Sully Rd) for 0.4 mi.
- Take RIGHT exit onto US 29 (Lee Hwy) WB
- Continue along US 29 (Lee Hwy) for 0.8 mi.
- Take RIGHT exit for the I-66 WB access ramp

## CHANGEABLE MESSAGE SIGNS\*\*\*\*

DMS 640; I-66 WB at MM 54.5

Page 1: I-66 WEST | CLOSED AHEAD | FOLLOW **DETOUR** 

PCMS; Rte 28 (Sully Rd) SB 2.0 mi. prior to Exit 53

Page 1: I-66 W | CLOSED | AT EX 53

Page 2: USE | ALT | ROUTE

DMS 590; DMS 1360; DMS 1540; DMS 1490; DMS 1480; DMS 1470; DMS 1460; DMS 430; DMS 1850; DMS 530;

DMS 1860: DMS 540

Page 1: I-66 WEST | CLOSED AT EXIT 53 | USE ALT **ROUTE** 

# COORDINATING AGENCIES

	McConnell PSTOC	
	Virginia State Police – Area Office 9	
l		

Intersection	Operated By	Control Type*	Operation Type**
I-66 EB Ramp Exit 52 & US 29 (Lee Hwy)	VDOT	Remote	TBC
US 29 (Lee Hwy) @ Trinity Pkwy	VDOT	Remote	TBC
US 29 (Lee Hwy) @ Centrewood Pkwy	VDOT	Remote	TBC
US 29 (Lee Hwy) EB @ Rte 28 (Sully Rd) SB exit ramp	VDOT	Remote	

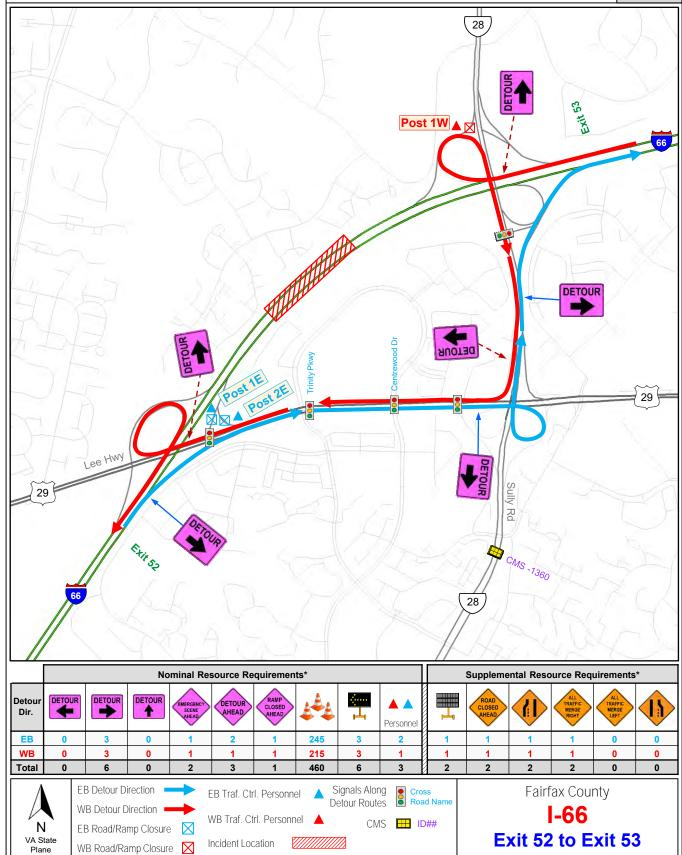
<sup>\*</sup> Control Type: Remote or On-Site







<sup>\*\*</sup> C = Coordinated; U = Uncoordinated; TBC = Time-Base Coordinated









#### TRAFFIC CONTROL POSTS

Post 1E – Facilitate left-turn traffic from I-66 EB off-ramp onto I-66 EB on-ramp

#### **DETOUR ROUTING INSTRUCTIONS**

- Take Exit 52 for US 29 (Lee Hwy)
- Turn LEFT for the I-66 EB access ramp

# **CHANGEABLE MESSAGE SIGNS\*\*\*\***

DMS 50; I-66 EB at MM 51.4

Page 1: I-66 EAST | CLOSED AHEAD | FOLLOW DETOUR

PMCS; I-66 EB, 3.0 mi. prior to Exit 52 Page 1: I-66 EB | CLOSED | AT EX 52

Page 2: USE | ALT | ROUTE

DMS 2120

Page 1: I-66 EAST | CLOSED AT EXIT 52 | USE ALT

**ROUTE** 

# **I-66 WESTBOUND**

TRAFFIC CONTROL POSTS

Post 1W – Facilitate thru-traffic from I-66 WB off-ramp onto I-66 WB on-ramp

#### **DETOUR ROUTING INSTRUCTIONS**

- Take Exit 52 for US 29 (Lee Hwy)
- Continue STRAIGHT for the I-66 WB access ramp

# **CHANGEABLE MESSAGE SIGNS\*\*\*\***

DMS 640; I-66 WB at MM 54.6

Page 1: I-66 WEST | CLOSED AHEAD | FOLLOW DETOUR

PCMS; US 29 (Lee Hwy) SB, 2.0 mi. prior to Exit 52

Page 1: I-66 W | CLOSED | AT EX 52

Page 2: USE | ALT | ROUTE

DMS 1540; DMS 1490; DMS 1480; DMS 1470; DMS 1460; DMS 430; DMS 1850; DMS 530; DMS 1860; DMS 540;

DMS 590

Page 1: I-66 WEST | CLOSED AT EXIT 52 | USE ALT ROUTE

#### COORDINATING AGENCIES

	McConnell PSTOC	
	Virginia State Police – Area Office 9	
l		

Intersection	Operated By	Control Type*	Operation Type**
I-66 WB Exit 52 ramp @ US 29 (Lee Hwy)	VDOT	Remote	TBC
I-66 EB Exit 52 ramp @ US 29 (Lee Hwy)	VDOT	Remote	TBC

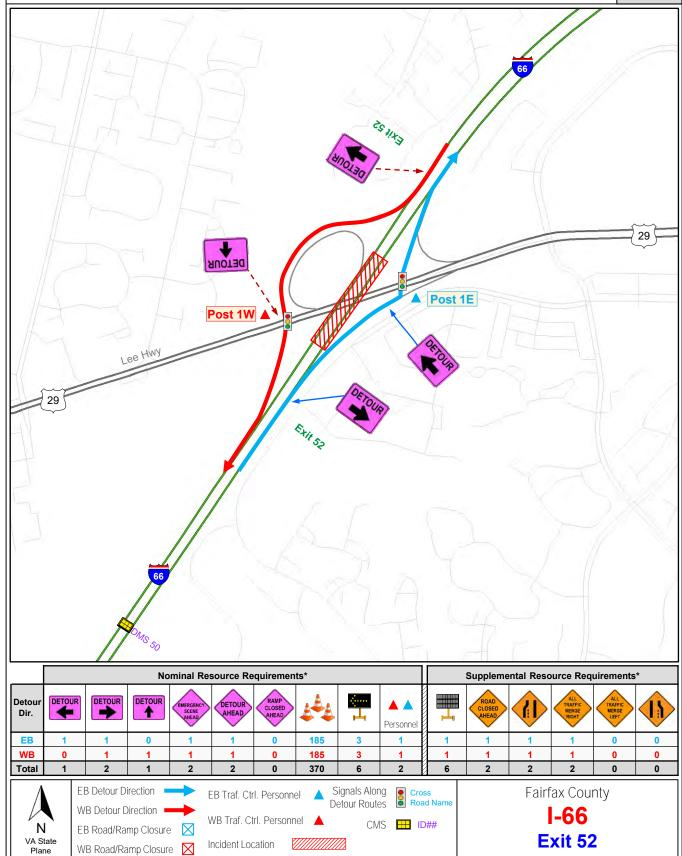
<sup>\*</sup> Control Type: Remote or On-Site







<sup>\*\*</sup> C = Coordinated; U = Uncoordinated; TBC = Time-Base Coordinated









# TRAFFIC CONTROL POSTS

Post 1E – Close ramp indicated on map

Post 2E – Close ramp indicated on map and facilitate leftturn traffic from I-66 EB off-ramp onto Rte 234 (Sudley Rd) NB

Post 3E – Facilitate left-turn traffic from US 29 (Lee Hwy) onto I-66 EB access ramp

#### **I-66 WESTBOUND**

TRAFFIC CONTROL POSTS

Post 1W - Close ramp indicated on map

Post 2W - Close ramp indicated on map

Post 3W – Facilitate left-turn traffic from US 29 (Lee Hwy) WB onto Rte 234 (Sudley Rd) SB

#### **DETOUR ROUTING INSTRUCTIONS**

- Take Exit 47 for Rte 234 (Sudley Rd)
- Turn LEFT onto Rte 234 (Sudley Rd) NB
- Continue along Rte 234 (Sudley Rd) for 1.3 mi.
- Turn RIGHT onto US 29 (Lee Hwy) EB
- Continue along US 29 (Lee Hwy) for 4.5 mi.
- Turn LEFT for the I-66 EB access ramp

#### **DETOUR ROUTING INSTRUCTIONS**

- Take Exit 52 to US 29 (Lee Hwy) WB
- Turn RIGHT onto US 29 (Lee Hwy) WB
- Continue along US 29 (Lee Hwy) for 4.5 mi.
- Turn LEFT onto Rte 234 (Sudley Rd) SB
- Continue along Rte 234 (Sudley Rd) for 1.1 mi.
- Take RIGHT exit for the I-66 WB access ramp

# CHANGEABLE MESSAGE SIGNS\*\*\*\*

DMS 10; I-66 WB at MM 46.7

Page 1: I-66 WEST | CLOSED AHEAD | FOLLOW

**DETOUR** 

DMS 2120

Page 1: I-66 EAST | CLOSED AT EXIT 47 | USE ALT

ROUTE PCMS TBD12

Page 1: I-66 E | CLOSED | AT EX 47

Page 2: USE | ALT | ROUTE

## CHANGEABLE MESSAGE SIGNS\*\*\*\*

DMS 640; I-66 WB at MM 54.6

Page 1: I-66 WEST | CLOSED AHEAD | FOLLOW

**DETOUR** 

DMS 620; DMS 610; DMS 600; DMS 1540; DMS 1490; DMS 1480; DMS 1470; DMS 1460; DMS 430; DMS 1850;

DMS 530; DMS 1860; DMS 540; DMS 590

Page 1: I-66 WEST | CLOSED AT EXIT 52 | USE ALT

ROUTE

#### COORDINATING AGENCIES

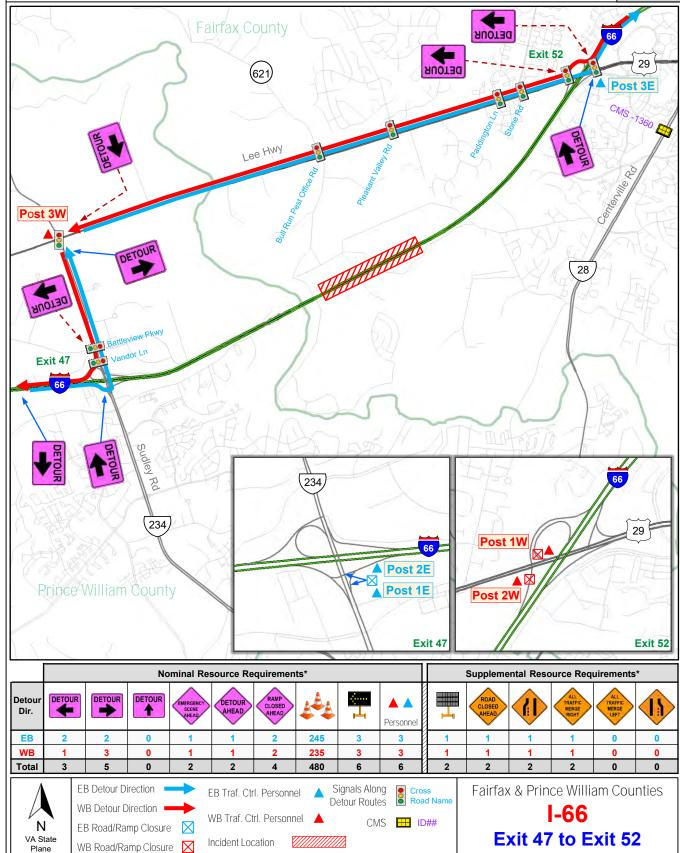
McConnell PSTOC	Prince William County Police	
Virginia State Police – Area Office 9		
Virginia State Police – Area Office 11		

Intersection	Operated By	Control Type*	Operation Type**
I-66 EB ramp @ Rte 234 (Sudley Rd)			
Rte 234 (Sudley Rd) @ Vandor Ln	VDOT	Remote	TBC
Rte 234 (Sudley Rd) @ Battleview Pkwy	VDOT	Remote	TBC
Rte 234 (Sudley Rd) @ US 29 (Lee Hwy)	VDOT	Remote	U
US 29 (Lee Hwy) @ Rte 621 (Bull Run Post Office Rd)	VDOT	Remote	U
US 29 (Lee Hwy) @ Rte 609 (Pleasant Valley Rd)	VDOT	Remote	U
US 29 (Lee Hwy) @ Paddington Ln	VDOT	Remote	TBC
US 29 (Lee Hwy) @ Stone Rd	VDOT	Remote	TBC
US 29 (Lee Hwy) @ I-66 EB access ramp	VDOT	Remote	TBC
US 29 (Lee Hwy) @ I-66 WB access ramp	VDOT	Remote	TBC















# **BETWEEN EXIT 169 & EXIT 170 I-95 SOUTHBOUND I-95 NORTHBOUND** TRAFFIC CONTROL POSTS Post 1S – Close ramp indicated on map

Post 2S - Close ramp indicated on map Post 3S - Close ramp indicated on map Post 4S - Close ramp indicated on map

# TRAFFIC CONTROL POSTS

Post 1N - Close ramp indicated on map

Post 2N - Close ramp indicated on map

Post 3N - Close ramp indicated on map

Post 4N - Close ramp indicated on map

Post 5N – Facilitate left-turn traffic from Frontier Dr onto Rte 289 (Franconia-Springfield Pkwy) EB

Post 6N - Facilitate left-turn traffic from 289 (Franconia-Springfield Pkwy) EB onto Rte 613 (S Van Dorn St) NB

Post 7N - Facilitate left-turn traffic from Rte 613 (S Van Dorn St) NB onto I-95 SB

# DETOUR ROUTING INSTRUCTIONS (From I-395 SB)\*\*\*

- Take Exit 1C to I-95 NB/I-495 OL
- Continue along I-495 OL for 2.2 mi.
- Take Exit 173
- Turn RIGHT onto Rte 613 (S Van Dorn St) SB
- Continue along Rte 613 (S Van Dorn St) for 0.7 mi.
- Turn RIGHT onto Rte 664 (Franconia Rd) WB
- Continue along Rte 664 (Franconia Rd) for 2.2 mi.
- Keep RIGHT to merge onto I-95 SB C/D lanes

# DETOUR ROUTING INSTRUCTIONS (To I-95/I-495 EB)\*\*\*

- Take Exit 169A to Spring Mall Dr
- Continue along Spring Mall Dr for 0.5 mi.
- Turn RIGHT onto Frontier Dr
- Continue along Frontier Dr for 0.2 mi.
- Turn LEFT onto Rte 289 (Franconia-Springfield Pkwy) EB
- Continue along Rte 289 (Franconia-Springfield Pkwy) for 2.3 mi.
- Turn LEFT onto Rte 613 (S Van Dorn St) NB
- Continue along Rte 613 (S Van Dorn St) for 1.4 mi.
- Exit RIGHT to merge onto I-495 OL

# DETOUR ROUTING INSTRUCTIONS (From I-495 EB)\*\*\*

- Take Fxit 173
- Turn RIGHT onto Rte 613 (S Van Dorn St) SB
- Continue along Rte 613 (S Van Dorn St) for 0.7 mi.
- Turn RIGHT onto Rte 664 (Franconia Rd) WB
- Continue along Rte 664 (Franconia Rd) for 2.2 mi.
- Keep RIGHT to merge onto I-95 SB C/D lanes

# DETOUR ROUTING INSTRUCTIONS (From I-495 WB)\*\*\*

- Take Exit 173
- Keep LEFT to merge onto Rte 613 (S Van Dorn St)
- Continue along Rte 613 (S Van Dorn St) for 0.7 mi.
- Turn RIGHT onto Rte 664 (Franconia Rd) WB
- Continue along Rte 664 (Franconia Rd) for 2.2 mi.
- Keep RIGHT to merge onto I-95 SB C/D lanes

\*\*\*DETOURS OCCUR SIMULTANEOUSLY

# DETOUR ROUTING INSTRUCTIONS (To I-395 NB)\*\*\*

- Take Exit 169A to Spring Mall Dr
- Continue along Spring Mall Dr for 0.5 mi.
- Turn RIGHT onto Frontier Dr
- Continue along Frontier Dr for 0.2 mi.
- Turn LEFT onto Rte 289 (Franconia-Springfield Pkwy) EB
- Continue along Rte 289 (Franconia-Springfield Pkwy) for 2.3 mi.
- Turn LEFT onto Rte 613 (S Van Dorn St) NB
- Continue along Rte 613 (S Van Dorn St) for 1.4 mi.
- Turn LEFT at I-95/I-495 Ramps
- Merge onto I-95/I-495 WB toward Richmond
- Continue along I-95/I-495 for 1.5 mi.
- Take Exit 170B for I-395 NB

\*\*\* DETOURS OCCUR SIMULTANEOUSLY









# **I-95 SOUTHBOUND**

# CHANGEABLE MESSAGE SIGNS\*\*\*\*

DMS TBD5; I-395 SB at MM 225.0

Page 1: I-95 SOUTH | CLOSED | SOUTH OF I-495
Page 2: ALTERNATE ROUTE | USE EXIT 1C I-95 N |
FOLLOW DETOUR

DMS TBD6; DMS 2160

Page 1: I-95 SOUTH | CLOSED AHEAD | USE ALT

**ROUTE** 

DMS 1900; DMS 2190; DMS 2180; DMS 2090

Page 1: I-95 SOUTH | CLOSED | SOUTH OF I-495 Page 2: ALTERNATE ROUTE | USE EXIT 173 | FOLLOW DETOUR

DMS 1900; DMS 3060; DMS 3050; DMS 3020; DMS 2150; DMS 2160; DMS 2170; DMS 1460; DMS 1470; DMS 1480;

DMS 1490; DMS 240; DMS 450

Page 1: I-95 SOUTH | CLOSED | SOUTH OF I-495

Page 2: USE | ALTERNATE | ROUTES

# **I-95 NORTHBOUND**

CHANGEABLE MESSAGE SIGNS\*\*\*\*

DMS 890; I-95 NB at MM 167.0

Page 1: I-95 NORTH | CLOSED AHEAD | FOLLOW DETOUR

PCMS-NB; Rte 613 NB (S Van Dorn St) 0.25 mi. prior to I-95/I-495 ramps

Page 1: I-395 N | TRAFFIC Page 2: TURN | LEFT | AHEAD

DMS 1900; DMS 1940; DMS 1950; DMS 1870; DMS 890; DMS 860; DMS 1880; DMS 1840; DMS 1760; DMS 1670;

DMS 820; DMS 760

Page 1: I-95 NORTH | CLOSED | AT EXIT 169

Page 2: USE | ALTERNATE | ROUTES

McConnell PSTOC	Virginia State Police – Area Office 45	
Virginia State Police – Area Office 9	Virginia State Police – Area Office 48	









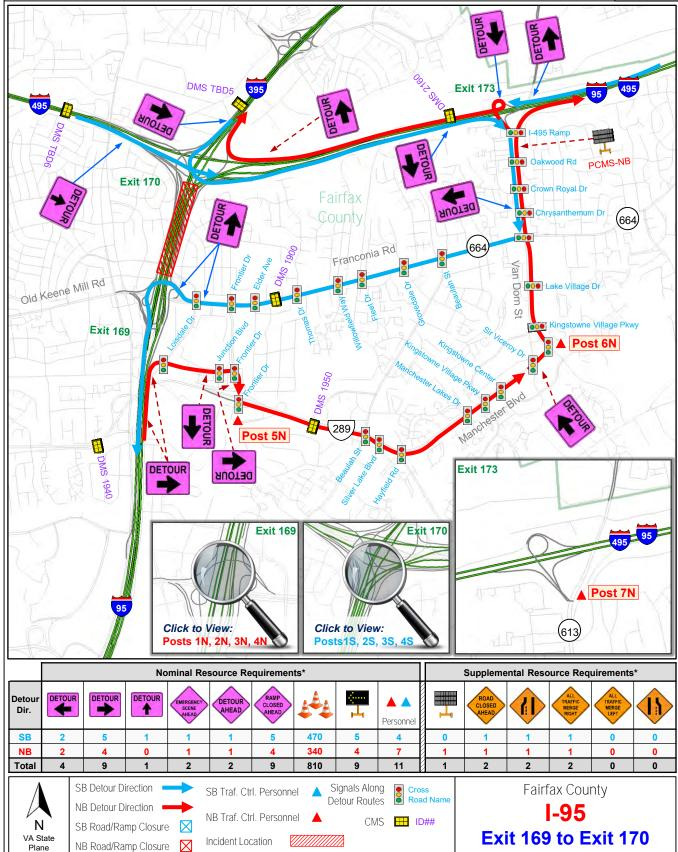
Intersection	Operated By	Control Type*	Operation Type**
Spring Mall Rd @ Loisdale Rd	VDOT	Remote	
Spring Mall Rd @ Junction Blvd	VDOT	Remote	
Spring Mall Rd @ Frontier Dr	VDOT	Remote	
Frontier Dr @ Rte 289 (Franconia-Springfield Pkwy)	VDOT	Remote	
Rte 289 (Franconia-Springfield Pkwy) @ Rte 613 (Beulah St)	VDOT	Remote	
Rte 613 (Manchester Blvd) @ Silver Lake Blvd	VDOT	Remote	
Rte 613 (Manchester Blvd) @ Rte 635 (Hayfield Rd)	VDOT	Remote	
Rte 613 (Manchester Blvd) @ Manchester Lakes Dr	VDOT	Remote	
Rte 613 (Manchester Blvd) @ Kingstowne Village Pkwy	VDOT	Remote	
Rte 613 (Kingstowne Blvd) @ Kingstowne Center	VDOT	Remote	
Rte 613 (Kingstowne Blvd) @ Sir Viceroy Dr	VDOT	Remote	
Rte 613 (Kingstowne Blvd) @ Rte 613 (S Van Dorn St)	VDOT	Remote	
Rte 613 (S Van Dorn St) @ Kingstowne Village Pkwy	VDOT	Remote	
Rte 613 (S Van Dorn St) @ Lake Village Dr	VDOT	Remote	
Rte 613 (S Van Dorn St) @ Rte 644 (Franconia Rd)	VDOT	Remote	TBC
Rte 613 (S Van Dorn St) @ Chrysanthemum Dr	VDOT	Remote	TBC
Rte 613 (S Van Dorn St) @ Crown Royal Dr	VDOT	Remote	TBC
Rte 613 (S Van Dorn St) @ Oakwood Rd	VDOT	Remote	TBC
Rte 613 (S Van Dorn St) @ I-495 Inner Loop Ramp	VDOT	Remote	TBC
Rte 644 (Franconia Rd) @ Beulah St	VDOT	Remote	TBC
Rte 644 (Franconia Rd) @ Grovedale Dr	VDOT	Remote	TBC
Rte 644 (Franconia Rd) @ Fleet Dr	VDOT	Remote	TBC
Rte 644 (Franconia Rd) @ Willowfield Way	VDOT	Remote	TBC
Rte 644 (Franconia Rd) @ Thomas Dr	VDOT	Remote	TBC
Rte 644 (Franconia Rd) @ Elder Ave	VDOT	Remote	
Rte 644 (Franconia Rd) @ Frontier Dr	VDOT	Remote	TBC
Rte 644 (Franconia Rd) @ Loisdale Rd	VDOT	Remote	TBC
* Control Type: Remote or On-Site	ted; U = Uncoordinated; TB	C = Time-Base C	oordinated







Sheet 4 of 6











**Exit 169 to Exit 170** 





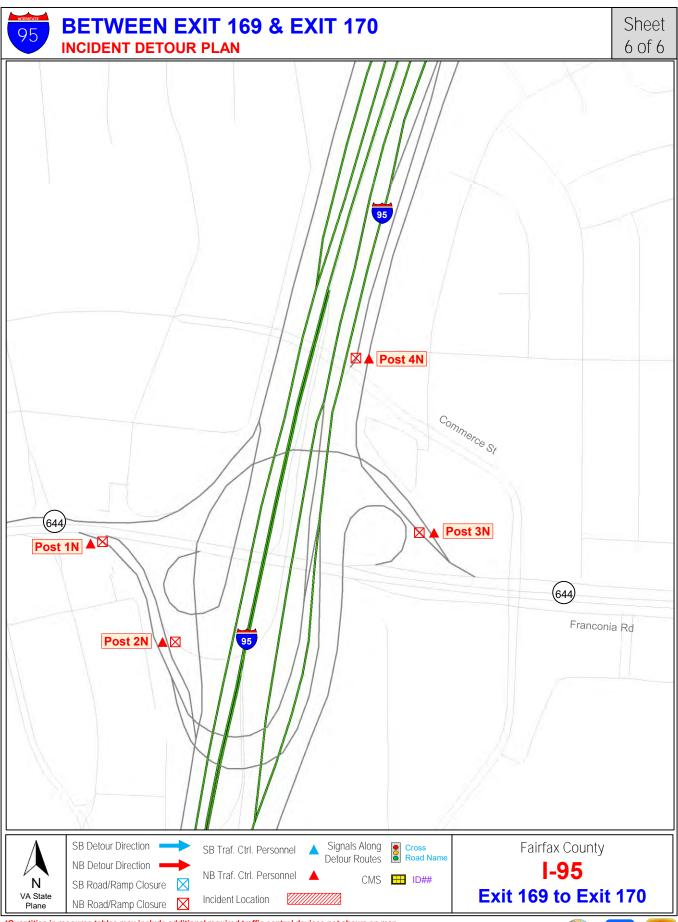
Incident Location

SB Road/Ramp Closure

NB Road/Ramp Closure

VA State

Plane









Sheet 1 of 3

# **I-95 SOUTHBOUND** TRAFFIC CONTROL POSTS

Post 1S – Close ramp indicated on map

Post 2S - Close ramp indicated on map

Post 3S - Close ramp indicated on map Post 4S - Close ramp indicated on map

Post 5S - Close ramp indicated on map

Post 6S – Facilitate left-turn traffic from Rte 617 (Backlick Rd) SB onto I-95 SB ramp

#### DETOUR ROUTING INSTRUCTIONS

- Take Exit 169B to Rte 644 (Old Keene Mill Rd) WB
- Continue along Rte 644 (Old Keene Mill Rd) for 0.2
- Turn RIGHT onto Bland St EB
- Turn RIGHT onto Rte 617 (Amherst Ave/Backlick Rd)
- Continue along Rte 617 (Backlick Rd) for 2.9 mi.
- Turn LEFT at Boudinot Dr and merge onto I-95 SB

# **CHANGEABLE MESSAGE SIGNS\*\*\*\***

DMS 2160; I-95 SB; at MM 172.0

Page 1: I-95 SOUTH | CLOSED AHEAD | FOLLOW **DETOUR** 

DMS TBD5; I-395 SB at MM 225.0

Page 1: I-95 SOUTH | CLOSED AT EX 169 | FOLLOW **DETOUR** 

DMS 1890; DMS 1900

Page 1: I-95 SOUTH | CLOSED AHEAD | USE ALT ROUTE

DMS 2190; DMS 2180; DMS 2090; DMS 1460; DMS 1470; DMS 1480; DMS 1490; DMS 240; DMS 450; DMS 1060; DMS 1290; DMS 3020; DMS 3060; DMS 3050; DMS 2150;

DMS 2160: DMS 2170

Page 1: I-95 SOUTH | CLOSED | AT EXIT 169

Page 2: USE | ALTERNATE | ROUTES

# **I-95 NORTHBOUND**

#### TRAFFIC CONTROL POSTS

Post 1N – Facilitate left-turn traffic from Exit 169A onto Rte 798 (Loisdale Dr ) NB

#### DETOUR ROUTING INSTRUCTIONS

- Take Exit 169A to Spring Mall Dr
- Turn LEFT onto Rte 798 (Loisdale Dr) NB
- Continue along Rte 798 (Loisdale Dr) for 0.5 mi.
- Turn LEFT onto Rte 664 (Franconia Rd) WB
- Immediately turn RIGHT for the I-95 NB on-ramp
- Keep LEFT to merge onto I-95 NB

#### CHANGEABLE MESSAGE SIGNS\*\*\*\*

DMS 890; I-95 NB at MM 167.0

Page 1: I-95 NORTH | CLOSED AT EX 169 | FOLLOW

**DETOUR** DMS 1940; DMS 1950

Page 1: I-95 NORTH | CLOSED AHEAD | USE ALT

ROUTE

DMS 1870; DMS 890; DMS 860; DMS 1880; DMS 1840;

DMS 1760; DMS 1670; DMS 820; DMS 760 Page 1: I-95 NORTH | CLOSED | AT EXIT 169

Page 2: USE | ALTERNATE | ROUTES

McConnell PSTOC	
Virginia State Police – Area Office 48	









Intersection	Operated By	Control Type*	Operation Type**
Loisdale Dr @ Spring Mall Rd	VDOT	Yes	
Loisdale Dr @ Loisdale Ct	VDOT	Yes	
Loisdale Dr @ Rte 644 (Franconia Rd)	VDOT	Yes	TBC
Commerce St @ Bowie Dr	VDOT	Yes	
Commerce St @ I-95 On-Ramp	VDOT	Yes	
Rte 644 (Old Keene Mill) Rd @ Rte 617 (Backlick Rd)	VDOT	Yes	
Bland St @ Rte 617 (Amherst Ave)	VDOT	Yes	TBC
Rte 617 (Amherst Ave) @ Calamo St	VDOT	Yes	TBC
Rte 617 (Backlick Rd) @ Spring Garden Dr	VDOT	Yes	TBC
Rte 617 (Backlick Rd) @ Villa Park Dr	VDOT	Yes	TBC
Rte 617 (Backlick Rd) @ Franconia-Springfield Pkwy WB	VDOT	Yes	
Rte 617 (Backlick Rd) @ Franconia-Springfield Pkwy EB	VDOT	Yes	
Rte 617 (Backlick Rd) @ Forest View Dr	VDOT	Yes	
Rte 617 (Backlick Rd) @ Barta Rd	VDOT	Yes	
Rte 617 (Backlick Rd) @ Fullerton Rd	VDOT	Yes	
Alban Rd @ Boudinot Dr	VDOT	Yes	

<sup>\*</sup> Control Type: Remote or On-Site



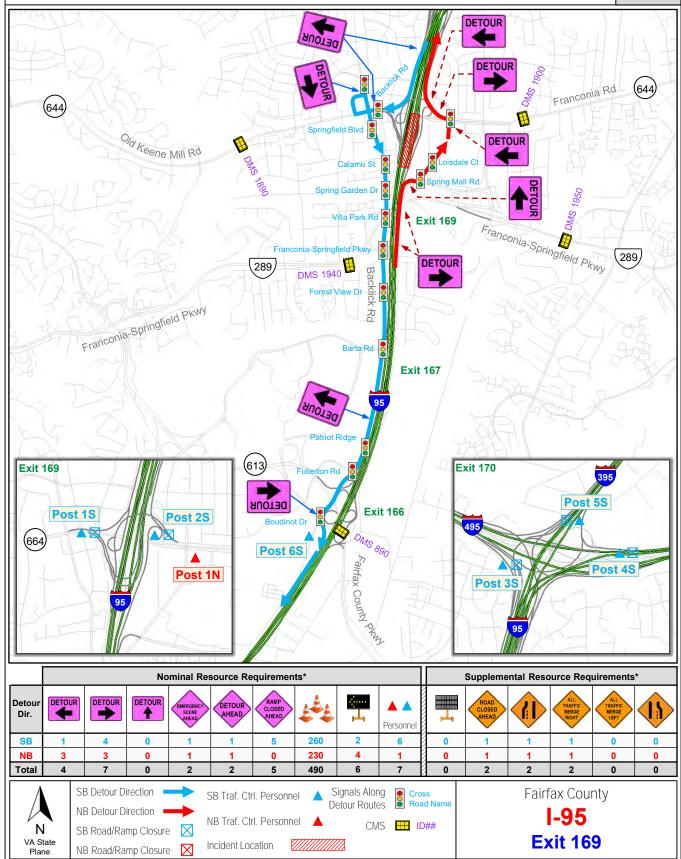






<sup>\*\*</sup> C = Coordinated; U = Uncoordinated; TBC = Time-Base Coordinated

Sheet 3 of 3









Sheet 1 of 3

# **I-95 SOUTHBOUND**

TRAFFIC CONTROL POSTS

# D (40 O)

Post 1S – Close ramp indicated on map

Post 2S – Close ramp indicated on map

Post 3S – Close ramp indicated on map

Post 4S – Close ramp indicated on map

Post 5S - Close ramp indicated on map

Post 6S – Facilitate left-turn traffic from Rte 617 (Backlick Rd) SB onto I-95 SB ramp

#### DETOUR ROUTING INSTRUCTIONS

- Take Exit 169B to Rte 644 (Old Keene Mill Rd) WB
- Continue along Rte 644 (Old Keene Mill Rd) for 0.2 mi.
- Turn RIGHT onto Bland St EB
- Turn RIGHT onto Rte 617 (Amherst Ave/Backlick Rd)
   SB
- Continue along Rte 617 (Backlick Rd) for 2.9 mi.
- Turn LEFT at Boudinot Dr and merge onto I-95 SB

## **CHANGEABLE MESSAGE SIGNS\*\*\*\***

DMS 2160; I-95 SB; at MM 172.0

Page 1: I-95 SOUTH | CLOSED AT EX 169 | FOLLOW DETOUR

DMS TBD5: I-395 SB at MM 225.0

Page 1: I-95 SOUTH | CLOSED AHEAD | FOLLOW

**DETOUR** 

DMS 1370; DMS 1890; DMS 1900

Page 1: I-95 SOUTH | CLOSED | USE ALT ROUTE

DMS 955; DMS 953; DMS 950; DMS 940

Page 1: I-95 | SOUTH | CLOSED

DMS 2190; DMS 2180; DMS 2090; DMS 1460; DMS 1470; DMS 1480; DMS 1490; DMS 240; DMS 450; DMS 1060; DMS 1290; DMS 3060; DMS 3050; DMS 3020; DMS 2150;

DMS 2160; DMS 2170; DMS 1940; DMS 1950 Page 1: I-95 SOUTH | CLOSED | AT EXIT 169

Page 2: USE | ALTERNATE | ROUTES

# **I-95 NORTHBOUND**

TRAFFIC CONTROL POSTS

Post 1N – Close ramp indicated on map

Post 2N – Close ramp indicated on map

#### DETOUR ROUTING INSTRUCTIONS

- Take Exit 166B to Rte 613 (Fairfax County Pkwy)
- Continue along Rte 613 (Fairfax County Pkwy) for 0.2 mi.
- Take RIGHT Exit for Rte 617 (Backlick Rd) NB
- Continue along Rte 617 (Backlick Rd) for 2.7 mi.
- Turn RIGHT at Rte 644 (Old Keene Mill Rd) EB
- Take immediate RIGHT exit for I-95/I-395/I-495
- Keep LEFT to take I-95 NB

## CHANGEABLE MESSAGE SIGNS\*\*\*\*

DMS 860; I-95 NB at MM 167.0

Page 1: I-95 NORTH | CLOSED AT EX 166 | FOLLOW DETOUR

DMS 1940: DMS 1950

Page 1: I-95 NORTH | CLOSED AHEAD | USE ALT

ROUTE

DMS 1870; DMS 1880; DMS 1840; DMS 1760; DMS 1670;

DMS 760; DMS 820

Page 1: I-95 NORTH| CLOSED | AT EXIT 166

Page 2: USE | ALTERNATE | ROUTES

McConnell PSTOC	
Virginia State Police – Area Office 48	









Intersection	Operated By	Control Type*	Operation Type**
Rte 644 (Old Keene Mill) Rd @ Rte 617 (Backlick Rd)	VDOT	Remote	
Bland St @ Rte 617 (Amherst Ave)	VDOT	Remote	TBC
Rte 617 (Amherst Ave) @ Calamo St	VDOT	Remote	TBC
Rte 617 (Backlick Rd) @ Spring Garden Dr	VDOT	Remote	TBC
Rte 617 (Backlick Rd) @ Villa Park Dr	VDOT	Remote	TBC
Rte 617 (Backlick Rd) @ Franconia-Springfield Pkwy WB	VDOT	Remote	
Rte 617 (Backlick Rd) @ Franconia-Springfield Pkwy EB	VDOT	Remote	
Rte 617 (Backlick Rd) @ Forest View Dr	VDOT	Remote	
Rte 617 (Backlick Rd) @ Barta Rd	VDOT	Remote	
Rte 617 (Backlick Rd) @ Fullerton Rd	VDOT	Remote	
Alban Rd @ Boudinot Dr	VDOT	Remote	

<sup>\*</sup> Control Type: Remote or On-Site



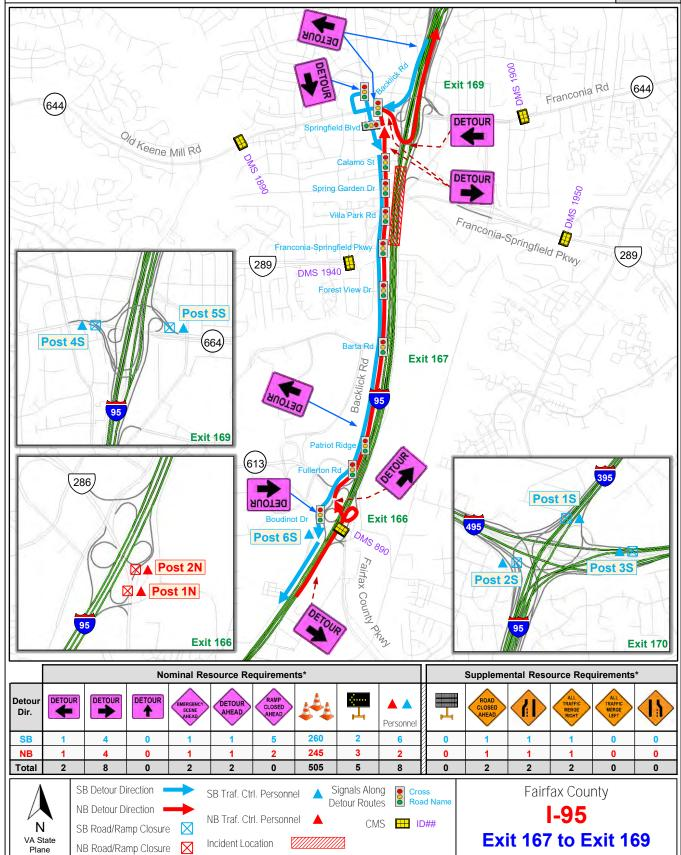






<sup>\*\*</sup> C = Coordinated; U = Uncoordinated; TBC = Time-Base Coordinated

Sheet 3 of 3









#### **I-95 SOUTHBOUND**

#### TRAFFIC CONTROL POSTS

Post 1S – Facilitate left-turn traffic from Rte 617 (Backlick Rd) SB onto I-95 SB ramp

#### **DETOUR ROUTING INSTRUCTIONS**

- Take Exit 167 to Rte 617 (Backlick Rd) SB
- Continue along Rte 617 (Backlick Rd) for 1.0 mi.
- Turn LEFT at Boudinot Dr and merge onto I-95 SB

#### **I-95 NORTHBOUND**

#### TRAFFIC CONTROL POSTS

Post 1N – Close ramp indicated on map Post 2N – Close ramp indicated on map

#### **DETOUR ROUTING INSTRUCTIONS**

- Take Exit 166B to Rte 613 (Fairfax County Pkwy)
- Turn LEFT onto Rte 613 (Fairfax County Pkwy) NB
- Continue along Rte 613 (Fairfax County Pkwy) for 0.2 mi.
- Take RIGHT Exit for Rte 617 (Backlick Rd) NB
- Continue along Rte 617 (Backlick Rd) for 2.7 mi.
- Turn RIGHT at Rte 644 (Old Keene Mill Rd) EB and take immediate RIGHT exit for I-95/I-395/I-495
- Keep LEFT to take I-95 NB

#### CHANGEABLE MESSAGE SIGNS\*\*\*\*

PCMS; I-95 SB 1.0 mi. prior to Exit 167 Page 1: I-95 S | CLOSED | AHEAD Page 2: FOLLOW | DETOUR

DMS 2190; DMS 2180; DMS 2090; DMS 1460; DMS 1470; DMS 1480; DMS 1490; DMS 240; DMS 450; DMS 1060; DMS 1290; DMS 3060; DMS 3050; DMS 3020; DMS 2150; DMS 2160; DMS 2170; DMS 1940; DMS 1950; DMS 1370; DMS 1900: DMS 1890

Page 1: I-95 SOUTH | CLOSED | AT EXIT 167 Page 2: USE | ALTERNATE | ROUTES

#### **CHANGEABLE MESSAGE SIGNS\*\*\*\***

DMS 860; I-95 NB at MM 167.0

Page 1: I-95 NORTH | CLOSED AHEAD | FOLLOW DETOUR

DMS 1870; DMS 1880; DMS 1840; DMS 1760; DMS 1670;

DMS 760; DMS 820

Page 1: I-95 NORTH | CLOSED | AT EXIT 166

Page 2: USE | ALTERNATE | ROUTES

#### COORDINATING AGENCIES

McConnell PSTOC	
Virginia State Police – Area Office 48	

Intersection	Operated By	Control Type*	Operation Type**
Rte 644 (Old Keene Mill Rd) @ Rte 617 (Backlick Rd)	VDOT	Remote	
Bland St @ Rte 617 (Amherst Ave)	VDOT	Remote	TBC
Rte 617 (Amherst Ave) @ Calamo St	VDOT	Remote	TBC
Rte 617 (Backlick Rd) @ Spring Garden Dr	VDOT	Remote	TBC
Rte 617 (Backlick Rd) @ Villa Park Dr	VDOT	Remote	TBC
Rte 617 (Backlick Rd) @ Franconia-Springfield Pkwy WB	VDOT	Remote	
Rte 617 (Backlick Rd) @ Franconia-Springfield Pkwy EB	VDOT	Remote	
Rte 617 (Backlick Rd) @ Forest View Dr	VDOT	Remote	
Rte 617 (Backlick Rd) @ Barta Rd	VDOT	Remote	
Rte 617 (Backlick Rd) @ Fullerton Rd	VDOT	Remote	
Alban Rd @ Boudinot Dr	VDOT	Remote	

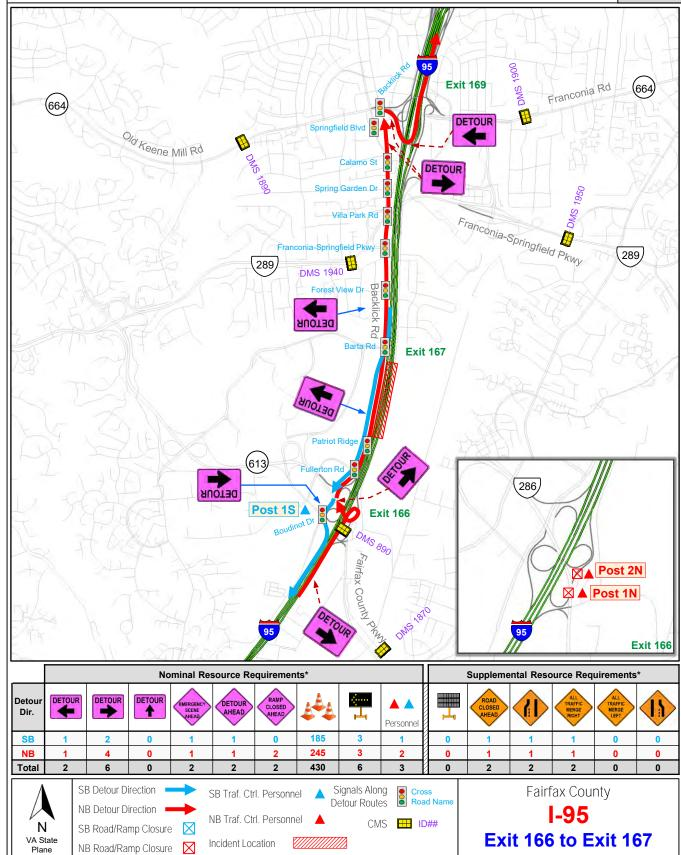
<sup>\*</sup> Control Type: Remote or On-Site

<sup>\*\*</sup> C = Coordinated; U = Uncoordinated; TBC = Time-Base Coordinated















Sheet 1 of 2

#### **I-95 SOUTHBOUND**

#### TRAFFIC CONTROL POSTS

Post 1S – Close ramp indicated on map

Post 2S – Facilitate left-turn traffic from Rte 617 (Backlick Rd) SB onto I-95 SB ramp

#### **DETOUR ROUTING INSTRUCTIONS**

- Take Exit 167 to Rte 617 (Backlick Rd) SB
- Continue along Rte 617 (Backlick Rd) for 1.0 mi.
- Turn LEFT at Boudinot Dr and merge onto I-95 SB

## **I-95 NORTHBOUND**

#### TRAFFIC CONTROL POSTS

Post 1N - Close ramp indicated on map

Post 2N – Facilitate left-turn traffic from Exit 166A onto Rte 286 (Fairfax County Pkwy) NB

Note: Watch Duty personnel to lift "No Left Turn" restriction at signal

#### **DETOUR ROUTING INSTRUCTIONS**

- Take Exit 166A
- Turn LEFT at Rte 286 (Fairfax County Pkwy) NB
- Take immediate RIGHT Exit to merge onto I-95 NB

#### CHANGEABLE MESSAGE SIGNS\*\*\*\*

PCMS; I-95 SB 1.0 mi. prior to Exit 167 Page 1: I-95 S | CLOSED | AHEAD Page 2: FOLLOW | DETOUR

DMS 2190; DMS 2180; DMS 2090; DMS 1460; DMS 1470; DMS 1480; DMS 1490; DMS 240; DMS 450; DMS 1060; DMS 1290; DMS 3060; DMS 3050; DMS 3020; DMS 2150; DMS 2160; DMS 2170; DMS 1940; DMS 1950; DMS 1370;

DMS 1900; DMS 1890

Page 1: I-95 SOUTH | CLOSED | AT EXIT 167 Page 2: USE | ALTERNATE | ROUTES

#### CHANGABLE MESSAGE SIGNS

DMS 860; I-95 NB at MM 165.6

Page 1: I-95 NORTH | CLOSED AHEAD | FOLLOW DETOUR

DMS 1870; DMS 1880; DMS 1840; DMS 1760; DMS 1670;

DMS 760; DMS 820

Page 1: I-95 NORTH | CLOSED | AT EXIT 166

Page 2: USE | ALTERNATE | ROUTES

#### **COORDINATING AGENCIES**

McConnell PSTOC	
Virginia State Police – Area Office 48	

Intersection	Operated By	Control Type*	Operation Type**
Rte 286 (Fairfax County Pkwy) @ Loisdale Rd	VDOT	Remote	
Rte 617 (Backlick Rd) @ Barta Rd	VDOT	Remote	
Rte 617 (Backlick Rd) @ Patriot Ridge	VDOT	Remote	
Rte 617 (Backlick Rd) @ Fullerton Rd	VDOT	Remote	
Alban Rd @ Boudinot Dr	VDOT	Remote	

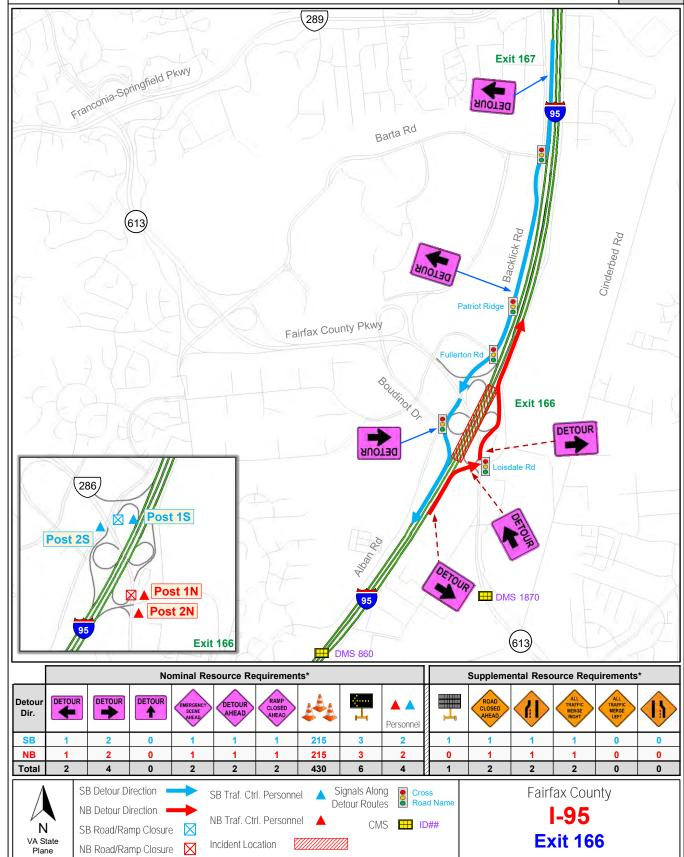
<sup>\*</sup> Control Type: Remote or On-Site







<sup>\*\*</sup> C = Coordinated; U = Uncoordinated; TBC = Time-Base Coordinated









#### **I-95 SOUTHBOUND**

TRAFFIC CONTROL POSTS

Post 1S – Close ramp indicated on map

Post 2S - Close ramp indicated on map

#### **DETOUR ROUTING INSTRUCTIONS**

- Take Exit 166A to Rte 613 (Fairfax County Pkwy) SB
- Continue along Rte 613 (Fairfax County Pkwy) for 1.1
- Turn RIGHT onto Rte 611 (Telegraph Rd) SB
- Continue along Rte 611 (Telegraph Rd) for 1.4 mi.
- Turn RIGHT onto US 1 (Richmond Hwy) SB
- Continue along US 1 (Richmond Hwy) for 3.0 mi.
- Keep LEFT to merge onto I-95 SB

#### **CHANGEABLE MESSAGE SIGNS\*\*\*\***

DMS 1150; I-95 SB at MM 168.1

Page 1: I-95 SOUTH | CLOSED AHEAD | FOLLOW **DETOUR** 

**DMS 1870** 

Page 1: I-95 SOUTH | CLOSED | USE ALT ROUTE

DMS 2190; DMS 2180; DMS 2090; DMS 1460; DMS 1470; DMS 1480; DMS 1490; DMS 240; DMS 450; DMS 1060;

DMS 1290; DMS 3060; DMS 3050; DMS 3020; DMS 2150;

DMS 2160; DMS 2170; DMS 1940; DMS 1950; DMS 1900;

DMS 1890; DMS 1370

Page 1: I-95 SOUTH | CLOSED | AT EXIT 166

Page 2: USE | ALTERNATE | ROUTES

#### **I-95 NORTHBOUND**

#### TRAFFIC CONTROL POSTS

Post 1N – Close ramp indicated on map

Post 2N - Close ramp indicated on map

Post 3N - Facilitate left-turn traffic from US 1 (Richmond Hwy) NB onto Rte 611 (Telegraph Rd) NB

Post 4N – Facilitate left-turn traffic from Rte 611 (Telegraph Rd) NB onto Rte 613 (Fairfax County Pkwy) NB

#### **DETOUR ROUTING INSTRUCTIONS**

- Take Exit 161 to US 1 (Richmond Hwy) NB
- Continue along US 1 (Richmond Hwy) for 3.7 mi.
- Turn LEFT onto Rte 611 (Telegraph Rd) NB
- Continue along Rte 611 (Telegraph Rd) for 1.4 mi.
- Turn LEFT onto Rte 613 (Fairfax County Pkwy) NB
- Continue along Rte 613 (Fairfax County Pkwy) for 1.1 mi.
- Exit RIGHT and merge onto I-95 NB

#### CHANGABLE MESSAGE SIGNS

DMS 820; I-95 NB at MM 159.9

Page 1: I-95 NORTH | CLOSED AT EX 163 | FOLLOW **DETOUR** 

DMS 1880

Page 1: I-95 NORTH | CLOSED AHEAD | USE ALTERNATE ROUTE

DMS 1760

Page 1: FOLLOW DETOUR | TO I-95 NORTH

DMS 1750; DMS 1670; DMS 760; DMS 1840; DMS 1740; DMS 1990; DMS 1730; DMS 1930; DMS 1810; DMS 1720;

**DMS 700** 

Page 1: I-95 NORTH | CLOSED | AT EXIT 163

Page 2: USE | ALTERNATE | ROUTES

#### COORDINATING AGENCIES

McConnell PSTOC	
Virginia State Police – Area Office 48	









Intersection	Operated By	Control Type*	Operation Type**
US 1 (Richmond Hwy) @ Gunston Rd	VDOT	Remote	TBC
US 1 (Richmond Hwy) @ Dutchman Dr	VDOT	Remote	
US 1 (Richmond Hwy) @ Cherwek Dr	VDOT	Remote	
US 1 (Richmond Hwy) @ Armistead Rd	VDOT	Remote	TBC
US 1 (Richmond Hwy) @ Rte 642 (Lorton Rd)	VDOT	Remote	TBC
US 1 (Richmond Hwy) @ Rte 638 (Pohick Rd)	VDOT	Remote	TBC
US 1 (Richmond Hwy) @ Rte 611 (Telegraph Rd)	VDOT	Remote	TBC
Rte 611 (Telegraph Rd) @ Belvoir Woods Pkwy	VDOT	Remote	TBC
Rte 611 (Telegraph Rd) @ Lockport Pl	VDOT	Remote	
Rte 611 (Telegraph Rd) @ Rte 286 (Fairfax County Pkwy)	VDOT	Remote	
Rte 286 (Fairfax County Pkwy) @ Terminal Rd	VDOT	Remote	
Rte 286 (Fairfax County Pkwy) @ Loisdale Rd	VDOT	Remote	

<sup>\*</sup> Control Type: Remote or On-Site



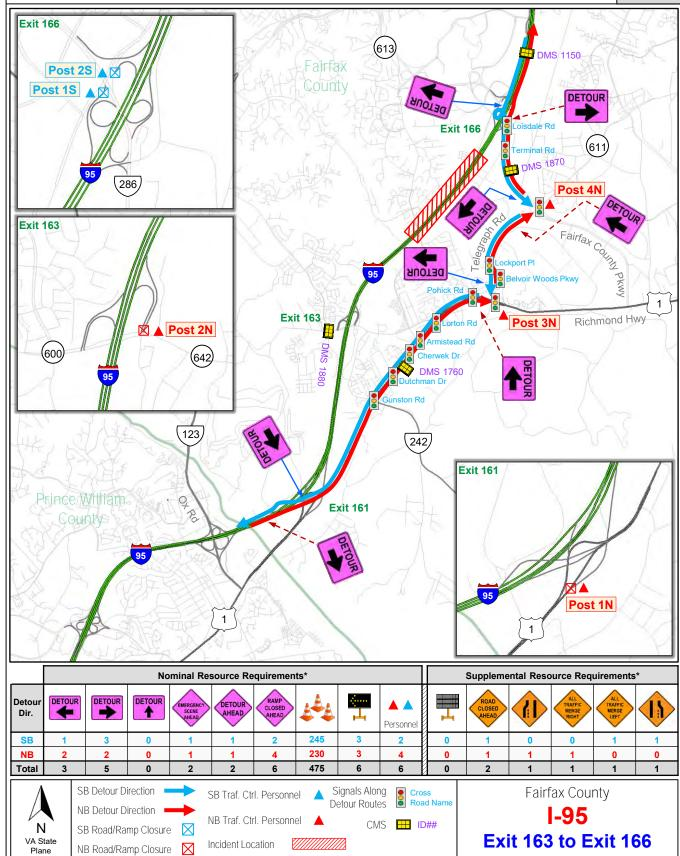






<sup>\*\*</sup> C = Coordinated; U = Uncoordinated; TBC = Time-Base Coordinated

Sheet 3 of 3









## I-95 SOUTHBOUND

#### TRAFFIC CONTROL POSTS

Post 1S - Close ramp indicated on map

#### **DETOUR ROUTING INSTRUCTIONS**

- Take Exit 163 to Rte 642 (Lorton Rd) EB
- Turn LEFT onto Rte 642 (Lorton Rd) EB
- Continue along Rte 642 (Lorton Rd) for 1.1 mi.
- Turn RIGHT onto US 1 (Richmond Hwy) SB
- Continue along US 1 (Richmond Hwy) for 2.3 mi.
- Exit LEFT to merge onto I-95 SB

#### **CHANGEABLE MESSAGE SIGNS\*\*\*\***

PCMS; I-95 SB 1.0 mi. prior to Exit 163
Page 1: I-95 S | CLOSED | AHEAD
Page 2: FOLLOW | DETOUR

DMS 1880

Page 1: I-95 SOUTH | CLOSED AHEAD | USE

ALTERNATE ROUTE

DMS 2190; DMS 2180; DMS 2090; DMS 1460; DMS 1470; DMS 1480; DMS 1490; DMS 240; DMS 450; DMS 1060; DMS 1290; DMS 3060; DMS 3050; DMS 3020; DMS 2150; DMS 2160; DMS 2170; DMS 1940; DMS 1950; DMS 1900;

DMS 1890: DMS 1370

Page 1: I-95 SOUTH | CLOSED | AT EXIT 163

Page 2: USE | ALTERNATE | ROUTES

#### **I-95 NORTHBOUND**

TRAFFIC CONTROL POSTS

Post 1N – Close ramp indicated on map Post 2N – Facilitate left-turn traffic from US 1 (Richmond Hwy) NB onto Rte 642 (Lorton Rd) WB

#### **DETOUR ROUTING INSTRUCTIONS**

- Take Exit 161 to US 1 (Richmond Hwy) NB
- Continue along US 1 (Richmond Hwy) for 2.9 mi.
- Turn LEFT onto Rte 642 (Lorton Rd) WB
- Continue along Rte 642 (Lorton Rd) for 1.0 mi.
- · Exit RIGHT to merge onto I-95 NB

#### **CHANGABLE MESSAGE SIGNS**

DMS 820; I-95 NB at MM 159.9

Page 1: I-95 NORTH | CLOSED AT EX 161 | FOLLOW

**DETOUR** 

DMS 1750; DMS 1670; DMS 760; DMS 1840; DMS 1740; DMS 1990; DMS 1730; DMS 1930; DMS 1810; DMS 1720;

DMS 700

Page 1: I-95 NORTH | CLOSED | AT EXIT 161

Page 2: USE | ALTERNATE | ROUTES

#### **COORDINATING AGENCIES**

McConnell PSTOC	Virginia State Police – Area Office 48	

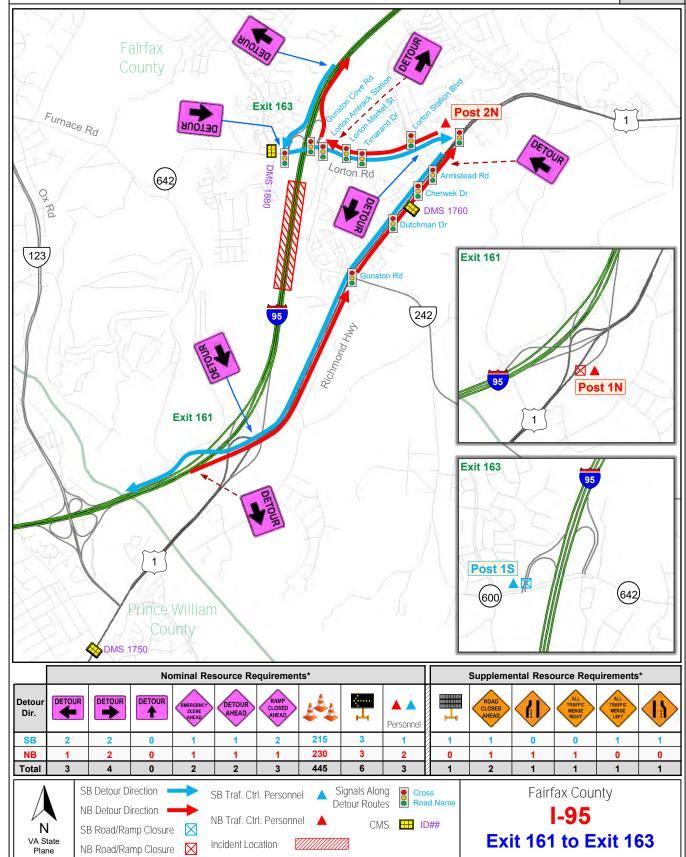
#### SIGNALS ALONG DETOUR ROUTES

Intersection	Operated By	Control Type*	Operation Type**
US 1 (Richmond Hwy) @ Gunston Rd	VDOT	Remote	TBC
US 1 (Richmond Hwy) @ Dutchman Dr	VDOT	Remote	
US 1 (Richmond Hwy) @ Cherwek Dr	VDOT	Remote	
US 1 (Richmond Hwy) @ Armistead Rd	VDOT	Remote	TBC
US 1 (Richmond Hwy) @ Rte 642 (Lorton Rd)	VDOT	Remote	TBC
Rte 642 (Lorton Rd) @ Lorton Station Rd	VDOT	Remote	TBC
Rte 642 (Lorton Rd) @ Timarand Dr	VDOT	Remote	
Rte 642 (Lorton Rd) @ Lorton Market St	VDOT	Remote	TBC
Rte 642 (Lorton Rd) @ Lorton Amtrack Station	VDOT	Remote	TBC
Rte 642 (Lorton Rd) @ Gunston Cove Rd	VDOT	Remote	TBC
Rte 642 (Lorton Rd) @ I-95 SB Off-Ramp	VDOT	Remote	















# I-95 SOUTHBOUND

TRAFFIC CONTROL POSTS

Post 1S – Close ramp indicated on map

#### **DETOUR ROUTING INSTRUCTIONS**

- Take Exit 161 to US 1 (Jefferson Davis Hwy) SB
- Continue along US 1 (Jefferson Davis Hwy) for 1.8
- Turn RIGHT onto Rte 123 (Gordon Blvd) NB
- Continue along Rte 123 (Gordon Blvd) for 0.5 mi.
- Take RIGHT Exit to merge onto I-95 SB

#### CHANGEABLE MESSAGE SIGNS\*\*\*\*

DMS 1160; I-95 SB at MM 162.7; DMS 1330

Page 1: I-95 SOUTH | CLOSED AHEAD | FOLLOW **DETOUR** 

DMS 2190; DMS 2180; DMS 2090; DMS 1460; DMS 1470;

DMS 1480; DMS 1490; DMS 240; DMS 450; DMS 1060;

DMS 1290; DMS 3050; DMS 3020; DMS 2150; DMS 2160; DMS 2170; DMS 1940; DMS 1950; DMS 1870; DMS 1150;

DMS 1880; DMS 1900; DMS 1890; DMS 1370

Page 1: I-95 SOUTH | CLOSED | AT EXIT 161

Page 2: USE | ALTERNATE | ROUTES

#### **I-95 NORTHBOUND**

TRAFFIC CONTROL POSTS

Post 1N – Close ramp indicated on map

Post 2N - Close ramp indicated on map

Post 3N – Facilitate left-turn traffic from Rte 123 (Gordon Blvd) SB onto US 1 (Richmond Hwy) NB

#### **DETOUR ROUTING INSTRUCTIONS**

- Take Exit 160A to Rte 123 (Gordon Blvd) SB
- Continue along Rte 123 (Gordon Blvd) for 0.4 mi.
- Turn LEFT along to US 1 (Jefferson Davis Hwy) NB
- Continue along US 1 (Jefferson Davis Hwy) for 1.1
- Keep RIGHT to merge onto I-95 NB

#### CHANGABLE MESSAGE SIGNS

DMS 820; I-95 SB at MM 159.9

Page 1: I-95 NORTH | CLOSED AHEAD | FOLLOW

**DETOUR** 

DMS 1750; DMS 1670; DMS 760; DMS 1840; DMS 1740; DMS 1990; DMS 1730; DMS 1930; DMS 1810; DMS 1720;

**DMS 700** 

Page 1: I-95 NORTH | CLOSED | AT EXIT 160

Page 2: USE | ALTERNATE | ROUTES

#### **COORDINATING AGENCIES**

McConnell PSTOC	Virginia State Police – Area Office 11	
Prince William County Police	Virginia State Police – Area Office 48	

Intersection	Operated By	Control Type*	Operation Type**
Rte 123 (Gordon Blvd) @ Annapolis Way	VDOT	Remote	TBC
Rte 123 (Gordon Blvd) @ Horner Rd	VDOT	Remote	TBC
Rte 123 (Gordon Blvd) @ US 1 (Richmond Hwy)	VDOT	Remote	
US 1 (Richmond Hwy) @ Annapolis Way	VDOT	Remote	TBC
US 1 (Richmond Hwy) @ Rte 611 (Furnace Rd)	VDOT	Remote	TBC

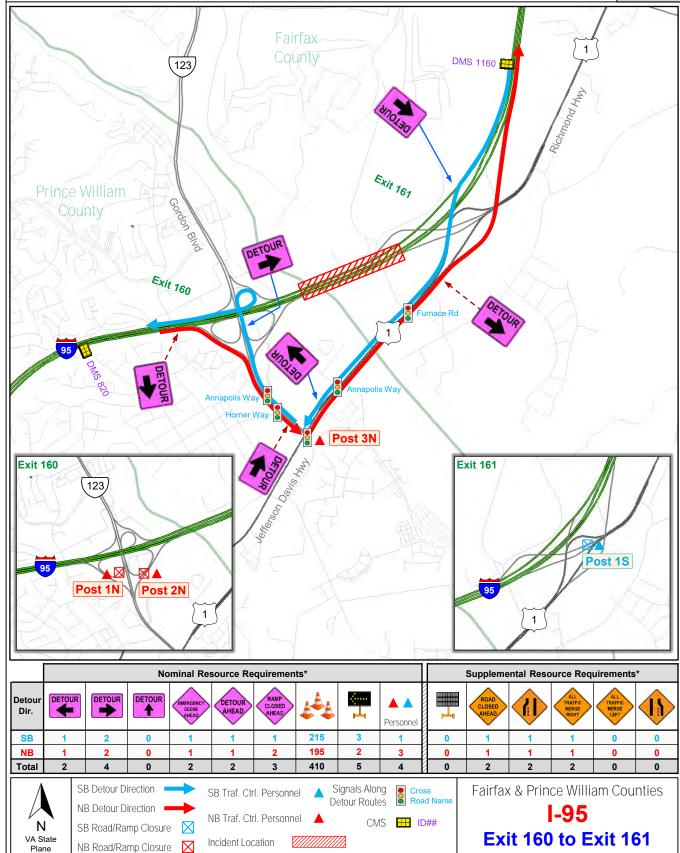
<sup>\*</sup> Control Type: Remote or On-Site







<sup>\*\*</sup> C = Coordinated; U = Uncoordinated; TBC = Time-Base Coordinated









#### **I-95 SOUTHBOUND**

#### TRAFFIC CONTROL POSTS

Post 1S – Close ramp indicated on map Post 2S - Close ramp indicated on map

Post 3S – Close ramp indicated on map

#### **DETOUR ROUTING INSTRUCTIONS**

- Take Exit 161 to US 1 (Jefferson Davis Hwy) SB
- Continue along US 1 (Jefferson Davis Hwy) for 2.6
- Turn RIGHT onto Rte 294 (Prince William Pkwy) WB
- Continue along Rte 294 (Prince William Pkwy) for 1.4
- Turn LEFT to merge onto I-95 SB

#### CHANGEABLE MESSAGE SIGNS\*\*\*\*

DMS 1160; I-95 SB at MM 162.7; DMS 1330

Page 1: I-95 SOUTH | CLOSED AHEAD | FOLLOW

**DETOUR** 

DMS 1750

Page 1: I-95 SOUTH | CLOSED AHEAD | USE ALTERNATE ROUTE

DMS 2190; DMS 2180; DMS 2090; DMS 1460; DMS 1470; DMS 1480; DMS 1490; DMS 1060; DMS 1290; DMS 3050;

DMS 3020; DMS 2150; DMS 2160; DMS 2170; DMS 1940;

DMS 1950; DMS 1870; DMS 1150; DMS 1880; DMS 1900;

DMS 1890; DMS 1370

Page 1: I-95 SOUTH | CLOSED | AT EXIT 161

Page 2: USE | ALTERNATE | ROUTES

#### **I-95 NORTHBOUND**

TRAFFIC CONTROL POSTS Post 1N - Close ramp indicated on map

Post 2N - Close ramp indicated on map

Post 3N – Facilitate left-turn traffic from Rte 294 (Prince William Pkwy) EB onto US 1 (Jefferson Davis Hwy) NB

#### **DETOUR ROUTING INSTRUCTIONS**

- Take Exit 158A to Rte 294 (Prince William Pkwy) EB
- Continue along Rte 294 (Prince William Pkwy) for 0.9
- Turn LEFT onto US 1 (Jefferson Davis Hwy) NB
- Continue along US 1 (Jefferson Davis Hwy) for 2.3
- Keep RIGHT to merge onto I-95 NB

#### CHANGABLE MESSAGE SIGNS

PCMS; I-95 NB 1.0 mi. prior to Exit 160 Page 1: I-95 N | CLOSED | AHEAD Page 2: USE | ALT | ROUTES

DMS 1670; DMS 1840

Page 1: I-95 NORTH | CLOSED AHEAD | USE

ALTERNATE ROUTE

DMS 760; DMS 1740; DMS 1990; DMS 1730; DMS 1930;

DMS 1810; DMS 1720; DMS 700; DMS 1350

Page 1: I-95 NORTH | CLOSED | AT EXIT 158

Page 2: USE | ALTERNATE | ROUTES

#### COORDINATING AGENCIES

	McConnell PSTOC	Virginia State Police – Area Office 11	
	Prince William County Police		
١	Virginia State Police – Area Office 48		

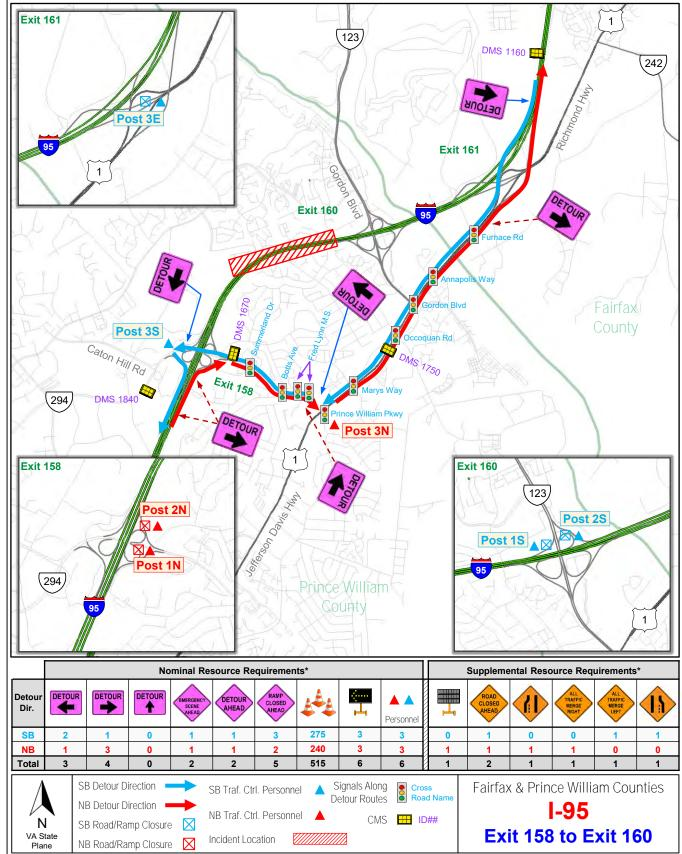
Intersection	Operated By	Control Type*	Operation Type**
Rte 249 (Prince William Pkwy) @ Summerland Pkwy	VDOT	Remote	U
Rte 249 (Prince William Pkwy) @ Botts Ave	VDOT	Remote	U
Rte 249 (Prince William Pkwy) @ Church Hill Dr	VDOT	Remote	U
Rte 249 (Prince William Pkwy) @ US 1 (Jefferson Davis Hwy)	VDOT	Remote	
US 1 (Jefferson Davis Hwy) @ Marys Way	VDOT	Remote	
US 1 (Jefferson Davis Hwy) @ Occoquan Rd	VDOT	Remote	TBC
US 1 (Jefferson Davis Hwy) @ Rte 123 (Gordon Blvd)	VDOT	Remote	TBC
US 1 (Jefferson Davis Hwy) @ Annnapolis Way	VDOT	Remote	TBC
US 1 (Richmond Hwy) @ Rte 611 (Furnace Rd)	VDOT	Remote	TBC

<sup>\*\*</sup> C = Coordinated; U = Uncoordinated; TBC = Time-Base Coordinated \* Control Type: Remote or On-Site















#### **I-95 SOUTHBOUND**

#### TRAFFIC CONTROL POSTS

Post 1S – Facilitate left-turn traffic from Rte 294 (Prince William Pkwy) WB onto I-95 SB ramp

#### **DETOUR ROUTING INSTRUCTIONS**

- Take Exit 158B to Rte 294 (Prince William Pkwy) WB
- Take immediate LEFT to merge back onto I-95 SB

## CHANGEABLE MESSAGE SIGNS\*\*\*\*

PCMS; I-95 SB 1.0 mi. prior to Exit 158 Page 1: I-95 S | CLOSED | AHEAD Page 2: FOLLOW | DETOUR

DMS 1750

Page 1: I-95 SOUTH | CLOSED AHEAD | USE ALT ROUTE

DMS 2190; DMS 2180; DMS 2090; DMS 1460; DMS 1470; DMS 1480; DMS 1490; DMS 1060; DMS 1290; DMS 3050; DMS 3020; DMS 2150; DMS 2160; DMS 2170; DMS 1940; DMS 1950; DMS 1870; DMS 1150; DMS 1880; DMS 1900;

DMS 1890; DMS 1370

Page 1: I-95 SOUTH | CLOSED | AT EXIT 158

Page 2: USE | ALTERNATE | ROUTES

#### **I-95 NORTHBOUND**

#### TRAFFIC CONTROL POSTS

Post 1N – Close ramp indicated on map

Post 2N – Facilitate left-turn traffic from Rte 294 (Prince William Pkwy) EB onto US 1 (Jefferson Davis Hwy) NB

#### **DETOUR ROUTING INSTRUCTIONS\*\*\***

- Take Exit 158A to Rte 294 (Prince William Pkwy) EB
- Continue along Rte 294 (Prince William Pkwy) for 0.9
- Turn LEFT onto US 1 (Jefferson Davis Hwy) NB
- Continue along US 1 (Jefferson Davis Hwy) for 2.3 mi.
- Keep RIGHT to merge onto I-95 NB

\*\*\*DETOUR TRAFFIC USE C/D LANES IF POSSIBLE

#### **CHANGABLE MESSAGE SIGNS**

PCMS; I-95 NB 1.0 mi. prior to Exit 160 Page 1: I-95 N | CLOSED | AHEAD

Page 2: FOLLOW | DETOUR

DMS 1670; 1840

Page 1: I-95 | CLOSED AHEAD | USE ALT ROUTE

DMS 1750

Page 1: I-95 DETOUR | FOLLOW SIGNS | TO I-95

**NORTH** 

DMS 760; DMS 1740; DMS 1990; DMS 1730; DMS 1930;

DMS 1810; DMS 1720; DMS 700; DMS 1350
Page 1: I-95 NORTH | CLOSED | AT EXIT 158

Page 2: USE | ALTERNATE | ROUTES

#### **COORDINATING AGENCIES**

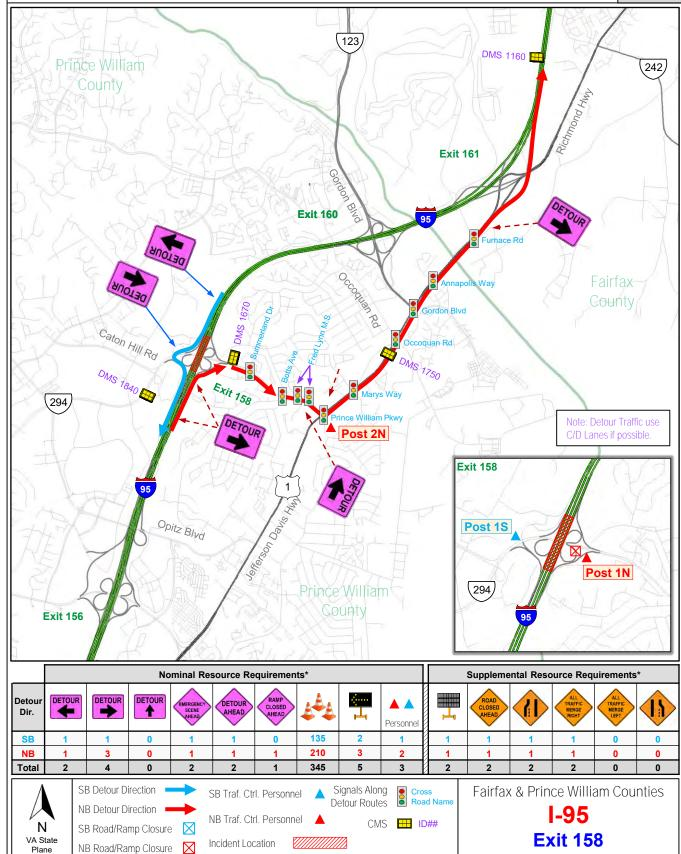
McConnell PSTOC	Virginia State Police – Area Office 11	
Prince William County Police		
Virginia State Police – Area Office 48		

Intersection	Operated By	Control Type*	Operation Type**
Rte 249 (Prince William Pkwy) @ Summerland Pkwy	VDOT	Remote	U
Rte 249 (Prince William Pkwy) @ Botts Ave	VDOT	Remote	U
Rte 249 (Prince William Pkwy) @ Church Hill Dr	VDOT	Remote	U
Rte 249 (Prince William Pkwy) @ US 1 (Jefferson Davis Hwy)	VDOT	Remote	
US 1 (Jefferson Davis Hwy) @ Marys Way	VDOT	Remote	
US 1 (Jefferson Davis Hwy) @ Occoquan Rd	VDOT	Remote	TBC
US 1 (Jefferson Davis Hwy) @ Rte 123 (Gordon Blvd)	VDOT	Remote	TBC
US 1 (Jefferson Davis Hwy) @ Annnapolis Way	VDOT	Remote	TBC
US 1 (Richmond Hwy) @ Rte 611 (Furnace Rd)	VDOT	Remote	TBC















#### **I-395 NORTHBOUND I-395 SOUTHBOUND** TRAFFIC CONTROL POSTS TRAFFIC CONTROL POSTS Post 1S – Close ramp indicated on map Post 1N – Close ramp indicated on map Post 2S - Close ramp indicated on map Post 2N - Close ramp indicated on map Post 3S – Facilitate left-turn traffic from Rte 420 (Seminary Post 3N – Facilitate left-turn traffic from Rte 236 (Duke St) Rd) WB onto N Beauregard St SB EB onto Rte 401 (N Van Dorn St) NB Post 4S – Facilitate left-turn traffic from N Beauregard St SB onto Rte 236 (Duke St) EB **DETOUR ROUTING INSTRUCTIONS DETOUR ROUTING INSTRUCTIONS** • Take Exit 4 to Rte 420 (Seminary Rd) EB • Take Exit 3 to Rte 236 (Duke St) EB • Continue along Rte 420 (Seminary Rd) for 0.2 mi. • Continue along Rte 236 (Duke St) for 0.2 mi. Turn LEFT onto N Beauregard St SB • Take Exit to Rte 401 (N Van Dorn St) • Continue along N Beauregard St for 2.0 mi. • Turn LEFT onto Rte 401 (N Van Dorn St) NB • Turn LEFT onto Rte 236 (Duke St) EB • Continue along Rte 401 (N Van Dorn St) for 1.7 mi. Continue along Rte 236 (Duke St) for 0.2 mi. Take RIGHT onto Kenmore Ave NB Take RIGHT exit for the I-395 SB access ramp • Continue along Kenmore Ave for 0.1 mi. Take RIGHT exit for the I-395 NB access ramp **CHANGEABLE MESSAGE SIGNS\*\*\*\*** CHANGEABLE MESSAGE SIGNS\*\*\*\* PCMS; I-395 SB 1.0 mi. prior to Exit 4 DMS 980; I-395 NB at MM 1.6 Page 1: I-395 S | CLOSED | AHEAD Page 1: I-395 N | CLOSED | AHEAD

#### **COORDINATING AGENCIES**

Page 2: USE | ALT | ROUTE

Page 2: FOLLOW | DETOUR

PCMS; I-395 SB 3.0 mi. prior to Exit 4

Page 1: I-395 S | CLOSED | AHEAD

Alexandria Police	Virginia State Police - Area Office 45	
Alexandria T&ES	McConnell PSTOC	

Page 2: FOLLOW | DETOUR

Page 2: USE | ALT | ROUTE

PCMS; I-395 NB 3.0 mi. prior to Exit 3

Page 1: I-395 N | CLOSED | AHEAD









Intersection	Operated By	Control Type*	Operation Type**
Rte 236 (Duke St) @ N Beauregard St	VDOT		
Rte 236 (Duke St) @ Oasis Dr	VDOT		
Rte 236 (Duke St) @ S Walker St	City of Alexandria	Remote	TBC
Rte 236 (Duke St) @ Rte 401 (N Van Dorn St)	City of Alexandria	Remote	TBC
Rte 401 (N Van Dorn St) @ Holmes Run Pkwy	City of Alexandria	Remote	TBC
Rte 401 (N Van Dorn St) @ Taney Ave	City of Alexandria	Remote	TBC
Rte 401 (N Van Dorn St) @ Richenbacher Ave	City of Alexandria	Remote	TBC
Rte 401 (N Van Dorn St) @ Maris Ave	City of Alexandria	On-Site	Hawk Signal
Rte 401 (N Van Dorn St) @ Kenmore Ave	City of Alexandria	Remote	TBC
Rte 420 (Seminary Rd) Exit Ramp @ Kenmore Ave	VDOT		
Rte 420 (Seminary Rd) @ Mark Center Ave	City of Alexandria	Remote	TBC
Rte 420 (Seminary Rd) @ N Beauregard St	City of Alexandria	Remote	TBC
N Beauregard St @ Mark Center Dr	City of Alexandria	Remote	TBC
N Beauregard St @ N Highview Ln	City of Alexandria	Remote	TBC
N Beauregard St @ Rayburn Ave	City of Alexandria	Remote	TBC
N Beauregard St @ Reading Ave	City of Alexandria	Remote	TBC
N Beauregard St @ Sanger Ave	City of Alexandria	Remote	TBC
N Beauregard St @ N Morgan St	City of Alexandria	On-Site	U
N Beauregard St @ N Armistead St	City of Alexandria	On-Site	U
N Beauregard St @ Quantrell Ave	City of Alexandria	On-Site	U
N Beauregard St @ Lincolnia Rd	VDOT	Yes	
N Beauregard St @ N Chambliss St	VDOT	Yes	

<sup>\*</sup> Control Type: Remote or On-Site










<sup>\*\*</sup> C = Coordinated; U = Uncoordinated; TBC = Time-Base Coordinated

Sheet 3 of 3









#### **I-395 NORTHBOUND I-395 SOUTHBOUND** TRAFFIC CONTROL POSTS TRAFFIC CONTROL POSTS Post 1N – Facilitate left-turn traffic from Rte 236 (Duke St) Post 1S – Close ramp indicated on map EB onto Rte 401(N Van Dorn St) NB Post 2S - Facilitate left-turn traffic from Quantrell Ave WB onto N Beauregard St SB Post 3S – Facilitate left-turn traffic from N Beauregard St SB onto Rte 236 (Little River Tpke) EB **DETOUR ROUTING INSTRUCTIONS** DETOUR ROUTING INSTRUCTIONS Take Exit 3 to Quantrell Ave NB Take Exit 3A to Rte 236 (Duke St) EB • Continue along Quantrell Ave for 0.2 mi. • Continue along Rte 236 (Duke St) for 0.2 mi. • Take Exit to Rte 401 (N Van Dorn St) NB Turn LEFT onto N Beauregard St SB • Continue along N Beauregard St for 0.5 mi. • Turn LEFT onto Rte 401 (N Van Dorn St) NB Turn LEFT onto Rte 236 (Duke St) EB Continue along Rte 401 (N Van Dorn St) for 0.2 mi. • Continue along Rte 236 (Duke St) for 0.2 mi. • Take Exit to Rte 236 (Duke St) WB Take RIGHT exit for the I-395 SB access ramp • Continue along Rte 236 (Duke St) for 0.3 mi. • Take RIGHT exit for the I-395 NB access ramp CHANGEABLE MESSAGE SIGNS\*\*\*\* CHANGEABLE MESSAGE SIGNS\*\*\*\*

PCMS; I-395 SB 1.0 mi. prior to Exit 3
Page 1: I-395 S | CLOSED | AHEAD
Page 2: FOLLOW | DETOUR
PCMS; I-395 SB 3.0 mi. prior to Exit 3
Page 1: I-395 S | CLOSED | AHEAD
Page 2: USE | ALT | ROUTE

DMS 980; I-395 NB at MM 1.6

Page 1: I-395 N | CLOSED | AHEAD Page 2: FOLLOW | DETOUR

PCMS; I-395 NB 3.0 mi. prior to Exit 3 Page 1: I-395 N | CLOSED | AHEAD

Page 2: USE | ALT | ROUTE

#### COORDINATING AGENCIES

Alexandria Police	Virginia State Police - Area Office 45	
Alexandria T&ES	McConnell PSTOC	

Intersection	Operated By	Control Type*	Operation Type**
Rte 236 (Duke St) @ N Beauregard St	VDOT		
Rte 236 (Duke St) @ Oasis Dr	VDOT		
Rte 236 (Duke St) @ S Walker St	City of Alexandria	Remote	TBC
Rte 236 (Duke St) @ Rte 401 (N Van Dorn St)	City of Alexandria	Remote	TBC
Quantrell Ave @ N Armistead St	City of Alexandria	On-Site	U
N Beauregard St @ Quantrell Ave	City of Alexandria	On-Site	U
N Beauregard St @ Lincolnia Rd	VDOT		
N Beauregard St @ N Chambliss St	VDOT		

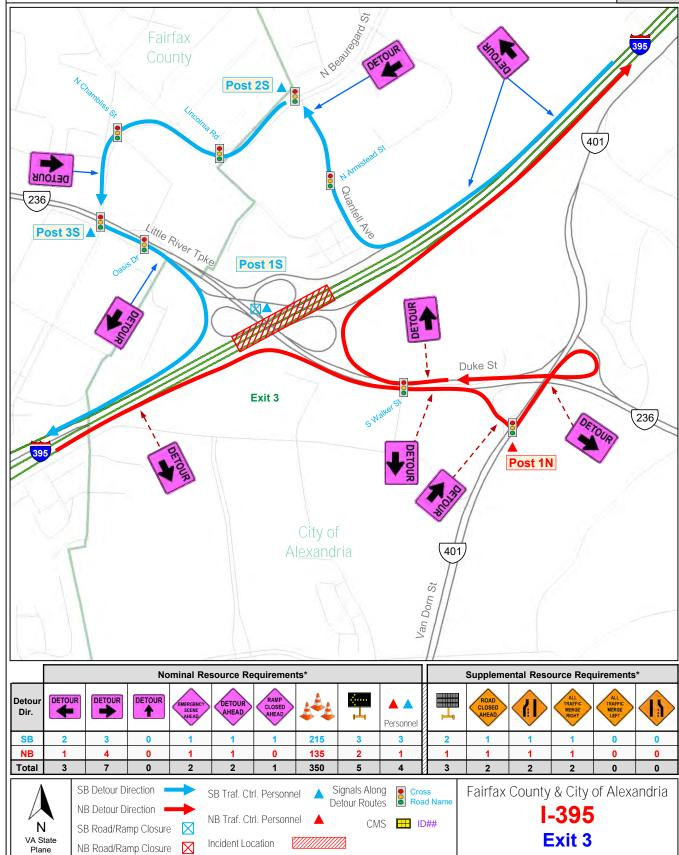
<sup>\*</sup> Control Type: Remote or On-Site







<sup>\*\*</sup> C = Coordinated; U = Uncoordinated; TBC = Time-Base Coordinated









#### **I-395 SOUTHBOUND**

TRAFFIC CONTROL POSTS

Post 1S - Close ramp indicated on map Post 2S - Close ramp indicated on map

Post 3S - Close ramp indicated on map

Post 4S - Close ramp indicated on map

#### **DETOUR ROUTING INSTRUCTIONS**

- Take Exit 3A to Rte 236 (Duke St) EB
- Continue along Rte 236 (Duke St) EB for 0.4 mi.
- Turn RIGHT onto Rte 613 (S Van Dorn St) SB
- Continue along Rte 613 (S Van Dorn St) for 1.4 mi.
- Take RIGHT exit for the I-495 EB access ramp
- Continue along I-495 for 0.8 mi.
- Take LEFT exit for the I-95 SB access ramp

#### **I-395 NORTHBOUND**

TRAFFIC CONTROL POSTS

Post 1N – Close ramp indicated on map

Post 2N - Close ramp indicated on map

Post 3N - Close ramp indicated on map

Post 4N - Close ramp indicated on map

Post 5N – Facilitate left-turn traffic from I-95 NB ramp onto Rte 613 (S Van Dorn St) NB

#### DETOUR ROUTING INSTRUCTIONS (I-395 NB)\*\*\*

- Take Exit 173 to Rte 613 (Van Dorn St)
- Turn LEFT onto Rte 613 (S Van Dorn St) NB
- Continue along Rte 613 (S Van Dorn St) for 1.6 mi.
- Turn RIGHT onto Rte 236 (Duke St) WB
- Continue along Rte 236 (Duke St) for 0.5 mi
- Take RIGHT exit for the I-395 NB access ramp

#### DETOUR ROUTING INSTRUCTIONS (I-495 WB/I-95 SB)\*\*\*

- Take Exit 173 to Rte 613 (Van Dorn St)
- Turn LEFT onto Rte 613 (S Van Dorn St) NB
- Continue along Rte 613 (S Van Dorn St) for 1.6 mi.
- Turn RIGHT onto Rte 236 (Duke St) WB
- Continue along Rte 236 (Duke St) for 0.5 mi
- Take RIGHT exit for the I-395 NB access ramp

#### DETOUR ROUTING INSTRUCTIONS (I-495 EB)\*\*\*

- Take Exit 173 to Rte 613 (Van Dorn St)
- Turn LEFT onto Rte 613 (S Van Dorn St) NB
- Continue along Rte 613 (S Van Dorn St) for 1.6 mi.
- Turn RIGHT onto Rte 236 (Duke St) WB
- Continue along Rte 236 (Duke St) for 0.5 mi
- Take RIGHT exit for the I-395 NB access ramp

#### \*\*\*DETOURS OCCUR SIMULTANEOUSLY

#### CHANGEABLE MESSAGE SIGNS\*\*\*\*

PCMS; I-395 SB 1.0 mi. prior to Exit 3 Page 1: I-395 S | CLOSED | AHEAD Page 2: FOLLOW | DETOUR PCMS; I-395 SB 3.0 mi. prior to Exit 3

Page 1: I-395 S | CLOSED | AHEAD

Page 2: USE | ALT | ROUTE

#### OTHER CHANGEABLE MESSAGE SIGNS\*\*\*\*

NONF

#### CHANGEABLE MESSAGE SIGNS\*\*\*\*

PCMS; I-95 NB 1.0 mi. prior to Exit 170 Page 1: I-395 N | CLOSED | AHEAD Page 2: FOLLOW | DETOUR

DMS 2090; I-495 WB/I-95 SB at MM 54.0 Page 1: I-395 N | CLOSED | AHEAD

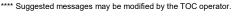
Page 2: USE | ALT | ROUTE

#### OTHER CHANGEABLE MESSAGE SIGNS\*\*\*\*

CMS 3060, 2060

Page 1: I-395 N | CLOSED AT | I-95

Page 2: EXPECT | DELAYS | USE ALT ROUTE











#### **COORDINATING AGENCIES**

Alexandria Police	Virginia State Police - Area Office 45	
Alexandria T&ES	McConnell PSTOC	

Intersection	Operated By	Control Type*	Operation Type**
Rte 613 (S Van Dorn St) @ I-495 EB/I-95 SB Ramp	VDOT		
Rte 613 (S Van Dorn St) @ Farrington Ave/Eisenhower Ave	City of Alexandria	Remote	TBC
Rte 613 (S Van Dorn St) @ Courtney Ave	City of Alexandria	Remote	TBC
Rte 613 (S Van Dorn St) @ S Pickett St	City of Alexandria	Remote	TBC
Rte 613 (S Van Dorn St) @ Edsall Rd	City of Alexandria	Remote	TBC
Rte 613 (S Van Dorn St) @ Stevenson Ave	City of Alexandria	Remote	TBC
Rte 613 (S Van Dorn St) @ I-495 EB Entrance Ramp	VDOT		
Rte 613 (S Van Dorn St) @ I-495 WB Entrance Ramp	City of Alexandria	Remote	TBC

<sup>\*</sup> Control Type: Remote or On-Site



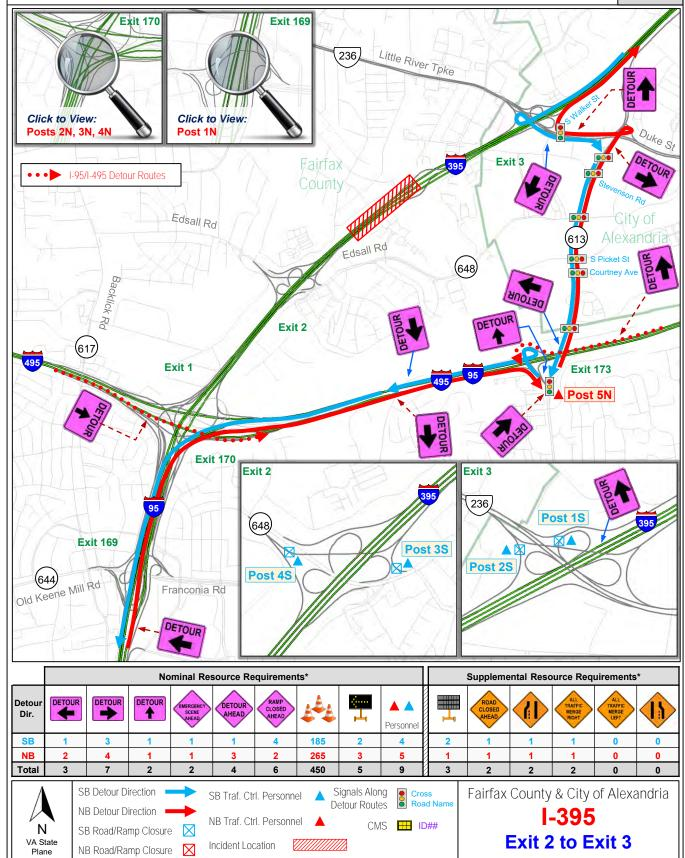






<sup>\*\*</sup> C = Coordinated; U = Uncoordinated; TBC = Time-Base Coordinated

Sheet 3 of 5











Exit 2 to Exit 3





Incident Location

Ν

VA State

Plane

SB Road/Ramp Closure

NB Road/Ramp Closure

Signals Along

**Detour Routes** 

CMS

**Ⅲ** ID##



Fairfax County & City of Alexandria

**I-395** 

Exit 2 to Exit 3





SB Traf. Ctrl. Personnel

NB Traf. Ctrl. Personnel

Incident Location

SB Detour Direction

NB Detour Direction

VA State

Plane

SB Road/Ramp Closure

NB Road/Ramp Closure

#### **I-395 NORTHBOUND I-395 SOUTHBOUND** TRAFFIC CONTROL POSTS TRAFFIC CONTROL POSTS Post 1S - Close ramp indicated on map Post 1N - Close ramp indicated on map Post 2S - Close ramp indicated on map Post 2N - Close ramp indicated on map Post 3S - Close ramp indicated on map Post 3N - Close ramp indicated on map Post 4N - Close ramp indicated on map Post 5N – Facilitate left-turn traffic from I-95 NB ramp onto Rte 613 (S Van Dorn St) NB DETOUR ROUTING INSTRUCTIONS (I-395 NB)\*\*\* **DETOUR ROUTING INSTRUCTIONS** • Take Exit 3A to Rte 236 (Duke St) EB • Take Exit 173 to Rte 613 (Van Dorn St) • Continue along Rte 236 (Duke St) EB for 0.4 mi. • Turn LEFT onto Rte 613 (S Van Dorn St) NB • Turn RIGHT onto Rte 613 (S Van Dorn St) SB • Continue along Rte 613 (S Van Dorn St) for 1.6 mi. • Continue along Rte 613 (S Van Dorn St) for 1.4 mi. • Turn RIGHT onto Rte 236 (Duke St) WB • Take RIGHT exit for the I-495 EB access ramp • Continue along Rte 236 (Duke St) for 0.5 mi • Continue along I-495 for 0.8 mi. • Take RIGHT exit for the I-395 NB access ramp • Take LEFT exit for the I-95 SB access ramp DETOUR ROUTING INSTRUCTIONS (I-495 WB/I-95 SB)\*\*\* • Take Exit 173 to Rte 613 (Van Dorn St) • Turn LEFT onto Rte 613 (S Van Dorn St) NB • Continue along Rte 613 (S Van Dorn St) for 1.6 mi. • Turn RIGHT onto Rte 236 (Duke St) WB Continue along Rte 236 (Duke St) for 0.5 mi • Take RIGHT exit for the I-395 NB access ramp DETOUR ROUTING INSTRUCTIONS (I-495 EB)\*\*\* • Take Exit 173 to Rte 613 (Van Dorn St) • Turn LEFT onto Rte 613 (S Van Dorn St) NB • Continue along Rte 613 (S Van Dorn St) for 1.6 mi. • Turn RIGHT onto Rte 236 (Duke St) WB





Continue along Rte 236 (Duke St) for 0.5 mi
Take RIGHT exit for the I-395 NB access ramp

\*\*\*DETOURS OCCUR SIMULTANEOUSLY





I-395 SOUTHBOUND	I-395 NORTHBOUND
CHANGEABLE MESSAGE SIGNS****	CHANGEABLE MESSAGE SIGNS****
PCMS; I-395 SB 1.0 mi. prior to Exit 3 Page 1: I-395 S   CLOSED   AHEAD Page 2: FOLLOW   DETOUR PCMS; I-395 SB 3.0 mi. prior to Exit 3 Page 1: I-395 S   CLOSED   AHEAD Page 2: USE   ALT   ROUTE	PCMS; I-95 NB 1.0 mi. prior to Exit 170 Page 1: I-395 N   CLOSED   AHEAD Page 2: FOLLOW   DETOUR DMS 2090; I-495 WB/I-95 SB at MM 54.0 Page 1: I-395 N   CLOSED   AHEAD Page 2: USE   ALT   ROUTE
OTHER CHANGEABLE MESSAGE SIGNS**** NONE	OTHER CHANGEABLE MESSAGE SIGNS****  CMS 3060, 2060  Page 1: I-395 N   CLOSED AT   I-95  Page 2: EXPECT   DELAYS   USE ALT ROUTE

### **COORDINATING AGENCIES**

Alexandria Police	Virginia State Police - Area Office 45	
Alexandria T&ES	McConnell PSTOC	

Intersection	Operated By	Control Type*	Operation Type**
Rte 613 (S Van Dorn St) @ I-495 EB/I-95 SB Ramp	VDOT		
Rte 613 (S Van Dorn St) @ Farrington Ave/Eisenhower Ave	City of Alexandria	Remote	TBC
Rte 613 (S Van Dorn St) @ Courtney Ave	City of Alexandria	Remote	TBC
Rte 613 (S Van Dorn St) @ S Pickett St	City of Alexandria	Remote	TBC
Rte 613 (S Van Dorn St) @ Edsall Rd	City of Alexandria	Remote	TBC
Rte 613 (S Van Dorn St) @ Stevenson Ave	City of Alexandria	Remote	TBC
Rte 613 (S Van Dorn St) @ I-495 EB Entrance Ramp	VDOT		
Rte 613 (S Van Dorn St) @ I-495 WB Entrance Ramp	City of Alexandria	Remote	TBC

<sup>\*</sup> Control Type: Remote or On-Site



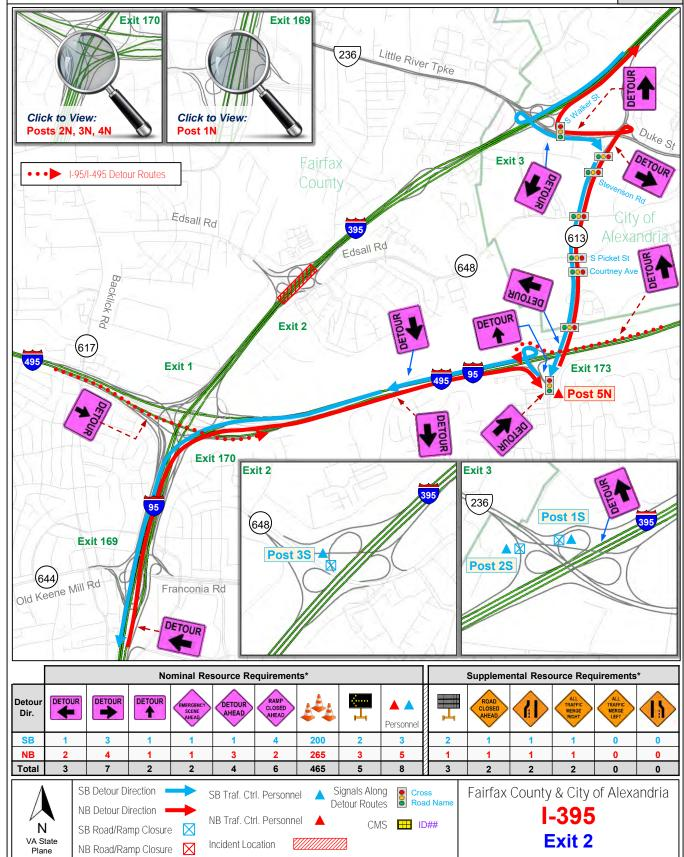






<sup>\*\*</sup> C = Coordinated; U = Uncoordinated; TBC = Time-Base Coordinated

Sheet 3 of 5















NB Road/Ramp Closure

Plane







#### **I-395 SOUTHBOUND**

#### TRAFFIC CONTROL POSTS

Post 1S – Close ramp indicated on map Post 2S - Close ramp indicated on map

Post 3S - Close ramp indicated on map

Post 4S - Close ramp indicated on map

#### **DETOUR ROUTING INSTRUCTIONS**

- Take Exit 3A to Rte 236 (Duke St) EB
- Continue along Rte 236 (Duke St) EB for 0.4 mi.
- Turn RIGHT onto Rte 613 (S Van Dorn St) SB
- Continue along Rte 613 (S Van Dorn St) for 1.4 mi.
- Take RIGHT exit for the I-495 EB access ramp
- Continue along I-495 for 0.8 mi.
- Take LEFT exit for the I-95 SB access ramp

#### **I-395 NORTHBOUND**

TRAFFIC CONTROL POSTS

Post 1N – Close ramp indicated on map

Post 2N - Close ramp indicated on map

Post 3N - Close ramp indicated on map

Post 4N - Close ramp indicated on map

Post 5N – Facilitate left-turn traffic from I-95 NB ramp onto Rte 613 (S Van Dorn St) NB

#### DETOUR ROUTING INSTRUCTIONS (I-395 NB)\*\*\*

- Take Exit 173 to Rte 613 (Van Dorn St)
- Turn LEFT onto Rte 613 (S Van Dorn St) NB
- Continue along Rte 613 (S Van Dorn St) for 1.6 mi.
- Turn RIGHT onto Rte 236 (Duke St) WB
- Continue along Rte 236 (Duke St) for 0.5 mi
- Take RIGHT exit for the I-395 NB access ramp

#### DETOUR ROUTING INSTRUCTIONS (I-495 WB/I-95 SB)\*\*\*

- Take Exit 173 to Rte 613 (Van Dorn St)
- Turn LEFT onto Rte 613 (S Van Dorn St) NB
- Continue along Rte 613 (S Van Dorn St) for 1.6 mi.
- Turn RIGHT onto Rte 236 (Duke St) WB
- Continue along Rte 236 (Duke St) for 0.5 mi
- Take RIGHT exit for the I-395 NB access ramp

#### DETOUR ROUTING INSTRUCTIONS (I-495 EB)\*\*\*

- Take Exit 173 to Rte 613 (Van Dorn St)
- Turn LEFT onto Rte 613 (S Van Dorn St) NB
- Continue along Rte 613 (S Van Dorn St) for 1.6 mi.
- Turn RIGHT onto Rte 236 (Duke St) WB
- Continue along Rte 236 (Duke St) for 0.5 mi
- Take RIGHT exit for the I-395 NB access ramp

#### \*\*\*DETOURS OCCUR SIMULTANEOUSLY

#### **CHANGEABLE MESSAGE SIGNS\*\*\*\***

PCMS; I-395 SB 1.0 mi. prior to Exit 3 Page 1: I-395 S | CLOSED | AHEAD Page 2: FOLLOW | DETOUR

PCMS; I-395 SB 3.0 mi. prior to Exit 3 Page 1: I-395 S | CLOSED | AHEAD

Page 2: USE | ALT | ROUTE

#### OTHER CHANGEABLE MESSAGE SIGNS\*\*\*\*

NONE

#### **CHANGEABLE MESSAGE SIGNS\*\*\*\***

PCMS; I-95 NB 1.0 mi. prior to Exit 170 Page 1: I-395 N | CLOSED | AHEAD

Page 2: FOLLOW | DETOUR

DMS 2090; I-495 WB/I-95 SB at MM 54.0 Page 1: I-395 N | CLOSED | AHEAD Page 2: USE | ALT | ROUTE

## OTHER CHANGEABLE MESSAGE SIGNS\*\*\*\*

CMS 3060, 2060

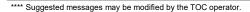
Page 1: I-395 N | CLOSED AT | I-95

Page 2: EXPECT | DELAYS | USE ALT ROUTE









#### **COORDINATING AGENCIES**

Alexandria Police	Virginia State Police - Area Office 45	
Alexandria T&ES	McConnell PSTOC	

Intersection	Operated By	Control Type*	Operation Type**
Rte 613 (S Van Dorn St) @ I-495 EB/I-95 SB Ramp	VDOT		
Rte 613 (S Van Dorn St) @ Farrington Ave/Eisenhower Ave	City of Alexandria	Remote	TBC
Rte 613 (S Van Dorn St) @ Courtney Ave	City of Alexandria	Remote	TBC
Rte 613 (S Van Dorn St) @ S Pickett St	City of Alexandria	Remote	TBC
Rte 613 (S Van Dorn St) @ Edsall Rd	City of Alexandria	Remote	TBC
Rte 613 (S Van Dorn St) @ Stevenson Ave	City of Alexandria	Remote	TBC
Rte 613 (S Van Dorn St) @ I-495 EB Entrance Ramp	VDOT		
Rte 613 (S Van Dorn St) @ I-495 WB Entrance Ramp	City of Alexandria	Remote	TBC

<sup>\*</sup> Control Type: Remote or On-Site










<sup>\*\*</sup> C = Coordinated; U = Uncoordinated; TBC = Time-Base Coordinated

Sheet 3 of 5











Exit 1 to Exit 2





Incident Location

SB Road/Ramp Closure

NB Road/Ramp Closure

VA State

Plane

**Detour Routes** 

CMS

**Ⅲ** ID##



**I-395** 

Exit 1 to Exit 2





NB Traf. Ctrl. Personnel

Incident Location

NB Detour Direction

SB Road/Ramp Closure

NB Road/Ramp Closure

Ν

VA State

Plane

## L 20E SOUTHBOUND

## I-395 SOUTHBOUND

## TRAFFIC CONTROL POSTS

Post 1S – Close ramp indicated on map Post 2S – Close ramp indicated on map Post 3S – Close ramp indicated on map

Post 4S - Close ramp indicated on map

#### **DETOUR ROUTING INSTRUCTIONS**

- Take Exit 3A to Rte 236 (Duke St) EB
- Continue along Rte 236 (Duke St) EB for 0.4 mi.
- Turn RIGHT onto Rte 613 (S Van Dorn St) SB
- Continue along Rte 613 (S Van Dorn St) for 1.4 mi.
- Take RIGHT exit for the I-495 EB access ramp
- Continue along I-495 for 0.8 mi.
- Take LEFT exit for the I-95 SB access ramp

#### CHANGEABLE MESSAGE SIGNS\*\*\*\*

PCMS; I-395 SB 1.0 mi. prior to Exit 3
Page 1: I-395 S | CLOSED | AHEAD
Page 2: FOLLOW | DETOUR

PCMS; I-395 SB 3.0 mi. prior to Exit 3 Page 1: I-395 S | CLOSED | AHEAD Page 2: USE | ALT | ROUTE

#### **I-395 NORTHBOUND**

Post 1N – Close ramp indicated on map

TRAFFIC CONTROL POSTS

Post 2N - Close ramp indicated on map

Post 3N – Facilitate left-turn traffic from I-95 NB ramp onto Rte 613 (S Van Dorn St) NB

#### **DETOUR ROUTING INSTRUCTIONS**

- Take Exit 173 to Rte 613 (Van Dorn St)
- Turn LEFT onto Rte 613 (S Van Dorn St) NB
- Continue along Rte 613 (S Van Dorn St) for 1.6 mi.
- Turn RIGHT onto Rte 236 (Duke St) WB
- Continue along Rte 236 (Duke St) for 0.5 mi
- Take RIGHT exit for the I-395 NB access ramp

#### CHANGEABLE MESSAGE SIGNS\*\*\*\*

PCMS; I-95 NB 1.0 mi. prior to Exit 170 Page 1: I-395 N | CLOSED | AHEAD Page 2: FOLLOW | DETOUR

DMS 2090; I-495 WB/I-95 SB at MM 54.0 Page 1: I-395 N | CLOSED | AHEAD Page 2: USE | ALT | ROUTE

#### **COORDINATING AGENCIES**

Alexandria Police	Virginia State Police - Area Office 45	
Alexandria T&ES	McConnell PSTOC	

Intersection	Operated By	Control Type*	Operation Type**
Rte 613 (S Van Dorn St) @ I-495 EB/I-95 SB Ramp	VDOT		
Rte 613 (S Van Dorn St) @ Farrington Ave/Eisenhower Ave	City of Alexandria	Remote	TBC
Rte 613 (S Van Dorn St) @ Courtney Ave	City of Alexandria	Remote	TBC
Rte 613 (S Van Dorn St) @ S Pickett St	City of Alexandria	Remote	TBC
Rte 613 (S Van Dorn St) @ Edsall Rd	City of Alexandria	Remote	TBC
Rte 613 (S Van Dorn St) @ Stevenson Ave	City of Alexandria	Remote	TBC
Rte 613 (S Van Dorn St) @ I-495 EB Entrance Ramp	VDOT		
Rte 613 (S Van Dorn St) @ I-495 WB Entrance Ramp	City of Alexandria	Remote	TBC

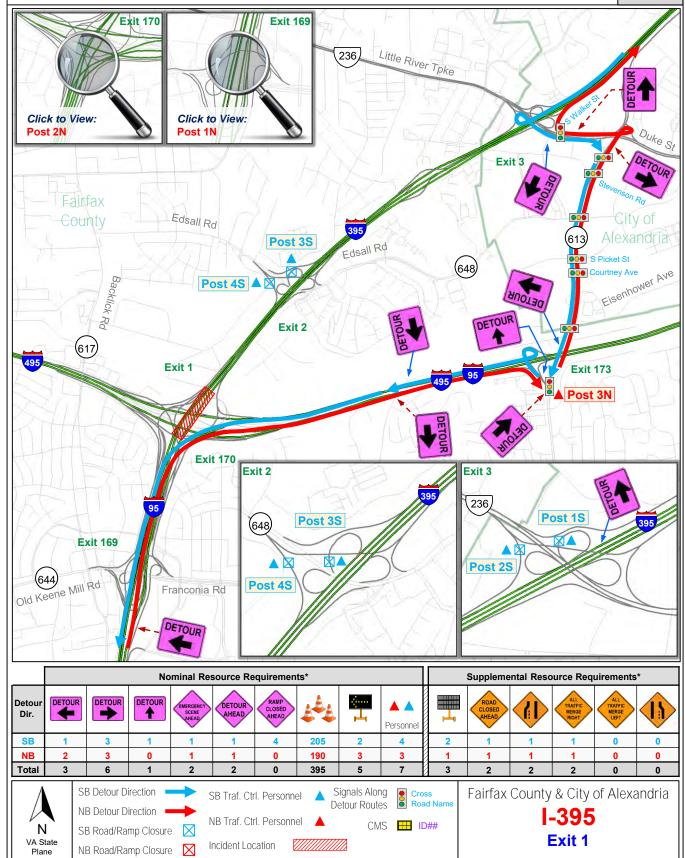
<sup>\*</sup> Control Type: Remote or On-Site







<sup>\*\*</sup> C = Coordinated; U = Uncoordinated; TBC = Time-Base Coordinated















Incident Location

VA State

Plane

SB Road/Ramp Closure



Fairfax County & City of Alexandria

**I-395** 

Exit 1





NB Detour Direction

SB Detour Direction

NB Road/Ramp Closure

SB Road/Ramp Closure

Ν

VA State

Plane

Exit 170

NB Traf. Ctrl. Personnel

SB Traf. Ctrl. Personnel

Incident Location

Signals Along

**Detour Routes** 

CMS Ⅲ ID##

#### **I-495 EASTBOUND**

## **I-495 WESTBOUND**

#### TRAFFIC CONTROL POSTS

Post 1E – Close ramp indicated on map

Post 2E - Close ramp indicated on map

Post 3E – Facilitate left-turn traffic from Huntington Ave EB onto US 1 (Richmond Hwy) NB

#### **DETOUR ROUTING INSTRUCTIONS\*\*\***

- Take Exit 176A to Huntington Ave EB
- Continue along Huntington Ave for 1.0 mi.
- Turn LEFT onto US 1 (Richmond Hwy) NB
- Continue along US 1 (Richmond Hwy) for 0.3 mi.
- Take RIGHT Exit for the I-495 EB access ramp

#### \*\*\*DETOUR TRAFFIC USE C/D LANES IF POSSIBLE

#### **CHANGEABLE MESSAGE SIGNS\*\*\*\***

DMS TBD10: I-495 EB at MM 175.2

Page 1: I-495 EAST | CLOSED AHEAD | FOLLOW

**DETOUR** 

DMS TBD3

Page 1: I-495 EAST | CLOSED AT EX 176 | USE ALT

**ROUTE** 

## TRAFFIC CONTROL POSTS

Post 1W - Facilitate left-turn traffic from US 1 (Richmond Hwy) NB onto Rte 236 (Duke St) WB

#### **DETOUR ROUTING INSTRUCTIONS\*\*\***

- Take Exit 177B to US 1 (Richmond Hwy) NB
- Continue along US 1 (Richmond Hwy) for 0.5 mi.
- Take LEFT onto Rte 236 (Duke St) WB
- Continue along Rte 236 (Duke St) for 1.0 mi.
- Take RIGHT Exit for the Rte 241 (Telegraph Rd) SB access ramp
- Continue along Rte 241 (Telegraph Rd) for 0.4 mi.
- Take RIGHT Exit for the I-495 WB access ramp

#### \*\*\*DETOUR TRAFFIC USE C/D LANES IF POSSIBLE

#### CHANGEABLE MESSAGE SIGNS\*\*\*\*

PCMS: I-495 WB 3.0 mi, prior to Exit 177 Page 1: I-495 W | CLOSED | AHEAD

Page 2: USE | ALT | ROUTE

MD SIGNS

3333; 3323; 3313

Page 1: I-95 SOUTH | CLOSED IN VA | AT EX 177 US 1

Page 2: USE | ALT | ROUTES

3331, 3332, 3328, 3318

Page 1: I-95 SOUTH | CLOSED IN VA | AT EX 177 US 1 Page 2: ALL TRAFFIC | USE LOCAL LANES | OR ALT

ROUTES

Alexandria Police	Virginia State Police - Area Office 45	
Alexandria T&ES	Maryland SHA SOC	
McConnell PSTOC	DDOT TMC	









Intersection Operated By		Control Type*	Operation Type**
Huntington Ave @ Metroview Pkwy	VDOT	Remote	TBC
Huntington Ave @ Biscayne Dr	VDOT	Remote	TBC
Huntington Ave @ US 1 (Richmond Hwy)	VDOT	Remote	TBC
US 1 (Richmond Hwy) @ Rte 629 (Fort Hunt Rd)	VDOT	Remote	TBC
US 1 (Richmond Hwy) @ Franklin St	VDOT	Remote	
US 1 (Richmond Hwy) @ Gibbon St	City of Alexandria	Remote	TBC
US 1 (Richmond Hwy) @ Wilkes St	City of Alexandria	Remote	TBC
Rte 236 (Duke St) @ Patrick St	City of Alexandria	Remote	TBC
Rte 236 (Duke St) @ Henry St	City of Alexandria	Remote	TBC
Rte 236 (Duke St) @ West St	City of Alexandria	Remote	TBC
Rte 236 (Duke St) @ Peyton St	City of Alexandria	Remote	TBC
Rte 236 (Duke St) @ Daingerfield Rd	City of Alexandria	Remote	TBC
Rte 236 (Duke St) @ Holland Ln	City of Alexandria	Remote	TBC
Rte 236 (Duke St) @ Reinekers Ln	City of Alexandria	Remote	TBC
Rte 236 (Duke St) @ John Carlyle St	City of Alexandria	Remote	TBC
Rte 236 (Duke St) @ Dulany St	City of Alexandria	Remote	TBC
Rte 236 (Duke St) @ Callahan Dr	City of Alexandria	Remote	TBC
Rte 236 (Duke St) @ Dove St	City of Alexandria	Remote	TBC

<sup>\*</sup> Control Type: Remote or On-Site










<sup>\*\*</sup> C = Coordinated; U = Uncoordinated; TBC = Time-Base Coordinated









#### **I-495 EASTBOUND**

#### **I-495 WESTBOUND**

TRAFFIC CONTROL POSTS

#### TRAFFIC CONTROL POSTS

## Post 1E – Close ramp indicated on map

Post 2E – Close ramp indicated on map

Post 3E – Facilitate left-turn traffic from Huntington Ave EB onto US 1 (Richmond Hwy) NB

## DETOUR ROUTING INSTRUCTIONS

DETOOK ROOTING INOTROCTIONS

Post 1W - Close ramp indicated on map

Post 2W - Close ramp indicated on map

• Continue along US 1 (Richmond Hwy) for 0.6 mi.

Take Exit 177A to US 1 (Richmond Hwy) SB

- Take RIGHT onto Huntington Ave WB
- Continue along Huntington Ave for 1.1 mi.
- Take RIGHT onto Rte 611 (Telegraph Rd) NB
- Continue along Rte 611 (Telegraph Rd) for 0.2 mi.
- Take RIGHT Exit for the I-495 WB access ramp

#### **DETOUR ROUTING INSTRUCTIONS**

- Take Exit 176A to Huntington Ave EB
- Continue along Huntington Ave for 1.0 mi.
- Turn LEFT onto US 1 (Richmond Hwy) NB
- Continue along US 1 (Richmond Hwy) for 0.3 mi.
- Take RIGHT Exit for the I-495 EB access ramp

#### **CHANGEABLE MESSAGE SIGNS\*\*\*\***

DMS TBD10; I-495 EB at MM 175.2

Page 1: I-495 EAST | CLOSED AHEAD | FOLLOW

**DETOUR** 

DMS TBD3

Page 1: I-495 EAST | CLOSED AT EX 176 | USE ALT

**ROUTE** 

#### CHANGEABLE MESSAGE SIGNS\*\*\*\*

PCMS; I-495 WB 3.0 mi. prior to Exit 177 Page 1: I-495 W | CLOSED | AHEAD

Page 2: USE | ALT | ROUTE

MD SIGNS

3333: 3323: 3313

Page 1: I-95 SOUTH | CLOSED IN VA | AT EX 177 US 1

Page 2: USE | ALT | ROUTES

3331, 3332, 3328, 3318

Page 1: I-95 SOUTH | CLOSED IN VA | AT EX 177 US 1 Page 2: ALL TRAFFIC | USE LOCAL LANES | OR ALT

**ROUTES** 

#### **COORDINATING AGENCIES**

Alexandria Police	Virginia State Police - Area Office 45	
Alexandria T&ES	Maryland SHA SOC	
McConnell PSTOC	DDOT TMC	

Intersection	Operated By	Control Type*	Operation Type**
Huntington Ave @ Rte 611 (Telegraph Rd)	VDOT	Remote	TBC
Huntington Ave @ Metroview Pkwy	VDOT	Remote	TBC
Huntington Ave @ Biscayne Dr	VDOT	Remote	TBC
Huntington Ave @ US 1 (Richmond Hwy)	VDOT	Remote	TBC
US 1 (Richmond Hwy) @ Rte 629 (Fort Hunt Rd)	VDOT	Remote	TBC

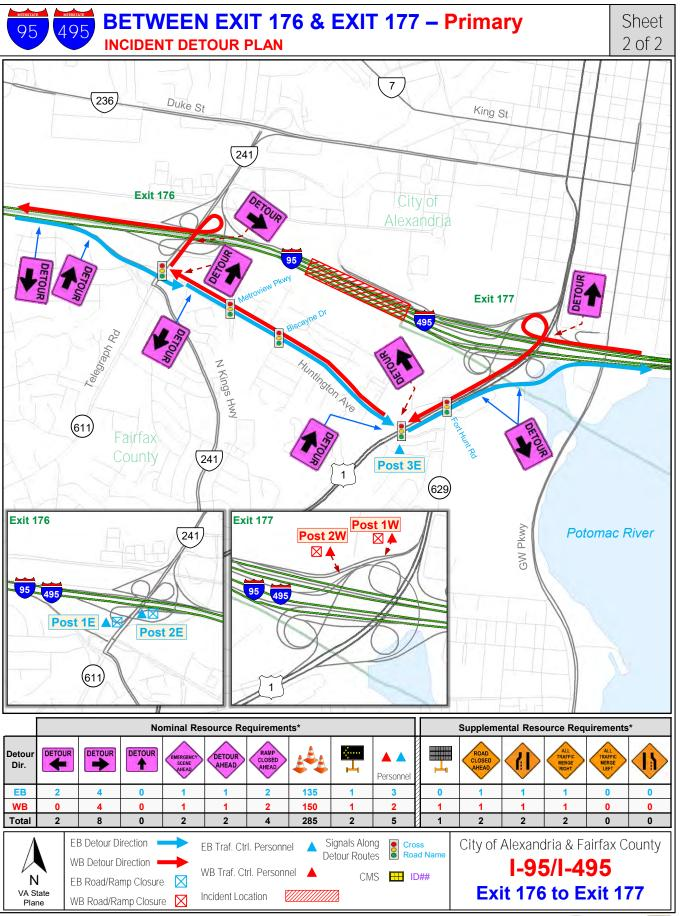
<sup>\*</sup> Control Type: Remote or On-Site







<sup>\*\*</sup> C = Coordinated; U = Uncoordinated; TBC = Time-Base Coordinated









#### **I-495 EASTBOUND**

### TRAFFIC CONTROL POSTS

Post 1E – Close ramp indicated on map

Post 2E - Close ramp indicated on map

#### **DETOUR ROUTING INSTRUCTIONS**

- Take Exit 176A to Rte 241 (Telegraph Rd) NB
- Continue along Rte 241 (Telegraph Rd) for 0.2 mi.
- Take RIGHT Exit for the Rte 236 (Duke St) EB access ramp
- Continue along Rte 236 (Duke St) for 1.0 mi.
- Take RIGHT Exit for the US 1 (Richmond Hwy) SB access ramp
- Continue along US 1 (Richmond Hwy) for 0.3 mi.
- Take RIGHT Exit for the I-495 EB access ramp

### **CHANGEABLE MESSAGE SIGNS\*\*\*\***

DMS TBD10; I-495 EB at MM 175.2

Page 1: I-495 EAST | CLOSED AHEAD | FOLLOW

**DETOUR** 

DMS TBD3

Page 1: I-495 EAST | CLOSED AT EX 176 | USE ALT

**ROUTE** 

#### **I-495 WESTBOUND**

Post 1W – Close ramp indicated on map

TRAFFIC CONTROL POSTS

Post 2W - Close ramp indicated on map

Post 3W – Facilitate left-turn traffic from US 1 (Richmond Hwy) NB onto Rte 236 (Duke St) WB

#### DETOUR ROUTING INSTRUCTIONS

- Take Exit 177B to US 1 (Richmond Hwy) NB
- Continue along US 1 (Richmond Hwy) for 0.5 mi.
- Take LEFT onto Rte 236 (Duke St) WB
- Continue along Rte 236 (Duke St) for 1.0 mi.
- Take RIGHT Exit for the Rte 241 (Telegraph Rd) SB access ramp
- Continue along Rte 241 (Telegraph Rd) for 0.4 mi.
- Take RIGHT Exit for the I-495 WB access ramp

#### CHANGEABLE MESSAGE SIGNS\*\*\*\*

PCMS; I-495 WB 3.0 mi. prior to Exit 177

Page 1: I-495 W | CLOSED | AHEAD

Page 2: USE | ALT | ROUTE

MD SIGNS

3333; 3323; 3313

Page 1: I-95 SOUTH | CLOSED IN VA | AT EX 177 US 1

Page 2: USE | ALT | ROUTES

3331, 3332, 3328, 3318

Page 1: I-95 SOUTH | CLOSED IN VA | AT EX 177 US 1
Page 2: ALL TRAFFIC | USE LOCAL LANES | OR ALT

... THE THAT TO FOOL LOOKE ENTIRE FOR THE

**ROUTES** 

	Alexandria Police	Virginia State Police - Area Office 45	
l	Alexandria T&ES	Maryland SHA SOC	
l	McConnell PSTOC	DDOT TMC	









Intersection	Operated By	Control Type*	Operation Type**
US 1 (Richmond Hwy) @ Franklin St	VDOT	Remote	
US 1 (Richmond Hwy) @ Gibbon St	City of Alexandria	Remote	TBC
US 1 (Richmond Hwy) @ Wilkes St	City of Alexandria	Remote	TBC
Rte 236 (Duke St) @ Patrick St	City of Alexandria	Remote	TBC
Rte 236 (Duke St) @ Henry St	City of Alexandria	Remote	TBC
Rte 236 (Duke St) @ West St	City of Alexandria	Remote	TBC
Rte 236 (Duke St) @ Peyton St	City of Alexandria	Remote	TBC
Rte 236 (Duke St) @ Daingerfield Rd	City of Alexandria	Remote	TBC
Rte 236 (Duke St) @ Holland Ln	City of Alexandria	Remote	TBC
Rte 236 (Duke St) @ Reinekers Ln	City of Alexandria	Remote	TBC
Rte 236 (Duke St) @ John Carlyle St	City of Alexandria	Remote	TBC
Rte 236 (Duke St) @ Dulany St	City of Alexandria	Remote	TBC
Rte 236 (Duke St) @ Callahan Dr	City of Alexandria	Remote	TBC
Rte 236 (Duke St) @ Dove St	City of Alexandria	Remote	TBC

<sup>\*</sup> Control Type: Remote or On-Site

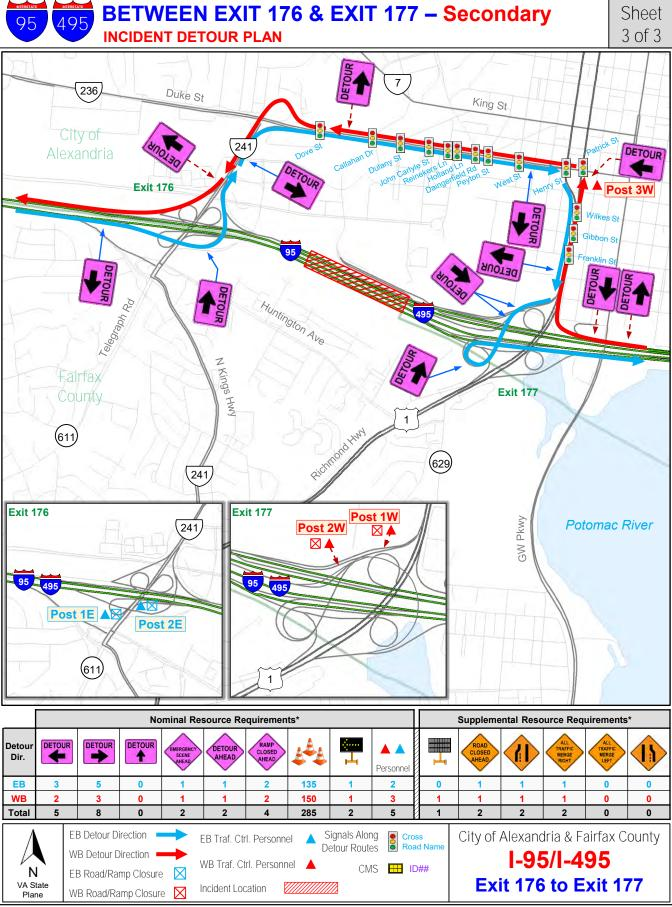








<sup>\*\*</sup> C = Coordinated; U = Uncoordinated; TBC = Time-Base Coordinated









# I-495 EASTBOUND

#### **I-495 WESTBOUND**

#### TRAFFIC CONTROL POSTS

## Post 1E – Facilitate left-turn traffic from Huntington Ave EB

## TRAFFIC CONTROL POSTS

Post 1W – Close ramp indicated on map Post 2W – Close ramp indicated on map

Post 3W – Facilitate left-turn traffic from US 1 (Richmond Hwy) NB onto Rte 236 (Duke St) WB

## onto US 1 (Richmond Hwy) NB

#### **DETOUR ROUTING INSTRUCTIONS\*\*\***

- Take Exit 176A to Huntington Ave EB
- Continue along Huntington Ave for 1.0 mi.
- Turn LEFT onto US 1 (Richmond Hwy) NB
- Continue along US 1 (Richmond Hwy) for 0.3 mi.
- Take RIGHT Exit for the I-495 EB access ramp

## DETOUR ROUTING INSTRUCTIONS\*\*\*

- Take Exit 177B to US 1 (Richmond Hwy) NB
- Continue along US 1 (Richmond Hwy) for 0.5 mi.
- Take LEFT onto Rte 236 (Duke St) WB
- Continue along Rte 236 (Duke St) for 1.0 mi.
- Take RIGHT Exit for the Rte 241 (Telegraph Rd) SB access ramp
- Continue along Rte 241 (Telegraph Rd) for 0.4 mi.
- Take RIGHT Exit for the I-495 WB access ramp

#### \*\*\*DETOUR TRAFFIC USE C/D LANES IF POSSIBLE

## CHANGEABLE MESSAGE SIGNS\*\*\*\*

DMS TBD10: I-495 EB at MM 175.2

Page 1: I-495 EAST | CLOSED AHEAD | FOLLOW

DETOUR

DMS TBD3

Page 1: I-495 EAST | CLOSED AT EX 176 | USE ALT ROUTE

\*\*\*DETOUR TRAFFIC USE C/D LANES IF POSSIBLE

#### CHANGEABLE MESSAGE SIGNS\*\*\*\*

PCMS; I-495 WB 3.0 mi. prior to Exit 177
Page 1: I-495 W | CLOSED | AHEAD

Page 2: USE | ALT | ROUTE MD SIGNS

3333; 3323; 3313

Page 1: I-95 SOUTH | CLOSED IN VA | AT EX 177 US 1

Page 2: USE | ALT | ROUTES

3331, 3332, 3328, 3318

Page 1: I-95 SOUTH | CLOSED IN VA | AT EX 177 US 1
Page 2: ALL TRAFFIC | USE LOCAL LANES | OR ALT
ROUTES

Alexandria Police	Virginia State Police - Area Office 45	
Alexandria T&ES	Maryland SHA SOC	
McConnell PSTOC	DDOT TMC	









Intersection Operated By		Control Type*	Operation Type**
Huntington Ave @ Metroview Pkwy	VDOT	Remote	TBC
Huntington Ave @ Biscayne Dr	VDOT	Remote	TBC
Huntington Ave @ US 1 (Richmond Hwy)	VDOT	Remote	TBC
US 1 (Richmond Hwy) @ Rte 629 (Fort Hunt Rd)	VDOT	Remote	TBC
US 1 (Richmond Hwy) @ Franklin St	VDOT	Remote	
US 1 (Richmond Hwy) @ Gibbon St	City of Alexandria	Remote	TBC
US 1 (Richmond Hwy) @ Wilkes St	City of Alexandria	Remote	TBC
Rte 236 (Duke St) @ Patrick St	City of Alexandria	Remote	TBC
Rte 236 (Duke St) @ Henry St	City of Alexandria	Remote	TBC
Rte 236 (Duke St) @ West St	City of Alexandria	Remote	TBC
Rte 236 (Duke St) @ Peyton St	City of Alexandria	Remote	TBC
Rte 236 (Duke St) @ Daingerfield Rd	City of Alexandria	Remote	TBC
Rte 236 (Duke St) @ Holland Ln	City of Alexandria	Remote	TBC
Rte 236 (Duke St) @ Reinekers Ln	City of Alexandria	Remote	TBC
Rte 236 (Duke St) @ John Carlyle St	City of Alexandria	Remote	TBC
Rte 236 (Duke St) @ Dulany St	City of Alexandria	Remote	TBC
Rte 236 (Duke St) @ Callahan Dr	City of Alexandria	Remote	TBC
Rte 236 (Duke St) @ Dove St	City of Alexandria	Remote	TBC

<sup>\*</sup> Control Type: Remote or On-Site










<sup>\*\*</sup> C = Coordinated; U = Uncoordinated; TBC = Time-Base Coordinated









#### **I-495 EASTBOUND**

### TRAFFIC CONTROL POSTS

Post 1E – Close ramp indicated on map / Facilitate left-turn traffic from I-495 EB ramp onto Eisenhower Ave Connector NB

Post 2E – Facilitate left-turn traffic from Eisenhower Ave EB onto Stovall St NB

Post 3E – Facilitate left-turn traffic from Stovall St NB onto Mill Rd WB

Post 4E – Facilitate left-turn traffic from Mill Rd WB onto Rte 611 (Telegraph Rd) SB

#### **DETOUR ROUTING INSTRUCTIONS**

- Take Exit 174 to Eisenhower Ave Connector
- Turn LEFT onto Eisenhower Ave Connector NB
- Continue along Eisenhower Ave Connector for 0.2 mi.
- Turn RIGHT onto Eisenhower Ave EB
- Continue along Eisenhower Ave for 2.2 mi.
- Turn LEFT onto Stovall St NB
- Continue along Stovall St for 0.2 mi.
- Turn LEFT onto Mill Rd WB
- Continue along Mill Rd for 0.2 mi.
- Turn LEFT onto Rte 611 (Telegraph Rd) SB
- Continue along Rte 611 (Telegraph Rd) for 0.3 mi.
- Take RIGHT Exit for the I-495 EB access ramp

#### **CHANGEABLE MESSAGE SIGNS\*\*\*\***

DMS TBD3; I-495 EB at MM 174.0

Page 1: I-495 EAST | CLOSED AHEAD | FOLLOW DETOUR

PCMS; I-495 EB 3.0 mi. prior to Exit 174 Page 1: I-495 E | CLOSED | AHEAD

Page 2: USE | ALT | ROUTE

#### **I-495 WESTBOUND**

#### TRAFFIC CONTROL POSTS

Post 1W – Close ramp indicated on map

Post 2W – Close ramp indicated on map

Post 3W - Close ramp indicated on map

Post 4W – Facilitate left-turn traffic from Eisenhower Ave WB onto Eisenhower Ave Connector SB

#### **DETOUR ROUTING INSTRUCTIONS**

- Take Exit 176B to Pershing Ave
- Turn RIGHT onto Pershing Ave EB
- Continue along Pershing Ave for 0.1 mi.
- Turn RIGHT onto Stovall St SB
- · Continue along Stovall St for 0.1 mi.
- Turn RIGHT onto Eisenhower Ave WB
- Continue along Eisenhower Ave for 2.2 mi.
- Turn LEFT onto Eisenhower Ave Connector SB
- Continue along Eisenhower Ave Connector for 0.1 mi.
- Take RIGHT Exit for the I-495 WB access ramp

#### CHANGEABLE MESSAGE SIGNS\*\*\*\*

DMS 3020; I-495 WB at MM 176.4

Page 1: I-495 WEST | CLOSED AHEAD | FOLLOW

DETOUR

DMS 3050; DMS 3060

Page 1: I-495 W | CLOSED | AT EX 176 | TELEGRAPH

RD

Page 2: USE | ALT | ROUTE

MD SIGNS

3333; 3323; 3313

Page 1: I-95 S CLOSED IN VA | AT EX 176 |

**TELEGRAPH RD** 

Page 2: USE | ALT | ROUTES

3331, 3332, 3328, 3318

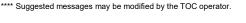
Page 1: I-95 S CLOSED IN VA | AT EX 176 |

**TELEGRAPH RD** 

Page 2: ALL TRAFFIC | USE LOCAL LANES | OR ALT

ROUTES

Alexandria Police	Virginia State Police - Area Office 45	
Alexandria T&ES	Maryland SHA SOC	
McConnell PSTOC	DDOT TMC	











Intersection	Operated By	Control Type*	Operation Type**
Eisenhower Ave Connector @ I-495 Exit Ramp	City of Alexandria	On-site	U
Eisenhower Ave Connector @ Eisenhower Ave	City of Alexandria	On-site	U
Eisenhower Ave @ Cameron Parke Ct	City of Alexandria	On-site	U
Eisenhower Ave @ Bluestone Rd	City of Alexandria	On-site	U
Eisenhower Ave @ Mill Rd	City of Alexandria	Remote	TBC
Eisenhower Ave @ Stovall St	City of Alexandria	On-site	U
Stovall St @ Pershing Ave	City of Alexandria	Remote	TBC
Stovall St @ Mill Rd	City of Alexandria	On-site	U

<sup>\*</sup> Control Type: Remote or On-Site

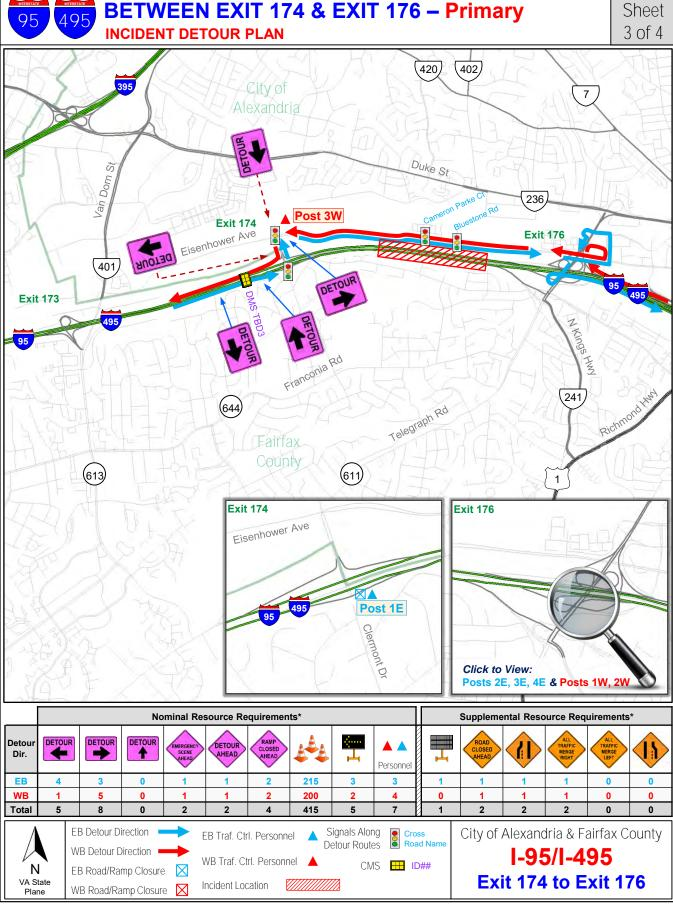








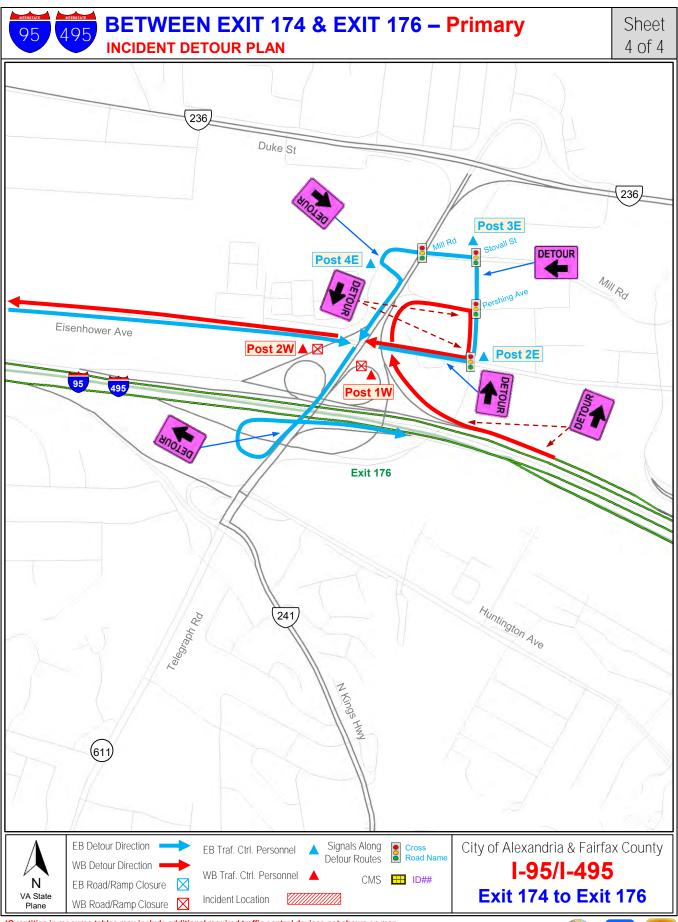
<sup>\*\*</sup> C = Coordinated; U = Uncoordinated; TBC = Time-Base Coordinated

















#### **I-495 EASTBOUND**

### TRAFFIC CONTROL POSTS

Post 1E – Close ramp indicated on map

Post 2E – Facilitate left-turn traffic from Rte 613 (Van Dorn St) SB onto Rte 644 (Franconia Rd) WB

Post 3E – Facilitate left-turn traffic from Rte 644 (Franconia Rd) WB onto Rte 611 (Telegraph Rd) NB

#### **DETOUR ROUTING INSTRUCTIONS**

- Take Exit 173 to Rte 613 (Van Dorn St)
- Turn RIGHT onto Rte 613 (Van Dorn St) SB
- Continue along Rte 613 (Van Dorn St) for 0.7 mi.
- Turn LEFT onto Rte 644 (Franconia Rd) WB
- Continue along Rte 644 (Franconia Rd) for 3.0 mi.
- Turn LEFT onto Rte 611 (Telegraph Rd) NB
- Continue along Rte 611 (Telegraph Rd) for 0.6 mi.
- Take RIGHT Exit for the I-495 EB access ramp

#### CHANGEABLE MESSAGE SIGNS\*\*\*\*

PCMS; I-495 EB 1.0 mi. prior to Exit 173
Page 1: I-495 E | CLOSED | AHEAD

Page 2: FOLLOW | DETOUR

PCMS; I-495 EB 3.0 mi. prior to Exit 173 Page 1: I-495 E | CLOSED | AHEAD

Page 2: USE | ALT | ROUTE

#### **I-495 WESTBOUND**

#### TRAFFIC CONTROL POSTS

Post 1W – Close ramp indicated on map

Post 2W - Close ramp indicated on map

Post 3W – Facilitate left-turn traffic from Rte 613 (Van Dorn St) NB onto I-495 WB ramp

#### **DETOUR ROUTING INSTRUCTIONS**

- Take Exit 176A to Rte 611 (Telegraph Rd) SB
- Continue along Rte 611 (Telegraph Rd) for 0.7 mi.
- Turn RIGHT onto Rte 644 (Franconia Rd) WB
- Continue along Rte 644 (Franconia Rd) for 3.0 mi.
- Turn RIGHT onto Rte 613 (Van Dorn St) NB
- Continue along Rte 613 (Van Dorn St) for 0.7 mi.
- Take LEFT Exit for the I-495 WB access ramp

#### CHANGEABLE MESSAGE SIGNS\*\*\*\*

DMS 3020; I-495 WB at MM 176.4

Page 1: I-495 WEST | CLOSED AHEAD | FOLLOW DETOUR

DMS 3050; DMS 3060

Page 1: I-495 W | CLOSED | AT EX 176 | TELEGRAPH

ΚD

Page 2: USE | ALT | ROUTE

MD SIGNS

3333; 3323; 3313

Page 1: I-95 S CLOSED IN VA | AT EX 176 |

TELEGRAPH RD

Page 2: USE | ALT | ROUTES

3331, 3332, 3328, 3318

Page 1: I-95 S CLOSED IN VA | AT EX 176 |

TELEGRAPH RD

Page 2: ALL TRAFFIC | USE LOCAL LANES | OR ALT

**ROUTES** 

	Alexandria Police	Virginia State Police - Area Office 45	
	Alexandria T&ES	Maryland SHA SOC	
l	McConnell PSTOC	DDOT TMC	









Intersection	Operated By	Control Type*	Operation Type**
Rte 613 (Van Dorn St) @ I-495 Exit Ramp	VDOT	Remote	
Rte 613 (Van Dorn St) @ Oakwood Rd	VDOT	Remote	TBC
Rte 613 (Van Dorn St) @ Crown Royal Dr	VDOT	Remote	TBC
Rte 613 (Van Dorn St) @ Chrysanthemum Dr	VDOT	Remote	TBC
Rte 613 (Van Dorn St) @ Rte 644 (Franconia Rd)	VDOT	Remote	TBC
Rte 644 (Franconia Rd) @ Wellington Commons Dr	VDOT	Remote	
Rte 644 (Franconia Rd) @ Rose Hill Dr	VDOT	Remote	U
Rte 644 (Franconia Rd) @ Rte 611 (Telegraph Rd)	VDOT	Remote	TBC
Rte 611 (Telegraph Rd) @ Farmington Dr	VDOT	Remote	TBC
Rte 611 (Telegraph Rd) @ Rte 241 (N Kings Hwy)	VDOT	Remote	TBC
Rte 611 (Telegraph Rd) @ Huntington Ave	VDOT	Remote	TBC

<sup>\*</sup> Control Type: Remote or On-Site

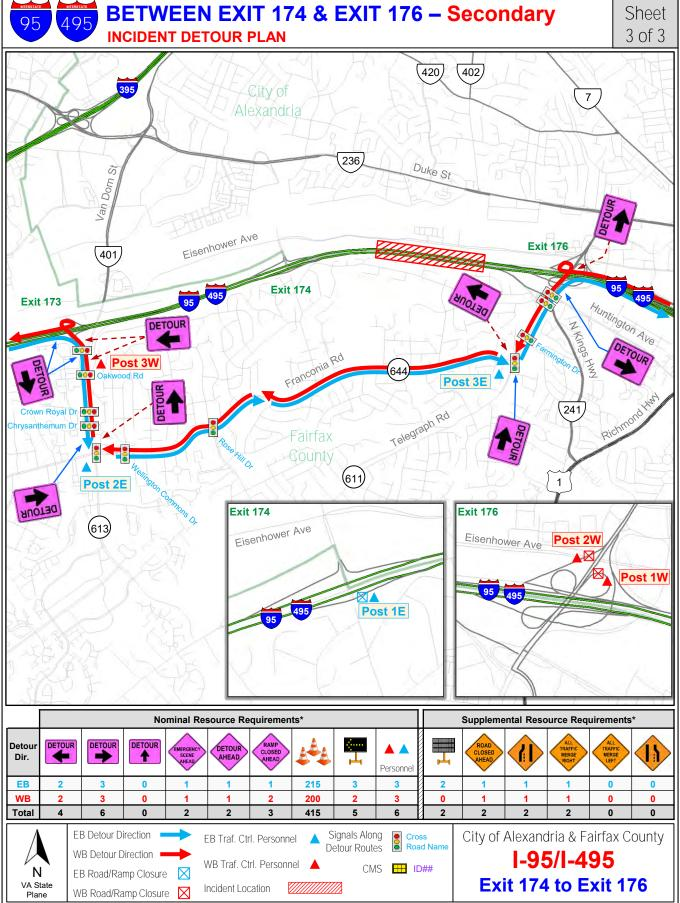








<sup>\*\*</sup> C = Coordinated; U = Uncoordinated; TBC = Time-Base Coordinated









#### **I-495 EASTBOUND**

#### TRAFFIC CONTROL POSTS

Post 1E – Facilitate thru traffic from I-495 EB off-ramp onto the I-495 EB on-ramp

#### **DETOUR ROUTING INSTRUCTIONS**

- Take Exit 174 to Eisenhower Ave Connector
- Continue STRAIGHT to the exit for the I-495 EB access ramp

#### CHANGEABLE MESSAGE SIGNS\*\*\*\*

DMS TBD3; I-495 EB at MM 174.0

Page 1: I-495 EAST | CLOSED AHEAD | FOLLOW

DETOUR

PCMS; I-495 EB 3.0 mi. prior to Exit 174 Page 1: I-495 E | CLOSED | AHEAD

Page 2: USE | ALT | ROUTE

#### **I-495 WESTBOUND**

#### TRAFFIC CONTROL POSTS

Post 1W – Facilitate left-turn traffic from Eisenhower Ave Connector NB onto Eisenhower Ave WB Post 2W – Facilitate left-turn traffic from Eisenhower Ave WB onto Rte 401 (Van Dorn St) SB

#### **DETOUR ROUTING INSTRUCTIONS**

- Take Exit 174 to Eisenhower Ave Connector NB
- Continue along Eisenhower Ave Connector for 0.1 mi.
- Take LEFT onto Eisenhower Ave WB
- Continue along Eisenhower Ave for 1.2 mi.
- Take LEFT onto Rte 401 (Van Dorn St) SB
- Continue along Rte 401 (Van Dorn St) for 0.4 mi.
- Take RIGHT exit for the I-495 WB access ramp

#### CHANGEABLE MESSAGE SIGNS\*\*\*\*

PCMS; I-495 WB 1.0 mi. prior to Exit 174 Page 1: I-495 W | CLOSED | AHEAD

Page 2: FOLLOW | DETOUR

DMS 3020

Page 1: I-495 WEST | CLOSED AHEAD | USE ALT

ROUTE

DMS 3050; DMS 3060

Page 1: I-495 SOUTH | CLOSED | AT EX 174 |

**EISENHOWER AVE** 

Page 2: USE | ALT | ROUTE

MD SIGNS

3333; 3323; 3313, 3331, 3332, 3328, 3318 Page 1: I-95 S CLOSED IN VA | AT EX 174 |

EISENHOWER AVE
Page 2: USE | ALT | ROUTES

#### **COORDINATING AGENCIES**

ı	Alexandria Police	Virginia State Police - Area Office 45	
ı	Alcandia i olice	Virginia Otate i Olice - Area Office 40	
ı	Alexandria T&ES	Maryland SHA SOC	
ı	McConnell PSTOC	DDOT TMC	

Intersection	Operated By	Control Type*	Operation Type**
Rte 613 (Van Dorn St) @ I-495 Exit Ramp	VDOT	Remote	TBC
Rte 401 (Van Dorn St) @ Eisenhower Ave	City of Alexandria	Remote	TBC
Eisenhower Ave @ Metro Rd	City of Alexandria	Remote	TBC
Eisenhower Ave @ Eisenhower Ave Connector	City of Alexandria	On-site	U
Eisenhower Ave Connector @ I-495 Exit Ramp			


<sup>\*</sup> Control Type: Remote or On-Site

<sup>\*\*</sup> C = Coordinated; U = Uncoordinated; TBC = Time-Base Coordinated















#### **I-495 EASTBOUND**

#### TRAFFIC CONTROL POSTS

Post 1E - Close ramp indicated on map

Post 2E - Close ramp indicated on map

Post 3E – Facilitate left-turn traffic from I-495 EB ramp onto Rte 613 (Van Dorn St) NB

Post 4E – Facilitate left-turn traffic from Eisenhower Ave Connector SB onto I-495 EB ramp

#### **DETOUR ROUTING INSTRUCTIONS**

- Take Exit 173 to Rte 613 (Van Dorn St)
- Turn RIGHT onto Rte 613 (Van Dorn St) NB
- Continue along Rte 613 (Van Dorn St) for 0.4 mi.
- Turn RIGHT onto Eisenhower Ave EB
- Continue along Eisenhower Ave for 1.2 mi.
- Turn RIGHT onto Eisenhower Ave Connector SB
- Continue along Eisenhower Ave Connector for 0.2 mi.
- Take LEFT Exit for the I-495 EB access ramp

#### **CHANGEABLE MESSAGE SIGNS\*\*\*\***

PCMS; I-495 EB 3.0 mi. prior to Exit 173 Page 1: I-495 E | CLOSED | AHEAD

Page 2: USE | ALT | ROUTE

DMS 2060

Page 1: I-495 E | CLOSED | AHEAD

Page 2: FOLLOW | DETOUR

#### **I-495 WESTBOUND**

#### TRAFFIC CONTROL POSTS

Post 1W - Close ramp indicated on map

Post 2W – Facilitate left-turn traffic from Eisenhower Ave Connector NB onto Eisenhower Ave WB

Post 3W – Facilitate left-turn traffic from Eisenhower Ave WB onto Rte 401 (Van Dorn St) SB

#### **DETOUR ROUTING INSTRUCTIONS**

- Take Exit 174 to Eisenhower Ave Connector NB
- Continue along Eisenhower Ave Connector for 0.1 mi.
- Take LEFT onto Eisenhower Ave WB
- Continue along Eisenhower Ave for 1.2 mi.
- Take LEFT onto Rte 401 (Van Dorn St) SB
- Continue along Rte 401 (Van Dorn St) for 0.4 mi.
- Take RIGHT Exit for the I-495 WB access ramp

#### CHANGEABLE MESSAGE SIGNS\*\*\*\*

PCMS; I-495 WB 1.0 mi. prior to Exit 174

Page 1: I-495 W | CLOSED | AHEAD

Page 2: FOLLOW | DETOUR

DMS 3020

Page 1: I-495 WEST | CLOSED AHEAD | USE ALT

ROUTE

DMS 3050; DMS 3060

Page 1: I-495 SOUTH | CLOSED | AT EX 174 |

**EISENHOWER AVE** 

Page 2: USE | ALT | ROUTE

MD SIGNS

3333; 3323; 3313, 3331, 3332, 3328, 3318

Page 1: I-95 S CLOSED IN VA | AT EX 174 |

**EISENHOWER AVE** 

Page 2: USE | ALT | ROUTES









## **COORDINATING AGENCIES**

Alexandria Police	Virginia State Police - Area Office 45	
Alexandria T&ES	Maryland SHA SOC	
McConnell PSTOC	DDOT TMC	

Intersection	Operated By	Control Type*	Operation Type**
Rte 613 (Van Dorn St) @ I-495 Exit Ramp	VDOT	Remote	TBC
Rte 401 (Van Dorn St) @ Eisenhower Ave	City of Alexandria	Remote	TBC
Eisenhower Ave @ Metro Rd	City of Alexandria	Remote	TBC
Eisenhower Ave @ Eisenhower Ave Connector	City of Alexandria	On-site	U
Eisenhower Ave Connector @ I-495 Exit Ramp	City of Alexandria	Remote	TBC

<sup>\*</sup> Control Type: Remote or On-Site










<sup>\*\*</sup> C = Coordinated; U = Uncoordinated; TBC = Time-Base Coordinated









#### **I-495 EASTBOUND**

#### TRAFFIC CONTROL POSTS

Post 1E – Close ramp indicated on map

Post 2E – Facilitate left-turn traffic from Rte 613 (Van Dorn St) SB onto Rte 644 (Franconia Rd) WB

Post 3E – Facilitate left-turn traffic from Rte 644 (Franconia Rd) WB onto Rte 611 (Telegraph Rd) NB

#### **DETOUR ROUTING INSTRUCTIONS**

- Take Exit 173 to Rte 613 (Van Dorn St)
- Turn RIGHT onto Rte 613 (Van Dorn St) SB
- Continue along Rte 613 (Van Dorn St) for 0.7 mi.
- Turn LEFT onto Rte 644 (Franconia Rd) WB
- Continue along Rte 644 (Franconia Rd) for 3.0 mi.
- Turn LEFT onto Rte 611 (Telegraph Rd) NB
- Continue along Rte 611 (Telegraph Rd) for 0.6 mi.
- Take RIGHT Exit for the I-495 EB access ramp

#### CHANGEABLE MESSAGE SIGNS\*\*\*\*

PCMS; I-495 EB 1.0 mi. prior to Exit 173 Page 1: I-495 E | CLOSED | AHEAD

Page 2: FOLLOW | DETOUR

PCMS; I-495 EB 3.0 mi. prior to Exit 173 Page 1: I-495 E | CLOSED | AHEAD

Page 2: USE | ALT | ROUTE

#### **I-495 WESTBOUND**

#### TRAFFIC CONTROL POSTS

Post 1W – Close ramp indicated on map

Post 2W - Close ramp indicated on map

Post 3W – Facilitate left-turn traffic from Rte 613 (Van Dorn St) NB onto I-495 WB ramp

#### **DETOUR ROUTING INSTRUCTIONS**

- Take Exit 176A to Rte 611 (Telegraph Rd) SB
- Continue along Rte 611 (Telegraph Rd) for 0.7 mi.
- Turn RIGHT onto Rte 644 (Franconia Rd) WB
- Continue along Rte 644 (Franconia Rd) for 3.0 mi.
- Turn RIGHT onto Rte 613 (Van Dorn St) NB
- Continue along Rte 613 (Van Dorn St) for 0.7 mi.
- Take LEFT Exit for the I-495 WB access ramp

#### CHANGEABLE MESSAGE SIGNS\*\*\*\*

DMS 3020; I-495 WB at MM 176.4

Page 1: I-495 WEST | CLOSED AHEAD | FOLLOW DETOUR

PCMS; I-495 WB 3.0 mi. prior to Exit 176 Page 1: I-495 W | CLOSED | AHEAD

Page 2: USE | ALT | ROUTE

DMS 3050; DMS 3060

Page 1: I-95 SOUTH | CLOSED | AT EX 176 |

TELEGRAPH RD

Page 2: USE | ALT | ROUTE

MD SIGNS

3333; 3323; 3313

Page 1: I-95 S CLOSED IN VA | AT EX 176 |

TELEGRAPH RD

Page 2: USE | ALT | ROUTES

3331, 3332, 3328, 3318

Page 1: I-95 S CLOSED IN VA | AT EX 176 |

**TELEGRAPH RD** 

Page 2: ALL TRAFFIC | USE LOCAL LANES | OR ALT

**ROUTES** 

Alexandria Police	Virginia State Police - Area Office 45	
Alexandria T&ES	Maryland SHA SOC	
McConnell PSTOC	DDOT TMC	









Intersection	Operated By	Control Type*	Operation Type**
Rte 613 (Van Dorn St) @ I-495 Exit Ramp	VDOT	Remote	
Rte 613 (Van Dorn St) @ Oakwood Rd	VDOT	Remote	TBC
Rte 613 (Van Dorn St) @ Crown Royal Dr	VDOT	Remote	TBC
Rte 613 (Van Dorn St) @ Chrysanthemum Dr	VDOT	Remote	TBC
Rte 613 (Van Dorn St) @ Rte 644 (Franconia Rd)	VDOT	Remote	TBC
Rte 644 (Franconia Rd) @ Wellington Commons Dr	VDOT	Remote	
Rte 644 (Franconia Rd) @ Rose Hill Dr	VDOT	Remote	U
Rte 644 (Franconia Rd) @ Rte 611 (Telegraph Rd)	VDOT	Remote	TBC
Rte 611 (Telegraph Rd) @ Farmington Dr	VDOT	Remote	TBC
Rte 611 (Telegraph Rd) @ Rte 241 (N Kings Hwy)	VDOT	Remote	TBC
Rte 611 (Telegraph Rd) @ Huntington Ave	VDOT	Remote	TBC

<sup>\*</sup> Control Type: Remote or On-Site

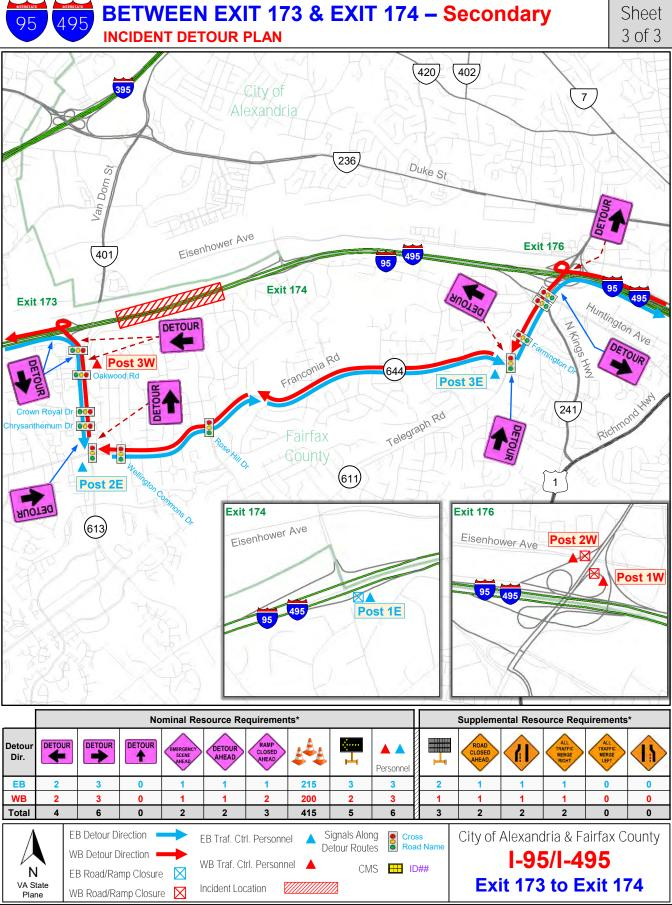








<sup>\*\*</sup> C = Coordinated; U = Uncoordinated; TBC = Time-Base Coordinated









#### **I-495 EASTBOUND**

## **I-495 WESTBOUND**

#### TRAFFIC CONTROL POSTS

#### B (45 0)

Post 1E – Close ramp indicated on map

Post 2E – Facilitate left-turn traffic from I-495 EB ramp onto Rte 613 (Van Dorn St) NB

Post 3E – Facilitate left-turn traffic from Eisenhower Ave Connector SB onto I-495 EB ramp

#### **DETOUR ROUTING INSTRUCTIONS**

- Take Exit 173 to Rte 613 (Van Dorn St)
- Turn RIGHT onto Rte 613 (Van Dorn St) NB
- Continue along Rte 613 (Van Dorn St) for 0.4 mi.
- Turn RIGHT onto Eisenhower Ave EB
- Continue along Eisenhower Ave for 1.2 mi.
- Turn RIGHT onto Eisenhower Ave Connector SB
- Continue along Eisenhower Ave Connector for 0.2 mi.
- Take LEFT Exit for the I-495 EB access ramp

## TRAFFIC CONTROL POSTS

Post 1W – Close ramp indicated on map

Post 2W – Facilitate thru traffic from I-495 WB off-ramp onto the I-495 WB on-ramp at truck inspection station

#### **DETOUR ROUTING INSTRUCTIONS**

- Take Exit 173 to Rte 613 (Van Dorn St)
- Allow traffic to pass through truck inspection station on the west side of the interchange
- Continue STRAIGHT to I-495 WB

#### CHANGEABLE MESSAGE SIGNS\*\*\*\*

PCMS; I-495 EB 1.0 mi. prior to Exit 173
Page 1: I-495 E | CLOSED | AHEAD

Page 2: FOLLOW | DETOUR

PCMS; I-495 EB 3.0 mi. prior to Exit 173 Page 1: I-495 E | CLOSED | AHEAD

Page 2: USE | ALT | ROUTE

#### CHANGEABLE MESSAGE SIGNS\*\*\*\*

PCMS; I-495 WB 1.0 mi. prior to Exit 173
Page 1: I-495 W | CLOSED | AHEAD

Page 2: FOLLOW | DETOUR

PCMS; I-495 WB 3.0 mi. prior to Exit 173 Page 1: I-495 W | CLOSED | AHEAD

Page 2: USE | ALT | ROUTE

#### **COORDINATING AGENCIES**

Alexandria Police	Virginia State Police - Area Office 45	
Alexandria T&ES	Maryland SHA SOC	
McConnell PSTOC	DDOT TMC	

Intersection	Operated By	Control Type*	Operation Type**
Rte 613 (Van Dorn St) @ I-495 Exit Ramp	VDOT	Remote	TBC
Rte 401 (Van Dorn St) @ Eisenhower Ave	City of Alexandria	Remote	TBC
Eisenhower Ave @ Metro Rd	City of Alexandria	Remote	TBC
Eisenhower Ave @ Eisenhower Ave Connector	City of Alexandria	On-site	U
Eisenhower Ave Connector @ I-495 Exit Ramp	City of Alexandria	Remote	TBC

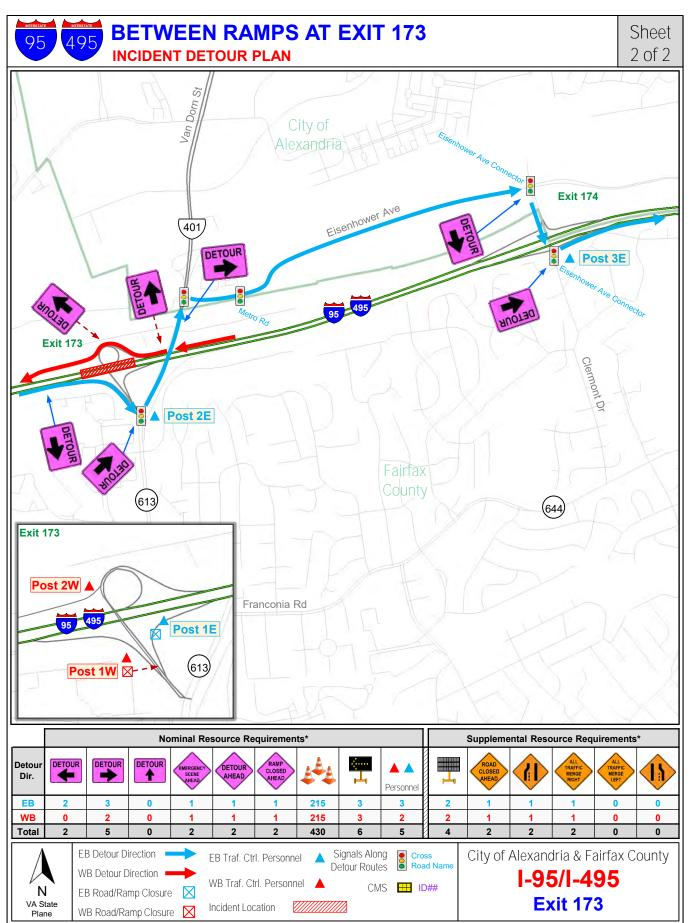
<sup>\*</sup> Control Type: Remote or On-Site







<sup>\*\*</sup> C = Coordinated; U = Uncoordinated; TBC = Time-Base Coordinated









#### **I-495 EASTBOUND**

#### TRAFFIC CONTROL POSTS

Post 1E - Close ramp indicated on map

Post 2E - Close ramp indicated on map

Post 3E – Facilitate left-turn traffic from Frontier Dr SB onto Rte 613 (Franconia-Springfield Pkwy) EB

Post 4E - Facilitate left-turn traffic from Rte 613 (Manchester Blvd) EB onto Rte 613 (Van Dorn St)

Post 5E - Facilitate left-turn traffic from Rte 644 (Franconia Rd) EB onto Rte 613 (Van Dorn St) NB

#### DETOUR ROUTING INSTRUCTIONS (I-495 EB)\*\*\*

- Take Fxit 57A to I-95 SB
- Take Exit 169A to Rte 644 (Franconia Rd) EB
- Continue along Rte 644 (Franconia Rd) for 2.5 mi.
- Turn LEFT onto Rte 613 (Van Dorn St) NB
- Continue along Rte 613 (Van Dorn St) for 0.6 mi.
- Take RIGHT Exit for the I-495 EB access ramp

#### DETOUR ROUTING INSTRUCTIONS (I-95 NB)\*\*\*

- Take Exit 169A to Spring Mall Rd EB
- Continue along Spring Mall Rd for 0.5 mi.
- Turn LEFT onto Frontier Dr SB
- Continue along Frontier Dr for 0.2 mi.
- Turn LEFT onto Rte 613 (Franconia-Springfield
- Continue along Rte 613 (Franconia-Springfield Pkwy) for 2.1 mi.
- Turn LEFT onto Rte 613 (Van Dorn St) NB
- Continue along Rte 613 (Van Dorn St) for 1.4 mi.
- Take RIGHT Exit for the I-495 EB access ramp

#### **DETOUR ROUTING INSTRUCTIONS (I-395 SB)\*\*\***

- Take Exit 3A to Rte 613 (Duke St) EB
- Continue along Rte 613 (Duke St) for 0.4 mi.
- Turn RIGHT onto Rte 401 (Van Dorn St) SB
- Continue along Rte 401 (Van Dorn St) for 1.4 mi.
- Take RIGHT Exit for the I-495 EB access ramp

#### \*\*\*DETOURS OCCUR SIMULTANEOUSLY

#### **I-495 WESTBOUND**

#### TRAFFIC CONTROL POSTS

Post 1W – Close ramp indicated on map

#### DETOUR ROUTING INSTRUCTIONS (I-495 WB)\*\*\*

- Take Exit 173 to Rte 613 (Van Dorn St)
- Turn RIGHT onto Rte 613 (Van Dorn St) SB
- Continue along Rte 613 (Van Dorn St) for 0.7 mi.
- Turn RIGHT onto Rte 644 (Franconia Rd) WB
- Continue along Rte 644 (Franconia Rd) for 2.2 mi.
- Turn RIGHT onto Commerce St NB
- Continue along Commerce St for 0.3 mi.
- Take RIGHT Exit for the I-495 WB access ramp

#### DETOUR ROUTING INSTRUCTIONS (I-95 SB)\*\*\*

- Take Exit 173 to Rte 613 (Van Dorn St)
- Turn RIGHT onto Rte 613 (Van Dorn St) SB
- Continue along Rte 613 (Van Dorn St) for 0.7 mi.
- Turn RIGHT onto Rte 644 (Franconia Rd) WB
- Continue along Rte 644 (Franconia Rd) for 2.3 mi.
- Take RIGHT Exit for the I-95 SB access ramp

#### DETOUR ROUTING INSTRUCTIONS (I-395 NB)\*\*\*

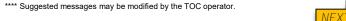
- Take Exit 173 to Rte 613 (Van Dorn St)
- Turn LEFT onto Rte 613 (Van Dorn St) NB
- Continue along Rte 613 (Van Dorn St) for 1.5 mi.
- Turn RIGHT onto Rte 613 (Duke St) WB
- Continue along Rte 613 (Duke St) for 0.3 mi.
- Take RIGHT Exit for the I-395 NB access ramp

\*\*\*DETOURS OCCUR SIMULTANEOUSLY









#### **I-495 EASTBOUND**

#### CHANGEABLE MESSAGE SIGNS\*\*\*\*

DMS 2090; I-495 EB at MM 54.0

Page 1: I-495 EAST | CLOSED AHEAD | FOLLOW

**DETOUR** 

PCMS; I-495 EB 3.0 mi. prior to Exit 57 Page 1: I-495 E | CLOSED | AHEAD

Page 2: USE | ALT | ROUTE DMS 920; I-95 NB at MM 169.0

Page 1: I-495 WEST | CLOSED AT EXIT 57 | FOLLOW

**DETOUR** 

DMS 1210; I-95 NB at MM 166.7

Page 1: I-495 WEST | CLOSED AT EXIT 57 | FOLLOW

**DETOUR** 

DMS 1290; I-395 SB at MM 3.0

Page 1: I-495 WEST | CLOSED AT EXIT 57 | FOLLOW

**DETOUR** 

PCMS; I-395 SB 3.0 mi. prior to Exit 3 Page 1: I-495 E | CLOSED | AHEAD

Page 2: USE | ALT | ROUTE

#### **I-495 WESTBOUND**

CHANGEABLE MESSAGE SIGNS\*\*\*\*

PCMS; I-495 WB 1.0 mi. prior to Exit 173

Page 1: I-495 W | CLOSED | AHEAD

Page 2: FOLLOW | DETOUR

PCMS; I-495 WB 3.0 mi. prior to Exit 173  $\,$ 

Page 1: I-495 W | CLOSED | AHEAD

Page 2: USE | ALT | ROUTE

PCMS-WB1; Rte 644 (Franconia Rd) WB, 0.25 mi. prior to I-

495 WB and I-95 SB access ramps

Page 1: I-495 W | TAKE | CMRCE ST

Page 1: I-95 S | NEXT | EXIT

PCMS-WB2; Rte 613 (Van Dorn St) NB, 0.25 mi. prior to

Oakwood Rd

Page 1: I-395 N | TURN | LEFT Page 2: I-95 S | 1-495 W | RIGHT

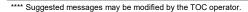
	Alexandria Police	Virginia State Police - Area Office 45	
	Alexandria T&ES	Maryland SHA SOC	
l	McConnell PSTOC	DDOT TMC	











GIGITALE ALEGING BETOGRANGETES			
Intersection	Operated By	Control Type*	Operation Type**
Spring Mall Rd @ Loisdale Rd	VDOT	Remote	
Spring Mall Rd @ Junction Blvd	VDOT	Remote	
Spring Mall Rd @ Frontier Dr	VDOT	Remote	
Frontier Dr @ Rte 613 (Franconia-Springfield Pkwy) Entrance Ramp	VDOT	Remote	
Frontier Dr @ Rte 613 (Franconia-Springfield Pkwy) Exit Ramp	VDOT	Remote	
Rte 613 (Franconia-Springfield Pkwy) @ Beulah St			
Rte 613 (Franconia-Springfield Pkwy) @ Silver Lake Blvd	VDOT	Remote	
Rte 613 (Franconia-Springfield Pkwy) @ Hayfield Rd	VDOT	Remote	
Rte 613 (Manchester Blvd) @ Manchester Lakes Dr	VDOT	Remote	
Rte 613 (Manchester Blvd) @ Kingstowne Village Pkwy			
Rte 613 (Manchester Blvd) @ Kingstowne Center			
Rte 613 (Manchester Blvd) @ Sir Viceroy Dr			
Rte 613 (Manchester Blvd) @ Rte 613 (Van Dorn St)			
Rte 613 (Van Dorn St) @ Kingstowne Village Pkwy			
Rte 613 (Van Dorn St) @ Castlewellan Dr			
Commerce St @ I-95 Entrance Ramp	VDOT	Remote	
Commerce St @ Bowie Dr	VDOT	Remote	U
Rte 644 (Franconia Rd) @ Loisdale Rd	VDOT	Remote	
Rte 644 (Franconia Rd) @ Frontier Dr	VDOT	Remote	TBC
Rte 644 (Franconia Rd) @ Elder Ave	VDOT	Remote	
Rte 644 (Franconia Rd) @ Thomas Dr	VDOT	Remote	TBC
Rte 644 (Franconia Rd) @ Willowfield Way	VDOT	Remote	TBC
Rte 644 (Franconia Rd) @ Fleet Dr	VDOT	Remote	TBC
Rte 644 (Franconia Rd) @ Grovedale Dr	VDOT	Remote	TBC
Rte 644 (Franconia Rd) @ Beulah St	VDOT	Remote	TBC
Rte 644 (Franconia Rd) @ Rte 613 (Van Dorn St)	VDOT	Remote	TBC
Rte 613 (Van Dorn St) @ Chrysanthemum Dr	VDOT	Remote	TBC
Rte 613 (Van Dorn St) @ Crown Royal Dr	VDOT	Remote	TBC
Rte 613 (Van Dorn St) @ Oakwood Rd	VDOT	Remote	TBC
Rte 613 (Van Dorn St) @ I-495 Ramps	VDOT	Remote	
Rte 401 (Van Dorn St) @ Eisenhower Ave	VDOT	Remote	
Rte 401 (Van Dorn St) @ Courtney Ave	City of Alexandria	Remote	TBC
Rte 401 (Van Dorn St) @ S Pickett St	City of Alexandria	Remote	TBC
Rte 401 (Van Dorn St) @ Rte 648 (Edsall Rd)	City of Alexandria	Remote	TBC
Rte 401 (Van Dorn St) @ Van Dorn Plaza Entrance	City of Alexandria	Remote	TBC
Rte 401 (Van Dorn St) @ Stevenson Ave	City of Alexandria	Remote	TBC
Rte 401 (Van Dorn St) @ Rte 613 (Duke St)	City of Alexandria	Remote	TBC
Rte 613 (Duke St) @ S Walker St	City of Alexandria	Remote	TBC
	· ·		

<sup>\*</sup> Control Type: Remote or On-Site



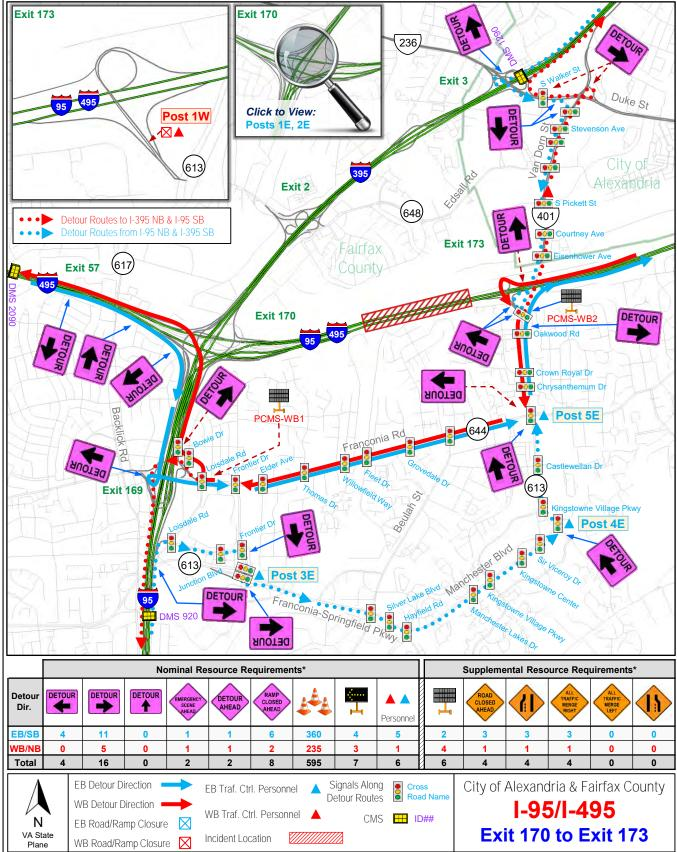






<sup>\*\*</sup> C = Coordinated; U = Uncoordinated; TBC = Time-Base Coordinated

Sheet 4 of 5















## **I-495 EASTBOUND**

# TRAFFIC CONTROL POSTS

Post 1E – Facilitate left-turn traffic from Rte 644 (Franconia Rd) EB onto Rte 613 (S Van Dorn St) NB

## **DETOUR ROUTING INSTRUCTIONS**

- Take Exit 57A to I-395 SB
- Continue for 0.6 mi.
- Take RIGHT exit for Rte 644 (Franconia Rd) EB
- Continue along Rte 644 (Franconia Rd) for 2.5 mi.
- Turn LEFT at traffic signal onto Rte 613 (S Van Dorn St) NB
- Continue along Rte 613 (S Van Dorn St) for 0.6 mi.
- Take RIGHT exit for the I-495 access ramp

#### CHANGEABLE MESSAGE SIGNS\*\*\*\*

DMS-2190; I-495 EB, MM 55.5

Page 1: I-495 SOUTH | CLOSED AHEAD | FOLLOW

DETOUR DMS-2090; DMS-2180

Page 1: I-495 SOUTH | CLOSED AT EXIT 57 |

**USE ALT ROUTE** 

### **I-495 WESTBOUND**

## TRAFFIC CONTROL POSTS

Post 1W – Close indicated ramp on map Post 2W – Close Indicated ramp on map

### **DETOUR ROUTING INSTRUCTIONS**

- Take Exit 173 to Rte 613 (S Van Dorn St) SB
- Continue along Rte 613 (S Van Dorn St) for 0.5 mi.
- Turn RIGHT on Rte 644 (Franconia Rd) WB
- Continue along Rte 644 (Franconia Rd) for 2.4mi.
- Turn RIGHT on Commerce St
- Continue along Commerce St for 0.1 mi.
- Take RIGHT exit for I-495 WB access ramp

## CHANGEABLE MESSAGE SIGNS\*\*\*\*

DMS-2170; I-495 WB, MM 171.6

Page 1: I-495 WEST | CLOSED AHEAD | FOLLOW

DETOUR

DMS-2160; DMS-2150

Page 1: I-495 WEST | CLOSED AT EXIT 173 |

**USE ALT ROUTE** 

#### COORDINATING AGENCIES

McConnell PSTOC	Maryland SHA SOC	
Virginia State Police - Area Office 45		
DDOT TMC		

Intersection	Operated By	Control Type*	Operation Type**
Commerce St @ Bowie Dr	VDOT	Yes	TBC
Rte 644 (Franconia Rd) @ Commerce St	VDOT	Yes	TBC
Rte 644 (Franconia Rd) @ Frontier Rd	VDOT	Yes	TBC
Rte 644 (Franconia Rd) @ Elder Ave			
Rte 644 (Franconia Rd) @ Thomas Dr	VDOT	Yes	TBC
Rte 644 (Franconia Rd) @ Seatrend Way	VDOT	Yes	TBC
Rte 644 (Franconia Rd) @ Fleet Dr	VDOT	Yes	TBC
Rte 644 (Franconia Rd) @ Grovedale Dr	VDOT	Yes	TBC
Rte 644 (Franconia Rd) @ Beulah St	VDOT	Yes	TBC
Rte 644 (Franconia Rd) @ Rte 613 (S Van Dorn St)	VDOT	Yes	TBC
Rte 613 (S Van Dorn St) @ Chrisanthemum Dr	VDOT	Yes	TBC
Rte 613 (S Van Dorn St) @ Crown Royal Dr	VDOT	Yes	TBC
Rte 613 (S Van Dorn St) @ Oakwood Dr	VDOT	Yes	TBC
Rte 613 (S Van Dorn St) @ I-495 EB/WB off ramp	VDOT	Yes	TBC

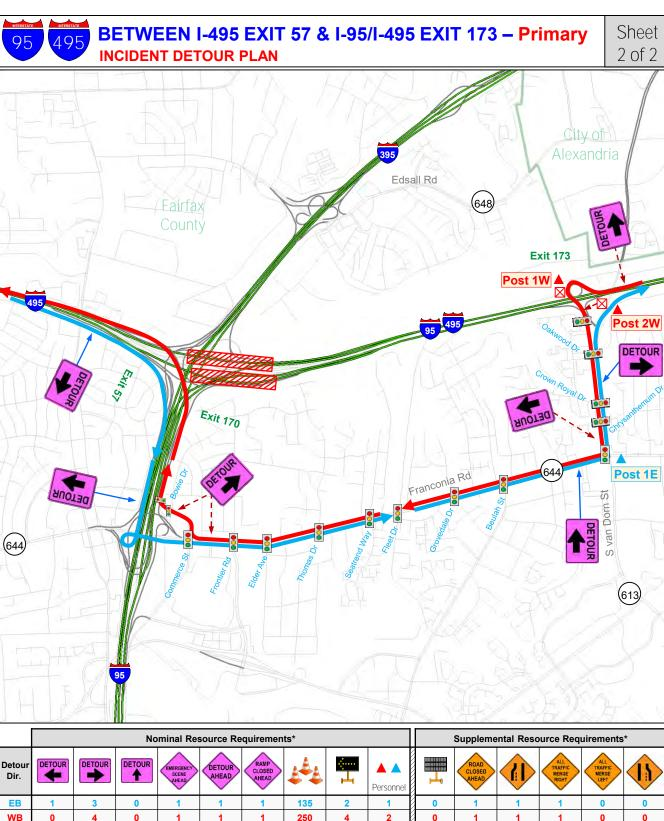
<sup>\*</sup> Control Type: Remote or On-Site


<sup>\*\*</sup> C = Coordinated; U = Uncoordinated; TBC = Time-Base Coordinated













**EB** Detour Direction WB Detour Direction

EB Road/Ramp Closure

WB Road/Ramp Closure

EB Traf. Ctrl. Personnel WB Traf. Ctrl. Personnel

Incident Location



CMS



**Ⅲ** ID##

1-95/1-495 **Exit 57 to Exit 173** 









Sheet 1 of 2

(S Van Dorn

INCIDENT DETOUR PLAN	
I-495 EASTBOUND	I-495 WESTBOUND
TRAFFIC CONTROL POSTS	TRAFFIC CONTROL POSTS
NONE	Post 1W – Close indicated ramp on map Post 2W – Close Indicated ramp on map Post 3W – Facilitate left-turn lane from Rte 613 ( St) NB onto Rte 648 (Edsall Rd) WB
DETOUR ROUTING INSTRUCTIONS	DETOUR ROUTING INSTRUCTIONS
Take Full EZD to LOOF ND	Taka Evit 170 ta Dta C10 (C )/an Dama Ct)

- Take Exit 57B to I-395 NB
- Continue for 0.6 mi.
- Take Exit 2 to Rte 648 ( Edsall Rd) EB
- Continue along Rte 648 (Edsall Rd) for 1.7 mi.
- Turn RIGHT on Rte 613 (S Van Dorn St) SB
- Continue along Rte 613 (S Van Dorn St) for 1.0 mi.
- Turn RIGHT at traffic signal and enter exit for the I-495 EB access ramp
- Take Exit 173 to Rte 613 (S Van Dorn St)
- Turn LEFT at the traffic signal onto Rte 613 (S Van Dorn St) NB
- Continue along Rte 613 (S Van Dorn St) for 1.0 mi.
- Turn LEFT onto Rte 648 (Edsall Rd) WB
- Continue along Rte 648 (Edsall Rd) for 1.7 mi.
- Take RIGHT exit for the I-395 SB
- Continue along I-395 for 0.6 mi.
- Take Exit 1 D to I-495 WB access ramp

### CHANGEABLE MESSAGE SIGNS\*\*\*\*

DMS-2190; I-495 EB, MM 55.5

Page 1: I-495 SOUTH | CLOSED AHEAD | FOLLOW

DETOUR DMS-2090; DMS-2180

Page 1: I-495 SOUTH | CLOSED AT EXIT 57 |

**USE ALT ROUTE** 

## CHANGEABLE MESSAGE SIGNS\*\*\*\*

DMS-2170; I-495 WB, MM 171.6

Page 1: I-495 WEST | CLOSED AHEAD | FOLLOW

DETOUR DMS-2160; DMS-2150

Page 1: I-495 WEST | CLOSED AT EXIT 173 |

**USE ALT ROUTE** 

#### COORDINATING AGENCIES

Alexandria Police	Virginia State Police - Area Office 45	
Alexandria T&ES	Maryland SHA SOC	
McConnell PSTOC	DDOT TMC	

Intersection	Operated By	Control Type*	Operation Type**
Rte 613 (S Van Dorn St) @ I-495 EB/WB access ramp	VDOT	Yes	TBC
Rte 613 (S Van Dorn St) @ Eisenhower Ave	City of Alexandria	Remote	TBC
Rte 613 (S Van Dorn St) @ Courtney Ave	City of Alexandria	Remote	TBC
Rte 613 (S Van Dorn St) @ S Pickett St	City of Alexandria	Remote	TBC
Rte 613 (S Van Dorn St) @ Rte 648 (Edsall Rd)	City of Alexandria		
Rte 648 (Edsall Rd) @ Yoakum Pkwy	City of Alexandria	Remote	TBC
Rte 648 (Edsall Rd) @ Winter View Dr	VDOT	Yes	TBC
Rte 648 (Edsall Rd) @ Indian Run Pkwy	VDOT	Yes	TBC
Rte 648 (Edsall Rd) @ Beryl Rd	VDOT	Yes	TBC
Rte 648 (Edsall Rd) @ Bloomfield Dr	VDOT	Yes	TBC
Rte 648 (Edsall Rd) @ Bren Mar Dr	VDOT	Yes	TBC

<sup>\*</sup> Control Type: Remote or On-Site

<sup>\*\*</sup> C = Coordinated; U = Uncoordinated; TBC = Time-Base Coordinated







Sheet 2 of 2









Sheet 1 of 2

		1 01 2
I-95 SOUTHBOUND	I-95 NORTHBOUND	
TRAFFIC CONTROL POSTS	TRAFFIC CONTROL POSTS	
Post 1S – Facilitate left-turn traffic from Rte 620 (Braddock Rd) WB onto I-495 SB ramp	NONE	
DETOUR ROUTING INSTRUCTIONS	DETOUR ROUTING INSTRUCTIONS	
<ul> <li>Take Exit 170A to I-495 NB to Tysons Corner</li> <li>Continue along I-495 NB for 3.8 mi.</li> <li>Take Exit 54A to Rte 620 (Braddock Rd) WB</li> <li>Continue along Rte 620 (Braddock Rd) for 0.4 mi.</li> <li>Turn LEFT onto the ramp to I-495 SB</li> <li>Continue along I-495 for 2 mi.</li> <li>Take Exit 57A to I-95 SB toward Richmond</li> </ul>	NONE	
CHANGEABLE MESSAGE SIGNS****	CHANGEABLE MESSAGE SIGNS****	
DMS 3020; I-495 WB at MM 174.0	NONE	
Page 1: I-95 SOUTH   CLOSED AHEAD   FOLLOW		
DMS 2150; I-495 WB, MM 172.4		
Page 1: I-95 SOUTH   CLOSED AHEAD		
FOLLOW DETOUR		

# **COORDINATING AGENCIES**

McConnell PSTOC	Maryland SHA SOC	
Virginia State Police – Area Office 9	DDOT TMC	
Virginia State Police – Area Office 48		

Intersection	Operated By	Control Type*	Operation Type**
Rte 620 @ I-495 South ramp	VDOT		

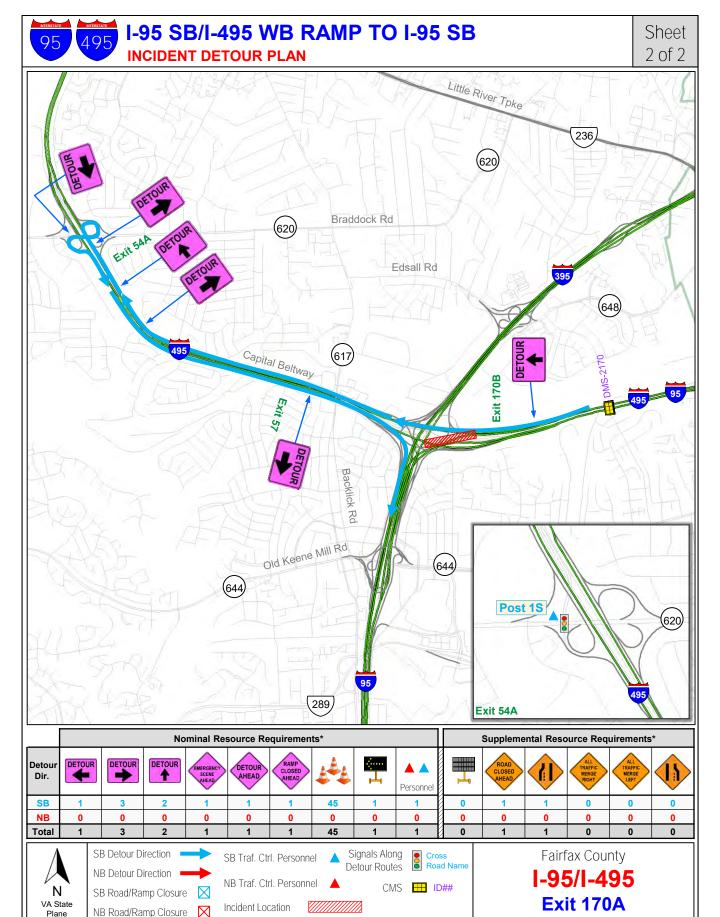
<sup>\*</sup> Control Type: Remote or On-Site







<sup>\*\*</sup> C = Coordinated; U = Uncoordinated; TBC = Time-Base Coordinated









Sheet 1 of 2

I-395 SOUTHBOUND	I-395 NORTHBOUND
TRAFFIC CONTROL POSTS	TRAFFIC CONTROL POSTS
NONE	Post 1N – Close ramp indicated on map Post 2N – Facilitate U-Turn traffic from Rte 644 EB (off- ramp) to I-395 NB ramp
DETOUR ROUTING INSTRUCTIONS	DETOUR ROUTING INSTRUCTIONS
NONE	<ul> <li>Take Exit 169B-A to Rte 644 toward Springfield</li> <li>Continue for 1.3 mi.</li> <li>Take Exit 169A to Rte 644 (Franconia Rd) EB</li> <li>Continue along Rte 644 (Franconia Rd) for 0.2 mi.</li> <li>Take exit to Commerce St/Loisdale Rd/Frontier Dr</li> <li>Turn LEFT onto Commerce St NB and take immediate LEFT onto Rte 644 (Franconia Rd) WB</li> <li>Keep RIGHT to access the ramp to I-95 NB/I-395 NB/I-495 EB</li> </ul>
CHANGEABLE MESSAGE SIGNS****	CHANGEABLE MESSAGE SIGNS****
NONE	DMS 3020; I-495 WB at MM 174.0
	Page 1: I-395 NORTH   CLOSED AHEAD   FOLLOW
	DETOUR  DMC 2450.1 405 M/P MM 472 4
	DMS 2150; I-495 WB, MM 172.4 Page 1: I-395 NORTH   CLOSED AHEAD   FOLLOW DETOUR

# **COORDINATING AGENCIES**

McConnell PSTOC	Maryland SHA SOC	
Virginia State Police – Area Office 48		
DDOT TMC		

Intersection	Operated By	Control Type*	Operation Type**
Rte 644 @ Commerce St/Loisdale Rd	VDOT		

<sup>\*</sup> Control Type: Remote or On-Site







<sup>\*\*</sup> C = Coordinated; U = Uncoordinated; TBC = Time-Base Coordinated

Signals Along

**Detour Routes** 

CMS

**Ⅲ** ID##



Fairfax County

1-95/1-495

**Exit 170B** 





SB Traf. Ctrl. Personnel

NB Traf. Ctrl. Personnel

Incident Location

SB Detour Direction

NB Detour Direction

SB Road/Ramp Closure

NB Road/Ramp Closure

Ν

VA State

Plane

I-395 SOUTHBOUND	I-395 NORTHBOUND
TRAFFIC CONTROL POSTS NONE	TRAFFIC CONTROL POSTS  Post 1N – Close ramp indicated on map Post 2N – Facilitate left-turn to Rte 613 NB
DETOUR ROUTING INSTRUCTIONS NONE	<ul> <li>DETOUR ROUTING INSTRUCTIONS</li> <li>Take Exit 173 to Rte 613 (S Van Dorn St)</li> <li>Turn LEFT onto Rte 613 (S Van Dorn St) NB</li> <li>Continue along Rte 613 for 1.5 mi.</li> <li>Take RIGHT exit to Rte 236 (Duke St) WB</li> <li>Continue along Rte 236 (Duke St) for 0.3 mi.</li> <li>Take RIGHT exit for the I-395 NB access ramp</li> </ul>
CHANGEABLE MESSAGE SIGNS**** NONE	CHANGEABLE MESSAGE SIGNS****  DMS 3020; I-495 WB at MM 174.0  Page 1: I-395 NORTH   CLOSED AHEAD   FOLLOW DETOUR

## **COORDINATING AGENCIES**

McConnell PSTOC	Alexandria T& ES	
Virginia State Police – Area Office 48	DDOT TMC	
Alexandria Police	Maryland SHA SOC	

Intersection	Operated By	Control Type*	Operation Type**
Rte 613 @ I-495	VDOT		
Rte 613 @ Farrington Ave/Eisenhower Av	VDOT		
Rte 613 @ Courtney Ave	City of Alexandria		
Rte 613 @ S Pickett St	City of Alexandria		
Rte 613 @ Edsall Rd	City of Alexandria		
Rte 613 @ Stevenson Ave	City of Alexandria		
Rte 613 @ Rte 236 E Ramp	VDOT		
Rte 613 @ Rte 235 W Ramp	City of Alexandria		
Edsall Rd @ S Whiting St	City of Alexandria		
Edsall Rd @ Yoakum Pkwy	City of Alexandria		
Edsall Rd @ Winter View Dr	City of Alexandria		
Edsall Rd @ Timber View Dr	City of Alexandria		
Edsall Rd @ Timber Forest Dr	City of Alexandria	·	
Edsall Rd @ Beryl Dr	City of Alexandria		
Edsall Rd @ Bloomfield Dr	City of Alexandria		

<sup>\*</sup> Control Type: Remote or On-Site

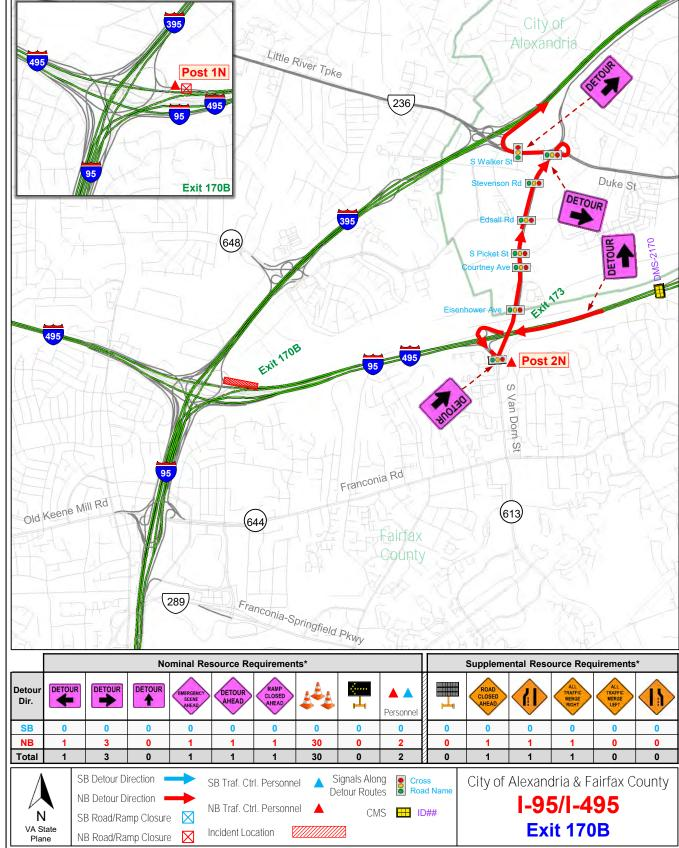






<sup>\*\*</sup> C = Coordinated; U = Uncoordinated; TBC = Time-Base Coordinated

Sheet 2 of 2









Sheet 1 of 2

I-95 NORTHBOUND
TRAFFIC CONTROL POSTS
NONE
DETOUR ROUTING INSTRUCTIONS
NONE
CHANGEABLE MESSAGE SIGNS****
NONE

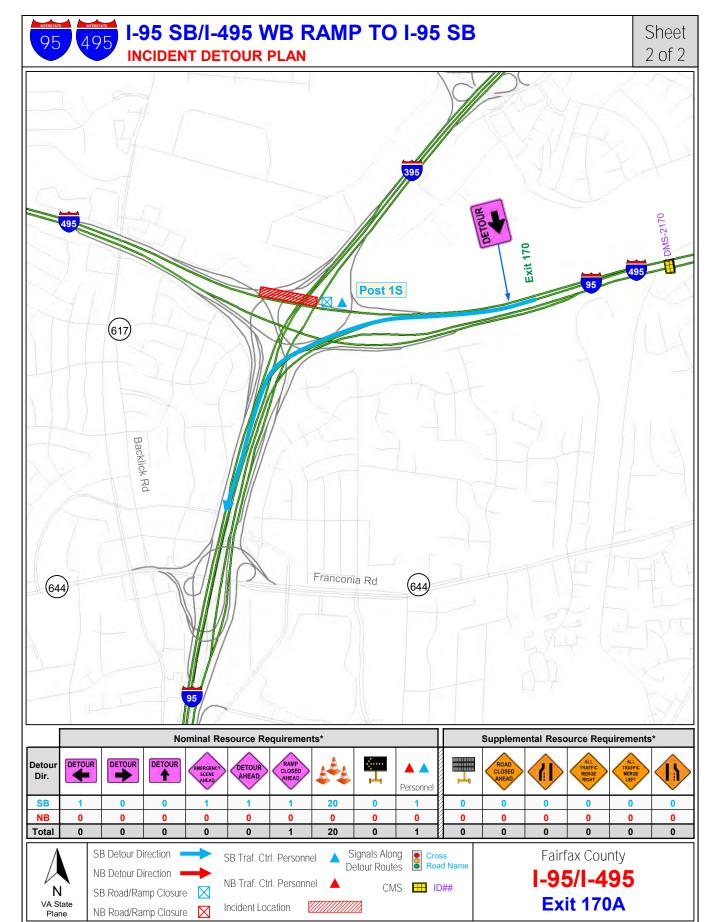
# **COORDINATING AGENCIES**

McConnell PSTOC	
Virginia State Police – Area Office 48	
Maryland SHA SOC	















## **I-495 EASTBOUND**

#### TRAFFIC CONTROL POSTS

Post 1E - Close ramp indicated on map

Post 2E – Facilitate left-turn traffic from Rte 617 (Backlick Rd) SB onto Rte 648 (Edsall Rd) EB

#### DETOUR ROUTING INSTRUCTIONS

- Take Exit 54B to Rte 620 (Braddock Rd) EB
- Continue along Rte 620 (Braddock Rd) for 1.9 mi.
- Turn RIGHT onto Rte 617 (Backlick Rd) SB
- Continue along Rte 617 (Backlick Rd) for 0.4 mi.
- Turn LEFT onto Rte 648 (Edsall Rd) EB
- Continue along Rte 648 (Edsall Rd) for 1.0 mi.
- Take RIGHT exit for the I-95 SB access ramp
- Continue along I-95 for 0.5 mi.
- Take LEFT exit for the I-495 EB access ramp

### **I-495 WESTBOUND**

TRAFFIC CONTROL POSTS

Post 1W - Close ramp indicated on map Post 2W - Close ramp indicated on map

Post 3W - Close ramp indicated on map

Post 4W - Close ramp indicated on map

Post 5W - Close ramp indicated on map

Post 6W - Facilitate left-turn traffic from Rte 617 (Backlick Rd) NB onto Rte 620 (Braddock Rd) WB

#### DETOUR ROUTING INSTRUCTIONS (I-495 WB)\*\*\*

- Take Exit 170B to I-395 NB
- Continue along I-395 for 0.7 mi.
- Take Exit 2 to Rte 648 (Edsall Rd) WB
- Continue along Rte 648 (Edsall Rd) for 1.2 mi.
- Turn RIGHT onto Rte 617 (Backlick Rd) NB
- Continue along Rte 617 (Backlick Rd) for 0.3 mi.
- Turn LEFT onto Rte 620 (Braddock Rd) WB
- Continue along Rte 620 (Braddock Rd) for 1.5 mi.
- Take RIGHT exit for the I-495 WB access ramp

### DETOUR ROUTING INSTRUCTIONS (I-395 NB)\*\*\*

- Take Exit 2 to Rte 648 (Edsall Rd) WB
- Continue along Rte 648 (Edsall Rd) for 1.2 mi.
- Turn RIGHT onto Rte 617 (Backlick Rd) NB
- Continue along Rte 617 (Backlick Rd) for 0.3 mi.
- Turn LEFT onto Rte 620 (Braddock Rd) WB
- Continue along Rte 620 (Braddock Rd) for 1.5 mi.
- Take RIGHT exit for the I-495 WB access ramp

## CHANGEABLE MESSAGE SIGNS\*\*\*\*

PCMS; I-495 EB 1.0 mi. prior to Exit 54 Page 1: I-495 E | CLOSED | AHEAD

Page 2: FOLLOW | DETOUR

PCMS TBD13

Page 1: I-495 E | CLOSED | AT EX 54

Page 2: USE | ALT | ROUTE

DMS 1640

Page 1: I-495 EAST | CLOSED WEST OF I-395 | USE

ALT ROUTE

#### CHANGEABLE MESSAGE SIGNS\*\*\*\*

DMS 2170; I-495 WB at MM 171.6

Page 1: I-495 WEST | CLOSED AHEAD

\*\*\*DETOURS OCCUR SIMULTANEOUSLY

Page 2: FOLLOW DETOUR | USE I-395 SOUTH

DMS 980; DMS TBD5

Page 1: I-495 WEST | CLOSED AT EX 170 | USE ALT

ROUTE

DMS 1890; DMS 1900; DMS 860; DMS 1870; DMS 1210; DMS 890; DMS 1950; DMS 1940; DMS 1370; DMS 2150;

DMS 3020; DMS 3030; DMS 3050; DMS 3060

Page 1: I-495 WEST | CLOSED WEST OF I-395 | USE **ALT ROUTE** 

MD SIGNS 3302: 3304: 3305

Page 1: I-495 S IN VA | CLOSED AT EX 54 | BRADDOCK

Page 2: USE | ALT | ROUTES









Sheet 2 of 5

# **COORDINATING AGENCIES**

McConnell PSTOC	
Virginia State Police - Area Office 45	

Intersection	Operated By	Control Type*	Operation Type**
Rte 620 (Braddock Rd) @ Ravensworth Rd	VDOT	Remote	
Rte 620 (Braddock Rd) @ Hemming Ave	VDOT	Remote	
Rte 620 (Braddock Rd) @ Rte 617 (Backlick Rd)	VDOT	Remote	
Rte 617 (Backlick Rd) @ Rte 648 (Edsall Rd)	VDOT	Remote	TBC
Rte 648 (Edsall Rd) @ Montgomery St	VDOT	Remote	TBC
Rte 648 (Edsall Rd) @ Mitchell St	VDOT	Remote	
Rte 648 (Edsall Rd) @ Shawnee Rd	VDOT	Remote	

<sup>\*</sup> Control Type: Remote or On-Site



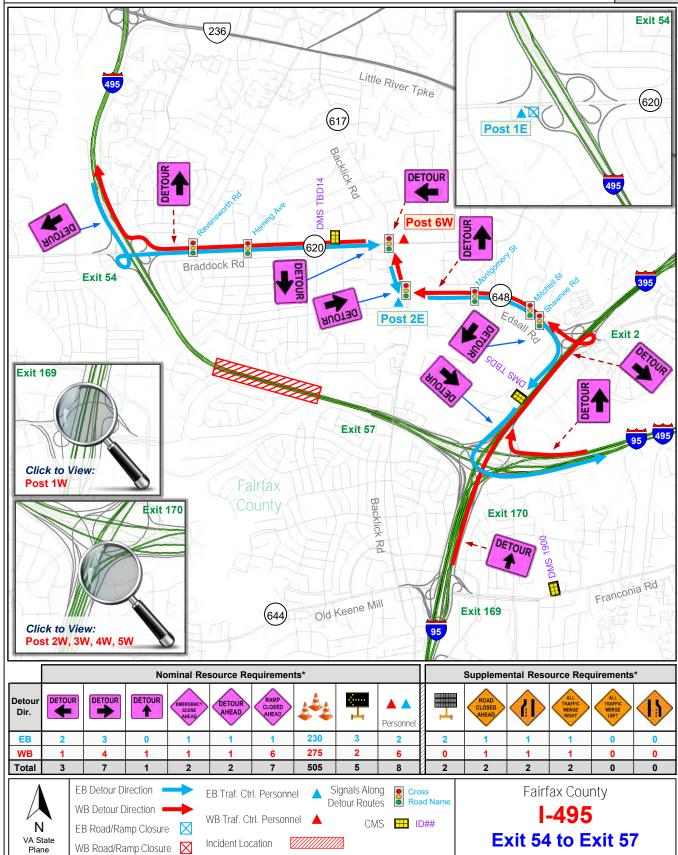






<sup>\*\*</sup> C = Coordinated; U = Uncoordinated; TBC = Time-Base Coordinated

Sheet 3 of 5















WB Road/Ramp Closure

Plane



Exit 54 to Exit 57





Incident Location

Ν

VA State

Plane

EB Road/Ramp Closure

WB Road/Ramp Closure

#### TRAFFIC CONTROL POSTS

Post 1S – Facilitate left-turn traffic from I-495 SB ramp onto Rte 620 (Braddock Rd) EB

# **I-495 NORTHBOUND**

## TRAFFIC CONTROL POSTS

Post 1N – Close ramp indicated on map

Post 2N – Facilitate left-turn traffic from Rte 620 (Braddock Rd) EB onto Ravensworth Rd NB

Post 3N – Facilitate left-turn traffic from Ravensworth Rd NB onto Rte 236 (Little River Tpke) WB

#### **DETOUR ROUTING INSTRUCTIONS\*\*\***

- Take Exit 54B to Rte 620 (Braddock Rd)
- Turn LEFT onto Rte 620 (Braddock Rd) WB
- Continue along Rte 620 (Braddock Rd) for 0.1 mi.
- Take RIGHT exit for the I-495 SB access ramp

### **DETOUR ROUTING INSTRUCTIONS\*\*\***

- Take Exit 54B to Rte 620 (Braddock Rd) EB
- Continue along Rte 620 (Braddock Rd) for 0.2 mi.
- Turn LEFT onto Ravensworth Rd NB
- Continue along Ravensworth Rd for 1.5 mi.
- Turn LEFT onto Rte 236 (Little River Tpke) WB
- Continue along Rte 236 (Little River Tpke) for 1.0 mi.
- Take RIGHT exit for the I-495 NB access ramp

#### \*\*\*DETOUR TRAFFIC USE C/D LANES IF POSSIBLE

#### CHANGEABLE MESSAGE SIGNS\*\*\*\*

PCMS; I-495 SB 1.0 mi. prior to Exit 54 Page 1: I-495 S | CLOSED | AHEAD Page 2: FOLLOW | DETOUR

PCMS; I-495 SB 1.0 mi. prior to Exit 52 Page 1: I-495 S | CLOSED | AT EX 54

Page 2: USE | ALT | ROUTE

DMS 420; DMS 430; DMS 160; DMS 140; DMS 180; DMS

230; DMS 1460; DMS 1470

Page 1: I-495 SOUTH | CLOSED AT EXIT 54 |

BRADDOCK RD

Page 2: USE | ALT | ROUTE

MD SIGNS 3302; 3304; 3305

Page 1: I-495 S IN VA | CLOSED AT EX 54 | BRADDOCK

RD

Page 2: USE | ALT | ROUTES

# \*\*\*DETOUR TRAFFIC USE C/D LANES IF POSSIBLE

#### CHANGEABLE MESSAGE SIGNS\*\*\*\*

PCMS; I-495 NB 1.0 mi. prior to Exit 54
Page 1: I-495 N | CLOSED | AHEAD
Page 2: FOLLOW | DETOUR

DMS 860; DMS 1870; DMS 1210; DMS 890; DMS 1950; DMS 1940; DMS 1900; DMS 1890; DMS 1370; DMS 2150; DMS 3020; DMS 3030; DMS 3050; DMS 3060; DMS 1640

Page 1: I-495 WEST | CLOSED AT EXIT 54 | USE ALT ROUTES

ROUTES









Sheet 2 of 3

# **COORDINATING AGENCIES**

McConnell PSTOC	
Virginia State Police - Area Office 45	

Intersection	Operated By	Control Type*	Operation Type**
Rte 620 (Braddock Rd) @ Port Royal Rd	VDOT	Remote	
Rte 620 (Braddock Rd) @ I-495 SB Ramp	VDOT	Remote	
Rte 620 (Braddock Rd) @ Ravensworth Rd	VDOT	Remote	
Ravensworth Rd @ John Marr Dr	VDOT	Remote	
Rte 236 (Little River Tpke) @ Annandale Rd	VDOT	Remote	TBC
Rte 236 (Little River Tpke) @ Markham St	VDOT	Remote	TBC
Rte 236 (Little River Tpke) @ Medford Dr	VDOT	Remote	TBC
Rte 236 (Little River Tpke) @ Woodland Rd	VDOT	Remote	TBC
Rte 236 (Little River Tpke) @ Hummer Rd	VDOT	Remote	TBC

<sup>\*</sup> Control Type: Remote or On-Site



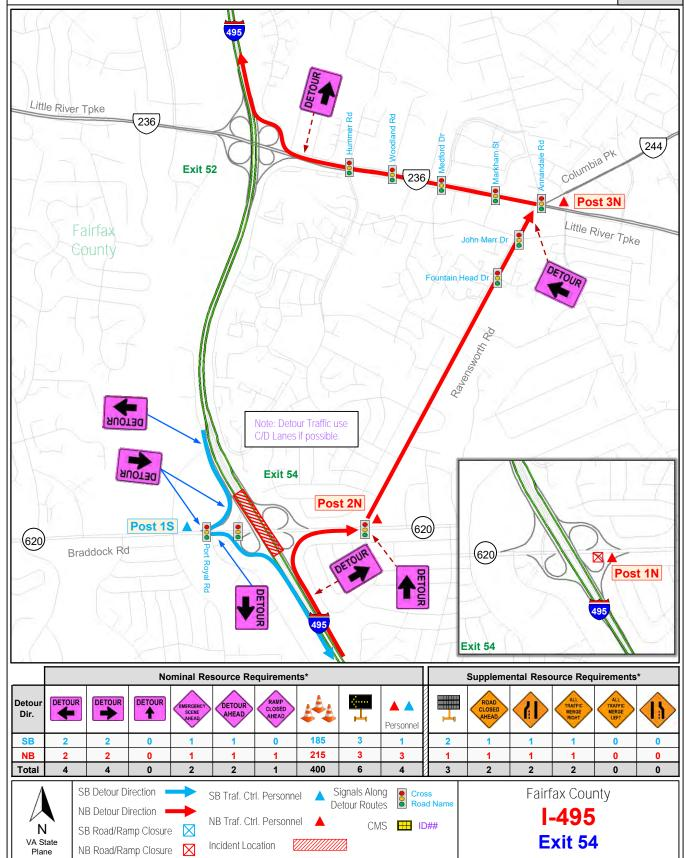






<sup>\*\*</sup> C = Coordinated; U = Uncoordinated; TBC = Time-Base Coordinated

Sheet 3 of 3









# TRAFFIC CONTROL POSTS

Post 1S – Close ramp indicated on map

Post 2S - Close ramp indicated on map

Post 3S - Facilitate left-turn traffic from Rte 236 (Little River Tpke) WB onto Rte 710 (Wakefield Chapel Rd)

Post 4S – Facilitate left-turn traffic from Rte 710 (Wakefield Chapel Rd) SB onto Rte 620 (Braddock Rd) EB

#### **DETOUR ROUTING INSTRUCTIONS**

- Take Exit 52A to Rte 236 (Little River Tpke) WB
- Continue along Rte 236 (Little River Tpke) for 0.9 mi.
- Turn LEFT onto Rte 710 (Wakefield Chapel Rd) SB
- Continue along Rte 710 (Wakefield Chapel Rd) for 1.8 mi.
- Turn LEFT onto Rte 620 (Braddock Rd) EB
- Continue along Rte 620 (Braddock Rd) for 0.8 mi.
- Take RIGHT exit for the I-495 SB access ramp

#### CHANGEABLE MESSAGE SIGNS\*\*\*\*

PCMS; I-495 SB 1.0 mi. prior to Exit 54 Page 1: I-495 S | CLOSED | AHEAD Page 2: FOLLOW | DETOUR

DMS 420; DMS 430; DMS 160; DMS 140; DMS 180; DMS

230; DMS 1460; DMS 1470

Page 1: I-495 SOUTH | CLOSED AT EXIT 54 |

**BRADDOCK RD** 

Page 2: USE | ALT | ROUTE

MD SIGNS 3302; 3304; 3305

Page 1: I-495 S IN VA | CLOSED | AT EX 52 VA 236

Page 2: USE | ALT | ROUTES

### **I-495 NORTHBOUND**

TRAFFIC CONTROL POSTS

Post 1N - Close ramp indicated on map

Post 2N - Close ramp indicated on map

#### DETOUR ROUTING INSTRUCTIONS

- Take Exit 54A to Rte 620 (Braddock Rd) WB
- Continue along Rte 620 (Braddock Rd) for 1.0 mi.
- Turn RIGHT onto Rte 710 (Wakefield Chapel Rd) NB
- Continue along Rte 710 (Wakefield Chapel Rd) for 1.8 mi.
- Turn RIGHT onto Rte 236 (Little River Tpke) EB
- Continue along Rte 236 (Little River Tpke) for 1.2 mi.
- Take RIGHT exit for the I-495 NB access ramp

#### CHANGEABLE MESSAGE SIGNS\*\*\*\*

PCMS; I-495 NB 1.0 mi. prior to Exit 54 Page 1: I-495 N | CLOSED | AHEAD

Page 2: FOLLOW | DETOUR

DMS 860; DMS 1870; DMS 1210; DMS 890; DMS 1950; DMS 1940; DMS 1900; DMS 1890; DMS 1370; DMS 2150; DMS 3020: DMS 3030: DMS 3050: DMS 3060: DMS 1640

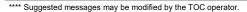
Page 1: I-495 N | CLOSED | AT EX 52 VA 236

Page 2: USE | ALT | ROUTE









# **COORDINATING AGENCIES**

McConnell PSTOC	
Virginia State Police - Area Office 45	

Intersection	Operated By	Control Type*	Operation Type**
Rte 236 (Little River Tpke) @ Duncan Dr	VDOT	Remote	TBC
Rte 236 (Little River Tpke) @ Lake Dr	VDOT	Remote	TBC
Rte 710 (Wakefield Chapel Rd) @ Chapel Rd	VDOT	Remote	
Rte 236 (Little River Tpke) @ Rte 710 (Wakefield Chapel Rd)	VDOT	Remote	TBC
Rte 620 (Braddock Rd) @ Rte 710 (Wakefield Chapel Rd)	VDOT	Remote	
Rte 620 (Braddock Rd) @ Queensbury Ave	VDOT	Remote	
Rte 620 (Braddock Rd) @ Port Royal Rd	VDOT	Remote	

<sup>\*</sup> Control Type: Remote or On-Site



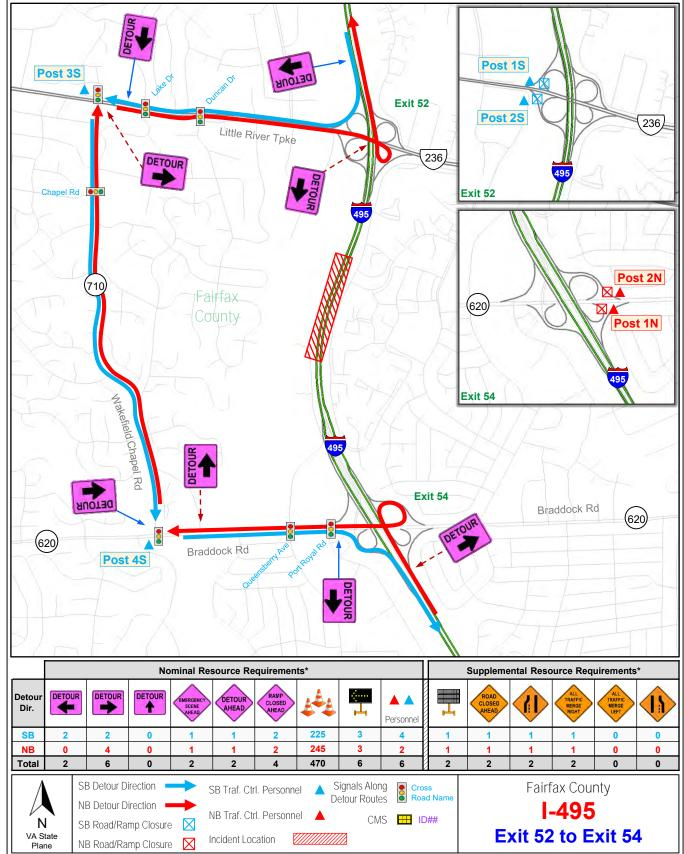






<sup>\*\*</sup> C = Coordinated; U = Uncoordinated; TBC = Time-Base Coordinated

Sheet 3 of 3









# TRAFFIC CONTROL POSTS

Post 1S – Close ramp indicated on map

Post 2S - Close ramp indicated on map

Post 3S – Facilitate left-turn traffic from Rte 236 (Little River Tpke) WB onto Rte 710 (Wakefield Chapel Rd)

Post 4S – Facilitate left-turn traffic from Rte 710 (Wakefield Chapel Rd) SB onto Rte 620 (Braddock Rd) EB

#### **DETOUR ROUTING INSTRUCTIONS**

- Take Exit 52A to Rte 236 (Little River Tpke) WB
- Continue along Rte 236 (Little River Tpke) for 0.9 mi.
- Turn LEFT onto Rte 710 (Wakefield Chapel Rd) SB
- Continue along Rte 710 (Wakefield Chapel Rd) for 1.8 mi.
- Turn LEFT onto Rte 620 (Braddock Rd) EB
- Continue along Rte 620 (Braddock Rd) for 0.8 mi.
- Take RIGHT exit for the I-495 SB access ramp

#### CHANGEABLE MESSAGE SIGNS\*\*\*\*

PCMS; I-495 SB 1.0 mi. prior to Exit 52 Page 1: I-495 S | CLOSED AHEAD Page 2: FOLLOW | DETOUR

PCMS; I-495 SB 1.0 mi. prior to Exit 52 Page 1: I-495 S | CLOSED AHEAD Page 2: FOLLOW | DETOUR

DMS 420; DMS 430; DMS 160; DMS 140; DMS 180; DMS

230; DMS 1460; DMS 1470

Page 1: I-495 SOUTH | CLOSED AT EXIT 54 |

BRADDOCK RD
Page 2: USE | ALT | ROUTE

MD SIGNS 3302; 3304; 3305

Page 1: I-495 S IN VA | CLOSED | AT EX 52 VA 236

Page 2: USE | ALT | ROUTES

### **I-495 NORTHBOUND**

#### TRAFFIC CONTROL POSTS

Post 1N – Close ramp indicated on map

Post 2N – Close ramp indicated on map

Post 3N – Facilitate left-turn traffic from Rte 620 (Braddock Rd) EB onto Ravensworth Rd NB

Post 4N – Facilitate left-turn traffic from Ravensworth Rd NB onto Rte 236 (Little River Tpke) WB

#### **DETOUR ROUTING INSTRUCTIONS**

- Take Exit 54B to Rte 620 (Braddock Rd) EB
- Continue along Rte 620 (Braddock Rd) for 0.2 mi.
- Turn LEFT onto Ravensworth Rd NB
- Continue along Ravensworth Rd for 1.5 mi.
- Turn LEFT onto Rte 236 (Little River Tpke) WB
- Continue along Rte 236 (Little River Tpke) for 1.0 mi.
- Take RIGHT exit for the I-495 NB access ramp

#### CHANGEABLE MESSAGE SIGNS\*\*\*\*

PCMS; I-495 NB 1.0 mi. prior to Exit 54 Page 1: I-495 N | CLOSED AHEAD Page 2: FOLLOW | DETOUR

DMS 860; DMS 1870; DMS 1210; DMS 890; DMS 1950; DMS 1940; DMS 1900; DMS 1890; DMS 1370; DMS 2150; DMS 3020; DMS 3030; DMS 3050; DMS 3060; DMS 1640

Page 1: I-495 N | CLOSED AT EXIT 54 | EDSALL RD

Page 2: USE | ALT | ROUTE

## **COORDINATING AGENCIES**

McConnell PSTOC	
Virginia State Police - Area Office 45	









Intersection	Operated By	Control Type*	Operation Type**
Rte 236 (Little River Tpke) @ Duncan Dr	VDOT	Remote	TBC
Rte 236 (Little River Tpke) @ Lake Dr	VDOT	Remote	TBC
Rte 710 (Wakefield Chapel Rd) @ Chapel Rd	VDOT	Remote	
Rte 236 (Little River Tpke) @ Rte 710 (Wakefield Chapel Rd)	VDOT	Remote	
Rte 620 (Braddock Rd) @ Rte 710 (Wakefield Chapel Rd)	VDOT	Remote	TBC
Rte 620 (Braddock Rd) @ Queensbury Ave	VDOT	Remote	
Rte 620 (Braddock Rd) @ Port Royal Rd	VDOT	Remote	
Rte 620 (Braddock Rd) @ Ravensworth Rd	VDOT	Remote	
Ravensworth Rd @ John Marr Dr	VDOT	Remote	
Rte 236 (Little River Tpke) @ Annandale Rd	VDOT	Remote	TBC
Rte 236 (Little River Tpke) @ Markham St	VDOT	Remote	TBC
Rte 236 (Little River Tpke) @ Medford Dr	VDOT	Remote	TBC
Rte 236 (Little River Tpke) @ Woodland Rd	VDOT	Remote	TBC
Rte 236 (Little River Tpke) @ Hummer Rd	VDOT	Remote	TBC

<sup>\*</sup> Control Type: Remote or On-Site



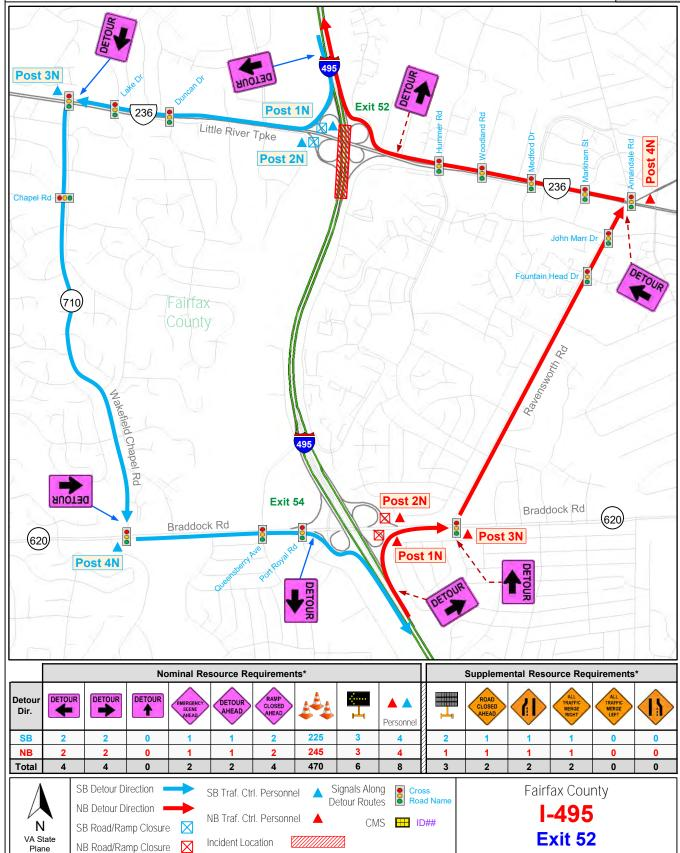






<sup>\*\*</sup> C = Coordinated; U = Uncoordinated; TBC = Time-Base Coordinated

Sheet 3 of 3









### TRAFFIC CONTROL POSTS

Post 1S – Close ramp indicated on map

Post 2S - Close ramp indicated on map

Post 3S – Facilitate left-turn traffic from I-495 SB ramp onto Rte 650 (Gallows Rd) EB

### DETOUR ROUTING INSTRUCTIONS

- Take Exit 51 to Rte 650 (Gallows Rd)
- Turn LEFT onto Rte 650 (Gallows Rd) EB
- Continue along Rte 650 (Gallows Rd) for 1.2 mi.
- Turn RIGHT onto Rte 649 (Hummer Rd) SB
- Continue along Rte 649 (Hummer Rd) for 1.0 mi.
- Turn RIGHT onto Rte 236 (Little River Tpke) WB
- Continue along Rte 236 (Little River Tpke) for 1.2 mi.
- Take RIGHT exit for the I-495 SB access ramp

## **CHANGEABLE MESSAGE SIGNS\*\*\*\***

PCMS; I-495 SB 1.0 mi. prior to Exit 51 Page 1: I-495 S | CLOSED | AHEAD

Page 2: FOLLOW | DETOUR

DMS 420; DMS 430; DMS 160; DMS 140; DMS 180; DMS

230; DMS 1460; DMS 1470

Page 1: I-495 SOUTH | CLOSED AT EXIT 51 |

**GALLOWS RD** 

Page 2: USE | ALT | ROUTE

MD SIGNS 3302; 3304; 3305

Page 1: I-495 S IN VA | CLOSED | AT EX 51 VA 650

Page 2: USE | ALT | ROUTES

#### **I-495 NORTHBOUND**

# TRAFFIC CONTROL POSTS

Post 1N – Close ramp indicated on map

Post 2N – Close ramp indicated on map

Post 3N – Facilitate left-turn traffic from Rte 236 (Little River Tpke) EB onto Rte 649 (Hummer Rd) NB

Post 4N – Facilitate left-turn traffic from Rte 649 (Hummer Rd) NB onto Rte 650 (Gallows Rd) WB

#### **DETOUR ROUTING INSTRUCTIONS**

- Take Exit 52B to Rte 236 (Little River Tpke) EB
- Continue along Rte 236 (Little River Tpke) for 0.2 mi.
- Turn LEFT onto Rte 649 (Hummer Rd) NB
- Continue along Rte 649 (Hummer Rd) for 1.0 mi.
- Turn LEFT onto Rte 650 (Gallows Rd) WB
- Continue along Rte 650 (Gallows Rd) for 1.0 mi.
- Take RIGHT exit for the I-495 NB access ramp

#### CHANGEABLE MESSAGE SIGNS\*\*\*\*

DMS 1540 at MM 51.29

Page 1: I-495 NORTH | CLOSED AHEAD | FOLLOW DETOUR

DMS 860; DMS 1870; DMS 1210; DMS 890; DMS 1950; DMS 1940; DMS 1900; DMS 1890; DMS 1370; DMS 2150; DMS 3020; DMS 3030; DMS 3050; DMS 3060; DMS 1640 Page 1: I-495 N | CLOSED AT EXIT 52 | ROUTE 236

Page 2: USE | ALT | ROUTE

## **COORDINATING AGENCIES**

McConnell PSTOC	
Virginia State Police - Area Office 45	

Intersection	Operated By	Control Type*	Operation Type**
Rte 650 (Gallows Rd) @ Woodburn Rd	VDOT	Remote	TBC
Rte 650 (Gallows Rd) @ I -495 NB Ramp	VDOT	Remote	TBC
Rte 650 (Gallows Rd) @ Rte 649 (Hummer Dr)	VDOT	Remote	U
Rte 236 (Little River Tpke) @ Rte 649 (Hummer Dr)	VDOT	Remote	TBC

<sup>\*</sup> Control Type: Remote or On-Site

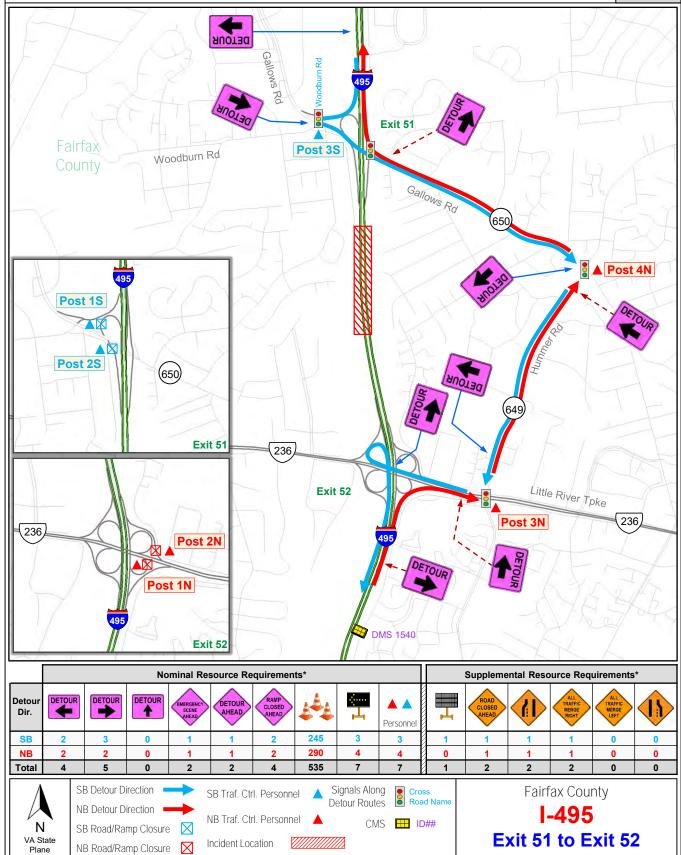
<sup>\*\*</sup> C = Coordinated; U = Uncoordinated; TBC = Time-Base Coordinated







Sheet 2 of 2









# **I-495 NORTHBOUND**

#### TRAFFIC CONTROL POSTS

### TRAFFIC CONTROL POSTS

Post 1S – Close ramp indicated on map

Post 1N – Facilitate thru traffic from I-495 NB off-ramp onto I-495 NB on-ramp

Post 2S – Facilitate left-turn traffic from I-495 SB ramp onto Rte 650 (Gallows Rd) EB

# **DETOUR ROUTING INSTRUCTIONS**

DETOUR ROUTING INSTRUCTIONSTake Exit 51 to Rte 650 (Gallows Rd)

- Take Exit 51 to Rte 650 (Gallows Rd)
- Turn LEFT onto Rte 650 (Gallows Rd) EB
- Continue STRAIGHT for the I-495 NB access ramp
- Continue along Rte 650 (Gallows Rd) for 0.1 mi.
  Take RIGHT exit for the I-495 SB access ramp

# CHANGEABLE MESSAGE SIGNS\*\*\*\*

CHANGEABLE MESSAGE SIGNS\*\*\*\*
PCMS; I-495 SB 1.0 mi. prior to Exit 51

PCMS; I-495 NB 1.0 mi. prior to Exit 51 Page 1: I-495 N | CLOSED | AHEAD

Page 1: I-495 S | CLOSED | AHEAD Page 2: FOLLOW | DETOUR

Page 2: FOLLOW | DETOUR

DMS 420; DMS 430; DMS 160; DMS 140; DMS 180; DMS

DMS 860; DMS 1870; DMS 1210; DMS 890; DMS 1950; DMS 1940; DMS 1900; DMS 1890; DMS 1370; DMS 2150; DMS 3020; DMS 3030; DMS 3050; DMS 3060; DMS 1640;

230; DMS 1460; DMS 1470

DMS 1540

Page 1: I-495 SOUTH | CLOSED AT EXIT 51 |

Page 1: I-495 N | CLOSED AT EXIT 51 | GALLOWS RD

GALLOWS RD

Page 2: USE | ALT | ROUTE

Page 2: USE | ALT | ROUTE

MD SIGNS 3302; 3304; 3305

Page 1: I-495 S IN VA | CLOSED | AT EX 50 US 50

D CHOELALT DOUTES

Page 2: USE | ALT | ROUTES

### COORDINATING AGENCIES

McConnell PSTOC	
Virginia State Police - Area Office 45	

Intersection	Operated By	Control Type*	Operation Type**
Rte 650 (Gallows Rd) @ Woodburn Rd	VDOT	Remote	TBC
Rte 650 (Gallows Rd) @ I-495 NB Ramp	VDOT	Remote	TBC

<sup>\*</sup> Control Type: Remote or On-Site

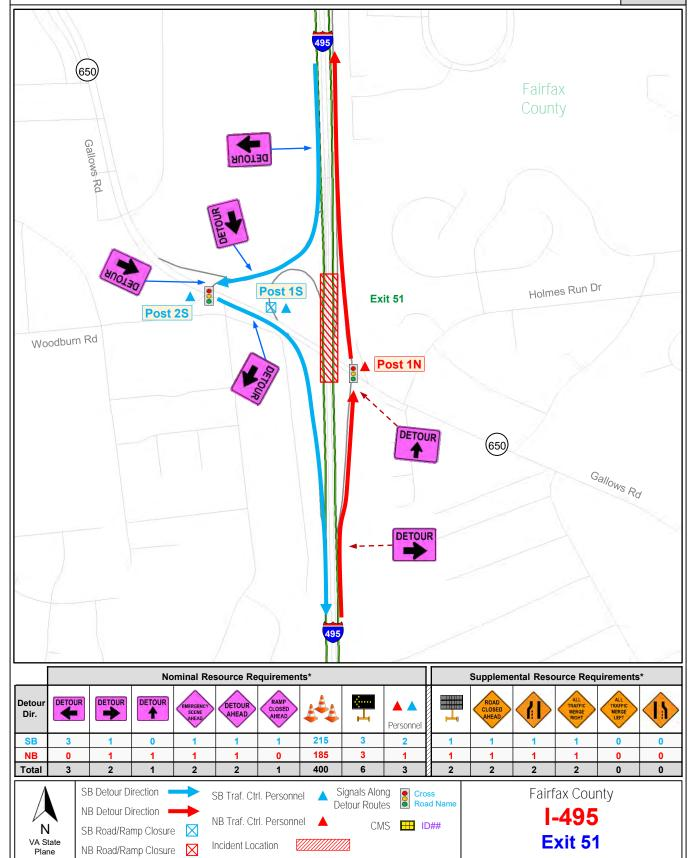






<sup>\*\*</sup> C = Coordinated; U = Uncoordinated; TBC = Time-Base Coordinated

Sheet 2 of 2









# TRAFFIC CONTROL POSTS

Post 1S – Close ramp indicated on map Post 2S – Close ramp indicated on map

Post 3S – Close ramp indicated on map Post 4S – Close ramp indicated on map

Post 5S – Facilitate left-turn from US 50 (Arlington Blvd) WB onto Rte 650 (Gallows Rd) SB

### **DETOUR ROUTING INSTRUCTIONS**

- Take Exit 50A to US 50 (Arlington Blvd) WB
- Continue along US 50 (Arlington Blvd) for 0.1 mi.
- Turn LEFT onto Rte 650 (Gallows Rd) SB
- Continue along Rte 650 (Gallows Rd) for 1.0 mi.
- Take RIGHT exit for the I-495 SB access ramp

## **I-495 NORTHBOUND**

# TRAFFIC CONTROL POSTS

Post 1N – Close ramp indicated on map

Post 2N – Facilitate left-turn traffic from I-495 NB ramp onto Rte 650 (Gallows Rd) NB

#### **DETOUR ROUTING INSTRUCTIONS\*\*\***

- Take Exit 51 to Rte 650 (Gallows Rd)
- Turn LEFT onto Rte 650 (Gallows Rd) NB
- Continue along Rte 650 (Gallows Rd) for 1.0 mi.
- Turn RIGHT onto US 50 (Arlington Blvd) EB
- Continue along US 50 (Arlington Blvd) for 0.5 mi.

Take RIGHT exit for the I-495 NB access ramp

### \*\*\*DETOUR TRAFFIC USE C/D LANES IF POSSIBLE

#### CHANGEABLE MESSAGE SIGNS\*\*\*\*

PCMS; I-495 SB 1.0 mi. prior to Exit 50 Page 1: I-495 S | CLOSED | AHEAD Page 2: FOLLOW | DETOUR

Tage 2. TOLLOW | DETOOL

DMS 420; DMS 430; DMS 160; DMS 140; DMS 180; DMS

230; DMS 1460; DMS 1470

Page 1: I-495 SOUTH | CLOSED | AT EXIT 50 US 50

Page 2: USE | ALT | ROUTE

MD SIGNS 3302; 3304; 3305

Page 1: I-495 S IN VA | CLOSED | AT EX 50 US 50

Page 2: USE | ALT | ROUTES

# CHANGEABLE MESSAGE SIGNS\*\*\*\*

PCMS; I-495 NB 1.0 mi. prior to Exit 51 Page 1: I-495 N | CLOSED | AHEAD

Page 2: FOLLOW | DETOUR

DMS 860; DMS 1870; DMS 1210; DMS 890; DMS 1950; DMS 1940; DMS 1900; DMS 1890; DMS 1370; DMS 2150; DMS 3020; DMS 3030; DMS 3050; DMS 3060; DMS 1640; DMS 1540

Page 1: I-495 N | CLOSED AT EXIT 51 | GALLOWS RD

Page 2: USE | ALT | ROUTE

### **COORDINATING AGENCIES**

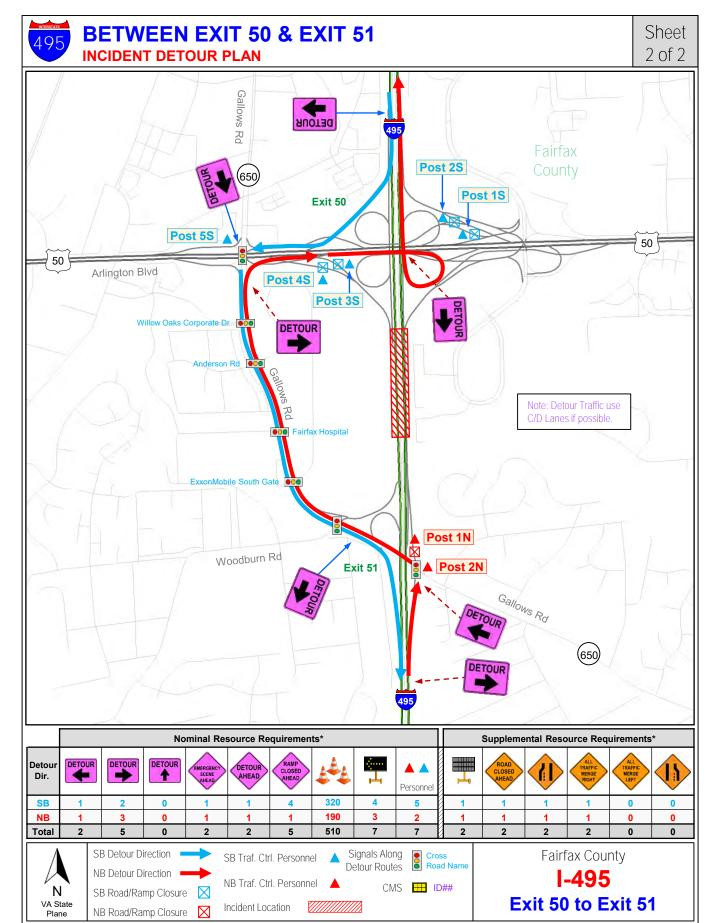
McConnell PSTOC	
Virginia State Police - Area Office 45	

Intersection	Operated By	Control Type*	Operation Type**
Rte 650 (Gallows Rd) @ US 50 (Arlington Blvd)	VDOT	Remote	TBC
Rte 650 (Gallows Rd) @ Willow Oaks Corporate Dr	VDOT	Remote	TBC
Rte 650 (Gallows Rd) @ Anderson Rd	VDOT	Remote	TBC
Rte 650 (Gallows Rd) @ Fairfax Hospital	VDOT	Remote	TBC
Rte 650 (Gallows Rd) @ ExxonMobil South Entrance	VDOT	Remote	TBC
Rte 650 (Gallows Rd) @ Woodburn Rd	VDOT	Remote	TBC
Rte 650 (Gallows Rd) @ I-495 NB Ramp	VDOT	Remote	TBC















# **I-495 NORTHBOUND**

#### TRAFFIC CONTROL POSTS

Post 1S – Close ramp indicated on map

Post 2S - Close ramp indicated on map

Post 3S - Facilitate left-turn from US 50 (Arlington Blvd) WB onto I-495 SB ramp

#### **DETOUR ROUTING INSTRUCTIONS\*\*\***

- Take Exit 50A to US 50 (Arlington Blvd) WB
- Continue along US 50 (Arlington Blvd) for 0.1 mi.
- Turn LEFT onto Rte 650 (Gallows Rd) SB
- Continue along Rte 650 (Gallows Rd) for 0.1 mi.
- Take RIGHT exit for the I-495 SB access ramp

#### \*\*\*DETOUR TRAFFIC USE C/D LANES IF POSSIBLE

#### CHANGEABLE MESSAGE SIGNS\*\*\*\*

PCMS; I-495 SB 1.0 mi. prior to Exit 50 Page 1: I-495 S | CLOSED | AHEAD

Page 2: FOLLOW | DETOUR

DMS 420; DMS 430; DMS 160; DMS 140; DMS 180; DMS

230; DMS 1460; DMS 1470

Page 1: I-495 SOUTH | CLOSED | AT EXIT 50 US 50

Page 2: USE | ALT | ROUTE

MD SIGNS 3302: 3304: 3305

Page 1: I-495 S IN VA | CLOSED | AT EX 50 US 50

Page 2: USE | ALT | ROUTES

# TRAFFIC CONTROL POSTS

Post 1N – Close ramp indicated on map

Post 2N - Facilitate left-turn traffic from US 50 (Arlington Blvd) EB to I-495 NB ramp

#### **DETOUR ROUTING INSTRUCTIONS\*\*\***

- Take Exit 50 to US 50 (Arlington Blvd) EB
- Keep RIGHT then merge LEFT toward Fairview Park Dr NB
- Take immediate LEFT for the I-495 NB access ramp

#### \*\*\*DETOUR TRAFFIC USE C/D LANES IF POSSIBLE

#### CHANGEABLE MESSAGE SIGNS\*\*\*\*

PCMS; I-495 NB 1.0 mi. prior to Exit 50 Page 1: I-495 N | CLOSED | AHEAD

Page 2: FOLLOW | DETOUR

PCMS; I-495 NB 2.0 mi. prior to Exit 51 Page 1: I-495 N | CLOSED | AT EX 50

Page 2: USE | ALT | ROUTE

DMS 860; DMS 1870; DMS 1210; DMS 890; DMS 1950; DMS 1940; DMS 1900; DMS 1890; DMS 1370; DMS 2150; DMS 3020; DMS 3030; DMS 3050; DMS 3060; DMS 1640;

DMS 1540

Page 1: I-495 N | CLOSED AT EXIT 50 US 50

Page 2: USE | ALT | ROUTE

## **COORDINATING AGENCIES**

McConnell PSTOC	
Virginia State Police - Area Office 45	

Intersection	Operated By	Control Type*	Operation Type**
US 50 (Arlington Blvd) @ Fairview Park Dr	VDOT	Remote	
US 50 (Arlington Blvd) @ Rte 650 (Gallows Rd)	VDOT	Remote	TBC

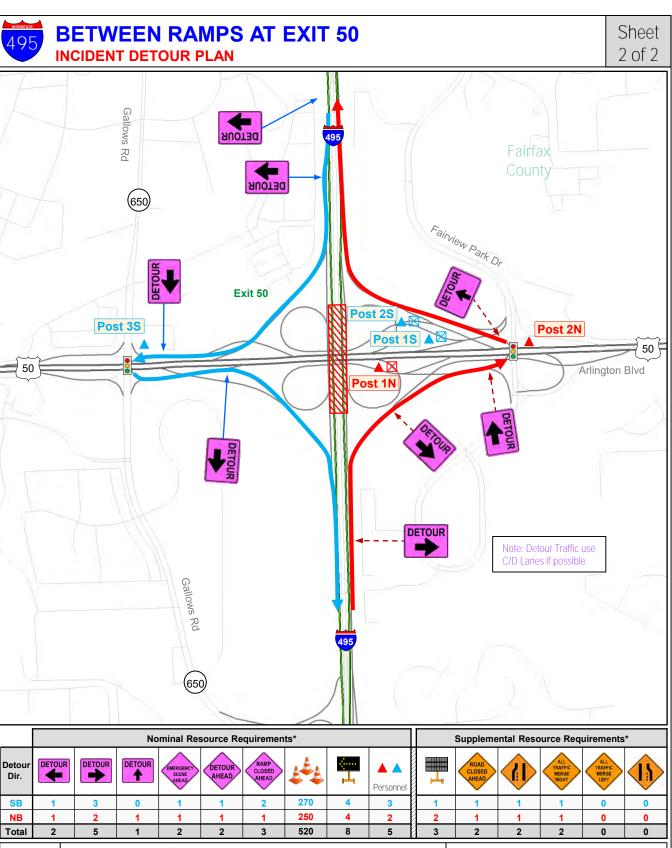
<sup>\*</sup> Control Type: Remote or On-Site







<sup>\*\*</sup> C = Coordinated; U = Uncoordinated; TBC = Time-Base Coordinated





SB Detour Direction

NB Detour Direction

SB Road/Ramp Closure

NB Road/Ramp Closure

SB Traf. Ctrl. Personnel

NB Traf. Ctrl. Personnel

Incident Location



CMS



<u>₩</u> ID##

Fairfax County

I-495 Exit 50









# TRAFFIC CONTROL POSTS

Post 1S - Close ramp indicated on map

Post 2S - Close ramp indicated on map

Post 3S - Close ramp indicated on map

Post 4S – Close ramp indicated on map

Post 5S – Facilitate left-turn traffic from Rte 7 (Leesburg Pk)
NB onto Rte 650 (Gallows Rd) SB

Post 6S – Facilitate left-turn traffic from Rte 650 (Gallows Rd) SB onto US 50 (Arlington Blvd) EB

Post 7S – Facilitate left-turn traffic from I-66 EB ramp onto Rte 7 (Leesburg Pk) NB

### DETOUR ROUTING INSTRUCTIONS (I-495 SB)\*\*\*

- Take Exit 47A to Rte 7 (Leesburg Pk) WB
- Continue along Rte 7 (Leesburg Pk) for 0.5 mi.
- Turn LEFT onto Rte 650 (Gallows Rd) SB
- Continue along Rte 650 (Gallows Rd) for 3.7 mi.
- Turn LEFT onto US 50 (Arlington Blvd) EB
- Continue along US 50 (Arlington Blvd) for 0.1 mi.
- Take RIGHT exit for the I-495 SB access ramp

# **DETOUR ROUTING INSTRUCTIONS (I-66 EB)\*\*\***

- Take Exit 66 to Rte 7 (Leesburg Pk)
- Turn LEFT onto Rte 7 (Leesburg Pk) NB
- Continue along Rte 7 (Leesburg Pk) for 2.1 mi.
- Turn LEFT onto Rte 650 (Gallows Rd) SB
- Continue along Rte 650 (Gallows Rd) for 3.7 mi.
- Turn LEFT onto US 50 (Arlington Blvd) EB
- Continue along US 50 (Arlington Blvd) for 0.1 mi.
- Take RIGHT exit for the I-495 SB access ramp

# **DETOUR ROUTING INSTRUCTIONS (I-66 WB)\*\*\***

- Take Exit 66B to Rte 7 (Leesburg Pk) WB
- Continue along Rte 7 (Leesburg Pk) for 2.1 mi.
- Turn LEFT onto Rte 650 (Gallows Rd) SB
- Continue along Rte 650 (Gallows Rd) for 3.7 mi.
- Turn LEFT onto US 50 (Arlington Blvd) EB
- Continue along US 50 (Arlington Blvd) for 0.1 mi.
- Take RIGHT exit for the I-495 SB access ramp

\*\*\*DETOURS OCCUR SIMULTANEOUSLY

### **I-495 NORTHBOUND**

TRAFFIC CONTROL POSTS

Post 1N – Close ramp indicated on map

Post 2N – Close ramp indicated on map

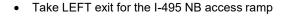
Post 3N – Close ramp indicated on map

Post 4N – Close ramp indicated on map

Post 5N – Facilitate left-turn traffic from Rte 7 (Leesburg Pk) SB onto I-495 NB ramp

### **DETOUR ROUTING INSTRUCTIONS**

- Take Exit 50A to US 50 (Arlington Blvd) WB
- Continue along US 50 (Arlington Blvd) for 0.1 mi.
- Turn RIGHT onto Rte 650 (Gallows Rd) NB
- Continue along Rte 650 (Gallows Rd) for 3.7 mi.
- Turn RIGHT onto Rte 7 (Leesburg Pk) EB
- Continue along Rte 7 (Leesburg Pk) for 0.7 mi.











#### **I-495 SOUTHBOUND I-495 NORTHBOUND CHANGEABLE MESSAGE SIGNS\*\*\*\*** CHANGEABLE MESSAGE SIGNS\*\*\*\* PCMS; I-495 SB 1.0 mi. prior to Exit 47 PCMS; I-495 NB 1.0 mi. prior to Exit 50 Page 1: I-495 S | CLOSED | AHEAD Page 1: I-495 N | CLOSED | AHEAD Page 2: FOLLOW | DETOUR Page 2: FOLLOW | DETOUR PCMS; I-495 SB 3.0 mi. prior to Exit 47 PCMS; I-495 NB 3.0 mi. prior to Exit 50 Page 1: I-495 S | CLOSED | AT EX 47 Page 1: I-495 N | CLOSED | AT EX 50 Page 2: USE | ALT | ROUTE Page 2: USE | ALT | ROUTE DMS 230; DMS 280 PCMS; US 50 (Arlington Blvd) WB 1.0 mi. prior to I-495 Page 1: I-495 SOUTH | CLOSED AHEAD | FOLLOW Page 1: I-495 N | CLOSED | AHEAD Page 2: FOLLOW | DETOUR **DETOUR** PCMS; US 50 (Arlington Blvd) WB 3.0 mi. prior to I-495 PCMS; I-66 WB 1.0 mi. prior to Exit 66 Page 1: I-495 S | CLOSED | AHEAD Page 1: I-495 N | CLOSED | AHEAD Page 2: FOLLOW | DETOUR Page 2: USE | ALT | ROUTE PCMS; I-66 WB 3.0 mi. prior to Exit 66 Page 1: I-495 S | CLOSED | AT EX64A Page 2: USE | ALT | ROUTE DMS 420; DMS 430; DMS 160; DMS 140; DMS 180 Page 1: I-495 SOUTH | CLOSED | SOUTH OF I-66 Page 2: USE | ALT | ROUTES MD SIGNS 3302; 3304; 3305

### **COORDINATING AGENCIES**

Page 2: USE | ALT | ROUTES

Page 1: I-495 S IN VA | CLOSED | AT EX 47 VA 7

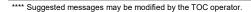
McConnell PSTOC	
Virginia State Police - Area Office 45	











Intersection	Operated By	Control Type*	Operation Type**
Rte 7 (Leesburg Pk) @ Idylwood Rd	VDOT	Remote	TBC
Rte 7 (Leesburg Pk) @ Pimmit Dr	VDOT	Remote	TBC
Rte 7 (Leesburg Pk) @ Patterson Rd	VDOT	Remote	TBC
Rte 7 (Leesburg Pk) @ George Marshall Dr	VDOT	Remote	TBC
Rte 7 (Leesburg Pk) @ Lisle Ave	VDOT	Remote	TBC
Rte 7 (Leesburg Pk) @ I-495 NB Ramp	VDOT	Remote	TBC
Rte 7 (Leesburg Pk) @ Old Gallows Rd	VDOT	Remote	TBC
Rte 7 (Leesburg Pk) @ Fashion Blvd	VDOT	Remote	TBC
Rte 7 (Leesburg Pk) @ Rte 650 (Gallows Rd)	VDOT	Remote	TBC
Rte 650 (Gallows Rd) @ Boone Blvd	VDOT	Remote	
Rte 650 (Gallows Rd) @ Aline Rd	VDOT	Remote	
Rte 650 (Gallows Rd) @ Gallows Branch Rd	VDOT	Remote	
Rte 650 (Gallows Rd) @ Merry Oaks Ln	VDOT	Remote	
Rte 650 (Gallows Rd) @ Dunn Loring Fire House	VDOT	Remote	
Rte 650 (Gallows Rd) @ Wolf Trap Rd	VDOT	Remote	
Rte 650 (Gallows Rd) @ Oak St	VDOT	Remote	
Rte 650 (Gallows Rd) @ Railroad St	VDOT	Remote	
Rte 650 (Gallows Rd) @ Rte 695 (Idylwood Rd)	VDOT	Remote	
Rte 650 (Gallows Rd) @ Washington & Old Dominion Bike Trails	VDOT	Remote	
Rte 650 (Gallows Rd) @ Cedar Ln	VDOT	Remote	
Rte 650 (Gallows Rd) @ Cottage St	VDOT	Remote	
Rte 650 (Gallows Rd) @ Belleforest Dr	VDOT	Remote	
Rte 650 (Gallows Rd) @ Prosperity Ave	VDOT	Remote	
Rte 650 (Gallows Rd) @ Prescott Dr	VDOT	Remote	
Rte 650 (Gallows Rd) @ Providence Forest Dr	VDOT	Remote	
Rte 650 (Gallows Rd) @ US 29 (Lee Hwy)	VDOT	Remote	TBC
Rte 650 (Gallows Rd) @ Porter Rd	VDOT	Remote	
Rte 650 (Gallows Rd) @ Verizon	VDOT	Remote	
Rte 650 (Gallows Rd) @ Gatehouse Rd	VDOT	Remote	
Rte 650 (Gallows Rd) @ Yorktowne Shopping Center	VDOT	Remote	
Rte 650 (Gallows Rd) @ US 50 (Arlington Blvd)	VDOT	Remote	TBC

<sup>\*</sup> Control Type: Remote or On-Site

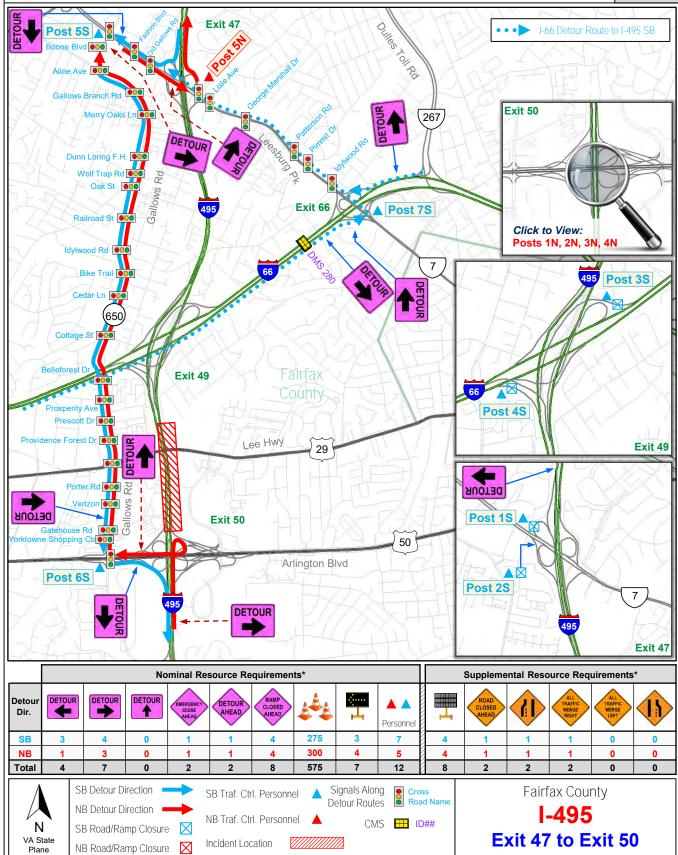






<sup>\*\*</sup> C = Coordinated; U = Uncoordinated; TBC = Time-Base Coordinated

Sheet 4 of 5

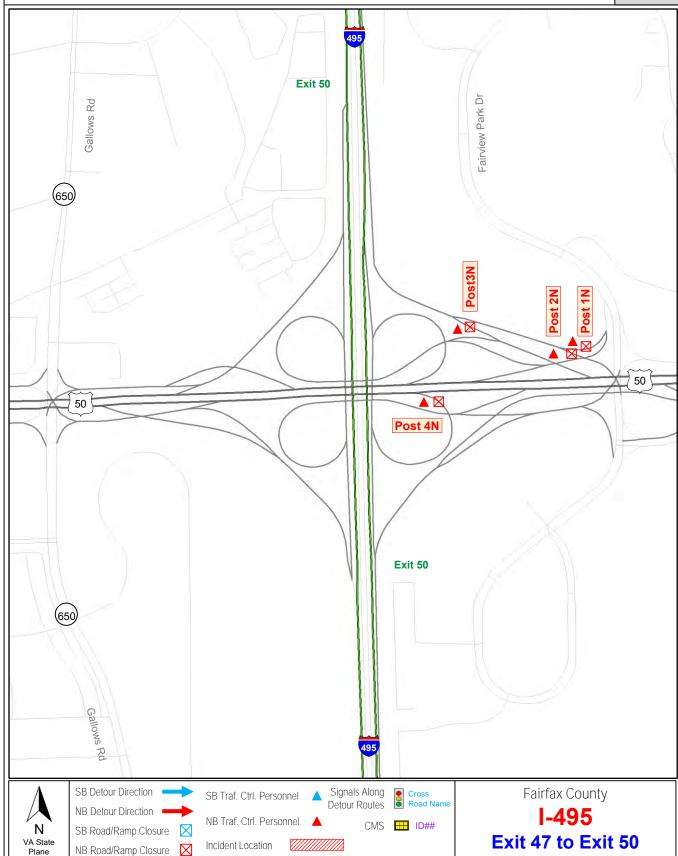








Sheet 5 of 5









# TRAFFIC CONTROL POSTS

Post 1S - Close ramp indicated on map Post 2S - Close ramp indicated on map Post 3S - Close ramp indicated on map

Post 4S – Facilitate left-turn traffic from Rte 7 (Leesburg Pk) NB onto Rte 650 (Gallows Rd) SB

Post 5S - Facilitate left-turn traffic from Rte 650 (Gallows Rd) SB onto US 50 (Arlington Blvd) EB

# **I-495 NORTHBOUND**

TRAFFIC CONTROL POSTS

Post 1N – Close ramp indicated on map

Post 2N - Close ramp indicated on map

Post 3N - Close ramp indicated on map

Post 4N - Close ramp indicated on map Post 5N - Close ramp indicated on map

Post 6N - Close ramp indicated on map

Post 7N – Facilitate left-turn traffic from I-66 EB ramp onto Rte 7 (Leesburg Pk) SB

Post 8N – Facilitate left-turn traffic from Rte 7 (Leesburg Pk) SB onto I-495 NB ramp

## **DETOUR ROUTING INSTRUCTIONS**

- Take Exit 47A to Rte 7 (Leesburg Pk) WB
- Continue along Rte 7 (Leesburg Pk) for 0.5 mi.
- Turn LEFT onto Rte 650 (Gallows Rd) SB
- Continue along Rte 650 (Gallows Rd) for 3.7 mi.
- Turn LEFT onto US 50 (Arlington Blvd) EB
- Continue along US 50 (Arlington Blvd) for 0.1 mi.
- Take RIGHT exit for the I-495 SB access ramp

### DETOUR ROUTING INSTRUCTIONS (I-495 NB)\*\*\*

- Take Exit 50A to US 50 (Arlington Blvd) EB
- Continue along US 50 (Arlington Blvd) for 0.1 mi.
- Turn RIGHT onto Rte 650 (Gallows Rd) NB
- Continue along Rte 650 (Gallows Rd) for 3.7 mi.
- Turn RIGHT onto Rte 7 (Leesburg Pk) EB
- Continue along Rte 7 (Leesburg Pk) for 0.7 mi.
- Take LEFT exit for the I-495 NB access ramp

# DETOUR ROUTING INSTRUCTIONS (I-66 EB)\*\*\*

- Take Exit 66 to Rte 7 (Leesburg Pk)
- Turn LEFT onto Rte 7 (Leesburg Pk) NB
- Continue along Rte 7 (Leesburg Pk) for 2.0 mi.
- Take RIGHT exit for the I-495 NB access ramp

### \*\*\*DETOURS OCCUR SIMULTANEOUSLY

# CHANGEABLE MESSAGE SIGNS\*\*\*\*

PCMS; I-495 SB 1.0 mi. prior to Exit 47 Page 1: I-495 S | CLOSED | AHEAD Page 2: FOLLOW | DETOUR

PCMS; I-495 SB 3.0 mi. prior to Exit 47 Page 1: I-495 S | CLOSED | AT EX 47

Page 2: USE | ALT | ROUTE

MD SIGNS 3302; 3304; 3305

Page 1: I-495 S IN VA | CLOSED | AT EX 47 VA 7

Page 2: USE | ALT | ROUTES

# CHANGEABLE MESSAGE SIGNS\*\*\*\*

PCMS; I-495 NB 1.0 mi. prior to Exit 51 Page 1: I-495 N | CLOSED | AHEAD Page 2: FOLLOW | DETOUR

PCMS; US 50 (Arlington Blvd) WB 1.0 mi. prior to I-495

Page 1: I-495 N | CLOSED | AHEAD Page 2: FOLLOW | DETOUR

PCMS; US 50 (Arlington Blvd) WB 3.0 mi. prior to I-495

Page 1: I-495 N | CLOSED | AHEAD

Page 2: USE | ALT | ROUTE

DMS 860; DMS 1870; DMS 1210; DMS 890; DMS 1950; DMS 1940; DMS 1900; DMS 1890; DMS 1370; DMS 2150; DMS 3020; DMS 3030; DMS 3050; DMS 3060; DMS 1640;

DMS 1540

Page 1: I-495 N | CLOSED AT EXIT 50 US 50

Page 2: USE | ALT | ROUTE









# **COORDINATING AGENCIES**

McConnell PSTOC	
Virginia State Police - Area Office 45	

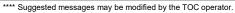
Intersection	Operated By	Control Type*	Operation Type**
Rte 7 (Leesburg Pk) @ Idylwood Rd	VDOT	Remote	TBC
Rte 7 (Leesburg Pk) @ Pimmit Dr	VDOT	Remote	TBC
Rte 7 (Leesburg Pk) @ Patterson Rd	VDOT	Remote	TBC
Rte 7 (Leesburg Pk) @ George Marshall Dr	VDOT	Remote	TBC
Rte 7 (Leesburg Pk) @ Lisle Ave	VDOT	Remote	TBC
Rte 7 (Leesburg Pk) @ I-495 NB Ramp	VDOT	Remote	TBC
Rte 7 (Leesburg Pk) @ Old Gallows Rd	VDOT	Remote	TBC
Rte 7 (Leesburg Pk) @ Fashion Blvd	VDOT	Remote	TBC
Rte 7 (Leesburg Pk) @ Rte 650 (Gallows Rd)	VDOT	Remote	TBC
Rte 650 (Gallows Rd) @ Boone Blvd	VDOT	Remote	
Rte 650 (Gallows Rd) @ Aline Rd	VDOT	Remote	
Rte 650 (Gallows Rd) @ Gallows Branch Rd	VDOT	Remote	
Rte 650 (Gallows Rd) @ Merry Oaks Ln	VDOT	Remote	
Rte 650 (Gallows Rd) @ Dunn Loring Fire House	VDOT	Remote	
Rte 650 (Gallows Rd) @ Wolf Trap Rd	VDOT	Remote	
Rte 650 (Gallows Rd) @ Oak St	VDOT	Remote	
Rte 650 (Gallows Rd) @ Railroad St	VDOT	Remote	
Rte 650 (Gallows Rd) @ Rte 695 (Idylwood Rd)	VDOT	Remote	
Rte 650 (Gallows Rd) @ Washington & Old Dominion Bike Trails	VDOT	Remote	
Rte 650 (Gallows Rd) @ Cedar Ln	VDOT	Remote	
Rte 650 (Gallows Rd) @ Cottage St	VDOT	Remote	
Rte 650 (Gallows Rd) @ Belleforest Dr	VDOT	Remote	
Rte 650 (Gallows Rd) @ Prosperity Ave	VDOT	Remote	
Rte 650 (Gallows Rd) @ Prescott Dr	VDOT	Remote	
Rte 650 (Gallows Rd) @ Providence Forest Dr	VDOT	Remote	
Rte 650 (Gallows Rd) @ US 29 (Lee Hwy)	VDOT	Remote	TBC
Rte 650 (Gallows Rd) @ Porter Rd	VDOT	Remote	
Rte 650 (Gallows Rd) @ Verizon	VDOT	Remote	
Rte 650 (Gallows Rd) @ Gatehouse Rd	VDOT	Remote	
Rte 650 (Gallows Rd) @ Yorktowne Shopping Center	VDOT	Remote	
Rte 650 (Gallows Rd) @ US 50 (Arlington Blvd)	VDOT	Remote	TBC

<sup>\*</sup> Control Type: Remote or On-Site



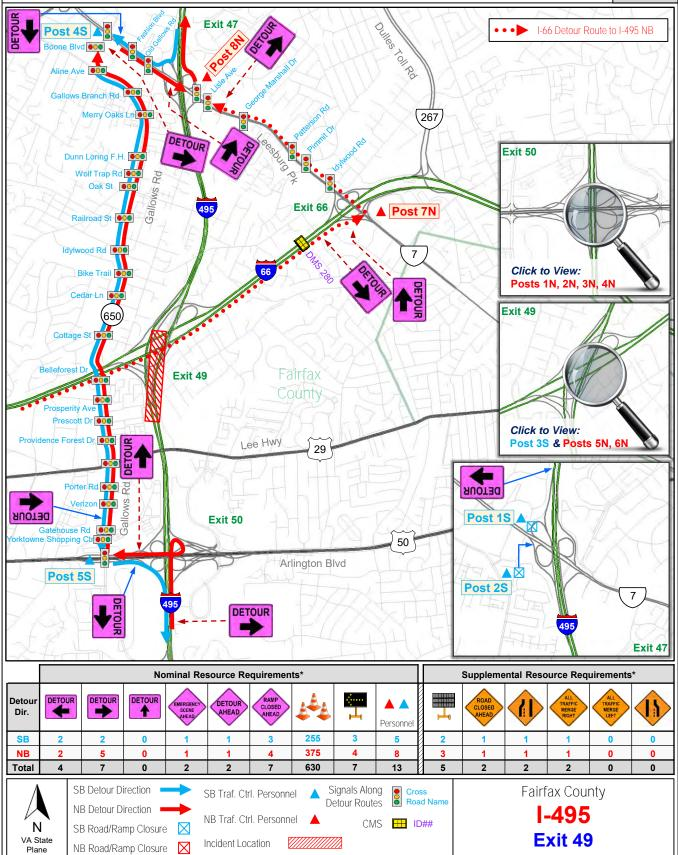






<sup>\*\*</sup> C = Coordinated; U = Uncoordinated; TBC = Time-Base Coordinated

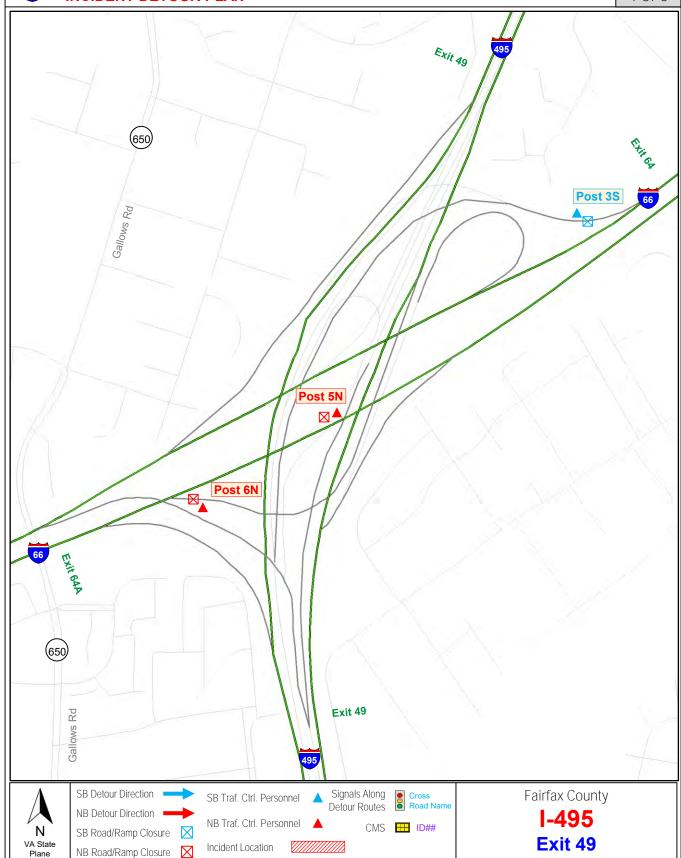
Sheet 3 of 5









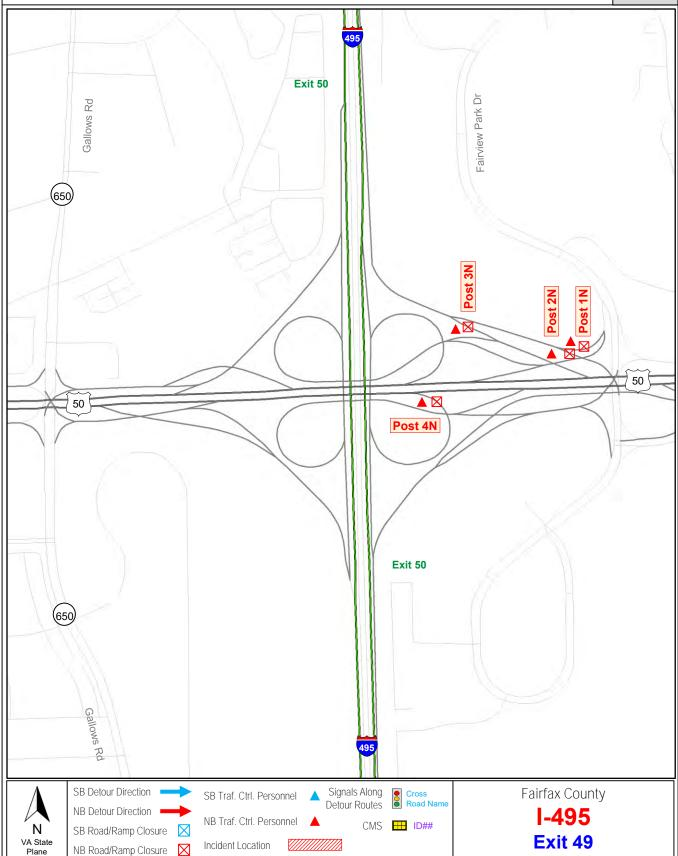








Sheet 5 of 5









# TRAFFIC CONTROL POSTS

Post 1S – Close ramp indicated on map Post 2S – Close ramp indicated on map

Post 3S – Close ramp indicated on map

### DETOUR ROUTING INSTRUCTIONS (I-495 SB)

- Take Exit 47 to Rte 7 (Leesburg Pk) EB
- Continue along Rte 7 (Leesburg Pk) for 1.3 mi.
- Take RIGHT exit for I-66 WB
- Continue along I-66 for 0.8 mi.
- Take Exit 66 to I-495 SB towards Richmond

### CHANGEABLE MESSAGE SIGNS\*\*\*\*

DMS 1470: I-495 SB at MM 47.8

Page 1: I-495 SOUTH | CLOSED AHEAD | FOLLOW

DETOUR

DMS 1460

Page 1: I-495 SOUTH | CLOSED AT EXIT 47 | USE ALT

ROUTE

PCMS-SB; I-66 WB 0.5 mi. prior to Exit 49

Page 1: I-495 S | TAKE | EXIT 47

MD SIGNS

3302; 3304; 3305

Page 1: I-495 S IN VA | CLOSED | AT EX 7 VA 7

Page 2: USE | ALT | ROUTES

### **I-495 NORTHBOUND**

TRAFFIC CONTROL POSTS

Post 1N - Close ramp indicated on map

Post 2N – Facilitate left-turn traffic from I-66 EB ramp onto Rte 7 (Leesburg Pk) EB

### DETOUR ROUTING INSTRUCTIONS (I-495 NB)\*\*\*

- Take Exit 49B to I-66 EB
- Continue along I-66 for 1.2 mi.
- Take Exit 66 to Rte 7 (Leesburg Pk)
- · Keep LEFT at the fork
- Turn LEFT onto Rte 7 (Leesburg Pk) WB
- Continue along Rte 7 (Leesburg Pk) for 1.4 mi.
- Take RIGHT exit for the I-495 NB access ramp

# DETOUR ROUTING INSTRUCTIONS (I-66 EB)\*\*\*

- Take Exit 66 to Rte 7 (Leesburg Pk) WB
- · Keep LEFT at the fork
- Turn LEFT onto Rte 7 (Leesburg Pk) WB
- Continue along Rte 7 (Leesburg Pk) for 1.4 mi.
- Take RIGHT exit for the I-495 NB access ramp

## \*\*\*DETOURS OCCUR SIMULTANEOUSLY

### CHANGEABLE MESSAGE SIGNS\*\*\*\*

PCMS; I-495 NB 1.0 mi. prior to Exit 49

Page 1: I-495 N | CLOSED | AHEAD

Page 2: FOLLOW | DETOUR

DMS 1540; I-495 NB at MM 53.4

Page 1: I-495 NORTH | CLOSED AT EXIT 49 | USE ALT

ROUTE

DMS 230; I-66 EB at MM 63.9

Page 1: I-495 NORTH | CLOSED AHEAD | FOLLOW

DETOUR

DMS TBD7: DMS 180: DMS 160

Page 1: I-495 NORTH | CLOSED AT EXIT 64 | USE ALT

ROUTE

430; DMS 420; DMS 140; DMS 80

Page 1: I-495 NORTH | CLOSED NORTH OF I-66

Page 2: USE | ALT | ROUTE

DMS 860; DMS 1870; DMS 1210; DMS 890; DMS 1950; DMS 1940; DMS 1900; DMS 1890; DMS 1370; DMS 2150; DMS 3020; DMS 3030; DMS 1640; DMS 1540; DMS 430;

DMS 420; DMS 140; DMS 80

Page 1: I-495 NORTH | CLOSED AT EXIT 49 I-66

Page 2: USE | ALT | ROUTE









# **COORDINATING AGENCIES**

McConnell PSTOC	
Virginia State Police - Area Office 45	

Intersection	Operated By	Control Type*	Operation Type**
I-66 EB off-ramp @ Rte 7 (Leesburg Pk)	VDOT	Remote	TBC
Rte 7 (Leesburg Pk) @ Idylwood Rd	VDOT	Remote	TBC
Rte 7 (Leesburg Pk) @ Pimmit Dr	VDOT	Remote	TBC
Rte 7 (Leesburg Pk) @ Patterson Rd	VDOT	Remote	TBC
Rte 7 (Leesburg Pk) @ George C Marshall Dr	VDOT	Remote	TBC
Rte 7 (Leesburg Pk) @ Ramada Rd	VDOT	Remote	TBC

<sup>\*</sup> Control Type: Remote or On-Site

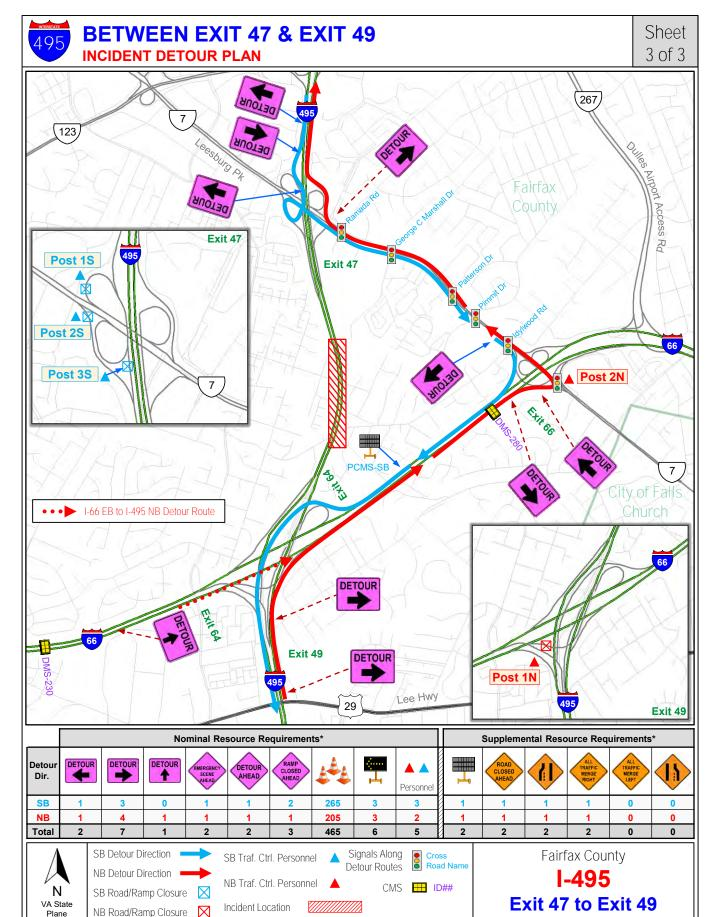








<sup>\*\*</sup> C = Coordinated; U = Uncoordinated; TBC = Time-Base Coordinated





Plane







# TRAFFIC CONTROL POSTS

Post 1S – Close ramp indicated on map

Post 2S – Close ramp indicated on map

Post 3S - Close ramp indicated on map

Post 4S - Close ramp indicated on map

Post 5S - Close ramp indicated on map

Post 6S – Facilitate left-turn traffic from International Dr NB onto Westpark Dr WB

Post 7S – Facilitate left-turn traffic from Westpark Dr WB onto Rte 7 (Leesburg Pk) EB

### **DETOUR ROUTING INSTRUCTIONS\*\*\***

- Take Exit 46 to Rte 123 (Chain Bridge Rd) WB
- Continue along Rte 123 (Chain Bridge Rd) for 0.4 mi.
- Turn RIGHT onto International Dr NB
- Continue along International Dr for 0.6 mi.
- Turn LEFT onto Westpark Dr WB
- Continue along Westpark Dr for 0.3 mi.
- Turn LEFT onto Rte 7 (Leesburg Pk) EB
- Continue along Rte 7 (Leesburg Pk) for 1.2 mi.
- Take RIGHT exit for the I-495 SB access ramp

### \*\*\*DETOUR TRAFFIC USE C/D LANES IF POSSIBLE

### **I-495 NORTHBOUND**

TRAFFIC CONTROL POSTS

Post 1N – Close ramp indicated on map

Post 2N – Facilitate left-turn traffic from I-66 EB ramp onto Rte 7 (Leesburg Pk) WB

### DETOUR ROUTING INSTRUCTIONS\*\*\* \*\*\*

- Take Exit 49B to I-66 EB
- Continue along I-66 for 1.2 mi.
- Take Exit 66 to Rte 7 (Leesburg Pk)
- · Keep LEFT at the fork
- Turn LEFT onto Rte 7 (Leesburg Pk) WB
- Continue along Rte 7 (Leesburg Pk) for 1.4 mi.
- Take RIGHT exit for the I-495 NB access ramp

#### \*\*\*DETOUR TRAFFIC USE C/D LANES IF POSSIBLE

### DETOUR ROUTING INSTRUCTIONS (I-66 EB)\*\*\*

- Take Exit 66 to Rte 7 (Leesburg Pk) WB
- Keep LEFT at the fork
- Turn LEFT onto Rte 7 (Leesburk Pk) WB
- Continue along Rte 7 (Leesburg Pk) for 1.4 mi.
- Take RIGHT exit for the I-495 NB access ramp

\*\*\*DETOURS OCCUR SIMULTANEOUSLY









# CHANGEABLE MESSAGE SIGNS\*\*\*\*

DMS 1470; I-495 SB at MM 47.8

Page 1: I-495 SOUTH | CLOSED AHEAD | FOLLOW

**DETOUR** 

DMS 1460

Page 1: I-495 SOUTH | CLOSED AT EXIT 46 | USE ALT

ROUTE

MD SIGNS

3302; 3304; 3305

Page 1: I-495 S IN VA | CLOSED | AT EX 46 VA 123

Page 2: USE | ALT | ROUTES

### **I-495 NORTHBOUND**

CHANGEABLE MESSAGE SIGNS\*\*\*\*

PCMS; I-495 NB 1.0 mi. prior to Exit 49

Page 1: I-495 N | CLOSED | AHEAD

Page 2: FOLLOW | DETOUR

DMS 1540; I-495 NB at MM 53.4

Page 1: I-495 NORTH | CLOSED AT EXIT 49 | USE ALT

ROUTE

DMS 230; I-66 EB at MM 63.9

Page 1: I-495 NORTH | CLOSED AHEAD | FOLLOW

**DETOUR** 

DMS TBD7; DMS 180; DMS 160

Page 1: I-495 NORTH | CLOSED AT EXIT 64 | USE ALT

ROUTE

DMS 430; DMS 420; DMS 140; DMS 80

Page 1: I-495 NORTH | CLOSED NORTH OF I-66

Page 2: USE | ALT | ROUTE

860, 1870, 1210, 890, 1950, 1940, 1900, 1890, 1370, 2150,

3020, 3030, 1640, 1540

Page 1: I-495 NORTH | CLOSED AT EXIT 49 I-66


Page 2: USE | ALT | ROUTE











# **COORDINATING AGENCIES**

McConnell PSTOC	
Virginia State Police - Area Office 45	

Intersection	Operated By	Control Type*	Operation Type**
I-66 EB off-ramp @ Rte 7 (Leesburg Pk)	VDOT	Remote	TBC
Rte 7 (Leesburg Pk) @ Idylwood Rd	VDOT	Remote	TBC
Rte 7 (Leesburg Pk) @ Pimmit Dr	VDOT	Remote	TBC
Rte 7 (Leesburg Pk) @ Patterson Rd	VDOT	Remote	TBC
Rte 7 (Leesburg Pk) @ George C Marshall Dr	VDOT	Remote	TBC
Rte 7 (Leesburg Pk) @ Ramada Rd	VDOT	Remote	TBC
Rte 7 (Leesburg Pk) @ Mervis Way	VDOT	Remote	
Rte 7 (Leesburg Pk) @ Fashion Blvd	VDOT	Remote	
Rte 7 (Leesburg Pk) @ Gallows Rd	VDOT	Remote	
Rte 7 (Leesburg Pk) @ Rte 123 Chain Bridge Rd EB off-ramp	VDOT	Remote	
Rte 7 (Leesburg Pk) @ Gosnell Rd	VDOT	Remote	
Westpark Dr @ Greensboro Dr			
Westpark Dr @ International Dr			
International Dr @ Tysons Blvd			
International Dr @ Greensboro Dr			
Rte 123 (Chain Bridge Rd) @ International Dr	VDOT	Remote	
Rte 123 (Chain Bridge Rd) @ Tysons Blvd	VDOT	Remote	

<sup>\*</sup> Control Type: Remote or On-Site



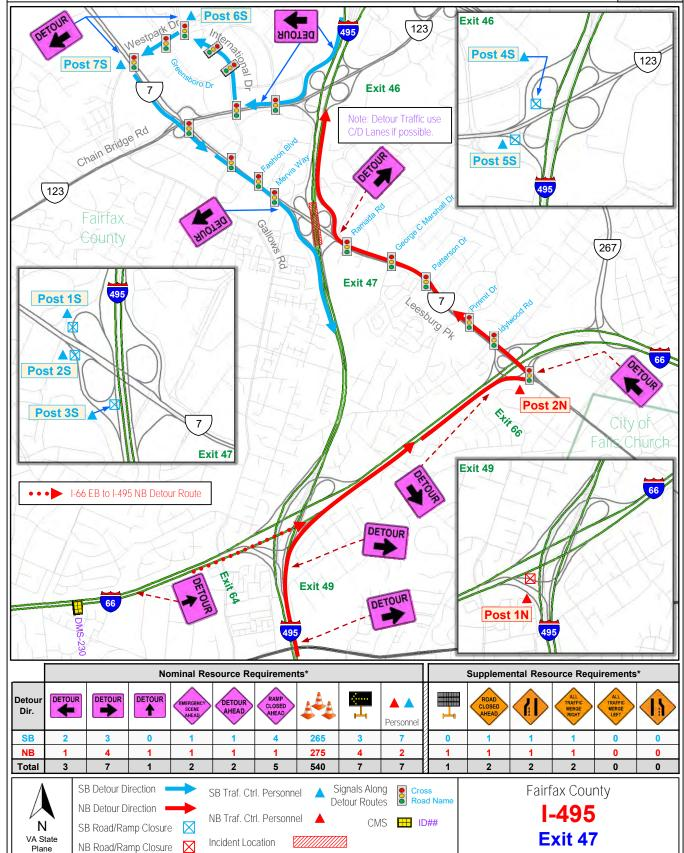






<sup>\*\*</sup> C = Coordinated; U = Uncoordinated; TBC = Time-Base Coordinated

Sheet 4 of 4









# **I-495 NORTHBOUND**

### TRAFFIC CONTROL POSTS

### Post 1S - Close ramp indicated on map

Post 2S - Close ramp indicated on map

Post 3S – Facilitate left-turn traffic from International Dr NB onto Westpark Dr WB

Post 4S – Facilitate left-turn traffic from Westpark Dr WB onto Rte 7 (Leesburg Pk) EB

### **DETOUR ROUTING INSTRUCTIONS**

- Take Exit 46 to Rte 123 (Chain Bridge Rd) WB
- Continue along Rte 123 (Chain Bridge Rd) for 0.4 mi.
- Turn RIGHT onto International Dr NB
- Continue along International Dr for 0.6 mi.
- Turn LEFT onto Westpark Dr WB
- Continue along Westpark Dr for 0.3 mi.
- Turn LEFT onto Rte 7 (Leesburg Pk) EB
- Continue along Rte 7 (Leesburg Pk) for 1.2 mi.
- Take RIGHT exit for the I-495 SB access ramp

#### CHANGEABLE MESSAGE SIGNS\*\*\*\*

DMS 1470; I-495 SB at MM 47.8

Page 1: I-495 SOUTH | CLOSED AHEAD | FOLLOW DETOUR

DMS 1460

Page 1: I-495 SOUTH | CLOSED AT EXIT 46 | USE ALT

ROUTE

MD SIGNS

3302; 3304; 3305

Page 1: I-495 S IN VA | CLOSED | AT EX 46 VA 123

Page 2: USE | ALT | ROUTES

# TRAFFIC CONTROL POSTS

Post 1N – Close ramps indicated on map

### **DETOUR ROUTING INSTRUCTIONS**

- Take Exit 47 to Rte 7 (Leesburg Pk) WB
- Continue along Rte 7 (Leesburg Pk) for 0.9 mi.
- Take RIGHT onto Rte 123 (Chain Bridge Rd) EB
- Continue along Rte 123 (Chain Bridge Rd) for 0.7 mi.
- Take RIGHT exit for the I-495 NB access ramp

#### CHANGEABLE MESSAGE SIGNS\*\*\*\*

PCMS; I-495 NB 1.0 mi. prior to Exit 47 Page 1: I-495 N | CLOSED | AHEAD

Page 2: FOLLOW | DETOUR DMS 1540; I-495 SB at MM 53.4

Page 1: I-495 NORTH | CLOSED AT EXIT 47 | USE ALT

ROUTE
DMS 860; DMS 1870; DMS 1210; DMS 890; DMS 1950;

DMS 1940; DMS 1900; DMS 1890; DMS 1370; DMS 1640; DMS 1540; DMS 430; DMS 420; DMS 140; DMS 80; DMS 430; DMS 420; DMS 80; DMS 230; DMS 160;

DMS 140; DMS 180

Page 1: I-495 NORTH | CLOSED AT EXIT 47 VA 7

Page 2: USE | ALT | ROUTE









# **COORDINATING AGENCIES**

McConnell PSTOC	
Virginia State Police - Area Office 45	

Intersection	Operated By	Control Type*	Operation Type**
Rte 7 (Leesburg Pk) @ Mervis Way	VDOT	Remote	
Rte 7 (Leesburg Pk) @ Fashion Blvd	VDOT	Remote	
Rte 7 (Leesburg Pk) @ Gallows Rd	VDOT	Remote	
Rte 7 (Leesburg Pk) @ Rte 123 Chain Bridge Rd EB off-ramp	VDOT	Remote	
Rte 7 (Leesburg Pk) @ Gosnell Rd	VDOT	Remote	
Westpark Dr @ Greensboro Dr			
Westpark Dr @ International Dr			
International Dr @ Tysons Blvd			
International Dr @ Greensboro Dr			
Rte 123 (Chain Bridge Rd) @ International Dr	VDOT	Remote	
Rte 123 (Chain Bridge Rd) @ Tysons Blvd	VDOT	Remote	

<sup>\*</sup> Control Type: Remote or On-Site



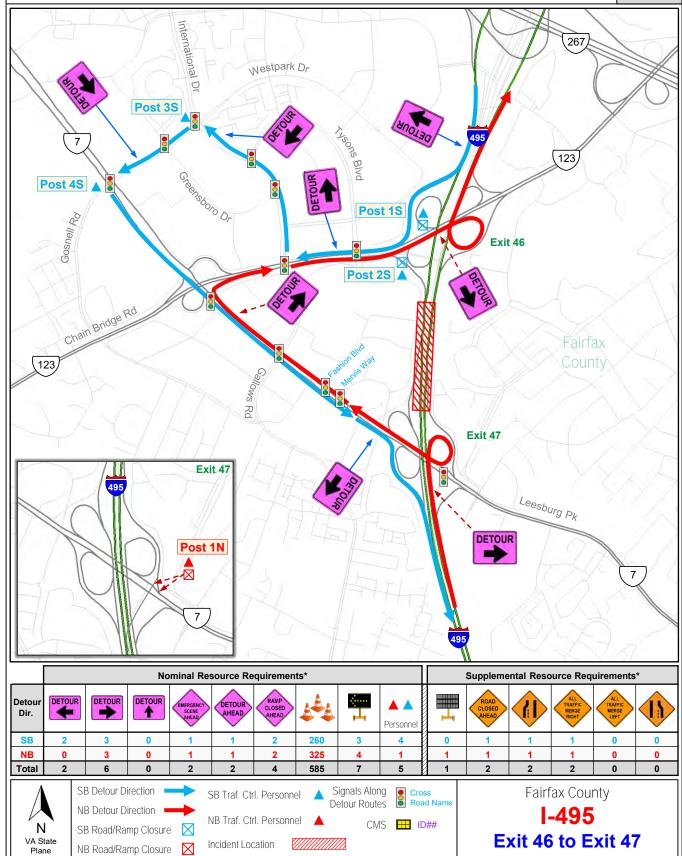






<sup>\*\*</sup> C = Coordinated; U = Uncoordinated; TBC = Time-Base Coordinated

Sheet 3 of 3









Sheet 1 of 3

# **I-495 SOUTHBOUND**

# TRAFFIC CONTROL POSTS

Post 1S – Close ramp indicated on map

Post 2S – Facilitate left-turn traffic from International Dr NB onto Westpark Dr WB

Post 3S – Facilitate left-turn traffic from Westpark Dr WB onto Rte 7 (Leesburg Pk) EB

### **DETOUR ROUTING INSTRUCTIONS**

- Take Exit 46A to Rte 123 (Chain Bridge Rd) SB
- Continue along Rte 123 (Chain Bridge Rd) for 0.4 mi.
- Turn RIGHT onto International Dr NB
- Continue along International Dr for 0.6 mi.
- Turn LEFT onto Westpark Dr WB
- Continue along Westpark Dr for 0.3 mi.
- Turn LEFT onto Rte 7 (Leesburg Pk) EB
- Continue along Rte 7 (Leesburg Pk) or 1.2 mi.
- Take RIGHT exit for the I-495 SB access ramp

### CHANGEABLE MESSAGE SIGNS\*\*\*\*

DMS 1470; I-495 SB at MM 47.8

Page 1: I-495 SOUTH | CLOSED AHEAD | FOLLOW

DETOUR

DMS 1460

Page 1: I-495 SOUTH | CLOSED AT EXIT 46 | USE ALT

ROUTE

MD SIGNS

3302; 3304; 3305

Page 1: I-495 S IN VA | CLOSED | AT EX 46 VA 123

Page 2: USE | ALT | ROUTES

### **I-495 NORTHBOUND**

TRAFFIC CONTROL POSTS

Post 1N – Close ramp indicated on map

Post 2N – Facilitate U-turn traffic movement at Lewinsville Rd

#### **DETOUR ROUTING INSTRUCTIONS**

- Take Exit 46B to Rte 123 (Chain Bridge Rd) NB
- Continue along Rte 123 (Chain Bridge Rd) for 0.9 mi.
- Make a U-TURN at Lewinsville Rd
- Continue along Rte 123 (Dolley Madison Blvd) SB for 0.1 mi.
- Take RIGHT exit for the I-495 NB access ramp

# CHANGEABLE MESSAGE SIGNS\*\*\*\*

PCMS; I-495 NB 1.0 mi. prior to Exit 46 Page 1: I-495 N | CLOSED | AHEAD

Page 2: FOLLOW | DETOUR

DMS 1540

Page 1: I-495 NORTH | CLOSED AT EXIT 46 | USE ALT

**ROUTE** 

### COORDINATING AGENCIES

McConnell PSTOC	
Virginia State Police - Area Office 45	









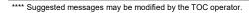
Intersection	Operated By	Control Type*	Operation Type**
Rte 7 (Leesburg Pk) @ Mervis Way	VDOT	Remote	
Rte 7 (Leesburg Pk) @ Fashion Blvd	VDOT	Remote	
Rte 7 (Leesburg Pk) @ Gallows Rd	VDOT	Remote	
Rte 7 (Leesburg Pk) @ Rte 123 Chain Bridge Rd EB off-ramp	VDOT	Remote	
Rte 7 (Leesburg Pk) @ Gosnell Rd	VDOT	Remote	
Westpark Dr @ Greensboro Dr			
Westpark Dr @ International Dr			
International Dr @ Tysons Blvd			
International Dr @ Greensboro Dr			
Rte 123 (Chain Bridge Rd) @ International Dr	VDOT	Remote	
Rte 123 (Chain Bridge Rd) @ Tysons Blvd	VDOT	Remote	
Dolley Madison Blvd @ Old Meadow Rd	VDOT	Remote	
Dolley Madison Blvd @ Colshire Dr	VDOT	Remote	
Dolley Madison Blvd @ Anderson Rd	VDOT	Remote	
Dolley Madison Blvd @ Rte 694 (Lewinsville Rd)	VDOT	Remote	

<sup>\*</sup> Control Type: Remote or On-Site



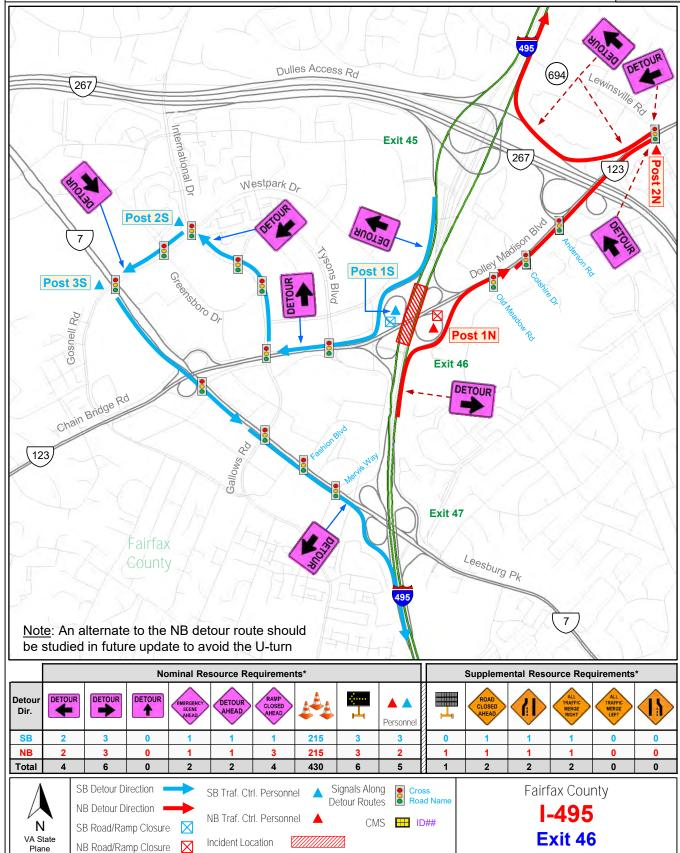






<sup>\*\*</sup> C = Coordinated; U = Uncoordinated; TBC = Time-Base Coordinated

Sheet 3 of 3









# TRAFFIC CONTROL POSTS

Post 1S – Close ramp indicated on map Post 2S – Close ramp indicated on map

### DETOUR ROUTING INSTRUCTIONS (I-495 SB)\*\*\*

- Take Exit 19 to Rte 267 (Dulles Toll Rd) EB
- Continue along Rte 267 (Dulles Toll Rd) for 0.1 mi.
- Take Exit 19 to Rte 123 (Dolley Madison Blvd)
- Turn RIGHT onto Rte 123 (Dolley Madison Blvd) SB
- Continue along Rte 123 (Dolley Madison Blvd) for 0.7 mi.
- Take RIGHT exit for the I-495 SB access ramp

### DETOUR ROUTING INSTRUCTIONS (Rte 267 EB)\*\*\*

- Take Exit 19 to Rte 123 (Dolley Madison Blvd)
- Turn RIGHT onto Rte 123 (Dolley Madison Blvd) SB
- Continue along Rte 123 (Dolley Madison Blvd) for 0.7 mi.
- Take RIGHT exit for the I-495 SB access ramp

### \*\*\*DETOURS OCCUR SIMULTANEOUSLY

### CHANGEABLE MESSAGE SIGNS\*\*\*\*

DMS 1470; I-495 SB at MM 47.8

Page 1: I-495 SOUTH | CLOSED AHEAD | FOLLOW

DETOUR

DMS 1460

Page 1: I-495 SOUTH | CLOSED AT EXIT 46 | USE ALT ROUTE

PCMS; Rte 267 EB 1.0 mi. prior to Exit 19 Page 1: I-495 S | CLOSED | AHEAD

Tage 1. 1-490 0 | OLOGED | ATTEM

Page 2: FOLLOW | DETOUR

PCMS; Rte 267 EB 3.0 mi. prior to Exit 19 Page 1: I-495 S | CLOSED | AT EX 19

Page 2: USE | ALT | ROUTE

MD SIGNS

3302; 3304; 3305

Page 1: I-495 S IN VA | CLOSED AT EX 45 | DULLES

TOLL RD

Page 2: USE | ALT | ROUTES

### **I-495 NORTHBOUND**

TRAFFIC CONTROL POSTS

Post 1N – Close ramp indicated on map

Post 2N – Close ramp indicated on map

Post 3N - Facilitate U-turn traffic at Lewinsville Rd

### **DETOUR ROUTING INSTRUCTIONS**

- Take Exit 46B to Rte 123 (Chain Bridge Rd) EB
- Continue along Rte 123 (Chain Bridge Rd) for 0.9 mi.
- Make U-TURN at Lewinsville Rd
- Continue along Rte 123 (Dolley Madison Blvd) SB for 0.1 mi.
- Take RIGHT exit for the I-495 NB access ramp

# CHANGEABLE MESSAGE SIGNS\*\*\*\*

PCMS; I-495 NB 1.0 mi. prior to Exit 46

Page 1: I-495 N | CLOSED | AHEAD

Page 2: FOLLOW | DETOUR

DMS 1540

Page 1: I-495 NORTH | CLOSED AT EXIT 46 | USE ALT

ROUTE

DMS 860; DMS 1870; DMS 1210; DMS 890; DMS 1950; DMS 1940; DMS 1900; DMS 1890; DMS 1370; DMS 1640;

DMS 1540; DMS 430; DMS 420; DMS 140; DMS 80; DMS 430; DMS 420; DMS 140; DMS 80; DMS 230; DMS 160;

DMS 140; DMS 180

Page 1: I-495 NORTH | CLOSED AT EXIT 46 RTE 123

Page 2: USE | ALT | ROUTE

### **COORDINATING AGENCIES**

McConnell PSTOC	
Virginia State Police - Area Office 45	









Intersection	Operated By	Control Type*	Operation Type**
Dolley Madison Blvd @ Old Meadow Rd	VDOT	Remote	
Dolley Madison Blvd @ Colshire Dr	VDOT	Remote	
Dolley Madison Blvd @ Anderson Rd	VDOT	Remote	
Dolley Madison Blvd @ Rte 694 (Lewinsville Rd)	VDOT	Remote	

<sup>\*</sup> Control Type: Remote or On-Site



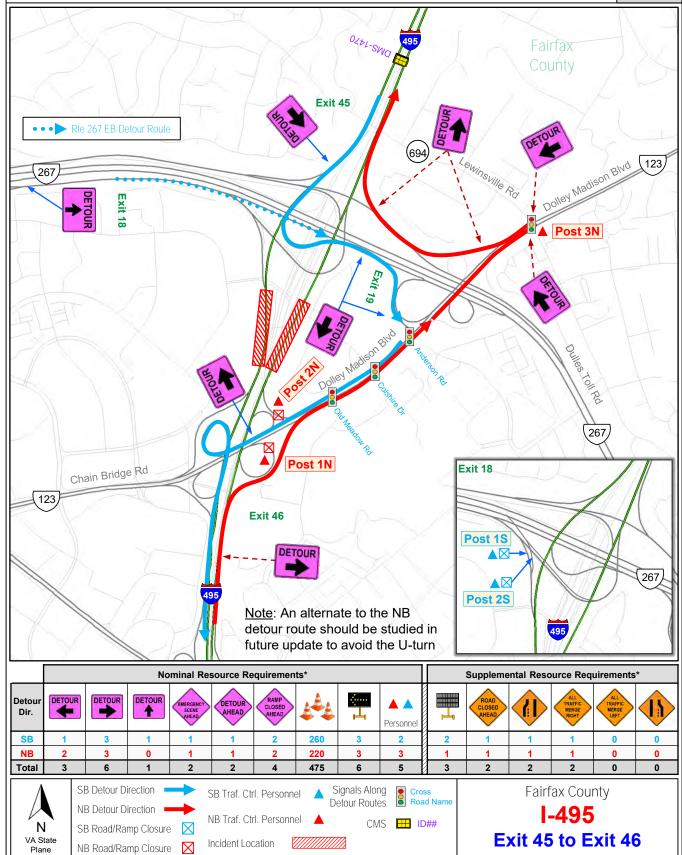






<sup>\*\*</sup> C = Coordinated; U = Uncoordinated; TBC = Time-Base Coordinated

Sheet 3 of 3









# TRAFFIC CONTROL POSTS

Post 1S – Facilitate left-turn traffic from Rte 267 (Dulles Access Rd) WB onto Rte 7 (Leesburg Pk) SB

### **DETOUR ROUTING INSTRUCTIONS**

- Take Exit 45A to Rte 267 (Dulles Access Rd) WB
- Continue along Rte 267 (Dulles Access Rd) for 1.5
- Take Exit 16 to Rte 7 (Leesburg Pk) SB
- Continue along Rte 7 (Leesburg Pk) for 2.3 mi.
- Take RIGHT exit for the I-495 SB access ramp

## CHANGEABLE MESSAGE SIGNS\*\*\*\*

DMS 1480; I-495 SB at MM 46.0

Page 1: I-495 SOUTH | CLOSED AHEAD | FOLLOW

**DETOUR** 

**DMS 1460** 

Page 1: I-495 SOUTH | CLOSED AT EXIT 45 | USE ALT

**ROUTE** MD SIGNS

3302; 3304; 3305

Page 1: I-495 S IN VA | CLOSED AT EX 45 | DULLES

**TOLL RD** 

Page 2: USE | ALT | ROUTES

### **I-495 NORTHBOUND**

TRAFFIC CONTROL POSTS

Post 1N - Close ramp indicated on map Post 2N - Close ramp indicated on map

Post 3N - Facilitate U-turn traffic at Lewinsville Rd

# **DETOUR ROUTING INSTRUCTIONS**

- Take Exit 46B to Rte 123 (Dolley Madison Blvd) NB
- Continue along Rte 123 (Dolley Madison Blvd) for 0.9
- Make U-TURN at Lewinsville Rd
- Continue along Rte 123 (Dolley Madison Blvd) SB for
- Take RIGHT exit for the I-495 NB access ramp

### CHANGEABLE MESSAGE SIGNS\*\*\*\*

PCMS; I-495 NB 1.0 mi. prior to Exit 46

Page 1: I-495 N | CLOSED | AHEAD

Page 2: FOLLOW | DETOUR

PCMS; I-495 NB 3.0 mi. prior to Exit 46

Page 1: I-495 N | CLOSED | AT EX 46

Page 2: USE | ALT | ROUTE

DMS 860; DMS 1870; DMS 1210; DMS 890; DMS 1950; DMS 1940; DMS 1900; DMS 1890; DMS 1370; DMS 1640; DMS 1540; DMS 430; DMS 420; DMS 140; DMS 80; DMS 430; DMS 420; DMS 140; DMS 80; DMS 230; DMS 160;

DMS 140: DMS 180

Page 1: I-495 N | CLOSED | AT EX 46 RTE 123

Page 2: USE | ALT | ROUTE

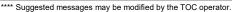
### COORDINATING AGENCIES

McConnell PSTOC	
Virginia State Police - Area Office 45	
Maryland SHA SOC	











Intersection	Operated By	Control Type*	Operation Type**
Rte 7 (Leesburg Pk) @ Jarrett Valley Dr	VDOT	Remote	
Rte 7 (Leesburg Pk) @ Rte 267 (Dulles Access Rd) Ramps	VDOT	Remote	TBC
Rte 7 (Leesburg Pk) @ Westwood Center Dr	VDOT	Remote	
Rte 7 (Leesburg Pk) @ Spring Hill Rd	VDOT	Remote	TBC
Rte 7 (Leesburg Pk) @ Westpark Dr	VDOT	Remote	TBC
Rte 7 (Leesburg Pk)	VDOT	Remote	
Rte 7 (Leesburg Pk) @ Rte 123 (Dolley Madison Blvd) Ramps	VDOT	Remote	
Rte 7 (Leesburg Pk) @ Rte 123 (Dolley Madison Blvd) Ramps	VDOT	Remote	
Rte 7 (Leesburg Pk) @ International Dr	VDOT	Remote	TBC
Rte 7 (Leesburg Pk) @ Fashion Blvd	VDOT	Remote	TBC
Rte 123 (Dolley Madison Blvd) @ Old Meadow Rd	VDOT	Remote	TBC
Rte 123 (Dolley Madison Blvd) @ Scotts Crossing Rd	VDOT	Remote	
Rte 123 (Dolley Madison Blvd) @ Anderson Rd	VDOT	Remote	TBC
Rte 123 (Dolley Madison Blvd) @ Lewinsville Rd	VDOT	Remote	

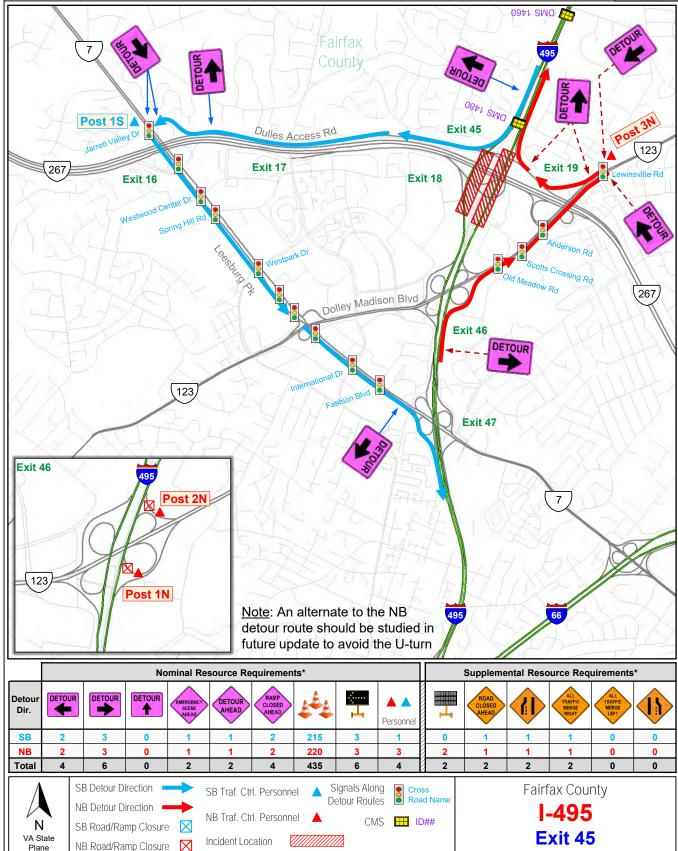
<sup>\*</sup> Control Type: Remote or On-Site







<sup>\*\*</sup> C = Coordinated; U = Uncoordinated; TBC = Time-Base Coordinated









# TRAFFIC CONTROL POSTS

Post 1S - Close ramp indicated on map Post 2S - Close ramp indicated on map Post 3S - Close ramp indicated on map

### DETOUR ROUTING INSTRUCTIONS (I-495 SB)\*\*\*

- Take Exit 43 to GW Pkwy SB
- Continue along GW Pkwy for 3.5 mi.
- Turn RIGHT onto Rte 123 (Dolley Madison Blvd) SB
- Continue along Rte 123 (Dolley Madison Blvd) for 4.9
- Take RIGHT exit for the I-495 SB access ramp

# DETOUR ROUTING INSTRUCTIONS (Rte 267 WB)\*\*\*

- Take Exit 43 to GW Pkwy SB
- Continue along GW Pkwy for 3.5 mi.
- Turn RIGHT onto Rte 123 (Dolley Madison Blvd) SB
- Continue along Rte 123 (Dolley Madison Blvd) for 3.8
- Take RIGHT exit for the Rte 267 (Dulles Access Rd) WB access ramp

#### \*\*\*DETOURS OCCUR SIMULTANEOUSLY

# CHANGEABLE MESSAGE SIGNS\*\*\*\*

PCMS; I-495 SB 1.0 mi. prior to Exit 43 Page 1: I-495 S | CLOSED | AHEAD Page 2: FOLLOW | DETOUR

PCMS; I-495 SB 3.0 mi. prior to Exit 43 Page 1: I-495 S | CLOSED | AT EX 32

Page 2: USE | ALT | ROUTE

PCMS-SB; Rte 123 (Dolley Madison Blvd) SB exit ramp at

Rte 267 (Dulles Access Rd)

Page 1: 267 WEST | EXIT | RIGHT Page 2: I-495 S | STAY | STRAIGHT

MD SIGNS

3302; 3304; 3305

Page 1: I-495 S IN VA | CLOSED AT EX 43 | GW PKWY

Page 2: USE | ALT | ROUTES

### **I-495 NORTHBOUND**

### TRAFFIC CONTROL POSTS

Post 1N - Close ramp indicated on map

Post 2N - Close ramp indicated on map

Post 3N - Close ramp indicated on map

Post 4N - Close ramp indicated on map

Post 5N - Close ramp indicated on map

Post 6N - Facilitate left-turn traffic from Rte 123 (Dolley Madison Blvd) NB onto GW Pkwy NB

## DETOUR ROUTING INSTRUCTIONS (I-495 NB)\*\*\*

- Take Exit 46 to Rte 123 (Dolley Madison Blvd) NB
- Continue along Rte 123 (Dolley Madison Blvd) for 4.8
- Turn LEFT onto GW Pkwy NB
- Continue along GW Pkwy for 3.4 mi.
- Take RIGHT exit for the I-495 NB access ramp

# DETOUR ROUTING INSTRUCTIONS (Rte 267 EB)\*\*\*

- Take Exit 19 to Rte 123 (Dolley Madison Blvd) NB
- Continue along Rte 123 (Dolley Madison Blvd) for 4.2
- Turn LEFT onto GW Pkwy NB
- Continue along GW Pkwy for 3.4 mi.
- Take RIGHT exit for the I-495 NB access ramp

#### \*\*\*DETOURS OCCUR SIMULTANEOUSLY

# CHANGEABLE MESSAGE SIGNS\*\*\*\*

PCMS; I-495 NB 1.0 mi. prior to Exit 47 Page 1: I-495 N | CLOSED | AHEAD Page 2: FOLLOW | DETOUR

PCMS; I-495 NB 3.0 mi. prior to Exit 47 Page 1: I-495 N | CLOSED | AT EX 47

Page 2: USE | ALT | ROUTE

DMS 860; DMS 1870; DMS 1210; DMS 890; DMS 1950; DMS 1940; DMS 1900; DMS 1890; DMS 1370; DMS 1640; DMS 1540; DMS 430; DMS 420; DMS 140; DMS 80; DMS 430; DMS 420; DMS 140; DMS 80; DMS 230; DMS 160; DMS 140: DMS 180

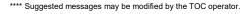
Page 1: I-495 N | CLOSED | AT EX 46 RTE 123

Page 2: USE | ALT | ROUTE









# **COORDINATING AGENCIES**

McConnell PSTOC	US Park Police	
Virginia State Police - Area Office 45		
Maryland SHA SOC		

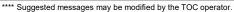
Intersection	Operated By	Control Type*	Operation Type**
Rte 123 (Dolley Madison Blvd) @ Old Meadow Rd	VDOT	Remote	TBC
Rte 123 (Dolley Madison Blvd) @ Colshire Dr	VDOT	Remote	TBC
Rte 123 (Dolley Madison Blvd) @ Anderson Rd	VDOT	Remote	TBC
Rte 123 (Dolley Madison Blvd) @ Lewinsville Rd	VDOT	Remote	TBC
Rte 123 (Dolley Madison Blvd) @ Rte 309 (Old Dominion Dr)	VDOT	Remote	TBC
Rte 123 (Dolley Madison Blvd) @ Old Chain Bridge Rd	VDOT	Remote	TBC
Rte 123 (Dolley Madison Blvd) @ Chain Bridge Rd	VDOT	Remote	TBC
Rte 123 (Dolley Madison Blvd) @ Rte 193 (Georgetown Pk)	VDOT	Remote	TBC
Rte 123 (Dolley Madison Blvd)	VDOT	Remote	
Rte 123 (Dolley Madison Blvd) @ Savile Ln	VDOT	Remote	TBC
Rte 123 (Dolley Madison Blvd) @ GW Pkwy	VDOT	Remote	

<sup>\*</sup> Control Type: Remote or On-Site



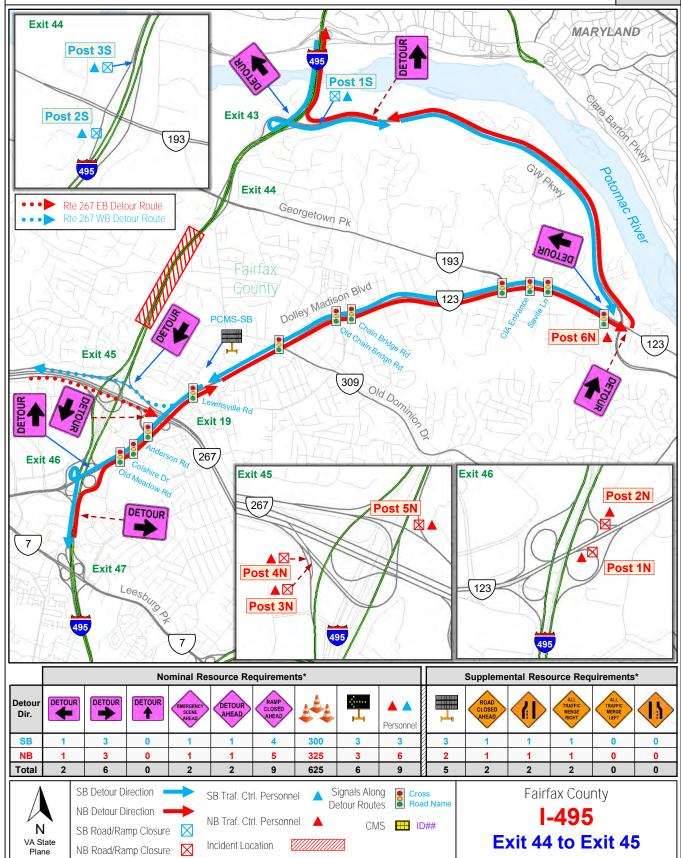






<sup>\*\*</sup> C = Coordinated; U = Uncoordinated; TBC = Time-Base Coordinated

Sheet 3 of 3









### TRAFFIC CONTROL POSTS

Post 1S – Close ramp indicated on map

Post 2S – Facilitate through traffic from I-495 SB off-ramp onto the I-495 SB on-ramp

### **DETOUR ROUTING INSTRUCTIONS**

- Take Exit 44 to Rte 193 (Georgetown Pk)
- Continue STRAIGHT onto the I-495 SB access ramp

### CHANGEABLE MESSAGE SIGNS\*\*\*\*

PCMS; I-495 SB 1.0 mi. prior to Exit 44
Page 1: I-495 S | CLOSED | AHEAD
Page 2: FOLLOW | DETOUR

PCMS; I-495 SB 3.0 mi. prior to Exit 44 Page 1: I-495 S | CLOSED | AT EX 44

Page 2: USE | ALT | ROUTE

MD SIGNS 3302; 3304; 3305

Page 1: I-495 S IN VA | CLOSED AT EX 43 | GW PKWY

Page 2: USE | ALT | ROUTES

### **I-495 NORTHBOUND**

TRAFFIC CONTROL POSTS

Post 1N – Facilitate through traffic from I-495 NB off-ramp onto the I-495 NB on-ramp

### **DETOUR ROUTING INSTRUCTIONS**

- Take Exit 44 to Rte 193 (Georgetown Pk)
- Continue STRAIGHT onto the I-495 NB access ramp

### CHANGEABLE MESSAGE SIGNS\*\*\*\*

PCMS; I-495 NB 1.0 mi. prior to Exit 44 Page 1: I-495 N | CLOSED | AHEAD Page 2: FOLLOW | DETOUR

PCMS; I-495 NB 1.0 mi. prior to Exit 46 Page 1: I-495 N | CLOSED | AT EX 44

Page 2: USE | ALT | ROUTE

DMS 860; DMS 1870; DMS 1210; DMS 890; DMS 1950; DMS 1940; DMS 1900; DMS 1890; DMS 1370; DMS 1640; DMS 1540; DMS 430; DMS 420; DMS 140; DMS 80; DMS 430; DMS 420; DMS 140; DMS 80; DMS 230; DMS 160;

DMS 140; DMS 180

Page 1: I-495 N | CLOSED | AT EX 44 RTE 193

Page 2: USE | ALT | ROUTE

# **COORDINATING AGENCIES**

McConnell PSTOC	
Virginia State Police - Area Office 45	
Maryland SHA SOC	

Intersection	Operated By	Control Type*	Operation Type**
Rte 193 (Georgetown Pk) @ I-495 Entrance Ramp			
Rte 193 (Georgetown Pk) @ I-495 Exit Ramp			

<sup>\*</sup> Control Type: Remote or On-Site

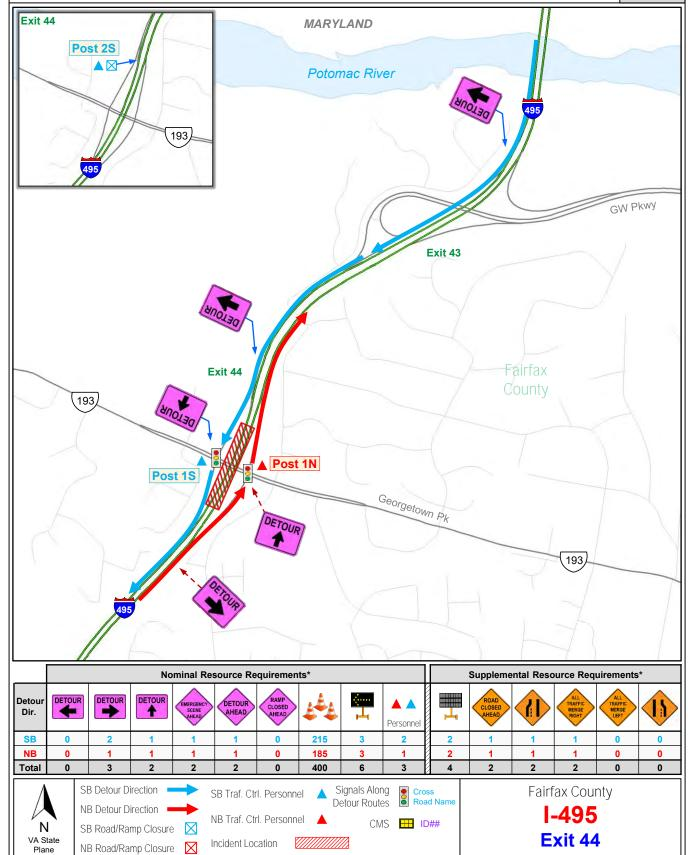






<sup>\*\*</sup> C = Coordinated; U = Uncoordinated; TBC = Time-Base Coordinated

Sheet 2 of 2









#### **I-495 NORTHBOUND I-495 SOUTHBOUND** TRAFFIC CONTROL POSTS TRAFFIC CONTROL POSTS Post 1N - Close ramp indicated on map Post 1S – Close ramp indicated on map Post 2N - Close ramp indicated on map Post 3N - Close ramp indicated on map Post 4N - Close ramp indicated on map Post 5N - Close ramp indicated on map Post 6N - Close ramp indicated on map Post 7N - Facilitate left-turn traffic from Rte 123 (Dolley Madison Blvd) NB onto GW Pkwy NB **DETOUR ROUTING INSTRUCTIONS DETOUR ROUTING INSTRUCTIONS** • Take Exit 43 to GW Pkwy SB • Take Exit 46 to Rte 123 (Dolley Madison Blvd) NB • Continue along Rte 123 (Dolley Madison Blvd) for 4.8 • Continue along GW Pkwy for 3.5 mi. • Turn RIGHT onto Rte 123 (Dolley Madison Blvd) SB Continue along Rte 123 (Dolley Madison Blvd) for 4.9 • Turn LEFT onto GW Pkwy NB • Continue along GW Pkwy for 3.4 mi. • Take RIGHT exit for the I-495 NB access ramp Take RIGHT exit for the I-495 SB access ramp CHANGEABLE MESSAGE SIGNS\*\*\*\* CHANGEABLE MESSAGE SIGNS\*\*\*\* PCMS; I-495 SB 1.0 mi. prior to Exit 43 PCMS; I-495 NB 1.0 mi. prior to Exit 47 Page 1: I-495 S | CLOSED | AHEAD Page 1: I-495 S | CLOSED | AHEAD Page 2: FOLLOW | DETOUR Page 2: FOLLOW | DETOUR PCMS; I-495 SB 3.0 mi. prior to Exit 43 PCMS; I-495 NB 3.0 mi. prior to Exit 47 Page 1: I-495 S | CLOSED | AT EX 43 Page 1: I-495 S | CLOSED | AT EX 47 Page 2: USE | ALT | ROUTE Page 2: USE | ALT | ROUTE MD SIGNS DMS 860; DMS 1870; DMS 1210; DMS 890; DMS 1950; DMS 1940; DMS 1900; DMS 1890; DMS 1370; DMS 1640; 3302; 3304; 3305

# **COORDINATING AGENCIES**

Page 2: USE | ALT | ROUTES

Page 1: I-495 S IN VA | CLOSED AT EX 43 | GW PKWY

McConnell PSTOC	Maryland SHA SOC	
Virginia State Police - Area Office 45		
US Park Police - GWMP		

DMS 140; DMS 180

Page 2: USE | ALT | ROUTE






DMS 1540; DMS 430; DMS 420; DMS 140; DMS 80; DMS

430; DMS 420; DMS 140; DMS 80; DMS 230; DMS 160;

Page 1: I-495 N | CLOSED | AT EX 44 RTE 193





Intersection	Operated By	Control Type*	Operation Type**
Rte 123 (Dolley Madison Blvd) @ Old Meadow Rd	VDOT	Remote	TBC
Rte 123 (Dolley Madison Blvd) @ Colshire Dr	VDOT	Remote	TBC
Rte 123 (Dolley Madison Blvd) @ Anderson Rd	VDOT	Remote	TBC
Rte 123 (Dolley Madison Blvd) @ Lewinsville Rd	VDOT	Remote	TBC
Rte 123 (Dolley Madison Blvd) @ Rte 309 (Old Dominion Dr)	VDOT	Remote	TBC
Rte 123 (Dolley Madison Blvd) @ Old Chain Bridge Rd	VDOT	Remote	TBC
Rte 123 (Dolley Madison Blvd) @ Chain Bridge Rd	VDOT	Remote	TBC
Rte 123 (Dolley Madison Blvd) @ Rte 193 (Georgetown Pk)	VDOT	Remote	TBC
Rte 123 (Dolley Madison Blvd)	VDOT	Remote	
Rte 123 (Dolley Madison Blvd) @ Savile Ln	VDOT	Remote	TBC
Rte 123 (Dolley Madison Blvd) @ GW Pkwy	VDOT	Remote	

<sup>\*</sup> Control Type: Remote or On-Site



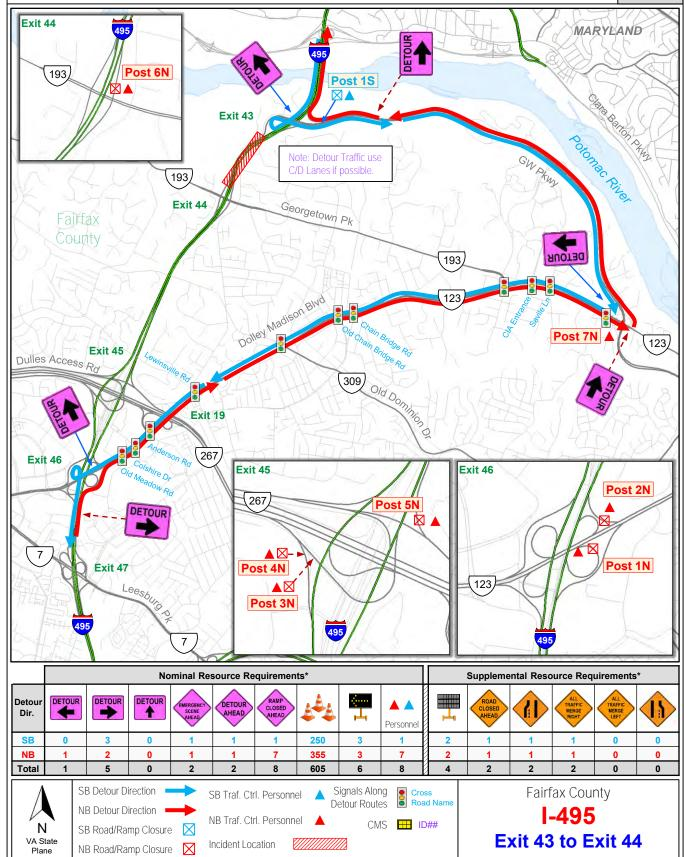






<sup>\*\*</sup> C = Coordinated; U = Uncoordinated; TBC = Time-Base Coordinated

Sheet 3 of 3









# I-495 SOUTHBOUND

### TRAFFIC CONTROL POSTS

NONE

#### **DETOUR ROUTING INSTRUCTIONS\*\*\***

- Take Exit 43 to GW Pkwy SB
- Continue along GW Pkwy for 1.4 mi.
- Take the Turkey Run Loop interchange
- Continue along GW Pkwy NB for 1.3 mi.
- Take LEFT exit for the I-495 SB access ramp

#### \*\*\*DETOUR TRAFFIC USE C/D LANES IF POSSIBLE

#### CHANGEABLE MESSAGE SIGNS\*\*\*\*

PCMS; I-495 SB 1.0 mi. prior to Exit 43, in Maryland

Page 1: I-495 S | CLOSED | AHEAD

Page 2: FOLLOW | DETOUR

PCMS; I-495 SB 3.0 mi. prior to Exit 43, in Maryland

Page 1: I-495 S | CLOSED | AT EX 43

Page 2: USE | ALT | ROUTE

PCMS; GW Pkwy NB at I-495 exit ramps

Page 1: I-495 S | KEEP | LEFT Page 2: I-495 N | KEEP | RIGHT

MD SIGNS

3302; 3304; 3305

Page 1: I-495 S IN VA | CLOSED AT EX 43 | GW PKWY

Page 2: USE | ALT | ROUTES

#### **I-495 NORTHBOUND**

TRAFFIC CONTROL POSTS

NONE

#### **DETOUR ROUTING INSTRUCTIONS**

- Take Exit 43 to GW Pkwy SB
- Continue along GW Pkwy for 1.4 mi.
- Take the Turkey Run Loop interchange
- Continue along GW Pkwy NB for 1.3 mi.
- Take RIGHT exit for the I-495 NB access ramp

#### CHANGEABLE MESSAGE SIGNS\*\*\*\*

PCMS; I-495 NB 1.0 mi. prior to Exit 43 Page 1: I-495 N | CLOSED | AHEAD

Page 2: FOLLOW | DETOUR

PCMS; I-495 NB 3.0 mi. prior to Exit 43, in Maryland

Page 1: I-495 N | CLOSED | AT EX 43

Page 2: USE | ALT | ROUTE

PCMS; GW Pkwy NB at I-495 exit ramps

Page 1: I-495 S | KEEP | LEFT Page 2: I-495 N | KEEP | RIGHT

DMS 860; DMS 1870; DMS 1210; DMS 890; DMS 1950; DMS 1940; DMS 1900; DMS 1890; DMS 1370; DMS 1640;

DMS 1540; DMS 430; DMS 420; DMS 140; DMS 80; DMS 430; DMS 420; DMS 140; DMS 80; DMS 230; DMS 160;

DMS 140; DMS 180

Page 1: I-495 N | CLOSED | AT EX 43 | GW Pkwy

Page 2: USE | ALT | ROUTE

#### COORDINATING AGENCIES

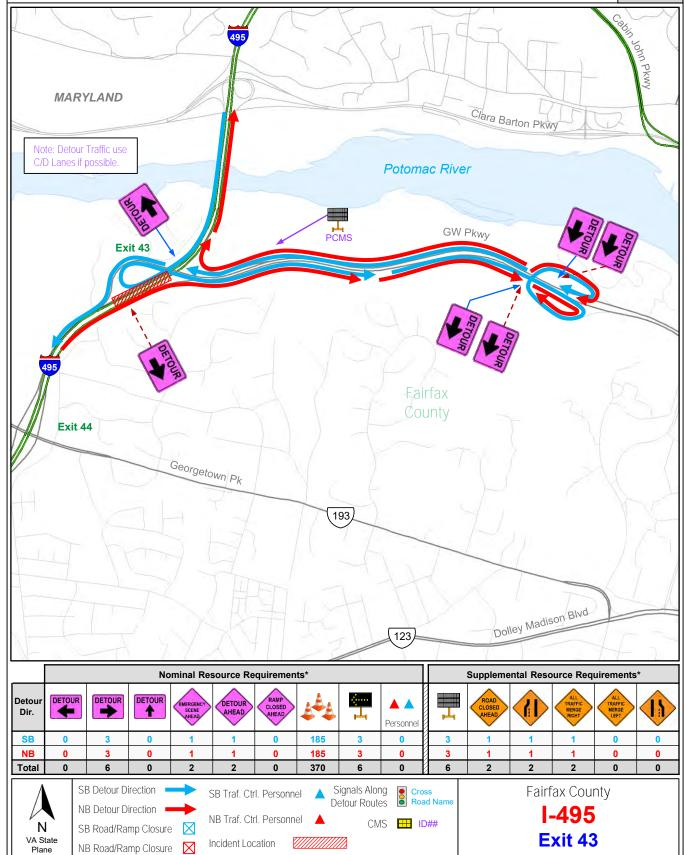
l	McConnell PSTOC	Maryland SHA SOC	
	Virginia State Police - Area Office 45		
l	US Park Police - GWMP		







Sheet 2 of 2









Sheet 1 of 2

I-95 SOUTHBOUND	I-95 NORTHBOUND
TRAFFIC CONTROL POSTS	TRAFFIC CONTROL POSTS
Post 1S – Close ramp indicated on map	NONE
<ul> <li>DETOUR ROUTING INSTRUCTIONS</li> <li>Take Exit 57B to I-395 NB</li> <li>Continue along I-395 for 0.5 mi.</li> <li>Take Exit 2B for Rte 644 WB</li> <li>Immediately take RIGHT Exit to access the I-95/I-395 SB ramp</li> </ul>	DETOUR ROUTING INSTRUCTIONS NONE
CHANGEABLE MESSAGE SIGNS****  DMS 2090; Exit 54, E Braddock Rd  Page 1: I-95 SOUTH   CLOSED AHEAD   FOLLOW  DETOUR	CHANGEABLE MESSAGE SIGNS**** NONE

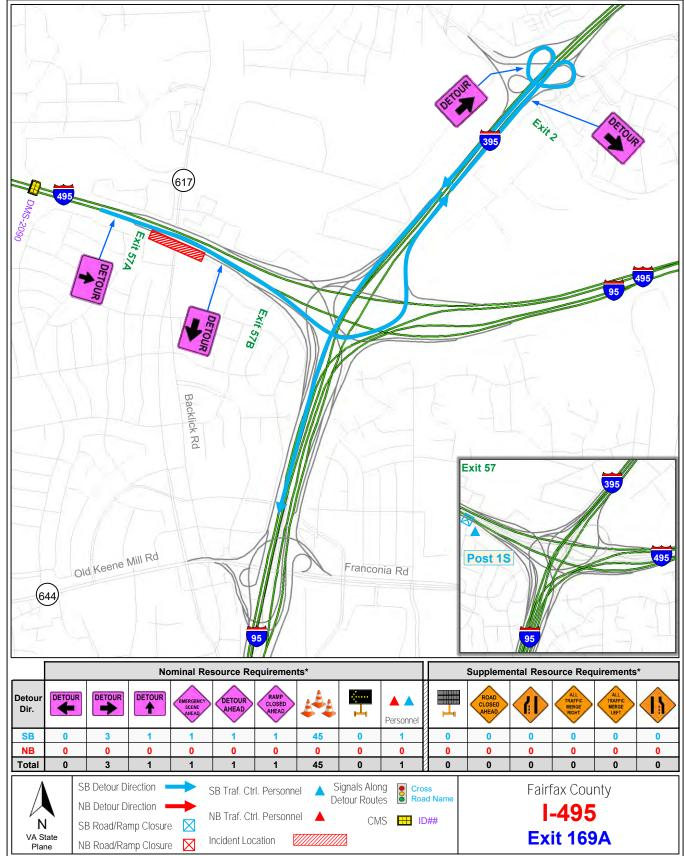
## **COORDINATING AGENCIES**

McConnell PSTOC	
Virginia State Police – Area Office 9	
Maryland SHA SOC	















I-395 SOUTHBOUND	I-395 NORTHBOUND
TRAFFIC CONTROL POSTS	TRAFFIC CONTROL POSTS
NONE	Post 1N – Close ramp indicated on map Post 2N – Facilitate U-Turn traffic from Rte 644 EB (off- ramp) to I-395 NB ramp
DETOUR ROUTING INSTRUCTIONS NONE	<ul> <li>DETOUR ROUTING INSTRUCTIONS</li> <li>Take Exit 57A toward I-95 SB/Richmond/Rte 644</li> <li>Take Exit 169A on the LEFT toward Rte 644 (Franconia Rd)</li> <li>Continue for 1.3 mi. and then take Exit 169A for Rte 644 (Franconia Rd) EB</li> <li>Continue along Rte 644 (Franconia Rd) for 0.2 mi.</li> <li>Take slight RIGHT to Commerce St</li> <li>Make a U-Turn on Commerce St, then take immediate RIGHT to I-395 NB</li> </ul>
CHANGEABLE MESSAGE SIGNS**** NONE	CHANGEABLE MESSAGE SIGNS****  DMS 2090; Exit 54, E Braddock Rd  Page 1: I-395 NORTH   CLOSED AHEAD   FOLLOW  DETOUR

## **COORDINATING AGENCIES**

McConnell PSTOC	Maryland SHA SOC	
Virginia State Police – Area Office 9		
Virginia State Police – Area Office 48		

Intersection	Operated By	Control Type*	Operation Type**
Rte 644 @ Commerce St/Loisdale Rd	VDOT		

<sup>\*</sup> Control Type: Remote or On-Site

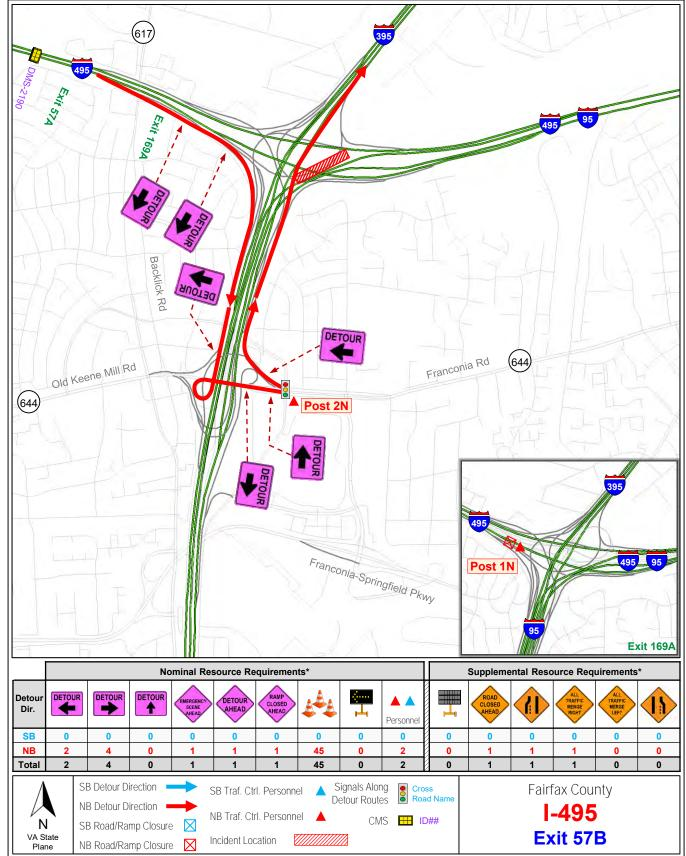






<sup>\*\*</sup> C = Coordinated; U = Uncoordinated; TBC = Time-Base Coordinated

Sheet 2 of 2









I-495 EASTBOUND	I-495 WESTBOUND
TRAFFIC CONTROL POSTS  NONE	TRAFFIC CONTROL POSTS  Post 1W – Close indicated ramp on map Post 2W – Facilitate left-turn traffic from Rte 644 (Franconia Rd) EB onto Commerce St
DETOUR ROUTING INSTRUCTIONS NONE	<ul> <li>DETOUR ROUTING INSTRUCTIONS</li> <li>Take Exit 1B to Rte 644 (Franconia Rd)</li> <li>Continue for 1.1 mi.</li> <li>Take Exit 169A to Rte 644 (Franconia Rd) EB</li> <li>Continue along Rte 644 (Franconia Rd) for 0.2 mi.</li> <li>Take slight RIGHT to Commerce St</li> <li>Turn LEFT onto Commerce St</li> <li>Continue along Commerce St for 0.1 mi.</li> <li>Take RIGHT exit for I-495 NB access ramp</li> </ul>
CHANGEABLE MESSAGE SIGNS**** NONE	CHANGEABLE MESSAGE SIGNS****  DMS-1070; I-395 SB, MM 2.18  Page 1: I-395 SOUTH   CLOSED AT EXIT 1D   FOLLOW DETOUR  DMS-1060; DMS -1290; Page 1: I-495 WEST   CLOSED AT EXIT 1D   USE ALT ROUTE

# **COORDINATING AGENCIES**

McConnell PSTOC	
Virginia State Police - Area Office 45	

Intersection	Operated By	Control Type*	Operation Type**
Rte 644 (Franconia Rd) @ Commerce St	VDOT	Yes	TBC
Commerce St @ Bowie Dr	VDOT	Yes	TBC
Commerce St @ I-395 NB on-ramp			

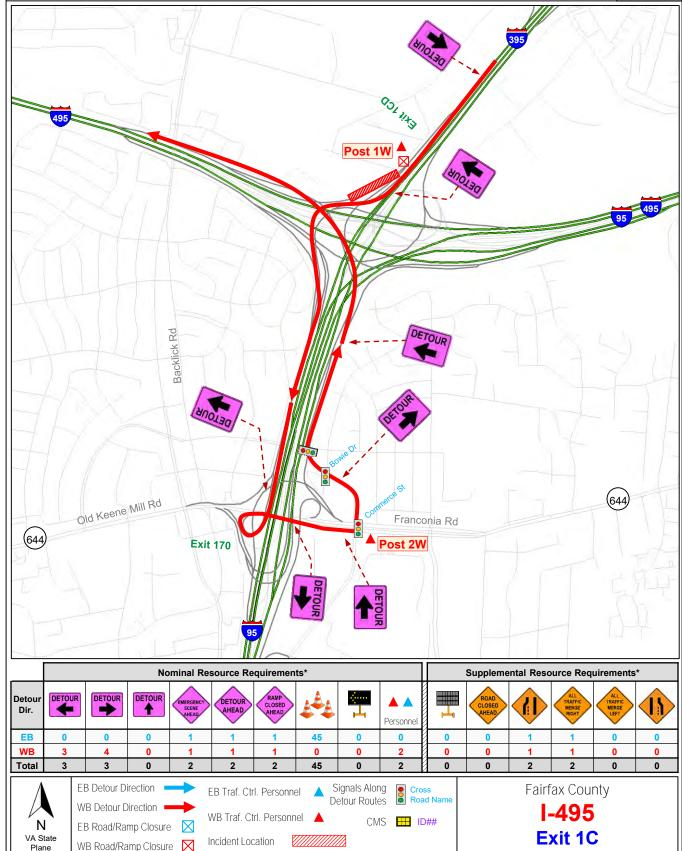
<sup>\*</sup> Control Type: Remote or On-Site







<sup>\*\*</sup> C = Coordinated; U = Uncoordinated; TBC = Time-Base Coordinated









Sheet 1 of 2

		. 0. =
I-495 EASTBOUND	I-495 NORTHBOUND	
TRAFFIC CONTROL POSTS	TRAFFIC CONTROL POSTS	
Post 1E – Close ramp indicated on map Post 2E – Facilitate left-turn traffic from Rte 620 (Braddock Rd) WB onto I-495 EB	NONE	
DETOUR ROUTING INSTRUCTIONS	DETOUR ROUTING INSTRUCTIONS	
<ul> <li>Take Exit 1 to 495 NB</li> <li>Continue along 495 NB for 2.5 mi.</li> <li>Take Exit 54 to Rte 620 (Braddock Rd) WB</li> <li>Continue along Rte 620 (Braddock Rd) for 0.2 mi.</li> <li>Turn LEFT at traffic signal onto I 495 EB</li> </ul>	NONE	
CHANGEABLE MESSAGE SIGNS****	CHANGEABLE MESSAGE SIGNS****	
DMS 1070; I-395 SB, MM 2.2  Page 1: I-395 SOUTH   CLOSED AHEAD   FOLLOW  DETOUR  DMS-980  Page 1: I-395 SOUTH   CLOSED AT EXIT 1    USE ALT ROUTE	NONE	
	<u>I</u>	

### **COORDINATING AGENCIES**

McConnell PSTOC	
Virginia State Police - Area Office 45	

Intersection	Operated By	Control Type*	Operation Type**
Rte 620 (Braddock Rd) @ I-495 EB access ramp	VDOT	Yes	TBC

<sup>\*</sup> Control Type: Remote or On-Site

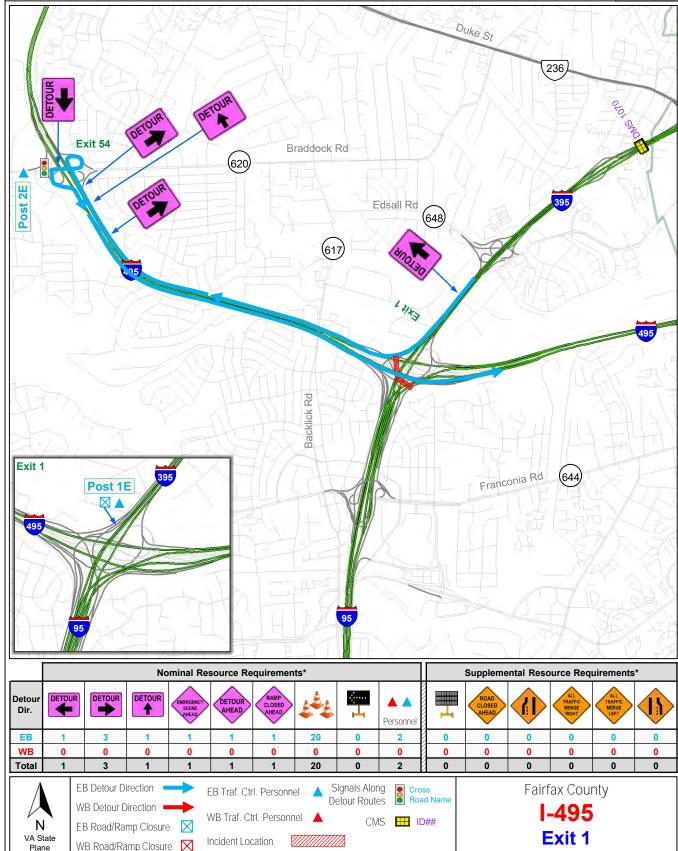






<sup>\*\*</sup> C = Coordinated; U = Uncoordinated; TBC = Time-Base Coordinated

Sheet 2 of 2









Sheet 1 of 2

### 1 of 2 RTE 644 (FRANCONIA RD) EB RTE 644 (FRANCONIA RD) WB TRAFFIC CONTROL POSTS TRAFFIC CONTROL POSTS NONE Post 1E – Close ramp indicated on map Post 2E - Close ramp indicated on map Post 3E – Facilitate left-turn traffic from Rte 620 (Braddock Rd) WB onto I-495 EB access ramp **DETOUR ROUTING INSTRUCTIONS DETOUR ROUTING INSTRUCTIONS** Take Exit 1 to 495 NB NONE • Continue along 495 NB for 2.5 mi. • Take Exit 54 to Rte 620 (Braddock Rd) WB • Continue along Rte 620 (Braddock Rd) for 0.2 mi. • Turn LEFT at traffic signal onto I 495 EB access ramp Continue along I 495 EB for 1.5 mi. Take Exit 57 to I-395 SB Keep RIGHT at the fork • Continue along CD lane for 0.6 mi. • Take RIGHT exit for Rte 644 (Franconia Rd) EB **CHANGEABLE MESSAGE SIGNS\*\*\*\*** CHANGEABLE MESSAGE SIGNS\*\*\*\* DMS-1070; I-395 SB, MM 2.2 NONE Page 1: I-395 SOUTH | CLOSED AT EXIT 1B Page 2: TAKE EXIT 1D | FOLLOW DETOUR DMS-980 Page 1: I-395 SOUTH | CLOSED AT EXIT 1B **USE ALT ROUTE** DMS-2170

#### **COORDINATING AGENCIES**

**USE ALT ROUTE** 

McConnell PSTOC	
Virginia State Police - Area Office 45	

#### SIGNALS ALONG DETOUR ROUTES

Page 1: I-495 WEST | CLOSED AT EXIT 169B-A

Intersection	Operated By	Control Type*	Operation Type**
Rte 620 (Braddock Rd) @ I-495 EB access ramp	VDOT	Yes	TBC

<sup>\*</sup> Control Type: Remote or On-Site

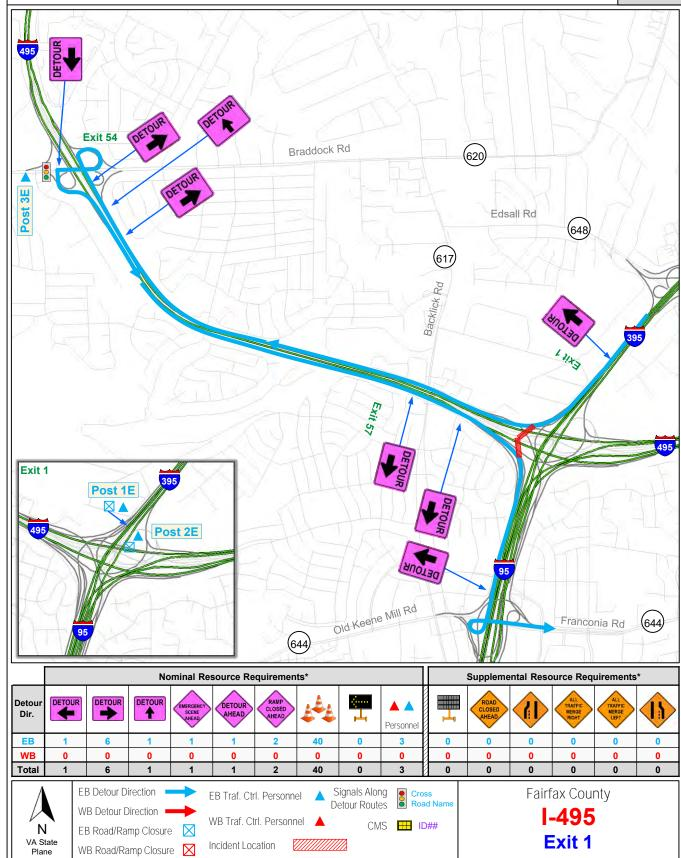






<sup>\*\*</sup> C = Coordinated; U = Uncoordinated; TBC = Time-Base Coordinated

Sheet 2 of 2









Sheet 1 of 3

I-495 EASTBOUND	I-495 NORTHBOUND
TRAFFIC CONTROL POSTS	TRAFFIC CONTROL POSTS
Post 1E – Close ramp indicated on map Post 2E – Close ramp indicated on map Post 3E – Close ramp indicated on map Post 4E – Facilitate left-turn traffic from Rte 620 (Braddock Rd) WB onto I-495 EB access ramp	NONE
DETOUR ROUTING INSTRUCTIONS	DETOUR ROUTING INSTRUCTIONS
<ul> <li>Take Exit 170B to I-495 NB</li> <li>Continue along 495 NB for 2.5 mi.</li> <li>Take Exit 54 to Rte 620 (Braddock Rd) WB</li> <li>Continue along Rte 620 (Braddock Rd) for 0.2 mi.</li> <li>Turn LEFT at traffic signal onto I 495 EB</li> </ul>	NONE
CHANGEABLE MESSAGE SIGNS****	CHANGEABLE MESSAGE SIGNS****
DMS 890; I-95 NB, MM 167 Page 1: I-95 NORTH   CLOSED AT   EXIT 170A Page 2: FOLLOW DETOUR DMS-1210 Page 1: I-95 NORTH   CLOSED AT   EXIT 170A Page 2: USE ALT ROUTE	NONE

# **COORDINATING AGENCIES**

McConnell PSTOC	
Virginia State Police - Area Office 45	

Intersection	Operated By	Control Type*	Operation Type**
Rte 620 (Braddock Rd) @ I-495 EB access ramp	VDOT	Yes	TBC

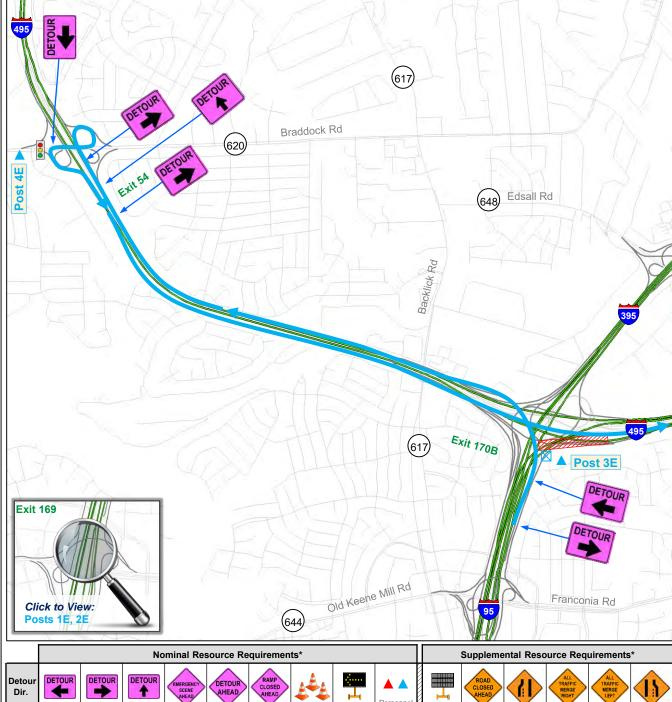
<sup>\*</sup> Control Type: Remote or On-Site

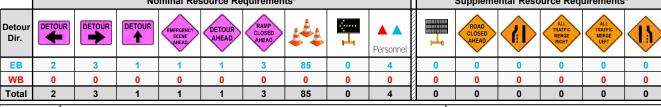






<sup>\*\*</sup> C = Coordinated; U = Uncoordinated; TBC = Time-Base Coordinated







**EB** Detour Direction

EB Road/Ramp Closure

WB Road/Ramp Closure

WB Detour Direction



Incident Location



CMS



**Ⅲ** ID##

Fairfax County

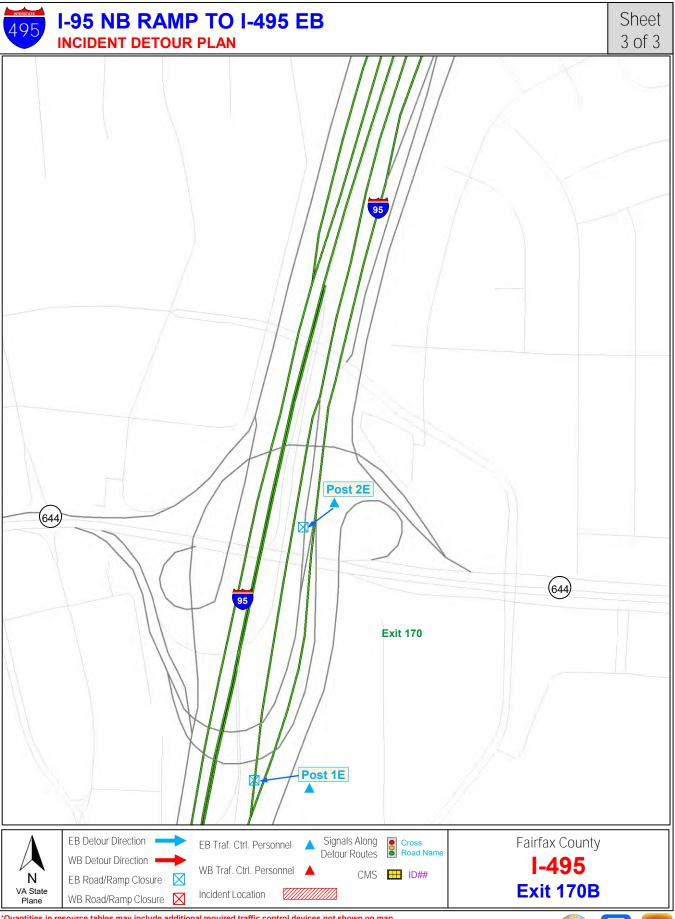
I-495 **Exit 170B** 

















I-495 SOUTHBOUND	I-495 NORTHBOUND
TRAFFIC CONTROL POSTS  NONE	TRAFFIC CONTROL POSTS  Post 1W – Close right-turn lane at the intersection of Commerce St. and I-495 NB ramp entrance as indicated on map  Post 2W – Close ramp indicated on map  Post 3W – Close ramp indicated on map
DETOUR ROUTING INSTRUCTIONS  NONE	<ul> <li>DETOUR ROUTING INSTRUCTIONS</li> <li>Stay STRAIGHT onto I-95 NB</li> <li>Take Exit 170A towards I-395 NB</li> <li>Continue along I-395 NB for 1.4 mi.</li> <li>Take Exit 2B to Rte 648 (Edsall Rd) WB</li> <li>Keep RIGHT and take immediate Exit onto I-395 SB</li> <li>Continue along I-395 SB for 0.7 mi.</li> <li>Take Exit 1D-C to I-495 NB</li> </ul>
CHANGEABLE MESSAGE SIGNS**** NONE	CHANGEABLE MESSAGE SIGNS****  DMS 890; I-95 NB, MM 167.0  Page 1: I-395 NORTH   CLOSED AT   EXIT 170B  Page 2: FOLLOW DETOUR  DMS-1210  Page 1: I-395 NORTH   CLOSED AT   EXIT 170B  Page 2: USE ALT ROUTE

# **COORDINATING AGENCIES**

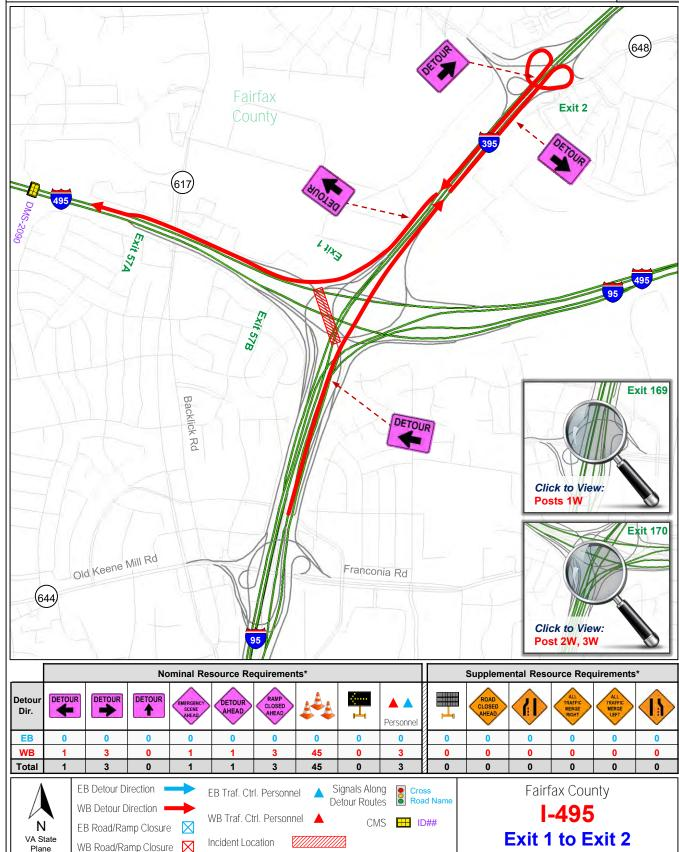
McConnell PSTOC	
Virginia State Police - Area Office 45	







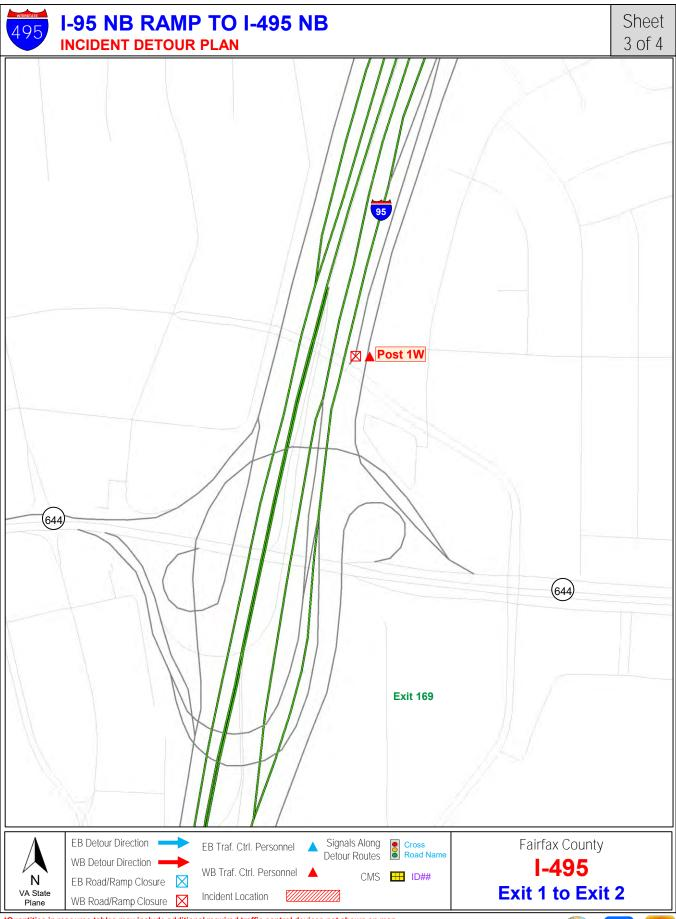
Sheet 2 of 4









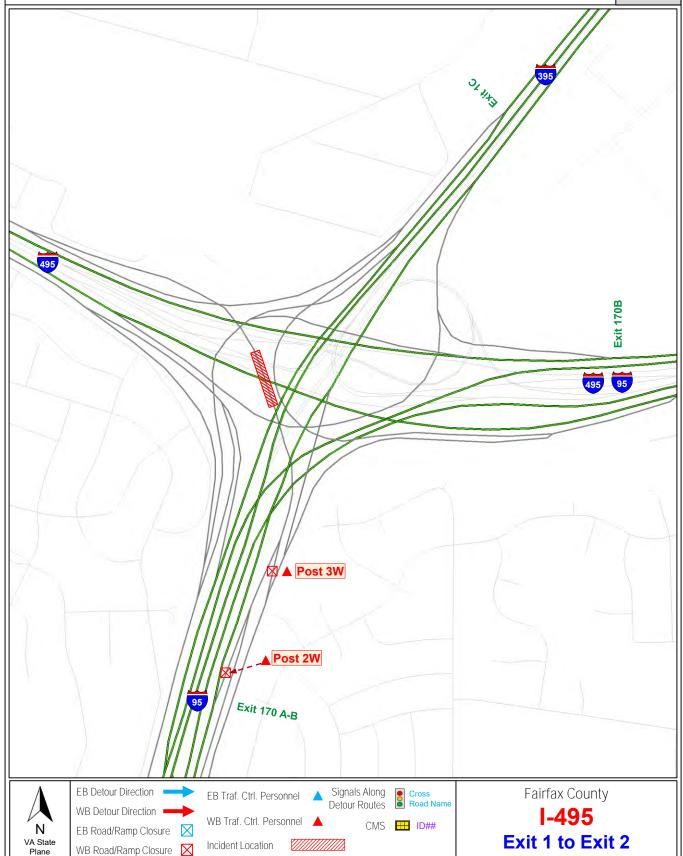








Sheet 4 of 4









### **I-66 EASTBOUND**

# TRAFFIC CONTROL POSTS

Post 1E – Close ramp indicated on map

Post 2E – Facilitate left-turn traffic from Rte 55 (John Marshall Hwy) EB onto US 15 (James Madison Hwy) NB

#### **DETOUR ROUTING INSTRUCTIONS**

- Take Exit 31 towards Rte 245 (Old Tavern Rd)
- Turn LEFT at the signal onto Rte 245 (Old Tavern Rd) NB
- Continue along Rte 245 (Old Tavern Rd) NB for 1.2
   mi
- Turn RIGHT onto Rte 55 (John Marshall Hwy) EB
- Continue along Rte 55 (John Marshall Hwy) EB for 8.3 mi
- Turn LEFT onto US 15 (James Madison Hwy) NB
- Continue along US 15 (James Madison Hwy) for 0.2
- Take RIGHT exit for the I-66 EB access ramp

#### CHANGEABLE MESSAGE SIGNS\*\*\*\*

PCMS; I-66 EB 1.0 mi. prior to Exit 31 Page 1: I-66 E | CLOSED | AHEAD Page 2: FOLLOW | DETOUR

PCMS; I-66 EB 3.0 mi. prior to Exit 28 Page 1: I-66 E | CLOSED | AT EX 31

Page 2: USE | ALT | ROUTE

#### **I-66 WESTBOUND**

TRAFFIC CONTROL POSTS

Post 1W - Close ramp indicated on map

Post 2W – Facilitate left-turn traffic from I-66 WB ramp onto US 15 (James Madison Hwy) SB

Post 3W – Facilitate left-turn traffic from Rte 55 (John Marshall Hwy) WB onto Rte 245 (Old Tavern Rd) SB

#### **DETOUR ROUTING INSTRUCTIONS**

- Take Exit 40 towards US 15 (James Madison Hwy)
- Turn LEFT onto US 15 (James Madison Hwy) SB
- Continue along US 15 (James Madison Hwy) for 0.3 mi.
- Turn RIGHT onto Rte 55 (John Marshall Hwy) WB
- Continue along Rte 55 (John Marshall Hwy) for 8.3
  mi
- Turn LEFT onto Rte 245 (Old Tavern Rd) SB
- Continue along Rte 245 (Old Tavern Rd) SB for 1.1 mi.
- Take RIGHT exit for the I-66 WB access ramp

#### CHANGEABLE MESSAGE SIGNS\*\*\*\*

PCMS; I-66 WB 1.0 mi. prior to Exit 40 Page 1: I-66 W | CLOSED | AHEAD Page 2: FOLLOW | DETOUR

PCMS; I-66 WB 3.0 mi. prior to Exit 40 Page 1: I-66 W | CLOSED | AT EX 40

Page 2: USE | ALT | ROUTE

DMS 1360; DMS 1920; DMS 1910; DMS 159; DMS 1860; DMS 1850; DMS 540; DMS 530; DMS 500; DMS 430; DMS

1540; DMS 1470; DMS 1480; DMS 1490; DMS 690

Page 1: I-66 WEST | CLOSED AT EXIT 40 | USE ALT ROUTE

### **COORDINATING AGENCIES**

McConnell PSTOC	
Virginia State Police – Area Office 11	
Prince William County Police	

Intersection	Operated By	Control Type*	Operation Type**
I-66 EB Ramp (Exit 40) @ US 15 (James Madison Hwy )	VDOT	Remote	TBC
I-66 WB Ramp (Exit 40) @ US 15 (James Madison Hwy)	VDOT	Remote	TBC
US 15 (James Madison Hwy) @ Rte 55 (John Marshall Hwy)	VDOT	Remote	TBC

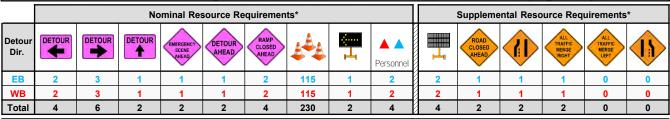
<sup>\*</sup> Control Type: Remote or On-Site

<sup>\*\*</sup> C = Coordinated; U = Uncoordinated; TBC = Time-Base Coordinated











**EB** Detour Direction WB Detour Direction EB Road/Ramp Closure



Incident Location



**Ⅲ** ID##

Prince William & Fauquier Counties **I-66** 

**Exit 31 & Exit 40** 







WB Road/Ramp Closure

Quantities in resource tables may include additional required traffic control devices not shown on map. Notes: (1) Implement the indicated traffic control setup as resources permit.

### **I-81 SOUTHBOUND**

#### TRAFFIC CONTROL POSTS

Post 1S – Close ramp indicated on map and facilitate leftturn traffic from I-81 SB off-ramp onto US 11 (Old Valley Pk) SB

Post 2S - Close ramp indicated on map

Post 3S – Facilitate left-turn traffic from Mt Olive Rd onto I-81 SB access ramp

Post 4S – Manage traffic at indicated location on map

#### **DETOUR ROUTING INSTRUCTIONS**

- Take Exit 298 to US 11 (Old Valley Pk) SB
- Continue along US 11 (Old Valley Pk) for 2.0 mi.
- Turn RIGHT onto Stover Ave SB
- Continue along Stover Ave onto Old Valley Pk for 4.8 mi.
- . Turn RIGHT onto Mt Olive Rd WB
- Continue along Mt Olive Rd WB for 1.0 mi.
- Turn LEFT onto I-81 SB access ramp

#### CHANGEABLE MESSAGE SIGNS

PCMS; I-81 SB, 1.0 mi. prior to Exit 298
Page 1: ROAD | CLOSED | AHEAD
Page 2: FOLLOW | DETOUR

PCMS; I-81 SB, 3.0 mi. prior to Exit 298
Page 1: ACCIDENT | CLOSED | AHEAD

Page 2: DETOUR | AHEAD

CMS ST-I-81 S 305; I-81 SB at MM 305.0

Page 1: ACCIDENT | ROAD CLOSED | AT EXIT 298

Page 2: USE | ALTERNATE | ROUTE PCMS; I-66 WB, 1.0 mi. prior to Exit 6 Page 1: I-81 S | CLOSED | AT EX298

Page 2: DETOUR | AHEAD

PCMS; I-66 WB, 5.0 mi. prior to Exit 6
Page 1: ACCIDENT | I-81 S | CLOSED

Page 2: USE | ALT | ROUTE

#### **I-81 NORTHBOUND**

#### TRAFFIC CONTROL POSTS

Post 1N - Close ramp indicated on map

Post 2N – Facilitate left-turn traffic from Mt Olive Rd onto US 11 (Old Valley Pk) NB

Post 3N – Facilitate left-turn traffic from US 11 (Stover Ave) NB onto US 11 (Old Valley Pk) NB

Posts 4N, 5N – Manage traffic at indicated locations on map

#### **DETOUR ROUTING INSTRUCTIONS**

- Take Exit 291 to Mt Olive Rd EB
- Continue along Mt Olive Rd for 0.8 mi.
- Turn LEFT onto US 11 (Old Valley Pk) NB
- US 11 (Old Valley Pk) becomes US 11 (Stover Ave); continue for 4.8 mi.
- Turn LEFT onto US 11 (Old Valley Pk) NB
- Continue along US 11 (Old Valley Pk) for 1.8 mi.
- Turn RIGHT onto I-81 NB access ramp

#### CHANGEABLE MESSAGE SIGNS

PCMS; I-81 NB, 1.0 mi. prior to Exit 291 Page 1: ROAD | CLOSED | AHEAD Page 2: FOLLOW | DETOUR

CMS ST-I-81 N 287; I-81 NB at MM 287.0
Page 1: ACCIDENT | ROAD CLOSED | AT EXIT 291

Page 2: DETOUR | AHEAD

### **COORDINATING AGENCIES**

- 1			
	VDOT TOC, Staunton	Warren County ECC	
l	VSP Division 2	Shenandoah County ECC	
ı	Frederick County ECC	Northern Virginia PSTOC	









Intersection	Operated By	Control Type*	Operation Type**
US 11 (Stover Ave) @ Holiday St	VDOT	Remote	С
US 55 (E King St) @ US 11 (Massanutten St)	VDOT	Remote	С
US 11 (Old Valley Pk) @ Radio Station Dr	VDOT	On-Site	U
US 55 (Strasburg Rd) @ US 340 / US 522 (Winchester Rd)	VDOT	Remote	С
US 340 / US 522 (Winchester Rd) @ E Duck St	VDOT	Remote	С
US 340 / US 522 (Winchester Rd) @ I-66 EB (on/off ramp)	VDOT	Remote	С
US 522 (Winchester Rd) @ I-66 WB (on/off ramp)	VDOT	Remote	С

<sup>\*</sup> Control Type: Remote or On-Site



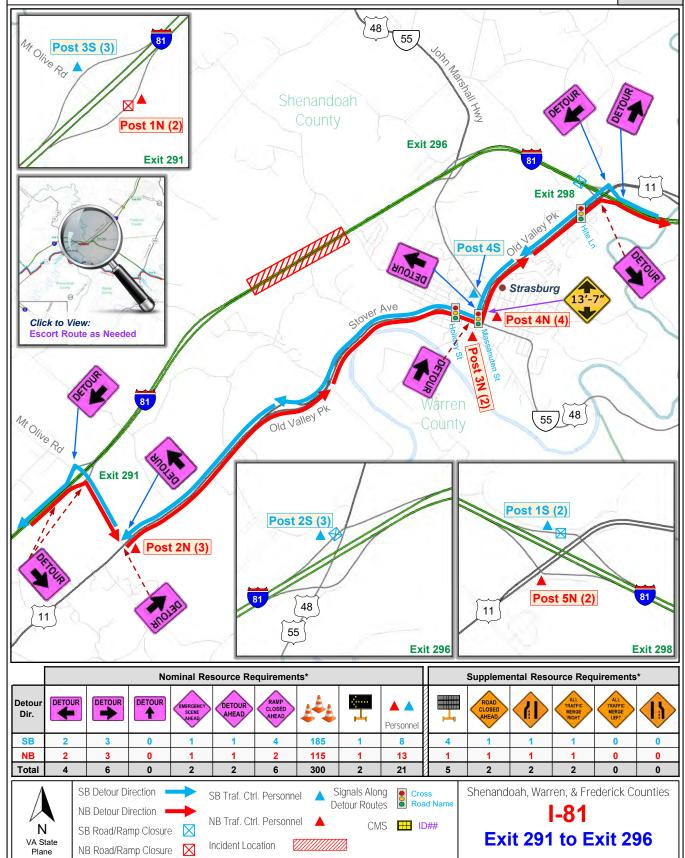






<sup>\*\*</sup> C = Coordinated; U = Uncoordinated; TBC = Time-Base Coordinated

Sheet 3 of 4









CMS

**Ⅲ** ID##



**Exit 291 to Exit 296** 





Ν

VA State

Plane

SB Road/Ramp Closure

NB Road/Ramp Closure

NB Traf. Ctrl. Personnel

Incident Location

#### **I-81 SOUTHBOUND**

#### TRAFFIC CONTROL POSTS

Post 1S – Close ramp indicated on map and facilitate leftturn traffic from I-81 SB off-ramp onto US 11 (Old Valley Pk) SB

Post 2S – Facilitate left-turn traffic from Mt Olive Rd onto I-81 SB access ramp

Post 3S - Manage traffic at indicated location on map

#### DETOUR ROUTING INSTRUCTIONS

- Take Exit 298 to US 11 (Old Valley Pk) SB
- Continue along US 11 (Old Valley Pk) for 2.0 mi.
- Turn RIGHT onto Stover Ave SB
- Continue along Stover Ave onto Old Valley Pk for 4.8 mi.
- Turn RIGHT onto Mt Olive Rd WB
- Continue along Mt Olive Rd WB for 1.0 mi.
- Turn LEFT onto I-81 SB access ramp

#### CHANGEABLE MESSAGE SIGNS

PCMS; I-81 SB, 1.0 mi. prior to Exit 298
Page 1: ROAD | CLOSED | AHEAD
Page 2: FOLLOW | DETOUR

PCMS; I-81 SB, 3.0 mi. prior to Exit 298
Page 1: ACCIDENT | CLOSED | AHEAD

Page 2: DETOUR | AHEAD

CMS ST-I-81 S 305; I-81 SB at MM 305.0

Page 1: ACCIDENT | ROAD CLOSED | AT EXIT 298

Page 2: USE | ALTERNATE | ROUTE PCMS; I-66 WB, 1.0 mi. prior to Exit 6 Page 1: I-81 S | CLOSED | AT EX298

Page 2: DETOUR | AHEAD

PCMS; I-66 WB, 5.0 mi. prior to Exit 6
Page 1: ACCIDENT | I-81 S | CLOSED

Page 2: USE | ALT | ROUTE

#### **I-81 NORTHBOUND**

#### TRAFFIC CONTROL POSTS

Post 1N – Close ramp indicated on map

Post 2N – Facilitate left-turn traffic from Mt Olive Rd onto US 11 (Old Valley Pk) NB

Post 3N – Facilitate left-turn traffic from US 11 (Stover Ave)

NB onto US 11 (Old Valley Pk) NB

Posts 4N, 5N – Manage traffic at indicated locations on map Post 6N – Close ramp indicated on map

#### **DETOUR ROUTING INSTRUCTIONS**

- Take Exit 291 to Mt Olive Rd EB
- Continue along Mt Olive Rd for 0.8 mi.
- Turn LEFT onto US 11 (Old Valley Pk) NB
- US 11 (Old Valley Pk) becomes US 11 (Stover Ave); continue for 4.8 mi.
- Turn LEFT onto US 11 (Old Valley Pk) NB
- Continue along US 11 (Old Valley Pk) for 1.8 mi.
- Turn RIGHT onto I-81 NB access ramp

#### **CHANGEABLE MESSAGE SIGNS**

PCMS; I-81 NB, 1.0 mi. prior to Exit 291 Page 1: ROAD | CLOSED | AHEAD Page 2: FOLLOW | DETOUR

CMS ST-I-81 N 287; I-81 NB at MM 287.0

Page 1: ACCIDENT | ROAD CLOSED | AT EXIT 291

Page 2: DETOUR | AHEAD

#### COORDINATING AGENCIES

	VDOT TOC, Staunton	Warren County ECC	
	VSP Division 2	Shenandoah County ECC	
ı	Frederick County ECC	Northern Virginia PSTOC	









Intersection	Operated By	Control Type*	Operation Type**
US 11 (Stover Ave) @ Holiday St	VDOT	Remote	С
US 55 (E King St) @ US 11 (Massanutten St)	VDOT	Remote	С
US 11 (E King St) @ Radio Station Dr	VDOT	On-Site	U
US 55 (Strasburg Rd) @ US 340 / US 522 (Winchester Rd)	VDOT	Remote	С
US 340 / US 522 (Winchester Rd) @ E Duck St	VDOT	Remote	С
US 340 / US 522 (Winchester Rd) @ I-66 EB (on/off ramp)	VDOT	Remote	С
US 522 (Winchester Rd) @ I-66 WB (on/off ramp)	VDOT	Remote	С

<sup>\*</sup> Control Type: Remote or On-Site



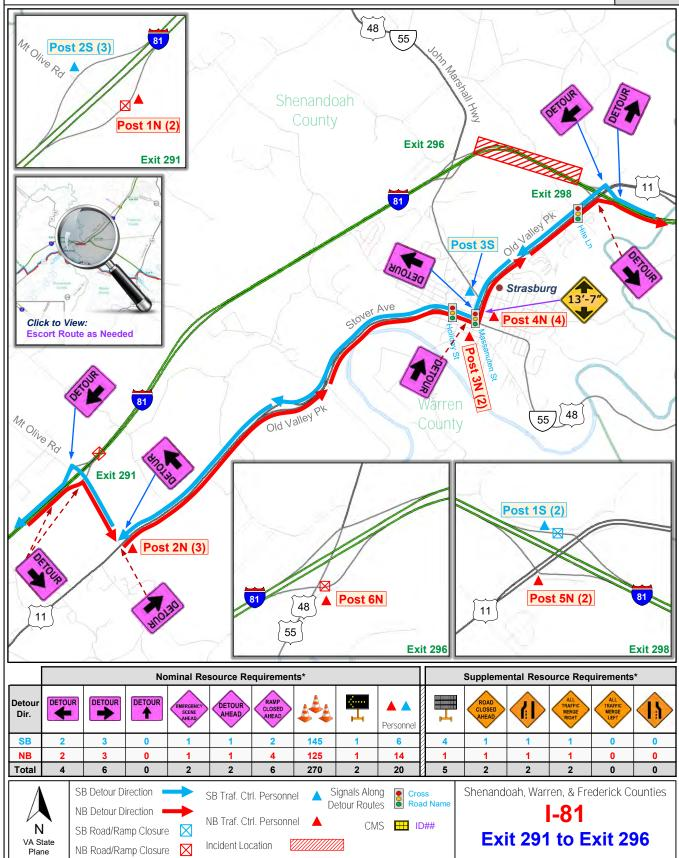






<sup>\*\*</sup> C = Coordinated; U = Uncoordinated; TBC = Time-Base Coordinated

Sheet 3 of 4









CMS

**Ⅲ** ID##



**Exit 291 to Exit 296** 





Ν

VA State

Plane

SB Road/Ramp Closure

NB Road/Ramp Closure

NB Traf. Ctrl. Personnel

Incident Location

#### **I-81 SOUTHBOUND**

TRAFFIC CONTROL POSTS

### Post 1S – Facilitate left-turn traffic from Rte 627 (Reliance Rd) NB onto US 11 (Valley Pk) SB

Post 2S - Manage traffic at indicated location on map

### DETOUR ROUTING INSTRUCTIONS (From I-81 SB)\*\*\*

- Take Exit 302 to Rte 627 (Reliance Rd) NB
- Continue along Rte 627 (Reliance Rd) for 0.4 mi.
- Turn LEFT onto US 11 (Main St) SB
- Continue along US 11 (Main St/Valley Pk) for 4.0 mi.
- Turn RIGHT onto I-81 SB access ramp

#### DETOUR ROUTING INSTRUCTIONS (I-66 WB to I-81 SB)\*\*\*

- Take Exit 1B and merge onto I-81 North
- Continue along I-81 for 2.0 mi.
- Take exit 302 then turn LEFT onto Rte 627 (Reliance Rd) WB
- Continue along Reliance Rd for 0.5 mi.
- Turn LEFT onto US 11 (Main St)
- Continue along US 11 (Main St/Valley Pk) for 4 mi.
- Turn RIGHT onto I-81 SB access ramp

#### \*\*\*DETOURS OCCUR SIMULTANEOUSLY

#### CHANGEABLE MESSAGE SIGNS\*\*\*\*

PCMS; I-81 SB, 1.0 mi. prior to Exit 302 Page 1: ROAD | CLOSED | AHEAD Page 2: FOLLOW | DETOUR

CMS ST-I-81 S 305; I-81 SB at MM 305.6

Page 1: ACCIDENT | ROAD CLOSED | AT EXIT 302

Page 2: DETOUR | AHEAD

PCMS; I-81 SB, 1.0 mi. prior to Exit 313 Page 1: ROAD | CLOSED | AT EX302

Page 2: USE | ALT | ROUTE PCMS; I-66 WB, 1.0 mi. prior to 1B Page 1: ROAD | CLOSED | AHEAD Page 2: FOLLOW | DETOUR

PCMS; I-66 WB, 3.0 mi. prior to Exit 1B Page 1: ACCIDENT | I-81 S | CLOSED Page 2: DETOUR | USE | I-81 N

#### **I-81 NORTHBOUND**

### TRAFFIC CONTROL POSTS

Post 1N - Close ramp indicated on map and facilitate leftturn traffic from I-81 NB off-ramp onto US 11 (Valley Pk) NB

Post 2N - Facilitate left-turn traffic from Rte 627 (Reliance Rd) SB onto I-81 NB access ramp

#### DETOUR ROUTING INSTRUCTIONS (From I-81 NB)\*\*\*

- Take Exit 298 to US 11 (Valley Pk) NB
- Continue along US 11 (Valley Pk) for 4.2 mi.
- Turn RIGHT onto Rte 627 (Reliance Rd) SB
- Continue along Rte 627 (Reliance Rd) for 0.5 mi.
- Turn LEFT onto I-81 NB access ramp

#### DETOUR ROUTING INSTRUCTIONS (I-81 NB to I-66 EB)\*\*\*

- Take Exit 298 to US 11 (Valley Pk) NB
- Continue along US 11 (Valley Pk/Main St) for 4.0 mi.
- Turn RIGHT onto Rte 627 (Reliance Rd) SB
- Continue along Rte 627 (Reliance Rd) for 0.5 mi.
- Turn RIGHT onto I-81 SB access ramp
- Continue on I-81 SB and follow signs to I-66 East

#### \*\*\* DETOURS OCCUR SIMULTANEOUSLY

#### CHANGEABLE MESSAGE SIGNS\*\*\*\*

PCMS; I-81 NB, 1.0 mi. prior to Exit 298 Page 1: ROAD | CLOSED | AHEAD

Page 2: FOLLOW | DETOUR

PCMS; I-81 NB, 2.0 mi. prior to Exit 296 Page 1: ACCIDENT | ROAD | CLOSED

Page 2: DETOUR | AHEAD

CMS ST-I-81 N 287; I-81 NB at MM 287.0

Page 1: ACCIDENT | ROAD CLOSED | AT EXIT 298

Page 2: TO I-66 EAST | USE | EXIT 298

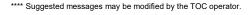
PCMS; Rte 627 EB, 1000 ft prior to I-81 SB ramp

Page 1: TO I-66 | USE | I-81 S Page 2: RIGHT | EXIT | AHEAD









### **COORDINATING AGENCIES**

VDOT TOC, Staunton	Warren County ECC	Winchester DPW
VSP Division 2	Shenandoah County ECC	Northern Virginia PSTOC
Frederick County ECC	Winchester ECC	

Intersection	Operated By	Control Type*	Operation Type**
US 11 (Stover Ave) @ Holiday St	VDOT	Remote	С
US 55 (E King St) @ US 11 (Massanutten St)	VDOT	Remote	С
US 55 (Strasburg Rd) @ US 340 / US 522 (Winchester Rd)	VDOT	Remote	С
US 340 / US 522 (Winchester Rd) @ E Duck St	VDOT	Remote	С
US 340 / US 522 (Winchester Rd) @ I-66 EB (on/off ramp)	VDOT	Remote	С
US 522 (Winchester Rd) @ I-66 WB (on/off ramp)	VDOT	Remote	С

<sup>\*</sup> Control Type: Remote or On-Site



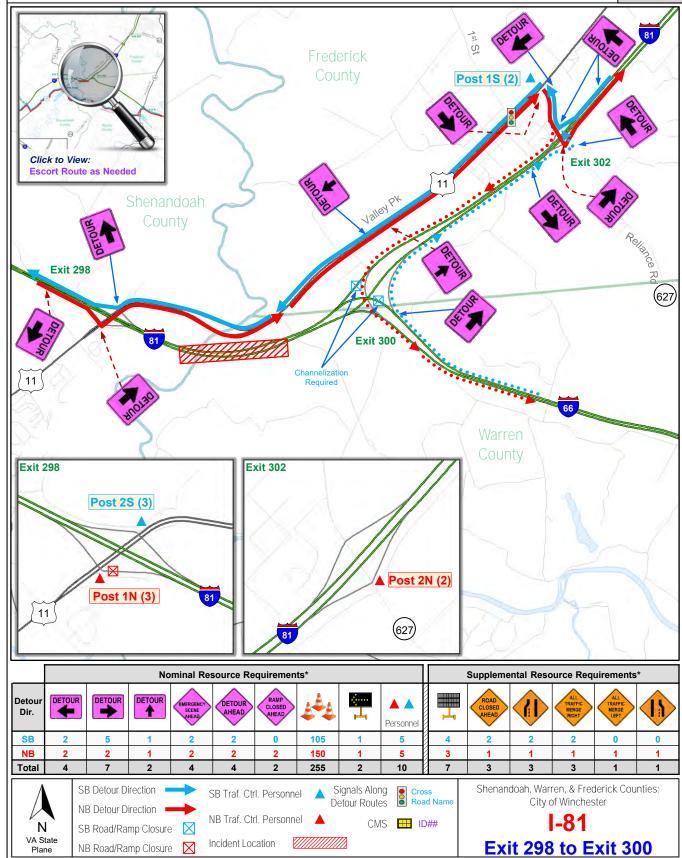






<sup>\*\*</sup> C = Coordinated; U = Uncoordinated; TBC = Time-Base Coordinated

Sheet 3 of 4









CMS

**Ⅲ** ID##



**Exit 298 to Exit 300** 





Ν

VA State

Plane

SB Road/Ramp Closure

NB Road/Ramp Closure

NB Traf. Ctrl. Personnel

Incident Location

Sheet 1 of 5

#### **I-81 SOUTHBOUND**

#### TRAFFIC CONTROL POSTS

Post 1S – Close ramp indicated on map

Post 2S – Facilitate left-turn traffic from Rte 627 (Reliance Rd) NB onto US 11 (Valley Pk) SB

Post 3S – Manage traffic from US 11 SB onto I-81 SB access ramp

Post 4S – Facilitate left-turn traffic from Rte 651 (Mt Olive Rd) WB onto I-81 SB access ramp

Posts 5S-7S – Manage traffic at indicated intersections on map

#### **I-81 NORTHBOUND**

TRAFFIC CONTROL POSTS

### Post 1N – Close ramp indicated on map and facilitate leftturn traffic from I-81 NB off-ramp onto US 11

(Valley Pk) NB Post 2N – Facilitate left-turn traffic from Rte 627 (Reliance

Rd) SB onto I-81 NB access ramp Post 3N – Manage traffic at I-81 NB off ramp and Rte 651 (Mt. Olive Rd)

Post 4N – Facilitate left-turn traffic from Rte 651 (Mt Olive

Rd) EB onto US 11 (Old Valley Pk) NB Post 5N – Close ramp indicated on map; manage traffic at

the intersection of US 522 and I-66 WB off ramp Post 6N – Facilitate left-turn traffic from US 340 / US 522 SB onto I-66 EB access ramp

Post 7N – Facilitate left-turn traffic from I-81 SB off-ramp onto US 17 / US 50 EB

Posts 8N-9N – Manage traffic at indicated intersections on

Post 10N – Facilitate left-turn traffic from US 55 (Strasburg Rd) EB onto US 340/US 522 (Winchester Rd) NB

### DETOUR ROUTING INSTRUCTIONS (From I-81 SB)\*\*\*

- Take Exit 302 to Rte 627 (Reliance Rd) NB
- Continue along Rte 627 (Reliance Rd) for 0.4 mi.
- Turn LEFT onto US 11 (Valley Pk) SB
- Continue along US 11 (Valley Pk) for 4.0 mi.
- Turn RIGHT onto I-81 SB access ramp

#### DETOUR ROUTING INSTRUCTIONS (I-66 WB to I-81 SB)\*\*\*

- Take Exit 6 to US 340 (Winchester Rd) SB
- Continue along US 340 (Winchester Rd) for 1.2 mi.
- Turn RIGHT onto US 55 (Strasburg Rd) WB
- Continue along US 55 (Strasburg Rd) for 10.2 mi.
- US 55 (Strasburg Rd) becomes US 11 (Valley Pk); continue along US 11 (Valley Pk) SB for 4.8 mi.
- Turn RIGHT onto Rte 651 (Mt Olive Rd) WB
- Continue along Rte 651 (Mt Olive Rd) for 1.0 mi.
- Turn LEFT for the I-81 SB access ramp

#### DETOUR ROUTING INSTRUCTIONS (I-66 WB to I-81 NB)\*\*\*

- Take Exit 6 to US 340 / US 522 (Stonewall Jackson Hwy) NB
- Continue along US 340 / US 522 (Stonewall Jackson Hwy) for 7.4 mi.
- US 340 / US 522 (Stonewall Jackson Hwy) becomes US 522 (Front Royal Pk); continue along US 522 (Front Royal Pk) NB for 7.4 mi.
- Proceed STRAIGHT for the I-81 NB access ramp

### \*\*\*DETOURS OCCUR SIMULTANEOUSLY

### DETOUR ROUTING INSTRUCTIONS (From I-81 NB)\*\*\*

- Take Exit 298 to US 11 (Valley Pk) NB
- Continue along US 11 (Valley Pk) for 4.2 mi.
- Turn RIGHT onto Rte 627 (Reliance Rd) SB
- Continue along Rte 627 (Reliance Rd) for 0.5 mi.
- Turn LEFT onto I-81 NB access ramp

#### DETOUR ROUTING INSTRUCTIONS (I-81 NB to I-66 EB)\*\*\*

- Take Exit 291 to Rte 651 (Mt Olive Rd) EB
- Continue along Rte 651 (Mt Olive Rd) for 0.8 mi.
- Turn LEFT onto US 11 (Valley Pk) NB
- Continue along US 11 (Valley Pk) for 4.8 mi.
- US 11 (Valley Pk) becomes US 55 (Strasburg Rd);
   continue along US 55 (Strasburg Rd) EB for 10.2 mi.
- Turn LEFT onto US 340 (Winchester Rd) NB
- Continue along US 340 (Winchester Rd) for 1.0 mi.
- Turn RIGHT for the I-66 EB access ramp

### DETOUR ROUTING INSTRUCTIONS (I-81 SB to I-66 EB)\*\*\*

- Take Exit 313 for US 17 / US 50 EB
- Continue along US 17 / US 50 for 0.2 mi.
- Turn RIGHT onto US 522 (Front Royal Pk) SB
- Continue along US 522 (Front Royal Pk) for 7.4 mi.
- US 522 (Front Royal Pk) becomes US 340 / US 522 (Stonewall Jackson Hwy); continue along US 340 / US 522 (Stonewall Jackson Hwy) SB for 7.6 mi.
- Turn LEFT for the I-66 EB access ramp

\*\*\* DETOURS OCCUR SIMULTANEOUSLY









Sheet 2 of 5

#### **I-81 SOUTHBOUND**

#### CHANGEABLE MESSAGE SIGNS\*\*\*\*

PCMS; I-81 SB, 1.0 mi. prior to Exit 302 Page 1: ROAD | CLOSED | AHEAD Page 2: FOLLOW | DETOUR

CMS ST-I-81 S 305; I-81 SB at MM 305.6

Page 1: ACCIDENT | ROAD CLOSED | AT EXIT 302

Page 2: DETOUR | AHEAD

PCMS; I-81 SB, 2.0 mi. prior to Exit 313 Page 1: ROAD | CLOSED | AT EX302

Page 2: USE | ALT | ROUTE

PCMS; I-66 WB, 0.5 mi. prior to Exit 6
Page 1: USE | US340 S | TO I-81S
Page 2: USE | US340 N | TO I-81N
PCMS; I-66 WB, 1.0 mi. prior to Exit 6
Page 1: ROAD | CLOSED | AHEAD
Page 2: FOLLOW | DETOUR
PCMS; I-66 WB, 5.0 mi. prior to Exit 6

Page 1: ACCIDENT | I-81 | CLOSED

Page 2: DETOUR | AHEAD

### **I-81 NORTHBOUND**

CHANGEABLE MESSAGE SIGNS\*\*\*\*

PCMS; I-81 NB, 1.0 mi. prior to Exit 298

Page 1: ROAD | CLOSED | AHEAD

Page 2: FOLLOW | DETOUR

PCMS; I-81 NB, 2.0 mi. prior to Exit 296
Page 1: ACCIDENT | ROAD | CLOSED

Page 2: DETOUR | AHEAD

CMS ST-I-81 N 287; I-81 NB at MM 287.0

Page 1: ACCIDENT | ROAD CLOSED | AT EXIT 298

Page 2: USE | EXIT 291 | TO I-66 EAST PCMS; I-81 NB, 2.0 mi. prior to Exit 291 Page 1: I-81 | CLOSED | AT EX298 Page 2: USE | EXIT 291 | TO I-66E

#### **COORDINATING AGENCIES**

VDOT TOC, Staunton	Warren County ECC	Winchester DPW
VSP Division 2	Shenandoah County ECC	VDOT PSTOC - Northern Virginia
Frederick County ECC	Winchester ECC	

Intersection	Operated By	Control	Operation
US 11 (Valley Pk) @ 1st St	VDOT	Type* On-Site	Type**
US 11 (Stover Ave) @ Holiday St	VDOT	Remote	C
US 55 (E King St) @ US 11 (Massanutten St)	VDOT	Remote	С
US 55 (Strasburg Rd) @ US 340 (N Shenandoah Ave)	VDOT	Remote	С
US 522 (Winchester Rd) @ E Duck St	VDOT	Remote	С
US 522 (Winchester Rd) @ I-66 EB (on/off ramp)	VDOT	Remote	С
US 522 (Winchester Rd) @ I-66 WB (on/off ramp)	VDOT	Remote	С
US 522 (Winchester Rd) @ County Club Rd	VDOT	Remote	С
US 522 (Winchester Rd) @ Rte 627 (Reliance Rd)	VDOT	On-Site	U
US 522 (Winchester Rd) @ Shadows Dr	VDOT	On-Site	U
US 522 (Winchester Rd) @ Toray Dr	VDOT	On-Site	U
US 522 (Winchester Rd) @ Fairground Rd	VDOT	Remote	U
US 522 (Winchester Rd) @ Lake Frederick Dr	VDOT	On-Site	U
US 522 (Winchester Rd) @ US 340 (Lord Fairfax Hwy)	VDOT	On-Site	U
US 522 (Winchester Rd) @ Maranto Manor Dr	VDOT	On-Site	U
US 522 (Winchester Rd) @ Tasker Rd	VDOT	On-Site	U
US 522 (Winchester Rd) @ Macedonia Church Rd	VDOT	On-Site	U

<sup>\*</sup> Control Type: Remote or On-Site

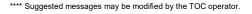
<sup>\*\*</sup> C = Coordinated; U = Uncoordinated; TBC = Time-Base Coordinated











Sheet 3 of 5

## SIGNALS ALONG DETOUR ROUTES (CONT.)

Intersection	Operated By	Control Type*	Operation Type**
US 522 (Winchester Rd) @ Justes Dr	VDOT	Remote	С
US 522 (Winchester Rd) @ Papermill Rd	VDOT	Remote	С
US 522 (Winchester Rd) @ Airport Rd	VDOT	On-Site	U
US 522 (Winchester Rd) @ Costello Dr	VDOT	Remote	С
US 522 (Winchester Rd) @ Delco Plaza	VDOT	Remote	С
US 522 (Winchester Rd) @ US 17 / US 50 (Millwood Pk)	VDOT	Remote	С
I-81 SB (on/off ramp) @ US 17 (Millwood Ave)	VDOT	Remote	С

<sup>\*</sup> Control Type: Remote or On-Site

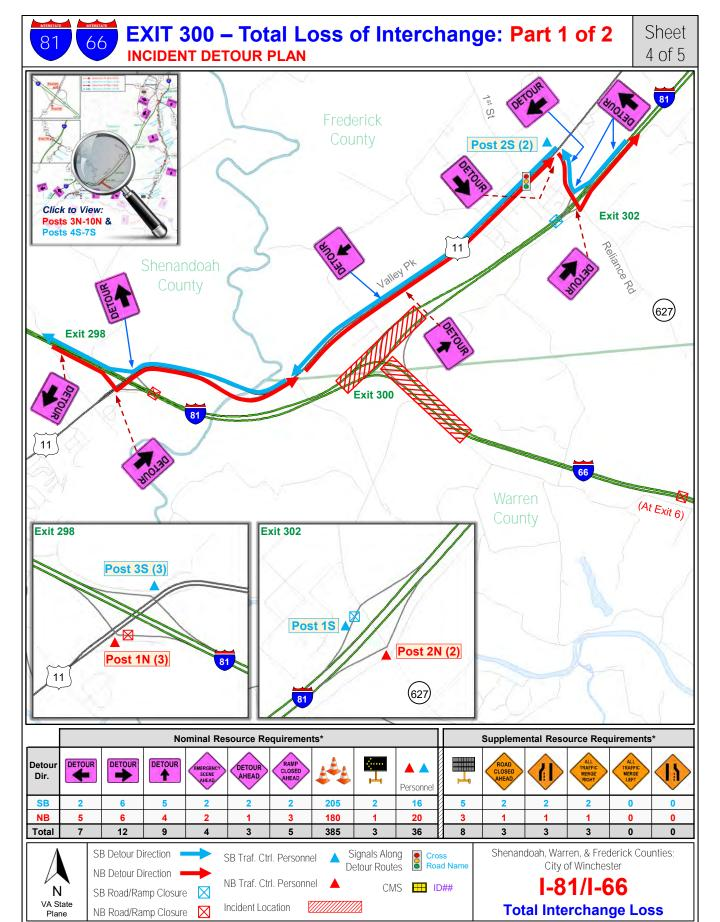








<sup>\*\*</sup> C = Coordinated; U = Uncoordinated; TBC = Time-Base Coordinated









EXIT 300 - Total Loss of Interchange: Part 2 of 2 Sheet **INCIDENT DETOUR PLAN** 5 of 5 Post 5N (2) Wincheste 50 Post 5S (3) Post 4S (3) Exit 315 **Exit 313** DETOUR Post 3N (2) 522 (651) 37 Exit 6 50 **Exit 291** 17 **Exit 310** Post 8N (2) Post 6S (2) Exit 307 Post 9N (2 340 50 522 **Exit 313** 48 **Exit 302** DETOUR 55 **Exit 296** Exit 300 **Exit 298** Strasburg **Exit 291** ost 4N (3) 11 Front Royal Detour from I-81 SB to I-66 EB Detour from I-66 WB to I-81 NB Detour from I-81 NB to I-66 EB 340 Detour from I-66 WB to I-81 SB 522 SB Detour Direction Shenandoah, Warren, & Frederick Counties; SB Traf. Ctrl. Personnel City of Winchester **Detour Routes** NB Detour Direction NB Traf. Ctrl. Personnel I-81/I-66 CMS **Ⅲ** ID## Ν SB Road/Ramp Closure VA State Incident Location **Total Interchange Loss** NB Road/Ramp Closure Plane







## TRAFFIC CONTROL POSTS

Post 1S - Close ramp indicated on map

Post 2S – Facilitate left-turn traffic from Rte 627 (Reliance Rd) NB onto US 11 (Valley Pk) SB

Post 3S – Manage traffic from US 11 SB onto I-81 SB access ramp

Post 4S – Facilitate left-turn traffic from I-81 SB off-ramp onto US 17 / US 50 EB

Post 5S-7S – Manage traffic at indicated locations on map Post 8S – Facilitate left-turn traffic from US 340 / US 522 SB onto I-66 EB access ramp

### DETOUR ROUTING INSTRUCTIONS (From I-81 SB)\*\*\*

- Take Exit 302 to Rte 627 (Reliance Rd) NB
- Continue along Rte 627 (Reliance Rd) for 0.4 mi.
- Turn LEFT onto US 11 (Valley Pk) SB
- Continue along US 11 (Valley Pk) for 4.0 mi.
- Turn RIGHT onto I-81 SB access ramp

## DETOUR ROUTING INSTRUCTIONS (To I-66 EB)\*\*\*

- Take Exit 313 for US 17 / US 50 EB
- Continue along US 17 / US 50 for 0.2 mi.
- Turn RIGHT onto US 522 (Front Royal Pk) SB
- Continue along US 522 (Front Royal Pk) for 7.4 mi.
- US 522 (Front Royal Pk) becomes US 340 / US 522 (Stonewall Jackson Hwy); continue along US 340 / US 522 (Stonewall Jackson Hwy) SB for 7.6 mi.
- Turn LEFT for the I-66 EB access ramp

### \*\*\*DETOURS OCCUR SIMULTANEOUSLY

### CHANGEABLE MESSAGE SIGNS\*\*\*\*

PCMS; I-81 SB, 1.0 mi. prior to Exit 302
Page 1: ROAD | CLOSED | AHEAD

Page 2: FOLLOW | DETOUR

CMS ST-I-81 S 305; I-81 SB at MM 305.6

Page 1: ACCIDENT | ROAD CLOSED | AT EXIT 302

Page 2: DETOUR | AHEAD

PCMS; I-81 SB, 2.0 mi. prior to Exit 313
Page 1: ROAD | CLOSED | AT EX302
Page 2: TO I-66 | USE | EXIT 313

## **I-81 NORTHBOUND**

## TRAFFIC CONTROL POSTS

Post 1N – Facilitate left-turn traffic from I-81 NB off-ramp onto US 11 (Valley Pk) NB

Post 2N – Facilitate left-turn traffic from Rte 627 (Reliance Rd) SB onto I-81 NB access ramp

Post 3N-5N – Manage traffic at indicated locations on map

## DETOUR ROUTING INSTRUCTIONS (From I-81 NB)\*\*\*

- Take Exit 298 to US 11 (Valley Pk) NB
- Continue along US 11 (Valley Pk) for 4.2 mi.
- Turn RIGHT onto Rte 627 (Reliance Rd) SB
- Continue along Rte 627 (Reliance Rd) for 0.5 mi.
- Turn LEFT onto I-81 NB access ramp

## DETOUR ROUTING INSTRUCTIONS (From I-66 WB)\*\*\*

- Take Exit 6 to US 340 / US 522 (Stonewall Jackson Hwy) NB
- Continue along US 340 / US 522 (Stonewall Jackson Hwy) for 7.4 mi.
- US 340 / US 522 (Stonewall Jackson Hwy) becomes
   US 522 (Front Royal Pk); continue along US 522
   (Front Royal Pk) NB for 7.4 mi.
- Proceed STRAIGHT for the I-81 NB access ramp

### \*\*\* DETOURS OCCUR SIMULTANEOUSLY

## CHANGEABLE MESSAGE SIGNS\*\*\*\*

PCMS; I-81 NB, 1.0 mi. prior to Exit 300

Page 1: ROAD | CLOSED | AHEAD

Page 2: FOLLOW | DETOUR

PCMS; I-81 NB, 2.0 mi. prior to Exit 298

Page 1: ACCIDENT | ROAD | CLOSED

Page 2: TO I-81N | USE | EXIT 298

CMS ST-I-81 N 287; I-81 NB at MM 287.0

Page 1: ACCIDENT | ROAD CLOSED | AT EXIT 300

Page 2: TO I-81N | USE EXIT 298 | TO US 11 N

PCMS; I-66 WB, 2.0 mi. prior to Exit 6

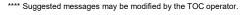
Page 1: ACCIDENT | I-81 N | CLOSED

Page 2: TO I-81N | USE | US 340 N









## **COORDINATING AGENCIES**

VDOT TOC, Staunton	Warren County ECC	Winchester DPW
VSP Division 2	Shenandoah County ECC	Northern Virginia PSTOC
Frederick County ECC	Winchester ECC	

Intersection	Operated By	Control Type*	Operation Type**
US 11 (Valley Pk) @ 1st St	VDOT	On-Site	U
US 522 (Winchester Rd) @ I-66 EB (on/off ramp)	VDOT	Remote	С
US 522 (Winchester Rd) @ I-66 WB (on/off ramp)	VDOT	Remote	С
US 522 (Winchester Rd) @ County Club Rd	VDOT	Remote	С
US 522 (Winchester Rd) @ Rte 627 (Reliance Rd)	VDOT	On-Site	U
US 522 (Winchester Rd) @ Shadows Dr	VDOT	On-Site	U
US 522 (Winchester Rd) @ Toray Dr	VDOT	On-Site	U
US 522 (Winchester Rd) @ Fairground Rd	VDOT	Remote	U
US 522 (Winchester Rd) @ Lake Frederick Dr	VDOT	On-Site	U
US 522 (Winchester Rd) @ US 340 (Lord Fairfax Hwy)	VDOT	On-Site	U
US 522 (Winchester Rd) @ Maranto Manor Dr	VDOT	On-Site	U
US 522 (Winchester Rd) @ Tasker Rd	VDOT	On-Site	U
US 522 (Winchester Rd) @ Macedonia Church Rd	VDOT	On-Site	U
US 522 (Winchester Rd) @ Justes Dr	VDOT	Remote	С
US 522 (Winchester Rd) @ Papermill Rd	VDOT	Remote	С
US 522 (Winchester Rd) @ Airport Rd	VDOT	On-Site	U
US 522 (Winchester Rd) @ Costello Dr	VDOT	Remote	С
US 522 (Winchester Rd) @ Delco Plaza	VDOT	Remote	С
US 522 (Winchester Rd) @ US 17 / US 50 (Millwood Pk)	VDOT	Remote	С
I-81 SB (on/off ramp) @ US 17 (Millwood Ave)	VDOT	Remote	С

<sup>\*</sup> Control Type: Remote or On-Site



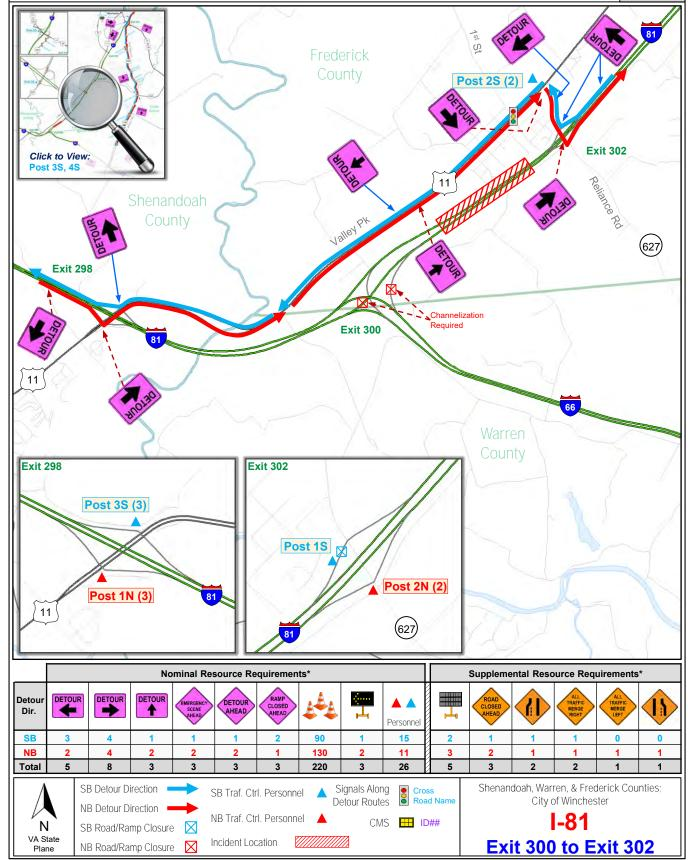






<sup>\*\*</sup> C = Coordinated; U = Uncoordinated; TBC = Time-Base Coordinated

Sheet 3 of 4





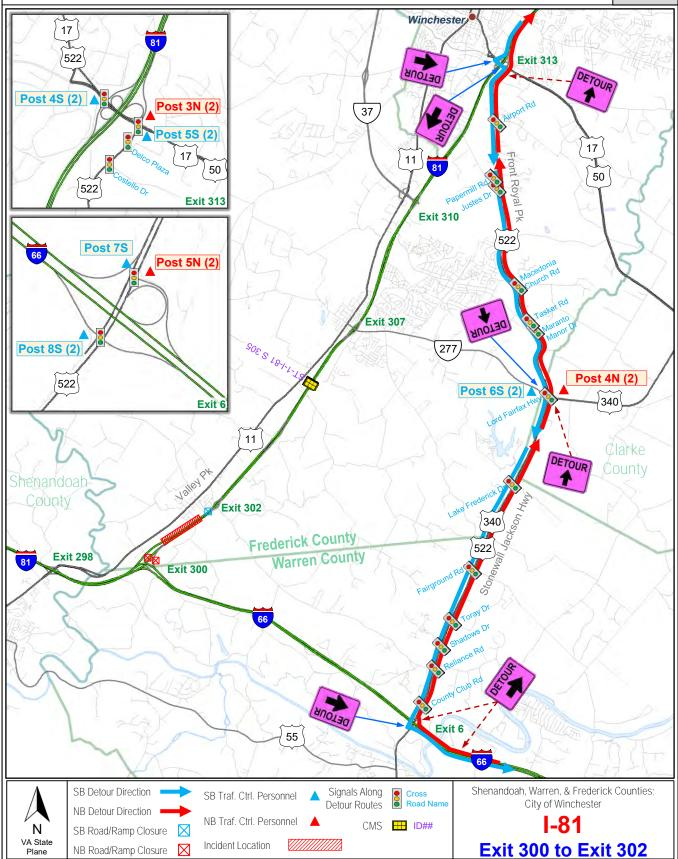




# BETWEEN EXIT 300 & EXIT 302: Part 2 of 2

**INCIDENT DETOUR PLAN** 

Sheet 4 of 4









## TRAFFIC CONTROL POSTS

Post 1S – Facilitate thru traffic from the I-81 SB off-ramp onto I-81 SB on-ramp

### **DETOUR ROUTING INSTRUCTIONS**

- Take Exit 302 to Rte 627 (Reliance Rd)
- Proceed STRAIGHT onto I-81 SB access ramp

## CHANGEABLE MESSAGE SIGNS\*\*\*\*

PCMS; I-81 SB, 1.0 mi. prior to Exit 302 Page 1: ROAD | CLOSED | AHEAD Page 2: FOLLOW | DETOUR

CMS ST-I-81 S 305; I-81 SB at MM 305.0 Page 1: ACCIDENT | CLOSED | AHEAD

Page 2: DETOUR | AHEAD

PCMS; I-81 SB, 1.0 mi. prior to Exit 307 Page 1: ACCIDENT | ROAD | CLOSED

Page 2: USE | ALT | ROUTE

### I-81 NORTHBOUND

## TRAFFIC CONTROL POSTS

Post 1N – Facilitate thru traffic from the I-81 NB off-ramp onto I-81 NB on-ramp

### **DETOUR ROUTING INSTRUCTIONS**

- Take Exit 302 to Rte 627 (Reliance Rd)
- Proceed STRAIGHT onto I-81 NB access ramp

## CHANGEABLE MESSAGE SIGNS\*\*\*\*

PCMS; I-81 NB, 1.0 mi. prior to Exit 302 Page 1: ROAD | CLOSED | AHEAD Page 2: FOLLOW | DETOUR

CMS ST-I-81 N 301.9; I-81 NB at MM 301.9

Page 1: ROAD | CLOSED | AHEAD

Page 2: FOLLOW | DETOUR

PCMS; I-81 NB, 2.0 mi. prior to Exit 302 Page 1: ACCIDENT | ROAD | CLOSED

Page 2: DETOUR | AHEAD

PCMS; I-66 WB, 1.0 mi. prior to Exit 1B Page 1: ACCIDENT | I-81 N | CLOSED

Page 2: FOLLOW | DETOUR

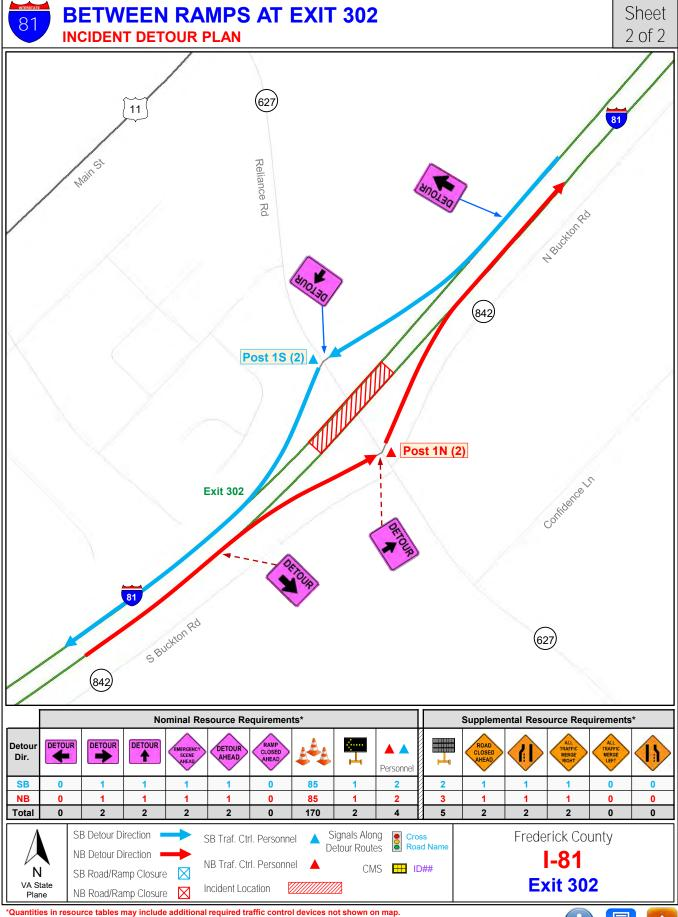
## **COORDINATING AGENCIES**

VDOT TOC, Staunton	
VSP Division 2	
Frederick County ECC	















## TRAFFIC CONTROL POSTS

Post 1S – Close ramp indicated on map

Post 2S - Close ramp indicated on map

Post 3S – Close ramp indicated on map

Posts 4S, 5S – Manage traffic at indicated location on map

Post 6S – Facilitate left-turn traffic from US 11 (Valley Pk) SB onto Rte 627 (Reliance Rd) SB

### **DETOUR ROUTING INSTRUCTIONS**

- Take Exit 310 to Rte 37 NB
- Continue along Rte 37 for 0.2 mi.
- Take RIGHT exit to US 11 (Valley Pk) SB
- Continue along US 11 (Valley Pk) for 7.7 mi.
- Turn LEFT onto Rte 627 (Reliance Rd) SB
- Continue along Rte 627 (Reliance Rd) for 0.4 mi.
- Turn RIGHT onto I-81 SB access ramp

### CHANGEABLE MESSAGE SIGNS\*\*\*\*

PCMS; I-81 SB, 1.0 mi. prior to Exit 310 Page 1: ROAD | CLOSED | AHEAD

Page 2: FOLLOW | DETOUR

PCMS; I-81 SB, 1.0 mi. prior to Exit 313
Page 1: ACCIDENT | ROAD | CLOSED

Page 2: USE | ALT | ROUTE

CMS ST-I-81 S 323; I-81 SB at MM 323

Page 1: ACCIDENT | ROAD CLOSED | AT EXIT 310

Page 2: USE | ALTERNATE | ROUTE

## **I-81 NORTHBOUND**

## TRAFFIC CONTROL POSTS

Post 1N – Close ramp indicated on map and facilitate leftturn traffic from I-81 NB off-ramp onto Rte 627 (Reliance Rd) NB

Post 2N – Manage traffic at indicated location on map

Post 3N – Facilitate left-turn traffic from Rte 37 SB onto I-81 NB access ramp

Post 4N – Facilitate left-turn traffic from US 11 (Valley Pk) onto the Rte 37 SB access ramp

## **DETOUR ROUTING INSTRUCTIONS**

- Take Exit 302 to Rte 627 (Reliance Rd) NB
- Continue along Rte 627 (Reliance Rd) for 0.5 mi.
- Turn RIGHT onto US 11 (Valley Pk) NB
- Continue along US 11 (Valley Pk) for 7.4 mi.
- Turn LEFT onto the Rte 37 SB access ramp
- Continue along Rte 37 for 0.3 mi.
- Turn LEFT onto I-81 NB access ramp

### CHANGEABLE MESSAGE SIGNS\*\*\*\*

CMS ST-I-81 N 301.9; I-81 NB at MM 301.9

Page 1: DETOUR | TURN LEFT | ONTO RTE 627

PCMS; I-81 NB, 1.0 mi. prior to Exit 302 Page 1: ROAD | CLOSED | AHEAD

Page 2: FOLLOW | DETOUR

PCMS; I-81 NB, 1.0 mi. prior to Exit 298
Page 1: ACCIDENT | ROAD | CLOSED

Page 2: USE | ALT | ROUTE

PCMS; I-66 WB, 1.0 mi. prior to Exit 1B Page 1: ACCIDENT | I-81 N | CLOSED

Page 2: FOLLOW | DETOUR

#### COORDINATING AGENCIES

VDOT TOC, Staunton	
VSP Division 2	
Frederick County ECC	

Intersection	Operated By	Control Type*	Operation Type**
I-81 SB (on/off ramp) @ Rte 37	VDOT	On-Site	С
I-81 NB (on/off ramp) @ Rte 37	VDOT	On-Site	С
US 11 (Valley Pk) @ Rte 37 (SB off-ramp)	VDOT	Remote	U
US 11 (Valley Pk) @ Rte 277 (Fairfax Pk)	VDOT	Remote	С

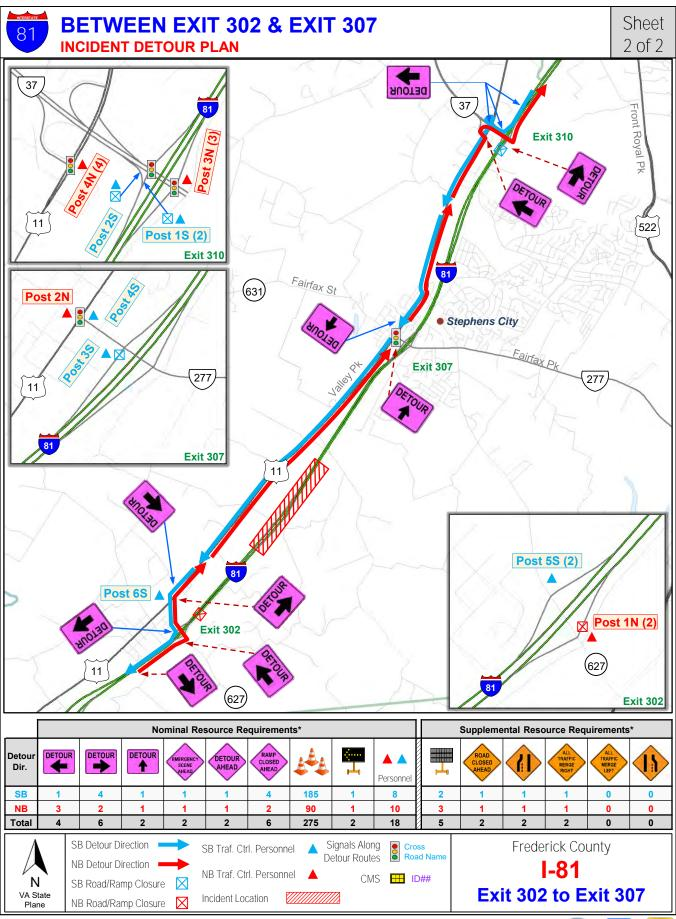
<sup>\*</sup> Control Type: Remote or On-Site

<sup>\*\*</sup> C = Coordinated; U = Uncoordinated; TBC = Time-Base Coordinated















## TRAFFIC CONTROL POSTS

Post 1S – Facilitate thru traffic from the I-81 SB off-ramp onto I-81 SB on-ramp

### **DETOUR ROUTING INSTRUCTIONS**

- Take Exit 307 to Rte 277 (Fairfax Pk)
- Proceed STRAIGHT onto I-81 SB access ramp

### CHANGEABLE MESSAGE SIGNS\*\*\*\*

PCMS; I-81 SB, 1.0 mi. prior to Exit 307 Page 1: ROAD | CLOSED | AHEAD Page 2: FOLLOW | DETOUR

PCMS; I-81 SB, 1.0 mi. prior to Exit 310
Page 1: ACCIDENT | ROAD | CLOSED

Page 2: USE | ALT | ROUTE

## **I-81 NORTHBOUND**

## TRAFFIC CONTROL POSTS

Post 1N – Facilitate thru traffic from the I-81 NB off-ramp onto I-81 NB on-ramp

### **DETOUR ROUTING INSTRUCTIONS**

- Take Exit 307 to Rte 277 (Fairfax Pk)
- Proceed STRAIGHT onto I-81 NB access ramp

## CHANGEABLE MESSAGE SIGNS\*\*\*\*

PCMS; I-81 NB, 1.0 mi. prior to Exit 307
Page 1: ROAD | CLOSED | AHEAD
Page 2: FOLLOW | DETOUR

PCMS: I 84 NB, 1.0 mi. prior to Exit 303

PCMS; I-81 NB, 1.0 mi. prior to Exit 302 Page 1: ACCIDENT | ROAD | CLOSED

Page 2: USE | ALT | ROUTE

### COORDINATING AGENCIES

VDOT TOC, Staunton	
VSP Division 2	
Frederick County ECC	

Intersection	Operated By	Control Type*	Operation Type**
I-81 SB @ Rte 277 (Fairfax Pk)	VDOT	Remote	С
I-81 NB @ Rte 277 (Fairfax Pk)	VDOT	Remote	С

<sup>\*</sup> Control Type: Remote or On-Site



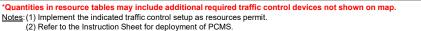




<sup>\*\*</sup> C = Coordinated; U = Uncoordinated; TBC = Time-Base Coordinated

**Detour Routes** 

CMS Ⅲ ID##



NB Traf. Ctrl. Personnel

Incident Location

NB Detour Direction

SB Road/Ramp Closure

NB Road/Ramp Closure

Ν

VA State

Plane



**I-81** 

**Exit 307** 





## TRAFFIC CONTROL POSTS

Post 1S - Close ramp indicated on map

Post 2S - Close ramp indicated on map

Posts 3S, 4S - Manage traffic at indicated location on map

Post 5S – Facilitate left-turn traffic from US 11 (Valley Pk)

## SB onto Rte 627 (Reliance Rd) SB

### **I-81 NORTHBOUND**

## TRAFFIC CONTROL POSTS

Post 1N – Close ramp indicated on map and facilitate leftturn traffic from I-81 NB off-ramp onto Rte 627 (Reliance Rd) NB

Post 2N - Manage traffic at indicated location on map

Post 3N – Close ramp indicated on map

Post 4N – Facilitate left-turn traffic from Rte 37 SB onto I-81 NB access ramp

Post 5N – Facilitate left-turn traffic from US 11 (Valley Pk) onto the Rte 37 SB access ramp

### **DETOUR ROUTING INSTRUCTIONS**

- Take Exit 310 to Rte 37 NB
- Continue along Rte 37 for 0.2 mi.
- Take RIGHT exit to US 11 (Valley Pk) SB
- Continue along US 11 (Valley Pk) for 7.7 mi.
- Turn LEFT onto Rte 627 (Reliance Rd) SB
- Continue along Rte 627 (Reliance Rd) for 0.4 mi.
- Turn RIGHT onto I-81 SB access ramp

#### **DETOUR ROUTING INSTRUCTIONS**

- Take Exit 302 to Rte 627 (Reliance Rd) NB
- Continue along Rte 627 (Reliance Rd) for 0.5 mi.
- Turn RIGHT onto US 11 (Valley Pk) NB
- Continue along US 11 (Valley Pk) for 7.4 mi.
- Turn LEFT onto the Rte 37 SB access ramp
- Continue along Rte 37 for 0.3 mi.
- Turn LEFT onto I-81 NB access ramp

### CHANGEABLE MESSAGE SIGNS\*\*\*\*

PCMS; I-81 SB, 1.0 mi. prior to Exit 310 Page 1: ROAD | CLOSED | AHEAD Page 2: FOLLOW | DETOUR

PCMS; I-81 SB, 1.0 mi. prior to Exit 313
Page 1: ACCIDENT | ROAD | CLOSED

Page 2: USE | ALT | ROUTE

CMS ST-I-81 S 323; I-81 SB at MM 323

Page 1: ACCIDENT | ROAD CLOSED | AT EXIT 310

Page 2: USE | ALTERNATE | ROUTE

## CHANGEABLE MESSAGE SIGNS\*\*\*\*

CMS ST-I-81 N 301.9; I-81 NB at MM 301.9

Page 1: DETOUR | TURN LEFT | ONTO RTE 627

PCMS; I-81 NB, 1.0 mi. prior to Exit 302 Page 1: ROAD | CLOSED | AHEAD Page 2: FOLLOW | DETOUR

PCMS; I-81 NB, 1.0 mi. prior to Exit 298 Page 1: ACCIDENT | ROAD | CLOSED

Page 2: USE | ALT | ROUTE

## COORDINATING AGENCIES

VDOT TOC, Staunton	
VSP Division 2	
Frederick County ECC	

Intersection	Operated By	Control Type*	Operation Type**
I-81 SB (on/off ramp) @ Rte 37	VDOT	Remote	С
I-81 NB (on/off ramp) @ Rte 37	VDOT	Remote	С
US 11 (Valley Pk) @ Rte 37 (SB off-ramp)	VDOT	Remote	U
US 11 (Valley Pk) @ Rte 277 (Fairfax Pk)	VDOT	Remote	С

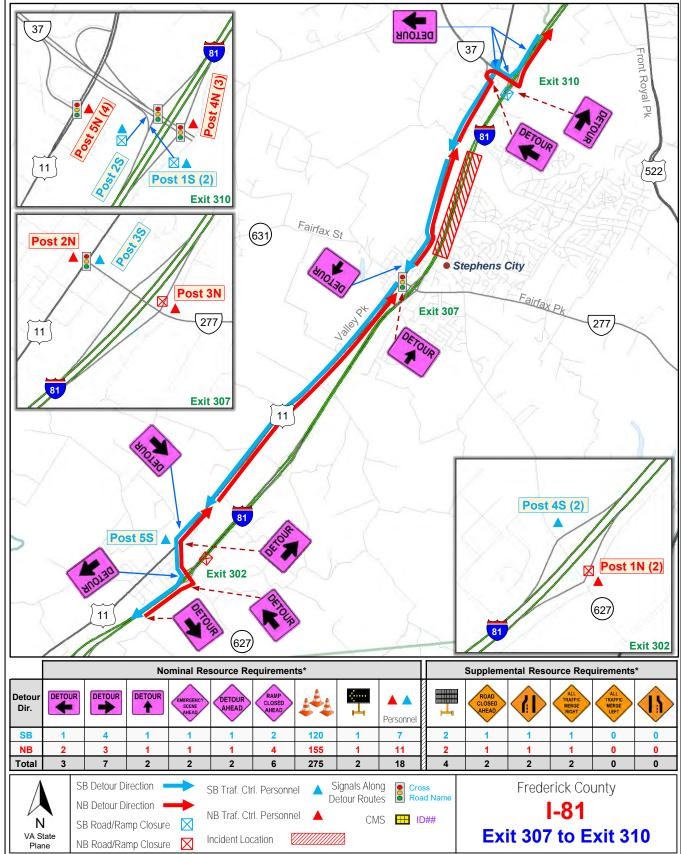
<sup>\*</sup> Control Type: Remote or On-Site







<sup>\*\*</sup> C = Coordinated; U = Uncoordinated; TBC = Time-Base Coordinated









## TRAFFIC CONTROL POSTS

Post 1S – Facilitate thru traffic from the I-81 SB off-ramp onto I-81 SB on-ramp

Post 2S – Facilitate thru traffic from the I-81 SB off-ramp onto I-81 SB on-ramp

### **DETOUR ROUTING INSTRUCTIONS**

- Take Exit 310 to Rte 37
- Proceed STRAIGHT onto I-81 SB access ramp

## **CHANGEABLE MESSAGE SIGNS\*\*\*\***

PCMS; I-81 SB, 1.0 mi. prior to Exit 310
Page 1: ROAD | CLOSED | AHEAD
Page 2: FOLLOW | DETOUR

PCMS; I-81 SB, 1.0 mi. prior to Exit 313
Page 1: ACCIDENT | ROAD | CLOSED

Page 2: DETOUR | AHEAD

## **I-81 NORTHBOUND**

### TRAFFIC CONTROL POSTS

Post 1N – Facilitate thru traffic from the I-81 NB off-ramp onto I-81 NB on-ramp

Post 2N – Facilitate thru traffic from the I-81 NB off-ramp onto I-81 NB on-ramp

### DETOUR ROUTING INSTRUCTIONS

- Take Exit 310 to Rte 37
- Proceed STRAIGHT onto I-81 NB access ramp

## CHANGEABLE MESSAGE SIGNS\*\*\*\*

PCMS; I-81 NB, 1.0 mi. prior to Exit 310 Page 1: ROAD | CLOSED | AHEAD Page 2: FOLLOW | DETOUR

PCMS; I-81 NB, 2.0 mi. prior to Exit 310 Page 1: ACCIDENT | ROAD | CLOSED

Page 2: DETOUR | AHEAD

CMS ST-I-81 N 301.9; I-81 NB at MM 301.9

Page 1: ACCIDENT | ROAD CLOSED | AT EXIT 310

Page 2: USE | ALTERNATE | ROUTE

## **COORDINATING AGENCIES**

VDOT TOC, Staunton	
VSP Division 2	
Frederick County ECC	

Intersection	Operated By	Control Type*	Operation Type**
I-81 SB @ Rte 37	VDOT	Remote	С
I-81 NB @ Rte 37	VDOT	Remote	С

<sup>\*</sup> Control Type: Remote or On-Site







<sup>\*\*</sup> C = Coordinated; U = Uncoordinated; TBC = Time-Base Coordinated



**Exit 310** 





Incident Location

SB Road/Ramp Closure

NB Road/Ramp Closure

VA State

Plane

## TRAFFIC CONTROL POSTS

Post 1S – Close ramp indicated on map and manage traffic at ramp location

Post 2S – Manage traffic at indicated location on map

Post 3S-5S - Close ramp indicated on map

Post 6S - Manage traffic at indicated location on map

### **DETOUR ROUTING INSTRUCTIONS**

- Take Exit 317 to Rte 37 (Martinsburg Pk) SB
- Continue along Rte 37 for 9.3 mi.
- Take RIGHT exit for I-81 SB access ramp

### CHANGEABLE MESSAGE SIGNS\*\*\*\*

PCMS; I-81 SB, 1.0 mi. prior to Exit 317 Page 1: ROAD | CLOSED | AHEAD Page 2: FOLLOW | DETOUR

CMS ST-I-81 S 323; I-81 SB at MM 323.0

Page 1: ACCIDENT | ROAD CLOSED | AT EXIT 317

Page 2: DETOUR | AHEAD

## **I-81 NORTHBOUND**

## TRAFFIC CONTROL POSTS

Post 1N – Close ramp indicated on map and facilitate leftturn traffic from I-81 NB off-ramp onto Rte 37 NB

Post 2N – Facilitate left-turn traffic from US 11 (Martinsburg Pk) NB onto I-81 NB access ramp

### **DETOUR ROUTING INSTRUCTIONS**

- Take Exit 310 to Rte 37 NB
- Continue along Rte 37 for 9.5 mi.
- Rte 37 becomes US 11 (Martinsburg Pk); continue along US 11 (Martinsburg Pk) NB for 0.1 mi.
- Turn LEFT onto I-81 NB access ramp

### CHANGEABLE MESSAGE SIGNS\*\*\*\*

PCMS; I-81 NB, 1.0 mi. prior to Exit 310 Page 1: ROAD | CLOSED | AHEAD Page 2: FOLLOW | DETOUR

CMS ST-I-81 N 301.9; I-81 NB at MM 301.9

Page 1: ACCIDENT | ROAD CLOSED | AT EXIT 310

Page 2: USE | ALTERNATE | ROUTE

### **COORDINATING AGENCIES**

VDOT TOC, Staunton	Winchester ECC	
VSP Division 2	Winchester DPW	
Frederick County ECC		

Intersection	Operated By	Control Type*	Operation Type**
I-81 SB (on/off ramp) @ Rte 37	VDOT	Remote	С
I-81 NB (on/off ramp) @ Rte 37	VDOT	Remote	С
US 11/Rte 37 (Martinsburg Pk) @ Crown Ln	VDOT	Remote	С
US 11/Rte 37 (Martinsburg Pk) @ Welltown Rd	VDOT	Remote	С
I-81 SB (on/off-ramp) @ US 11/Rte 37 (Martinsburg Pk)	VDOT	Remote	С
I-81 NB (off-ramp) @ US 11 (Martinsburg Pk)	VDOT	Remote	С
I-81 NB (on-ramp) @ US 11 (Martinsburg Pk)	VDOT	Remote	С
I-81 NB (off-ramp) @ US 11 (Martinsburg Pk)	VDOT	Remote	С

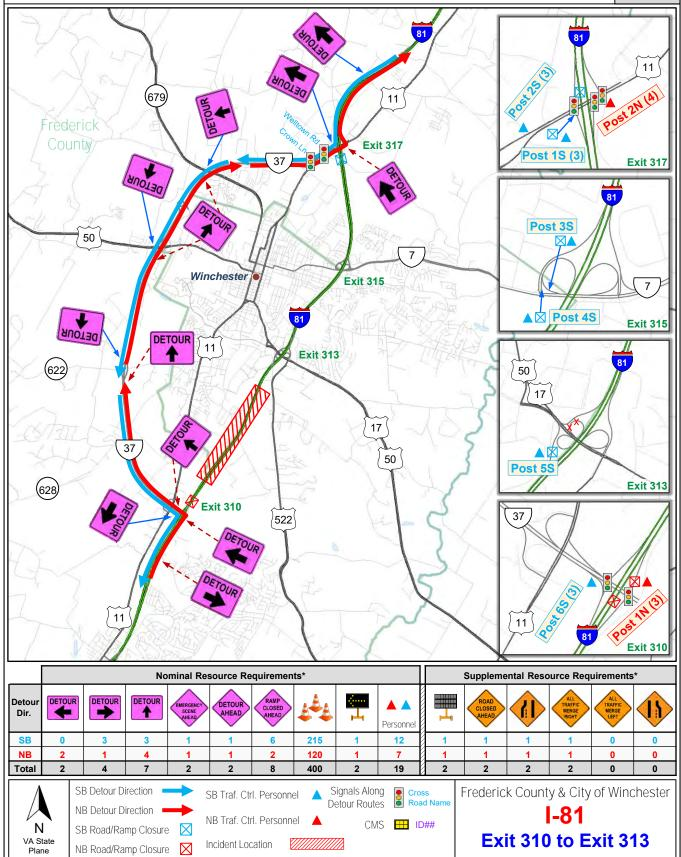
<sup>\*</sup> Control Type: Remote or On-Site







<sup>\*\*</sup> C = Coordinated; U = Uncoordinated; TBC = Time-Base Coordinated









## TRAFFIC CONTROL POSTS

Post 1S – Close ramp indicated on map and manage traffic at ramp location

Post 2S - Manage traffic at indicated location on map

Post 3S-5S - Close ramp indicated on map

Post 6S - Manage traffic at indicated location on map

## **DETOUR ROUTING INSTRUCTIONS**

- Take Exit 317 to Rte 37 (Martinsburg Pk) SB
- Continue along Rte 37 for 9.3 mi.
- Take RIGHT exit for I-81 SB access ramp

## CHANGEABLE MESSAGE SIGNS\*\*\*\*

PCMS; I-81 SB, 1.0 mi. prior to Exit 317 Page 1: ROAD | CLOSED | AHEAD Page 2: FOLLOW | DETOUR

CMS ST-I-81 S 323; I-81 SB at MM 323.0

Page 1: ACCIDENT | ROAD CLOSED | AT EXIT 317

Page 2: DETOUR | AHEAD

## **I-81 NORTHBOUND**

### TRAFFIC CONTROL POSTS

Post 1N - Close ramp indicated on map and facilitate leftturn traffic from I-81 NB off-ramp onto Rte 37 NB

Post 2N - Close ramp indicated on map

Post 3N – Facilitate left-turn traffic from US 11 (Martinsburg Pk) NB onto I-81 NB access ramp

#### **DETOUR ROUTING INSTRUCTIONS**

- Take Exit 310 to Rte 37 NB
- Continue along Rte 37 for 9.5 mi.
- Rte 37 becomes US 11 (Martinsburg Pk); continue along US 11 (Martinsburg Pk) NB for 0.1 mi.
- Turn LEFT onto I-81 NB access ramp

### CHANGEABLE MESSAGE SIGNS\*\*\*\*

PCMS; I-81 NB, 1.0 mi. prior to Exit 310 Page 1: ROAD | CLOSED | AHEAD Page 2: FOLLOW | DETOUR

CMS ST-I-81 N 301.9; I-81 NB at MM 301.9

Page 1: ACCIDENT | ROAD CLOSED | AT EXIT 310

Page 2: USE | ALTERNATE | ROUTE

## COORDINATING AGENCIES

	VDOT TOC, Staunton	Winchester ECC	
	VSP Division 2	Winchester DPW	
١	Frederick County ECC		

Intersection	Operated By	Control Type*	Operation Type**
I-81 SB (on/off ramp) @ Rte 37	VDOT	Remote	С
I-81 NB (on/off ramp) @ Rte 37	VDOT	Remote	С
US 11/Rte 37 (Martinsburg Pk) @ Crown Ln	VDOT	Remote	С
US 11/Rte 37 (Martinsburg Pk) @ Welltown Rd	VDOT	Remote	С
I-81 SB (on/off-ramp) @ US 11/Rte 37 (Martinsburg Pk)	VDOT	Remote	С
I-81 NB (off-ramp) @ US 11 (Martinsburg Pk)	VDOT	Remote	С
I-81 NB (on-ramp) @ US 11 (Martinsburg Pk)	VDOT	Remote	С
I-81 NB (off-ramp) @ US 11 (Martinsburg Pk)	VDOT	Remote	С

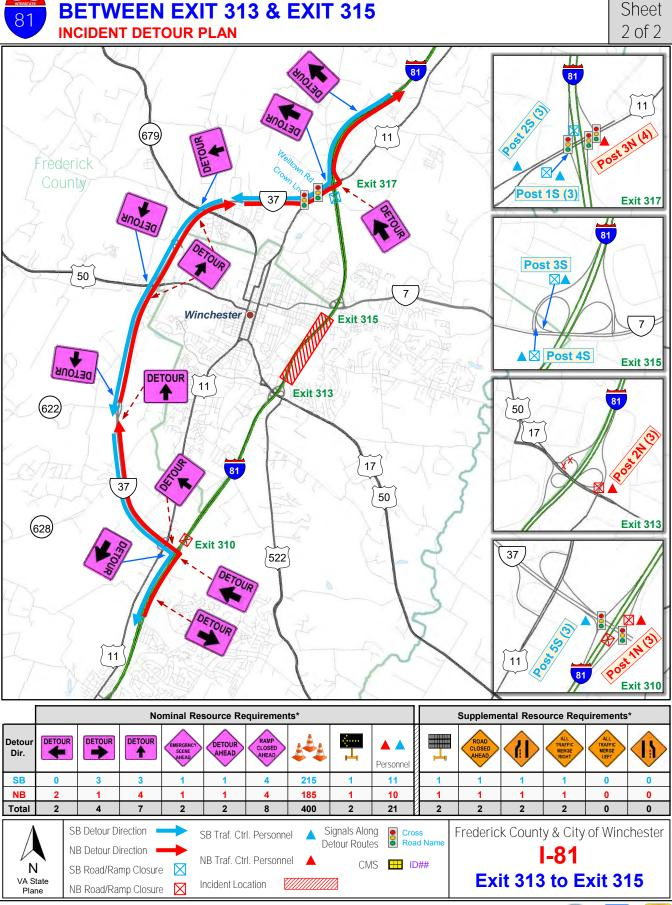
<sup>\*</sup> Control Type: Remote or On-Site







<sup>\*\*</sup> C = Coordinated; U = Uncoordinated; TBC = Time-Base Coordinated









## I-81 SOUTHBOUND I-81 NORTHBOUND

### TRAFFIC CONTROL POSTS

Post 1S – Close ramp indicated on map and manage traffic at ramp location

Post 2S – Manage traffic at indicated location on map

Post 3S - Manage traffic at indicated location on map

## DETOUR ROUTING INSTRUCTIONS

Post 2N - Close ramp indicated on map

TRAFFIC CONTROL POSTS

- Take Exit 310 to Rte 37 NB
  - Continue along Rte 37 for 9.5 mi.

traffic at ramp location

 Rte 37 becomes US 11 (Martinsburg Pk); continue along US 11 (Martinsburg Pk) NB for 0.1 mi.

Post 1N - Close ramp indicated on map and facilitate left-

Post 3N – Facilitate left-turn traffic from US 11 (Martinsburg Pk) NB onto I-81 NB access ramp Post 4N, 5N – Close ramp indicated on map and manage

turn traffic from I-81 NB off-ramp onto Rte 37 NB

• Turn LEFT onto I-81 NB access ramp

## **DETOUR ROUTING INSTRUCTIONS**

- Take Exit 317 to Rte 37 (Martinsburg Pk) SB
- Continue along Rte 37 for 9.3 mi.
- Take RIGHT exit for I-81 SB access ramp

## CHANGEABLE MESSAGE SIGNS\*\*\*\*

PCMS; I-81 SB, 1.0 mi. prior to Exit 317 Page 1: ROAD | CLOSED | AHEAD Page 2: FOLLOW | DETOUR

CMS ST-I-81 S 323; I-81 SB at MM 323.0

Page 1: ACCIDENT | ROAD CLOSED | AT EXIT 317

Page 2: DETOUR | AHEAD

#### CHANGEABLE MESSAGE SIGNS\*\*\*\*

PCMS; I-81 NB, 1.0 mi. prior to Exit 310 Page 1: ROAD | CLOSED | AHEAD Page 2: FOLLOW | DETOUR

CMS ST-I-81 N 301.9; I-81 NB at MM 301.9

Page 1: ACCIDENT | ROAD CLOSED | AT EXIT 310

Page 2: USE | ALTERNATE | ROUTE

## **COORDINATING AGENCIES**

VDOT TOC, Staunton	Winchester ECC	
VSP Division 2	Winchester DPW	
Frederick County ECC		

Intersection	Operated By	Control Type*	Operation Type**
I-81 SB (on/off ramp) @ Rte 37	VDOT	Remote	С
I-81 NB (on/off ramp) @ Rte 37	VDOT	Remote	С
US 11/Rte 37 (Martinsburg Pk) @ Crown Ln	VDOT	Remote	С
US 11/Rte 37 (Martinsburg Pk) @ Welltown Rd	VDOT	Remote	С
I-81 SB (on/off-ramp) @ US 11/Rte 37 (Martinsburg Pk)	VDOT	Remote	С
I-81 NB (off-ramp) @ US 11 (Martinsburg Pk)	VDOT	Remote	С
I-81 NB (on-ramp) @ US 11 (Martinsburg Pk)	VDOT	Remote	С
I-81 NB (off-ramp) @ US 11 (Martinsburg Pk)	VDOT	Remote	С

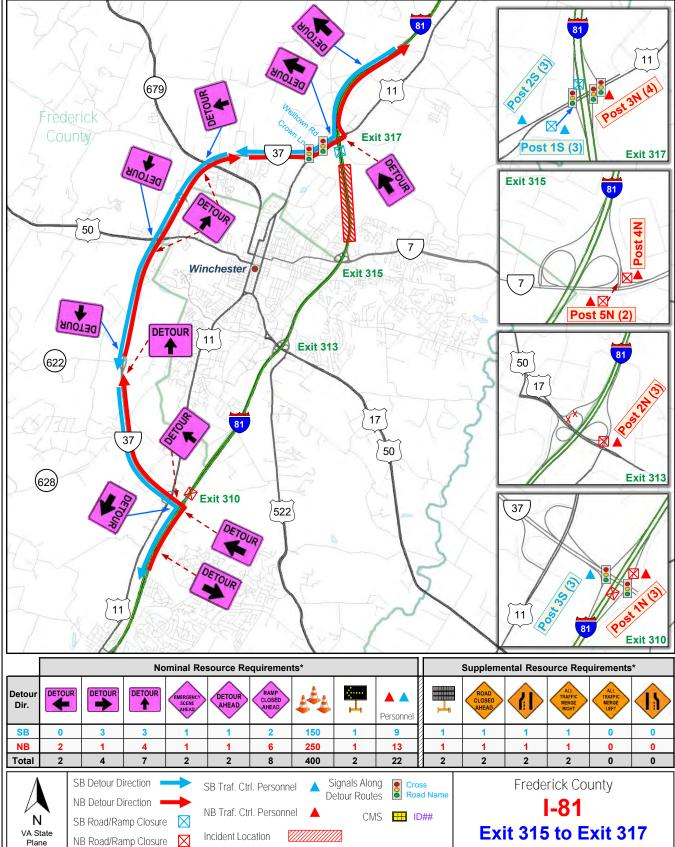
<sup>\*</sup> Control Type: Remote or On-Site







<sup>\*\*</sup> C = Coordinated; U = Uncoordinated; TBC = Time-Base Coordinated









### TRAFFIC CONTROL POSTS

Post 1S – Facilitate thru traffic from the I-81 SB off-ramp onto I-81 SB on-ramp

Post 2S – Facilitate thru traffic from the I-81 SB off-ramp onto I-81 SB on-ramp

### **DETOUR ROUTING INSTRUCTIONS**

- Take Exit 317 to US 11/Rte 37 (Martinsburg Pk)
- Proceed STRAIGHT onto I-81 SB access ramp

#### CHANGEABLE MESSAGE SIGNS\*\*\*\*

PCMS; I-81 SB, 1.0 mi. prior to Exit 317 Page 1: ROAD | CLOSED | AHEAD Page 2: FOLLOW | DETOUR

CMS ST-I-81 S 323; I-81 SB at MM 323.0

Page 1: ACCIDENT | ROAD CLOSED | AT EXIT 317

Page 2: USE | ALTERNATE | ROUTE

### **I-81 NORTHBOUND**

### TRAFFIC CONTROL POSTS

Post 1N – Facilitate left-turn traffic from US 11 (Martinsburg Pk) NB onto Rte 672 (Hopewell Rd) WB

### **DETOUR ROUTING INSTRUCTIONS**

- Take Exit 317 to US 11 (Martinsburg Pk) NB
- Continue along US 11 (Martinsburg Pk) for 3.5 mi.
- Turn LEFT onto Rte 672 (Hopewell Rd) WB
- Continue along Rte 672 (Hopewell Rd) for 0.2 mi.
- Turn RIGHT onto I-81 NB access ramp

### CHANGEABLE MESSAGE SIGNS\*\*\*\*

PCMS; I-81 NB, 1.0 mi. prior to Exit 317 Page 1: ROAD | CLOSED | AHEAD Page 2: FOLLOW | DETOUR

PCMS; I-81 NB, 3.0 mi. prior to Exit 315 Page 1: ACCIDENT | ROAD | CLOSED

Page 2: USE | ALT | ROUTE

## **COORDINATING AGENCIES**

VDOT TOC, Staunton	
VSP Division 2	
Frederick County ECC	

Intersection	Operated By	Control Type*	Operation Type**
I-81 SB (on/off ramp) @ US 11 (Martinsburg Pk)	VDOT	Remote	С
I-81 NB (off-ramp) @ US 11 (Martinsburg Pk)	VDOT	Remote	С
I-81 NB (on-ramp) @ US 11 (Martinsburg Pk)	VDOT	Remote	С
US 11 (Martinsburg Pk) @ Merchant St	VDOT	Remote	С
US 11 (Martinsburg Pk) @ Rte 672 (Hopewell Rd)	VDOT	On-Site	U

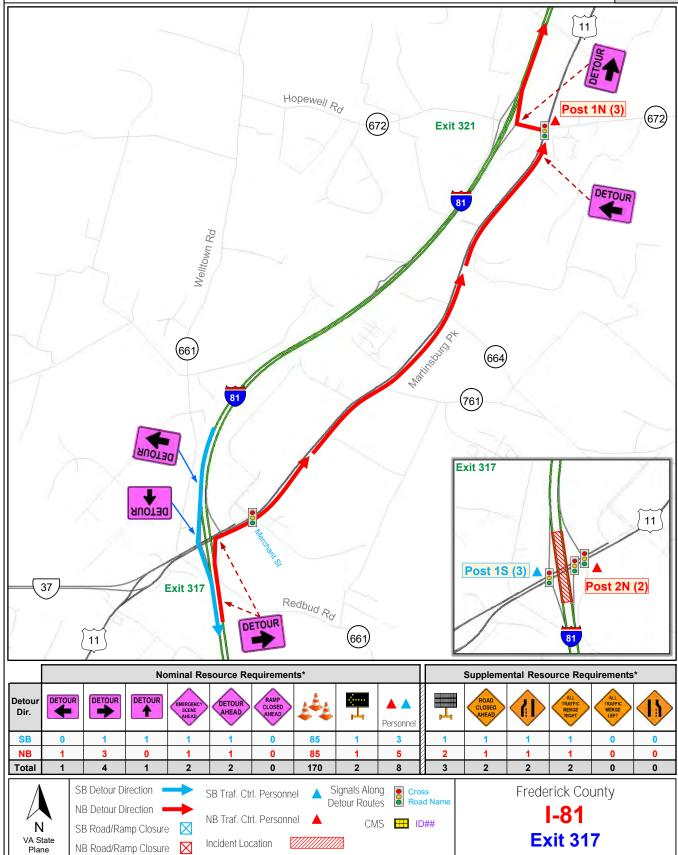
<sup>\*</sup> Control Type: Remote or On-Site







<sup>\*\*</sup> C = Coordinated; U = Uncoordinated; TBC = Time-Base Coordinated









Sheet 1 of 2

## **I-81 SOUTHBOUND**

### TRAFFIC CONTROL POSTS

Post 1S – Close ramp indicated on map and facilitate leftturn traffic from I-81 SB off-ramp onto Rte 672 (Hopewell Rd) EB

Post 2S – Facilitate left-turn traffic from US 11 (Martinsburg Pk) SB onto I-81 SB access ramp and manage traffic at ramp location

## **DETOUR ROUTING INSTRUCTIONS**

- Take Exit 321 to Rte 672 (Hopewell Rd) EB
- Continue along Rte 672 (Hopewell Rd) for 0.3 mi.
- Turn RIGHT onto US 11 (Martinsburg Pk) SB
- Continue along US 11 (Martinsburg Pk) for 3.6 mi.
- Turn LEFT onto I-81 SB access ramp

### CHANGEABLE MESSAGE SIGNS\*\*\*\*

PCMS; I-81 SB, 1.0 mi. prior to Exit 321 Page 1: ROAD | CLOSED | AHEAD Page 2: FOLLOW | DETOUR

CMS ST-I-81 S 323; I-81 SB at MM 323.0

Page 1: ACCIDENT | ROAD CLOSED | AT EXIT 321

Page 2: DETOUR | AHEAD

PCMS; I-81 SB, 3.0 mi. prior to Exit 323 Page 1: ROAD | CLOSED | AT EX321

Page 2: USE | ALT | ROUTE CMS; WV I-81 SB at MM 19.5

Page 1: ACCIDENT | ROAD CLOSED | AT VA EXIT 321

Page 2: USE | ALTERNATE | ROUTE

## **I-81 NORTHBOUND**

TRAFFIC CONTROL POSTS

Post 1N – Close ramp indicated on map Post 2N – Manage traffic at indicated location on map

Post 3N – Facilitate left-turn traffic from US 11 (Martinsburg

Pk) NB onto Rte 672 (Hopewell Rd) WB

Post 4N – Manage traffic at indicated location on map

## **DETOUR ROUTING INSTRUCTIONS**

- Take Exit 317 to US 11 (Martinsburg Pk) NB
- Continue along US 11 (Martinsburg Pk) for 3.5 mi.
- Turn LEFT onto Rte 672 (Hopewell Rd) WB
- Continue along Rte 672 (Hopewell Rd) for 0.2 mi.
- Turn RIGHT onto I-81 NB access ramp

### CHANGEABLE MESSAGE SIGNS\*\*\*\*

PCMS; I-81 NB, 1.0 mi. prior to Exit 317
Page 1: ROAD | CLOSED | AHEAD

Page 2: FOLLOW | DETOUR
PCMS; I-81 NB, 1.0 mi. prior to Exit 315

Page 1: ACCIDENT | ROAD | CLOSED

Page 2: DETOUR | AHEAD

CMS ST-I-81 S 301.9; I-81 NB at MM 301.9

Page 1: ACCIDENT | ROAD CLOSED | AT EXIT 317

Page 2: USE | ALTERNATE | ROUTE

### COORDINATING AGENCIES

VD	OT TOC, Staunton	WVDOT TMC	
VS	P Division 2		
Fre	ederick County ECC		

Intersection	Operated By	Control Type*	Operation Type**
I-81 SB (on/off ramp) @ US 11 (Martinsburg Pk)	VDOT	Remote	С
I-81 NB (off-ramp) @ US 11 (Martinsburg Pk)	VDOT	Remote	С
I-81 NB (on-ramp) @ US 11 (Martinsburg Pk)	VDOT	Remote	С
US 11 (Martinsburg Pk) @ Merchant St	VDOT	Remote	С
US 11 (Martinsburg Pk) @ Rte 672 (Hopewell Rd)	VDOT	On-Site	U

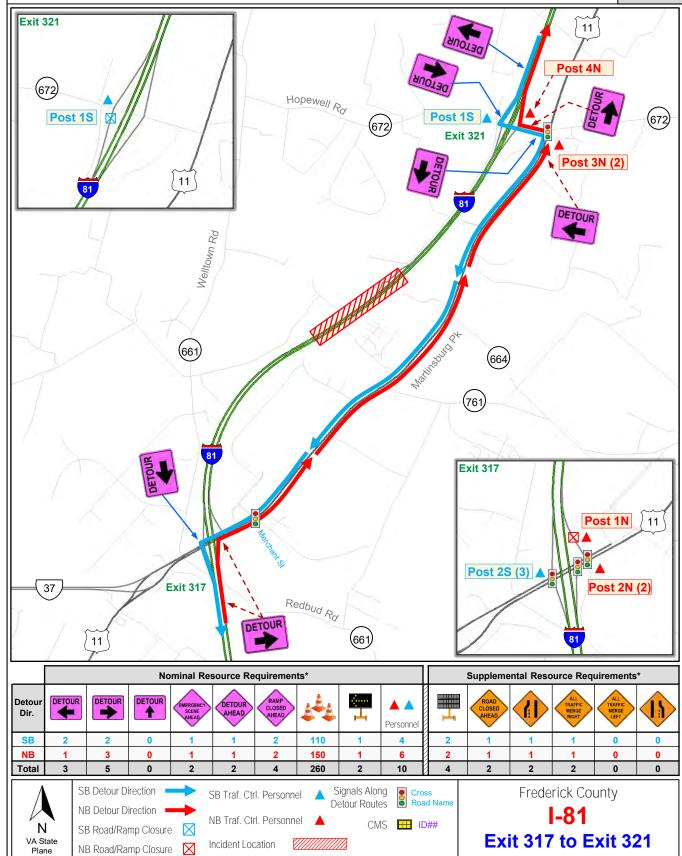
<sup>\*</sup> Control Type: Remote or On-Site







<sup>\*\*</sup> C = Coordinated; U = Uncoordinated; TBC = Time-Base Coordinated









## TRAFFIC CONTROL POSTS

Post 1S – Facilitate thru traffic from the I-81 SB off-ramp onto I-81 SB on-ramp

### **DETOUR ROUTING INSTRUCTIONS**

- Take Exit 321 to Rte 672 (Hopewell Rd)
- Proceed STRAIGHT onto I-81 SB access ramp

### CHANGEABLE MESSAGE SIGNS\*\*\*\*

CMS ST-I-81 S 323; I-81 SB at MM 323.0 Page 1: ROAD | CLOSED | AHEAD Page 2: FOLLOW | DETOUR

PCMS; I-81 SB, 4.0 mi. prior to Exit 323
Page 1: ACCIDENT | ROAD | CLOSED

Page 2: DETOUR | AHEAD CMS; WV I-81 SB at MM 19.5

Page 1: ACCIDENT | ROAD CLOSED | AT VA EXIT 321

Page 2: USE | ALTERNATE | ROUTE

## **I-81 NORTHBOUND**

TRAFFIC CONTROL POSTS

Post 1N – Facilitate thru traffic from the I-81 NB off-ramp onto I-81 NB on-ramp

### **DETOUR ROUTING INSTRUCTIONS**

- Take Exit 321 to Rte 672 (Hopewell Rd)
- Proceed STRAIGHT onto I-81 NB access ramp

### CHANGEABLE MESSAGE SIGNS\*\*\*\*

PCMS; I-81 NB, 1.0 mi. prior to Exit 321
Page 1: ROAD | CLOSED | AHEAD
Page 2: FOLLOW | DETOUR

PCMS; I-81 NB, 1.0 mi. prior to Exit 317 Page 1: ACCIDENT | ROAD | CLOSED

Page 2: DETOUR | AHEAD

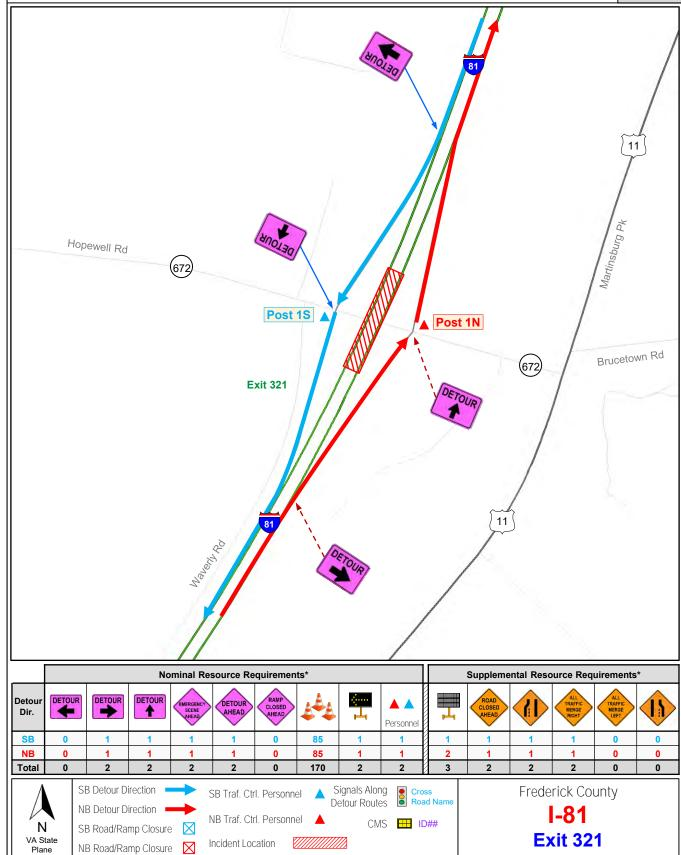
## **COORDINATING AGENCIES**

VDOT TOC, Staunton	
VSP Division 2	
Frederick County ECC	















Sheet 1 of 2

### **I-81 SOUTHBOUND**

### TRAFFIC CONTROL POSTS

Post 1S – Close ramp indicated on map and facilitate leftturn traffic from I-81 SB off-ramp onto Rte 669 (Rest Church Rd) EB

Post 2S – Facilitate left-turn traffic from Rte 672 (Hopewell Rd) WB onto I-81 SB access ramp

### **DETOUR ROUTING INSTRUCTIONS**

- Take Exit 323 to Rte 669 (Rest Church Rd) EB
- Continue along Rte 669 (Rest Church Rd) for 0.2 mi.
- Turn RIGHT onto US 11 (Martinsburg Pk) SB
- Continue along US 11 (Martinsburg Pk) for 2.6 mi.
- Turn RIGHT onto Rte 672 (Hopewell Rd) WB
- Continue along Rte 672 (Hopewell Rd) for 0.3 mi.
- Turn LEFT onto I-81 SB access ramp

### CHANGEABLE MESSAGE SIGNS\*\*\*\*

PCMS; I-81 SB, 1.0 mi. prior to Exit 323 Page 1: ROAD | CLOSED | AHEAD Page 2: FOLLOW | DETOUR

PCMS; I-81 SB, 4.0 mi. prior to Exit 323
Page 1: ACCIDENT | ROAD | CLOSED

Page 2: DETOUR | AHEAD CMS; WV I-81 SB at MM 19.5

Page 1: ACCIDENT | ROAD CLOSED | AT VA EXIT 323

Page 2: USE | ALTERNATE | ROUTE

## **I-81 NORTHBOUND**

## TRAFFIC CONTROL POSTS

Post 1N – Close ramp indicated on map

Post 2N – Facilitate left-turn traffic from Rte 672 (Hopewell Rd) onto US 11 (Martinsburg Pk) NB

Post 3N – Facilitate left-turn traffic from US 11 (Martinsburg Pk) onto Rte 669 (Rest Church Rd) WB

### **DETOUR ROUTING INSTRUCTIONS**

- Take Exit 321 to Rte 672 (Hopewell Rd) EB
- Continue along Rte 672 (Hopewell Rd) for 0.2 mi.
- Turn LEFT onto US 11 (Martinsburg Pk) NB
- Continue along US 11 (Martinsburg Pk) for 2.6 mi.
- Turn LEFT onto Rte 669 (Rest Church Rd) WB
- Continue along Rte 669 (Rest Church Rd) for 0.1 mi.
- Turn RIGHT onto I-81 NB access ramp

### CHANGEABLE MESSAGE SIGNS\*\*\*\*

PCMS; I-81 NB, 1.0 mi. prior to Exit 323
Page 1: ROAD | CLOSED | AHEAD
Page 2: FOLLOW | DETOUR

PCMS; I-81 NB, 1.0 mi. prior to Exit 321 Page 1: ACCIDENT | ROAD | CLOSED

Page 2: DETOUR | AHEAD

## **COORDINATING AGENCIES**

VDOT TOC, Staunton	WVDOT TMC	
VSP Division 2		
Frederick County ECC		

Intersection	Operated By	Control Type*	Operation Type**
I-81 SB @ Rte 669 (Rest Church Rd)	VDOT	Remote	С
I-81 NB @ Rte 669 (Rest Church Rd)	VDOT	Remote	С
US 11 (Martinsburg Pk) @ Rte 669 (Rest Church Rd)	VDOT	Remote	С
US 11 (Martinsburg Pk) @ Rte 672 (Hopewell Rd)	VDOT	On-Site	U

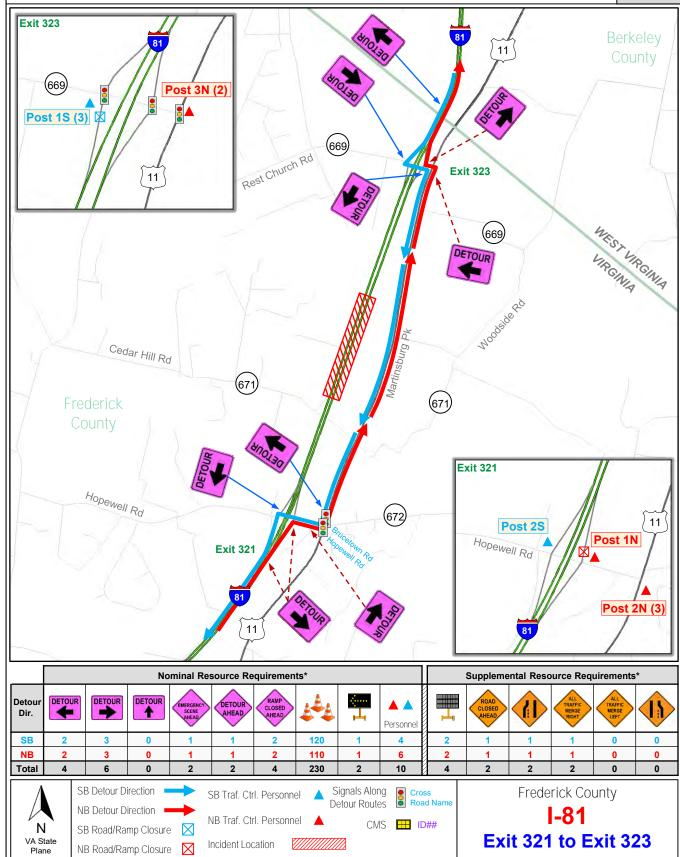
<sup>\*</sup> Control Type: Remote or On-Site







<sup>\*\*</sup> C = Coordinated; U = Uncoordinated; TBC = Time-Base Coordinated









### TRAFFIC CONTROL POSTS

Post 1S – Facilitate thru traffic from the I-81 SB off-ramp onto I-81 SB on-ramp

#### **DETOUR ROUTING INSTRUCTIONS**

- Take Exit 323 to Rte 669 (Rest Church Rd)
- Proceed STRAIGHT onto I-81 SB access ramp

#### CHANGEABLE MESSAGE SIGNS\*\*\*\*

PCMS; I-81 SB, 1.0 mi. prior to Exit 323
Page 1: ROAD | CLOSED | AHEAD
Page 2: FOLLOW | DETOUR

PCMS; I-81 SB, 4.0 mi. prior to Exit 323 Page 1: ACCIDENT | ROAD | CLOSED

Page 2: DETOUR | AHEAD CMS; WV I-81 SB at MM 19.5

Page 1: ACCIDENT | ROAD CLOSED | AT VA EXIT 323

Page 2: USE | ALTERNATE | ROUTE

## I-81 NORTHBOUND

### TRAFFIC CONTROL POSTS

Post 1N – Facilitate thru traffic from the I-81 NB off-ramp onto I-81 NB on-ramp

#### **DETOUR ROUTING INSTRUCTIONS**

- Take Exit 323 to Rte 669 (Rest Church Rd)
- Proceed STRAIGHT onto I-81 NB access ramp

#### CHANGEABLE MESSAGE SIGNS\*\*\*\*

PCMS; I-81 NB, 1.0 mi. prior to Exit 323 Page 1: ROAD | CLOSED | AHEAD Page 2: FOLLOW | DETOUR

PCMS; I-81 NB, 1.0 mi. prior to Exit 321 Page 1: ACCIDENT | ROAD | CLOSED

Page 2: DETOUR | AHEAD

### **COORDINATING AGENCIES**

VDOT TOC, Staunton	WVDOT TMC	
VSP Division 2		
Frederick County ECC		

Intersection	Operated By	Control Type*	Operation Type**
I-81 SB @ Rte 669 (Rest Church Rd)	VDOT	Remote	С
I-81 NB @ Rte 669 (Rest Church Rd)	VDOT	Remote	С

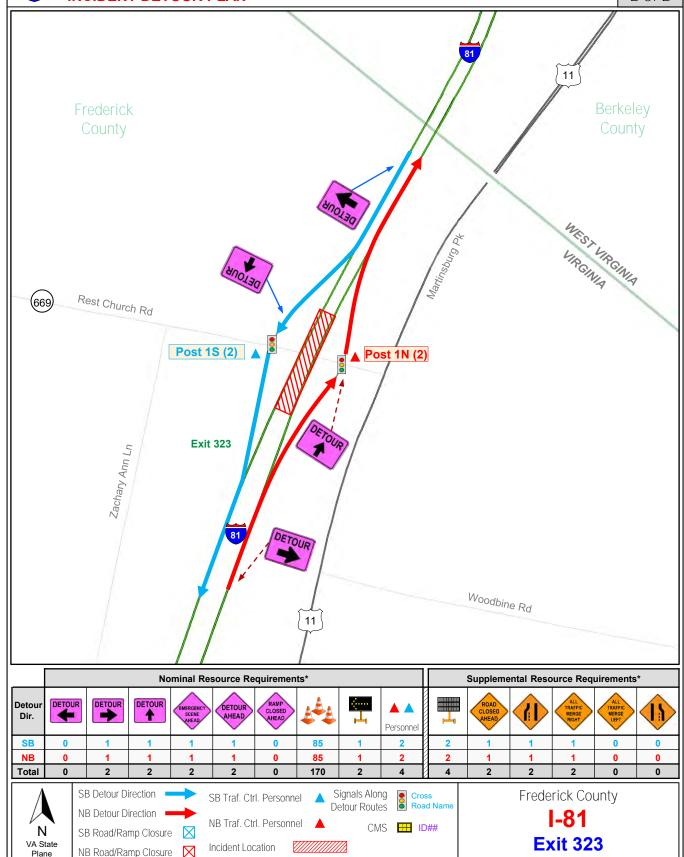
<sup>\*</sup> Control Type: Remote or On-Site







<sup>\*\*</sup> C = Coordinated; U = Uncoordinated; TBC = Time-Base Coordinated









## TRAFFIC CONTROL POSTS

Post 1S – Close ramp indicated on map and facilitate leftturn traffic from I-81 SB off-ramp onto WV 51 (Gerrardstown Rd) EB

Post 2S – Facilitate left-turn traffic from Rte 669 (Rest Church Rd) WB onto I-81 SB access ramp

### **DETOUR ROUTING INSTRUCTIONS**

- Take Exit 5 to WV 51 (Gerrardstown Rd) EB
- Continue along WV 51 (Gerrardstown Rd) for 0.7 mi.
- Turn RIGHT onto US 11 (Winchester Ave) SB
- Continue along US 11 (Winchester Ave) for 5.5 mi.
- Turn RIGHT onto Rte 669 (Rest Church Rd) WB
- Continue along Rte 669 (Rest Church Rd) for 0.2 mi.
- Turn LEFT onto I-81 SB access ramp

### CHANGEABLE MESSAGE SIGNS\*\*\*\*

PCMS; I-81 SB, 1.0 mi. prior to Exit 5 (WV Exit)

Page 1: ROAD | CLOSED | AHEAD Page 2: FOLLOW | DETOUR

PCMS; I-81 SB, 2.0 mi. prior to Exit 8 (WV Exit)

Page 1: ACCIDENT | ROAD | CLOSED

Page 2: USE | ALT | ROUTE CMS; WV I-81 SB at MM 19.5

Page 1: ACCIDENT | ROAD CLOSED | AT EXIT 5

Page 2: USE | ALTERNATE | ROUTE

### **I-81 NORTHBOUND**

TRAFFIC CONTROL POSTS

Post 1N – Close ramp indicated on map

Post 2N – Facilitate left-turn traffic from Rte 669 (Rest Church Rd) EB onto US 11 (Winchester Ave) NB

Post 3N – Facilitate left-turn traffic from US 11 (Winchester Ave) NB onto WV 51 (Gerrardstown Rd) WB

### **DETOUR ROUTING INSTRUCTIONS**

- Take Exit 323 to Rte 669 (Rest Church Rd) EB
- Continue along Rte 669 (Rest Church Rd) for 0.1 mi.
- Turn LEFT onto US 11 (Winchester Ave) NB
- Continue along US 11 (Winchester Ave) for 5.5 mi.
- Turn LEFT onto WV 51 (Gerrardstown Rd) WB
- Continue along WV 51 (Gerrardstown Rd) for 0.5 mi.
- Turn RIGHT onto I-81 NB access ramp

### CHANGEABLE MESSAGE SIGNS\*\*\*\*

PCMS; I-81 NB, 1.0 mi. prior to Exit 323
Page 1: ROAD | CLOSED | AHEAD
Page 2: FOLLOW | DETOUR

PCMS; I-81 NB, 3.0 mi. prior to Exit 321

Page 1: ACCIDENT | ROAD | CLOSED

Page 2: USE | ALT | ROUTE

## COORDINATING AGENCIES

VDOT TOC, Staunton	WV State Police Troop 2, Berkley Co.	Berkley County, WV, Central Dispatch
VSP Division 2	WVDOT TMC	
Frederick County ECC	Berkley County, WV, Sheriff's Office	

Intersection	Operated By	Control Type*	Operation Type**
I-81 SB @ Rte 669 (Rest Church Rd)	VDOT	Remote	С
I-81 NB @ Rte 669 (Rest Church Rd)	VDOT	Remote	С
US 11 (Martinsburg Pk) @ Rte 669 (Rest Church Rd)	VDOT	Remote	С
US 11 (Winchester Ave) @ Mineral Dr (WV)	WVDOT		
US 11 (Winchester Ave) @ WV 51 (Middleway Pk)	WVDOT		
US 11 (Winchester Ave) @ WV 51 (Gerrardstown Rd)	WVDOT		
I-81 SB @ WV 51 (Gerrardstown Rd)	WVDOT		
I-81 NB @ WV 51 (Gerrardstown Rd)	WVDOT		

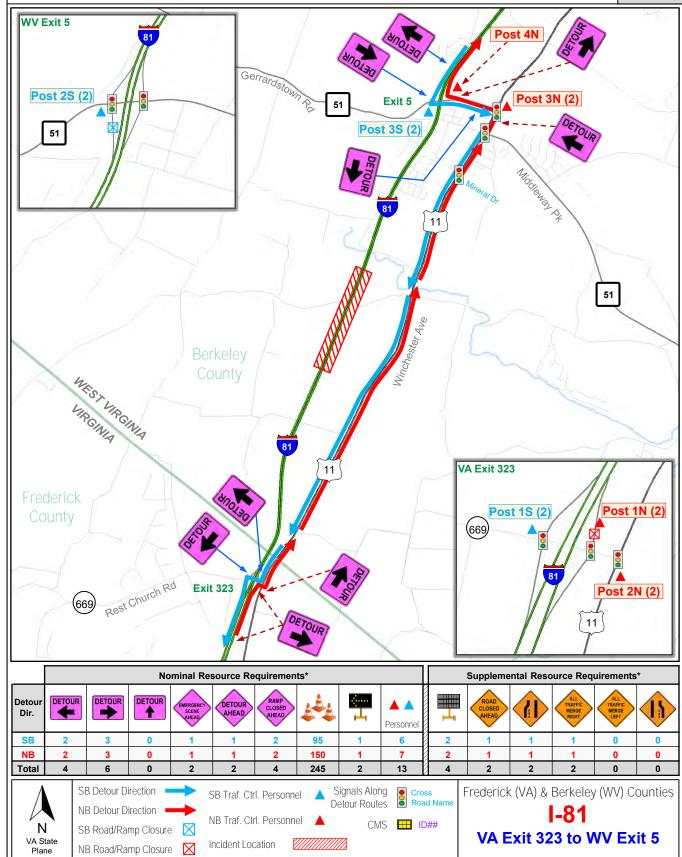
<sup>\*</sup> Control Type: Remote or On-Site

<sup>\*\*</sup> C = Coordinated; U = Uncoordinated; TBC = Time-Base Coordinated















## I-95 SOUTHBOUND

### TRAFFIC CONTROL POSTS

Post 1S - Close indicated ramp on map and facilitate leftturn traffic from I-95 SB ramp onto Centreport Pkwy EB

Post 2S - Close indicated ramp on map

Post 3S - Close indicated ramp on map

Post 4S - Facilitate left-turn traffic from Centreport Pkwy EB onto US 1 (Jefferson Davis Hwy) SB

### **DETOUR ROUTING INSTRUCTIONS**

- Take Exit 136A to Centreport Pkwy
- Take LEFT onto Centreport Pkwy EB
- Continue along Centreport Pkwy for 1.2 mi.
- Turn LEFT onto US 1 (Jefferson Davis Hwy) SB
- Continue along US 1 (Jefferson Davis Hwy) for 5.2
- Turn RIGHT onto Rte 3 (Plank Rd) WB
- Continue along Rte 3 (Plank Rd) for 1.2 mi.
- Take RIGHT exit for the I-95 SB access ramp

## CHANGEABLE MESSAGE SIGNS\*\*\*\*

DMS 4175; I-95 SB at MM 137.0

Page 1: I-95 SOUTH | CLOSED AHEAD | FOLLOW **DETOUR** 

PCMS; I-95 SB 2.0 mi. prior to Exit 140 Page 1: I-95 S | CLOSED | AT EX136

Page 2: USE | ALT | ROUTE

DMS 1160; DMS 1670; DMS 1840; DMS 1930; DMS 1810;

DMS 4185

Page 1: I-95 SOUTH | CLOSED | AT EXIT 136

Page 2: USE | ALTERNATE | ROUTES

### I-95 NORTHBOUND

## TRAFFIC CONTROL POSTS

Post 1N – Close indicated ramp on map

Post 2N - Close indicated ramp on map

Post 3N - Close indicated ramp on map

Post 4N – Close indicated ramp on map

#### **DETOUR ROUTING INSTRUCTIONS**

- Take Exit 130A to Rte 3 (Plank Rd) EB
- Continue along Rte 3 (Plank Rd) for 1.0 mi.
- Take RIGHT exit onto US 1 (Jefferson Davis Hwy)
- Continue along US 1 (Jefferson Davis Hwy) for 5.3
- Take RIGHT onto Centreport Pkwy WB
- Continue along Centreport Pkwy for 0.6 mi.
- Take RIGHT exit for the I-95 NB access ramp

## **CHANGEABLE MESSAGE SIGNS\*\*\*\***

DMS 4160; I-95 NB at MM 129.0

Page 1: I-95 NORTH | CLOSED AHEAD | FOLLOW

**DETOUR** 

DMS 4150; DMS CCS095NB1000; DMS CCS295NB0396

Page 1: I-95 NORTH | CLOSED | AT EXIT 133

Page 2: USE | ALTERNATE | ROUTES

### COORDINATING AGENCIES

	Fredericksburg Police Department	Stafford County Public Works	
	Fredericksburg Public Works	Stafford County Sheriff's Office	
l	Richmond TOC		









Intersection	Operated By	Control Type*	Operation Type**
Rte 3 (Plank Rd) @ Gateway Blvd	VDOT	Remote	
Rte 3 (Plank Rd) @ Altoona Dr	VDOT	Remote	
US 17 (Warrenton Rd) @ US 1 (Cambridge St)	VDOT	Remote	
US 1 (Jefferson Davis Hwy) @ Spotsylvania Ave			
US 1 (Jefferson Davis Hwy) @ Cowan Blvd			
US 1 (Jefferson Davis Hwy) @ College Ave			
US 1 (Jefferson Davis Hwy) @ Mary Washington Blvd			
US 1 (Jefferson Davis Hwy) @ Fall Hill Ave			
US 1 (Jefferson Davis Hwy) @ Hanson Ave			
US 1 (Cambridge St) @ Layhill Rd	VDOT	Remote	
US 1 (Cambridge St) @ Enon Rd	VDOT	Remote	
US 1 (Jefferson Davis Hwy) @ Centreport Pkwy	VDOT	Remote	
Centreport Pkwy @ I-95 Exit Ramp			
Centreport Pkwy @ I-95 Entrance Ramp			

<sup>\*</sup> Control Type: Remote or On-Site



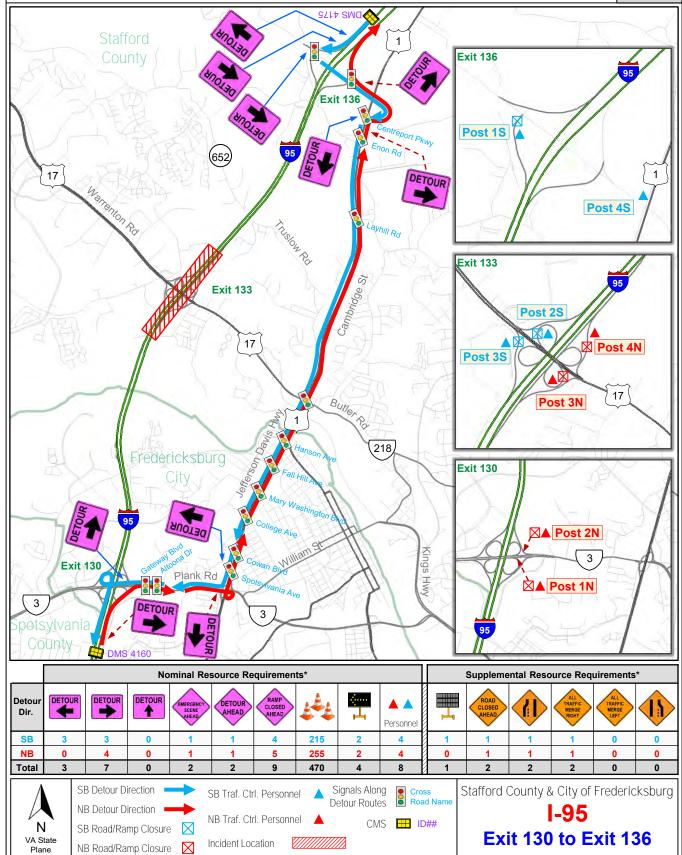






<sup>\*\*</sup> C = Coordinated; U = Uncoordinated; TBC = Time-Base Coordinated

Sheet 3 of 3









# I-95 SOUTHBOUND

# TRAFFIC CONTROL POSTS

Post 1S – Close ramp indicated on map Post 2S – Close ramp indicated on map

#### DETOUR ROUTING INSTRUCTIONS

- Take Exit 133A to US 17 (Warrenton Rd) SB
- Continue along US 17 (Warrenton Rd) for 1.8 mi.
- Turn RIGHT onto US 1 (Jefferson Davis Hwy) SB
- Continue along US 1 (Jefferson Davis Hwy) for 2.1 mi.
- Turn RIGHT onto Rte 3 (Plank Rd) WB
- Continue along Rte 3 (Plank Rd) for 1.2 mi.
- Take RIGHT exit for the I-95 SB access ramp

# **CHANGEABLE MESSAGE SIGNS\*\*\*\***

PCMS; I-95 SB 2.0 mi. prior to Exit 136 Page 1: I-95 S | CLOSED | AHEAD Page 2: FOLLOW | DETOUR DMS 4175; I-95 SB at MM 137.0

Page 1: I-95 SOUTH | CLOSED AT EXIT 133 | USE

ALTERNATE ROUTE
DMS 1670; DMS 1810; DMS 4185

Page 1: I-95 SOUTH | CLOSED | AT EXIT 133

Page 2: USE | ALTERNATE | ROUTES

# **I-95 NORTHBOUND**

TRAFFIC CONTROL POSTS

Post 1N – Close ramp indicated on map

Post 2N - Close ramp indicated on map

Post 3N – Facilitate left-turn traffic from US 1 (Jefferson Davis Hwy) NB onto US 17 (Warrenton Rd) NB

#### DETOUR ROUTING INSTRUCTIONS

- Take Exit 130A to Rte 3 (Plank Rd) EB
- Continue along Rte 3 (Plank Rd) for 1.0 mi.
- Take RIGHT exit onto US 1 (Jefferson Davis Hwy) NR
- Continue along US 1 (Jefferson Davis Hwy) for 2.2 mi.
- Take LEFT onto US 17 (Warrenton Rd) NB
- Continue along US 17 (Warrenton Rd) for 1.6 mi.
- Take RIGHT exit for the I-95 NB access ramp

## CHANGEABLE MESSAGE SIGNS\*\*\*\*

DMS 4160; I-95 NB at MM 129.0

Page 1: I-95 NORTH | CLOSED AHEAD | FOLLOW DETOUR

DMS 4150; DMS CCS095NB1000; DMS CCS295NB0396

Page 1: I-95 NORTH | CLOSED | AT EXIT 130

Page 2: USE | ALTERNATE | ROUTES

# **COORDINATING AGENCIES**

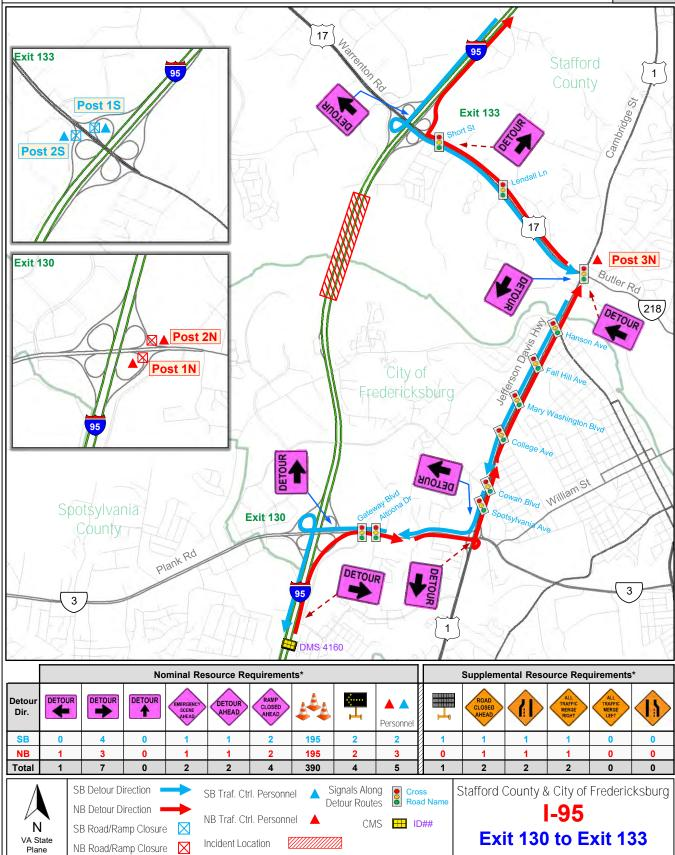
l			
	Fredericksburg Police Department	Stafford County Public Works	
	Fredericksburg Public Works	Stafford County Sheriff's Office	
ı	Richmond TOC		

Intersection	Operated By	Control Type*	Operation Type**
Rte 3 (Plank Rd) @ Gateway Blvd	VDOT	Remote	
Rte 3 (Plank Rd) @ Altoona Dr	VDOT	Remote	
US 1 (Jefferson Davis Hwy) @ Spotsylvania Ave			
US 1 (Jefferson Davis Hwy) @ Cowan Blvd			
US 1 (Jefferson Davis Hwy) @ College Ave			
US 1 (Jefferson Davis Hwy) @ Mary Washington Blvd			
US 1 (Jefferson Davis Hwy) @ Fall Hill Ave			
US 1 (Jefferson Davis Hwy) @ Hanson Ave			
US 1 (Jefferson Davis Hwy) @ US 17 (Warrenton Rd)	VDOT	Remote	
US 17 (Warrenton Rd) @ Lendall Ln	VDOT	Remote	
US 17 (Warrenton Rd) @ Short St	VDOT	Remote	















# **I-95 SOUTHBOUND**

TRAFFIC CONTROL POSTS

# Post 1S – Close ramp indicated on map

Post 2S - Close ramp indicated on map

Post 3S - Close ramp indicated on map

Post 4S – Close ramp indicated on map

Post 5S – Facilitate left-turn traffic from US 1 (Jefferson Davis Hwy) SB onto the I-95 SB access ramp

# **DETOUR ROUTING INSTRUCTIONS**

- Take Exit 133 to US 17 (Warrenton Rd) EB
- Continue along US 17 (Warrenton Rd) for 1.8 mi.
- Turn RIGHT onto US 1 (Jefferson Davis Hwy) SB
- Continue along US 1 (Jefferson Davis Hwy) for 5.0
- Turn LEFT at the traffic signal for the I-95 SB access ramp

# CHANGEABLE MESSAGE SIGNS\*\*\*\*

PCMS; I-95 SB 2.0 mi. prior to Exit 136

Page 1: I-95 SOUTH | CLOSED AHEAD | FOLLOW

**DETOUR** 

DMS 4175; DMS 1670; DMS 1810; DMS 4185 Page 1: I-95 SOUTH | CLOSED | AT EXIT 133

Page 2: USE | ALTERNATE | ROUTES

# **I-95 NORTHBOUND**

TRAFFIC CONTROL POSTS

Post 1N - Close ramp indicated on map Post 2N - Close ramp indicated on map

Post 3N – Close ramp indicated on map

Post 4N – Close ramp indicated on map

Post 5N – Facilitate left-turn traffic from US 1 (Jefferson Davis Hwy) NB onto US 17 (Warrenton Rd ) WB

# **DETOUR ROUTING INSTRUCTIONS**

- Take Exit 126 to US 1 (Jefferson Davis Hwy) NB
- Continue along US 1 (Jefferson Davis Hwy) for 5.0
- Turn LEFT onto US 17 (Warrenton Rd) WB
- Continue along US 17 (Warrenton Rd) for 1.5 mi.
- Take RIGHT exit for the I-95 NB access ramp

# CHANGEABLE MESSAGE SIGNS\*\*\*\*

DMS 4150: I-95 NB at MM 122.4

Page 1: I-95 NORTH | CLOSED AHEAD | FOLLOW

**DETOUR** 

DMS CCS095NB1000; DMS CCS295NB0396 Page 1: I-95 NORTH | CLOSED | AT EXIT 126

Page 2: USE | ALTERNATE | ROUTES

# **COORDINATING AGENCIES**

Richmond TOC	Virginia State Police – Area Office 2	Fredericksburg Police Department
Stafford County Public Works	Spotsylvania Utilities/Public Works	Fredericksburg Public Works
Stafford County Sherriff's Office	Spotsylvania County Sherriff's Office	

Intersection	Operated By	Control Type*	Operation Type**
US 1 (Jefferson Davis Hwy) @ I-95 SB access ramp	VDOT	Remote	
US 1 (Jefferson Davis Hwy) @ I-95 B access ramp	VDOT	Remote	
US 1 (Jefferson Davis Hwy) @ Market St	VDOT	Remote	
US 1 (Jefferson Davis Hwy) @ Mine Rd	VDOT	Remote	
US 1 (Jefferson Davis Hwy) @ Rte 208 (Courthouse Rd)	VDOT	Remote	
US 1 (Jefferson Davis Hwy) @ Lassen Ln	VDOT	Remote	
US 1 (Jefferson Davis Hwy) @ Loren Dr	VDOT	Remote	
US 1 (Jefferson Davis Hwy) @ Hudgins Rd	VDOT	Remote	
US 1 (Jefferson Davis Hwy) @ US 17 (Warrenton Rd)	VDOT	Remote	
US 17 (Warrenton Rd) @ Lendall Ln	VDOT	Remote	
US 17 (Warrenton Rd) @ Short St	VDOT	Remote	

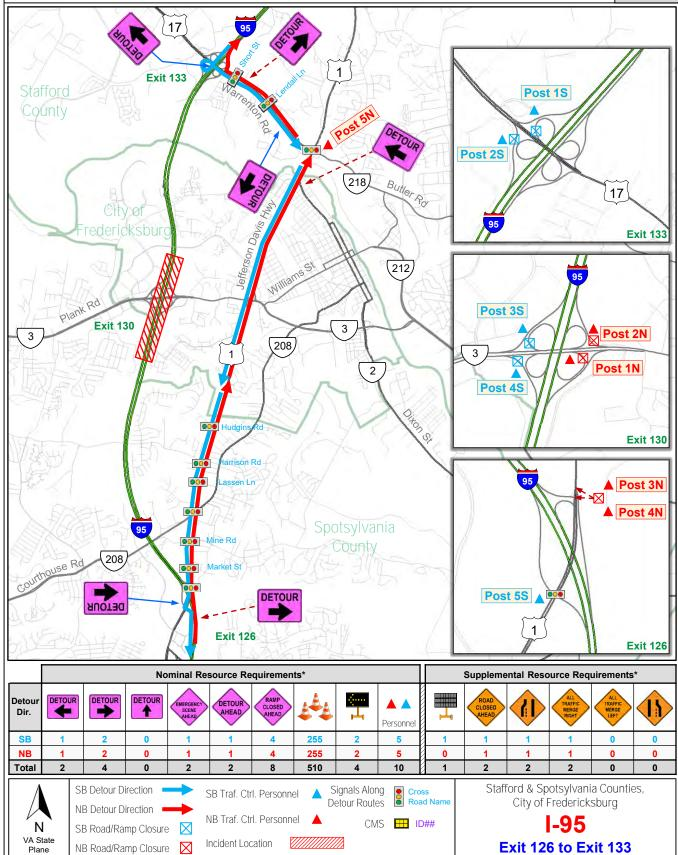
<sup>\*</sup> Control Type: Remote or On-Site

<sup>\*\*</sup> C = Coordinated; U = Uncoordinated; TBC = Time-Base Coordinated















# **I-95 SOUTHBOUND**

TRAFFIC CONTROL POSTS

# Post 1S - Close ramp indicated on map

Post 2S - Close ramp indicated on map

Post 3S – Facilitate left-turn traffic from US 1 (Jefferson Davis Hwy) SB onto the I-95 SB access ramp

# **I-95 NORTHBOUND**

TRAFFIC CONTROL POSTS

Post 1N – Close ramp indicated on map Post 2N - Close ramp indicated on map

#### **DETOUR ROUTING INSTRUCTIONS**

- Take Exit 130 to Rte 3 (Plank Rd) EB
- Continue along Rte 3 (Plank Rd) for 1.2 mi.
- Take RIGHT exit for US 1 (Jefferson Davis Hwy) SB
- Continue along US 1 (Jefferson Davis Hwy) for 4.0
- Turn LEFT at the traffic signal for the I-95 SB access ramp

# **DETOUR ROUTING INSTRUCTIONS**

- Take Exit 126 to US 1 (Jefferson Davis Hwy) NB
- Continue along US 1 (Jefferson Davis Hwy) for 4.0
- Take RIGHT exit for Rte 3 (Plank Rd) WB
- Continue along Rte 3 (Plank Rd) for 1.0 mi.
- Take RIGHT exit for the I-95 NB access ramp

# CHANGEABLE MESSAGE SIGNS\*\*\*\*

PCMS; I-95 SB 1.0 mi. prior to Exit 130 Page 1: I-95 S | CLOSED | AHEAD Page 2: FOLLOW | DETOUR

PCMS; I-95 NB 2.0 mi. prior to Exit 133

Page 1: I-95 SOUTH | CLOSED AHEAD | FOLLOW

**DETOUR** 

DMS 4175; DMS 1670; DMS 1810; DMS 4185 Page 1: I-95 SOUTH | CLOSED | AT EXIT 130

Page 2: USE | ALTERNATE | ROUTES

# CHANGEABLE MESSAGE SIGNS\*\*\*\*

DMS 4150; I-95 NB at MM 122.4

Page 1: I-95 NORTH | CLOSED AHEAD | FOLLOW

**DETOUR** 

DMS CCS095NB1000; DMS CCS295NB0396 Page 1: I-95 NORTH | CLOSED | AT EXIT 126

Page 2: USE | ALTERNATE | ROUTES

# COORDINATING AGENCIES

Richmond TOC	Virginia State Police – Area Office 2	Fredericksburg Police Department
Stafford County Public Works	Spotsylvania Utilities/Public Works	Fredericksburg Public Works
Stafford County Sherriff's Office	Spotsylvania County Sherriff's Office	

Intersection	Operated By	Control Type*	Operation Type**
US 1 (Jefferson Davis Hwy) @ I-95 SB access ramp	VDOT	Remote	
US 1 (Jefferson Davis Hwy) @ I-95 NB access ramp	VDOT	Remote	
US 1 (Jefferson Davis Hwy) @ Market St	VDOT	Remote	
US 1 (Jefferson Davis Hwy) @ Mine Rd	VDOT	Remote	
US 1 (Jefferson Davis Hwy) @ Rte 208 (Courthouse Rd)	VDOT	Remote	
US 1 (Jefferson Davis Hwy) @ Lassen Ln	VDOT	Remote	
US 1 (Jefferson Davis Hwy) @ Loren Dr	VDOT	Remote	
US 1 (Jefferson Davis Hwy) @ Hudgins Rd	VDOT	Remote	
Rte 3 (Plank Rd) @ Altoona Dr	VDOT	Remote	
Rte 3 (Plank Rd) @ Gateway Blvd	VDOT	Remote	

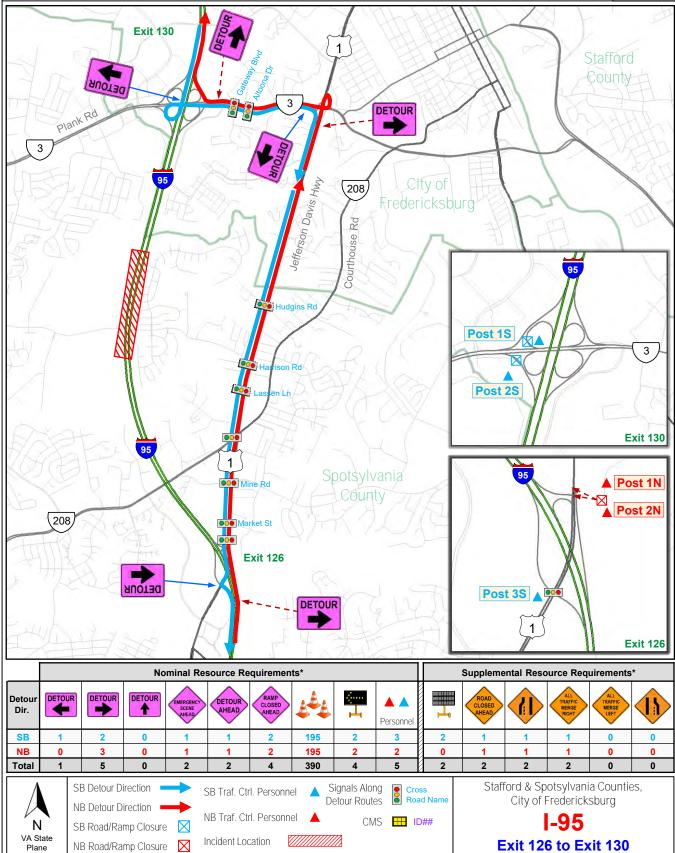
<sup>\*</sup> Control Type: Remote or On-Site

<sup>\*\*</sup> C = Coordinated; U = Uncoordinated; TBC = Time-Base Coordinated















# **I-95 SOUTHBOUND**

# TRAFFIC CONTROL POSTS

Post 1S – Facilitate traffic from the I-95 SB off-ramp onto the I-95 SB on-ramp

# **DETOUR ROUTING INSTRUCTIONS**

- Take Exit 126 to US 1 (Jefferson Davis Hwy) SB
- Continue on ramp crossing US 1 (Jefferson Davis Hwy) at traffic signal and enter onto I-95 SB access ramp

# **I-95 NORTHBOUND**

# TRAFFIC CONTROL POSTS

NONE

#### DETOUR ROUTING INSTRUCTIONS

- Take Exit 126 to US 1 (Jefferson Davis Hwy) NB
- Continue along US 1 (Jefferson Davis Hwy) for 4.0 mi.
- Take RIGHT exit for Rte 3 (Plank Rd) WB
- Continue along Rte 3 (Plank Rd) for 1.0 mi.
- Take RIGHT exit for the I-95 NB access ramp

# CHANGEABLE MESSAGE SIGNS\*\*\*\*

PCMS; I-95 SB 2.0 mi. prior to Exit 130
Page 1: I-95 S | CLOSED | AHEAD
Page 2: FOLLOW | DETOUR
DMS 4165; I-95 SB at MM 129.0
Page 1: I-95 S | CLOSED | AHEAD
Page 2: FOLLOW | DETOUR

DMS 1670; DMS 1810; DMS 4185; DMS 4175
Page 1: I-95 SOUTH | CLOSED | AT EXIT 126
Page 2: USE | ALTERNATE | ROUTES

# CHANGEABLE MESSAGE SIGNS\*\*\*\*

DMS 4150; I-95 NB at MM 122.4

Page 1: I-95 NORTH | CLOSED AHEAD | FOLLOW

DETOUR

DMS CCS095NB1000; DMS CCS295NB0396 Page 1: I-95 NORTH | CLOSED | AT EXIT 126

Page 2: USE | ALTERNATE | ROUTES

# **COORDINATING AGENCIES**

Richmond TOC	Virginia State Police – Area Office 2	
Spotsylvania Utilities/Public Works	Fredericksburg Police Department	
Spotsylvania County Sherriff's Office	Fredericksburg Public Works	

Intersection	Operated By	Control Type*	Operation Type**
US 1 (Jefferson Davis Hwy) @ I-95 SB access ramp	VDOT	Remote	
US 1 (Jefferson Davis Hwy) @ I-95 NB access ramp	VDOT	Remote	
US 1 (Jefferson Davis Hwy) @ Market St	VDOT	Remote	
US 1 (Jefferson Davis Hwy) @ Mine Rd	VDOT	Remote	
US 1 (Jefferson Davis Hwy) @ Rte 208 (Courthouse Rd)	VDOT	Remote	
US 1 (Jefferson Davis Hwy) @ Lassen Ln	VDOT	Remote	
US 1 (Jefferson Davis Hwy) @ Loren Dr	VDOT	Remote	
US 1 (Jefferson Davis Hwy) @ Hudgins Rd	VDOT	Remote	
Rte 3 (Plank Rd) @ Altoona Dr	VDOT	Remote	
Rte 3 (Plank Rd) @ Gateway Blvd	VDOT	Remote	

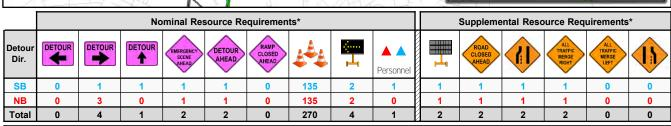
<sup>\*</sup> Control Type: Remote or On-Site







<sup>\*\*</sup> C = Coordinated; U = Uncoordinated; TBC = Time-Base Coordinated





SB Detour Direction NB Detour Direction

NB Traf. Ctrl. Personnel SB Road/Ramp Closure

SB Traf. Ctrl. Personnel

Incident Location



CMS



**Ⅲ** ID##

Spotsylvania County & City of Fredericksburg

Post 1S

**I-95** 

**Exit 126** 







**Exit 126** 

NB Road/Ramp Closure

Sheet 1 of 2

# **I-64 EASTBOUND**

# TRAFFIC CONTROL POSTS

Post 1E - Close ramp indicated on map

Post 2E – Facilitate left-turn traffic from Rte 605 (Shannon Hill Rd) SB onto US 250 (Broad Street Rd) EB

Post 3E – Facilitate left-turn traffic from US 250 (Broad Street Rd) EB onto Rte 629 (Old Fredericksburg Rd) EB

# **DETOUR ROUTING INSTRUCTIONS**

- Take Exit 148 to Rte 605 (Shannon Hill Rd)
- Turn RIGHT onto Rte 605 (Shannon Hill Rd) SB
- Continue along Rte 605 (Shannon Hill Rd) for 0.4 mi.
- Turn LEFT onto US 250 (Broad Street Rd) EB
- Continue along US 250 (Broad Street Rd) for 3.7 mi.
- Turn LEFT onto Rte 629 (Old Fredericksburg Rd) EB
- Continue along Rte 629 (Old Fredericksburg Rd) for 0.6 mi.
- Turn RIGHT to merge onto I-64 EB access ramp

# CHANGEABLE MESSAGE SIGNS\*\*\*\*

PCMS; I-64 EB, 1.0 mi. prior to Exit 148 Page 1: ROAD | CLOSED | AHEAD Page 2: FOLLOW | DETOUR

PCMS; I-64 EB, 1.0 mi. prior to Exit 143
Page 1: ACCIDENT | ROAD | CLOSED

Page 2: USE | ALT | ROUTE

# **I-64 WESTBOUND**

# TRAFFIC CONTROL POSTS

Post 1W – Close ramp indicated on map and facilitate leftturn traffic from I-64 WB off-ramp onto Rte 629 (Old Fredericksburg Rd) WB

Post 2W – Facilitate left-turn traffic from Rte 605 (Shannon Hill Rd) NB onto the ramp to I-64 WB

# **DETOUR ROUTING INSTRUCTIONS**

- Take Exit 152 to Rte 629 (Old Fredericksburg Rd)
- Turn LEFT onto Rte 629 (Old Fredericksburg Rd) WB
- Continue along Rte 629 (Old Fredericksburg Rd) for 0.8 mi.
- Turn RIGHT onto US 250 (Broad Street Rd) WB
- Continue along US 250 (Broad Street Rd) for 3.7 mi.
- Turn RIGHT onto Rte 605 (Shannon Hill Rd) NB
- Continue along Rte 605 (Shannon Hill Rd) for 0.6 mi.
- Turn LEFT onto I-64 WB access ramp

# CHANGEABLE MESSAGE SIGNS\*\*\*\*

PCMS; I-64 WB, 1.0 mi. prior to Exit 152 Page 1: ROAD | CLOSED | AHEAD Page 2: FOLLOW | DETOUR

PCMS; I-64 WB, 5.0 mi. prior to Exit 152 Page 1: ACCIDENT | ROAD | CLOSED

Page 2: DETOUR | AHEAD

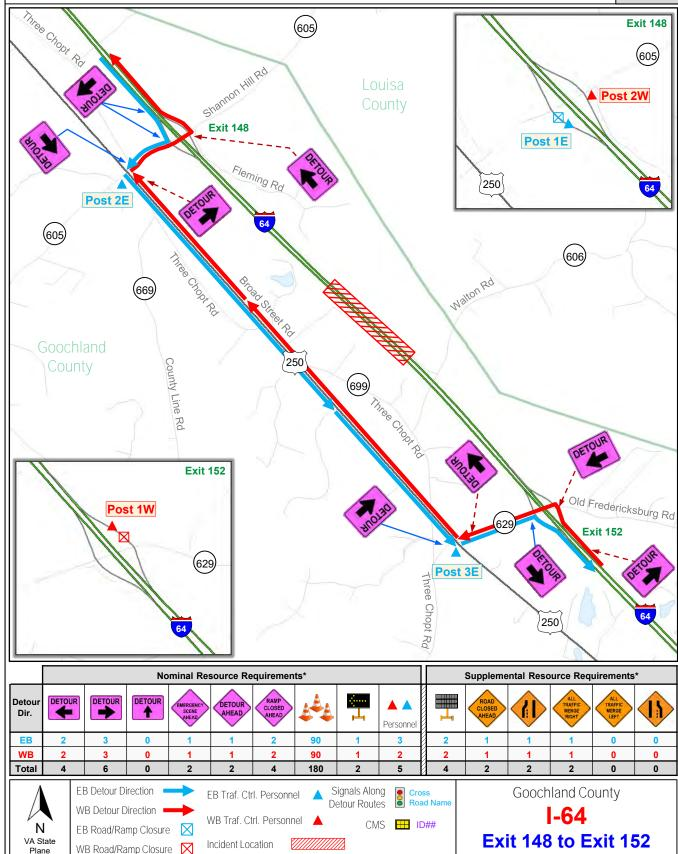
## COORDINATING AGENCIES

VDOT TOC – Richmond	
Virginia State Police – Division 1	
Goochland County Sheriff's Dispatch	















Sheet 1 of 2

# **I-64 EASTBOUND**

# TRAFFIC CONTROL POSTS

Post 1E – Close ramp indicated on map

Post 2E – Facilitate left-turn traffic from Rte 629 (Old Fredericksburg Rd) WB onto US 250 (Broad Street Rd) EB

Post 3E – Facilitate left-turn traffic from US 250 (Broad Street Rd) EB onto US 522 (Cross County Rd) NB

# **DETOUR ROUTING INSTRUCTIONS**

- Take Exit 152 to Rte 629 (Old Fredericksburg Rd)
- Turn RIGHT onto Rte 629 (Old Fredericksburg Rd)
   WB
- Continue along Rte 629 (Old Fredericksburg Rd) for 0.6 mi.
- Turn LEFT onto US 250 (Broad Street Rd) EB
- Continue along US 250 (Broad Street Rd) for 7.0 mi.
- Turn LEFT onto US 522 (Cross County Rd) NB
- Continue along US 522 (Cross County Rd) for 0.5 mi.
- Turn RIGHT to merge onto I-64 EB access ramp

#### CHANGEABLE MESSAGE SIGNS\*\*\*\*

PCMS; I-64 EB, 1.0 mi. prior to Exit 152 Page 1: ROAD | CLOSED | AHEAD Page 2: FOLLOW | DETOUR

PCMS; I-64 EB, 3.0 mi. prior to Exit 148 Page 1: ACCIDENT | ROAD | CLOSED

Page 2: USE | ALT | ROUTE

# **I-64 WESTBOUND**

TRAFFIC CONTROL POSTS

Post 1W – Close ramp indicated on map and facilitate leftturn traffic from I-64 WB off-ramp onto US 522 (Cross County Rd) SB

Post 2W – Facilitate left-turn traffic from Rte 629 (Old Fredericksburg Rd) EB onto the ramp to I-64 WB

# DETOUR ROUTING INSTRUCTIONS

- Take Exit 159 to US 522 (Cross County Rd) SB
- Turn LEFT onto US 522 (Cross County Rd) SB
- Continue along US 522 (Cross County Rd) for 0.5 mi.
- Turn RIGHT onto US 250 (Broad Street Rd) WB
- Continue along US 250 (Broad Street Rd) for 7.0 mi.
- Turn RIGHT onto Rte 629 (Old Fredericksburg Rd)
   FB
- Continue along Rte 629 (Old Fredericksburg Rd) for 0.6 mi.
- Turn LEFT onto I-64 WB access ramp

#### CHANGEABLE MESSAGE SIGNS\*\*\*\*

PCMS; I-64 WB, 1.0 mi. prior to Exit 159
Page 1: ROAD | CLOSED | AHEAD
Page 2: FOLLOW | DETOUR

PCMS; I-64 WB, 5.0 mi. prior to Exit 159 Page 1: ACCIDENT | ROAD | CLOSED

Page 2: DETOUR | AHEAD

# **COORDINATING AGENCIES**

VDOT TOC – Richmond	Louisa County Communications	
	Division	
Virginia State Police – Division 1		
Goochland County Sheriff's Dispatch		

Intersection	Operated By	Control Type*	Operation Type**
US 250 (Broad Street Rd) @ US 522 (Cross County Rd)	VDOT		

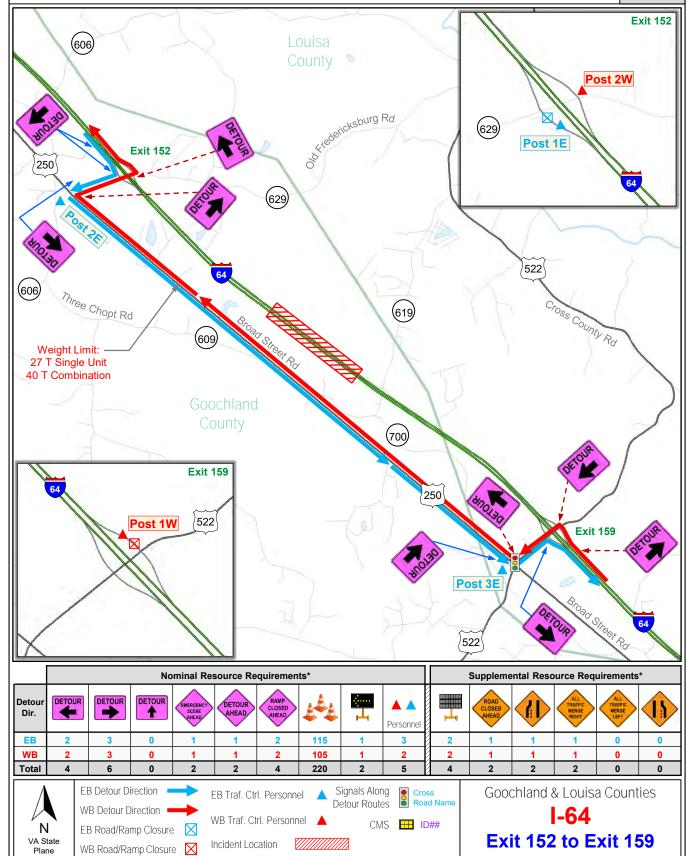
<sup>\*</sup> Control Type: Remote or On-Site







<sup>\*\*</sup> C = Coordinated; U = Uncoordinated; TBC = Time-Base Coordinated









# I-64 EASTBOUND

# TRAFFIC CONTROL POSTS

Post 1E - Close ramp indicated on map

Post 2E – Facilitate left-turn traffic from US 522 (Cross County Rd) SB onto US 250 (Broad Street Rd) EB

Post 3E – Facilitate left-turn traffic from US 250 (Broad Street Rd) EB onto Rte 617 (Oilville Rd) NB

# **DETOUR ROUTING INSTRUCTIONS**

- Take Exit 159 to US 522 (Cross County Rd) SB
- Turn RIGHT onto US 522 (Cross County Rd) SB
- Continue along US 522 (Cross County Rd) for 0.5 mi.
- Turn LEFT onto US 250 (Broad Street Rd) EB
- Continue along US 250 (Broad Street Rd) for 7.8 mi.
- Turn LEFT onto Rte 617 (Oilville Rd) NB
- Continue along Rte 617 (Oilville Rd) for 0.4 mi.
- Turn RIGHT to merge onto I-64 EB access ramp

# CHANGEABLE MESSAGE SIGNS\*\*\*\*

PCMS; I-64 EB, 1.0 mi. prior to Exit 159 Page 1: ROAD | CLOSED | AHEAD Page 2: FOLLOW | DETOUR

PCMS; I-64 EB, 5.0 mi. prior to Exit 159
Page 1: ACCIDENT | ROAD | CLOSED

Page 2: DETOUR | AHEAD

# **I-64 WESTBOUND**

Post 1W – Close ramp indicated on map and facilitate left turn from I-64 WB off-ramp onto Rte 617 (Oilville

Rd) SB

TRAFFIC CONTROL POSTS

Post 2W – Facilitate left-turn traffic from from US 522 (Cross County Rd) NB onto the ramp to I-64 WB

# **DETOUR ROUTING INSTRUCTIONS**

- Take Exit 167 to Rte 617 (Oilville Rd) SB
- Turn LEFT onto Rte 617 (Oilville Rd) SB
- Continue along Rte 617 (Oilville Rd) for 0.6 mi.
- Turn RIGHT onto US 250 (Broad Street Rd) WB
- Continue along US 250 (Broad Street Rd) for 7.8 mi.
- Turn RIGHT onto US 522 (Cross County Rd) NB
- Continue along US 522 (Cross County Rd) for 0.7mi.
- Turn LEFT onto I-64 WB access ramp

# CHANGEABLE MESSAGE SIGNS\*\*\*\*

PCMS; I-64 WB, 1.0 mi. prior to Exit 167 Page 1: ROAD | CLOSED | AHEAD Page 2: FOLLOW | DETOUR

PCMS; I-64 WB, 5.0 mi. prior to Exit 167 Page 1: ACCIDENT | ROAD | CLOSED

Page 2: DETOUR | AHEAD

# **COORDINATING AGENCIES**

VDOT TOC – Richmond	Louisa County Communications	
	Division	
Virginia State Police – Division 1		
Goochland County Sheriff's Dispatch		

Intersection	Operated By	Control Type*	Operation Type**
US 250 (Broad Street Rd) @ US 522 (Cross County Rd)	VDOT		
US 250 (Broad Street Rd) @ Rte 617 (Oilville Rd)	VDOT	On-Site	U

<sup>\*</sup> Control Type: Remote or On-Site

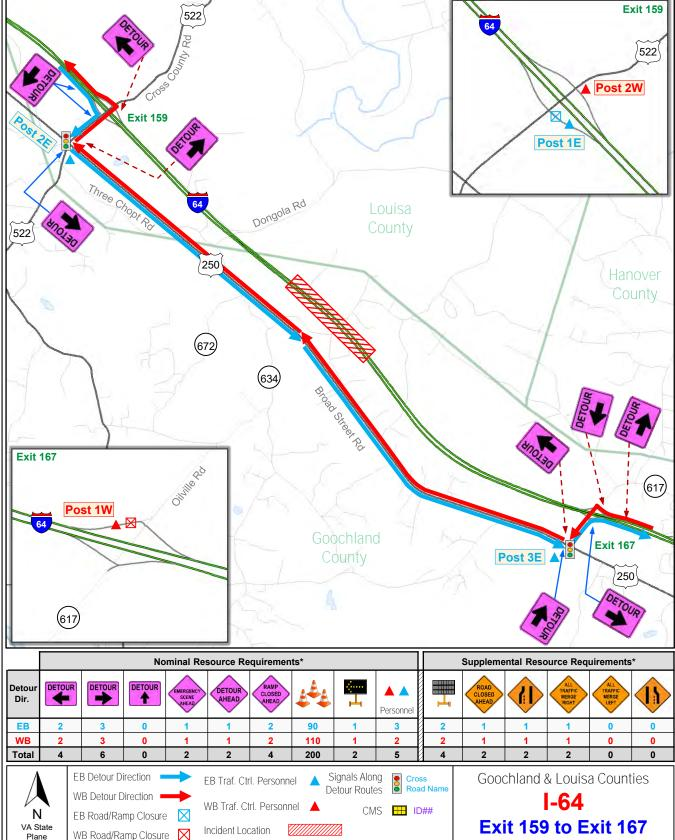






<sup>\*\*</sup> C = Coordinated; U = Uncoordinated; TBC = Time-Base Coordinated











# **I-64 EASTBOUND**

# **I-64 WESTBOUND**

# TRAFFIC CONTROL POSTS

# TRAFFIC CONTROL POSTS

Post 1E - Close ramp indicated on map

**DETOUR ROUTING INSTRUCTIONS** 

Post 1W – Close ramp indicated on map and facilitate left turn traffic from I-64 WB off-ramp onto Rte 623 (Ashland Rd) SB

Post 2E – Facilitate left-turn traffic from Rte 617 (Oilville Rd) SB onto US 250 (Broad Street Rd) EB

Post 2W – Facilitate left-turn traffic from Rte 617 (Oilville Rd) NB onto the ramp to I-64 WB

Post 3E – Facilitate left-turn traffic from US 250 (Broad Street Rd) EB onto Rte 623 (Ashland Rd) NB

# DETOUR ROUTING INSTRUCTIONS

• Take Exit 167 to Rte 617 (Oilville Rd)

- Take Exit 173 to Rte 623 (Ashland Rd)
- Turn RIGHT onto Rte 617 (Oilville Rd) SB
- Turn LEFT onto Rte 623 (Ashland Rd) SB
- Continue along Rte 617 (Oilville Rd) for 0.4 mi.
- Continue along Rte 623 (Ashland Rd) SB 1.2 mi.
- Turn LEFT onto US 250 (Broad Street Rd) EB
- Turn RIGHT onto US 250 (Broad Street Rd) WB

• Continue along US 250 (Broad Street Rd) for 6.7 mi.

- Continue along US 250 (Broad Street Rd) for 6.7 mi.
  Turn LEFT onto Rte 623 (Ashland Rd) NB
- Turn RIGHT onto Rte 617 (Oilville Rd) NB
- Continue along Rte 623 (Ashland Rd) for 1.0 mi.
- Continue along Rte 617 (Oilville Rd) for 0.6 mi.
- Turn RIGHT to merge onto I-64 EB access ramp
- Turn LEFT onto I-64 WB access ramp

# CHANGEABLE MESSAGE SIGNS\*\*\*\*

# CHANGEABLE MESSAGE SIGNS\*\*\*\*

PCMS; I-64 EB, 1.0 mi. prior to Exit 167
Page 1: ROAD | CLOSED | AHEAD
Page 2: FOLLOW | DETOUR

PCMS; I-64 WB, 1.0 mi. prior to Exit 173 Page 1: ROAD | CLOSED | AHEAD Page 2: FOLLOW | DETOUR

PCMS; I-64 EB, 5.0 mi. prior to Exit 167 Page 1: ACCIDENT | ROAD | CLOSED PCMS; I-64 WB, 0.5 mi. prior to Exit 178 Page 1: ACCIDENT | ROAD | CLOSED

Page 2: DETOUR | AHEAD

Page 2: USE | ALT | ROUTE

# COORDINATING AGENCIES

VDOT TOC – Richmond	
Virginia State Police – Division 1	
Goochland County Sheriff's Dispatch	

Intersection	Operated By	Control Type*	Operation Type**
US 250 (Broad Street Rd) @ Rte 617 (Oilville Rd)	VDOT	On-Site	U
US 250 (Broad Street Rd) @ Manakin Rd	VDOT	Remote	С
US 250 (Broad Street Rd) @ Oak Grove Dr			
US 250 (Broad Street Rd) @ Hockett Rd	VDOT	Remote	С
US 250 (Broad Street Rd) @ Rte 623 (Ashland Rd)	VDOT	Remote	С

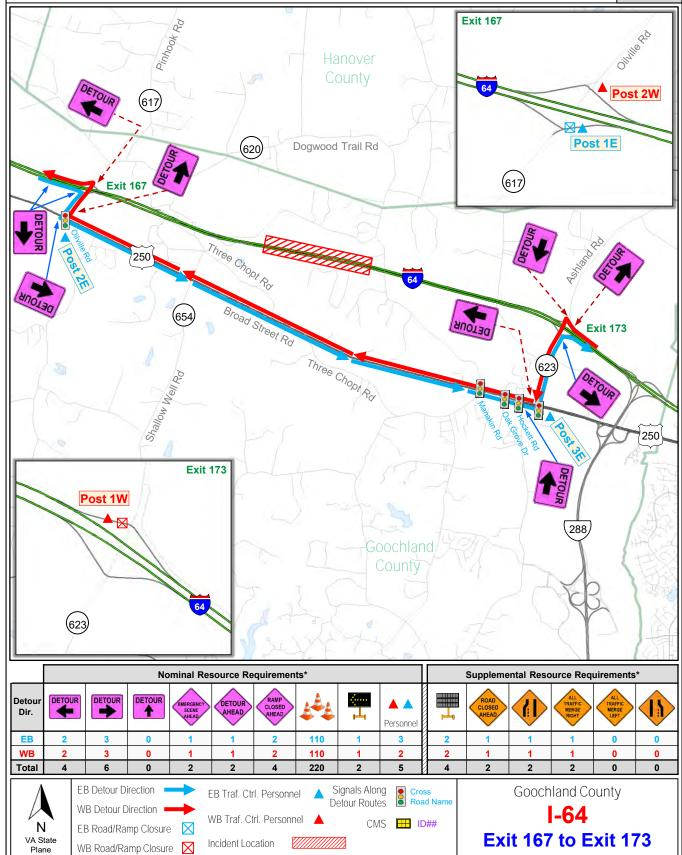
<sup>\*</sup> Control Type: Remote or On-Site







<sup>\*\*</sup> C = Coordinated; U = Uncoordinated; TBC = Time-Base Coordinated









# **I-64 EASTBOUND**

# TRAFFIC CONTROL POSTS

Post 1E – Close ramp indicated on map

Post 2E – Facilitate left-turn traffic from Rte 623 (Ashland Rd) SB onto US 250 (Broad Street Rd) EB

# **DETOUR ROUTING INSTRUCTIONS**

- Take Exit 173 to Rte 623 (Ashland Rd) SB
- Turn RIGHT onto Rte 623 (Ashland Rd) SB
- Continue along Rte 623 (Ashland Rd) for 1.0 mi.
- Turn LEFT onto US 250 (Broad Street Rd) EB
- Continue along US 250 (Broad Street Rd) for 1.0 mi.
- Turn RIGHT onto Rte 288 NB
- Continue along Rte 288 for 0.3 mi.
- Take RIGHT exit for the I-64 EB access ramp

# **CHANGEABLE MESSAGE SIGNS\*\*\*\***

CMS I-64 EB at MM 172.9

Page 1: ROAD | CLOSED | AHEAD Page 2: FOLLOW | DETOUR

PCMS; I-64 EB, 5.0 mi. prior to Exit 173
Page 1: ACCIDENT | ROAD | CLOSED

Page 2: DETOUR | AHEAD

# **I-64 WESTBOUND**

# TRAFFIC CONTROL POSTS

Post 1W – Facilitate left-turn traffic from Rte 288 SB offramp onto US 250 (Broad Street Rd) WB

Post 2W – Facilitate left-turn traffic from Rte 623 (Ashland Rd) NB onto the ramp to I-64 WB

# **DETOUR ROUTING INSTRUCTIONS**

- Take Exit 175 to Rte 288 SB
- Continue along Rte 288 for 0.3 mi.
- Take RIGHT exit to US 250 (Broad Street Rd)
- · Keep LEFT at the fork
- Turn LEFT onto US 250 (Broad Street Rd) WB
- Continue along US 250 (Broad Street Rd) for 1.0 mi.
- Turn RIGHT onto Rte 623 (Ashland Rd) NB
- Continue along Rte 623 (Ashland Rd) for 1.2 mi.
- Turn LEFT onto I-64 WB access ramp

# CHANGEABLE MESSAGE SIGNS\*\*\*\*

PCMS; I-64 WB, 1.0 mi. prior to Exit 175 Page 1: ROAD | CLOSED | AHEAD

Page 2: FOLLOW | DETOUR

PCMS; I-64 WB, 1.0 mi. prior to Exit 180 Page 1: ACCIDENT | ROAD | CLOSED

Page 2: USE | ALT | ROUTE

# COORDINATING AGENCIES

VDOT TOC – Richmond	
Virginia State Police – Division 1	
Goochland County Sheriff's Dispatch	

Intersection	Operated By	Control Type*	Operation Type**
Rte 623 (Ashland Rd) @ US 250 (Broad Street Rd)	VDOT	Remote	С
Rte 623 (Ashland Rd) @ I-64 EB (on/off ramp)	VDOT	On-Site	U

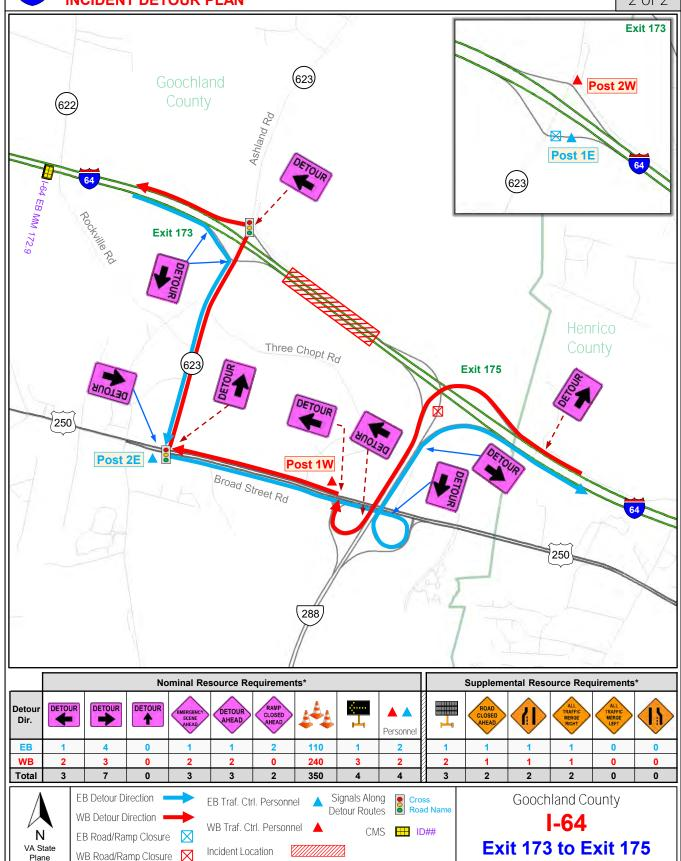
<sup>\*</sup> Control Type: Remote or On-Site







<sup>\*\*</sup> C = Coordinated; U = Uncoordinated; TBC = Time-Base Coordinated









Sheet 1 of 3

# **I-64 EASTBOUND**

# TRAFFIC CONTROL POSTS

Post 1E – Close ramp indicated on map

# DETOUR ROUTING INSTRUCTIONS (From I-64 EB)\*\*\*

- Take Exit 175 to Rte 288 SB
- Continue along Rte 288 for 0.3 mi.
- Take RIGHT exit onto US 250 (Broad Street Rd)
- Keep RIGHT at the fork to merge onto US 250 (Broad Street Rd) EB
- Continue along US 250 (Broad Street Rd) for 3.6 mi.
- · Take RIGHT exit for the I-64 EB access ramp

# DETOUR ROUTING INSTRUCTIONS (To I-295 SB)\*\*\*

- Take Exit 175 to Rte 288 SB
- Continue along Rte 288 for 0.6 mi.
- Take RIGHT exit onto US 250 (Broad Street Rd)
- Keep RIGHT at the fork to merge onto US 250 (Broad Street Rd) EB
- Continue along US 250 (Broad Street Rd) for 3.7 mi.
- Take RIGHT exit for the I-64 WB access ramp
- Continue along I-64 WB for 0.6 mi.
- Take RIGHT exit (Exit 177) to I-295 NB

# \*\*\*DETOURS OCCUR SIMULTANEOUSLY

# CHANGEABLE MESSAGE SIGNS\*\*\*\*

CMS I-64 EB MM 172.9

Page 1: ROAD | CLOSED | AHEAD

Page 2: FOLLOW | DETOUR

PCMS; I-64 EB, 3.0 mi. prior to Exit 173
Page 1: ACCIDENT | ROAD | CLOSED

Page 2: USE | ALT | ROUTE

PCMS-EB; US 250 EB, 0.25 mi. prior to I-64 access ramps

Page 1: I-64 E | NEXT | EXIT

Page 2: I-295 S | USE RAMP | TO I-64W

# **I-64 WESTBOUND**

TRAFFIC CONTROL POSTS

Post 1W - Close ramp indicated on map

Post 2W – Facilitate left-turn traffic from US 250 (Broad Street Rd) EB onto the ramp to Rte 288 NB

# DETOUR ROUTING INSTRUCTIONS (From I-64 WB)\*\*\*

- Take Exit 178A to US 250 (Broad Street Rd) WB
- Continue along US 250 (Broad Street Rd) for 3.7 mi.
- Turn LEFT onto Rte 288 NB
- Continue along Rte 288 for 0.3 mi.
- Take LEFT exit for the I-64 WB access ramp

# DETOUR ROUTING INSTRUCTIONS (From I-295 NB)\*\*\*

- Take Exit 53B to I-64 EB
- Continue along I-64 EB for 0.6 mi
- Take Exit 178A to US 250 (Broad Street Rd) WB
- Continue along US 250 (Broad Street Rd) for 3.7 mi.
- Turn LEFT onto Rte 288 NB
- Continue along Rte 288 for 0.3 mi.
- Take LEFT exit for the I-64 WB access ramp

# \*\*\*DETOURS OCCUR SIMULTANEOUSLY

#### CHANGEABLE MESSAGE SIGNS\*\*\*\*

PCMS; I-64 WB, 1.0 mi. prior to Exit 178

Page 1: ROAD | CLOSED | AHEAD

Page 2: FOLLOW | DETOUR

PCMS; I-64 WB, 1.0 mi. prior to Exit 183

Page 1: ACCIDENT | ROAD | CLOSED

Page 2: USE | ALT | ROUTE

PCMS; I-295 NB 0.5 mi. prior to Exit 53

Page 1: ROAD | CLOSED | AHEAD

Page 2: FOLLOW | DETOUR

PCMS; I-295 NB 1.0 mi. prior to Exit 49

Page 1: I-64 W | CLOSED | AT EX 53

Page 2: USE | ALT | ROUTE

# COORDINATING AGENCIES

VDOT TOC – Richmond	Henrico County Police Division	
Virginia State Police – Division 1		
Goochland County Sheriff's Dispatch		









Intersection	Operated By	Control Type*	Operation Type**
US 250 (Broad Street Rd) @ Wilkes Ridge Pkwy	VDOT	Remote	С
US 250 (Broad Street Rd) @ N Gayton Dr	VDOT	Remote	С
US 250 (Broad Street Rd) @ Town Center West	VDOT	Remote	С
US 250 (Broad Street Rd) @ Short Pump	VDOT	Remote	С
US 250 (Broad Street Rd) @ Lauderdale Dr	VDOT	Remote	С
US 250 (Broad Street Rd) @ Spring Oak Dr	VDOT	Remote	С
US 250 (Broad Street Rd) @ Pouncy Tract	VDOT	Remote	С
US 250 (Broad Street Rd) @ John Rolfe Pkwy	VDOT	Remote	С
US 250 (Broad Street Rd) @ Brownstone Blvd	VDOT	Remote	С
US 250 (Broad Street Rd) @ Tom Leonard Dr	VDOT	Remote	С
US 250 (Broad Street Rd) @ I-64 EB Ramp	VDOT	Remote	С

<sup>\*</sup> Control Type: Remote or On-Site

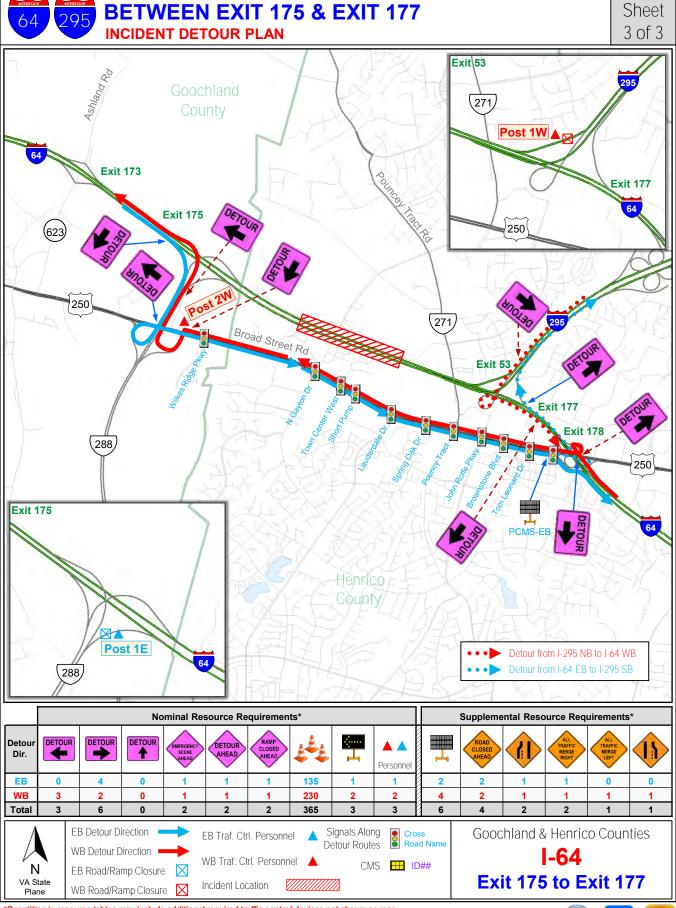








<sup>\*\*</sup> C = Coordinated; U = Uncoordinated; TBC = Time-Base Coordinated









Sheet 1 of 3

# I-64 EASTBOUND

# TRAFFIC CONTROL POSTS

Post 1E - Close ramp indicated on map

Post 2E – Facilitate left-turn traffic from Rte 623 (Ashland Rd) SB onto US 250 (Broad Street Rd) EB

Post 3E - Close ramp indicated on map

# DETOUR ROUTING INSTRUCTIONS (From I-64 EB)\*\*\*

- Take Exit 173 to Rte 623 (Ashland Rd)
- Turn RIGHT onto Rte 623 (Ashland Rd) SB
- Continue along Rte 623 (Ashland Rd) for 1.0 mi.
- Turn LEFT onto US 250 (Broad Street Rd) EB
- Continue along US 250 (Broad Street Rd) for 4.5 mi.
- Take RIGHT exit for the I-64 EB access ramp

# DETOUR ROUTING INSTRUCTIONS (To I-295 SB)\*\*\*

- Take Exit 173 to Rte 623 (Ashland Rd) SB
- Continue along Rte 623 (Ashland Rd) for 1.0 mi.
- Turn LEFT onto US 250 (Broad Street Rd) EB
- Continue along US 250 (Broad Street Rd) for 4.5 mi.
- Take RIGHT exit for the I-64 WB access ramp
- Continue along I-64 WB for 0.6 mi.
- Take RIGHT exit (Exit 177) to I-295 NB

# \*\*\*DETOURS OCCUR SIMULTANEOUSLY

# CHANGEABLE MESSAGE SIGNS\*\*\*\*

CMS I-64 EB MM 172.9

Page 1: ROAD | CLOSED | AHEAD Page 2: FOLLOW | DETOUR

PCMS; I-64 EB, 5.0 mi. prior to Exit 173
Page 1: ACCIDENT | ROAD | CLOSED

Page 2: DETOUR | AHEAD

PCMS-EB; US 250 EB, 0.25 mi. prior to I-64 access ramps

Page 1: I-64 E | NEXT | EXIT

Page 2: I-295 S | USE RAMP | TO I-64W

# **I-64 WESTBOUND**

TRAFFIC CONTROL POSTS

Post 1W – Close ramp indicated on map

Post 2W – Facilitate left-turn traffic from Rte 623 (Ashland Rd) NB onto the ramp to I-64 WB

Post 3W - Close ramp indicated on map

# DETOUR ROUTING INSTRUCTIONS (From I-64 WB)\*\*\*

- Take Exit 178A to US 250 (Broad Street Rd) WB
- Turn RIGHT onto US 250 (Broad Street Rd) WB
- Continue along US 250 (Broad Street Rd) for 4.7 mi.
- Turn RIGHT onto Rte 623 (Ashland Rd) NB
- Continue along Rte 623 (Ashland Rd) for 1.2 mi.
- Turn LEFT onto I-64 WB access ramp

# **DETOUR ROUTING INSTRUCTIONS (From I-295 NB)\*\*\***

- Take Exit 53B to I-64 EB
- Continue along I-64 EB for 0.7 mi
- Take Exit 178A to US 250 (Broad Street Rd) WB
- Turn RIGHT onto US 250 (Broad Street Rd) WB
- Continue along US 250 (Broad Street Rd) for 4.7 mi.
- Turn RIGHT onto Rte 623 (Ashland Rd) NB
- Continue along Rte 623 (Ashland Rd) for 1.2 mi.
- Turn LEFT onto I-64 WB access ramp

# \*\*\*DETOURS OCCUR SIMULTANEOUSLY

# CHANGEABLE MESSAGE SIGNS\*\*\*\*

PCMS; I-64 WB, 1.0 mi. prior to Exit 178 Page 1: ROAD | CLOSED | AHEAD

Page 2: FOLLOW | DETOUR

PCMS; I-64 WB, 1.0 mi. prior to Exit 183
Page 1: ACCIDENT | ROAD | CLOSED

Page 2: USE | ALT | ROUTE

PCMS; I-295 NB 0.5 mi. prior to Exit 53
Page 1: ROAD | CLOSED | AHEAD
Page 2: FOLLOW | DETOUR

PCMS; I-295 NB 1.0 mi. prior to Exit 49

Page 1: I-64 W | CLOSED | AT EX 53

Page 2: USE | ALT | ROUTE

# **COORDINATING AGENCIES**

VDOT TOC – Richmond	Henrico County Police Division	
Virginia State Police – Division 1		
Goochland County Sheriff's Dispatch		









Intersection	Operated By	Control Type*	Operation Type**
US 250 (Broad Street Rd) @ Wilkes Ridge Pkwy	Henrico County	Remote	U
US 250 (Broad Street Rd) @ N Gayton Dr	Henrico County	Remote	U
US 250 (Broad Street Rd) @ Town Center West	Henrico County	Remote	U
US 250 (Broad Street Rd) @ Short Pump	Henrico County	Remote	U
US 250 (Broad Street Rd) @ Lauderdale Dr	Henrico County	Remote	U
US 250 (Broad Street Rd) @ Spring Oak Dr	Henrico County	Remote	U
US 250 (Broad Street Rd) @ Pump Rd	Henrico County	Remote	U
US 250 (Broad Street Rd) @ John Rolfe Pkwy	Henrico County	Remote	U
US 250 (Broad Street Rd) @ Brownstone Blvd	Henrico County	Remote	U
US 250 (Broad Street Rd) @ Tom Leonard Dr	Henrico County	Remote	U

<sup>\*</sup> Control Type: Remote or On-Site









<sup>\*\*</sup> C = Coordinated; U = Uncoordinated; TBC = Time-Base Coordinated







Sheet 1 of 3

# **I-64 EASTBOUND**

TRAFFIC CONTROL POSTS

Post 1E – Close ramp indicated on map Post 2E – Close ramp indicated on map

• Take Exit 175 to Rte 288 SB

• Continue along Rte 288 for 0.3 mi.

• Take RIGHT exit to US 250 (Broad Street Rd) EB

DETOUR ROUTING INSTRUCTIONS (From I-64 EB)\*\*\*

• Continue along US 250 (Broad Street Rd) for 3.6 mi.

• Take RIGHT exit for the I-64 EB access ramp

DETOUR ROUTING INSTRUCTIONS (From I-295 NB)\*\*\*

Take Exit 53A to I-64 WB

• Continue along I-64 for 2.2 mi.

Take Exit 175 to Rte 288 SB

• Continue along Rte 288 for 0.3 mi.

• Take RIGHT exit onto US 250 (Broad Street Rd) EB

• Continue along US 250 (Broad Street Rd) for 3.7 mi.

• Take RIGHT exit for the I-64 EB access ramp

\*\*\*DETOURS OCCUR SIMULTANEOUSLY

CHANGEABLE MESSAGE SIGNS\*\*\*\*

CMS I-64 EB MM 172.9

Page 1: I-64 EAST | CLOSED | AT EXIT 177
Page 1: FOLLOW | DETOUR | AHEAD

PCMS; I-64 EB, 0.5 mi. prior to Exit 173
Page 1: ACCIDENT | ROAD | CLOSED

Page 2: USE | ALT | ROUTE

PCMS; I-295 NB 0.5 mi. prior to Exit 53 Page 1: ROAD | CLOSED | AHEAD

Page 2: FOLLOW | DETOUR

PCMS; I-295 NB 1.0 mi. prior to Exit 49

Page 1: I-64 E | CLOSED | AT EX 53

Page 2: USE | ALT | ROUTE

# **I-64 WESTBOUND**

Post 1W – Close ramp indicated on map

TRAFFIC CONTROL POSTS

Post 2W – Close ramp indicated on map

Post 3W – Facilitate left-turn traffic from US 250 (Broad Street Rd) WB onto the Rte 288 NB access ramp

# DETOUR ROUTING INSTRUCTIONS (From I-64 WB)\*\*\*

• Take Exit 178A to US 250 (Broad Street Rd) WB

• Continue along US 250 (Broad Street Rd) for 3.7 mi.

• Turn LEFT onto Rte 288 NB

• Continue along Rte 288 for 0.3 mi.

• Take LEFT exit for the I-64 WB access ramp

# DETOUR ROUTING INSTRUCTIONS (To I-295 SB)\*\*\*

• Take Exit 178A to US 250 (Broad Street Rd) WB

• Continue along US 250 (Broad Street Rd) for 3.7 mi.

• Take LEFT exit for the Rte 288 NB access ramp

• Continue along Rte 288 for 0.3 mi.

• Take RIGHT exit for the I-64 EB access ramp

• Continue along I-64 EB for 2.2 mi.

• Take RIGHT exit (Exit 177) to I-295 SB

#### \*\*\*DETOURS OCCUR SIMULTANEOUSLY

# **CHANGEABLE MESSAGE SIGNS\*\*\*\***

PCMS; I-64 WB, 1.0 mi. prior to Exit 178

Page 1: ROAD | CLOSED | AHEAD

Page 2: FOLLOW | DETOUR

PCMS; I-64 WB, 1.0 mi. prior to Exit 183

Page 1: ACCIDENT | ROAD | CLOSED

Page 2: USE | ALT | ROUTE

PCMS-WB; US 250 EB, 0.25 mi. prior to I-64 access ramps

Page 1: I-64 E | EXIT | RIGHT

Page 2: I-64 W | EXIT | LEFT

#### COORDINATING AGENCIES

VDOT TOC – Richmond	Henrico County Police Division	
Virginia State Police – Division 1		
Goochland County Sheriff's Dispatch		









Intersection	Operated By	Control Type*	Operation Type**
US 250 (Broad Street Rd) @ Wilkes Ridge Pkwy	VDOT	Remote	С
US 250 (Broad Street Rd) @ N Gayton Dr	VDOT	Remote	С
US 250 (Broad Street Rd) @ Town Center West	VDOT	Remote	С
US 250 (Broad Street Rd) @ Short Pump	VDOT	Remote	С
US 250 (Broad Street Rd) @ Lauderdale Dr	VDOT	Remote	С
US 250 (Broad Street Rd) @ Spring Oak Dr	VDOT	Remote	С
US 250 (Broad Street Rd) @ Pump Rd	VDOT	Remote	С
US 250 (Broad Street Rd) @ John Rolfe Pkwy	VDOT	Remote	С
US 250 (Broad Street Rd) @ Brownstone Blvd	VDOT	Remote	С
US 250 (Broad Street Rd) @ Tom Leonard Dr	VDOT	Remote	С
US 250 (Broad Street Rd) @ I-64 EB Ramp	VDOT	Remote	С

<sup>\*</sup> Control Type: Remote or On-Site









<sup>\*\*</sup> C = Coordinated; U = Uncoordinated; TBC = Time-Base Coordinated



**Exit 177 to Exit 178** 





WB Road/Ramp Closure

Incident Location

VA State

Plane

Sheet 1 of 3

# **I-64 EASTBOUND**

# TRAFFIC CONTROL POSTS

Post 1E – Close ramp indicated on map

Post 2E - Facilitate left-turn traffic from US 250 (Broad Street Rd) WB onto Cox Rd NB

Post 3E – Facilitate left-turn traffic from Cox Rd NB onto Nuckols Rd NB

# **I-64 WESTBOUND**

Post 1W – Close ramp indicated on map

TRAFFIC CONTROL POSTS

Post 2W - Close ramp indicated on map

Post 3W - Close ramp indicated on map

Post 4W - Close ramp indicated on map

Post 5W - Facilitate left-turn traffic from US 250 (Broad Street Rd) WB onto the I-64 EB access ramp

Post 6W - Facilitate left-turn traffic from US 250 (Broad Street Rd) WB onto the Rte 288 NB access ramp

# DETOUR ROUTING INSTRUCTIONS (From I-64 EB)\*\*\*

- Take Exit 175 to Rte 288 SB
- Continue along Rte 288 for 0.3 mi.
- Take RIGHT exit to US 250 (Broad Street Rd) EB
- Continue along US 250 (Broad Street Rd) for 3.6 mi.
- Turn RIGHT to merge onto I-64 EB access ramp

# DETOUR ROUTING INSTRUCTIONS (To I-295 SB)\*\*\*

- Take Exit 175 to Rte 288 SB
- Continue along Rte 288 for 0.3 mi.
- Take RIGHT exit onto US 250 (Broad Street Rd) EB
- Continue along US 250 (Broad Street Rd) for 4.3 mi.
- Turn LEFT onto Cox Rd NB
- Continue along Cox Rd for 1.5 mi.
- Turn LEFT onto Nuckols Rd NB
- Continue along Nuckols Rd 0.4 mi.
- Turn RIGHT onto I-295 SB access ramp

# DETOUR ROUTING INSTRUCTIONS (From I-295 NB)\*\*\*

- Take Exit 51B to Nuckols Rd SB
- Continue along Nuckols Rd 0.6 mi.
- Turn RIGHT onto Cox Rd SB
- Continue along Cox Rd for 1.5 mi.
- Turn RIGHT onto US 250 (Broad Street Rd) WB
- Continue along US 250 (Broad Street Rd) for 0.7 mi.
- Turn LEFT onto I-64 EB access ramp

# DETOUR ROUTING INSTRUCTIONS (From I-64 WB)\*\*\* • Take Exit 178A to US 250 (Broad Street Rd) WB

- Continue along US 250 (Broad Street Rd) for 3.7 mi.
- Turn LEFT onto Rte 288 NB
- Continue along Rte 288 for 0.3 mi.
- Take LEFT exit for the I-64 WB access ramp

# DETOUR ROUTING INSTRUCTIONS (From I-295 NB)\*\*\*

- Take Exit 51B to Nuckols Rd SB
- Continue along Nuckols Rd 0.6 mi.
- Turn RIGHT onto Cox Rd SB
- Continue along Cox Rd for 1.5 mi.
- Turn RIGHT onto US 250 (Broad Street Rd) WB
- Continue along US 250 (Broad Street Rd) for 4.3 mi.
- Turn LEFT onto Rte 288 NB
- Continue along Rte 288 for 0.3 mi.
- Turn LEFT onto I-64 WB access ramp

# \*\*\*DETOURS OCCUR SIMULTANEOUSLY











# **I-64 EASTBOUND**

# CHANGEABLE MESSAGE SIGNS\*\*\*\*

CMS I-64 EB MM 172.9

Page 1: ROAD | CLOSED | AHEAD Page 2: FOLLOW | DETOUR

PCMS; I-64 EB, 5.0 mi. prior to Exit 173
Page 1: ACCIDENT | ROAD | CLOSED

Page 2: DETOUR | AHEAD

PCMS-EB; US 250 EB, 0.25 mi. prior to I-64 access ramps

Page 1: I-64 E | NEXT | EXIT

Page 2: I-295 S | KEEP | STRAIGHT

# I-64 WESTBOUND

# CHANGEABLE MESSAGE SIGNS\*\*\*\*

PCMS; I-64 WB, 0.5 mi. prior to Exit 178 Page 1: ROAD | CLOSED | AHEAD

Page 2: FOLLOW | DETOUR

PCMS; I-64 WB, 1.0 mi. prior to Exit 183
Page 1: ACCIDENT | ROAD | CLOSED

Page 2: USE | ALT | ROUTE

PCMS; I-295 NB 0.5 mi. prior to Exit 51 Page 1: ROAD | CLOSED | AHEAD Page 2: FOLLOW | DETOUR

PCMS; I-295 NB 3.0 mi. prior to Exit 49 Page 1: ACCIDENT | ROAD | CLOSED

Page 2: USE | ALT | ROUTE

PCMS-WB; US 250 EB, 0.25 mi. prior to I-64 access ramps

Page 1: I-64 E | LT EXIT | AHEAD Page 2: I-64 W | KEEP | STRAIGHT

# COORDINATING AGENCIES

VDOT TOC – Richmond	Henrico County Police Division	
Virginia State Police – Division 1		
Goochland County Sheriff's Dispatch		

Intersection	Operated By	Control Type*	Operation Type**
US 250 (Broad Street Rd) @ Wilkes Ridge Pkwy	VDOT	Remote	С
US 250 (Broad Street Rd) @ N Gayton Dr	VDOT	Remote	С
US 250 (Broad Street Rd) @ Town Center West	VDOT	Remote	С
US 250 (Broad Street Rd) @ Short Pump	VDOT	Remote	С
US 250 (Broad Street Rd) @ Lauderdale Dr	VDOT	Remote	С
US 250 (Broad Street Rd) @ Spring Oak Dr	VDOT	Remote	С
US 250 (Broad Street Rd) @ Pump Rd	VDOT	Remote	С
US 250 (Broad Street Rd) @ John Rolfe Pkwy	VDOT	Remote	С
US 250 (Broad Street Rd) @ Brownstone Blvd	VDOT	Remote	С
US 250 (Broad Street Rd) @ Tom Leonard Dr	VDOT	Remote	С
US 250 (Broad Street Rd) @ I-64 (on/off ramp)	VDOT	Remote	С
US 250 (Broad Street Rd) @ Dominion Blvd	VDOT	Remote	С
US 250 (Broad Street Rd) @ Cox Rd	VDOT	Remote	С
Cox Rd @ Innslake Dr	Henrico County	Remote	U
Cox Rd @ Waterfront PI	Henrico County	Remote	U
Cox Rd @ Sadler Rd	Henrico County	Remote	U
Cox Rd @ Nuckols Rd	Henrico County	Remote	С
Nucklos Rd @ Sadler Rd	Henrico County	Remote	С

<sup>\*</sup> Control Type: Remote or On-Site

<sup>\*\*</sup> C = Coordinated; U = Uncoordinated; TBC = Time-Base Coordinated









CMS

**Ⅲ** ID##



**Total Interchange Loss** 





Incident Location

Ν

VA State

Plane

EB Road/Ramp Closure

WB Road/Ramp Closure

I-95 SOUTHBOUND	I-95 NORTHBOUND
TRAFFIC CONTROL POSTS	TRAFFIC CONTROL POSTS
NONE	Posts 1N-5N – Close ramp indicated on map
DETOUR ROUTING INSTRUCTIONS NONE	<ul> <li>DETOUR ROUTING INSTRUCTIONS</li> <li>Take Exit 62 to Rte 288 (World War II Veterans Memorial Hwy)</li> <li>Continue along Rte 288 (World War II Veterans Memorial Hwy) for 32.1 mi.</li> <li>Keep RIGHT to merge onto I-64 EB</li> <li>Continue along I-64 EB for 2.4 mi.</li> <li>Take Exit 177 to merge onto I-295 SB</li> <li>Continue along I-295 SB for 9.8 mi.</li> <li>Take Exit 43B to I-95 NB</li> </ul>
CHANGEABLE MESSAGE SIGNS**** NONE	CHANGEABLE MESSAGE SIGNS****  PCMS I-95 NB 1.0 mi. prior to Exit 62 Page 1: ROAD   CLOSED   AHEAD Page 2: FOLLOW   DETOUR  CMS I-95 NB MM 59.3 Page 1: ACCIDENT   ROAD CLOSED   AT EXIT 62 Page 2: DETOUR   AHEAD  PCMS; I-95 NB, 1.0 mi. prior to Exit 54 Page 1: ACCIDENT   ROAD   CLOSED Page 2: DETOUR   AHEAD  CMS I-95 NB MM 46.1, CMS I-95 NB MM 41.9 Page 1: ACCIDENT   I-95 N CLOSED   AT EXIT 62 Page 2: USE   ALTERNATE   ROUTE

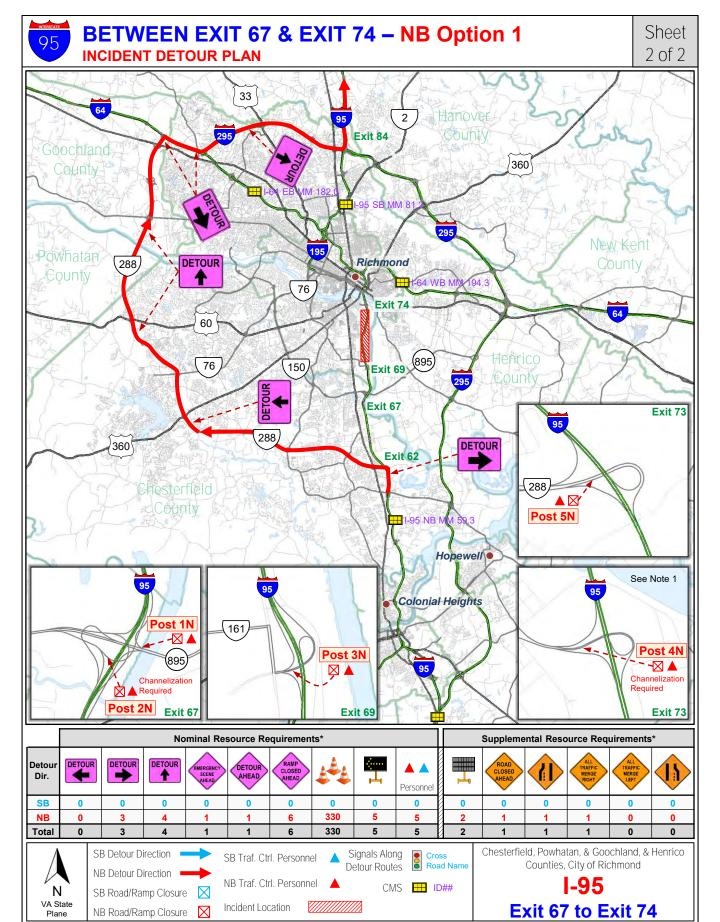
# **COORDINATING AGENCIES**

VDOT TOC – Richmond	Powhatan County ECC	City of Richmond Department of	
		Emergency Communications	
Virginia State Police – Division 1	Goochland County Sheriff's Dispatch		
Chesterfield County ECC	Henrico County Police Division		















# **I-95 SOUTHBOUND**

# TRAFFIC CONTROL POSTS

Post 1S – Close ramp indicated on map and facilitate leftturn traffic from I-95 SB off-ramp onto Rte 629 (Moore's Ferry Rd) NB

# **DETOUR ROUTING INSTRUCTIONS**

- Take VA Exit 4 to Rte 629 (Moore's Ferry Rd) NB
- Continue along Rte 629 (Moore's Ferry Rd) for 1.0 mi
- Turn RIGHT onto US 301 (Skippers Rd) SB
- Continue along US 301 (Skippers Rd) for 5.5 mi.
- Turn RIGHT onto NC Rte 48 (Pleasant Hill Rd) WB
- Continue along NC Rte 48 (Pleasant Hill Rd) for 3.1 mi.
- Turn LEFT onto the I-95 SB access ramp

#### CHANGEABLE MESSAGE SIGNS\*\*\*\*

PCMS; I-95 SB, 1.0 mi. prior to VA Exit 4
Page 1: ROAD | CLOSED | AHEAD
Page 2: FOLLOW | DETOUR

PCMS; I-95 SB, 1.0 mi. prior to VA Exit 8
Page 1: ACCIDENT | ROAD | CLOSED

Page 2: USE | ALT | ROUTE

# **I-95 NORTHBOUND**

# TRAFFIC CONTROL POSTS

Post 1N – Close ramp indicated on map

Post 2N – Facilitate left-turn traffic from US 301 (Skippers Rd) NB onto Rte 629 (Moore's Ferry Rd) SB

# **DETOUR ROUTING INSTRUCTIONS**

- Take NC Exit 180 to NC Rte 48 (Pleasant Hill Rd) EB
- Continue along NC Rte 48 (Pleasant Hill Rd) for 2.9 mi.
- Turn LEFT onto US 301 (Skippers Rd) NB
- Continue along US 301 (Skippers Rd) for 5.5 mi.
- Turn LEFT onto Rte 629 (Moore's Ferry Rd) SB
- Continue along Rte 629 (Moore's Ferry Rd) for 0.9 mi.
- Turn RIGHT onto the I-95 NB access ramp

#### CHANGEABLE MESSAGE SIGNS\*\*\*\*

PCMS; I-95 NB, 1.0 mi. prior to NC Exit 180

Page 1: ROAD | CLOSED | AHEAD

Page 2: FOLLOW | DETOUR

DMS; I-95 NB at MM 173.0, DMS; I-95 NB at MM 172.0 Page 1: ACCIDENT | ROAD CLOSED | AT EXIT 180

Page 1: USE | ALTERNATE | ROUTE

# **COORDINATING AGENCIES**

1			
l	VDOT TOC – Richmond	Greenville County ECC	
	VDOT TOC – Hampton Roads	NCDOT Triangle Transportation	
		Management Center	
l	Virginia State Police – Division 5	NC State Highway Patrol Troop C	
۱		Communications	

Intersection	Operated By	Control Type*	Operation Type**
US 301 (Skippers Rd) @ Forest Rd	VDOT		

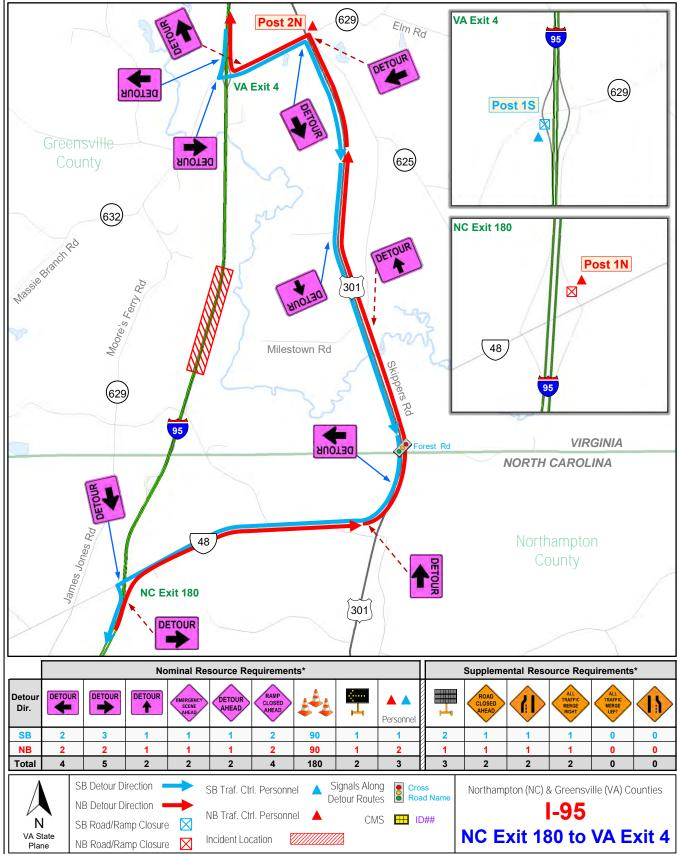
<sup>\*</sup> Control Type: Remote or On-Site







<sup>\*\*</sup> C = Coordinated; U = Uncoordinated; TBC = Time-Base Coordinated









# **I-95 SOUTHBOUND**

# TRAFFIC CONTROL POSTS

Post 1S – Close ramp indicated on map

Post 2S - Facilitate left-turn traffic from Rte 629 (Moore's Ferry Rd) SB onto the I-95 SB access ramp

#### **DETOUR ROUTING INSTRUCTIONS**

- Take Exit 8 to US 301 (Skippers Rd) SB
- Continue along US 301 (Skippers Rd) for 3.9 mi.
- Turn RIGHT onto Rte 629 (Moore's Ferry Rd) SB
- Continue along Rte 629 (Moore's Ferry Rd) for 1.2
- Turn LEFT onto the I-95 SB access ramp

# **CHANGEABLE MESSAGE SIGNS\*\*\*\***

PCMS; I-95 SB, 1.0 mi. prior to Exit 8 Page 1: ROAD | CLOSED | AHEAD Page 2: FOLLOW | DETOUR PCMS; I-95 SB, 5.0 mi. prior to Exit 8 Page 1: ACCIDENT | ROAD | CLOSED

Page 2: DETOUR | AHEAD

# **I-95 NORTHBOUND**

TRAFFIC CONTROL POSTS

Post 1N – Close ramp indicated on map

Post 2N - Facilitate left-turn traffic from Rte 629 (Moore's Ferry Rd) NB onto US 301 (Skippers Rd) NB

Post 3N – Facilitate left-turn traffic from US 301 (Skippers Rd) NB onto the I-95 NB access ramp

# **DETOUR ROUTING INSTRUCTIONS**

- Take Exit 4 to Rte 629 (Moore's Ferry Rd) NB
- Continue along Rte 629 (Moore's Ferry Rd) for 0.9
- Turn LEFT onto US 301 (Skippers Rd) NB
- Continue along US 301 (Skippers Rd) for 3.9 mi.
- Turn LEFT onto the I-95 NB access ramp

# CHANGEABLE MESSAGE SIGNS\*\*\*\*

PCMS; I-95 NB, 1.0 mi. prior to Exit 4 Page 1: ROAD | CLOSED | AHEAD Page 2: FOLLOW | DETOUR

DMS; I-95 NB at MM 173.0, DMS; I-95 NB at MM 172.0 Page 1: ACCIDENT | ROAD CLOSED | AT EXIT 4

Page 1: USE | ALTERNATE | ROUTE

# **COORDINATING AGENCIES**

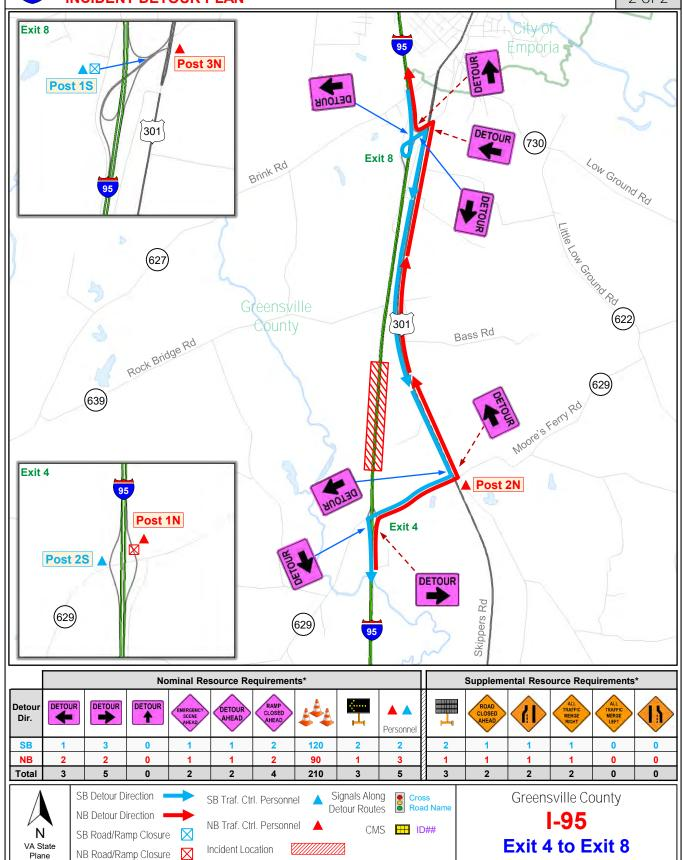
VDOT TOC – Richmond	Greenville County ECC	
VDOT TOC – Hampton Roads	NCDOT Triangle Transportation	
	Management Center	
Virginia State Police – Division 5		







Sheet 2 of 2









# **I-95 SOUTHBOUND** TRAFFIC CONTROL POSTS Post 1S - Close ramp indicated on map Post 2S - Close ramp indicated on map

#### TRAFFIC CONTROL POSTS

**I-95 NORTHBOUND** 

- Post 1N Close ramp indicated on map
- Post 2N Facilitate left-turn traffic from the I-95 NB off-ramp onto US 301 (Skippers Rd) NB
- Post 3N Facilitate left-turn traffic from US 301 (Skippers Rd) NB onto US 58 Bypass (W Atlantic St) WB
- Post 4N Facilitate left-turn traffic from US 58 Bypass (W Atlantic St) WB onto US 58 (W Atlantic St) WB

#### **DETOUR ROUTING INSTRUCTIONS**

- Take Exit 11 to US 58 (W Atlantic St) EB
- Continue along US 58 (W Atlantic St) for 0.4 mi.
- Turn RIGHT onto US 58 Bypass (W Atlantic St) EB
- Continue along US 58 Bypass (W Atlantic St) for 0.7
- Turn RIGHT onto US 301 (S Main St) SB
- Continue along US 301 (S Main St) for 2.2 mi.
- Take RIGHT exit for the I-95 SB access ramp

#### **DETOUR ROUTING INSTRUCTIONS**

- Take Exit 8 to US 301 (Skippers Rd) NB
- Continue along US 301 (Skippers Rd) for 2.2 mi.
- Turn LEFT onto US 58 Bypass (W Atlantic St) WB
- Continue along US 58 Bypass (W Atlantic St) for 0.7
- Turn LEFT onto US 58 (W Atlantic St) WB
- Continue along US 58 (W Atlantic St) for 0.2 mi.
- Take RIGHT exit for the I-95 NB access ramp

#### CHANGEABLE MESSAGE SIGNS\*\*\*\*

PCMS; I-95 SB, 1.0 mi. prior to Exit 11 Page 1: ROAD | CLOSED | AHEAD Page 2: FOLLOW | DETOUR PCMS; I-95 SB, 2.0 mi. prior to Exit 13 Page 1: ACCIDENT | ROAD | CLOSED

Page 2: USE | ALT | ROUTE

#### CHANGEABLE MESSAGE SIGNS\*\*\*\*

PCMS; I-95 NB, 1.0 mi. prior to Exit 8 Page 1: ROAD | CLOSED | AHEAD

Page 2: FOLLOW | DETOUR PCMS; I-95 NB, 3.0 mi. prior to Exit 4

Page 1: ACCIDENT | ROAD | CLOSED

Page 2: USE | ALT | ROUTE

#### COORDINATING AGENCIES

VDOT TOC – Richmond	Greenville County ECC	
VDOT TOC – Hampton Roads	City of Emporia Police Department	
Virginia State Police – Division 5		

Intersection	Operated By	Control Type*	Operation Type**
US 301 (Skippers Rd) @ Laurel St	City of Emporia		
US 301 (Skippers Rd) @ Rte 611 (Brunswick Ave)	City of Emporia		
US 301 (Skippers Rd) @ Battery Ave	City of Emporia		
US 301 (Skippers Rd) @ West End Blvd	City of Emporia		
US 301 (Skippers Rd) @ US 58 Bypass (E Atlantic St)	City of Emporia		
US 58 Bypass (E Atlantic St) @ Belfield Dr	City of Emporia		
US 58 Bypass (E Atlantic St) @ US 58 (W Atlantic St)	VDOT		

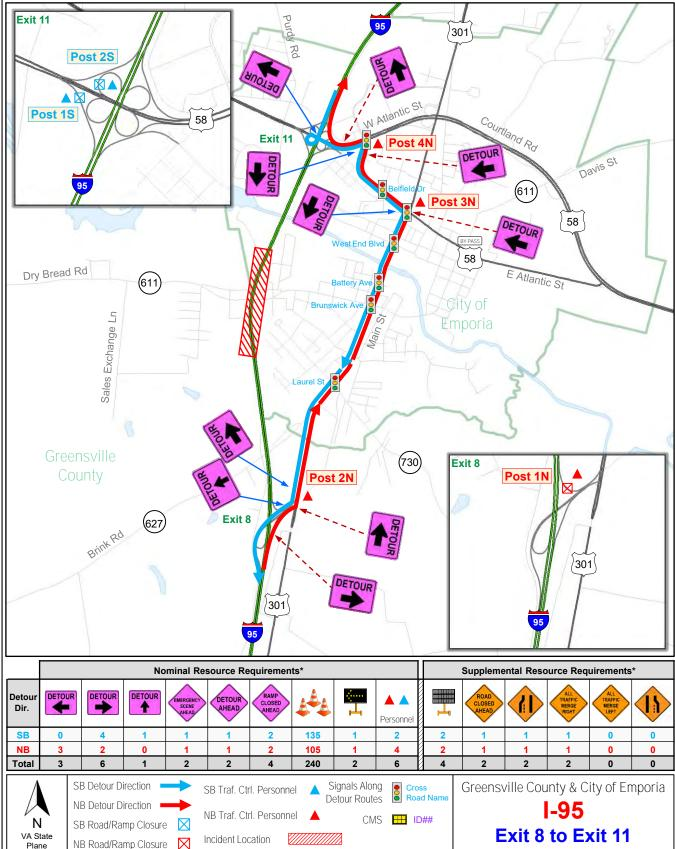
<sup>\*</sup> Control Type: Remote or On-Site







<sup>\*\*</sup> C = Coordinated; U = Uncoordinated; TBC = Time-Base Coordinated









#### **I-95 SOUTHBOUND**

### I-95 NORTHBOUND

#### TRAFFIC CONTROL POSTS

#### TRAFFIC CONTROL POSTS

Post 1S – Close ramp indicated on map and facilitate leftturn traffic from I-95 SB off-ramp onto Rte 614 (Otterdam Rd) EB

Post 1N – Close ramp indicated on map Post 2N - Close ramp indicated on map

Post 3N – Facilitate left-turn traffic from US 58 (W Atlantic St) EB off-ramp onto US 301 (N Main St) NB

Post 4N – Facilitate left-turn traffic from US 301 (Sussex St) NB onto Rte 614 (Otterdam Rd) WB

#### **DETOUR ROUTING INSTRUCTIONS**

### DETOUR ROUTING INSTRUCTIONS

- Take Exit 13 to Rte 614 (Otterdam Rd) EB
- Continue along Rte 614 (Otterdam Rd) for 0.3 mi.
- Turn RIGHT onto US 301 (Sussex Dr) SB
- Continue along US 301 (Sussex Dr) for 2.0 mi.
- Take RIGHT exit for US 58 (W Atlantic St) WB
- Continue along US 58 (W Atlantic St) for 0.7 mi.
- Take RIGHT exit for the I-95 SB access ramp

- Take Exit 11 to US 58 (W Atlantic St) EB
- Continue along US 58 (W Atlantic St) for 0.5 mi.
- Take RIGHT exit for US 301 (N Main St) NB
- Continue along US 301 (N Main St) for 2.2 mi. Turn LEFT onto Otterdam Rd WB
- Continue along Otterdam Rd for 0.1 mi.
- Turn RIGHT onto the I-95 NB access ramp

#### CHANGEABLE MESSAGE SIGNS\*\*\*\*

PCMS; I-95 SB, 1.0 mi. prior to Exit 13 Page 1: ROAD | CLOSED | AHEAD Page 2: FOLLOW | DETOUR

PCMS; I-95 SB, 1.0 mi. prior to Exit 17 Page 1: ACCIDENT | ROAD | CLOSED

Page 2: USE | ALT | ROUTE

#### CHANGEABLE MESSAGE SIGNS\*\*\*\*

PCMS; I-95 NB, 1.0 mi. prior to Exit 11 Page 1: ROAD | CLOSED | AHEAD

Page 2: FOLLOW | DETOUR

PCMS: I-95 NB, 2.0 mi, prior to Exit 8 Page 1: ACCIDENT | ROAD | CLOSED

Page 2: USE | ALT | ROUTE

#### **COORDINATING AGENCIES**

VDOT TOC – Richmond	Greenville County ECC	
VDOT TOC – Hampton Roads	City of Emporia Police Department	
Virginia State Police – Division 5		

Intersection	Operated By	Control Type*	Operation Type**
US 58 (W Atlantic St) @ US 58 Bypass (W Atlantic St)	VDOT		
US 301 (N Main St) @ Commonwealth Blvd			
US 301 (N Main St) @ Rte 614 (Otterdam Rd)	VDOT		

<sup>\*</sup> Control Type: Remote or On-Site

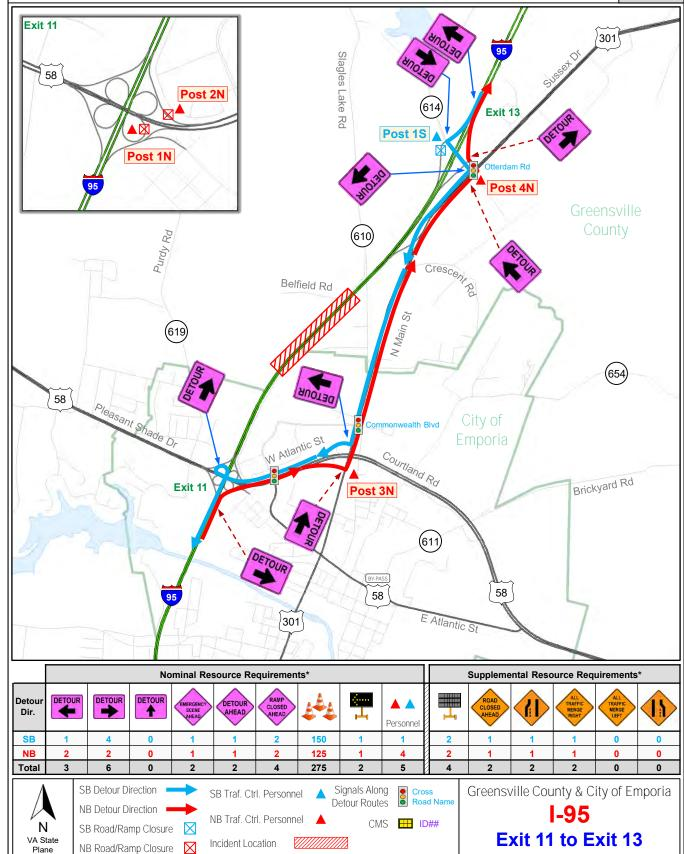






<sup>\*\*</sup> C = Coordinated; U = Uncoordinated; TBC = Time-Base Coordinated

Sheet 2 of 2









Sheet 1 of 2

I-95 SOUTHBOUND	I-95 NORTHBOUND
1-33 000 111000110	1-33 NOKTHEOONE
TRAFFIC CONTROL POSTS	TRAFFIC CONTROL POSTS
Post 1S – Close ramp indicated on map and facilitate left- turn traffic from I-95 SB off-ramp onto Rte 614 (Otterdam Rd) EB	NONE
<ul> <li>DETOUR ROUTING INSTRUCTIONS</li> <li>Take Exit 13 to Rte 614 (Otterdam Rd) EB</li> <li>Continue along Rte 614 (Otterdam Rd) for 0.3 mi.</li> <li>Turn RIGHT onto US 301 (Sussex Dr) SB</li> <li>Continue along US 301 (Sussex Dr) for 2.0 mi.</li> <li>Take RIGHT exit for US 58 (W Atlantic St) WB</li> <li>Continue along US 58 (W Atlantic St) for 0.7 mi.</li> <li>Take RIGHT exit for the I-95 SB access ramp</li> </ul>	DETOUR ROUTING INSTRUCTIONS  None
CHANGEABLE MESSAGE SIGNS****  PCMS; I-95 SB, 1.0 mi. prior to Exit 13  Page 1: ROAD   CLOSED   AHEAD  Page 2: FOLLOW   DETOUR  PCMS; I-95 SB, 1.0 mi. prior to Exit 17  Page 1: ACCIDENT   ROAD   CLOSED  Page 2: USE   ALT   ROUTE	CHANGEABLE MESSAGE SIGNS**** NONE

#### **COORDINATING AGENCIES**

VDOT TOC – Richmond	Greenville County ECC	
VDOT TOC – Hampton Roads	City of Emporia Police Department	
Virginia State Police – Division 5		

Intersection	Operated By	Control Type*	Operation Type**
US 58 (W Atlantic St) @ US 58 Bypass (W Atlantic St)	VDOT		
US 301 (N Main St) @ Commonwealth Blvd			
US 301 (N Main St) @ Rte 614 (Otterdam Rd)	VDOT		

<sup>\*</sup> Control Type: Remote or On-Site








<sup>\*\*</sup> C = Coordinated; U = Uncoordinated; TBC = Time-Base Coordinated

Sheet 2 of 2









Sheet 1 of 2

I-95 SOUTHBOUND	I-95 NORTHBOUND
TRAFFIC CONTROL POSTS	TRAFFIC CONTROL POSTS
NONE	Post 1N – Facilitate left-turn traffic from US 301 (Sussex Dr) NB onto Rte 614 (Otterdam Rd) WB
DETOUR ROUTING INSTRUCTIONS  NONE	<ul> <li>DETOUR ROUTING INSTRUCTIONS</li> <li>Take Exit 12 to US 301 (Sussex Dr) NB</li> <li>Continue along US 301 (Sussex Dr) for 0.5 mi.</li> <li>Turn LEFT onto Rte 614 (Otterdam Rd) WB</li> <li>Continue along Rte 614 (Otterdam Rd) for 0.1 mi.</li> <li>Take RIGHT exit for the I-95 NB access ramp</li> </ul>
CHANGEABLE MESSAGE SIGNS**** NONE	CHANGEABLE MESSAGE SIGNS****  PCMS; I-95 NB, 1.0 mi. prior to Exit 12  Page 1: ROAD   CLOSED   AHEAD  Page 2: FOLLOW   DETOUR  PCMS; I-95 NB, 2.0 mi. prior to Exit 8  Page 1: ACCIDENT   ROAD   CLOSED  Page 2: USE   ALT   ROUTE

#### **COORDINATING AGENCIES**

VDOT TOC – Richmond	Greenville County ECC	
VDOT TOC – Hampton Roads		
Virginia State Police – Division 5		

Intersection	Operated By	Control Type*	Operation Type**
US 301 (Sussex St) @ Rte 614 (Otterdam Rd)	VDOT		

<sup>\*</sup> Control Type: Remote or On-Site







<sup>\*\*</sup> C = Coordinated; U = Uncoordinated; TBC = Time-Base Coordinated

CMS

**Ⅲ** ID##



Exit 12 to Exit 13





NB Traf. Ctrl. Personnel

Incident Location

SB Road/Ramp Closure

NB Road/Ramp Closure

Ν

VA State

Plane

### I-95 SOUTHBOUND

TRAFFIC CONTROL POSTS

Post 1S – Close ramp indicated on map and facilitate leftturn traffic from the I-95 SB off-ramp onto US 301 (Sussex Dr) SB

Post 2S – Facilitate left-turn traffic from Rte 614 (Otterdam Rd) WB onto the I-95 SB access ramp

### TRAFFIC CONTROL POSTS

**I-95 NORTHBOUND** 

Post 1N – Close ramp indicated on map

Post 2N – Facilitate left-turn traffic from Rte 614 (Otterdam Rd) EB onto US 301 (Sussex Dr) NB

#### **DETOUR ROUTING INSTRUCTIONS**

- Take Exit 17 to US 301 (Sussex Dr) SB
- Continue along US 301 (Sussex Dr) for 3.8 mi.
- Turn RIGHT onto Rte 614 (Otterdam Rd) WB
- Continue along Rte 614 (Otterdam Rd) for 0.3 mi.
- Turn LEFT onto the I-95 SB access ramp

#### **DETOUR ROUTING INSTRUCTIONS**

- Take Exit 13 to Rte 614 (Otterdam Rd) EB
- Continue along Rte 614 (Otterdam Rd) for 0.1 mi.
- Turn LEFT onto US 301 (Sussex Dr) NB
- Continue along US 301 (Sussex Dr) for 3.6 mi.
- Take RIGHT exit for the I-95 NB access ramp

#### CHANGEABLE MESSAGE SIGNS\*\*\*\*

PCMS; I-95 SB, 1.0 mi. prior to Exit 17
Page 1: ROAD | CLOSED | AHEAD
Page 2: FOLLOW | DETOUR
PCMS; I-95 SB, 2.0 mi. prior to Exit 20
Page 1: ACCIDENT | ROAD | CLOSED

Page 2: USE | ALT | ROUTE

#### CHANGEABLE MESSAGE SIGNS\*\*\*\*

PCMS; I-95 NB, 1.0 mi. prior to Exit 13
Page 1: ROAD | CLOSED | AHEAD
Page 2: FOLLOW | DETOUR
PCMS; I-95 NB, 2.0 mi. prior to Exit 11

PCMS; I-95 NB, 2.0 mi. prior to Exit 11
Page 1: ACCIDENT | ROAD | CLOSED

Page 2: USE | ALT | ROUTE

#### COORDINATING AGENCIES

	VDOT TOC – Richmond	Greenville County ECC	
	VDOT TOC – Hampton Roads	Sussex County Communications-	
		Dispatch	
l	Virginia State Police – Division 5		

Intersection	Operated By	Control Type*	Operation Type**
US 301 (Sussex St) @ Rte 614 (Otterdam Rd)	VDOT		

<sup>\*</sup> Control Type: Remote or On-Site

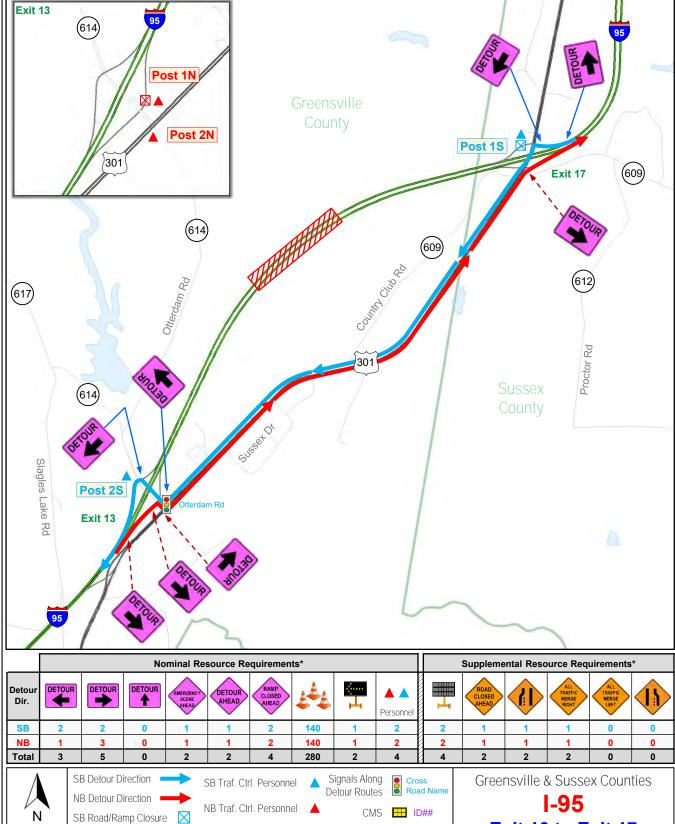






<sup>\*\*</sup> C = Coordinated; U = Uncoordinated; TBC = Time-Base Coordinated

Sheet 2 of 2





Exit 13 to Exit 17





Incident Location

VA State

Plane

NB Road/Ramp Closure

## I-64 EASTBOUND

#### TRAFFIC CONTROL POSTS

#### Post 1E – Facilitate left-turn traffic from US 17 SB (J Clyde Morris Blvd) onto US 17/Rte 143 (Jefferson Ave) SB

Post 2E – Facilitate left-turn traffic from US 17 SB (J Clyde Morris Blvd) onto Hampton Roads Center Pkwy

Post 3E - Close ramp indicated on map

#### **DETOUR ROUTING INSTRUCTIONS**

- Take Exit 258A to merge onto US 17 (J Clyde Morris Blvd) SB
- Continue along US 17 (J Clyde Morris Blvd) SB for 1.6 mi.
- Turn LEFT at Rte 143 (Jefferson Ave) SB
- Continue along Rte 143 (Jefferson Ave) for 1.2 mi.
- Turn LEFT onto Harpersville Rd EB
- Continue along Harpersviille EB for 0.5 mi.
- Proceed STRAIGHT onto Hampton Roads Center Pkwy
- Continue on Hampton Roads Center Pkwy for 2.1 mi.
- Take RIGHT exit for I-64 EB

#### CHANGEABLE MESSAGE SIGNS\*\*\*\*

PCMS; I-64 EB, 1.0 mi. prior to Exit 258 Page 1: ROAD | CLOSED | AHEAD

Page 2: FOLLOW | DETOUR CMS 64-E5, CMS 64-E6

Page 1: ACCIDENT | ROAD CLOSED | AT EXIT 258

Page 2: USE | ALTERNATE | ROUTE

#### **I-64 WESTBOUND**

TRAFFIC CONTROL POSTS

Post 1W – Facilitate left-turn traffic from US 17 SB (J Clyde Morris Blvd) NB onto Rte 171 (Victory Blvd) WB Post 2W – Close ramp indicated on map

#### **DETOUR ROUTING INSTRUCTIONS**

- Take Exit 258B for US 17 (J Clyde Morris Blvd) NB
- Continue along US 17 (J Clyde Morris Blvd) NB for 2.2 mi.
- Turn LEFT onto Rte 171 (Victory Blvd) WB
- Continue along Rte 171 (Victory Blvd) WB for 1.1 mi.
- Take RIGHT exit for the I-64 WB access ramp

#### **CHANGEABLE MESSAGE SIGNS\*\*\*\***

CMS 64-W1; I-64 WB, 1.0 mi. before J Clyde Morris Blvd,

MM 259.8

Page 1: ROAD | CLOSED | AHEAD Page 2: FOLLOW | DETOUR

CMS 64-O26

Page 1: ACCIDENT | ROAD CLOSED | AT EXIT 258

Page 2: USE | ALTERNATE | ROUTE

#### **COORDINATING AGENCIES**

VDOT TOC Hampton Boards	City of Newport News Communications	
VDOT TOC - Hampton Roads	Divisions (PD)	
VDOT - Williamsburg Residency	York-Poquoson-Williamsburg ECC	
Virginia State Police – Division 5	City of Hampton Communications	
virginia State Fonce – Division 5	Center	









Intersection	Operated By	Control Type*	Operation Type**
US 17 (J Clyde Morris Blvd) @ Diligence Dr	City of Newport News	Remote	С
US 17 (J Clyde Morris Blvd) @ San Jose Dr	City of Newport News	Remote	С
US 17 (J Clyde Morris Blvd) @ Thimble Shoals Blvd	City of Newport News	Remote	С
US 17 (J Clyde Morris Blvd) @ Woods Rd	City of Newport News	Remote	С
US 17 (J Clyde Morris Blvd) @ Rte 143 (Jefferson Ave)	City of Newport News	Remote	С
Rte 143 (Jefferson Ave) @ Groomer Rd	City of Newport News	Remote	С
Rte 143 (Jefferson Ave) @ Winston Ave	City of Newport News	Remote	С
US 17/Rte 143 (Jefferson Ave) @ Harpersville Rd	City of Newport News	Remote	С
Harpersville Rd @ Walmart Entrance	City of Newport News	Remote	С
Hampton Roads Center Pkwy @ Harpersville Rd/Terrace Dr	City of Newport News	Remote	С
Hampton Roads Center Pkwy @ Meridian Pkwy	City of Newport News	Remote	С
Hampton Roads Center Pkwy @ Micale Ave	City of Hampton	Remote	U
Hampton Roads Center Pkwy @ Big Bethel Rd	City of Hampton	Remote	TBC
US 17 (J Clyde Morris Blvd) @ Louise Dr	City of Newport News	Remote	С
US 17 (J Clyde Morris Blvd) @ Traverse Rd	City of Newport News	Remote	С
US 17 (J Clyde Morris Blvd) @ Harpersville Rd	City of Newport News	Remote	С
US 17 (J Clyde Morris Blvd) @ Commerce Cir	VDOT		
US 17 (J Clyde Morris Blvd) @ Coventry Blvd	VDOT		
US 17 (J Clyde Morris Blvd) @ Production Dr	VDOT		
US 17 (J Clyde Morris Blvd) @ Rte 171 (Victory Blvd)	VDOT		
US 17 (J Clyde Morris Blvd) @ Walmart Entrance	VDOT		
US 17 (J Clyde Morris Blvd) @ Kirk Creek Pkwy/Village A ve	VDOT		
US 17 (J Clyde Morris Blvd) @ Kirk Creek Pkwy/Commonwealth Dr	VDOT		

<sup>\*</sup> Control Type: Remote or On-Site



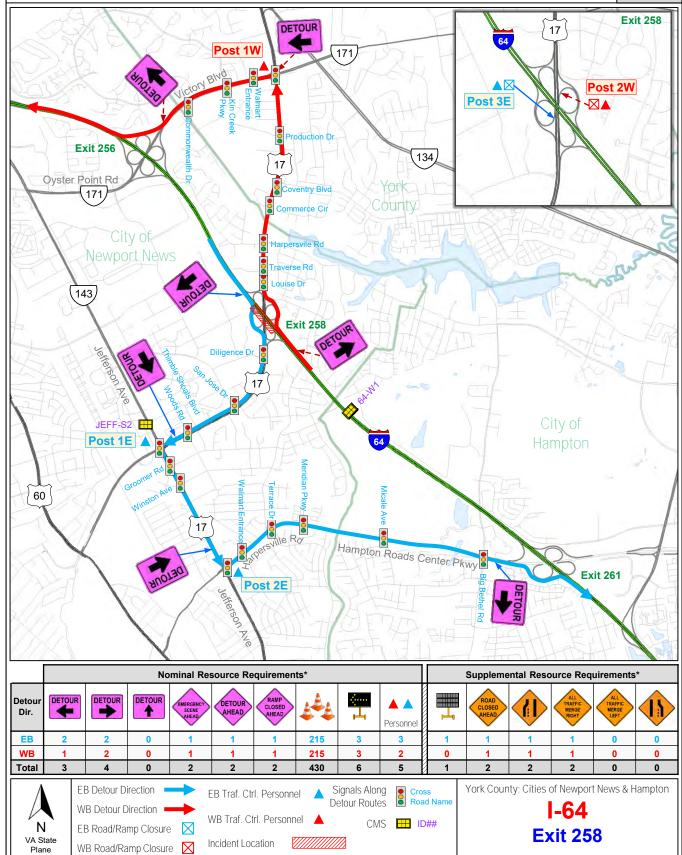






<sup>\*\*</sup> C = Coordinated; U = Uncoordinated; TBC = Time-Base Coordinated

Sheet 3 of 3









# **BETWEEN EXIT 258 & EXIT 261**

### **I-64 EASTBOUND**

TRAFFIC CONTROL POSTS

Post 1E – Close ramp indicated on map

Post 2E - Close ramp indicated on map

Post 3E – Facilitate left-turn traffic from US 17 SB (J Clyde Morris Blvd) onto Rte 143 SB (Jefferson Ave)

#### **DETOUR ROUTING INSTRUCTIONS**

- Take Exit 258A to merge onto US 17 SB (J Clyde Morris Blvd)
- Continue along US 17 (J Clyde Morris Blvd) for 1.4
- Turn LEFT at Rte 143 (Jefferson Ave) SB
- Continue along Rte 143 (Jefferson Ave) for 2.5 mi.
- Turn LEFT onto Harpersville Rd EB
- Continue along Harpersville Rd for 2.6 mi.
- Take RIGHT Exit for I-64 EB

#### **CHANGEABLE MESSAGE SIGNS\*\*\*\***

PCMS; I-64 EB, MM 258.0

Page 1: ROAD | CLOSED | AHEAD

Page 2: FOLLOW | DETOUR

CMS 64-E5; I-64 EB, at Denbigh Blvd, MM 254.8

CMS JEFF-S2; Rte 143 SB before US 17 (J Clyde Morris

Blvd)

Page 1: ACCIDENT | ROAD CLOSED | AT EXIT 258

Page 2: USE | ALTERNATE | ROUTE

#### **I-64 WESTBOUND**

TRAFFIC CONTROL POSTS

Post 1W – Close ramp indicated on map Post 2W - Close ramp indicated on map

#### **DETOUR ROUTING INSTRUCTIONS**

- Take Exit 261A to merge onto Hampton Roads Center Pkwy
- Continue along Hampton Roads Center Pkwy for 2.9
- Turn RIGHT onto Rte 143 (Jefferson Ave) NB
- Continue along Rte 143 (Jefferson Ave) for 1.1 mi.
- Turn RIGHT onto US 17 (J Clyde Morris Blvd) NB
- Continue along US 17 (J Clyde Morris Blvd) for 1.6 mi.
- Take RIGHT Exit for I-64 WB

#### CHANGEABLE MESSAGE SIGNS\*\*\*\*

PCMS; I-64 WB, MM 262.0

Page 1: ROAD | CLOSED | AHEAD

Page 2: FOLLOW | DETOUR

CMS HRCP-W1; Hampton Roads Center Pkwy WB before

I-64

Page 1: ACCIDENT | ROAD CLOSED | AT EXIT 258

Page 2: USE | ALTERNATE | ROUTE

\*\* C = Coordinated; U = Uncoordinated; TBC = Time-Base Coordinated

#### COORDINATING AGENCIES

VDOT TOC – Hampton Roads	City of Newport News Communications Division (PD)	City of Hampton Communications Center
VDOT – Williamsburg Residency	Virginia State Police – Division 5	

Intersection	Operated By	Control Type*	Operation Type**
US 17 (J Clyde Morris Blvd) @ Diligence Dr	City of Newport News	Remote	С
US 17 (J Clyde Morris Blvd) @ San Jose Dr	City of Newport News	Remote	С
US 17 (J Clyde Morris Blvd) @ Thimble Shoals Blvd	City of Newport News	Remote	С
US 17 (J Clyde Morris Blvd) @ Woods Rd	City of Newport News	Remote	С
US 17 (J Clyde Morris Blvd) @ Rte 143 (Jefferson Ave)	City of Newport News	Remote	С
Rte 143 (Jefferson Ave) @ Groomer Rd	City of Newport News	Remote	С
Rte 143 (Jefferson Ave) @ Winston Ave	City of Newport News	Remote	С
Rte 143 (Jefferson Ave) @ Harpersville Rd	City of Newport News	Remote	С
Hampton Roads Center Pkwy @ Harpersville Rd	City of Hampton	Remote	TBC
Hampton Roads Center Pkwy @ Meridian Pkwy	City of Hampton	Remote	TBC
Hampton Roads Center Pkwy @ Micale Ave	City of Hampton	Remote	TBC
Hampton Roads Center Pkwy @ Big Bethel Rd	City of Hampton	Remote	TBC

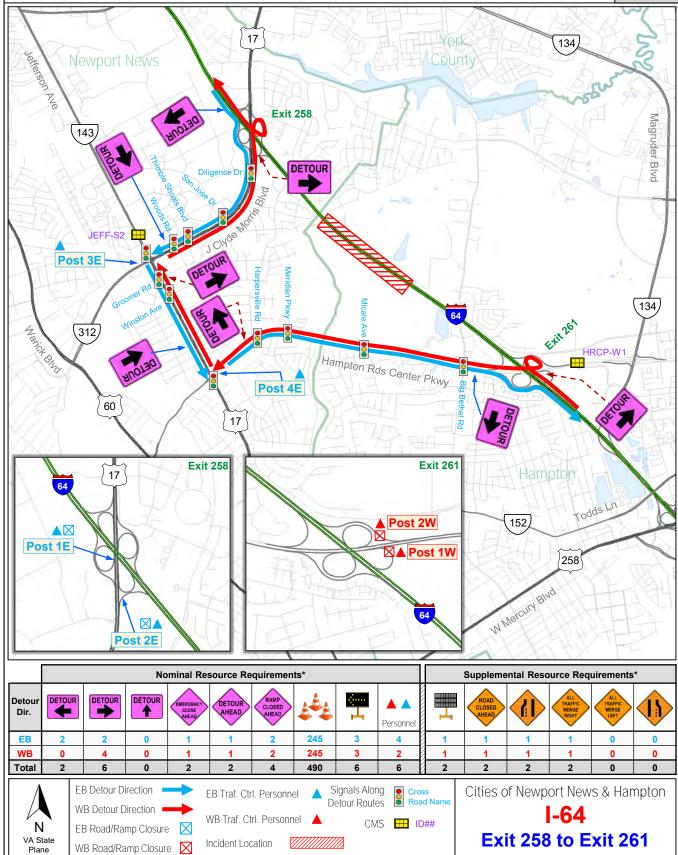
<sup>\*</sup> Control Type: Remote or On-Site







Sheet 2 of 2









Sheet 1 of 3

#### **I-64 EASTBOUND**

#### **I-64 WESTBOUND**

TRAFFIC CONTROL POSTS

#### TRAFFIC CONTROL POSTS

- Post 1E Facilitate left-turn traffic from Hampton Roads Center Pkwy WB onto Rte 600 (Big Bethel Rd)
- Post 2E Facilitate left-turn traffic from Rte 600 (Big Bethel Rd) SB onto US 258 (W Mercury Blvd) EB
- Post 3E Close ramp indicated on map

#### **DETOUR ROUTING INSTRUCTIONS**

• Take Exit 262B to merge onto Rte 134 (Magruder

Post 1W – Facilitate left-turn traffic from Rte 134 (Magruder

Blvd) NB onto Hampton Roads Center Pkwy WB

- Continue along Rte 134 (Magruder Blvd) for 0.8 mi.
- Turn LEFT onto Hampton Roads Center Pkwy WB
- Continue along Hampton Roads Center Pkwy for 0.7
- Take RIGHT exit to merge onto I-64 WB

#### **DETOUR ROUTING INSTRUCTIONS**

- Take Exit 261A to merge onto Hampton Roads Center Pkwy WB
- Continue along Hampton Roads Center Pkwy for 0.2
- Turn LEFT onto Rte 600 (Big Bethel Rd) SB
- Continue along Rte 600 (Big Bethel Rd) for 2.3 mi.
- Turn LEFT onto US 258 (W Mercury Blvd ) NB
- Continue on US 258 (W Mercury Blvd) for 1.4 mi.
- Use the 2<sup>nd</sup> from the right lane to merge onto ramp to I-64 EB

#### CHANGEABLE MESSAGE SIGNS\*\*\*\*

PCMS; I-64 EB, 1.0 mi. prior to Exit 261 Page 1: ROAD | CLOSED | AHEAD

Page 2: FOLLOW | DETOUR

PCMS; I-64 EB, 0.5 mi. prior to Exit 256 Page 1: ACCIDENT | ROAD | CLOSED

Page 2: USE | ALT | ROUTE

CMS 64-E5, CMS 64-E6

Page 1: ACCIDENT | ROAD CLOSED | AT EXIT 261

Page 2: DETOUR | AHEAD

#### CHANGEABLE MESSAGE SIGNS\*\*\*\*

PCMS; I-64 WB, 1.0 mi. prior to Exit 262 Page 1: ROAD | CLOSED | AHEAD Page 2: FOLLOW | DETOUR CMS 64-O26, CMS 64-O25

Page 1: ACCIDENT | ROAD CLOSED | AT EXIT 262

Page 2: USE | ALTERNATE | ROUTE

#### COORDINATING AGENCIES

ı			
	VDOT TOC - Hampton Roads	City of Hampton Communications	
		Center	
l	VDOT - Williamsburg Residency		
l	Virginia State Police – Division 5		









Intersection	Operated By	Control Type*	Operation Type**
Rte 134 (Magruder Blvd) @ Hardy Cash Dr	City of Hampton	Remote	TBC
Rte 134 (Magruder Blvd) @ Hampton Roads Center Pkwy	City of Hampton	Remote	TBC
Hampton Roads Center Pkwy @ Enterprise Pkwy	City of Hampton	Remote	TBC
Hampton Roads Center Pkwy @ Rte 600 (Big Bethel Rd)	City of Hampton	Remote	TBC
Rte 600 (Big Bethel Rd) @ Village Dr	City of Hampton	Remote	TBC
Rte 600 (Big Bethel Rd) @ Brogden Ln	City of Hampton	Remote	TBC
Rte 600 (Big Bethel Rd) @ Burton St	City of Hampton	Remote	TBC
Rte 600 (Big Bethel Rd) @ Radford Dr	City of Hampton	Remote	TBC
Rte 600 (Big Bethel Rd) @ Old Big Bethel Rd	City of Hampton	Remote	TBC
Rte 600 (Big Bethel Rd) @ Rte 152 (Todds Ln)	City of Hampton	Remote	TBC
Rte 600 (Big Bethel Rd) @ Roberta Dr	City of Hampton	Remote	U
Rte 600 (Big Bethel Rd) @ US 258 (W Mercury Blvd)	City of Hampton	Remote	TBC
US 258 (W Mercury Blvd) @ Gunwood Dr	City of Hampton	Remote	TBC
US 258 (W Mercury Blvd) @ Aberdeen Rd	City of Hampton	Remote	TBC
US 258 (W Mercury Blvd) @ Power Plant Pkwy / Todds Ln	City of Hampton	Remote	TBC
US 258 (W Mercury Blvd) @ Power Plant Pkwy	City of Hampton	Remote	TBC

<sup>\*</sup> Control Type: Remote or On-Site



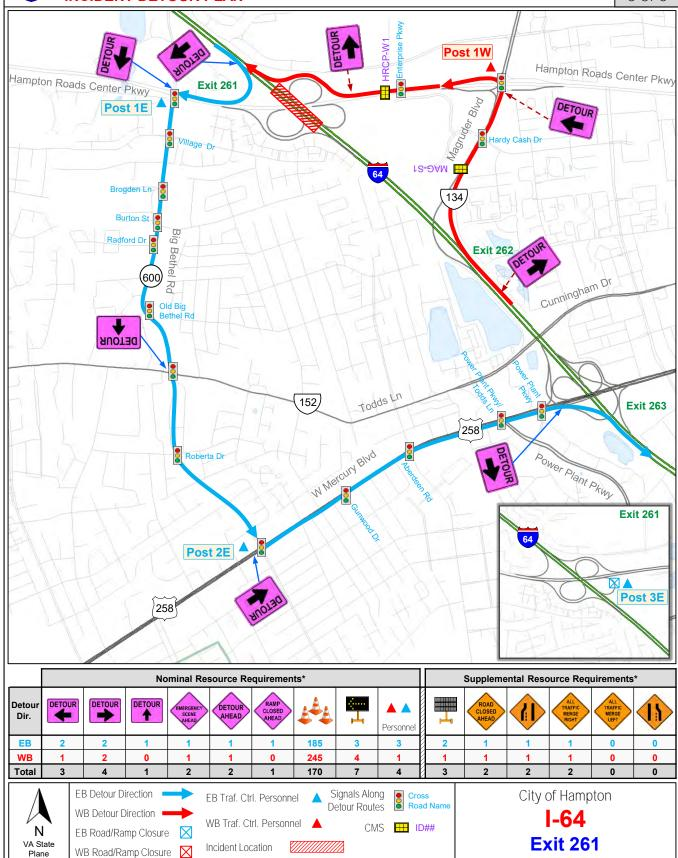






<sup>\*\*</sup> C = Coordinated; U = Uncoordinated; TBC = Time-Base Coordinated

Sheet 3 of 3









#### **I-64 EASTBOUND**

#### TRAFFIC CONTROL POSTS

Post 1E - Close ramp indicated on map

Post 2E – Monitor merging traffic from Hampton Roads Center Pkwy onto Rte 134 (Magruder Blvd)

Post 3E – Facilitate left-turn traffic from Hampton Roads Center Pkwy EB onto Rte 134 (Magruder Blvd)

#### **DETOUR ROUTING INSTRUCTIONS**

- Take Exit 291A to merge onto Hampton Roads Center Pkwy
- Continue along Hampton Roads Center Pkwy for 1.0 mi.
- Turn RIGHT onto Rte 134 (Magruder Blvd) SB
- Continue along Rte 134 (Magruder Blvd) for 0.7 mi.
- Keep LEFT to merge onto I-64 EB

#### CHANGEABLE MESSAGE SIGNS\*\*\*\*

PCMS; I-64 EB, MM 260.0

Page 1: ROAD | CLOSED | AHEAD Page 2: FOLLOW | DETOUR

CMS MAG-S1; Magruder Blvd before I-64 Exit 262 Ramp

Page 1: I-64 EB | TRAFFIC Page 2: KEEP LEFT

CMS 64-E5; I-64 EB, at Denbigh Blvd, MM 254.8

CMS YTOWN-E1, CMS R199-W2, CMS R199-W1, CMS

FTEUS-E1, CMS FTEUS-W1

Page 1: ACCIDENT | ROAD CLOSED | AT EXIT 261

Page 2: USE | ALTERNATE | ROUTE

#### **I-64 WESTBOUND**

#### TRAFFIC CONTROL POSTS

Post 1W – Facilitate left-turn traffic from Rte 134 (Magruder Blvd) onto Hampton Roads Center Pkwy

Post 2W – Monitor merging traffic from Rte 134 (Magruder Blvd) onto Hampton Roads Center Pkwy

#### **DETOUR ROUTING INSTRUCTIONS**

- Take Exit 262B to merge onto Rte 134 (Magruder Blvd)
- Continue along Rte 134 (Magruder Blvd) for 0.8 mi.
- Turn LEFT onto Hampton Roads Center Pkwy WB
- Continue along Hampton Roads Center Pkwy for 0.7 mi.
- Take RIGHT Exit to merge onto I-64 WB

#### CHANGEABLE MESSAGE SIGNS\*\*\*\*

PCMS; I-64 WB, MM 263.0

Page 1: ROAD | CLOSED | AHEAD Page 2: FOLLOW | DETOUR

CMS HRCP-W1; Hampton Roads Center Pkwy WB before

I-64

Page 1: I-64 WB | TRAFFIC

Page 2: EXIT RIGHT

#### **COORDINATING AGENCIES**

	VDOT TOC – Hampton Roads	City of Hampton Communications	
	VDOT TOC = Hampton Roads	Center	
l	VDOT – Williamsburg Residency		
	Virginia State Police – Division 5		ļ

Intersection	Operated By	Control Type*	Operation Type**
Rte 134 (Magruder Blvd) @ Hardy Cash Dr	City of Hampton	Remote	TBC
Rte 134 (Magruder Blvd) @ Hampton Roads Center Pkwy	City of Hampton	Remote	TBC
Hampton Roads Center Pkwy @ Enterprise Pkwy	City of Hampton	Remote	TBC

<sup>\*</sup> Control Type: Remote or On-Site

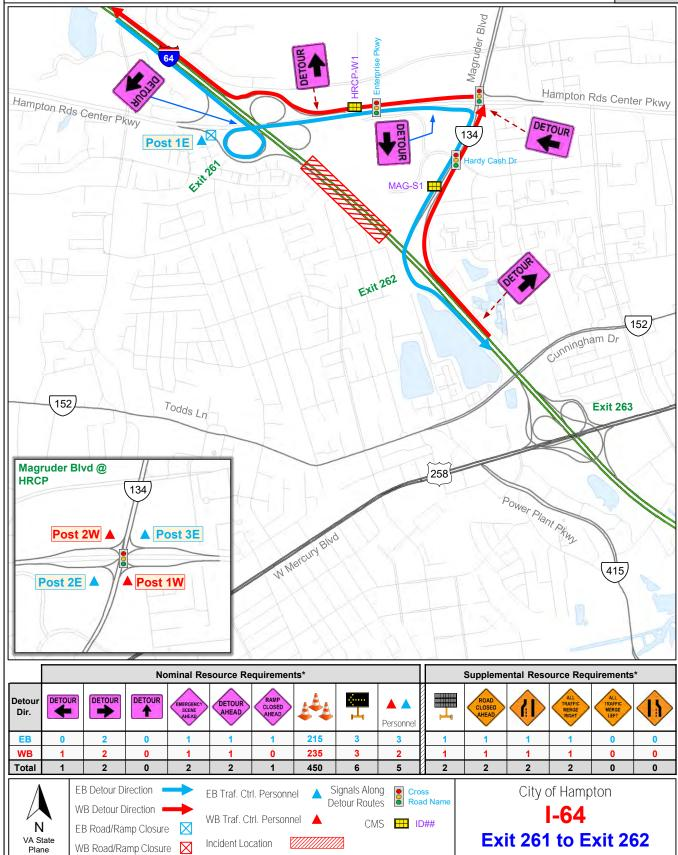






<sup>\*\*</sup> C = Coordinated; U = Uncoordinated; TBC = Time-Base Coordinated

Sheet 2 of 2









### I-64 EASTBOUND

## TRAFFIC CONTROL POSTS

Post 1E – Close ramp indicated on map Post 2E – Close ramp indicated on map Post 3E – Monitor traffic for congestion

Post 4E – Monitor left-turn traffic from Hampton Roads Center Pkwy onto Rte 134 (Magruder Blvd)

### TRAFFIC CONTROL POSTS

**I-64 WESTBOUND** 

Post 1W – Close ramp indicated on map

Post 2W - Close ramp indicated on map

Post 3W – Facilitate left-turn traffic from US 258 (W Mercury Blvd onto N Armistead Ave

Post 4W – Facilitate left-turn traffic from N Armistead Ave onto Hampton Roads Center Pkwy

Post 5W – Facilitate left-turn traffic from Rte 134 NB (Magruder Blvd) onto Hampton Roads Center Pkwy

Post 6W – Monitor traffic from Rte 134 SB (Magruder Blvd) onto Hampton Roads Center Pkwy

#### **DETOUR ROUTING INSTRUCTIONS**

- Take Exit 261B to merge onto Hampton Roads Center Pkwy
- Continue along Hampton Roads Center Pkwy for 1.8 mi
- Turn RIGHT onto Rte 134 (N Armistead Ave) SB
- Continue along Rte 134 (N Armistead Ave) for 1.2 mi.
- Turn RIGHT onto US 258 (W Mercury Blvd) SB
- Continue along US 258 (W Mercury Blvd) for 1.1 mi.
- Take RIGHT Exit to merge onto I-64 EB

#### **DETOUR ROUTING INSTRUCTIONS**

- Take Exit 263B to merge onto US 258 (W Mercury Blvd)
- Continue along US 258 (W Mercury Blvd) for 0.8 mi.
- Turn LEFT onto Rte 134 (N Armistead Ave) NB
- Continue along Rte 134 (N Armistead Ave) for 1.2 mi.
- Turn LEFT onto Hampton Roads Center Pkwy WB
- Continue along Hampton Roads Center Pkwy for 1.6 mi.
- Take RIGHT Exit to merge onto I-64 WB

#### CHANGEABLE MESSAGE SIGNS\*\*\*\*

PCMS; I-64 EB, MM 260.0

Page 1: ROAD | CLOSED | AHEAD Page 2: FOLLOW | DETOUR

CMS 64-E5; I-64 EB, at Denbigh Blvd, MM 254.8

Page 1: ACCIDENT | ROAD CLOSED | AT EXIT 261

Page 2: USE | ALTERNATE | ROUTE

CMS MAG-S1, Magruder Blvd before I-64 Exit 262 Ramp

Page 1: I-64 EB | CLOSED Page 2: EXIT RIGHT

#### CHANGEABLE MESSAGE SIGNS\*\*\*\*

PCMS; I-64 WB, MM 264.0

Page 1: ROAD | CLOSED | AHEAD Page 2: FOLLOW | DETOUR

CMS 64-026; I-64 WB, between Exit 264 and 265, MM

265.2

Page 1: ACCIDENT | ROAD CLOSED | AT EXIT 263

Page 2: USE | ALTERNATE | ROUTE

CMS HRCP-W1; Hampton Roads Center Pkwy WB before

I-64

Page 1: I-64 WB | TRAFFIC Page 2: EXIT RIGHT

#### **COORDINATING AGENCIES**

VDOT TOC – Hampton Roads	City of Hampton Communications Center	
VDOT – Williamsburg Residency		
Virginia State Police – Division 5		









Intersection	Operated By	Control Type*	Operation Type**
Hampton Roads Center Pkwy @ Enterprise Pkwy	City of Hampton	Remote	TBC
Hampton Roads Center Pkwy @ Coliseum Dr	City of Hampton	Remote	U
Hampton Roads Center Pkwy @ Rte 134 (N Armistead Ave)	City of Hampton	Remote	TBC
N Armistead Ave @ Marcella Rd	City of Hampton	Remote	TBC
N Armistead Ave @ US 258 (W Mercury Blvd)	City of Hampton	Remote	TBC
N Armistead Ave @ Tide Mill Ln	City of Hampton	Remote	TBC
US 258 (W Mercury Blvd) @ Cunningham Dr	City of Hampton	Remote	TBC
US 258 (W Mercury Blvd) @ Saville Row	City of Hampton	Remote	TBC
US 258 (W Mercury Blvd) @ Riverdale Ct	City of Hampton	Remote	TBC
US 258 (W Mercury Blvd) @ Coliseum Dr	City of Hampton	Remote	TBC
US 258 (W Mercury Blvd) @ Kilgore Ave	City of Hampton	Remote	TBC

<sup>\*</sup> Control Type: Remote or On-Site



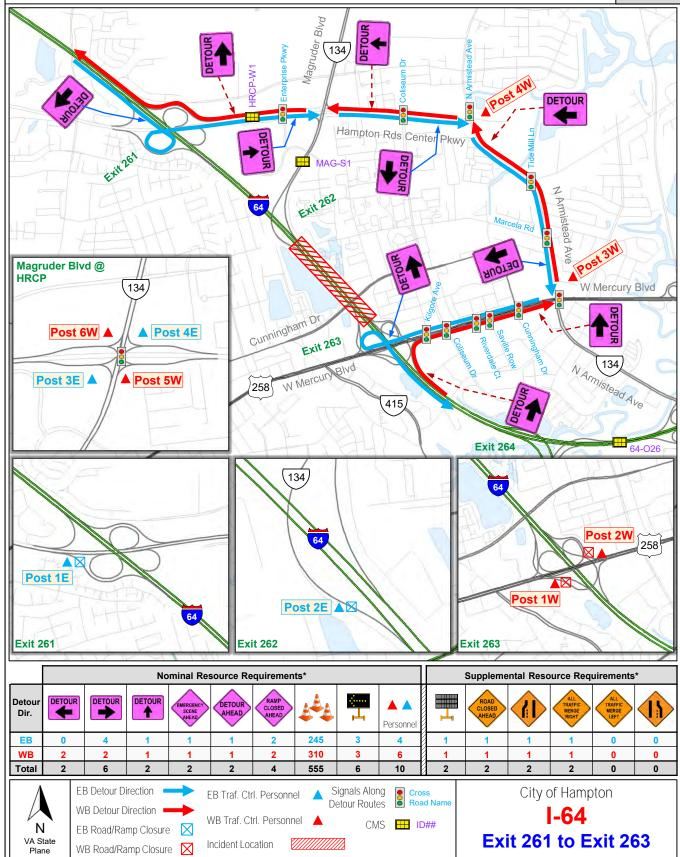






<sup>\*\*</sup> C = Coordinated; U = Uncoordinated; TBC = Time-Base Coordinated

Sheet 3 of 3









#### **I-64 EASTBOUND**

#### TRAFFIC CONTROL POSTS

Post 1W – Close ramp indicated on map

#### DETOUR ROUTING INSTRUCTIONS (To I-64 EB)\*\*\*

- Take Exit 263 to merge onto US 258 (W Mercury Blvd) EB
- Continue along US 258 (W Mercury Blvd) for 1.5 mi.
- Turn RIGHT onto Rte 134 (N Armistead Ave) EB
- Continue along Rte 134 (N Armistead Ave) for 1.1 mi.
- Turn RIGHT onto Rte 167 (Lasalle Ave) SB
- Continue along Rte 167 (Lasalle Ave) for 0.1 mi.
- Take RIGHT exit to merge onto I-64 EB

#### DETOUR ROUTING INSTRUCTIONS (To I-664 SB)\*\*\*

- Take Exit 263 to merge onto US 258 (W Mercury Blvd) EB
- Continue along US 258 (W Mercury Blvd) for 1.5 mi.
- Turn RIGHT onto Rte 134 (N Armistead Ave) EB
- Continue along Rte 134 (N Armistead Ave) for 0.9 mi.
- Turn RIGHT to merge onto I-64 WB
- Continue along I-64 WB for 0.3 mi.
- Take Exit 264 to I-664 SB

#### \*\*\*DETOURS OCCUR SIMULTANEOUSLY

#### CHANGEABLE MESSAGE SIGNS\*\*\*\*

CMS 64-E2; I-64 EB, MM 262

Page 1: ROAD | CLOSED | AHEAD Page 2: FOLLOW | DETOUR

PCMS; I-64 EB, 0.5 mi. prior to Exit 256 Page 1: ACCIDENT | ROAD | CLOSED

Page 2: USE | ALT | ROUTE

PCMS-EB; Ret 134 EB, 0.25 mi. prior to I-64 WB Ramp

Page 1: TO 664 S | FOLLOW | I-64 W

#### **I-64 WESTBOUND**

TRAFFIC CONTROL POSTS

Post 1W – Facilitate left-turn traffic from Rte 167 (LaSalle Ave) NB onto US 258 (W Mercury Blvd) WB

#### **DETOUR ROUTING INSTRUCTIONS**

- Take Exit 263B to merge onto US 258 (W Mercury Blvd) EB
- Continue along US 258 (W Mercury Blvd) NB for 1.9 mi.
- Take RIGHT exit to LaSalle Ave NB
- Continue along LaSalle Ave for 0.2 mi.
- Turn LEFT to merge onto US 258 (W Mercury Blvd)
   WB
- Continue on US 258 (W Mercury Blvd) for 1.5 mi.
- Take RIGHT exit for the I-64 WB access ramp

#### CHANGEABLE MESSAGE SIGNS\*\*\*\*

CMS 64-O26; I-64 WB, MM 264

Page 1: ROAD | CLOSED | AHEAD

Page 2: FOLLOW | DETOUR

CMS 64-O25

Page 1: ACCIDENT | ROAD CLOSED | AT EXIT 263

Page 2: USE | ALTERNATE | ROUTE

CMS 664-07

Page 1: ACCIDENT | I-64 W CLOSED | AT EXIT 263

Page 2: DETOUR | AHEAD

#### COORDINATING AGENCIES

VDOT TOC - Hampton Roads	City of Hampton Communications Center	
VDOT - Williamsburg Residency		
Virginia State Police – Division 5		









Intersection	Operated By	Control Type*	Operation Type**
Rte 134 (N Armistead Ave) @ Thomas St	City of Hampton	Remote	TBC
Rte 134 (N Armistead Ave) @ Rte 167 (Lasalle Ave)	City of Hampton	Remote	TBC
Rte 134 (N Armistead Ave) @ I-64 WB Ramp	City of Hampton	Remote	TBC
Rte 134 (N Armistead Ave) @ Home Depot Entrance	City of Hampton	Remote	TBC
Rte 134 (N Armistead Ave) @ Freeman Dr	City of Hampton	Remote	TBC
Rte 134 (N Armistead Ave) @ Convention Center Blvd	City of Hampton	Remote	U
Rte 134 (N Armistead Ave) @ US 258 (W Mercury Blvd)	City of Hampton	Remote	TBC
US 258 (W Mercury Blvd) @ Rte 152 (Cunningham Dr)	City of Hampton	Remote	TBC
US 258 (W Mercury Blvd) @ Saville Row	City of Hampton	Remote	TBC
US 258 (W Mercury Blvd) @ Riverdale Ct	City of Hampton	Remote	TBC
US 258 (W Mercury Blvd) @ Coliseum Dr	City of Hampton	Remote	TBC
US 258 (W Mercury Blvd) @ Kilgore Ave	City of Hampton	Remote	TBC

<sup>\*</sup> Control Type: Remote or On-Site









<sup>\*\*</sup> C = Coordinated; U = Uncoordinated; TBC = Time-Base Coordinated



**Exit 263** 





Incident Location

EB Road/Ramp Closure

WB Road/Ramp Closure

Ν

VA State

Plane

#### **I-64 EASTBOUND**

TRAFFIC CONTROL POSTS

Post 1E - Close ramp indicated on map Post 2E - Close ramp indicated on map

#### **DETOUR ROUTING INSTRUCTIONS**

- Take Exit 263 to merge onto US 258 (W Mercury
- Continue along US 258 (W Mercury Blvd) for 1.0 mi.
- Turn RIGHT onto Rte 134 (N Armistead Ave) EB
- Continue along Rte 134 (N Armistead Ave) for 1.1 mi.
- Turn RIGHT onto Rte 167 (Lasalle Ave) SB
- Continue along Rte 167 (Lasalle Ave) for 0.1 mi.
- Take RIGHT Exit to merge onto I-64 EB

#### **I-64 WESTBOUND**

TRAFFIC CONTROL POSTS

Post 1W - Facilitate left-turn traffic from Rte 134 (N Armistead Ave) onto I-64 WB

Post 2W – Monitor traffic for congestion

Post 3W - Facilitate left-turn traffic from Rte 134 (N Armistead Ave) onto US 258 (W Mercury Blvd)

Post 4W - Close ramp indicated on map

Post 5W - Close ramp indicated on map

Post 6W – Monitor traffic for congestion

Post 7W - Facilitate left-turn traffic from I-64 WB off ramp onto Power Plant Pkwy

#### DETOUR ROUTING INSTRUCTIONS (Part A)\*\*\*

- Take Exit 265B to merge onto Rte 134 (N Armistead
- Continue along Rte 134 (N Armistead Ave) for 1.1 mi.
- Turn LEFT onto US 258 (W Mercury Blvd) WB
- Continue along US 258 (W Mercury Blvd) for 0.9 mi.
- Take RIGHT Exit to merge onto I-64 WB

#### DETOUR ROUTING INSTRUCTIONS (Part B)\*\*\*

- Take Exit 264 to merge onto I-664 SB
- Continue along I-664 SB for 1.4 mi.
- Take Exit 2 for Power Plant Pkwy
- Turn RIGHT onto Power Plant Pkwy NB
- Continue along Power Plant Pkwy for 1.9 mi.
- Turn RIGHT onto US 258 (W Mercury Blvd) EB
- Continue along US 258 (W Mercury Blvd) for 0.2 mi.
- Take RIGHT Exit and keep RIGHT to I-64 WB

#### \*\*\*PARTS A & B OCCUR SIMULTANEOUSLY

#### CHANGEABLE MESSAGE SIGNS\*\*\*\*

CMS 64-E2; I-64 EB, at Magruder Blvd, MM 262

Page 1: ROAD | CLOSED | AHEAD Page 2: FOLLOW | DETOUR

CMS 64-E5; CMS POW-N1

Page 1: ACCIDENT | ROAD CLOSED | AT EXIT 263

Page 2: USE | ALTERNATE | ROUTE

#### CHANGEABLE MESSAGE SIGNS\*\*\*\*

CMS 64-O26; I-64 WB, Lasalle Ave on-ramp, MM 265.2

Page 1: ROAD | CLOSED | AHEAD

Page 2: FOLLOW | DETOUR

CMS 64-O25; I-64 WB, between King St and Settlers

Landing Rd, MM 266.5

Page 1: ACCIDENT | ROAD CLOSED | AT EXIT 264

Page 2: FOLLOW | DETOUR

CMS 664-O7; I-664 SB, South of Queen St overpass, MM 0.5

Page 1: I-64 WB | TRAFFIC | USE EXIT 2 Page 2: FOLLOW | DETOUR | AHEAD

CMS 664-I7

Page 1: I-64 WB | CLOSED | AHEAD

Page 2: FOLLOW | DETOUR

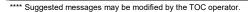
CMS 664-I6: CMS LSAL-S1: CMS LSAL-N1: ARM-N1

Page 1: I-64 WB | CLOSED | AHEAD Page 2: USE | ALTERNATE | ROUTE









#### **COORDINATING AGENCIES**

VDOT TOC – Hampton Roads	City of Hampton Communications Center	
VDOT – Williamsburg Residency		
Virginia State Police – Division 5		_

Intersection	Operated By	Control Type*	Operation Type**
Rte 134 (N Armistead Ave) @ Thomas St	City of Hampton	Remote	TBC
Rte 134 (N Armistead Ave) @ Rte 167 (Lasalle Ave)	City of Hampton	Remote	TBC
Rte 134 (N Armistead Ave) @ I-64 WB Ramp	City of Hampton	Remote	TBC
Rte 134 (N Armistead Ave) @ Home Depot Entrance	City of Hampton	Remote	TBC
Rte 134 (N Armistead Ave) @ Freeman Dr	City of Hampton	Remote	TBC
Rte 134 (N Armistead Ave) @ Convention Center Blvd	City of Hampton	Remote	U
Rte 134 (N Armistead Ave) @ US 258 (W Mercury Blvd)	City of Hampton	Remote	TBC
US 258 (W Mercury Blvd) @ Rte 152 (Cunningham Dr)	City of Hampton	Remote	TBC
US 258 (W Mercury Blvd) @ Saville Row	City of Hampton	Remote	TBC
US 258 (W Mercury Blvd) @ Riverdale Ct	City of Hampton	Remote	TBC
US 258 (W Mercury Blvd) @ Coliseum Dr	City of Hampton	Remote	U
US 258 (W Mercury Blvd) @ Kilgore Ave	City of Hampton	Remote	TBC
US 258 (W Mercury Blvd) @ I-64 On-Ramp	City of Hampton	Remote	TBC
Power Plant Pkwy @ I-664 N Ramp	City of Hampton	Remote	TBC
Power Plant Pkwy @ I-664 S Ramp	City of Hampton	Remote	TBC
Power Plant Pkwy @ W Queen St	City of Hampton	Remote	U
Power Plant Pkwy @ Pine Chapel Rd	City of Hampton	Remote	TBC
Power Plant Pkwy @ Lowes Entrance	City of Hampton	Remote	TBC
Power Plant Pkwy @ Power Plant Wy	City of Hampton	Remote	TBC
Power Plant Pkwy @ US 258 (W Mercury Blvd)	City of Hampton	Remote	TBC

<sup>\*</sup> Control Type: Remote or On-Site

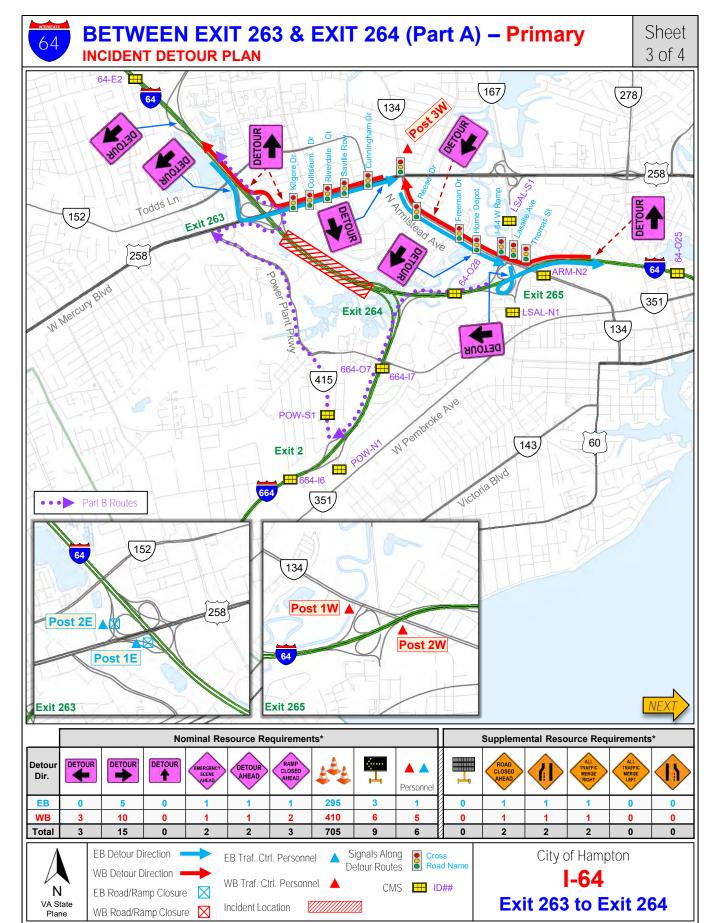








<sup>\*\*</sup> C = Coordinated; U = Uncoordinated; TBC = Time-Base Coordinated

















Sheet 1 of 3

# I-64 EASTBOUND

### TRAFFIC CONTROL POSTS

Post 1E – Close ramp indicated on map

Post 2E - Close ramp indicated on map

Post 3E – Facilitate left-turn traffic from US 258 (W Mercury Blvd) onto Power Plant Pkwy

Post 4E – Facilitate left-turn traffic from I-664 N off-ramp onto Power Plant Pkwy

#### **I-64 WESTBOUND**

TRAFFIC CONTROL POSTS

Post 1W – Close ramp indicated on map

Post 2W – Facilitate left-turn traffic from Rte 134 (N Armistead Ave) onto I-64 WB

Post 3W – Monitor traffic for congestion

#### **DETOUR ROUTING INSTRUCTIONS**

- Take Exit 263 and keep RIGHT to merge onto US 258 (W Mercury Blvd)
- Continue along US 258 (W Mercury Blvd) for 0.2 mi.
- Turn LEFT onto Power Plant Pkwy SB
- Continue along Power Plant Pkwy for 2.0 mi.
- Turn LEFT onto I-664 NB
- Continue along I-664 NB for 0.9 mi.
- Take Exit 1B to merge onto I-64 EB

#### **DETOUR ROUTING INSTRUCTIONS**

- Take Exit 264 to merge onto I-664 SB
- Continue along I-664 SB for 0.8 mi.
- Take Exit 2 to merge onto Power Plant Pkwy
- Turn RIGHT onto Power Plant Pkwy NB
- Continue along Power Plant Pkwy for 1.9 mi.
- Turn RIGHT onto US 258 (W Mercury Blvd) EB
- Continue along US 258 (W Mercury Blvd) for 0.2 mi.
- Take RIGHT Exit and keep RIGHT to merge onto I-64 WB

#### CHANGEABLE MESSAGE SIGNS\*\*\*\*

CMS 64-E2; I-64 EB, at Magruder Blvd, MM 262

Page 1: ROAD | CLOSED | AHEAD Page 2: FOLLOW | DETOUR

CMS 64-E5; CMS POW-N1

Page 1: ACCIDENT | ROAD CLOSED | AT EXIT 263

Page 2: USE | ALTERNATE | ROUTE

#### CHANGEABLE MESSAGE SIGNS\*\*\*\*

CMS 64-O26; I-64 WB, Lasalle Ave on-ramp, MM 265.2

Page 1: ROAD | CLOSED | AHEAD Page 2: FOLLOW | DETOUR

CMS 64-O25; CMS 664-I6; CMS LSAL-S1; CMS LSAL-N1;

ARM-N1

Page 1: ACCIDENT | ROAD CLOSED | AT EXIT 264

Page 2: FOLLOW | DETOUR | AHEAD

CMS 664-I7

Page 1: I-64 WB | CLOSED | AHEAD Page 2: ALL TRAFFIC | USE EXIT 1B

CMS 664-07

Page 1: I-64 WB | TRAFFIC Page 2: FOLLOW | DETOUR

#### COORDINATING AGENCIES

	VDOT TOC – Hampton Roads	City of Hampton Communications Center	
	VDOT – Williamsburg Residency		
	Virginia State Police – Division 5		









Sheet 2 of 3

Intersection	Operated By	Control Type*	Operation Type**
Rte 134 (N Armistead Ave) @ Thomas St	City of Hampton	Remote	TBC
Rte 134 (N Armistead Ave) @ Rte 167 (Lasalle Ave)	City of Hampton	Remote	TBC
Rte 134 (N Armistead Ave) @ I-64 WB Ramp	City of Hampton	Remote	TBC
US 258 (W Mercury Blvd) @ I-64 On-Ramp	City of Hampton	Remote	TBC
Power Plant Pkwy @ I-664 N Ramp	City of Hampton	Remote	TBC
Power Plant Pkwy @ I-664 S Ramp	City of Hampton	Remote	TBC
Power Plant Pkwy @ W Queen St	City of Hampton	Remote	TBC
Power Plant Pkwy @ Pine Chapel Rd	City of Hampton	Remote	TBC
Power Plant Pkwy @ Lowes Entrance	City of Hampton	Remote	TBC
Power Plant Pkwy @ Power Plant Wy	City of Hampton	Remote	TBC
Power Plant Pkwy @ US 258 (W Mercury Blvd)	City of Hampton	Remote	TBC

<sup>\*</sup> Control Type: Remote or On-Site

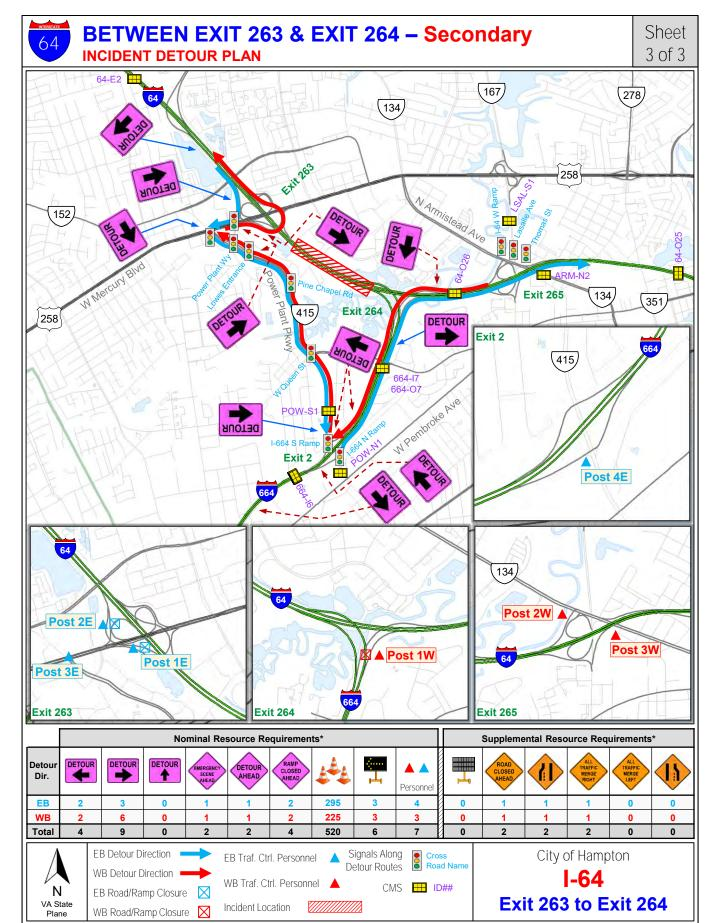








<sup>\*\*</sup> C = Coordinated; U = Uncoordinated; TBC = Time-Base Coordinated









#### 1 of 3 **I-64 EASTBOUND I-64 WESTBOUND** TRAFFIC CONTROL POSTS TRAFFIC CONTROL POSTS Post 1E – Close ramp indicated on map Post 1W – Facilitate left-turn traffic from Rte 134 (N Post 2E - Facilitate left-turn traffic from Rte 167 (Lasalle Armistead Ave) WB onto I-64 WB on-ramp Ave) SB onto US 60 / Rte 143 (Settlers Landing Rd) EB **DETOUR ROUTING INSTRUCTIONS DETOUR ROUTING INSTRUCTIONS** • Take Exit 265A to merge onto Rte 167 (Lasalle Ave) • Take Exit 265B to Rte 134 (N Armistead Ave) WB • Continue along Rte 134 (N Armistead Ave) for 0.2 mi. • Continue along Rte 167 (Lasalle Ave) for 0.4 mi. • Turn LEFT onto I-64 WB on-ramp • Turn LEFT onto US 60/Rte 143 (Settlers Landing Rd) • Continue along US 60/Rte 143 (Settlers Landing Rd) for 1.9 mi. Take RIGHT exit to merge onto I-64 EB CHANGEABLE MESSAGE SIGNS\*\*\*\* CHANGEABLE MESSAGE SIGNS\*\*\*\* CMS 64-E2; I-64 EB, MM 262 CMS 64-O25; I-64 WB, Between King St and Settlers Page 1: ROAD | CLOSED | AHEAD Landing Rd Page 2: FOLLOW | DETOUR Page 1: ROAD | CLOSED | AHEAD CMS 64-E1; CMS 64-E5 Page 2: FOLLOW | DETOUR PCMS; I-64 WB, 0.3 mi. prior to Exit 268 Page 1: ACCIDENT | I-64 E CLOSED | AT EXIT 265

#### COORDINATING AGENCIES

Page 1: ACCIDENT | I-64 E CLOSED | AT EXIT 265

Page 2: DETOUR | AHEAD

Page 2: DETOUR | AHEAD

CMS LSAL-S1; ARM-N1

VDOT TOC - Hampton Roads	City of Hampton Communications Center	
VDOT - Williamsburg Residency		
Virginia State Police – Division 5		

Page 1: ACCIDENT | ROAD | CLOSED

Page 2: USE | ALT | ROUTE









Intersection	Operated By	Control Type*	Operation Type**
US 60/Rte 143 (Settlers Landing Rd) @ E Tyler St/l-64 EB Ramp	City of Hampton	Remote	TBC
US 60/Rte 143 (Settlers Landing Rd) @ Hampton Harbor Ave	City of Hampton	Remote	TBC
US 60/Rte 143 (Settlers Landing Rd) @ Eaton St	City of Hampton	Remote	TBC
US 60/Rte 143 (Settlers Landing Rd) @ Wine St	City of Hampton	Remote	TBC
US 60/Rte 143 (Settlers Landing Rd) @ S King St	City of Hampton	Remote	TBC
US 60/Rte 143 (Settlers Landing Rd) @ Bridge St	City of Hampton	Remote	TBC
US 60/Rte 143 (Settlers Landing Rd) @ History Museum Wy	City of Hampton	Remote	TBC
US 60/Rte 143 (Settlers Landing Rd) @ Rte 134 (N Armistead Ave)	City of Hampton	Remote	TBC
US 60/Rte 143 (Settlers Landing Rd) @ US 60 (Kegoughtan Rd)	City of Hampton	Remote	TBC
US 60/Rte 143 (Settlers Landing Rd) @ Rte 167 (Lasalle Ave)	City of Hampton	Remote	TBC
Rte 167 (Lasalle Ave) @ Rte 351 (W Pembroke Ave)	City of Hampton	Remote	TBC
Rte 167 (Lasalle Ave) @ Michigan Dr	City of Hampton	Remote	TBC
Rte 134 (N Armistead Ave) @ Thomas St	City of Hampton	Remote	TBC
Rte 134 (N Armistead Ave) @ Rte 167 (Lasalle Ave)	City of Hampton	Remote	TBC
Rte 134 (N Armistead Ave) @ E Tyler St	City of Hampton	Remote	TBC

<sup>\*</sup> Control Type: Remote or On-Site

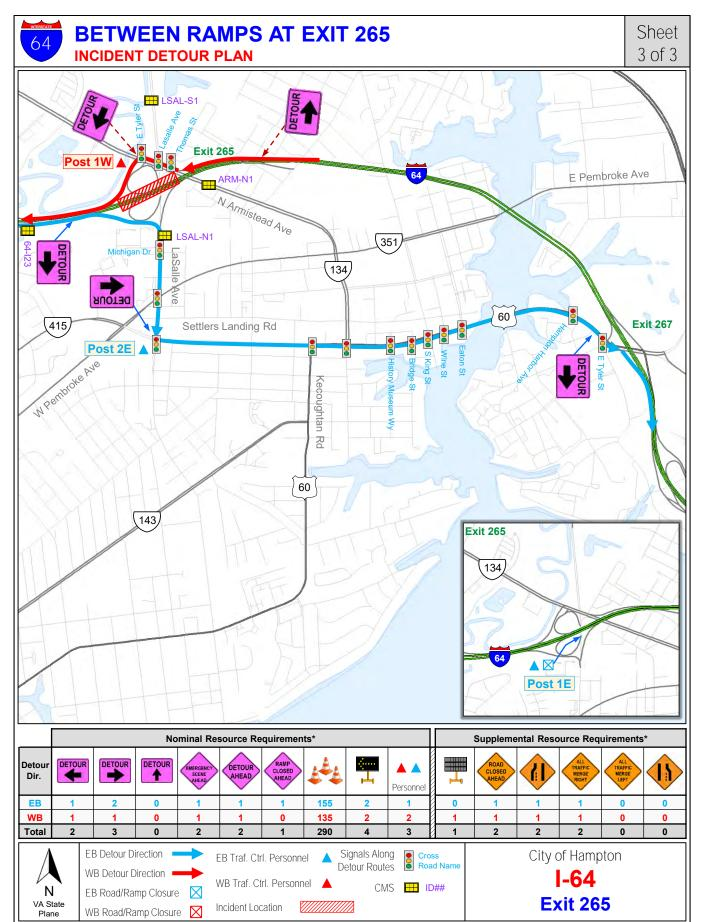








<sup>\*\*</sup> C = Coordinated; U = Uncoordinated; TBC = Time-Base Coordinated









# **I-64 EASTBOUND** TRAFFIC CONTROL POSTS TRAFFIC CONTROL POSTS Post 1E – Close ramp indicated on map Post 2E - Close ramp indicated on map

## DETOUR ROUTING INSTRUCTIONS

- Take Exit 263 to merge onto US 258 (W Mercury
- Continue along US 258 (W Mercury Blvd) for 1.0 mi.
- Turn RIGHT onto Rte 134 (N Armistead Ave) EB
- Continue along Rte 134 (N Armistead Ave) for 1.1 mi.
- Turn RIGHT onto Rte 167 (Lasalle Ave) SB
- Continue along Rte 167 (Lasalle Ave) for 0.1 mi.
- Take RIGHT Exit to merge onto I-64 EB

## CHANGEABLE MESSAGE SIGNS\*\*\*\*

CMS 64-E1; I-64 EB, at Pine Chapel Rd, MM 263.8;

CMS 664-I7

Page 1: ROAD | CLOSED | AHEAD Page 2: ALL TRAFFIC | EXIT RIGHT

CMS 64-E2, CMS 64-E5; CMS POW-N1; CMS POW-S1;

CMS 664-I6

Page 1: ACCIDENT | I-64 E CLOSED | AT EXIT 264

Page 2: USE | ALTERNATE | ROUTE

## **I-64 WESTBOUND**

Post 1W – Closed indicated ramp and facilitate left-turn traffic from Rte 134 (N Armistead Ave) onto I-64

Post 2W – Monitor traffic for congestion

Post 3W - Facilitate left-turn traffic from Rte 134 (N Armistead Ave) onto US 258 (W Mercury Blvd)

## DETOUR ROUTING INSTRUCTIONS

- Take Exit 265B to merge onto Rte 134 (N Armistead
- Continue along Rte 134 (N Armistead Ave) for 1.1 mi.
- Turn LEFT onto US 258 (W Mercury Blvd) WB
- Continue along US 258 (W Mercury Blvd) for 0.9 mi.
- Take RIGHT Exit to merge onto I-64 WB

## CHANGEABLE MESSAGE SIGNS\*\*\*\*

CMS 64-O25; I-64 WB, between King St and Settlers

Landing Rd, MM 266.5

Page 1: ROAD | CLOSED | AHEAD

Page 2: FOLLOW | DETOUR

CMS 64-O24; CMS LSAL-S1; CMS LSAL-N1; CMS ARM-

N1

Page 1: ACCIDENT | I-64 W CLOSED | AT EXIT 265

Page 2: USE | ALTERNATE | ROUTE

## COORDINATING AGENCIES

VDOT TOC – Hampton Roads	Virginia State Police – Division 5	
VDOT Williamshurg Basidanay	City of Hampton Communications	
VDOT – Williamsburg Residency	Center	

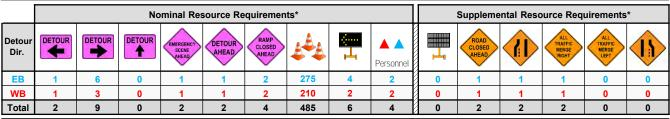
Intersection	Operated By	Control Type*	Operation Type**
Rte 134 (N Armistead Ave) @ Thomas St	City of Hampton	Remote	TBC
Rte 134 (N Armistead Ave) @ Rte 167 (Lasalle Ave)	City of Hampton	Remote	TBC
Rte 134 (N Armistead Ave) @ I-64 WB Ramp	City of Hampton	Remote	TBC
Rte 134 (N Armistead Ave) @ Home Depot Entrance	City of Hampton	Remote	TBC
Rte 134 (N Armistead Ave) @ Freeman Dr	City of Hampton	Remote	TBC
Rte 134 (N Armistead Ave) @ Convention Center Blvd	City of Hampton	Remote	U
Rte 134 (N Armistead Ave) @ US 258 (W Mercury Blvd)	City of Hampton	Remote	TBC
US 258 (W Mercury Blvd) @ Rte 152 (Cunningham Dr)	City of Hampton	Remote	TBC
US 258 (W Mercury Blvd) @ Saville Row	City of Hampton	Remote	TBC
US 258 (W Mercury Blvd) @ Riverdale Ct	City of Hampton	Remote	TBC
US 258 (W Mercury Blvd) @ Coliseum Dr	City of Hampton	Remote	TBC
US 258 (W Mercury Blvd) @ Kilgore Ave	City of Hampton	Remote	TBC

<sup>\*\*</sup> C = Coordinated; U = Uncoordinated; TBC = Time-Base Coordinated \* Control Type: Remote or On-Site











**EB** Detour Direction WB Detour Direction EB Road/Ramp Closure



Incident Location





City of Hampton **I-64 Exit 264 to Exit 265** 







WB Road/Ramp Closure

Sheet 1 of 3

## **I-64 EASTBOUND**

## TRAFFIC CONTROL POSTS

Post 1E – Close ramp indicated on map

Post 2E - Close ramp indicated on map

Post 3E – Facilitate left-turn traffic from I-664 SB off-ramp onto Powhatan Pkwy

Post 4E – Facilitate left-turn traffic from Powhatan Pkwy onto Rte 351 (W Pembroke Ave)

Post 5E – Facilitate left-turn traffic from Rte 351 (W Pembroke Ave) onto Rte 167 (Lasalle Ave)

## **DETOUR ROUTING INSTRUCTIONS**

- Take Exit 264 to merge on to I-664 SB
- Continue along I-664 SB for 0.9 mi.
- Take Exit 2 to merge onto Powhatan Pkwy
- Turn LEFT at Powhatan Pkwy
- Continue along Powhatan Pkwy for 0.3 mi.
- Turn LEFT onto Rte 351 (W Pembroke Ave) NB
- Continue along Rte 351 (W Pembroke Ave) for 1.6 mi.
- Turn LEFT onto Rte 167 (Lasalle Ave) NB
- Continue along Rte 167 (Lasalle Ave) for 0.3 mi.
- Take RIGHT exit onto I-64 EB ramp

#### CHANGEABLE MESSAGE SIGNS\*\*\*\*

CMS 64-E1; I-64 EB, at Pine Chapel Rd, MM 263.8;

CMS 664-I7; I-664 SB, South of Queen St overpass, MM 0.5

Page 1: ROAD | CLOSED | AHEAD Page 2: ALL TRAFFIC | EXIT RIGHT

CMS 64-E2, CMS 64-E5; CMS POW-N1; CMS POW-S1;

CMS 664-I6

Page 1: ACCIDENT | I-64 E CLOSED | AT EXIT 264

Page 2: USE | ALTERNATE | ROUTE

CMS LSAL-N1

Page 1: I-64 EB | DETOUR TRAFFIC

Page 2: EXIT RIGHT

## **I-64 WESTBOUND**

TRAFFIC CONTROL POSTS

Post 1W – Close ramp indicated on map

Post 2W – Monitor traffic for congestion

Post 3W – Facilitate left-turn traffic from I-664 NB off-ramp onto Powhatan Pkwy

### **DETOUR ROUTING INSTRUCTIONS**

- Take Exit 265A and keep RIGHT to merge onto Rte 167 (Lasalle Ave)
- Continue along Rte 167 (Lasalle Ave) for 0.5 mi.
- Turn RIGHT onto Rte 351 (W Pembroke Ave) SB
- Continue along Rte 351 (W Pembroke Ave) for 1.6 mi.
- Turn RIGHT onto Powhatan Pkwy
- Continue along Powhatan Pkwy for 0.2 mi.
- Turn RIGHT to merge onto I-664 NB
- Continue along I-664 NB for 1.0 mi.
- Take LEFT Exit 1A to merge onto I-64 WB

#### CHANGEABLE MESSAGE SIGNS\*\*\*\*

CMS 64-O25; I-64 WB, between King St and Settlers

Landing Rd, MM 266.5

Page 1: ROAD | CLOSED | AHEAD

Page 2: FOLLOW | DETOUR

CMS 64-O24; CMS LSAL-S1; CMS LSAL-N1; CMS ARM-N1

Page 1: ACCIDENT | I-64 W CLOSED | AT EXIT 265

Page 2: USE | ALTERNATE | ROUTE

VDOT TOC – Hampton Roads	Virginia State Police – Division 5	
VDOT – Williamsburg Residency	City of Hampton Communications Center	









Sheet 2 of 3

Intersection	Operated By	Control Type*	Operation Type**
Rte 134 (N Armistead Ave) @ Thomas St	City of Hampton	Remote	TBC
Rte 134 (N Armistead Ave) @ Rte 167 (Lasalle Ave)	City of Hampton	Remote	TBC
Rte 134 (N Armistead Ave) @ I-64 WB Ramp	City of Hampton	Remote	TBC
Rte 167 (Lasalle Ave) @ Michigan Dr	City of Hampton	Remote	TBC
Rte 167 (Lasalle Ave) @ Rte 351 (W Pembroke Ave)	City of Hampton	Remote	TBC
Rte 351 (W Pembroke Ave) @ W Queen St	City of Hampton	Remote	TBC
Rte 351 (W Pembroke Ave) @ Bell St	City of Hampton	Remote	U
Rte 351 (W Pembroke Ave) @ Powhatan Pkwy	City of Hampton	Remote	TBC
Powhatan Pkwy @ I-664 NB Ramp	City of Hampton	Remote	TBC
Powhatan Pkwy @ I-664 SB Ramp	City of Hampton	Remote	TBC

<sup>\*</sup> Control Type: Remote or On-Site

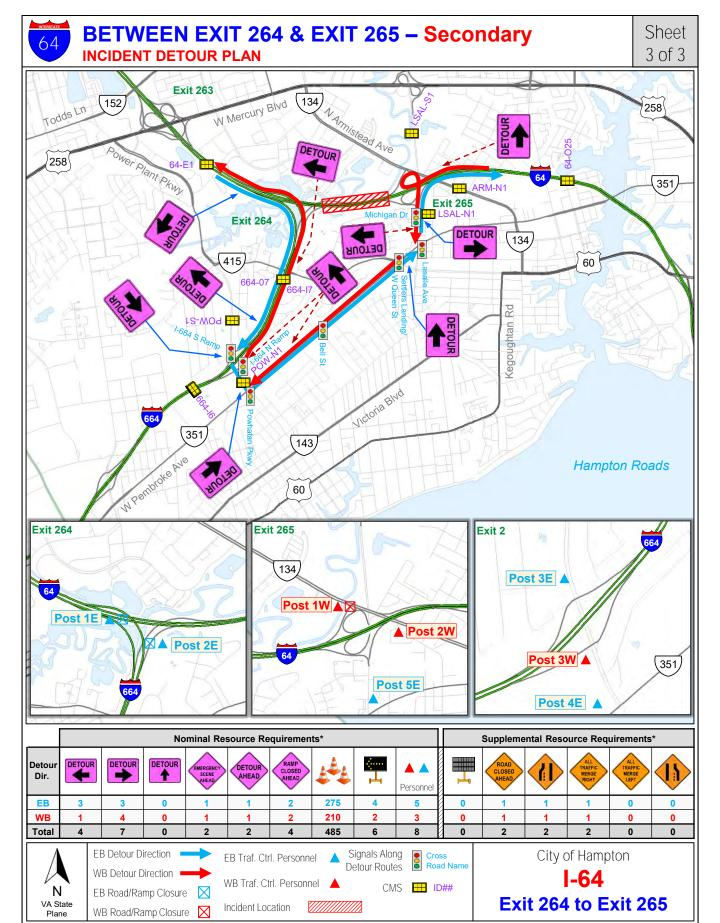








<sup>\*\*</sup> C = Coordinated; U = Uncoordinated; TBC = Time-Base Coordinated









I-64 EASTBOUND	I-64 WESTBOUND	
TRAFFIC CONTROL POSTS	TRAFFIC CONTROL POSTS	
Post 1E – Facilitate left-turn traffic from the I-64 EB off-ramp onto Settlers Landing Rd	Post 1W – Facilitate thru traffic from the I-64 WB off-ramp onto the I-64 WB on-ramp	
DETOUR ROUTING INSTRUCTIONS	DETOUR ROUTING INSTRUCTIONS	
<ul> <li>Take Exit 267 to US 60/Rte 143 (Settlers Landing Rd)</li> </ul>	<ul> <li>Take Exit 267 to US 60/Rte 143</li> </ul>	
Turn LEFT onto Settlers Landing Rd	Proceed STRAIGHT onto the I-64 WB access ramp	
<ul> <li>Continue along Settlers Landing Rd for 325 ft.</li> </ul>		
Turn RIGHT onto the ramp to I-64/US-60 EB		
CHANGEABLE MESSAGE SIGNS****	CHANGEABLE MESSAGE SIGNS****	
CMS 64-I22; I-64 EB, Between King St and Settlers Landing	PCMS; I-64 WB, 0.7 mi prior to Exit 267	
Rd	Page 1: ROAD   CLOSED   AHEAD	
Page 1: ROAD   CLOSED   AHEAD	Page 2: FOLLOW   DETOUR	
Page 2: FOLLOW   DETOUR	CMS HRT-5057	
CMS 64-I23, CMS 64-E1, CMS 64-E2	Page 1: ACCIDENT   I-64 W CLOSED   AT EXIT 267	
Page 1: ACCIDENT   I-64 E CLOSED   AT EXIT 267	Page 2: DETOUR   AHEAD	

## **COORDINATING AGENCIES**

VDOT TOC - Hampton Roads	City of Hampton Communications	
VBO1 100 - Hampton Roads	Center	
VDOT - Williamsburg Residency		
Virginia State Police – Division 5		

## SIGNALS ALONG DETOUR ROUTES

Page 2: USE | ALTERNATE | ROUTE

Intersection	Operated By	Control Type*	Operation Type**
Rte 143 (Woodland Rd) @ I-64 WB Ramp	City of Hampton	Remote	TBC
US 60/Rte 143 (Settlers Landing Rd) @ I-64 EB Ramp	City of Hampton	Remote	TBC

<sup>\*</sup> Control Type: Remote or On-Site







<sup>\*\*</sup> C = Coordinated; U = Uncoordinated; TBC = Time-Base Coordinated



**Exit 267** 





Incident Location

EB Road/Ramp Closure

WB Road/Ramp Closure

Ν

VA State

Plane

# **INCIDENT DETOUR PLAN**

## **I-64 EASTBOUND**

TRAFFIC CONTROL POSTS

Post 1E – Close ramp indicated on map

Post 2E - Close ramp indicated on map

Post 3E - Facilitate left-turn traffic from Rte 167 SB (Lasalle Ave) onto US 60/Rte 143 (Settlers Landing Rd)

## **I-64 WESTBOUND**

TRAFFIC CONTROL POSTS

Post 1W - Close ramp indicated on map and facilitate leftturn traffic from I-64 WB off-ramp onto US 60/Rte 143 (Settlers Landing Rd)

Sheet

1 of 3

Post 2W - Facilitate left-turn traffic from N Armistead Ave onto I-64 WB on-ramp

#### **DETOUR ROUTING INSTRUCTIONS**

- Take Exit 265A to merge onto Rte 167 (Lasalle Ave)
- Continue along Rte 167 (Lasalle Ave) for 0.4 mi.
- Turn LEFT onto US 60/Rte 143 (Settlers Landing Rd)
- Continue along US 60/Rte 143 (Settlers Landing Rd)
- Take RIGHT Exit to merge onto I-64 EB

#### **DETOUR ROUTING INSTRUCTIONS**

- Take Exit 267
- Turn LEFT onto US 60/Rte 143 (Settlers Landing Rd)
- Continue along US 60/Rte 143 (Settlers Landing Rd) for 1.2 mi.
- Turn RIGHT onto Rte 134 (N Armistead Ave) NB
- Continue along Rte 134 (N Armistead Ave) for 1.2 mi.
- Turn LEFT at I-64 WB on-ramp

## CHANGEABLE MESSAGE SIGNS\*\*\*\*

CMS 64-I23; I-64 EB, before Exit 265, MM 264.8

Page 1: ROAD | CLOSED | AHEAD Page 2: FOLLOW | DETOUR

CMS 64-E1; CMS 64-E2; CMS 64-E5; CMS LSAL-S1; CMS

LSAL-N1; ARM-N1

Page 1: ACCIDENT | I-64 E CLOSED | AT EXIT 265

Page 2: USE | ALTERNATE | ROUTE

## CHANGEABLE MESSAGE SIGNS\*\*\*\*

PCMS; I-64 WB, MM 267.8

Page 1: ROAD | CLOSED | AHEAD

Page 2: FOLLOW | DETOUR

CMS 64-O24; I-64 WB, before Mason Creek Rd, MM 274.5

Page 1: ACCIDENT | I-64 W CLOSED | AT EXIT 267

Page 2: USE | ALTERNATE | ROUTE

VDOT TOC – Hampton Roads	Virginia State Police – Division 5	
VDOT – Williamsburg Residency	City of Hampton Communications Center	









Intersection	Operated By	Control Type*	Operation Type**
US 60/Rte 143 (Settlers Landing Rd) @ I-64 WB Ramp	City of Hampton	Remote	TBC
US 60/Rte 143 (Settlers Landing Rd) @ I-64 EB Ramp	City of Hampton	Remote	TBC
US 60/Rte 143 (Settlers Landing Rd) @ Hampton Harbor Ave	City of Hampton	Remote	TBC
US 60/Rte 143 (Settlers Landing Rd) @ Eaton St	City of Hampton	Remote	TBC
US 60/Rte 143 (Settlers Landing Rd) @ Wine St	City of Hampton	Remote	TBC
US 60/Rte 143 (Settlers Landing Rd) @ S King St	City of Hampton	Remote	TBC
US 60/Rte 143 (Settlers Landing Rd) @ Bridge St	City of Hampton	Remote	TBC
US 60/Rte 143 (Settlers Landing Rd) @ Rte 134 (N Armistead Ave)	City of Hampton	Remote	TBC
US 60/Rte 143 (Settlers Landing Rd) @ Kegoughtan Rd	City of Hampton	Remote	TBC
US 60/Rte 143 (Settlers Landing Rd) @ Rte 167 (Lasalle Ave)	City of Hampton	Remote	TBC
Rte 134 (N Armistead Ave) @ W Queen Wy	City of Hampton	Remote	TBC
Rte 134 (N Armistead Ave) @ Lincoln St	City of Hampton	Remote	TBC
Rte 134 (N Armistead Ave) @ Rte 351 (Pembroke Ave)	City of Hampton	Remote	TBC
Rte 134 (N Armistead Ave) @ Rip Rap Rd	City of Hampton	Remote	TBC
Rte 134 (N Armistead Ave) @ Thomas St	City of Hampton	Remote	TBC
Rte 134 (N Armistead Ave) @ Rte 167 (Lasalle Ave)	City of Hampton	Remote	TBC
Rte 134 (N Armistead Ave) @ I-64 WB Ramp	City of Hampton	Remote	TBC
Rte 167 (Lasalle Ave) @ Michigan Dr	City of Hampton	Remote	TBC
Rte 167 (Lasalle Ave) @ Rte 351 (W Pembroke Ave)	City of Hampton	Remote	TBC

<sup>\*</sup> Control Type: Remote or On-Site

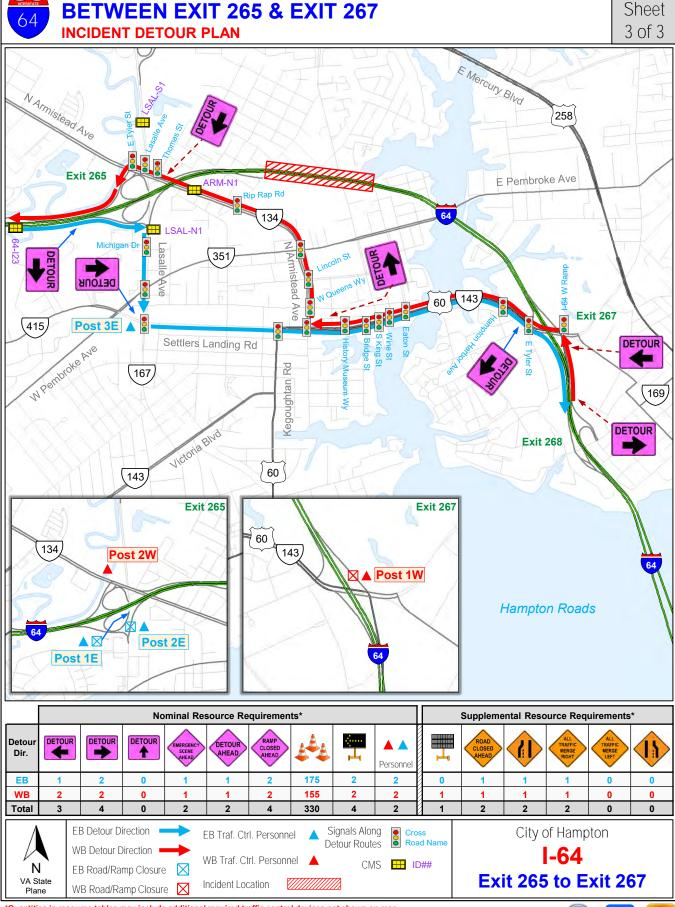








<sup>\*\*</sup> C = Coordinated; U = Uncoordinated; TBC = Time-Base Coordinated









## **I-64 EASTBOUND I-64 WESTBOUND** TRAFFIC CONTROL POSTS TRAFFIC CONTROL POSTS Post 1E – Facilitate thru traffic from the I-64 EB off-ramp Post 1W – Facilitate left-turn traffic from I-64 WB off-ramp onto the I-64 EB on-ramp onto Rte 169 (S Mallory St) NB Post 2W – Facilitate left-turn traffic from Rte 169 (S Mallory St) NB onto W County St WB Post 3W - Facilitate left-turn traffic from W County St WB onto US 60 / Rte 143 (Woodland Rd) WB **DETOUR ROUTING INSTRUCTIONS DETOUR ROUTING INSTRUCTIONS** • Take Exit 268 to Rte 169 (S Mallory St) EB • Take Exit 268 to Rte 169 EB (Mallory St/Ft Monroe) Proceed STRAIGHT onto the I-64 EB access ramp • Turn LEFT onto Rte 169 (S Mallory St) EB • Continue along Rte 169 (S Mallory St) for 0.3 mi. • Turn LEFT onto W County St WB • Continue along W County St for 0.4 mi. • Turn LEFT onto Rte 143 (Woodland Rd) WB • Continue along Rte 143 (Woodland Rd) for 430 ft. • Turn RIGHT onto I-64 WB access ramp CHANGEABLE MESSAGE SIGNS\*\*\*\* CHANGEABLE MESSAGE SIGNS\*\*\*\* PCMS; I-64 EB, 1.0 mi. prior to Exit 268 PCMS; I-64 WB, 0.4 mi prior to Exit 268 Page 1: ROAD | CLOSED | AHEAD Page 1: ROAD | CLOSED | AHEAD Page 2: FOLLOW | DETOUR Page 2: FOLLOW | DETOUR

#### **COORDINATING AGENCIES**

VDOT TOC - Hampton Roads	City of Hampton Communications Center	
VDOT - Williamsburg Residency		
Virginia State Police – Division 5		

## SIGNALS ALONG DETOUR ROUTES

CMS 64-I22, CMS 64-E1; CMS 64-E2; CMS 64-E5 Page 1: I-64 EB | CLOSED | AT EXIT 268

Page 2: USE | ALTERNATE | ROUTE

Intersection	Operated By	Control Type*	Operation Type**
Rte 143 (Woodland Rd) @ I-64 WB Ramp	City of Hampton	Remote	TBC
Re 143 (Woodland Rd) @ W County St	City of Hampton	Remote	TBC
W County St @ Libby St	City of Hampton	Remote	TBC
W County St @ Rte 169 (S Mallory St)	City of Hampton	Remote	TBC
Rte 169 (S Mallory St) @ Rte 143 (E Mellen St)	City of Hampton	Remote	TBC
Rte 169 (S Mallory St) @ E Howard St	City of Hampton	Remote	TBC
Rte 169 (S Mallory St) @ Libby St/Downes St	City of Hampton	Remote	TBC
Rte 169 (S Mallory St) @ I-64 WB Ramp	City of Hampton	Remote	TBC
Rte 169 (S Mallory St) @ I-64 EB Ramp	City of Hampton	Remote	TBC

<sup>\*</sup> Control Type: Remote or On-Site

CMS HRT-5057, CMS at start of Willougby Bridge

Page 2: DETOUR | AHEAD

Page 1: ACCIDENT | I-64 W CLOSED | AT EXIT 268







<sup>\*\*</sup> C = Coordinated; U = Uncoordinated; TBC = Time-Base Coordinated



**Exit 268** 





Incident Location

Ν

VA State

Plane

EB Road/Ramp Closure

WB Road/Ramp Closure

# LC4 FACTROUND

TRAFFIC CONTROL POSTS

## I-64 EASTBOUND

Post 1E - Close ramp indicated on map

Post 2E – Facilitate left-turn traffic from Exit 267 off-ramp onto US 60/Rte 143 (Woodland Rd)

Post 3E – Facilitate left-turn traffic from Rte 169 (S Mallory St) onto I-64 EB

## **I-64 WESTBOUND**

Post 1W – Close ramp indicated on map

**DETOUR ROUTING INSTRUCTIONS** 

• Turn LEFT onto W County St

TRAFFIC CONTROL POSTS

Post 2W – Facilitate left-turning traffic from I-64 WB off-ramp onto Rte 169 (S Mallory St)

• Take Exit 268 to merge onto Rte 169 (S Mallory St)

Continue along Rte 169 (S Mallory St) for 0.3 mi.

• Continue along Rte 143 (Woodland Rd) for 430 ft.

Post 3W – Facilitate left-turning traffic from Rte 169 (S Mallory St) onto W County St

• Turn LEFT onto Rte 169 (S Mallory St)

Continue along W County St for 0.4 mi.

• Turn LEFT onto Rte 143 (Woodland Rd)

Post 4W – Facilitate left-turning traffic from W County St onto US 60/Rte 143 (Woodland Rd)

#### **DETOUR ROUTING INSTRUCTIONS**

- Take Exit 267 to merge onto US 60/Rte 143 (Settlers Landing Rd)
- Turn LEFT onto US 60/Rte 143 (Settlers Landing Rd)
- Continue along US 60/Rte 143 (Settlers Landing Rd) for 0.2 mi.
- Turn RIGHT onto W County St
- Continue along W County St for 0.4 mi.
- Turn RIGHT onto Rte 169 (S Mallory St)
- Continue along Rte 169 (S Mallory St) for 0.4 mi.
- Turn LEFT onto I-64 EB

# CHANGEABLE MESSAGE SIGNS\*\*\*\*

• Turn RIGHT onto I-64 WB

PCMS; I-64 WB, MM 271.0

Page 1: ROAD | CLOSED | AHEAD Page 2: FOLLOW | DETOUR

CMS 64-O24; I-64 WB, Near Mason Creek Rd, MM 274.5 Page 1: ACCIDENT | ROAD CLOSED | AT EXIT 268

Page 2: USE | ALTERNATE | ROUTE

### CHANGEABLE MESSAGE SIGNS\*\*\*\*

CMS 64-I22; I-64 EB, between King St and Settlers Landing

Rd, MM 266.5

Page 1: ROAD | CLOSED | AHEAD Page 2: FOLLOW | DETOUR CMS 64-E1; CMS 64-E2; CMS 64-E5

Page 1: ACCIDENT | ROAD CLOSED | AT EXIT 267

Page 2: USE | ALTERNATE | ROUTE

## **COORDINATING AGENCIES**

VDOT TOC – Hampton Roads	Virginia State Police – Division 5	
VDOT Williamshura Pasidanay	City of Hampton Communications	
VDOT – Williamsburg Residency	Center	

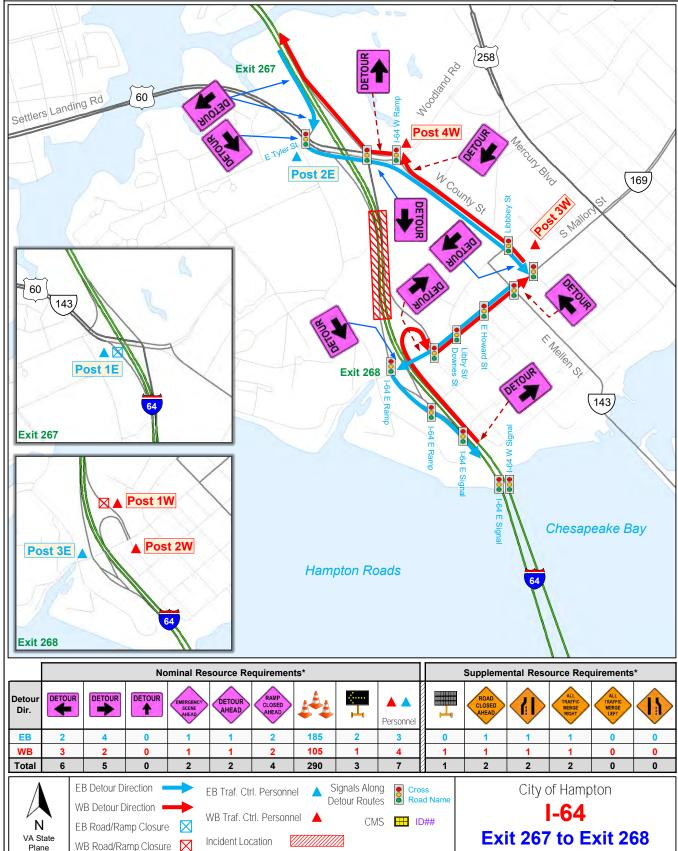
Intersection	Operated By	Control Type*	Operation Type**
US 60/Rte 143 (Settlers Landing Rd) @ E Tyler St	City of Hampton	Remote	TBC
US 60/Rte 143 (Settlers Landing Rd) @ I-64 WB Ramp	City of Hampton	Remote	TBC
US 60/Rte 143 (Settlers Landing Rd) @ Woodland Rd	City of Hampton	Remote	TBC
W County St @ Libby St	City of Hampton	Remote	TBC
W County St @ Rte 169 (S Mallory St)	City of Hampton	Remote	TBC
Rte 169 (S Mallory St) @ Rte 143 (E Mellen St)	City of Hampton	Remote	TBC
Rte 169 (S Mallory St) @ E Howard St	City of Hampton	Remote	TBC
Rte 169 (S Mallory St) @ Libby St/Downes St	City of Hampton	Remote	TBC
Rte 169 (S Mallory St) @ I-64 WB Ramp	City of Hampton	Remote	TBC
Rte 169 (S Mallory St) @ I-64 EB Ramp	City of Hampton	Remote	TBC







Sheet 2 of 2









## **I-664 SOUTHBOUND**

## TRAFFIC CONTROL POSTS

Post 1S – Facilitate left-turn traffic from Rte 134 (N Armistead Ave) NB onto Rte 167 (LaSalle Ave) SB

Post 2S - Close ramp indicated on map

Post 3S – Facilitate left-turn traffic from Rte 415 (Powerplant Pkwy) NB onto the I-664 SB access ramp

Post 4S – Facilitate left-turn traffic from US 258 (W Mercury Blvd) WB onto Rte 415 (Powerplant Pkwy) SB

Post 5S - Close ramp indicated on map

### DETOUR ROUTING INSTRUCTIONS (From I-64 WB)\*\*\*

- Take Exit 265B to Rte 134 (N Armistead Ave) NB
- Continue along Rte 134 (N Armistead Ave) for 300 ft.
- Turn LEFT onto Rte 167 (LaSalle Ave) SB
- Continue along Rte 167 (LaSalle Ave) for 0.5 mi
- Turn RIGHT onto Rte 351 (W Pembroke Ave) WB
- Continue along Rte 351 (Pembroke Ave) for 1.6 mi.
- Turn RIGHT onto Powhatan Pkwy NB
- Continue along Powhatan Pkwy for 0.1 mi.
- Powhatan Pkwy becomes Rte 415 (Power Plant Pkwy); continue along Rte 415 (Power Plant Pkwy) NB for 300 ft.
- Turn LEFT onto the I-664 SB access ramp

## DETOUR ROUTING INSTRUCTIONS (From I-64 EB)\*\*\*

- Take Exit 263A to US 258 (W Mercury Blvd) WB
- Continue along US 258 (W Mercury Blvd) for 0.2 mi.
- Turn LEFT onto Rte 415 (Power Plant Pkwy) SB
- Continue along Rte 415 (Power Plant Pkwy) for 1.9 mi
- Turn RIGHT onto the I-664 SB access ramp

## \*\*\*DETOURS OCCUR SIMULTANEOUSLY

## CHANGEABLE MESSAGE SIGNS\*\*\*\*

CMS 64-E1, CMS 64-O26

Page 1: ACCIDENT | RAMP TO I-664 S | CLOSED

Page 2: USE | ALTERNATE | ROUTE

CMS 64-E2, CMS 64-O25

Page 1: ACCIDENT | I-664 S CLOSED | AT EXIT 264

Page 2: FOLLOW | DETOUR

CMS 64-E5, 64-E6, 64-O23, 64-O24, LSAL-N1, LSAL-S1,

ARM-N1, MAG-S1, HRCP-W1

Page 1: ACCIDENT | I-664 S CLOSED | AT EXIT 264

Page 2: USE | ALTERNATE | ROUTE

## **I-664 NORTHBOUND**

## TRAFFIC CONTROL POSTS

Post 1N – Close ramp indicated on map

Post 2N – Close ramp indicated on map and facilitate leftturn traffic from the I-664 NB off-ramp onto Rte 415 (Power Plant Pkwv) NB

Post 3N – Facilitate left-turn traffic from Powhatan Pkwy SB onto Rte 351 (W Pembroke Ave) EB

Post 4N – Facilitate left-turn traffic from Rte 351 (W Pembroke Ave) EB onto Rte 191 (LaSalle Ave) NB

## DETOUR ROUTING INSTRUCTIONS (To I-64 EB)\*\*\*

- Take Exit 2 to Powhatan Pkwy SB
- Continue along Powhatan Pkwy for 0.1 mi.
- Turn LEFT onto Rte 351 (W Pembroke Ave) EB
- Continue along Rte 351 (W Pembroke Ave) for 1.5 mi.
- Turn LEFT onto Rte 167 (LaSalle Ave) NB
- Continue along Rte 167 (LaSalle Ave) for 0.3 mi.
- Take RIGHT exit for the I-64 EB access ramp

## DETOUR ROUTING INSTRUCTIONS (To I-64 WB)\*\*\*

- Take Exit 2 to Rte 415 (Power Plant Pkwy) NB
- Continue along Rte 415 (Power Plant Pkwy) for 2.0 mi
- Turn RIGHT onto US 258 (W Mercury Blvd) EB
- Continue along US 258 (W Mercury Blvd) for 0.2 mi.
- Take RIGHT exit and keep RIGHT onto the I-64 WB access ramp

## \*\*\* DETOURS OCCUR SIMULTANEOUSLY

## CHANGEABLE MESSAGE SIGNS\*\*\*\*

CMS 664-I6; I-664 NB at MM 2.1

Page 1: TO I-64 EAST | TURN RIGHT | POWHATAN PKWY

Page 2: TO I-64 WEST | TURN LEFT | POWER PLNT PKWY

CMS 664-I5: I-664 NB at MM 3.3

Page 1: ROAD | CLOSED | AHEAD

Page 2: FOLLOW | DETOUR

PCMS, I-664 NB, 0.9 mi. prior to Exit 4

Page 1: ACCIDENT | ROAD | CLOSED

Page 2: USE | ALT | ROUTE









I-664 SOUTHBOUND	I-664 NORTHBOUND
CHANGEABLE MESSAGE SIGNS****	CHANGEABLE MESSAGE SIGNS****
	CMS 664-I4, 664-I3, 664-I2, 664-I1
	Page 1: ACCIDENT   I-664 N CLOSED   AT EXIT 2
	Page 2: USE   ALTERNATE   ROUTE
	CMS 164-W1, 164-W2, 164-W3, R58-E1, AIRLN-W1, 264-
	W1, 264-W1A, 264-W2, 64-I1, 64-I2
	Page 1: ACCIDENT   I-664 N CLOSED   AT EXIT 2
	Page 2: USE   ALTERNATE   ROUTE
	CMS POW-N1, POW-S1, ABDN-N1, ABDN-S1, HUNT-S2,
	HUNT-S1, 23rd-N1, 34th-RP
	Page 1: ACCIDENT   I-664 N CLOSED   AT EXIT 2
	Page 2: USE   ALTERNATE   ROUTE

## **COORDINATING AGENCIES**

VDOT TOC - Hampton Roads	Virginia State Police – Division 5	City of Hampton Communications Center

Intersection	Operated By	Control Type*	Operation Type**
US 258 (W Mercury Blvd) @ Power Plant Wy	City of Hampton	Remote	TBC
US 258 (W Mercury Blvd) @ Rte 415 (Power Plant Pkwy)	City of Hampton	Remote	TBC
Rte 415 (Power Plant Pkwy) @ Power Plant Wy	City of Hampton	Remote	U
Rte 415 (Power Plant Pkwy) @ BJ's Wholesale Entrance	City of Hampton	Remote	TBC
Rte 415 (Power Plant Pkwy) @ Bass Pro Entrance	City of Hampton	Remote	TBC
Rte 415 (Power Plant Pkwy) @ Pine Chapel Rd	City of Hampton	Remote	TBC
Rte 415 (Power Plant Pkwy) @ Rte 415 (W Queen St)	City of Hampton	Remote	TBC
Power Plant Pkwy @ I-664 SB on/off-ramp	City of Hampton	Remote	TBC
Power Plant Pkwy @ I-664 NB on/off-ramp	City of Hampton	Remote	TBC
Powhatan Pkwy @ Rte 351 (W Pembroke Ave)	City of Hampton	Remote	TBC
Rte 351 (W Pembroke Ave) @ Bell St	City of Hampton	Remote	U
Rte 351 (W Pembroke Ave) @ Rte 415 (W Queen St)	City of Hampton	Remote	TBC
Rte 351 (W Pembroke Ave) @ Rte 167 (LaSalle Ave)	City of Hampton	Remote	TBC
Rte 167 (LaSalle Ave) @ Michigan Dr	City of Hampton	Remote	TBC
Rte 167 (LaSalle Ave) @ Rte 134 (N Armistead Ave)	City of Hampton	Remote	TBC

<sup>\*</sup> Control Type: Remote or On-Site

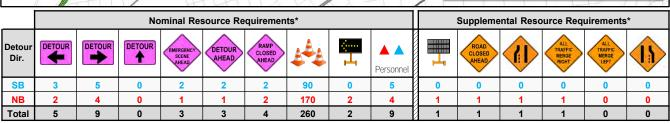








<sup>\*\*</sup> C = Coordinated; U = Uncoordinated; TBC = Time-Base Coordinated





SB Detour Direction

NB Detour Direction

SB Road/Ramp Closure

NB Road/Ramp Closure

664-16



Incident Location

Post 3N





City of Hampton
I-664
Exit 1 to Exit 2







Post 1N



## I-664 SOUTHBOUND

## TRAFFIC CONTROL POSTS

Post 1S – Close ramp indicated on map and facilitate leftturn traffic from the I-664 SB off-ramp onto Powhatan Pkwy SB

Post 2S – Facilitate left-turn traffic from Aberdeen Rd NB onto the I-664 SB access ramp

## **DETOUR ROUTING INSTRUCTIONS**

- Take Exit 2 to Powhatan Pkwy SB
- Continue along Powhatan Pkwy for 0.3 mi.
- Turn RIGHT onto Rte 351 (W Pembroke Ave) WB
- Continue along Rte 351 (W Pembroke Ave) for 1.3
  mi
- Turn RIGHT onto Aberdeen Rd NB
- Continue along Aberdeen Rd for 0.2 mi.
- Turn LEFT onto the I-664 SB access ramp

## CHANGEABLE MESSAGE SIGNS\*\*\*\*

CMS 664-O7; I-664 SB at MM 0.5

Page 1: ROAD | CLOSED | AHEAD

Page 2: FOLLOW | DETOUR

CMS 64-E1

Page 1: ACCIDENT | I-664 S CLOSED | AT EXIT 2

Page 2: DETOUR | AHEAD

CMS 64-E2, 64-E5, 64-E6, 64-O25, 64-O26, LSAL-N1,

LSAL-S1, ARM-N1, MAG-S1, HRCP-W1

Page 1: ACCIDENT | I-664 S CLOSED | AT EXIT 2

Page 2: USE | ALTERNATE | ROUTE

CMS POW-N1, POW-S1

Page 1: ACCIDENT | RAMP TO I-664 S | CLOSED

**AHEAD** 

Page 2: USE | ALTERNATE | ROUTE

## **I-664 NORTHBOUND**

# TRAFFIC CONTROL POSTS

Post 1N - Close ramp indicated on map

Post 2N – Facilitate left-turn traffic from Aberdeen Rd SB onto Rte 351 (W Pembroke Ave) EB

Post 3N – Facilitate left-turn traffic from Rte 351 (W Pembroke Ave) EB onto Powhatan Pkwy NB

## **DETOUR ROUTING INSTRUCTIONS**

- Take Exit 3 to Aberdeen Rd SB
- Continue along Aberdeen Rd for 0.1 mi.
- Turn LEFT onto Rte 351 (W Pembroke Ave) EB
- Continue along Rte 351 (W Pembroke Ave) for 1.3 mi.
- Turn LEFT onto Powhatan Pkwy NB
- Continue along Powhatan Pkwy for 0.1 mi.
- Turn RIGHT onto the I-664 NB access ramp

## CHANGEABLE MESSAGE SIGNS\*\*\*\*

CMS 664-I5; I-664 NB at MM 3.3

Page 1: ROAD | CLOSED | AHEAD

Page 2: FOLLOW | DETOUR

PCMS I-664 NB 1.75 mi. prior to Exit 3

Page 1: ROAD | CLOSED | AHEAD

Page 2: FOLLOW | DETOUR

CMS MBT-? at MM 6.5, CMS MBT-5055, 664-I4, 664-I3,

664-12, 664-11

Page 1: ACCIDENT | ROAD CLOSED | AT EXIT 3

Page 2: USE | ALTERNATE | ROUTE

CMS ABDN-N1, ABDN-S1

Page 1: RAMP TO | I-664 NORTH | CLOSED AHEAD

Page 2: USE | ALTERNATE | ROUTE

CMS HUNT-S2, HUNT-S1, 23rd-N1, 34th-RP

Page 1: ACCIDENT | I-664 N CLOSED | AT EXIT 3

Page 2: USE | ALTERNATE | ROUTE

CMS 164-W1, 164-W2, 164-W3, R58-E1, AIRLN-W1, 264-

W1, 264-W1A, 264-W2, 64-I1, 64-I2

Page 1: ACCIDENT | I-664 N CLOSED | AT EXIT 3

Page 2: USE | ALTERNATE | ROUTE

VDOT TOC - Hampton Roads	Virginia State Police – Division 5	City of Hampton Communications
		Center









Intersection	Operated By	Control Type*	Operation Type**
Aberdeen Rd @ I-664 NB on/off-ramp	City of Hampton	Remote	TBC
Aberdeen Rd @ I-664 SB on/off-ramp	City of Hampton	Remote	TBC
Aberdeen Rd @ Rte 351 (W Pembroke Ave)	City of Hampton	Remote	TBC
Rte 351 (W Pembroke Ave) @ Old Aberdeen Rd	City of Hampton	Remote	TBC
Rte 351 (W Pembroke Ave) @ G St	City of Hampton	Remote	TBC
Rte 351 (W Pembroke Ave) @ Powhatan Pkwy	City of Hampton	Remote	TBC
Rte 415 (Power Plant Pkwy) @ I-664 SB on/off-ramp	City of Hampton	Remote	TBC
Powhatan Pkwy @ I-664 NB on/off-ramp	City of Hampton	Remote	TBC

<sup>\*</sup> Control Type: Remote or On-Site

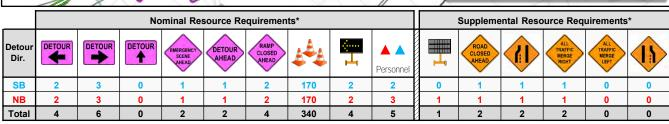








<sup>\*\*</sup> C = Coordinated; U = Uncoordinated; TBC = Time-Base Coordinated





SB Detour Direction NB Detour Direction

SB Road/Ramp Closure

NB Road/Ramp Closure

SB Traf. Ctrl. Personnel NB Traf. Ctrl. Personnel

Incident Location



CMS



167

City of Hampton **I-664** Exit 2 to Exit 3









## **I-664 SOUTHBOUND**

#### TRAFFIC CONTROL POSTS

Post 1S – Close ramp indicated on map and facilitate leftturn traffic from the I-664 SB off-ramp onto Aberdeen Rd SB

Post 2S – Facilitate left-turn traffic from Roanoke Ave NB onto the I-664 SB access ramp

#### **DETOUR ROUTING INSTRUCTIONS**

- Take Exit 3 to Aberdeen Rd SB
- Continue along Aberdeen Rd for 0.2 mi.
- Turn RIGHT onto Rte 351 (W Pembroke Ave) WB
- Continue along W Pembroke Ave for 1.0 mi.
- Turn RIGHT on Roanoke Ave NB
- · Continue along Roanoke Ave for 450 ft.
- Turn LEFT onto the I-664 SB access ramp

## CHANGEABLE MESSAGE SIGNS\*\*\*\*

CMS 664-O6; I-664 SB at MM 2.1

Page 1: DETOUR | USE | EXIT 3
Page 2: KEEP | LEFT | ON RAMP

CMS 664-O7; I-664 SB at MM 0.5

Page 1: ROAD | CLOSED | AHEAD

Page 2: FOLLOW | DETOUR

CMS 64-E1, 64-E2, 64-E5, 64-E6, 64-O25, 64-O26, LSAL-

N1, LSAL-S1, ARM-N1, MAG-S1, HRCP-W1

Page 1: ACCIDENT | I-664 S CLOSED | AT EXIT 3

Page 2: USE | ALTERNATE | ROUTE

CMS ABDN-N1, ABDN-S1

Page 1: ACCIDENT | RAMP TO I-664 S | CLOSED

Page 2: USE | ALTERNATE | ROUTE

### I-664 NORTHBOUND

## TRAFFIC CONTROL POSTS

Post 1N – Close ramp indicated on map

Post 2N – Facilitate left-turn traffic from Roanoke Ave SB onto Rte 351 (W Pembroke Ave) EB

Post 3N – Facilitate left-turn traffic from Rte 351 (W Pembroke Ave) EB onto Aberdeen Rd NB

#### **DETOUR ROUTING INSTRUCTIONS**

- Take Exit 4 to Roanoke Ave SB
- Take immediate LEFT onto Rte 351 (W Pembroke Ave) EB
- Continue along W Pembroke Ave for 0.8 mi.
- Turn LEFT onto Aberdeen Ave NB
- Continue along Aberdeen Ave for 500 ft.
- Turn RIGHT onto the I-664 NB access ramp

## CHANGEABLE MESSAGE SIGNS\*\*\*\*

CMS MBT-? at MM 6.5

Page 1: ROAD | CLOSED | AHEAD

Page 2: FOLLOW | DETOUR

CMS MBT-5055, 664-I4, 664-I3, 664-I2, 664-I1

Page 1: ACCIDENT | ROAD CLOSED | AT EXIT 4

Page 2: USE | ALTERNATE | ROUTE

CMS HUNT-S2, HUNT-S1, 23rd-N1, 34th-RP

Page 1: ACCIDENT | I-664 N CLOSED | AT EXIT 4

Page 2: USE | ALTERNATE | ROUTE

CMS 164-W1, 164-W2, 164-W3, R58-E1, AIRLN-W1, 264-

W1, 264-W1A, 264-W2, 64-I1, 64-I2

Page 1: ACCIDENT | I-664 N CLOSED | AT EXIT 4

Page 2: USE | ALTERNATE | ROUTE

## **COORDINATING AGENCIES**

VDOT TOC - Hampton Roads	James City County Emergency Communications	City of Hampton Communications Center
Virginia State Police – Division 5		

Intersection	Operated By	Control Type*	Operation Type**
I-664 NB off-ramp @ Roanoke Ave	City of Newport News	Remote	С
Rte 351 (39th Ave) @ Roanoke Ave	City of Newport News	Remote	С
Rte 351 (39th Ave) @ Chestnut Ave	City of Newport News	Remote	С
Rte 351 (39th Ave) @ Aberdeen Rd	City of Hampton	Remote	TBC
Aberdeen Rd @ I-664 NB on/off-ramp	City of Hampton	Remote	TBC
Aberdeen Rd @ I-664 SB on/off-ramp	City of Hampton	Remote	TBC

<sup>\*</sup> Control Type: Remote or On-Site

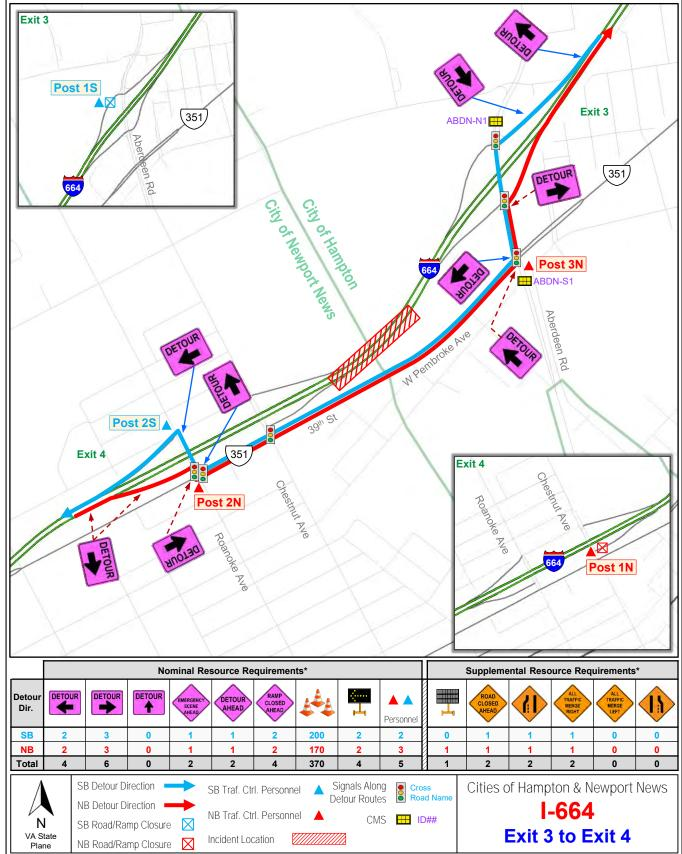
<sup>\*\*</sup> C = Coordinated; U = Uncoordinated; TBC = Time-Base Coordinated







Sheet 2 of 2









# I-664 SOUTHBOUND

## **I-664 NORTHBOUND**

## TRAFFIC CONTROL POSTS

## Post 1S – Close ramp indicated on map

Post 2S - Close ramp indicated on map

Post 3S - Close ramp indicated on map

Post 4S - Close ramp indicated on map

Post 5S - Close ramp indicated on map

## **DETOUR ROUTING INSTRUCTIONS**

- All I-664 SB traffic prior to MMMBT will be diverted to HRBT
- Motorists whose destination is before Exit 7 will be allowed to continue to their destination

## CHANGEABLE MESSAGE SIGNS\*\*\*\*

CMS 664-05

Page 1: ROAD | CLOSED | AHEAD Page 2: ALL TRAFFIC | MUST EXIT

CMS 664-06

Page 1: ROAD | CLOSED | AT EXIT 5
Page 2: LOCAL | TRAFFIC | ONLY

CMS 664-07

Page 1: ACCIDENT | I-664 MMMBT | CLOSED

Page 2: LOCAL | TRAFFIC | ONLY CMS 64-E1, 64-E2, 64-E5, 64-E6

Page 1: ACCIDENT | I-664 MMMBT | CLOSED Page 2: ALTERNATE | ROUTE | I-64 HRBT

CMS 64-O25, 64-O26, LSAL-N1, LSAL-S1, ARM-N1, MAG-S1, HRCP-W1, HUNT-S2, HUNT-S1, 23rd-N1, 34th-RP,

R17-S4

Page 1: ACCIDENT | I-664 MMMBT | CLOSED

Page 2: USE | ALTERNATE | ROUTE

## TRAFFIC CONTROL POSTS

Post 1N – Close ramp indicated on map

Post 2N – Close ramp indicated on map

Post 3N - Close ramp indicated on map

Post 4N - Close ramp indicated on map

#### **DETOUR ROUTING INSTRUCTIONS**

- All I-664 NB traffic on the south side of MMMBT will be diverted to HRBT
- Motorists whose destination is before Exit 8 will be allowed to continue to their destination

## CHANGEABLE MESSAGE SIGNS\*\*\*\*

CMS 664-I4; I-664 NB at MM 12.9

Page 1: ACCIDENT | I-664 MMMBT | CLOSED

Page 2: LOCAL | TRAFFIC | ONLY

CMS 664-I3, 664-I2, 664-I1

Page 1: ACCIDENT | I-664 MMMBT | CLOSED

Page 2: USE | ALTERNATE | ROUTE

CMS 164-W1, 164-W2, 164-W3, R58-E1, AIRLN-W1, 264-

W1, 264-W1A, 264-W2, 64-I1, 64-I2, 168BY-N1
Page 1: ACCIDENT | I-664 MMMBT | CLOSED
Page 2: ALTERNATE | ROUTE | I-64 HRBT

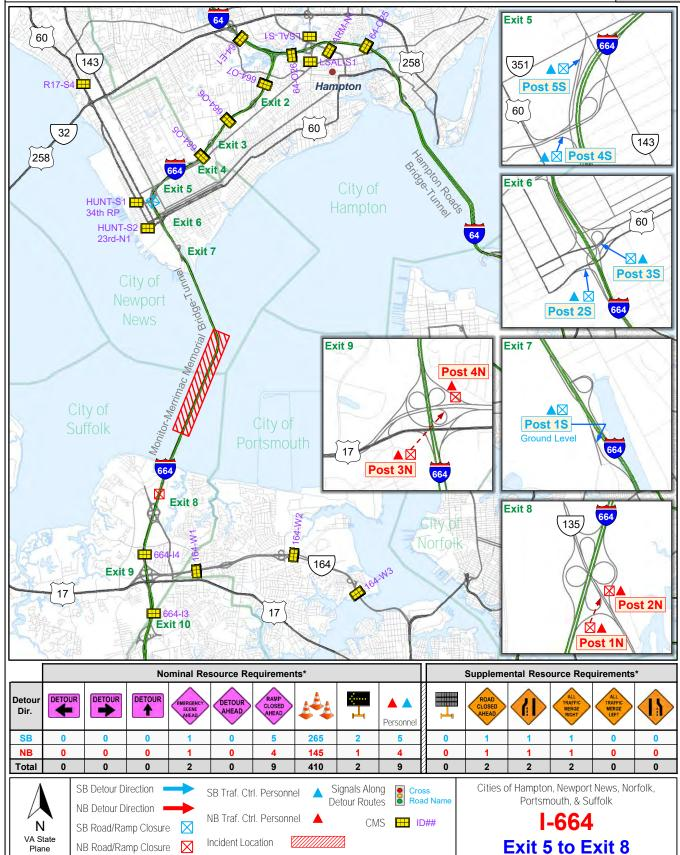
VDOT TOO III I D	City of Newport News Communications	0.7 10 10 11 100
VDOT TOC - Hampton Roads	Division (PD)  City of Suffolk ECC	
Virginia State Police Division 5	City of Norfolk Emergency	City of Hampton Communications
Virginia State Police – Division 5	Communications	Center
Portsmouth ECC		







Sheet 2 of 2









I-95 SOUTHBOUND	I-95 NORTHBOUND
TRAFFIC CONTROL POSTS	TRAFFIC CONTROL POSTS
NONE	Post 1N – Close ramp indicated on map Post 2N – Close ramp indicated on map
DETOUR ROUTING INSTRUCTIONS  NONE	<ul> <li>DETOUR ROUTING INSTRUCTIONS</li> <li>Take Exit 67A to merge onto Rte 895 (Pocahontas Pkwy)</li> <li>Continue along Rte 895 (Pocahontas Pkwy) for 8.0 mi.</li> <li>Keep LEFT to merge onto I-295 NB</li> <li>Continue along I-295 NB for 18.0 mi.</li> <li>Take LEFT exit 43A to merge onto I-95 NB</li> </ul>
CHANGEABLE MESSAGE SIGNS**** NONE	CHANGEABLE MESSAGE SIGNS****  PCMS I-95 NB 1.0 mi. prior to Exit 67  Page 1: ROAD   CLOSED   AHEAD  Page 2: FOLLOW   DETOUR  CMS I-95 NB MM 66.1  Page 1: DETOUR   USE   EXIT 67 A  CMS I-95 NB MM 59.3  Page 1: ACCIDENT   ROAD CLOSED   AT EXIT 67  Page 2: USE   ALTERNATE   ROUTE  CMS I-95 NB MM 46.1, I-95 NB MM 41.9  Page 1: ACCIDENT   I-95 N CLOSED   AT EXIT 67  Page 2: USE   ALTERNATE   ROUTE

VDOT TOC – Richmond	Virginia State Police – Division 1	Henrico County Police Division
Chesterfield County ECC	City of Richmond Department of	
	Emergency Communications	



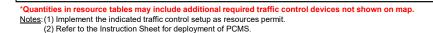




**Detour Routes** 

CMS

**Ⅲ** ID##



NB Traf. Ctrl. Personnel

Incident Location

NB Detour Direction

SB Road/Ramp Closure

NB Road/Ramp Closure

Ν

VA State

Plane



**I-95** 

Exit 67 to Exit 74





Sheet 1 of 2

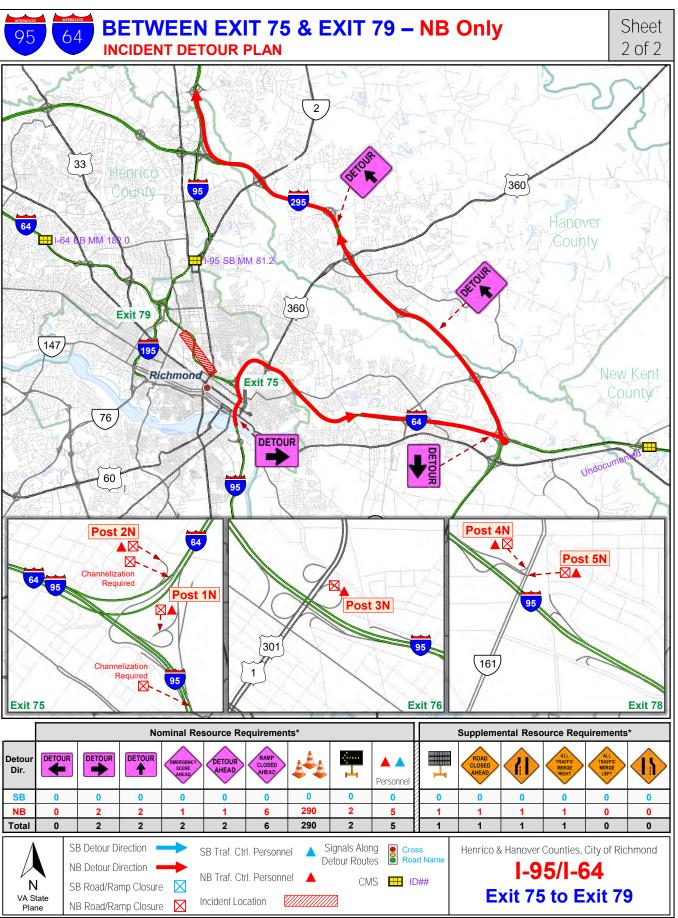
I-95 SOUTHBOUND	I-95 NORTHBOUND
TRAFFIC CONTROL POSTS	TRAFFIC CONTROL POSTS
NONE	Post 1N – Close ramp indicated on map Post 2N – Close ramp indicated on map Post 3N – Close ramp indicated on map Post 4N – Close ramp indicated on map Post 5N – Close ramp indicated on map
DETOUR ROUTING INSTRUCTIONS NONE	<ul> <li>DETOUR ROUTING INSTRUCTIONS</li> <li>Take Exit 75 to I-64 EB</li> <li>Continue along I-64 EB for 9.3 mi.</li> <li>Take Exit 200 to I-295 NB</li> <li>Continue along I-295 NB for 14.5 mi.</li> <li>Take Exit 43 to I-95 NB</li> </ul>
CHANGEABLE MESSAGE SIGNS**** NONE	CHANGEABLE MESSAGE SIGNS****  PCMS; I-95 NB, 0.5 mi. prior to Exit 74A  Page 1: ROAD   CLOSED   AHEAD  Page 2: FOLLOW   DETOUR  PCMS; Rte 195 EB at S 10 <sup>th</sup> St  Page 1: I-95 N  CLOSED   AHEAD  Page 2: FOLLOW   DETOUR  PCMS; I-95 NB, 2.2 mi. prior to Exit 74A  Page 1: ACCIDENT   ROAD   CLOSED  Page 2: DETOUR   AHEAD  CMS I-95 NB MM 66.1, I-95 NB MM 59.3  Page 1: ACCIDENT   ROAD CLOSED   AT EXIT 75  Page 2: USE   ALTERNATE   ROUTE  CMS I-95 NB MM 46.1, I-95 NB MM 49.1  Page 1: ACCIDENT   I-95 N CLOSED   AT EXIT 75  Page 2: USE   ALTERNATE   ROUTE  CMS; I-64 WB MM 207  Page 1: ACCIDENT   I-64 W CLOSED   AT EXIT 190  Page 2: ALT RTE   USE   I-295 S

VDOT TOC – Richmond	Virginia State Police – Division 1	Henrico County Police Division
City of Richmond Department of	Hanover County Communications	
Emergency Communications	Center	















## **I-95 SOUTHBOUND**

## I-95 NORTHBOUND

### TRAFFIC CONTROL POSTS

## Post 1S - Close ramp indicated on map

Post 2S - Close ramp indicated on map

Post 3S – Facilitate left-turn traffic from Rte 656 (Sliding Hill Rd) WB onto US 1 (Brook Rd) SB

### **DETOUR ROUTING INSTRUCTIONS**

- Take Exit 86 to Rte 656 (Sliding Hill Rd) WB
- Continue along Rte 656 (Sliding Hill Rd) for 0.4 mi.
- Turn LEFT onto US 1 (Brook Rd) SB
- Continue along US 1 (Brook Rd) for 2.0 mi.
- Take RIGHT exit for I-295 SB
- Continue along I-295 for 0.4 mi.
- Take RIGHT exit for the I-95 SB access ramp

## **CHANGEABLE MESSAGE SIGNS\*\*\*\***

CMS I-95 SB MM 88.4

Page 1: ACCIDENT | ROAD CLOSED | AT EXIT 84

Page 2: FOLLOW | DETOUR

CMS I-95 SB MM 94.4

Page 1: ACCIDENT | ROAD CLOSED | AT EXIT 84

Page 2: USE | ALTERNATE | ROUTE

PCMS; I-295 SB 2.0 mi. prior to Exit 43 D-C-B-A

Page 1: ACCIDENT | I-95 N | CLOSED Page 2: DETOUR | USE | US 1 N

## TRAFFIC CONTROL POSTS

Post 1N - Close ramp indicated on map

## **DETOUR ROUTING INSTRUCTIONS**

- Take Exit 84 to I-295 NB
- Continue along I-295 for 0.4 mi.
- Take RIGHT exit for US 1 (Brook Rd) NB
- Continue along US 1 (Brook Rd) for 1.7 mi.
- Turn RIGHT onto Rte 656 (Sliding Hill Rd) EB
- Continue along Rte 656 (Sliding Hill Rd) for 0.6 mi.
- Take RIGHT exit for the I-95 NB access ramp

## CHANGEABLE MESSAGE SIGNS\*\*\*\*

PCMS; I-95 NB,1.0 mi. prior to Exit 84

Page 1: ROAD | CLOSED | AHEAD

Page 2: FOLLOW | DETOUR

PCMS; I-95 NB,1.5 mi. prior to Exit 83

Page 1: ACCIDENT | ROAD | CLOSED

Page 2: USE | ALT | ROUTE

PCMS; I-95 NB, 1.0 mi. prior to Exit 79

Page 1: ACCIDENT | ROAD | CLOSED

Page 2: USE | ALT | ROUTE

CMS I-95 NB MM 59.3

Page 1: ACCIDENT | ROAD CLOSED | AT EXIT 84

Page 2: USE | ALTERNATE | ROUTE

PCMS; I-295 SB 1.0 mi. prior to Exit 43 D-C-B-A

Page 1: ACCIDENT | I-95 N | CLOSED

Page 2: DETOUR | USE | US 1 N

PCMS; I-295 NB 1.0 mi. prior to Exit 43A

Page 1: I-95 N | CLOSED | AHEAD

Page 2: FOLLOW | DETOUR

PCMS; I-295 NB 1.0 mi. prior to Exit 41

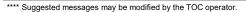
Page 1: ACCIDENT | I-95 N | CLOSED

Page 2: DETOUR | USE | US 1 N











Sheet 2 of 3

## **COORDINATING AGENCIES**

VDOT TOC – Richmond	Hanover County Communications Center	
Virginia State Police – Division 1		
Henrico County Police Division		

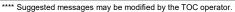
Intersection	Operated By	Control Type*	Operation Type**
US 1 (Brook Rd) @ Virginia Center Pkwy	VDOT	Remote	С
US 1 (Brook Rd) @ Technology Park Dr	VDOT	Remote	С
US 1 (Brook Rd) @ Jeb Stuart Pkwy	VDOT	Remote	С
US 1 (Brook Rd) @ Virginia Center Commons	VDOT	Remote	С
US 1 (Brook Rd) @ Magnolia Ridge Rd	VDOT	Remote	С
US 1 (Brook Rd) @ King Acres Rd	VDOT	Remote	С
US 1 (Brook Rd) @ Rte 656 (Sliding Hill Rd)	VDOT	Remote	С

<sup>\*</sup> Control Type: Remote or On-Site









<sup>\*\*</sup> C = Coordinated; U = Uncoordinated; TBC = Time-Base Coordinated

CMS

**Ⅲ** ID##





Exit 84 to Exit 86



NB Traf. Ctrl. Personnel

Incident Location

SB Road/Ramp Closure

NB Road/Ramp Closure

Ν

VA State

Plane

Sheet 1 of 3

## **I-95 SOUTHBOUND**

## TRAFFIC CONTROL POSTS

Posts 1S-7S – Close ramp indicated on map

INCIDENT DETOUR PLAN

Post 8S – Facilitate left-turn traffic from Rte 30 (Kings Dominion Blvd) WB onto US 1 (Washington Hwy)

Post 9S – Direct traffic at intersection with flashing beacons Posts 10S & 11S – Close left-turn lane on US 1 S at indicated intersection

Post 12S – Facilitate left-turn traffic from US 1 (Washington Hwy) SB onto Rte 656 (Sliding Hill Rd) EB

## **DETOUR ROUTING INSTRUCTIONS**

- Take Exit 98 to Rte 30 (Kings Dominion Blvd) WB
- Continue along Rte 30 (Kings Dominion Blvd) for 0.6 mi.
- Turn LEFT onto US 1 (Washington Hwy) SB
- Continue along US 1 (Washington Hwy) for 11.2 mi.
- Turn LEFT onto Rte 656 (Sliding Hill Rd) EB
- Continue along Rte 656 (Sliding Hill Rd) for 0.4 mi.
- Take RIGHT exit for the I-95 SB access ramp

## **CHANGEABLE MESSAGE SIGNS\*\*\*\***

PCMS; I-95 SB,1.0 mi. prior to Exit 98

Page 1: ROAD | CLOSED | AHEAD

Page 2: FOLLOW | DETOUR

PCMS; I-95 SB, 4.0 mi. prior to Exit 98

Page 1: ACCIDENT | ROAD | CLOSED

Page 2: DETOUR | AHEAD

PCMS; I-95 SB, 2.0 mi. prior to Exit 104

Page 1: ACCIDENT | ROAD | CLOSED

Page 2: DETOUR | AT EX 98

PCMS; I-95 SB, 5.0 mi. prior to Exit 110

Page 1: ROAD | CLOSED | AT EX 98

Page 2: ALT | ROUTE | US 1 S

## **I-95 NORTHBOUND**

TRAFFIC CONTROL POSTS

Posts 1N & 2N – Close ramp indicated on map Post 3N – Facilitate left-turn traffic from Rte 30 (Kings

Dominion Blvd) EB onto the I-95 NB access

Post 4N – Direct traffic at intersection with flashing beacons

## **DETOUR ROUTING INSTRUCTIONS**

- Take Exit 86 to Rte 656 (Sliding Hill Rd) WB
- Continue along Rte 656 (Sliding Hill Rd) for 0.6 mi.
- · Turn RIGHT onto US 1 (Washington Hwy) NB
- Continue along US 1 (Washington Hwy) for 11.2 mi.
- Turn RIGHT onto Rte 30 (Kings Dominion Blvd) EB
- Continue along Rte 30 (Kings Dominion Blvd) for 0.8 mi.
- Turn LEFT onto the I-95 NB access ramp

#### CHANGEABLE MESSAGE SIGNS\*\*\*\*

PCMS; I-95 NB, 1.0 mi. prior to Exit 86

Page 1: ROAD | CLOSED | AHEAD

Page 2: FOLLOW | DETOUR

PCMS; Ramp from I-295 NB to I-95 NB, 1.0 mi. prior to I-95

Exit 86

Page 1: ROAD | CLOSED | AHEAD

Page 2: FOLLOW | DETOUR

PCMS; I-95 NB,1.5 mi. prior to Exit 83

Page 1: ACCIDENT | ROAD | CLOSED

Page 2: ALT | ROUTE | US 1 N

CMS I-95 NB MM 59.3

Page 1: ACCIDENT | ROAD CLOSED | AT EXIT 86

Page 2: USE | ALTERNATE | ROUTE

PCMS; I-295 SB 1.0 mi. prior to Exit 43 D-C-B-A

Page 1: ACCIDENT | I-95 N | CLOSED

Page 2: ALT | ROUTE | US 1 N

PCMS; I-295 NB 1.0 mi. prior to Exit 43A

Page 1: ACCIDENT | I-95 N | CLOSED

Page 2: ALT | ROUTE | US 1 N

VDOT TOC – Richmond	VDOT PSTOC – Northern Virginia	
Virginia State Police – Division 1	Hanover County Communications Center	









Sheet 2 of 3

Intersection	Operated By	Control Type*	Operation Type**
Rte 656 (Sliding Hill Rd) @ Rte 782 (Lakeridge Pkwy)	VDOT	Remote	С
US 1 (Washington Hwy) @ Rte 656 (Sliding Hill Rd)	VDOT	Remote	С
US 1 (Washington Hwy) @ Rte 802 (Lewistown Rd)	VDOT	Remote	С
US 1 (Washington Hwy) @ Rte 657 (Ashcake Rd)	VDOT	Remote	С
US 1 (Washington Hwy) @ Arbor Oak Dr	VDOT	Remote	С
US 1 (Washington Hwy) @ Junction Dr	VDOT	Remote	С
US 1 (Washington Hwy) @ Rte 54 (England St)	VDOT	Remote	С

<sup>\*</sup> Control Type: Remote or On-Site

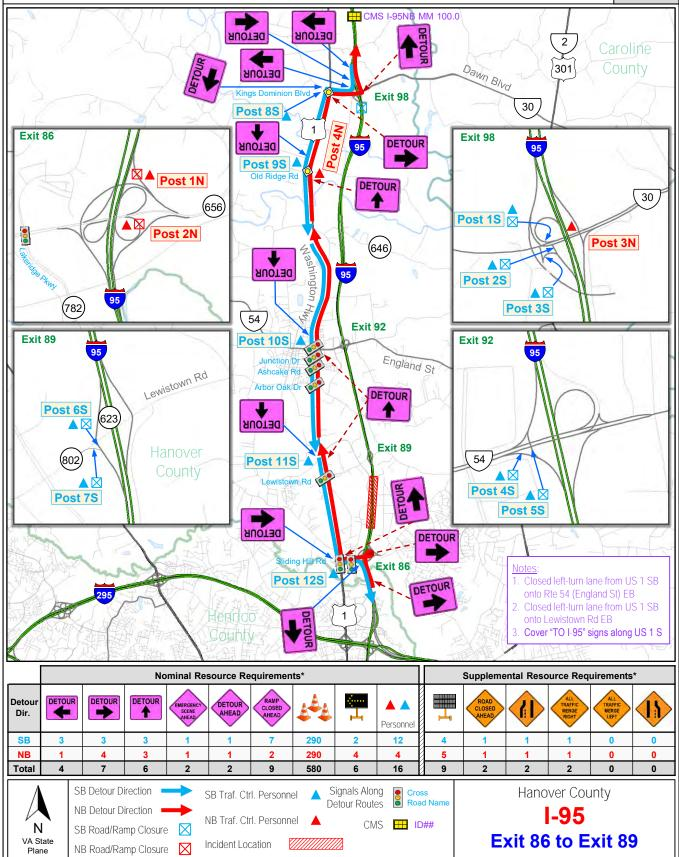






<sup>\*\*</sup> C = Coordinated; U = Uncoordinated; TBC = Time-Base Coordinated

Sheet 3 of 3









## **I-95 SOUTHBOUND**

### TRAFFIC CONTROL POSTS

Post 1S – Close ramp indicated on map

Post 2S – Facilitate left-turn traffic from Rte 802 (Lewistown Rd) WB onto US 1 (Washington Hwy) SB

Post 3S – Facilitate left-turn traffic from US 1 (Washington Hwy) SB onto to Rte 656 (Sliding Hill Rd) EB

## **DETOUR ROUTING INSTRUCTIONS**

- Take Exit 89 to Rte 802 (Lewistown Rd) WB
- Continue along Rte 802 (Lewistown Rd) for 1.1 mi.
- Turn LEFT onto US 1 (Washington Hwy) SB
- Continue along US 1 (Washington Hwy) for 1.9 mi.
- Turn LEFT onto Rte 656 (Sliding Hill Rd) EB
- Continue along Rte 656 (Sliding Hill Rd) for 0.4 mi.
- Take RIGHT exit for the I-95 SB access ramp

### CHANGEABLE MESSAGE SIGNS\*\*\*\*

PCMS; I-95 SB,1.0 mi. prior to Exit 89 Page 1: ROAD | CLOSED | AHEAD Page 2: FOLLOW | DETOUR

CMS I-95 SB MM 94.4

Page 1: ACCIDENT | ROAD CLOSED | AT EXIT 89 Page 2: ALT ROUTE | USE RTE 54 W | TO US 1 S

PCMS; I-95 SB,2.0 mi. prior to Exit 104
Page 1: ACCIDENT | ROAD | CLOSED

Page 2: DETOUR | AT EX 89

PCMS; I-95 SB,5.0 mi. prior to Exit 110
Page 1: ROAD | CLOSED | AT EX 89
Page 2: ALT | ROUTE | US 1 S

## **I-95 NORTHBOUND**

Post 1N – Close ramp indicated on map

TRAFFIC CONTROL POSTS

Post 2N - Close ramp indicated on map

Post 3N – Facilitate left-turn traffic from Rte 802 (Lewistown Rd) EB onto the I-95 NB access ramp

#### **DETOUR ROUTING INSTRUCTIONS**

- Take Exit 86 to Rte 656 (Sliding Hill Rd) WB
- Continue along Rte 656 (Sliding Hill Rd) for 0.6 mi.
- Turn RIGHT onto US 1 (Washington Hwy) NB
- Continue along US 1 (Washington Hwy) for 1.9 mi.
- Turn RIGHT onto Rte 802 (Lewistown Rd) EB
- Continue along Rte 802 (Lewistown Rd) for 1.2 mi.
- Turn LEFT onto the I-95 NB access ramp

### CHANGEABLE MESSAGE SIGNS\*\*\*\*

PCMS; I-95 NB,1.0 mi. prior to Exit 86 Page 1: ROAD | CLOSED | AHEAD

Page 2: FOLLOW | DETOUR

PCMS; I-295 NB Ramp to I-95 NB, 1.0 mi. prior to I-95 Exit

86

Page 1: ROAD | CLOSED | AHEAD

Page 2: FOLLOW | DETOUR

PCMS; I-95 NB,1.5 mi. prior to Exit 83
Page 1: ACCIDENT | ROAD | CLOSED

Page 2: ALT | ROUTE | US 1 N

CMS I-95 NB MM 59.3

Page 1: ACCIDENT | ROAD CLOSED | AT EXIT 86

Page 2: USE | ALTERNATE | ROUTE

PCMS; I-295 SB 1.0 mi. prior to Exit 43 D-C-B-A

Page 1: ACCIDENT | I-95 N | CLOSED

Page 2: ALT | ROUTE | US 1 N

PCMS; I-295 NB 1.0 mi. prior to Exit 43A

Page 1: ACCIDENT | I-95 N | CLOSED

Page 2: ALT | ROUTE | US 1 N

## COORDINATING AGENCIES

VDOT TOC – Richmond	VDOT PSTOC – Northern Virginia	
Virginia State Police – Division 1	Hanover County Communications	
	Center	

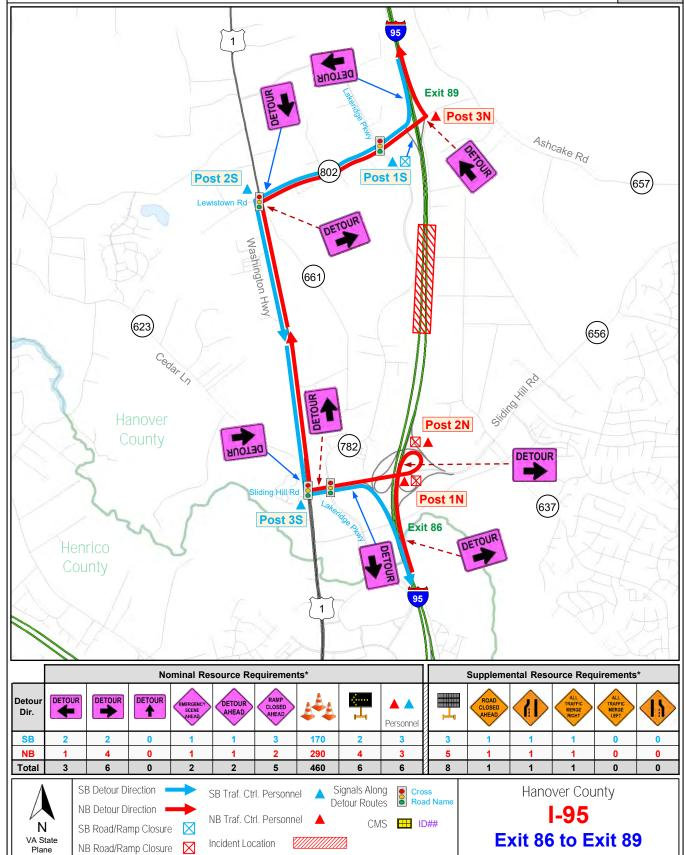
## SIGNALS ALONG DETOUR ROUTES

Intersection	Operated By	Control Type*	Operation Type**
Rte 656 (Sliding Hill Rd) @ Rte 782 (Lakeridge Pkwy)	VDOT	Remote	С
US 1 (Washington Hwy) @ Rte 656 (Sliding Hill Rd)	VDOT	Remote	С
US 1 (Washington Hwy) @ Rte 802 (Lewistown Rd)	VDOT	Remote	С
Rte 802 (Lewistown Rd) @ Rte 782 (Lakeridge Pkwy)	VDOT	Remote	С















Sheet 1 of 3

# **I-95 SOUTHBOUND**

# TRAFFIC CONTROL POSTS

Posts 1S-5S – Close ramp indicated on map

Post 6S – Facilitate left-turn traffic from Rte 30 (Kings Dominion Blvd) WB onto US 1 (Washington Hwy)

Post 7S – Direct traffic at intersection with flashing beacons Posts 8S & 9S – Close left-turn lane on US 1 S at indicated intersection

Post 10S – Facilitate left-turn traffic from US 1 (Washington Hwy) SB onto Rte 656 (Sliding Hill Rd) EB

# **DETOUR ROUTING INSTRUCTIONS**

- Take Exit 98 to Rte 30 (Kings Dominion Blvd) WB
- Continue along Rte 30 (Kings Dominion Blvd) for 0.6 mi.
- Turn LEFT onto US 1 (Washington Hwy) SB
- Continue along US 1 (Washington Hwy) for 11.2 mi.
- Turn LEFT onto Rte 656 (Sliding Hill Rd) EB
- Continue along Rte 656 (Sliding Hill Rd) for 0.4 mi.
- Take RIGHT exit for the I-95 SB access ramp

# CHANGEABLE MESSAGE SIGNS\*\*\*\*

PCMS; I-95 SB,1.0 mi. prior to Exit 98 Page 1: ROAD | CLOSED | AHEAD

Page 2: FOLLOW | DETOUR

PCMS; I-95 SB,4.0 mi. prior to Exit 98

Page 1: ACCIDENT | ROAD | CLOSED

Page 2: DETOUR | AHEAD

PCMS; I-95 SB,2.0 mi. prior to Exit 104

Page 1: ACCIDENT | ROAD | CLOSED

Page 2: DETOUR | AT EX 98

PCMS; I-95 SB,5.0 mi. prior to Exit 110

Page 1: ROAD | CLOSED | AT EX 98

Page 2: ALT | ROUTE | US 1 S

# **I-95 NORTHBOUND**

#### TRAFFIC CONTROL POSTS

Posts 1N & 2N - Close ramp indicated on map

Post 3N – Facilitate left-turn traffic from Rte 30 (Kings Dominion Blvd) EB onto the I-95 NB access ramp

Post 4N – Direct traffic at intersection with flashing beacons

Post 5N - Close ramp indicated on map

# **DETOUR ROUTING INSTRUCTIONS**

- Take Exit 86 to Rte 656 (Sliding Hill Rd) WB
- Continue along Rte 656 (Sliding Hill Rd) for 0.6 mi.
- · Turn RIGHT onto US 1 (Washington Hwy) NB
- Continue along US 1 (Washington Hwy) for 11.2 mi.
- Turn RIGHT onto Rte 30 (Kings Dominion Blvd) EB
- Continue along Rte 30 (Kings Dominion Blvd) for 0.8 mi.
- Turn LEFT onto the I-95 NB access ramp

#### CHANGEABLE MESSAGE SIGNS\*\*\*\*

PCMS; I-95 NB, 1.0 mi. prior to Exit 86

Page 1: ROAD | CLOSED | AHEAD

Page 2: FOLLOW | DETOUR

PCMS; Ramp from I-295 NB to I-95 NB, 1.0 mi. prior to I-95

Exit 86

Page 1: ROAD | CLOSED | AHEAD

Page 2: FOLLOW | DETOUR

PCMS; I-95 NB,1.5 mi. prior to Exit 83

Page 1: ACCIDENT | ROAD | CLOSED

Page 2: ALT | ROUTE | US 1 N

CMS I-95 NB MM 59.3

Page 1: ACCIDENT | ROAD CLOSED | AT EXIT 86

Page 2: USE | ALTERNATE | ROUTE

PCMS; I-295 SB 1.0 mi. prior to Exit 43 D-C-B-A

Page 1: ACCIDENT | I-95 N | CLOSED

Page 2: ALT | ROUTE | US 1 N

PCMS; I-295 NB 1.0 mi. prior to Exit 43A

Page 1: ACCIDENT | I-95 N | CLOSED

Page 2: ALT | ROUTE | US 1 N

# COORDINATING AGENCIES

	VDOT TOC – Richmond	VDOT PSTOC – Northern Virginia	
	Virginia State Police – Division 1	Hanover County Communications Center	
l			









Intersection	Operated By	Control Type*	Operation Type**
Rte 656 (Sliding Hill Rd) @ Rte 782 (Lakeridge Pkwy)	VDOT	Remote	С
US 1 (Washington Hwy) @ Rte 656 (Sliding Hill Rd)	VDOT	Remote	С
US 1 (Washington Hwy) @ Rte 802 (Lewistown Rd)	VDOT	Remote	С
US 1 (Washington Hwy) @ Rte 657 (Ashcake Rd)	VDOT	Remote	С
US 1 (Washington Hwy) @ Arbor Oak Dr	VDOT	Remote	С
US 1 (Washington Hwy) @ Junction Dr	VDOT	Remote	С
US 1 (Washington Hwy) @ Rte 54 (England St)	VDOT	Remote	С

<sup>\*</sup> Control Type: Remote or On-Site



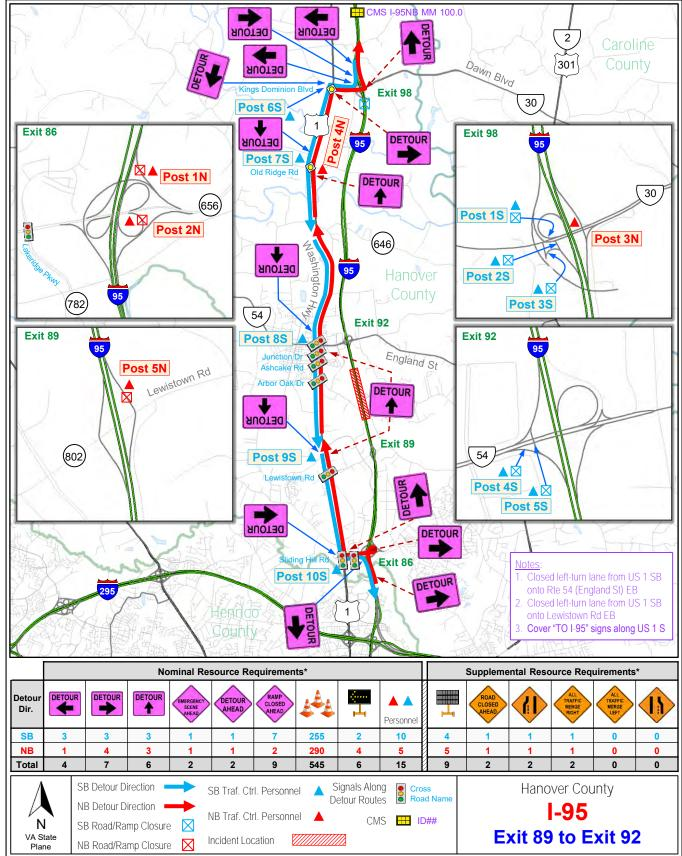






<sup>\*\*</sup> C = Coordinated; U = Uncoordinated; TBC = Time-Base Coordinated

Sheet 3 of 3









Sheet 1 of 3

# **I-95 SOUTHBOUND**

# TRAFFIC CONTROL POSTS

Post 1S - Close ramp indicated on map

Post 2S - Close ramp indicated on map

Post 3S – Facilitate left-turn traffic from Rte 54 (E Patrick Henry Rd) WB onto US 1 (Washington Hwy) SB

Post 4S – Facilitate left-turn traffic from US 1 (Washington Hwy) SB onto Rte 802 (Lewistown Rd) EB

# **DETOUR ROUTING INSTRUCTIONS**

- Take Exit 92 to Rte 54 (E Patrick Henry Rd) WB
- Continue along Rte 54 (E Patrick Henry Rd) for 0.5 mi.
- Turn LEFT onto US 1 (Washington Hwy) SB
- Continue along US 1 (Washington Hwy) for 3.0 mi.
- Turn LEFT onto Rte 802 (Lewistown Rd) EB
- Continue along Rte 802 (Lewistown Rd) for 1.1 mi.
- Take RIGHT exit for the I-95 SB access ramp

# **CHANGEABLE MESSAGE SIGNS\*\*\*\***

PCMS; I-95 SB,1.0 mi. prior to Exit 92 Page 1: ROAD | CLOSED | AHEAD Page 2: FOLLOW | DETOUR

CMS I-95 SB MM 94.4

Page 1: ACCIDENT | ROAD CLOSED | AT EXIT 92

Page 2: DETOUR | AHEAD

PCMS; I-95 SB, 2.0 mi. prior to Exit 104
Page 1: ACCIDENT | ROAD | CLOSED

Page 2: DETOUR | AT EX 92

PCMS; I-95 SB, 5.0 mi. prior to Exit 110
Page 1: ROAD | CLOSED | AT EX 92
Page 2: ALT | ROUTE | US 1 S

# **I-95 NORTHBOUND**

# TRAFFIC CONTROL POSTS

Post 1N – Close ramp indicated on map and facilitate leftturn traffic from the I-95 NB off-ramp onto Rte 802 (Lewistown Rd) WB

Post 2N – Facilitate left-turn traffic from Rte 54 (E Patrick Henry Rd) EB onto the I-95 NB access ramp

# **DETOUR ROUTING INSTRUCTIONS**

- Take Exit 89 to Rte 802 (Lewistown Rd) WB
- Continue along Rte 802 (Lewistown Rd) for 1.2 mi.
- Turn RIGHT onto US 1 (Washington Hwy) NB
- Continue along US 1 (Washington Hwy) for 3.1 mi.
- Turn RIGHT onto Rte 54 (E Patrick Henry Rd) EB
- Continue along Rte 54 (E Patrick Henry Rd) for 0.8 mi.
- Turn LEFT onto the I-95 NB access ramp

# CHANGEABLE MESSAGE SIGNS\*\*\*\*

PCMS; I-95 NB,1.0 mi. prior to Exit 89 Page 1: ROAD | CLOSED | AHEAD

Page 2: FOLLOW | DETOUR

PCMS; I-95 NB,0.8 mi. prior to Exit 86

Page 1: ACCIDENT | ROAD | CLOSED

Page 2: USE | ALT | ROUTE

CMS I-95 NB MM 59.3

Page 1: ACCIDENT | ROAD CLOSED | AT EXIT 89

Page 2: USE | ALTERNATE | ROUTE

PCMS; I-295 SB 1.0 mi. prior to Exit 43 D-C-B-A

Page 1: ACCIDENT | I-95 N | CLOSED

Page 2: ALT | ROUTE | US 1 N

PCMS; I-295 NB 1.0 mi. prior to Exit 43A Page 1: ACCIDENT | I-95 N | CLOSED

Page 2: ALT | ROUTE | US 1 N

# COORDINATING AGENCIES

VDOT TOC – Richmond	VDOT PSTOC – Northern Virginia	
Virginia State Police – Division 1	Hanover County Communications Center	









Intersection	Operated By	Control Type*	Operation Type**
Rte 802 (Lewistown Rd) @ Rte 782 (Lakeridge Pkwy)	VDOT	Remote	С
US 1 (Washington Hwy) @ Rte 802 (Lewistown Rd)	VDOT	Remote	С
US 1 (Washington Hwy) @ Rte 657 (Ashcake Rd)	VDOT	Remote	С
US 1 (Washington Hwy) @ Arbor Oak Dr	VDOT	Remote	С
US 1 (Washington Hwy) @ Junction Dr	VDOT	Remote	С
US 1 (Washington Hwy) @ Rte 54 (England St)	VDOT	Remote	С
Rte 54 (England St) @ Cottage Green Dr	VDOT	Remote	С
Rte 54 (England St) @ Hill Carter Pkwy	VDOT	Remote	С

<sup>\*</sup> Control Type: Remote or On-Site



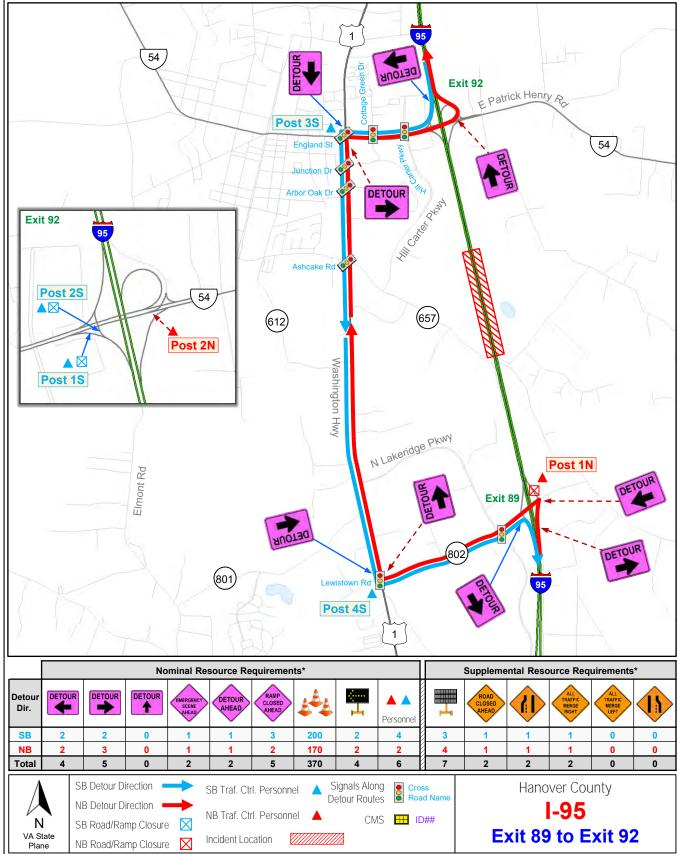






<sup>\*\*</sup> C = Coordinated; U = Uncoordinated; TBC = Time-Base Coordinated

Sheet 3 of 3









# **I-95 SOUTHBOUND**

# TRAFFIC CONTROL POSTS

Posts 1S-3S – Close ramp indicated on map

Post 4S – Facilitate left-turn traffic from Rte 30 (Kings Dominion Blvd) WB onto US 1 (Washington Hwy)

Post 5S – Direct traffic at intersection with flashing beacons Posts 6S & 7S – Close left-turn lane on US 1 S at indicated intersection

Post 8S – Facilitate left-turn traffic from US 1 (Washington Hwy) SB onto Rte 656 (Sliding Hill Rd) EB

# **DETOUR ROUTING INSTRUCTIONS**

- Take Exit 98 to Rte 30 (Kings Dominion Blvd) WB
- Continue along Rte 30 (Kings Dominion Blvd) for 0.6 mi.
- Turn LEFT onto US 1 (Washington Hwy) SB
- Continue along US 1 (Washington Hwy) for 11.2 mi.
- Turn LEFT onto Rte 656 (Sliding Hill Rd) EB
- Continue along Rte 656 (Sliding Hill Rd) for 0.4 mi.
- Take RIGHT exit for the I-95 SB access ramp

# **CHANGEABLE MESSAGE SIGNS\*\*\*\***

PCMS; I-95 SB,1.0 mi. prior to Exit 98 Page 1: ROAD | CLOSED | AHEAD

Page 2: FOLLOW | DETOUR

PCMS; I-95 SB, 4.0 mi. prior to Exit 98

Page 1: ACCIDENT | ROAD | CLOSED

Page 2: DETOUR | AHEAD

PCMS; I-95 SB, 2.0 mi. prior to Exit 104

Page 1: ACCIDENT | ROAD | CLOSED

Page 2: DETOUR | AT EX 98

PCMS; I-95 SB, 5.0 mi. prior to Exit 110

Page 1: ROAD | CLOSED | AT EX 98

Page 2: ALT | ROUTE | US 1 S

# **I-95 NORTHBOUND**

# TRAFFIC CONTROL POSTS

Posts 1N & 2N – Close ramp indicated on map Post 3N – Facilitate left-turn traffic from Rte 30 (Kings Dominion Blvd) EB onto the I-95 NB access ramp

Post 4N – Direct traffic at intersection with flashing beacons Posts 5N-7N – Close ramp indicated on map

# **DETOUR ROUTING INSTRUCTIONS**

- Take Exit 86 to Rte 656 (Sliding Hill Rd) WB
- Continue along Rte 656 (Sliding Hill Rd) for 0.6 mi.
- · Turn RIGHT onto US 1 (Washington Hwy) NB
- Continue along US 1 (Washington Hwy) for 11.2 mi.
- Turn RIGHT onto Rte 30 (Kings Dominion Blvd) EB
- Continue along Rte 30 (Kings Dominion Blvd) for 0.8 mi.
- Turn LEFT onto the I-95 NB access ramp

#### CHANGEABLE MESSAGE SIGNS\*\*\*\*

PCMS; I-95 NB, 1.0 mi. prior to Exit 86

Page 1: ROAD | CLOSED | AHEAD

Page 2: FOLLOW | DETOUR

PCMS; Ramp from I-295 NB to I-95 NB, 1.0 mi. prior to I-95

Exit 86

Page 1: ROAD | CLOSED | AHEAD

Page 2: FOLLOW | DETOUR

PCMS; I-95 NB,1.5 mi. prior to Exit 83

Page 1: ACCIDENT | ROAD | CLOSED

Page 2: ALT | ROUTE | US 1 N

CMS I-95 NB MM 59.3

Page 1: ACCIDENT | ROAD CLOSED | AT EXIT 86

Page 2: USE | ALTERNATE | ROUTE

PCMS; I-295 SB 1.0 mi. prior to Exit 43 D-C-B-A

Page 1: ACCIDENT | I-95 N | CLOSED

Page 2: ALT | ROUTE | US 1 N

PCMS; I-295 NB 1.0 mi. prior to Exit 43A

Page 1: ACCIDENT | I-95 N | CLOSED

Page 2: ALT | ROUTE | US 1 N

# **COORDINATING AGENCIES**

VDOT TOC – Richmond	VDOT PSTOC – Northern Virginia	
Virginia State Police – Division 1	Hanover County Communications Center	









Intersection	Operated By	Control Type*	Operation Type**
Rte 656 (Sliding Hill Rd) @ Rte 782 (Lakeridge Pkwy)	VDOT	Remote	С
US 1 (Washington Hwy) @ Rte 656 (Sliding Hill Rd)	VDOT	Remote	С
US 1 (Washington Hwy) @ Rte 802 (Lewistown Rd)	VDOT	Remote	С
US 1 (Washington Hwy) @ Rte 657 (Ashcake Rd)	VDOT	Remote	С
US 1 (Washington Hwy) @ Arbor Oak Dr	VDOT	Remote	С
US 1 (Washington Hwy) @ Junction Dr	VDOT	Remote	С
US 1 (Washington Hwy) @ Rte 54 (England St)	VDOT	Remote	С

<sup>\*</sup> Control Type: Remote or On-Site



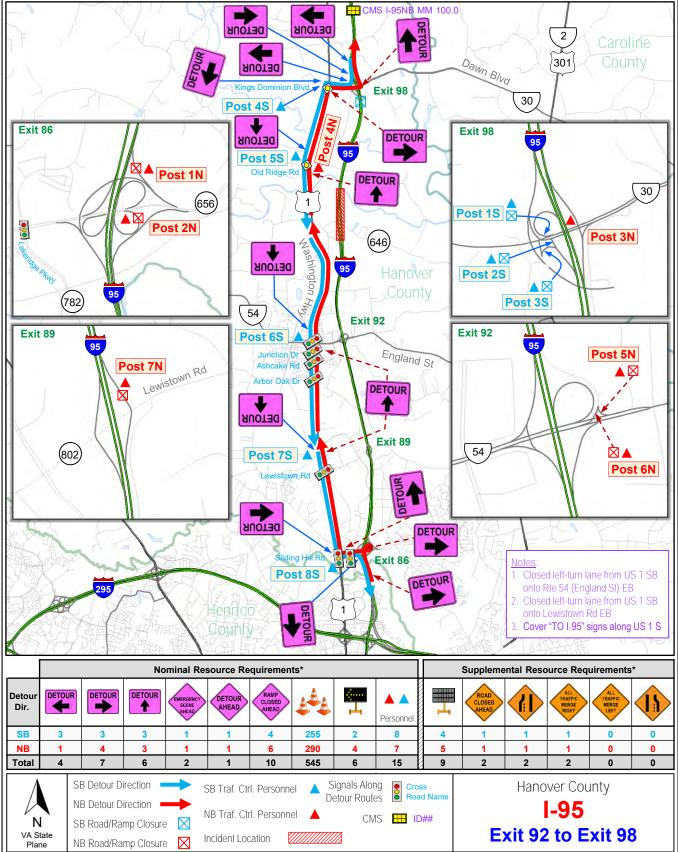






<sup>\*\*</sup> C = Coordinated; U = Uncoordinated; TBC = Time-Base Coordinated

Sheet 3 of 3









# **I-95 SOUTHBOUND**

# TRAFFIC CONTROL POSTS

Posts 1S-3S – Close ramp indicated on map

Post 4S – Facilitate left-turn traffic from Rte 30 (Kings Dominion Blvd) WB onto US 1 (Washington Hwy) SR

Post 5S – Facilitate left-turn traffic from US 1 (Washington Hwy) SB onto Rte 54 (England St) EB

Post 6S – Direct traffic at intersection with flashing beacons

# **DETOUR ROUTING INSTRUCTIONS**

- Take Exit 98 to Rte 30 (Kings Dominion Blvd) WB
- Continue along US 29 (Lee Hwy) for 0.5 mi.
- Turn RIGHT onto Fort Myer Dr SB
- Continue along Fort Myer Dr for 0.5 mi.
- Turn LEFT onto US 50 (Arlington Blvd) EB
- Continue along US 50 (Arlington Blvd) for 0.1 mi.
- Take LEFT exit for the I-66 EB access ramp

# CHANGEABLE MESSAGE SIGNS\*\*\*\*

PCMS; I-95 SB,1.0 mi. prior to Exit 98
Page 1: ROAD | CLOSED | AHEAD
Page 2: FOLLOW | DETOUR

PCMS; I-95 SB, 4.0 mi. prior to Exit 98
Page 1: ACCIDENT | ROAD | CLOSED

Page 2: DETOUR | AHEAD

PCMS; I-95 SB, 2.0 mi. prior to Exit 104
Page 1: ACCIDENT | ROAD | CLOSED

Page 2: DETOUR | AT EX 98

PCMS; I-95 SB, 5.0 mi. prior to Exit 110 Page 1: ROAD | CLOSED | AT EX 98

Page 2: ALT | ROUTE | US 1 S

# **I-95 NORTHBOUND**

# TRAFFIC CONTROL POSTS

ramp

Posts 1N & 2N – Close ramp indicated on map Post 3N – Facilitate left-turn traffic from Rte 30 (Kings Dominion Blvd) EB onto the I-95 NB access

Post 4N – Direct traffic at intersection with flashing beacons

#### **DETOUR ROUTING INSTRUCTIONS**

- Take Exit 92 to Rte 54 (England St) WB
- Continue along England St for 0.7 mi.
- Turn RIGHT onto US 1 (N Washington Hwy) NB
- Continue along US 1 (N Washington Hwy) for 6.2 mi.
- Turn RIGHT onto Rte 30 (Kings Dominion Blvd) EB
- Continue along Kings Dominion Blvd for 0.8 mi.
- Turn LEFT onto the I-95 NB access ramp

# CHANGEABLE MESSAGE SIGNS\*\*\*\*

PCMS; I-95 NB,1.0 mi. prior to Exit 92 Page 1: ROAD | CLOSED | AHEAD

Page 2: FOLLOW | DETOUR

PCMS; I-95 NB,1.0 mi. prior to Exit 89
Page 1: ACCIDENT | ROAD | CLOSED

Page 2: USE | ALT | ROUTE

CMS I-95 NB MM 59.3

Page 1: ACCIDENT | ROAD CLOSED | AT EXIT 92

Page 2: USE | ALTERNATE | ROUTE

PCMS; I-295 SB 1.0 mi. prior to Exit 43 D-C-B-A

Page 1: ACCIDENT | I-95 N | CLOSED

Page 2: ALT | ROUTE | US 1 N

PCMS; I-295 NB 1.0 mi. prior to Exit 43A Page 1: ACCIDENT | I-95 N | CLOSED

Page 2: ALT | ROUTE | US 1 N

# **COORDINATING AGENCIES**

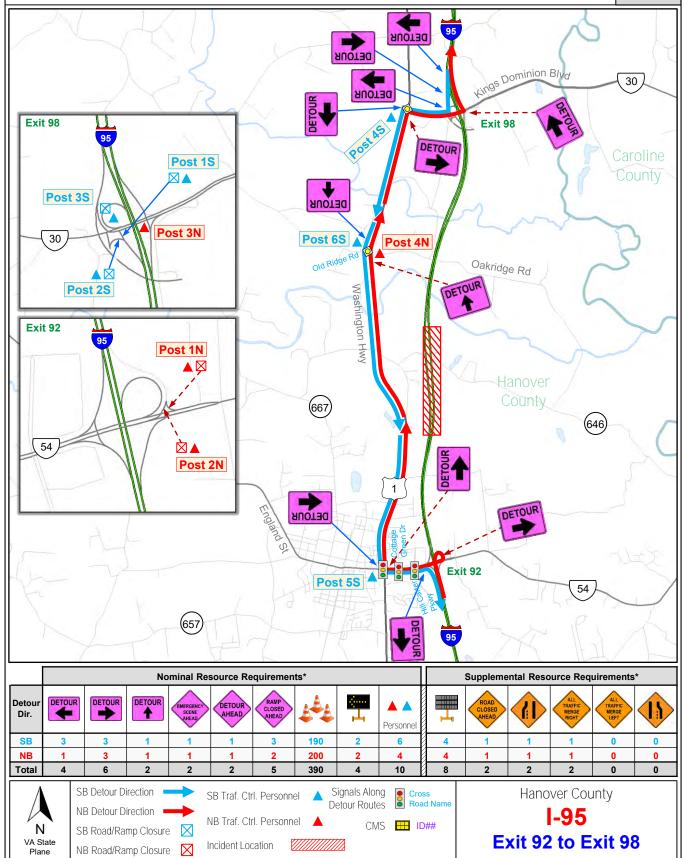
VDOT TOC – Richmond	VDOT PSTOC – Northern Virginia	
Virginia State Police – Division 1	Hanover Co. Communications Center	

Intersection	Operated By	Control Type*	Operation Type**
Rte 54 (England St) @ Hill Carter Pkwy	VDOT	Remote	С
Rte 54 (England St) @ Cottage Green Dr	VDOT	Remote	С
US 1 (Washington Hwy) @ Rte 54 (England St)	VDOT	Remote	С















# **I-95 SOUTHBOUND**

# TRAFFIC CONTROL POSTS

Post 1S - Close ramp indicated on map

Post 2S – Facilitate left-turn traffic from Rte 207 (Roger Clark Blvd) WB onto US 1 (Jefferson Davis Hwy)

Post 3S – Facilitate left-turn traffic from US 1 (Jefferson Davis Hwy) SB onto Rte 30 (Kings Dominion Blvd) FB

# **I-95 NORTHBOUND**

# TRAFFIC CONTROL POSTS

Post 1N – Facilitate traffic on the I-95 off-ramp to keep left to access the I-95 on-ramp

Post 2N – Facilitate thru traffic from I-95 off-ramp onto the I-95 NB on-ramp

#### DETOUR ROUTING INSTRUCTIONS

- Take Exit 104 to Rte 207 (Roger Clark Blvd)
- Turn RIGHT onto Rte 207 (Roger Clark Blvd) WB
- Continue along Rte 207 (Roger Clark Blvd) for 0.4 mi.
- Turn LEFT onto US 1 (Jefferson Davis Hwy) SB
- Continue along US 1 (Jefferson Davis Hwy) for 6.0 mi
- Turn LEFT onto Rte 30 (Kings Dominion Blvd) EB
- Continue along Rte 30 (Kings Dominion Blvd) for 0.6
- Turn RIGHT onto the I-95 SB access ramp

# **DETOUR ROUTING INSTRUCTIONS**

- Take Exit 104 to Rte 207 (Roger Clark Blvd)
- Keep LEFT at the fork
- Proceed STRAIGHT onto the I-95 NB access ramp

#### CHANGEABLE MESSAGE SIGNS\*\*\*\*

PCMS; I-95 SB, 1.0 mi prior to Exit 104 Page 1: ROAD | CLOSED | AHEAD Page 2: FOLLOW | DETOUR

PCMS; I-95 SB, 5.0 mi prior to Exit 104
Page 1: ACCIDENT | ROAD | CLOSED

Page 2: USE | ALT | ROUTE

DMS 1670; DMS 1810; DMS 4185; DMS 4175; DMS 4165;

DMS 4155

Page 1: ACCIDENT | ROAD CLOSED | AT EXIT 104

Page 2: USE | ALTERNATE | ROUTE

# CHANGEABLE MESSAGE SIGNS\*\*\*\*

CMS I-95 NB MM 100.0

Page 1: ROAD | CLOSED | AHEAD Page 2: FOLLOW | DETOUR

PCMS; I-95 NB, 1.0 mi prior to Exit 98
Page 1: ACCIDENT | ROAD | CLOSED

Page 2: DETOUR | AHEAD

CMS I-295 NB MM 39.6

Page 1: ACCIDENT | I-95 N CLOSED | AT EXIT 104

Page 2: USE | ALTERNATE | ROUTE

# COORDINATING AGENCIES

Richmond TOC	Virginia State Police – Area Office 1	
Caroline Utilities/Public Works	Hanover County Public Works	
Caroline County Sherriff's Office	Hanover County Sheriff's Office	

Intersection	Operated By	Control Type*	Operation Type**
I-95 NB off-ramp @ Rte 207 (Roger Clark Blvd)	VDOT	Remote	
Rte 207(Roger Clark Blvd) @ State Rte F-160	VDOT	Remote	
US 1 (Jefferson Davis Hwy) @ Rte 207 (Roger Clark Blvd)	VDOT	Remote	
US 1 (Jefferson Davis Hwy) @ Rte 30 (Kings Dominion Blvd)	VDOT	Remote	

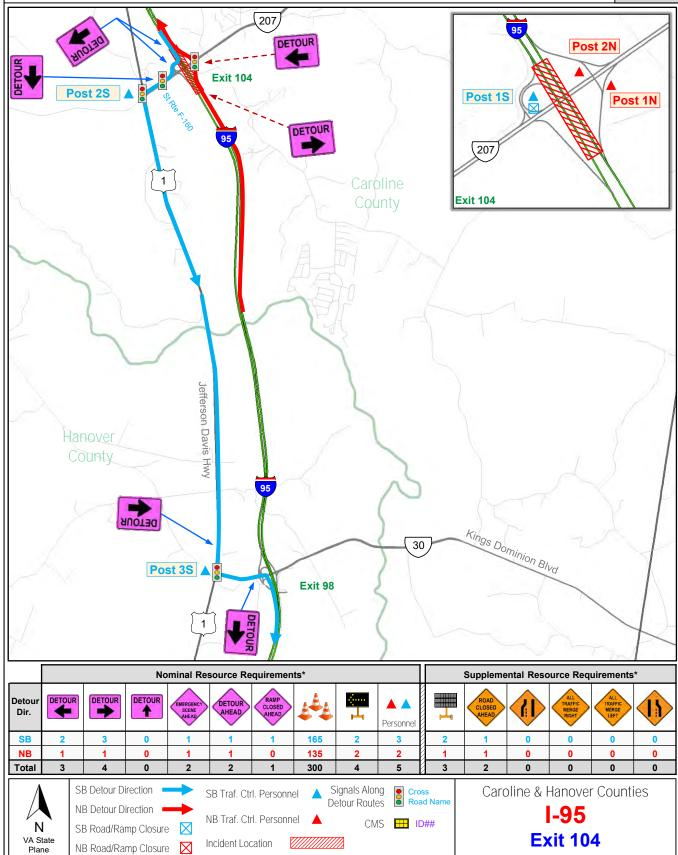
<sup>\*</sup> Control Type: Remote or On-Site

<sup>\*\*</sup> C = Coordinated; U = Uncoordinated; TBC = Time-Base Coordinated















# **I-95 SOUTHBOUND**

# TRAFFIC CONTROL POSTS

Posts 1S-2S – Close ramp indicated on map

Post 3S – Facilitate left-turn traffic from Rte 207 (Rogers-Clark Blvd) WB onto US 1 (Jefferson Davis Hwy)

Post 4S – Facilitate left-turn traffic from Jefferson Davis Hwy SB onto Rte 30 (Kings Dominion Blvd) EB

# **I-95 NORTHBOUND**

TRAFFIC CONTROL POSTS

Posts 1N-2N – Close ramp indicated on map

Post 3N – Facilitate left-turn traffic from Rte 207 (Rogers Clark Blvd) EB onto I-95 NB access ramp

Post 4N – Direct traffic at intersection with flashing beacons

# **DETOUR ROUTING INSTRUCTIONS**

- Take Exit 104 to Rte 207 (Rogers-Clark Blvd) WB
- Continue along Rte 207 (Rogers-Clark Blvd) WB for 0.6 mi.
- Turn LEFT onto US 1 (Jefferson Davis Hwy) SB
- Continue along Jefferson Davis Hwy for 6.0 mi.
- Turn LEFT onto Rte 30 (Kings Dominion Blvd) EB
- Continue along Kings Dominion Blvd EB for 0.6 mi.
- Take RIGHT exit for the I-95 SB access ramp

# **DETOUR ROUTING INSTRUCTIONS**

- Take Exit 98 to Rte 30 (Kings Dominion Blvd) WB
- Continue along Rte 30 (Kings Dominion Blvd) for 0.6 mi
- Turn RIGHT onto US 1 (Jefferson Davis Hwy) NB
- Continue along Jefferson Davis Hwy for 6.0 mi
- Turn RIGHT onto Rte 207 (Rogers-Clark Blvd) EB
- Continue on Rte 207 (Rogers-Clark Blvd) for 0.7 mi.
- Take LEFT exit for the I-95 NB access ramp

# CHANGEABLE MESSAGE SIGNS\*\*\*\*

PCMS; I-95 SB,1.0 mi. prior to Exit 104
Page 1: ROAD | CLOSED | AHEAD
Page 2: FOLLOW | DETOUR

PCMS; I-95 SB, 4.0 mi. prior to Exit 104 Page 1: ACCIDENT | ROAD | CLOSED

Page 2: DETOUR | AHEAD

PCMS; I-95 SB, 2.5 mi. south of Exit 118
Page 1: ROAD | CLOSED | AT EX104
Page 2: ALT | ROUTE | US 1 S

CMS I-95 SB MM 122.4

Page 1: ACCIDENT | ROAD CLOSED | AT EXIT 104

Page 2: USE | ALTERNATE | ROUTE

# CHANGEABLE MESSAGE SIGNS\*\*\*\*

PCMS; I-95 NB,1.0 mi. prior to Exit 98
Page 1: ROAD | CLOSED | AHEAD
Page 2: FOLLOW | DETOUR

PCMS; I-95 NB, 4.0 mi. prior to Exit 98
Page 1: ACCIDENT | ROAD | CLOSED

Page 2: DETOUR | AHEAD

PCMS; I-95 NB, 3.0 mi. prior to Exit 92 Page 1: ROAD | CLOSED | AT EX 98

Page 2: ALT | ROUTE | US 1 N

CMS I-95 NB MM 59.3

Page 1: ACCIDENT | ROAD CLOSED | AT EXIT 98

Page 2: USE | ALTERNATE | ROUTE

# COORDINATING AGENCIES

VDOT TOC – Richmond	VDOT PSTOC – Northern Virginia	Caroline County ECC
Virginia State Police – Division 1	Hanover Co. Communications Center	

Intersection	Operated By	Control Type*	Operation Type**
US 1 (Washington Hwy) @ Rte 207 (Rogers-Clark Blvd)	VDOT	Remote	С
Rte 207 (Rogers Clark Blvd) @ Flying J	VDOT	Remote	С
Rte 207 (Rogers Clark Blvd) @ I-95 NB off-ramp	VDOT	Remote	С

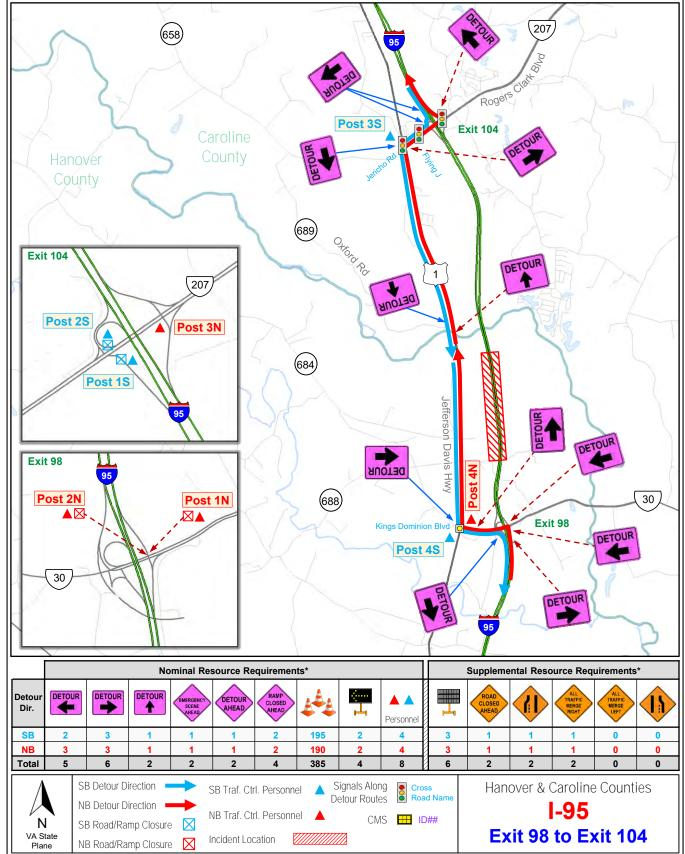
<sup>\*</sup> Control Type: Remote or On-Site

<sup>\*\*</sup> C = Coordinated; U = Uncoordinated; TBC = Time-Base Coordinated















# **I-295 SOUTHBOUND**

# TRAFFIC CONTROL POSTS

Posts 1S-4S – Close ramp indicated on map

# **DETOUR ROUTING INSTRUCTIONS**

- Take Exit 37B onto US 360 (Mechanicsville Turnpike) SB
- Continue along US 360 (Mechanicsville Turnpike) for 4 4 mi
- Take RIGHT exit for the I-64 EB access ramp
- Continue along I-64 for 5.4 mi.
- Take RIGHT exit onto Rte 156 (Airport Dr) NB
- Continue along Rte 156 (Airport Dr) for 2.9 mi.
- Take RIGHT exit for the I-295 SB access ramp

# CHANGEABLE MESSAGE SIGNS\*\*\*\*

PCMS; I-295 SB, 1.0 mi. prior to Exit 37 Page 1: ROAD | CLOSED | AHEAD Page 2: FOLLOW | DETOUR

PCMS; I-295 SB, 1.0 mi. prior to Exit 41 Page 1: ACCIDENT | ROAD | CLOSED

Page 2: USE | ALT | ROUTE

CMS I-95 SB MM 88.4

Page 1: ACCIDENT I-295S | ROAD CLOSED | AT EXIT

Page 2: USE | ALTERNATE | ROUTE

CMS I-95 SB MM 94.4

Page 1: ACCIDENT I-295S | ROAD CLOSED | AT EXIT

37

Page 2: USE | ALTERNATE | ROUTE PCMS; I-64 EB, 1.3 mi. prior to Exit 197

Page 1: TO | I-295 | SOUTH Page 2: USE | I-64 | EAST

# **I-295 NORTHBOUND**

# TRAFFIC CONTROL POSTS

Posts 1N & 2N – Close ramp indicated on map

# **DETOUR ROUTING INSTRUCTIONS**

- Take Exit 31 onto Rte 156 (Airport Dr) SB
- Continue along Rte 156 (Airport Dr) for 2.6 mi.
- Take RIGHT exit onto I-64 WB
- Continue along I-64 for 4.9 mi.
- Take Exit 192 onto US 360 (Mechanicsville Turnpike) access ramp
- Turn RIGHT onto US 360 (Mechanicsville Turnpike)
   NB
- Continue along US 360 (Mechanicsville Turnpike) for 4.5 mi.
- Take RIGHT exit for the I-295 NB access ramp

# CHANGEABLE MESSAGE SIGNS\*\*\*\*

PCMS; I-295 NB, 1.0 mi. prior to Exit 31 Page 1: ROAD | CLOSED | AHEAD Page 2: FOLLOW | DETOUR

PCMS: L205 NR 2.0 mi prior to

PCMS; I-295 NB, 2.0 mi. prior to Exit 28 Page 1: ACCIDENT | ROAD | CLOSED

Page 2: USE | ALT | ROUTE

CMS I-95 NB MM 46.1

Page 1: ACCIDENT I-295N | ROAD CLOSED | AT EXIT

Page 2: USE | ALTERNATE | ROUTE

CMS I-95 NB MM 41.9

Page 1: ACCIDENT I-295N | ROAD CLOSED | AT EXIT

28

Page 2: USE | ALTERNATE | ROUTE

CMS I-64 WB MM 207.0

Page 1: ACCIDENT I-295N | ROAD CLOSED | AT EXIT

31

Page 2: USE | ALTERNATE | ROUTE

#### COORDINATING AGENCIES

VDOT TOC – Richmond	Henrico County Police Division	
Virginia State Police – Division 1	Hanover Co. Communications Center	
City of Richmond Department of		
Emergency Communications		









Intersection	Operated By	Control Type*	Operation Type**
Rte 156 (Airport Dr) @ E Washington St	VDOT	On-Site	U
Rte 156 (Airport Dr) @ E Nine Mile Rd	Henrico County	Remote	U
US 360 (Mechanicsville Turnpike) @ Magnolia St	VDOT	Remote	С
US 360 (Mechanicsville Turnpike) @ Crump St	VDOT	Remote	С
US 360 (Mechanicsville Turnpike) @ Watts Ln	VDOT	Remote	С
US 360 (Mechanicsville Turnpike) @ Harvie Rd	VDOT	Remote	С
US 360 (Mechanicsville Turnpike) @ Dill Rd	VDOT	Remote	С
US 360 (Mechanicsville Turnpike) @ Byron St	VDOT	Remote	С
US 360 (Mechanicsville Turnpike) @ E Laburnum Ave	VDOT	Remote	С
US 360 (Mechanicsville Turnpike) @ Neale St	VDOT	Remote	С
US 360 (Mechanicsville Turnpike) @ Elm Dr	VDOT	Remote	U

<sup>\*</sup> Control Type: Remote or On-Site



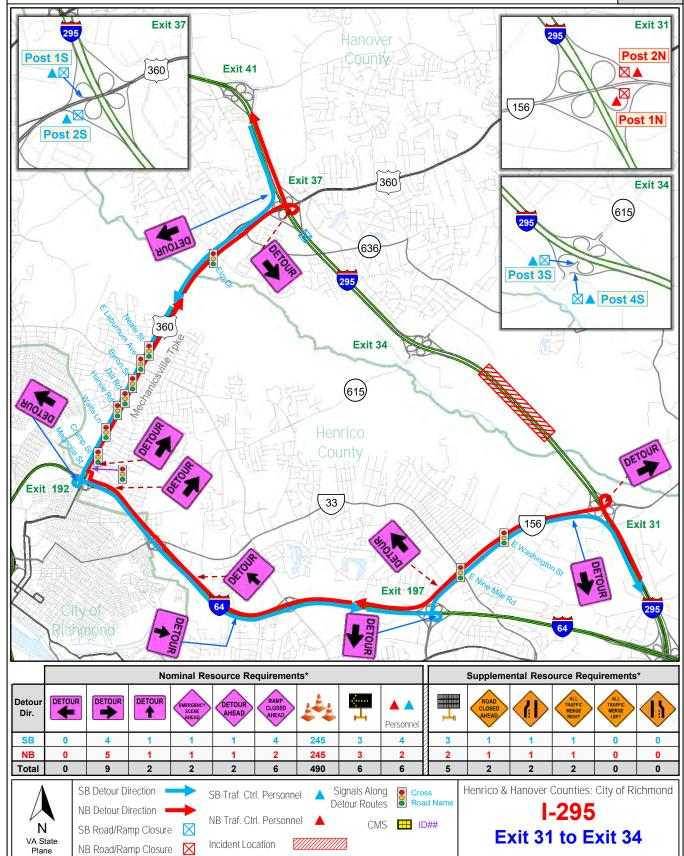






<sup>\*\*</sup> C = Coordinated; U = Uncoordinated; TBC = Time-Base Coordinated

Sheet 3 of 3









# **I-295 SOUTHBOUND**

# TRAFFIC CONTROL POSTS

Posts 1S-4S – Close ramp indicated on map

# **DETOUR ROUTING INSTRUCTIONS**

- Take Exit 37B onto US 360 (Mechanicsville Turnpike) SR
- Continue along US 360 (Mechanicsville Turnpike) for 4 4 mi
- Take RIGHT exit for the I-64 EB access ramp
- Continue along I-64 EB for 5.4 mi.
- Take RIGHT exit onto Rte 156 (Airport Dr) NB
- Continue along Rte 156 (Airport Dr) NB for 2.9 mi.
- Take RIGHT exit for the I-295 SB access ramp

# CHANGEABLE MESSAGE SIGNS\*\*\*\*

PCMS; I-295 SB, 1.0 mi. prior to Exit 37 Page 1: ROAD | CLOSED | AHEAD Page 2: FOLLOW | DETOUR

PCMS; I-295 SB, 1.0 mi. prior to Exit 41 Page 1: ACCIDENT | ROAD | CLOSED

Page 2: USE | ALT | ROUTE

CMS I-95 SB MM 88.4

Page 1: ACCIDENT I-295S | ROAD CLOSED | AT EXIT

Page 2: USE | ALTERNATE | ROUTE

CMS I-95 SB MM 94.4

Page 1: ACCIDENT I-295S | ROAD CLOSED | AT EXIT

37

Page 2: USE | ALTERNATE | ROUTE PCMS; I-64 EB, 1.3 mi. prior to Exit 197

Page 1: TO | I-295 | SOUTH Page 2: USE | I-64 | EAST

# **I-295 NORTHBOUND**

# TRAFFIC CONTROL POSTS

Posts 1N-4N – Close ramp indicated on map

# **DETOUR ROUTING INSTRUCTIONS**

- Take Exit 31 onto Rte 156 (Airport Dr) SB
- Continue along Rte 156 (Airport Dr) for 2.6 mi.
- Take RIGHT exit onto I-64 WB
- Continue along I-64 for 4.9 mi.
- Take Exit 192 onto US 360 (Mechanicsville Turnpike) access ramp
- Turn RIGHT onto US 360 (Mechanicsville Turnpike)
   NB
- Continue along US 360 (Mechanicsville Turnpike) for 4.5 mi.
- Take RIGHT exit for the I-295 NB access ramp

# CHANGEABLE MESSAGE SIGNS\*\*\*\*

PCMS; I-295 NB, 1.0 mi. prior to Exit 31 Page 1: ROAD | CLOSED | AHEAD Page 2: FOLLOW | DETOUR

PCMS; I-295 NB, 2.0 mi. prior to Exit 28 Page 1: ACCIDENT | ROAD | CLOSED

Page 2: USE | ALT | ROUTE

CMS I-95 NB MM 46.1

Page 1: ACCIDENT I-295N | ROAD CLOSED | AT EXIT

Page 2: USE | ALTERNATE | ROUTE

CMS I-95 NB MM 41.9

Page 1: ACCIDENT I-295N | ROAD CLOSED | AT EXIT

28

Page 2: USE | ALTERNATE | ROUTE

CMS I-64 WB MM 207.0

Page 1: ACCIDENT I-295N | ROAD CLOSED | AT EXIT

31

Page 2: USE | ALTERNATE | ROUTE

# **COORDINATING AGENCIES**

VDOT TOC – Richmond	Henrico County Police Division	
Virginia State Police – Division 1	Hanover Co. Communications Center	
City of Richmond Department of		
Emergency Communications		









Intersection	Operated By	Control Type*	Operation Type**
Rte 156 (Airport Dr) @ E Washington St	VDOT	On-Site	U
Rte 156 (Airport Dr) @ E Nine Mile Rd	Henrico County	Remote	U
US 360 (Mechanicsville Turnpike) @ Magnolia St	VDOT	Remote	С
US 360 (Mechanicsville Turnpike) @ Crump St	VDOT	Remote	С
US 360 (Mechanicsville Turnpike) @ Watts Ln	VDOT	Remote	С
US 360 (Mechanicsville Turnpike) @ Harvie Rd	VDOT	Remote	С
US 360 (Mechanicsville Turnpike) @ Dill Rd	VDOT	Remote	С
US 360 (Mechanicsville Turnpike) @ Byron St	VDOT	Remote	С
US 360 (Mechanicsville Turnpike) @ E Laburnum Ave	VDOT	Remote	С
US 360 (Mechanicsville Turnpike) @ Neale St	VDOT	Remote	С
US 360 (Mechanicsville Turnpike) @ Elm Dr	VDOT	Remote	U

<sup>\*</sup> Control Type: Remote or On-Site



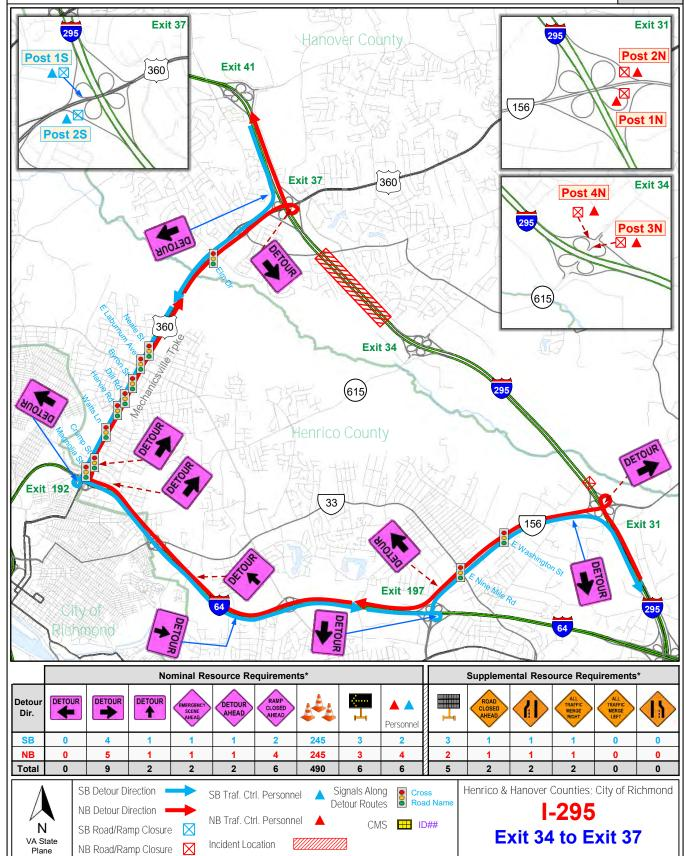






<sup>\*\*</sup> C = Coordinated; U = Uncoordinated; TBC = Time-Base Coordinated

Sheet 3 of 3









# **I-295 SOUTHBOUND**

# **I-295 NORTHBOUND**

# TRAFFIC CONTROL POSTS

Posts 1S-7S - Close ramp indicated on map

Post 8S - Facilitate left-turn traffic from US 301 (Chamberlayne Ave) SB onto Rte 197 (Laburnum Ave) EB

Post 9S - Facilitate left-turn traffic from Laburnum Ave EB onto US 360 (Mechanicsville Turnpike) EB

# **DETOUR ROUTING INSTRUCTIONS**

- Take RIGHT exit for I-95 towards Richmond/Washington
- Continue along C/D lane for 0.8 mi.
- Take Exit 43B onto I-95 SB
- Continue along I-95 for 2.7 mi.
- Take Exit 82 onto US 301 (Chamberlayne Ave) SB
- Continue along Chamberlayne Ave for 2.3 mi.
- Turn LEFT onto Rte 197 (Laburnum Ave) EB
- Continue along Laburnum Ave for 3.0 mi.
- Turn LEFT onto US 360 (Mechanicsville Turnpike) EB
- Continue along Mechanicsville Turnpike for 2.6 mi.
- Take RIGHT exit for the I-295 SB access ramp

# TRAFFIC CONTROL POSTS

Post 1N - Close ramp indicated on map Post 2N - Close ramp indicated on map

# **DETOUR ROUTING INSTRUCTIONS**

- Take Exit 37 B onto US 360 (Mechanicsville Turnpike) WB
- Continue along US 360 (Mechanicsville Turnpike) for
- Turn RIGHT onto Rte 197 (Laburnum Ave) WB
- Continue along Laburnum Ave for 3.0 mi.
- Turn RIGHT onto US 301 (Chamberlayne Ave) NB
- Continue along Chamberlayne Ave for 2.1 mi.
- Merge LEFT onto I-95 NB
- Continue along I-95 for 3.1 mi.
- Take Exit 84B for the I-295 NB access ramp

#### CHANGEABLE MESSAGE SIGNS\*\*\*\*

PCMS; I-295 SB, 1.0 mi. prior to Exit 43 D-C-B-A

Page 1: ROAD | CLOSED | AHEAD

Page 2: FOLLOW | DETOUR

PCMS; I-295 SB, 2.0 mi. prior to Exit 45 Page 1: ACCIDENT | ROAD | CLOSED

Page 2: DETOUR | AHEAD

CMS I-64 EB MM 172.9

Page 1: ACCIDENT I-295S | ROAD CLOSED | AT EXIT

Page 2: USE | ALTERNATE | ROUTE

CMS I-95 SB MM 88.4

Page 1: ACCIDENT I-295S | ROAD CLOSED | AT EXIT

Page 2: USE | ALTERNATE | ROUTE

CMS I-95 SB MM 94.4

Page 1: ACCIDENT I-295S | ROAD CLOSED | AT EXIT

Page 2: USE | ALTERNATE | ROUTE

# CHANGEABLE MESSAGE SIGNS\*\*\*\*

PCMS; I-295 NB, 1.0 mi. prior to Exit 37

Page 1: ROAD | CLOSED | AHEAD

Page 2: FOLLOW | DETOUR

PCMS; I-295 NB, 2.0 mi. prior to Exit 34

Page 1: ACCIDENT | ROAD | CLOSED

Page 2: USE | ALT | ROUTE

CMS I-95 NB MM 46.1

Page 1: ACCIDENT I-295N | ROAD CLOSED | AT EXIT

Page 2: USE | ALTERNATE | ROUTE

CMS I-95 NB MM 41.9

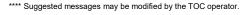
Page 1: ACCIDENT I-295N | ROAD CLOSED | AT EXIT

Page 2: USE | ALTERNATE | ROUTE









# **COORDINATING AGENCIES**

VDOT TOC – Richmond	Henrico County Police Division	
Virginia State Police – Division 1	Hanover Co. Communications Center	
City of Richmond Department of		
Emergency Communications		

Intersection	Operated By	Control Type*	Operation Type**
US 360 (Mechanicsville Turnpike) @ Elm Dr	VDOT	Remote	U
US 360 (Mechanicsville Turnpike) @ Neale Street	VDOT	Remote	С
US 360 (Mechanicsville Turnpike) @ Laburnum Ave	VDOT	Remote	С
Rte 197 (Laburnum Ave) @ Austin Ave	Henrico County	Remote	U
Rte 197 (Laburnum Ave) @ Richmond Henrico Turnpike	Henrico County	Remote	U
Rte 197 (Laburnum Ave) @ Pilots Ln	Henrico County	Remote	U
Rte 197 (Laburnum Ave) @ North Ave	Henrico County	Remote	U
Rte 197 (Laburnum Ave) @ Austin Ave	Henrico County	Remote	U
Rte 197 (Laburnum Ave) @ US 1/US 301 (Chamberlayne Ave)	City of Richmond	Remote	U
US 1/US 301 (Chamberlayne Ave) @ North Ave	City of Richmond	Remote	U
US 1/US 301 (Chamberlayne Ave) @ Westbrook Ave	City of Richmond	Remote	U
US 1/US 301 (Chamberlayne Ave) @ Azalea Ave	City of Richmond	Remote	U
US 301 (Chamberlayne Ave) @ Wilmer Ave	VDOT	On-Site	U
US 301 (Chamberlayne Ave) @ I-95 Off Ramp	VDOT	On-Site	U

<sup>\*</sup> Control Type: Remote or On-Site



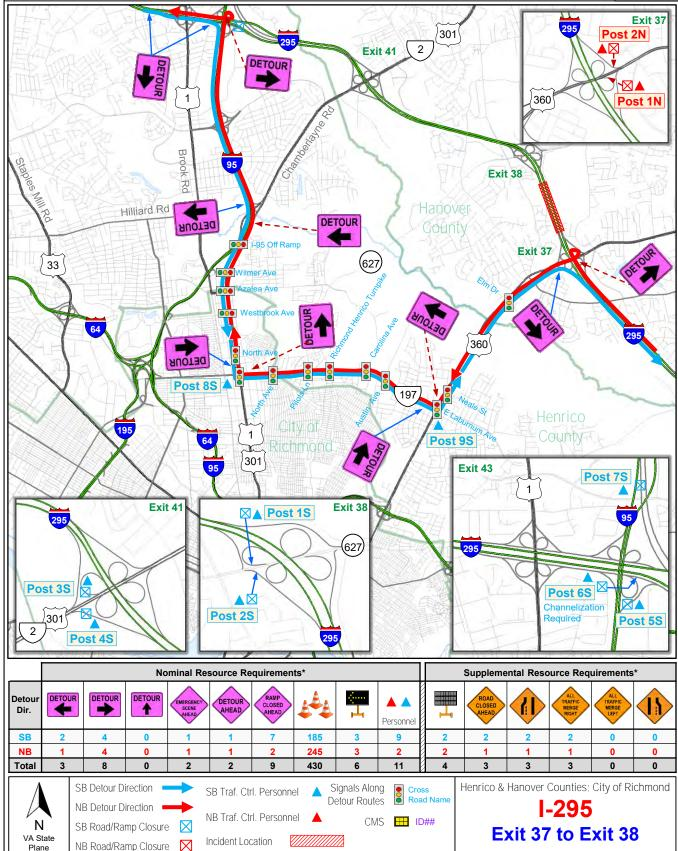






<sup>\*\*</sup> C = Coordinated; U = Uncoordinated; TBC = Time-Base Coordinated

Sheet 3 of 3









# **I-295 SOUTHBOUND**

# **I-295 NORTHBOUND**

# TRAFFIC CONTROL POSTS

Posts 1S-5S – Close ramp indicated on map Post 6S – Facilitate left-turn traffic from US 301 (Chamberlayne Ave) SB onto Rte 197 (Laburnum Ave) EB

Post 7S – Facilitate left-turn traffic from Rte 197 (Laburnum Ave) EB onto US 360 (Mechanicsville Turnpike)

# TRAFFIC CONTROL POSTS

Posts 1N-4N – Close ramp indicated on map

# DETOUR ROUTING INSTRUCTIONS

- Take RIGHT exit for I-95 towards Richmond/Washington
- Continue along C/D lane for 0.8 mi.
- Take Exit 43B onto I-95 SB
- Continue along I-95 for 2.7 mi.
- Take Exit 82 onto US 301 (Chamberlayne Ave) SB
- Continue along US 301 (Chamberlayne Ave) for 2.3 mi.
- Turn LEFT onto Rte 197 (Laburnum Ave) EB
- Continue along Rte 197 (Laburnum Ave) for 3.0 mi.
- Turn LEFT onto US 360 (Mechanicsville Turnpike) EB
- Continue along US 360 (Mechanicsville Turnpike) for
- Take RIGHT exit for the I-295 SB access ramp

# **DETOUR ROUTING INSTRUCTIONS**

- Take Exit 37 B onto US 360 (Mechanicsville Turnpike) WB
- Continue along US 360 (Mechanicsville Turnpike) for
- Turn RIGHT onto Rte 197 (Laburnum Ave) WB
- Continue along Rte 197 (Laburnum Ave) for 3.0 mi.
- Turn RIGHT onto US 301 (Chamberlayne Ave) NB
- Continue along US 301 (Chamberlayne Ave) for 2.1
- Merge LEFT onto I-95 NB
- Continue along I-95 for 3.1 mi.
- Take Exit 84B for the I-295 NB access ramp

# CHANGEABLE MESSAGE SIGNS\*\*\*\*

PCMS; I-295 SB, 1.0 mi. prior to Exit 43 D-C-B-A

Page 1: ROAD | CLOSED | AHEAD

Page 2: FOLLOW | DETOUR

PCMS; I-295 SB, 2.0 mi. prior to Exit 45 Page 1: ACCIDENT | ROAD | CLOSED

Page 2: DETOUR | AHEAD CMS I-64 EB MM 172.9

Page 1: ACCIDENT I-295S | ROAD CLOSED | AT EXIT 43

Page 2: USE | ALTERNATE | ROUTE

CMS I-95 SB MM 88.4

Page 1: ACCIDENT I-295S | ROAD CLOSED | AT EXIT

Page 2: USE | ALTERNATE | ROUTE

CMS I-95 SB MM 94.4

Page 1: ACCIDENT I-295S | ROAD CLOSED | AT EXIT

Page 2: USE | ALTERNATE | ROUTE

# CHANGEABLE MESSAGE SIGNS\*\*\*\*

PCMS; I-295 NB, 1.0 mi. prior to Exit 37 Page 1: ROAD | CLOSED | AHEAD

Page 2: FOLLOW | DETOUR

PCMS; I-295 NB, 2.0 mi. prior to Exit 34 Page 1: ACCIDENT | ROAD | CLOSED

Page 2: USE | ALT | ROUTE

CMS I-95 NB MM 46.1

Page 1: ACCIDENT I-295N | ROAD CLOSED | AT EXIT

Page 2: USE | ALTERNATE | ROUTE

CMS I-95 NB MM 41.9

Page 1: ACCIDENT I-295N | ROAD CLOSED | AT EXIT

Page 2: USE | ALTERNATE | ROUTE







# **COORDINATING AGENCIES**

VDOT TOC – Richmond	Henrico County Police Division	
Virginia State Police – Division 1	Hanover Co. Communications Center	
City of Richmond Department of		
Emergency Communications		

Intersection	Operated By	Control Type*	Operation Type**
US 360 (Mechanicsville Turnpike) @ Elm Dr	VDOT	Remote	U
US 360 (Mechanicsville Turnpike) @ Neale Street	VDOT	Remote	С
US 360 (Mechanicsville Turnpike) @ Laburnum Ave	VDOT	Remote	С
Rte 197 (Laburnum Ave) @ Austin Ave	Henrico County	Remote	U
Rte 197 (Laburnum Ave) @ Richmond Henrico Turnpike	Henrico County	Remote	U
Rte 197 (Laburnum Ave) @ Pilots Ln	Henrico County	Remote	U
Rte 197 (Laburnum Ave) @ North Ave	Henrico County	Remote	U
Rte 197 (Laburnum Ave) @ Austin Ave	Henrico County	Remote	U
Rte 197 (Laburnum Ave) @ US 1/US 301 (Chamberlayne Ave)	City of Richmond		
US 1/US 301 (Chamberlayne Ave) @ North Ave	City of Richmond		
US 1/US 301 (Chamberlayne Ave) @ Westbrook Ave	City of Richmond		
US 1/US 301 (Chamberlayne Ave) @ Azalea Ave	City of Richmond		
US 301 (Chamberlayne Ave) @ Wilmer Ave	VDOT	On-Site	U
US 301 (Chamberlayne Ave) @ I-95 Off Ramp	VDOT	On-Site	U

<sup>\*</sup> Control Type: Remote or On-Site









<sup>\*\*</sup> C = Coordinated; U = Uncoordinated; TBC = Time-Base Coordinated



245

430

Exit 38

N VA State

NB

Total

SB Detour Direction

NB Detour Direction

SB Road/Ramp Closure

0

SB Traf. Ctrl. Personnel

NB Traf. Ctrl. Personnel

Incident Location

9



CMS



**Ⅲ** ID##

11

Post 7S

Exit 43

Henrico & Hanover Counties; City of Richmond I-295

County

Post 5S

Exit 38 to Exit 41

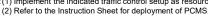


Post 6S

Exit 41

301

Post 2N



NB Road/Ramp Closure







0

# **I-295 SOUTHBOUND**

# TRAFFIC CONTROL POSTS

Post 1S-3S – Close ramp indicated on map Post 4S – Facilitate left-turn traffic from Rte 73 (E Parham

Rd) EB onto US 301 (Chamberlayne Rd) NB

# DETOUR ROUTING INSTRUCTIONS (I-295 SB to I-295 SB)\*\*\*

- Take RIGHT exit for I-95 towards Richmond/Washington
- Continue along C/D lane for 0.8 mi.
- Take Exit 43B onto I-95 SB
- Continue along I-95 SB for 1.3 mi.
- Take Exit 83A onto Rte 73 (E Parham Rd) EB
- Continue along Rte 73 (E Parham Rd) for 1.9 mi.
- Turn LEFT onto US 301 (Chamberlayne Rd) NB
- Continue along US 301 (Chamberlayne Rd) for 0.4
- Take RIGHT exit for I-295 SB off ramp

# DETOUR ROUTING INSTRUCTIONS (I-95 SB to I-295 SB)\*\*\*

- Take Exit 83A onto Rte 73 (E Parham Rd) EB
- Continue along Rte 73 (E Parham Rd) for 1.9 mi.
- Turn LEFT onto US 301 (Chamberlayne Rd) NB
- Continue along Chamberlayne Rd for 0.4 mi.
- Take RIGHT exit for I-295 SB off ramp

#### \*\*\*DETOURS OCCUR SIMULTANEOUSLY

#### CHANGEABLE MESSAGE SIGNS\*\*\*\*

PCMS; I-295 SB, 1.0 mi. prior to Exit 43 D-C-B-A

Page 1: ROAD | CLOSED | AHEAD

Page 2: FOLLOW | DETOUR

PCMS; I-295 SB, 2.0 mi. prior to Exit 45 Page 1: ACCIDENT | ROAD | CLOSED

Page 2: DETOUR | AHEAD

CMS I-64 EB MM 172.9

Page 1: ACCIDENT I-295S | ROAD CLOSED | AT EXIT

43

Page 2: USE | ALTERNATE | ROUTE

CMS I-95 SB MM 88.4

Page 1: ACCIDENT I-295S | ROAD CLOSED | AT EXIT

43

Page 2: USE | ALTERNATE | ROUTE

CMS I-95 SB MM 94.4

Page 1: ACCIDENT I-295S | ROAD CLOSED | AT EXIT

43

Page 2: USE | ALTERNATE | ROUTE

# **I-295 NORTHBOUND**

TRAFFIC CONTROL POSTS

Post 1N – Close ramp indicated on map

Post 2N - Close ramp indicated on map

# DETOUR ROUTING INSTRUCTIONS (I-295 NB to I-295 NB)\*\*\*

- Take Exit 41B onto US 301 (Chamberlayne Rd) SB
- Continue along US 301 (Chamberlayne Rd) for 0.7
- Turn RIGHT onto Rte 73 (Parham Rd) WB
- Continue along Rte 73 (Parham Rd ) for 1.6 mi.
- Take RIGHT exit onto I-95 NB
- Continue along I-95 for 1.3 mi.
- Take Exit 84B for the I-295 NB access ramp

# DETOUR ROUTING INSTRUCTIONS (I-295 NB to I-95 SB)\*\*\*

- Take Exit 41B onto US 301 (Chamberlayne Rd) SB
- Continue along US 301 (Chamberlayne Rd) for 0.7 mi.
- Turn RIGHT onto Rte 73 (Parham Rd) WB
- Continue along Rte 73 ( Parham Rd) for 1.9 mi.
- Take RIGHT exit onto I-95 SB

#### \*\*\*DETOURS OCCUR SIMULTANEOUSLY

#### CHANGEABLE MESSAGE SIGNS\*\*\*\*

PCMS; I-295 NB, 1.0 mi. prior to Exit 41

Page 1: ROAD | CLOSED | AHEAD

Page 2: FOLLOW | DETOUR

PCMS; I-295 NB, 1.0 mi. prior to Exit 37

Page 1: ACCIDENT | ROAD | CLOSED

Page 2: USE | ALT | ROUTE

CMS I-95 NB MM 46.1

Page 1: ACCIDENT I-295N | ROAD CLOSED | AT EXIT

4

Page 2: USE | ALTERNATE | ROUTE

CMS I-95 NB MM 41.9

Page 1: ACCIDENT I-295N | ROAD CLOSED | AT EXIT


41

Page 2: USE | ALTERNATE | ROUTE









# **COORDINATING AGENCIES**

VDOT TOC – Richmond	Henrico County Police Division	
Virginia State Police – Division 1	Hanover Co. Communications Center	

Intersection	Operated By	Control Type*	Operation Type**
US 301 (Chamberlayne Rd) @ Rte 73 (E Parham Rd)	Henrico County	Remote	U
Rte 73 (E Parham Rd) @ Park Central Dr	Henrico County	Remote	U

<sup>\*</sup> Control Type: Remote or On-Site

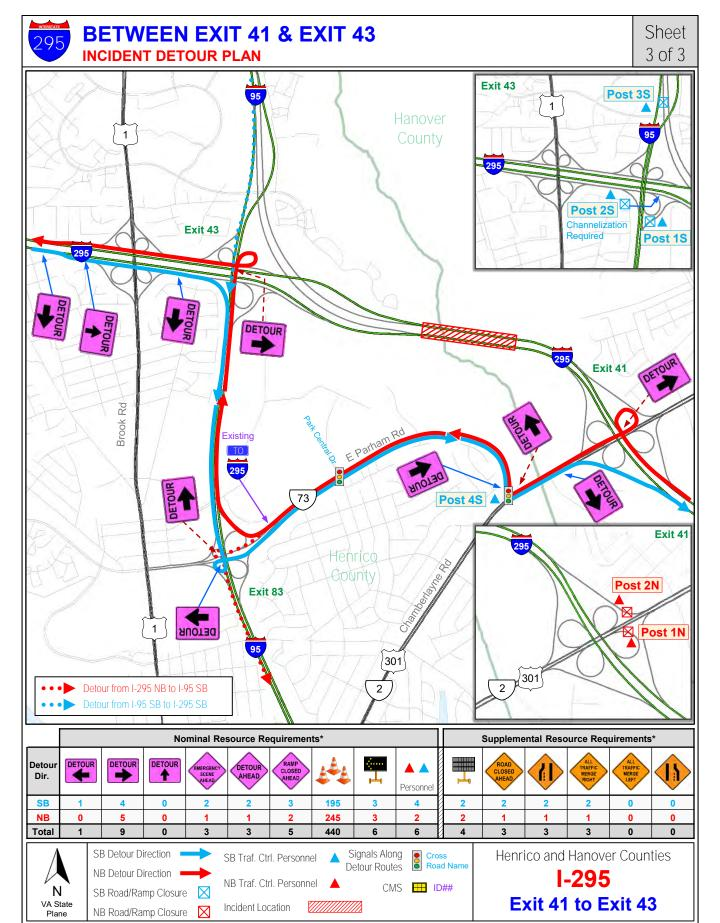








<sup>\*\*</sup> C = Coordinated; U = Uncoordinated; TBC = Time-Base Coordinated









# **I-295 SOUTHBOUND**

# **I-295 NORTHBOUND**

# TRAFFIC CONTROL POSTS

Posts 1S-5S – Close ramp indicated on map

Post 6S - Facilitate left-turn traffic from Spring Hill Rd WB onto US 1 (Brook Rd) SB

Post 7S - Facilitate left-turn traffic from Brook Rd SB onto Rte 73 (Parham Rd) EB

Post 8S - Facilitate left-turn traffic from Parham Rd EB onto US 301/Rte 2 (Chamberlayne Rd) NB

# TRAFFIC CONTROL POSTS

Post 1N - Close ramp indicated on map

Post 2N - Close ramp indicated on map

Post 3N - Close ramp indicated on map

# DETOUR ROUTING INSTRUCTIONS (I-295 SB to I-295 SB)\*\*\*

- Take RIGHT exit for I-95 towards Richmond/Washington
- Take Exit 43D onto US 1 (Brook Rd) SB
- Continue along US 1 (Brook Rd) for 1.4 mi.
- Turn RIGHT onto Rte 73 (E Parham Rd) EB
- Continue along Rte 73 (E Parham Rd) for 2.3 mi.
- Turn LEFT onto US 301 (Chamberlayne Rd) NB
- Continue along Chamberlayne Rd for 0.4 mi.
- Take RIGHT exit for I-295 SB off ramp

# DETOUR ROUTING INSTRUCTIONS (I-95 SB to I-95 SB)\*\*\*

- Take Exit 86B onto Sliding Hill Rd
- Continue along Sliding Hill Rd for 0.5 mi.
- Turn LEFT onto US 1 (Brook Rd) SB
- Continue along US1 (Brook Rd) for 3.6 mi.
- Turn LEFT onto Rte 73 (Parham Rd) EB
- Continue along Rte 73 (Parham Rd) for 0.3 mi.
- Take RIGHT exit onto I-95 SB access ramp

# DETOUR ROUTING INSTRUCTIONS (I-95 SB to I-295 NB)\*\*\*

- Take Exit 86B onto Sliding Hill Rd
- Continue along Sliding Hill Rd for 0.5 mi.
- Turn LEFT onto US 1 (Brook Rd) SB
- Continue along US 1 (Brook Rd) for 1.7 mi.
- Take RIGHT exit onto I-295 NB

# DETOUR ROUTING INSTRUCTIONS (I-95 SB to I-295 SB)\*\*\*

- Take Exit 86B onto Sliding Hill Rd
- Continue along Sliding Hill Rd for 0.5 mi.
- Turn LEFT onto US 1 (Brook Rd) SB
- Continue along US 1 (Brook Rd) for 3.6 mi.
- Turn LEFT onto Rte 73 (E Parham Rd) EB
- Continue along Rte 73 (E Parham Rd) for 2.3 mi.
- Turn LEFT onto US 301 (Chamberlayne Rd) NB
- Continue along Chamberlayne Rd for 0.4 mi.
- Take RIGHT exit for I-295 SB off ramp

\*\*\*DETOURS OCCUR SIMULTANEOUSLY

Post 4N - Close ramp indicated on map

# DETOUR ROUTING INSTRUCTIONS (I-295 NB to I-295 NB)\*\*\*

- Take Exit 41B onto US 301 (Chamberlayne Rd) SB
- Continue along Chamberlayne Rd for 0.7 mi.
- Turn RIGHT onto Rte 73 (Parham Rd) WB
- Continue along Rte 73 (Parham Rd ) for 2.3 mi.
- Take RIGHT exit onto US 1 (Brook Rd) NB
- Continue along US 1 (Brook Rd) for 1.7 mi.
- Take RIGHT exit onto I-295 NB access ramp towards Charlottesville

# DETOUR ROUTING INSTRUCTIONS (I-95 NB to I-95 NB)\*\*\*

- Take RIGHT exit onto Rte 73 (Parham Rd) WB
- Continue along Rte 73 (Parham Rd) for 0.5 mi.
- Turn RIGHT onto US 1 (Brook Rd) NB
- Continue along US 1 (Brook Rd) for 3.6 mi.
- · Turn RIGHT onto Sliding Hill Rd
- · Continue along Sliding Hill Rd for 0.6 mi.
- Take RIGHT exit onto I-95 NB access ramp

# DETOUR ROUTING INSTRUCTIONS (I-95 NB to I-295 NB)\*\*\*

- Take RIGHT exit onto Rte 73 (Parham Rd) WB
- Continue along Rte 73 (Parham Rd) for 0.5 mi.
- Turn RIGHT onto US 1 (Brook Rd) NB
- · Continue along US1 (Brook Rd) for 1.7 mi.
- Take RIGHT exit onto I-295 NB access ramp

\*\*\*DETOURS OCCUR SIMULTANEOUSLY









# **I-295 SOUTHBOUND**

# **I-295 NORTHBOUND**

# DETOUR ROUTING INSTRUCTIONS (I-95 NB to I-295 SB)\*\*\*

- Take Exit 83A onto Rte 73 (E Parham Rd)
- Continue along Rte 73 (E Parham Rd) for 1.7 mi.
- Turn LEFT onto US 301 (Chamberlayne Rd) NB
- Continue along Chamberlayne Rd for 0.4 mi.
- Take RIGHT exit for I-295 SB off ramp

#### \*\*\*DETOURS OCCUR SIMULTANEOUSLY

# CHANGEABLE MESSAGE SIGNS\*\*\*\*

PCMS; I-295 SB, 1.0 mi. prior to Exit 43 D-C-B-A

Page 1: ROAD | CLOSED | AHEAD Page 2: FOLLOW | DETOUR

PCMS; I-295 SB, 2.0 mi. prior to Exit 45 Page 1: ACCIDENT | ROAD | CLOSED

Page 2: DETOUR | AHEAD CMS I-64 EB MM 172.9

Page 1: ACCIDENT I-295S | ROAD CLOSED | AT EXIT

43

Page 2: USE | ALTERNATE | ROUTE

PCMS; US 1 SB near Jeb Stuart Parkway (north side)

Page 1: RAMP TO | I-295 S | CLOSED Page 2: DETOUR | USE | US 1 S

CMS I-95 SB MM 88.4

Page 1: ACCIDENT | ROAD CLOSED | AT EXIT 86

Page 2: FOLLOW | DETOUR

CMS I-95 SB MM 94.4

Page 1: ACCIDENT | ROAD CLOSED | AT EXIT 86

Page 2: USE | ALTERNATE | ROUTE

# CHANGEABLE MESSAGE SIGNS\*\*\*\*

PCMS; I-295 NB, 1.0 mi. prior to Exit 41

Page 1: ROAD | CLOSED | AHEAD

Page 2: FOLLOW | DETOUR

PCMS; I-295 NB, 1.0 mi. prior to Exit 37
Page 1: ACCIDENT | ROAD | CLOSED

Page 2: USE | ALT | ROUTE

PCMS; I-95 NB, 1.0 mi. prior to Exit 83

Page 1: ACCIDENT | ROAD | CLOSED

Page 2: FOLLOW | DETOUR

PCMS; I-95 NB, 1.0 mi. prior to Exit 81

Page 1: ACCIDENT | ROAD | CLOSED

Page 2: DETOUR | AHEAD

CMS I-95 NB MM 66.1

Page 1: ACCIDENT | ROAD CLOSED | AT EXIT 83

Page 2: USE | ALTERNATE | ROUTE

PCMS; I-195 NB at MM 3.8

Page 1: ACCIDENT | I-95 N | CLOSED

Page 2: USE | ALT | ROUTE

CMS I-95 NB MM 46.1; CMS I-95 NB MM 41.9

Page 1: ACCIDENT | I-95 & I-295 | JCT CLOSED

Page 2: USE | ALTERNATE | ROUTE

PCMS; I-64 EB, at Exit 186

Page 1: ACCIDENT | I-95 N | CLOSED

Page 2: USE | ALT | ROUTE

CMS I-64 EB MM 182.0

Page 1: ACCIDENT I-95 N | ROAD CLOSED | AT EXIT

83

Page 2: USE | ALTERNATE | ROUTE

# **COORDINATING AGENCIES**


VDOT TOC – Richmond	Henrico County Police Division	
Virginia State Police – Division 1	Hanover Co. Communications Center	













Sheet 3 of 4

# EXIT 43 – Total Loss of Interchange **INCIDENT DETOUR PLAN**

Intersection	Operated By	Control Type*	Operation Type**
US 301 (Chamberlayne Rd) @ Rte 73 (E Parham Rd)	Henrico County	Remote	U
Rte 73 (E Parham Rd) @ Park Central Dr	Henrico County	Remote	U
Rte 73 (E Parham Rd) @ US 1 (Brook Rd)	VDOT	Remote	С
US 1 (Brook Rd) @ Athens Ave	VDOT	Remote	С
US 1 (Brook Rd) @ Mountain Rd	VDOT	Remote	С
US 1 (Brook Rd) @ Connecticut Ave	VDOT	Remote	С
US 1 (Brook Rd) @ Virginia Center Pkwy	VDOT	Remote	С
US 1 (Brook Rd) @ Technology Park Dr	VDOT	Remote	С
US 1 (Brook Rd) @ Jeb Stuart Pkwy	VDOT	Remote	С
US 1 (Brook Rd) @ Virginia Center Marketplace	VDOT	Remote	С
US 1 (Brook Rd) @ Magnolia Ridge	VDOT	Remote	С
US 1 (Brook Rd) @ Kings Acres Rd	VDOT	Remote	С
US 1 (Brook Rd) @ Sliding Hill Rd	VDOT	Remote	С
Sliding Hill Rd @ Lakeridge Pkwy	VDOT	Remote	С

<sup>\*</sup> Control Type: Remote or On-Site

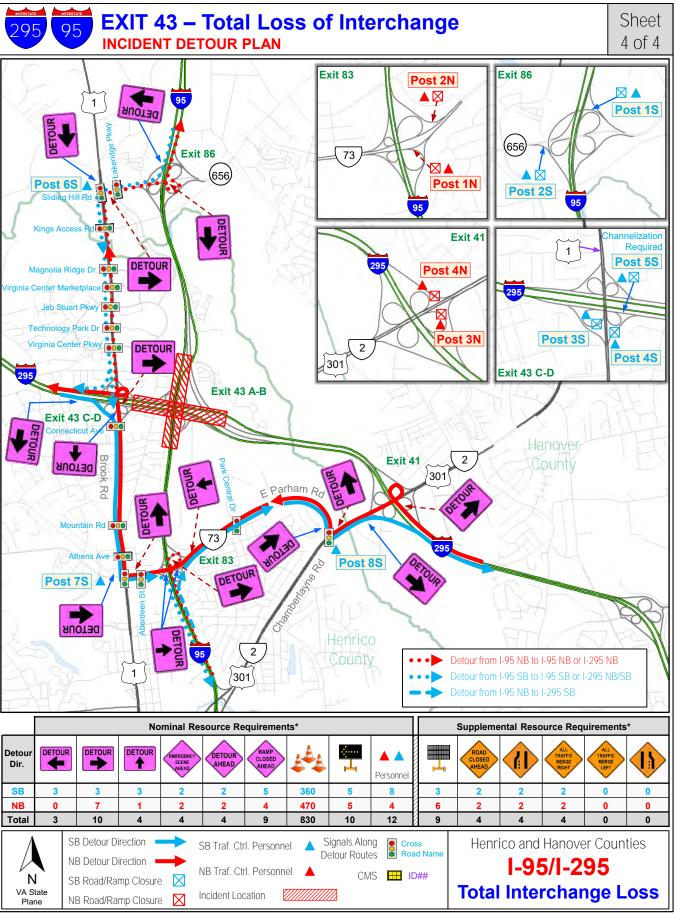








<sup>\*\*</sup> C = Coordinated; U = Uncoordinated; TBC = Time-Base Coordinated









Sheet 1 of 2

# **I-81 SOUTHBOUND**

# TRAFFIC CONTROL POSTS

Post 1S - Close ramp indicated on map

Post 2S – Facilitate left-turn traffic from I-81 SB off-ramp onto US 11 (S Valley Pk) SB

Post 3S – Facilitate left-turn traffic from US 11 (S Valley Pk) SB onto Rte 257 (Friedens Church Rd) EB

# I-81 NORTHBOUND TRAFFIC CONTROL POSTS

Post 1N – Close ramp indicated on map and facilitate leftturn traffic from I-81 NB off-ramp onto Rte 257 (Friedens Church Rd) WB

Post 2N - Close ramp indicated on map

# **DETOUR ROUTING INSTRUCTIONS**

- Take Exit 243 to US 11 (S Valley Pk)
- Immediately merge LEFT for US 11 (S Valley Pk) SB
- Continue along US 11 (S Valley Pk) for 3.2 mi.
- Turn LEFT onto Rte 257 (Friedens Church Rd) EB
- Continue along Rte 257 (Friedens Church Rd) for 0.7 mi.
- Turn RIGHT onto I-81 SB access ramp

# **DETOUR ROUTING INSTRUCTIONS**

- Take Exit 240 to Rte 257 (Friedens Church Rd) WB
- Continue along Rte 257 (Friedens Church Rd) for 0.9 mi.
- Turn RIGHT onto US 11 (S Valley Pk) NB
- Continue along US 11 (S Valley Pk) for 3.1 mi.
- Turn RIGHT for the I-81 access ramps
- Merge LEFT exit for the I-81 NB access ramp

# CHANGEABLE MESSAGE SIGNS\*\*\*\*

PCMS; I-81 SB, 1.0 mi. prior to Exit 243
Page 1: ROAD | CLOSED | AHEAD
Page 2: FOLLOW | DETOUR

PCMS; I-81 SB, 1.0 mi. prior to Exit 247
Page 1: ACCIDENT | ROAD | CLOSED

Page 2: USE | ALT | ROUTE

# CHANGEABLE MESSAGE SIGNS\*\*\*\*

PCMS; I-81 NB, 1.0 mi. prior to Exit 240 Page 1: ROAD | CLOSED | AHEAD Page 2: FOLLOW | DETOUR

CMS ST-I-81 N 230; I-81 NB at MM 230.0

Page 1: ACCIDENT | ROAD CLOSED | AT EXIT 240

Page 2: USE | ALTERNATE | ROUTE

# **COORDINATING AGENCIES**

VDOT TOC, Staunton	Harrisonburg Public Works	
VSP Division 2		
Harrisonburg and Rockingham ECC		

Intersection	Operated By	Control Type*	Operation Type**
Rte 257 (Friedens Church Rd) @ I-81 SB (on/off ramp)	VDOT	Remote	С
Rte 682 (Friedens Church Rd) @ I-81 NB (on/off ramp)	VDOT	Remote	С
US 11 (S Valley Pk) @ Rte 257 (Friedens Church Rd)	VDOT	Remote	U
US 11 (S Valley Pk) @ Rte 704 (Oakwood Dr)	VDOT	On-Site	U
US 11 (S Valley Pk) @ I-81 NB/SB (on/off ramp)	City of Harrisonburg	Remote	С

<sup>\*</sup> Control Type: Remote or On-Site





<sup>\*\*</sup> C = Coordinated; U = Uncoordinated; TBC = Time-Base Coordinated



**Exit 240 to Exit 243** 





Incident Location

Ν

VA State

Plane

SB Road/Ramp Closure

NB Road/Ramp Closure

## **I-81 SOUTHBOUND**

## TRAFFIC CONTROL POSTS

Post 1S – Facilitate left-turn traffic from I-81 SB off-ramp onto US 11 (S Valley Pk) SB

Post 2S – Facilitate left-turn traffic from US 11 (S Valley Pk) SB onto Rte 257 (Friedens Church Rd) EB

#### **DETOUR ROUTING INSTRUCTIONS**

- Take Exit 243 to US 11 (S Valley Pk)
- Immediately merge LEFT for US 11 (S Valley Pk) SB
- Continue along US 11 (S Valley Pk) for 3.2 mi.
- Turn LEFT onto Rte 257 (Friedens Church Rd) EB
- Continue along Rte 257 (Friedens Church Rd) for 0.7 mi.
- Turn RIGHT onto I-81 SB access ramp

#### CHANGEABLE MESSAGE SIGNS\*\*\*\*

PCMS; I-81 SB, 1.0 mi. prior to Exit 243 Page 1: ROAD | CLOSED | AHEAD Page 2: FOLLOW | DETOUR

PCMS; I-81 SB, 1.0 mi. prior to Exit 247
Page 1: ACCIDENT | ROAD | CLOSED

Page 2: USE | ALT | ROUTE

## **I-81 NORTHBOUND**

## TRAFFIC CONTROL POSTS

Post 1N – Close ramp indicated on map and facilitate leftturn traffic from I-81 NB off-ramp onto Rte 257 (Friedens Church Rd) WB

Post 2N – Close ramp indicated on map

#### **DETOUR ROUTING INSTRUCTIONS**

- Take Exit 240 to Rte 257 (Friedens Church Rd) WB
- Continue along Rte 257 (Friedens Church Rd) for 0.9 mi.
- Turn RIGHT onto US 11 (S Valley Pk) NB
- Continue along US 11 (S Valley Pk) for 3.1 mi.
- Turn RIGHT for the I-81 access ramps
- Merge LEFT exit for the I-81 NB access ramp

#### CHANGEABLE MESSAGE SIGNS\*\*\*\*

PCMS; I-81 NB, 1.0 mi. prior to Exit 240
Page 1: ROAD | CLOSED | AHEAD
Page 2: FOLLOW | DETOUR

CMS ST-I-81 N 230; I-81 NB at MM 230.0

Page 1: ACCIDENT | ROAD CLOSED | AT EXIT 243

Page 2: USE | ALTERNATE | ROUTE

## COORDINATING AGENCIES

VDOT TOC, Staunton	Harrisonburg Public Works	
VSP Division 2		
Harrisonburg and Rockingham ECC		

Intersection	Operated By	Control Type*	Operation Type**
Rte 257 (Friedens Church Rd) @ I-81 SB (on/off ramp)	VDOT	Remote	С
Rte 682 (Friedens Church Rd) @ I-81 NB (on/off ramp)	VDOT	Remote	С
US 11 (S Valley Pk) @ Rte 257 (Friedens Church Rd)	VDOT	Remote	U
US 11 (S Valley Pk) @ Rte 704 (Oakwood Dr)	VDOT	On-Site	U
US 11 (S Valley Pk) @ I-81 NB/SB (on/off ramp)	City of Harrisonburg	Remote	С

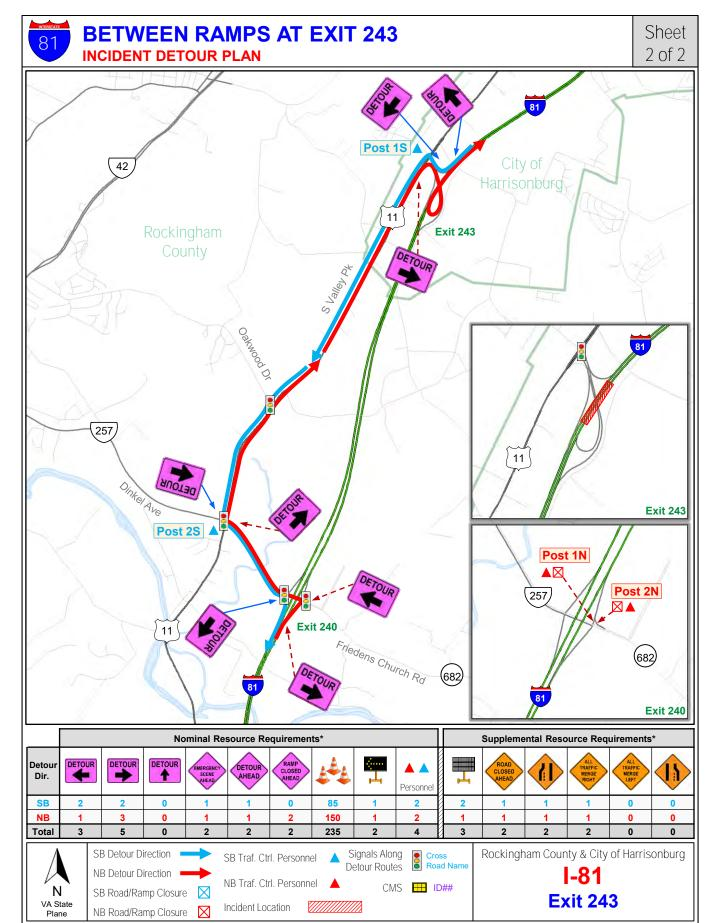
<sup>\*</sup> Control Type: Remote or On-Site







<sup>\*\*</sup> C = Coordinated; U = Uncoordinated; TBC = Time-Base Coordinated









Sheet 1 of 4

## **I-81 SOUTHBOUND**

## TRAFFIC CONTROL POSTS

Post 1S – Close ramp indicated on map

Post 2S – Facilitate left-turn traffic from US 11 (S Main St) SB onto I-81 SB access ramp

Post 3S – Facilitate left-turn traffic from I-81 SB off-ramp onto US 11 (N Valley Pk) SB

Post 4S – Facilitate left-turn traffic from US 11 (S Valley Pk) SB onto Rte 257/Rte 628 (Friedens Church Rd) EB

## **DETOUR ROUTING INSTRUCTIONS**

- Take Exit 251 to US 11 (N Valley Pk)
- For car traffic:
  - o Continue along US 11 (S Main St) for 7.6 mi.
  - o Turn LEFT for the I-81 access ramps
  - o Merge RIGHT for the I-81 SB access ramp
- · For truck traffic:
  - o Continue along US 11 (S Main St) for 10.8 mi.
  - Turn LEFT onto Rte 257/Rte 628 (Friedens Church Rd) EB
  - Continue along Rte 257/Rte 628 (Friedens Church Rd) for 0.8 mi.
  - o Take RIGHT exit for the I-81 SB access ramp

# CHANGEABLE MESSAGE SIGNS\*\*\*\*

PCMS; I-81 SB, 1.0 mi. prior to Exit 251 Page 1: ROAD | CLOSED | AHEAD Page 2: FOLLOW | DETOUR

PCMS; I-81 SB, 5.0 mi. prior to Exit 251 Page 1: ACCIDENT | ROAD | CLOSED

Page 2: DETOUR | AHEAD

PCMS-SB; US 11 SB, 0.25 mi. prior to I-81 access ramps

(Exit 243)

Page 1: TRUCKS | STAY ON | US 11 S

## **I-81 NORTHBOUND**

Post 1N – Close ramp indicated on map

TRAFFIC CONTROL POSTS

Post 2N – Facilitate left-turn traffic from Rte 726 (Stone Spring Rd) EB onto US 33 (E Market St) WB

#### **DETOUR ROUTING INSTRUCTIONS**

- Take Exit 243 to US 11 (S Main St)
- Turn RIGHT onto US 11 (S Main St) NB
- Continue along US 11 (S Main St) for 1.4 mi.
- Turn RIGHT onto Rte 726 (Stone Spring Rd) EB
- Continue along Rte 726 (Stone Spring Rd) for 4.0 mi.
- Turn LEFT onto US 33 (E Market St) WB
- Continue along US 33 (E Market St) for 1.9 mi.
  Take RIGHT exit for the I-81 NB access ramp

#### CHANGEABLE MESSAGE SIGNS\*\*\*\*

PCMS; I-81 NB, 1.0 mi. prior to Exit 243
Page 1: ROAD | CLOSED | AHEAD
Page 2: FOLLOW | DETOUR

CMS ST-I-81 N 230; I-81 NB at MM 230.0

Page 1: ACCIDENT | ROAD CLOSED | AT EXIT 243

Page 2: USE | ALTERNATE | ROUTE

1			
	VDOT TOC, Staunton	Harrisonburg Public Works	
	VSP Division 2		
ı	Harrisonburg and Rockingham ECC		









Intersection	Operated By	Control Type*	Operation Type**
Rte 257 (Friedens Church Rd) @ I-81 SB (on/off ramp)	VDOT	Remote	С
Rte 257 (Dinkel Ave) @ US 11 (S Main St)	VDOT	Remote	U
US 11 (S Main St) @ Rte 704 (Oakwood Dr)	VDOT	On-Site	U
US 11 (S Main St) @ Covenant Dr	City of Harrisonburg	Remote	С
US 11 (S Main St) @ Pleasant Valley Rd	City of Harrisonburg	Remote	С
US 11 (S Main St) @ W Mosby Rd	City of Harrisonburg	Remote	С
US 11 (S Main St) @ Rte 726 (Stone Spring Rd)	City of Harrisonburg	Remote	С
US 11 (S Main St) @ Pleasant Hill Rd	City of Harrisonburg	Remote	С
US 11 (S Main St) @ South Ave	City of Harrisonburg	Remote	С
US 11 (S Main St) @ Rte 253 (Maryland Ave)	City of Harrisonburg	Remote	С
US 11 (S Main St) @ Warsaw Ave	City of Harrisonburg	Remote	С
US 11 (S Main St) @ Grace St	City of Harrisonburg	Remote	С
US 11 (S Main St) @ MLK Way Jr	City of Harrisonburg	Remote	С
US 11 (S Main St) @ US 33 (W Market St)	City of Harrisonburg	Remote	С
US 11 (N Main St) @ W Wolfe St	City of Harrisonburg	Remote	С
US 11 (N Main St) @ W Gay St	City of Harrisonburg	Remote	С
US 11 (N Main St) @ N Mason St	City of Harrisonburg	Remote	С
US 11 (N Main St) @ Washington St	City of Harrisonburg	Remote	С
US 11 (N Main St) @ Vine St	City of Harrisonburg	Remote	С
US 11 (N Valley Pk) @ Kenworth Ln	VDOT	On-Site	U
Rte 726 (Stone Spring Rd) @ Beery Rd	City of Harrisonburg	Remote	С
Rte 726 (Stone Spring Rd) @ Peach Grove Ave	VDOT	Remote	U
Rte 726 (Stone Spring Rd) @ Rte 253 (Port Republic Rd)	VDOT	On-Site	U
Rte 726 (Stone Spring Rd) @ Reservoir St	VDOT	Remote	U
Rte 726 (Stone Spring Rd) @ US 33 (E Market St)	VDOT	Remote	U
US 33 (E Market St) @ Boyers Rd	VDOT	Remote	U
US 33 (E Market St) @ Chestnut Ridge Rd	City of Harrisonburg	Remote	С
US 33 (E Market St) @ Evelyn Byrd Ave	City of Harrisonburg	Remote	С
US 33 (E Market St) @ Country Club Rd	City of Harrisonburg	Remote	С
US 33 (E Market St) @ University Blvd	City of Harrisonburg	Remote	С
US 33 (E Market St) @ Burgess Rd	City of Harrisonburg	Remote	С

<sup>\*</sup> Control Type: Remote or On-Site



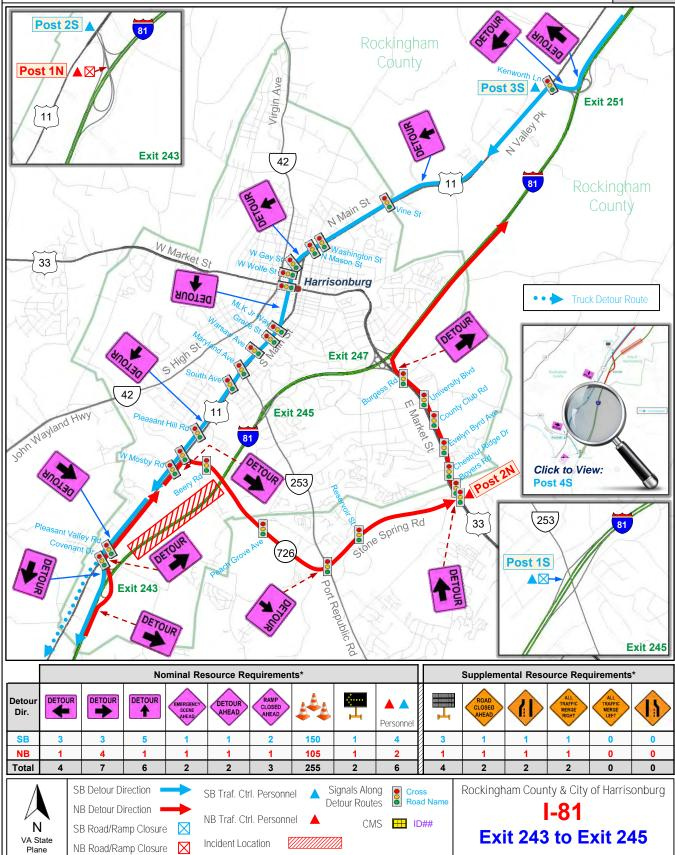






<sup>\*\*</sup> C = Coordinated; U = Uncoordinated; TBC = Time-Base Coordinated

Sheet 3 of 4









Signals Along

Detour Routes

CMS

**Ⅲ** ID##



Rockingham County & City of Harrisonburg

**I-81** 

**Exit 243 to Exit 245** 





SB Traf. Ctrl. Personnel

NB Traf. Ctrl. Personnel

Incident Location

SB Detour Direction

NB Detour Direction

SB Road/Ramp Closure

NB Road/Ramp Closure

Ν

VA State

Plane

Sheet 1 of 4

# **I-81 SOUTHBOUND**

## TRAFFIC CONTROL POSTS

Post 1S – Close ramp indicated on map

Post 2S – Facilitate left-turn traffic from US 33 (E Market St) WB onto MLK Jr Way WB

Post 3S – Facilitate left-turn traffic from MLK Jr Way WB onto US 11 (S Main St) SB

Post 4S – Facilitate left-turn traffic from US 11 (S Main St) SB onto I-81 SB access ramp

Post 5S – Facilitate left-turn traffic from US 11 (S Valley Pk) SB onto Rte 257/Rte 628 (Friedens Church Rd)

## **DETOUR ROUTING INSTRUCTIONS**

- Take Exit 247 to US 33 (E Market St) WB
- Continue along US 33 (E Market St) for 0.1 mi.
- Turn LEFT onto MLK Jr Way WB
- Continue along MLK Jr Way for 1.2 mi.
- Turn LEFT onto US 11 (N Valley Pk) SB
- · For car traffic:
  - o Continue along US 11 (S Main St) for 3.3 mi.
  - o Turn LEFT for the I-81 access ramps
  - o Merge RIGHT for the I-81 SB access ramp
- For truck traffic:
  - o Continue along US 11 (S Main St) for 6.5 mi.
  - o Turn LEFT onto Rte 257/Rte 628 (Friedens Church Rd) EB
  - Continue along Rte 257/Rte 628 (Friedens Church Rd) for 0.8 mi.
  - o Take RIGHT exit for the I-81 SB access ramp

# **CHANGEABLE MESSAGE SIGNS\*\*\*\***

PCMS; I-81 SB, 1.0 mi. prior to Exit 247 Page 1: ROAD | CLOSED | AHEAD

Page 2: FOLLOW | DETOUR

PCMS; I-81 SB, 2.0 mi. prior to Exit 251 Page 1: ACCIDENT | ROAD | CLOSED

Page 2: USE | ALT | ROUTE

PCMS-SB; US 11 SB, 0.25 mi. prior to I-81 access ramps

(Exit 243)

Page 1: TRUCKS | STAY ON | US 11 S

# **I-81 NORTHBOUND**

TRAFFIC CONTROL POSTS

Post 1N – Close ramp indicated on map

Post 2N – Facilitate left-turn traffic from Rte 726 (Stone Spring Rd) EB onto US 33 (E Market St) WB

## **DETOUR ROUTING INSTRUCTIONS**

- Take Exit 243 to US 11 (S Main St)
- Turn RIGHT onto US 11 (S Main St) NB
- For normal car/truck traffic:
  - o Continue along US 11 (S Main St) for 1.4 mi.
  - o Turn RIGHT onto Rte 726 (Stone Spring Rd) EB
  - Continue along Rte 726 (Stone Spring Rd) for 4.0 mi.
  - o Turn LEFT onto US 33 (E Market St) WB
  - o Continue along US 33 (E Market St) for 1.9 mi.
  - o Take RIGHT exit for the I-81 NB access ramp
- For car traffic (under stringent situation):
  - o Continue along US 11 (S Main St) for 7.5 mi.
  - o Turn RIGHT for the I-81 access ramps
  - o Keep STRAIGHT for the I-81 NB access ramp

# CHANGEABLE MESSAGE SIGNS\*\*\*\*

PCMS; I-81 NB, 1.0 mi. prior to Exit 243
Page 1: ROAD | CLOSED | AHEAD
Page 2: FOLLOW | DETOUR

CMS ST-I-81 N 230; I-81 NB at MM 230.0

Page 1: ACCIDENT | ROAD CLOSED | AT EXIT 243

Page 2: USE | ALTERNATE | ROUTE

VDOT TOC, Staunton	Harrisonburg Public Works	
VSP Division 2		
Harrisonburg and Rockingham ECC		









Intersection	Operated By	Control Type*	Operation Type**
Rte 257 (Friedens Church Rd) @ I-81 SB (on/off ramp)	VDOT	Remote	С
Rte 257 (Dinkel Ave) @ US 11 (S Main St)	VDOT	Remote	U
US 11 (S Main St) @ Rte 704 (Oakwood Dr)	VDOT	On-Site	U
US 11 (S Main St) @ Covenant Dr	City of Harrisonburg	Remote	С
US 11 (S Main St) @ Pleasant Valley Rd	City of Harrisonburg	Remote	С
US 11 (S Main St) @ W Mosby Rd	City of Harrisonburg	Remote	С
US 11 (S Main St) @ Rte 726 (Stone Spring Rd)	City of Harrisonburg	Remote	С
US 11 (S Main St) @ Pleasant Hill Rd	City of Harrisonburg	Remote	С
US 11 (S Main St) @ South Ave	City of Harrisonburg	Remote	С
US 11 (S Main St) @ Rte 253 (Maryland Ave)	City of Harrisonburg	Remote	С
US 11 (S Main St) @ Warsaw Ave	City of Harrisonburg	Remote	С
US 11 (S Main St) @ Grace St	City of Harrisonburg	Remote	С
US 11 (S Main St) @ MLK Jr Way	City of Harrisonburg	Remote	С
US 11 (S Main St) @ E Bruce St	City of Harrisonburg	Remote	С
US 11 (S Main St) @ E Water St	City of Harrisonburg	Remote	С
US 11 (S Main St) @ US 33 (E Market St)	City of Harrisonburg	Remote	С
US 11 (N Main St) @ E Elizabeth St	City of Harrisonburg	Remote	С
US 11 (N Main St) @ E Wolfe St	City of Harrisonburg	Remote	С
US 11 (N Main St) @ E Gay St	City of Harrisonburg	Remote	С
US 11 (N Main St) @ N Liberty St	City of Harrisonburg	Remote	С
US 11 (N Main St) @ N Mason St	City of Harrisonburg	Remote	С
US 11 (N Main St) @ Washington St	City of Harrisonburg	Remote	С
US 11 (N Main St) @ Kenworth Ln	City of Harrisonburg	Remote	С
MLK Jr Way @ S Mason Ct	City of Harrisonburg	Remote	С
MLK Jr Way @ Paul St	City of Harrisonburg	Remote	С
MLK Jr Way @ Mountain View Dr	City of Harrisonburg	Remote	С
MLK Jr Way @ US 33 (E Market St)	City of Harrisonburg	Remote	С
US 33 (E Market St) @ Burgess Rd	City of Harrisonburg	Remote	С
US 33 (E Market St) @ University Blvd	City of Harrisonburg	Remote	С
US 33 (E Market St) @ Country Club Rd	City of Harrisonburg	Remote	С
US 33 (E Market St) @ Evelyn Byrd Ave	City of Harrisonburg	Remote	С
US 33 (E Market St) @ Chestnut Ridge Rd	City of Harrisonburg	Remote	С
US 33 (E Market St) @ Boyers Rd	VDOT	Remote	U
US 33 (E Market St) @ Rte 726 (Stone Spring Rd)	VDOT	Remote	U
Rte 726 (Stone Spring Rd) @ Reservoir St	VDOT	Remote	U
Rte 726 (Stone Spring Rd) @ Rte 253 (Port Republic Rd)	VDOT	On-Site	U
Rte 726 (Stone Spring Rd) @ Peach Grove Ave	VDOT	Remote	U
Rte 726 (Stone Spring Rd) @ Beery Rd	City of Harrisonburg	Remote	С

<sup>\*</sup> Control Type: Remote or On-Site



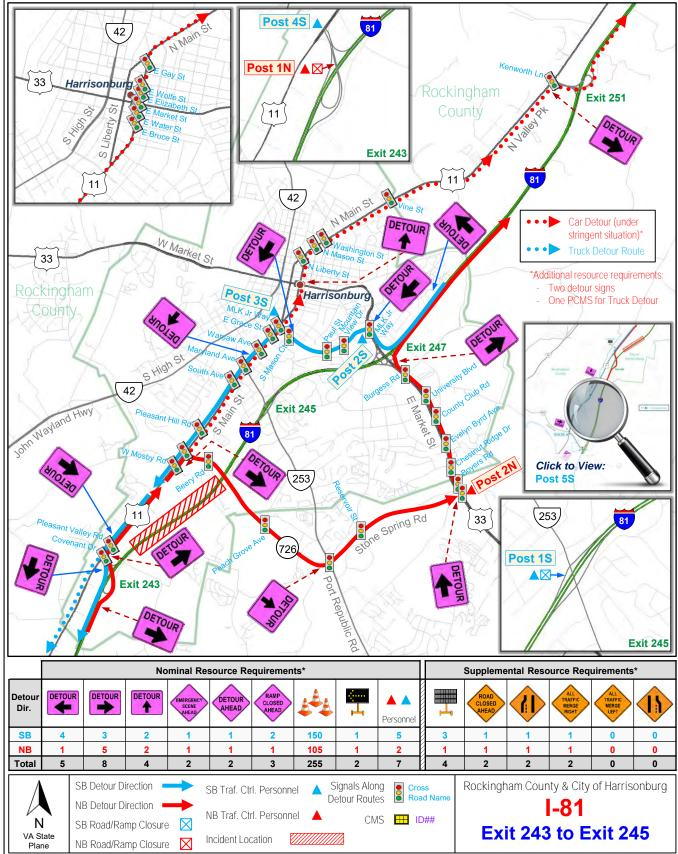






<sup>\*\*</sup> C = Coordinated; U = Uncoordinated; TBC = Time-Base Coordinated

Sheet 3 of 4









Signals Along

Detour Routes

CMS

**Ⅲ** ID##



Rockingham County & City of Harrisonburg

**I-81** 

**Exit 243 to Exit 245** 





SB Traf. Ctrl. Personnel

NB Traf. Ctrl. Personnel

Incident Location

SB Detour Direction

NB Detour Direction

SB Road/Ramp Closure

NB Road/Ramp Closure

Ν

VA State

Plane

## **I-81 SOUTHBOUND**

## TRAFFIC CONTROL POSTS

Post 1S – Facilitate thru traffic from the I-81 SB off-ramp onto I-81 SB on-ramp

#### **DETOUR ROUTING INSTRUCTIONS**

- Take Exit 245 to Rte 253 (Port Republic Rd)
- Proceed STRAIGHT onto I-81 SB access ramp

#### CHANGEABLE MESSAGE SIGNS\*\*\*\*

PCMS; I-81 SB, 1.0 mi. prior to Exit 245 Page 1: ROAD | CLOSED | AHEAD Page 2: FOLLOW | DETOUR

PCMS; I-81 SB, 1.0 mi. prior to Exit 247
Page 1: ACCIDENT | ROAD | CLOSED

Page 2: DETOUR | AHEAD

#### **I-81 NORTHBOUND**

## TRAFFIC CONTROL POSTS

Post 1N – Facilitate thru traffic from the I-81 NB off-ramp onto I-81 NB on-ramp

#### **DETOUR ROUTING INSTRUCTIONS**

- Take Exit 245 to Rte 253 (Port Republic Rd)
- Proceed STRAIGHT onto I-81 NB access ramp

## CHANGEABLE MESSAGE SIGNS\*\*\*\*

PCMS; I-81 NB, 1.0 mi. prior to Exit 245 Page 1: ROAD | CLOSED | AHEAD Page 2: FOLLOW | DETOUR PCMS; I-81 NB, 1.0 mi. prior to Exit 243

PCMS; I-81 NB, 1.0 mi. prior to Exit 243

Page 1: ACCIDENT | ROAD | CLOSED

Page 2: DETOUR | AHEAD

#### COORDINATING AGENCIES

VDOT TOC, Staunton	
VSP Division 2	
Harrisonburg Public Works	

Intersection	Operated By	Control Type*	Operation Type**
I-81 SB @ Rte 253 (Port Republic Rd)	City of Harrisonburg	Remote	С
I-81 NB @ Rte 253 (Port Republic Rd)	City of Harrisonburg	Remote	С

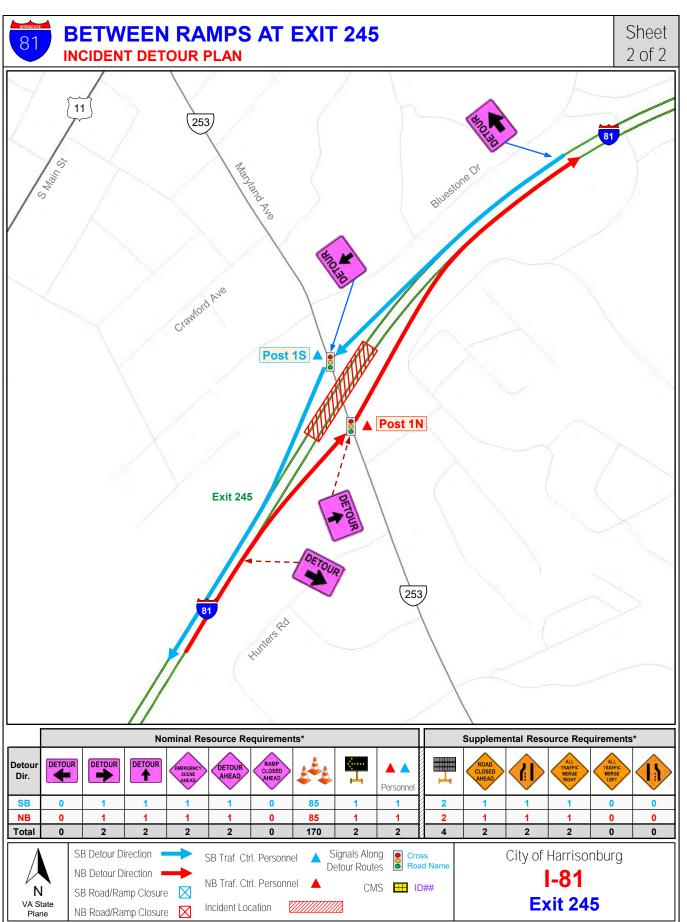
<sup>\*</sup> Control Type: Remote or On-Site







<sup>\*\*</sup> C = Coordinated; U = Uncoordinated; TBC = Time-Base Coordinated









Sheet 1 of 4

# **I-81 SOUTHBOUND**

## TRAFFIC CONTROL POSTS

Post 1S - Close ramp indicated on map

Post 2S – Facilitate left-turn traffic from US 11 (S Main St) SB onto Rte 253 (Port Republic Rd) SB

Post 3S – Facilitate left-turn traffic from I-81 SB off-ramp onto US 11 (N Valley Pk) SB

Post 4S – Facilitate left-turn traffic from US 11 (S Valley Pk) SB onto Rte 257/Rte 628 (Friedens Church Rd) EB

#### **DETOUR ROUTING INSTRUCTIONS**

- Take Exit 251 to US 11 (N Valley Pk)
- For car traffic:
  - o Continue along US 11 (S Main St) for 5.1 mi.
  - o Turn LEFT on Rte 253 (Port Republic Rd) SB
  - Continue along Rte 253 (Port Republic Rd) for 0.5
     mi
  - o Take RIGHT exit for the I-81 SB access ramp
- · For truck traffic:
  - o Continue along US 11 (S Main St) for 10.8 mi.
  - Turn LEFT onto Rte 257/Rte 628 (Friedens Church Rd) EB
  - Continue along Rte 257/Rte 628 (Friedens Church Rd) for 0.8 mi.
  - o Take RIGHT exit for the I-81 SB access ramp

#### CHANGEABLE MESSAGE SIGNS\*\*\*\*

PCMS; I-81 SB, 1.0 mi. prior to Exit 251 Page 1: ROAD | CLOSED | AHEAD Page 2: FOLLOW | DETOUR

PCMS; I-81 SB, 5.0 mi. prior to Exit 251 Page 1: ACCIDENT | ROAD | CLOSED

Page 2: DETOUR | AHEAD

PCMS-SB; US 11 SB, 0.25 mi. prior to Rte 253 Page 1: TRUCKS | STAY ON | US 11 S

### **I-81 NORTHBOUND**

TRAFFIC CONTROL POSTS

Post 1N - Close ramp indicated on map

Post 2N – Facilitate left-turn traffic from Rte 726 (Stone Spring Rd) EB onto US 33 (E Market St) WB

### **DETOUR ROUTING INSTRUCTIONS**

- Take Exit 243 to US 11 (S Main St)
- Turn RIGHT onto US 11 (S Main St) NB
- Continue along US 11 (S Main St) for 1.4 mi.
- Turn RIGHT onto Rte 726 (Stone Spring Rd) EB
- Continue along Rte 726 (Stone Spring Rd) for 4.0 mi.
  Turn LEFT onto US 33 (E Market St) WB
- Continue along US 33 (E Market St) for 1.9 mi.
- Take RIGHT exit for the I-81 NB access ramp

#### CHANGEABLE MESSAGE SIGNS\*\*\*\*

PCMS; I-81 NB, 1.0 mi. prior to Exit 243 Page 1: ROAD | CLOSED | AHEAD Page 2: FOLLOW | DETOUR

CMS ST-I-81 N 230; I-81 NB at MM 230.0

Page 1: ACCIDENT | ROAD CLOSED | AT EXIT 245

Page 2: USE | ALTERNATE | ROUTE

VDOT TOC, Staunton	Harrisonburg Public Works	
VSP Division 2		
Harrisonburg and Rockingham ECC		









Intersection	Operated By	Control Type*	Operation Type**
Rte 257 (Friedens Church Rd) @ I-81 SB (on/off ramp)	VDOT	Remote	С
Rte 257 (Dinkel Ave) @ US 11 (S Main St)	VDOT	Remote	U
US 11 (S Main St) @ Rte 704 (Oakwood Dr)	VDOT	On-Site	U
US 11 (S Main St) @ Covenant Dr	City of Harrisonburg	Remote	С
US 11 (S Main St) @ Pleasant Valley Rd	City of Harrisonburg	Remote	С
US 11 (S Main St) @ W Mosby Rd	City of Harrisonburg	Remote	С
US 11 (S Main St) @ Rte 726 (Stone Spring Rd)	City of Harrisonburg	Remote	С
US 11 (S Main St) @ Pleasant Hill Rd	City of Harrisonburg	Remote	С
US 11 (S Main St) @ South Ave	City of Harrisonburg	Remote	С
US 11 (S Main St) @ Rte 253 (Maryland Ave)	City of Harrisonburg	Remote	С
Rte 253 (Maryland Ave) @ I-81 SB (on/off ramp)	City of Harrisonburg	Remote	С
US 11 (S Main St) @ Warsaw Ave	City of Harrisonburg	Remote	С
US 11 (S Main St) @ Grace St	City of Harrisonburg	Remote	С
US 11 (S Main St) @ MLK Way Jr	City of Harrisonburg	Remote	С
US 11 (S Main St) @ US 33 (W Market St)	City of Harrisonburg	Remote	С
US 11 (N Main St) @ W Wolfe St	City of Harrisonburg	Remote	С
US 11 (N Main St) @ W Gay St	City of Harrisonburg	Remote	С
US 11 (N Main St) @ N Mason St	City of Harrisonburg	Remote	С
US 11 (N Main St) @ Washington St	City of Harrisonburg	Remote	С
US 11 (N Main St) @ Vine St	City of Harrisonburg	Remote	С
US 11 (N Valley Pk) @ Kenworth Ln	VDOT	On-Site	U
Rte 726 (Stone Spring Rd) @ Beery Rd	City of Harrisonburg	Remote	С
Rte 726 (Stone Spring Rd) @ Peach Grove Ave	VDOT	Remote	U
Rte 726 (Stone Spring Rd) @ Rte 253 (Port Republic Rd)	VDOT	On-Site	U
Rte 726 (Stone Spring Rd) @ Reservoir St	VDOT	Remote	U
Rte 726 (Stone Spring Rd) @ US 33 (E Market St)	VDOT	Remote	U
US 33 (E Market St) @ Boyers Rd	VDOT	Remote	U
US 33 (E Market St) @ Chestnut Ridge Rd	City of Harrisonburg	Remote	С
US 33 (E Market St) @ Evelyn Byrd Ave	City of Harrisonburg	Remote	С
US 33 (E Market St) @ Country Club Rd	City of Harrisonburg	Remote	С
US 33 (E Market St) @ University Blvd	City of Harrisonburg	Remote	С
US 33 (E Market St) @ Burgess Rd	City of Harrisonburg	Remote	С

<sup>\*</sup> Control Type: Remote or On-Site

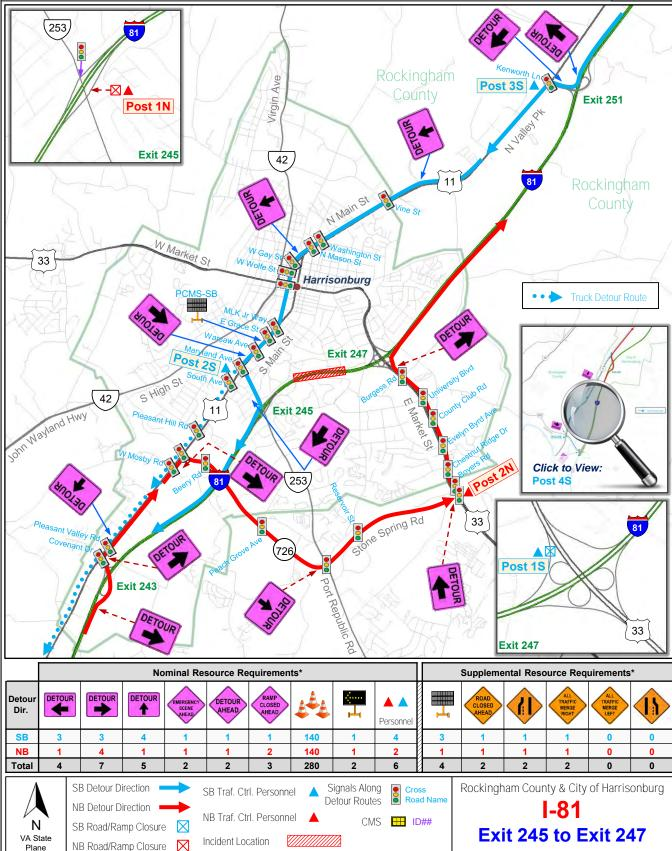






<sup>\*\*</sup> C = Coordinated; U = Uncoordinated; TBC = Time-Base Coordinated

Sheet 3 of 4









CMS

**Ⅲ** ID##



**Exit 245 to Exit 247** 





Ν

VA State

Plane

SB Road/Ramp Closure

NB Road/Ramp Closure

NB Traf. Ctrl. Personnel

Incident Location

Sheet 1 of 4

# I-81 SOUTHBOUND

## TRAFFIC CONTROL POSTS

Post 1S – Close ramp indicated on map

Post 2S – Facilitate left-turn traffic from US 33 (E Market St) WB onto MLK Jr Way WB

Post 3S – Facilitate left-turn traffic from MLK Jr Way WB onto US 11 (S Main St) SB

Post 4S – Facilitate left-turn traffic from US 11 (S Main St) SB onto Rte 253 (Port Republic Rd) SB

Post 5S – Facilitate left-turn traffic from US 11 (S Valley Pk) SB onto Rte 257/Rte 628 (Friedens Church Rd)

#### **DETOUR ROUTING INSTRUCTIONS**

- Take Exit 247 to US 33 (E Market St) WB
- Continue along US 33 (E Market St) for 0.1 mi.
- Turn LEFT onto MLK Jr Way WB
- Continue along MLK Jr Way for 1.2 mi.
- Turn LEFT onto US 11 (N Valley Pk) SB
- For car traffic:
  - o Continue along US 11 (S Main St) for 0.6 mi.
  - o Turn LEFT on Rte 253 (Port Republic Rd) SB
  - Continue along Rte 253 (Port Republic Rd) for 0.5 mi.
  - o Take RIGHT exit for the I-81 SB access ramp
- For truck traffic:
  - o Continue along US 11 (S Main St) for 3.2 mi.
  - Turn LEFT onto Rte 257/Rte 628 (Friedens Church Rd) EB
  - Continue along Rte 257/Rte 628 (Friedens Church Rd) for 0.8 mi.
  - o Take RIGHT exit for the I-81 SB access ramp

#### CHANGEABLE MESSAGE SIGNS\*\*\*\*

PCMS; I-81 SB, 1.0 mi. prior to Exit 247 Page 1: ROAD | CLOSED | AHEAD Page 2: FOLLOW | DETOUR

PCMS; I-81 SB, 2.0 mi. prior to Exit 251 Page 1: ACCIDENT | ROAD | CLOSED

Page 2: USE | ALT | ROUTE

PCMS-SB; US 11 SB, 0.25 mi. prior to Rte 253

Page 1: TRUCKS | STAY ON | US 11 S

## **I-81 NORTHBOUND**

TRAFFIC CONTROL POSTS

Post 1N - Close ramp indicated on map

Post 2N – Facilitate left-turn traffic from Rte 726 (Stone Spring Rd) EB onto US 33 (E Market St) WB

## **DETOUR ROUTING INSTRUCTIONS**

- Take Exit 243 to US 11 (S Main St)
- Turn RIGHT onto US 11 (S Main St) NB
- For normal car/truck traffic:
  - o Continue along US 11 (S Main St) for 1.4 mi.
  - o Turn RIGHT onto Rte 726 (Stone Spring Rd) EB
  - Continue along Rte 726 (Stone Spring Rd) for 4.0 mi.
  - o Turn LEFT onto US 33 (E Market St) WB
  - o Continue along US 33 (E Market St) for 1.9 mi.
  - o Take RIGHT exit for the I-81 NB access ramp
- For car traffic (under stringent situation):
  - o Continue along US 11 (S Main St) for 7.5 mi.
  - o Turn RIGHT for the I-81 access ramps
  - o Keep STRAIGHT for the I-81 NB access ramp

#### CHANGEABLE MESSAGE SIGNS\*\*\*\*

PCMS; I-81 NB, 1.0 mi. prior to Exit 243

Page 1: ROAD | CLOSED | AHEAD

Page 2: FOLLOW | DETOUR

CMS ST-I-81 N 230; I-81 NB at MM 230.0

Page 1: ACCIDENT | ROAD CLOSED | AT EXIT 245

Page 2: USE | ALTERNATE | ROUTE

PCMS-NB; US 11 NB, 0.25 mi. prior to Rte 726 (deploy

under stringent situation)

Page 1: CARS | STAY ON | US 11 N Page 2: TRUCKS | NEXT | RIGHT

VDOT TOC, Staunton	Harrisonburg Public Works	
VSP Division 2		
Harrisonburg and Rockingham ECC		











Sheet 2 of 4

Intersection	Operated By	Control Type*	Operation Type**
Rte 257 (Friedens Church Rd) @ I-81 SB (on/off ramp)	VDOT	Remote	С
Rte 257 (Dinkel Ave) @ US 11 (S Main St)	VDOT	Remote	U
US 11 (S Main St) @ Rte 704 (Oakwood Dr)	VDOT	On-Site	U
US 11 (S Main St) @ Covenant Dr	City of Harrisonburg	Remote	С
US 11 (S Main St) @ Pleasant Valley Rd	City of Harrisonburg	Remote	С
US 11 (S Main St) @ W Mosby Rd	City of Harrisonburg	Remote	С
US 11 (S Main St) @ Rte 726 (Stone Spring Rd)	City of Harrisonburg	Remote	С
US 11 (S Main St) @ Pleasant Hill Rd	City of Harrisonburg	Remote	С
US 11 (S Main St) @ South Ave	City of Harrisonburg	Remote	С
US 11 (S Main St) @ Rte 253 (Maryland Ave)	City of Harrisonburg	Remote	С
Rte 253 (Maryland Ave) @ I-81 SB (on/off ramp)	City of Harrisonburg	Remote	С
US 11 (S Main St) @ Warsaw Ave	City of Harrisonburg	Remote	С
US 11 (S Main St) @ Grace St	City of Harrisonburg	Remote	С
US 11 (S Main St) @ MLK Jr Way	City of Harrisonburg	Remote	С
US 11 (S Main St) @ E Bruce St	City of Harrisonburg	Remote	С
US 11 (S Main St) @ E Water St	City of Harrisonburg	Remote	С
US 11 (S Main St) @ US 33 (E Market St)	City of Harrisonburg	Remote	С
US 11 (N Main St) @ E Elizabeth St	City of Harrisonburg	Remote	С
US 11 (N Main St) @ E Wolfe St	City of Harrisonburg	Remote	С
US 11 (N Main St) @ E Gay St	City of Harrisonburg	Remote	С
US 11 (N Main St) @ N Liberty St	City of Harrisonburg	Remote	С
US 11 (N Main St) @ N Mason St	City of Harrisonburg	Remote	С
US 11 (N Main St) @ Washington St	City of Harrisonburg	Remote	С
US 11 (N Main St) @ Kenworth Ln	City of Harrisonburg	Remote	С
MLK Jr Way @ S Mason Ct	City of Harrisonburg	Remote	С
MLK Jr Way @ Paul St	City of Harrisonburg	Remote	С
MLK Jr Way @ Mountain View Dr	City of Harrisonburg	Remote	С
MLK Jr Way @ US 33 (E Market St)	City of Harrisonburg	Remote	С
US 33 (E Market St) @ Burgess Rd	City of Harrisonburg	Remote	С
US 33 (E Market St) @ University Blvd	City of Harrisonburg	Remote	С
US 33 (E Market St) @ Country Club Rd	City of Harrisonburg	Remote	С
US 33 (E Market St) @ Evelyn Byrd Ave	City of Harrisonburg	Remote	С
US 33 (E Market St) @ Chestnut Ridge Rd	City of Harrisonburg	Remote	С
US 33 (E Market St) @ Boyers Rd	VDOT	Remote	U
US 33 (E Market St) @ Rte 726 (Stone Spring Rd)	VDOT	Remote	U
Rte 726 (Stone Spring Rd) @ Reservoir St	VDOT	Remote	U
Rte 726 (Stone Spring Rd) @ Rte 253 (Port Republic Rd)	VDOT	On-Site	U
Rte 726 (Stone Spring Rd) @ Peach Grove Ave	VDOT	Remote	U
Rte 726 (Stone Spring Rd) @ Beery Rd	City of Harrisonburg	Remote	С

<sup>\*</sup> Control Type: Remote or On-Site



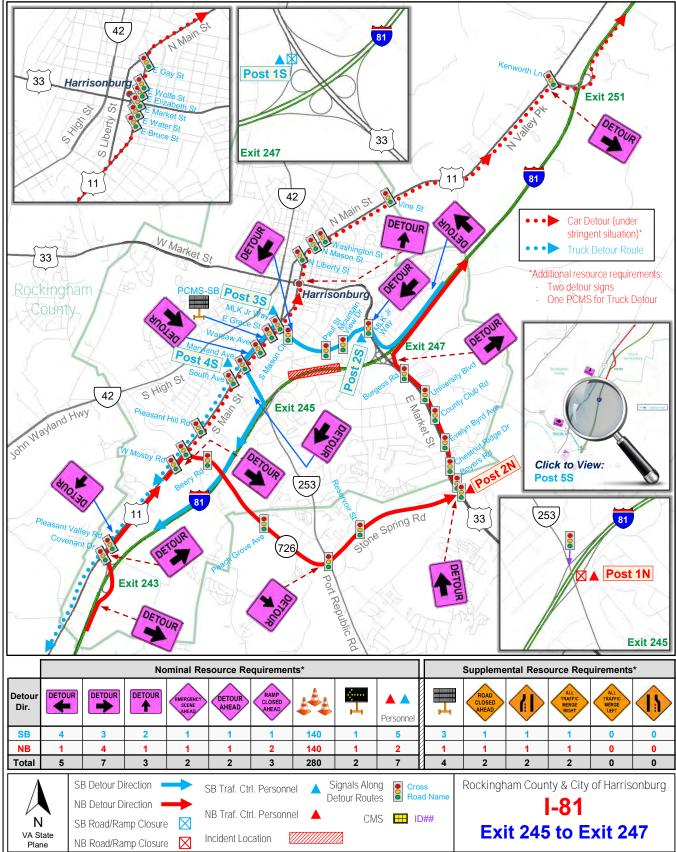






<sup>\*\*</sup> C = Coordinated; U = Uncoordinated; TBC = Time-Base Coordinated

Sheet 3 of 4









Detour Routes

CMS

**Ⅲ** ID##



**I-81** 

**Exit 245 to Exit 247** 





NB Traf. Ctrl. Personnel

Incident Location

NB Detour Direction

SB Road/Ramp Closure

NB Road/Ramp Closure

Ν

VA State

Plane

## INCIDENT DETOUR PLAN 1 of 4 **I-81 NORTHBOUND I-81 SOUTHBOUND** TRAFFIC CONTROL POSTS TRAFFIC CONTROL POSTS Post 1S – Facilitate left-turn traffic from I-81 SB off-ramp Post 1N – Close ramp indicated on map onto US 11 (N Valley Pk) SB Post 2S – Facilitate left-turn traffic from US 11 (S Main St) SB onto Rte 253 (Port Republic Rd) SB Post 3S – Facilitate left-turn traffic from US 11 (S Valley Pk) SB onto Rte 257/Rte 628 (Friedens Church Rd) EB **DETOUR ROUTING INSTRUCTIONS** DETOUR ROUTING INSTRUCTIONS • Take Exit 251 to US 11 (N Valley Pk) • Take Exit 243 to US 11 (S Main St) Turn LEFT onto US 11 (N Valley Pk) SB • Turn RIGHT onto US 11 (S Main St) NB • Continue along US 11 (N Valley Pk) for 3.7 mi. • Continue along US 11 (S Main St) for 7.5 mi. • Turn RIGHT onto E Gay St WB • Turn RIGHT for the I-81 access ramps • Continue along E Gay St for 0.1 mi. Merge LEFT for the I-81 NB access ramp Turn LEFT onto Rte 42 (S High St) SB • Continue along Rte 42 (S High St) for 1.1 mi. • Turn LEFT onto Rte 253 (Port Republic Rd) SB • Continue along Rte 253 (Port Republic Rd) for 0.9 mi. • Turn RIGHT onto I-81 SB access ramp CHANGEABLE MESSAGE SIGNS\*\*\*\* CHANGEABLE MESSAGE SIGNS\*\*\*\* PCMS; I-81 SB, 1.0 mi. prior to Exit 251 PCMS; I-81 NB, 1.0 mi. prior to Exit 243 Page 1: ROAD | CLOSED | AHEAD Page 1: ROAD | CLOSED | AHEAD

Page 2: FOLLOW | DETOUR

PCMS; I-81 SB, 5.0 mi. prior to Exit 251 Page 1: ACCIDENT | ROAD | CLOSED

Page 2: DETOUR | AHEAD

PCMS-SB; US 11 SB, 0.25 mi. prior to Rte 253 Page 1: TRUCKS | STAY ON | US 11 S

Page 2: FOLLOW | DETOUR

CMS ST-I-81 N 230; I-81 NB at MM 230.0

Page 1: ACCIDENT | ROAD CLOSED | AT EXIT 247

Page 2: USE | ALTERNATE | ROUTE

VDOT TOC, Staunton	Harrisonburg Public Works	
VSP Division 2		
Harrisonburg and Rockingham ECC		









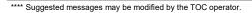
Intersection	Operated By	Control Type*	Operation Type**
Rte 257 (Friedens Church Rd) @ I-81 SB (on/off ramp)	VDOT	Remote	С
Rte 257 (Dinkel Ave) @ US 11 (S Main St)	VDOT	Remote	U
US 11 (S Main St) @ Rte 704 (Oakwood Dr)	VDOT	On-Site	U
US 11 (S Main St) @ Covenant Dr	City of Harrisonburg	Remote	С
US 11 (S Main St) @ Pleasant Valley Rd	City of Harrisonburg	Remote	С
US 11 (S Main St) @ W Mosby Rd	City of Harrisonburg	Remote	С
US 11 (S Main St) @ Rte 726 (Stone Spring Rd)	City of Harrisonburg	Remote	С
US 11 (S Main St) @ Pleasant Hill Rd	City of Harrisonburg	Remote	С
US 11 (S Main St) @ South Ave	City of Harrisonburg	Remote	С
US 11 (S Main St) @ Rte 253 (Maryland Ave)	City of Harrisonburg	Remote	С
Rte 253 (Maryland Ave) @ I-81 SB (on/off ramp)	City of Harrisonburg	Remote	С
US 11 (S Main St) @ Warsaw Ave	City of Harrisonburg	Remote	С
US 11 (S Main St) @ Grace St	City of Harrisonburg	Remote	С
US 11 (S Main St) @ MLK Way Jr	City of Harrisonburg	Remote	С
US 11 (S Main St) @ US 33 (W Market St)	City of Harrisonburg	Remote	С
US 11 (N Main St) @ W Wolfe St	City of Harrisonburg	Remote	С
US 11 (N Main St) @ W Gay St	City of Harrisonburg	Remote	С
US 11 (N Main St) @ N Mason St	City of Harrisonburg	Remote	С
US 11 (N Main St) @ Washington St	City of Harrisonburg	Remote	С
US 11 (N Main St) @ Vine St	City of Harrisonburg	Remote	С
US 11 (N Valley Pk) @ Kenworth Ln	VDOT	On-Site	U
US 11 (S Main St) @ E Bruce St	City of Harrisonburg	Remote	С
US 11 (S Main St) @ E Water St	City of Harrisonburg	Remote	С
US 11 (S Main St) @ US 33 (E Market St)	City of Harrisonburg	Remote	С
US 11 (N Main St) @ E Elizabeth St	City of Harrisonburg	Remote	С
US 11 (N Main St) @ E Wolfe St	City of Harrisonburg	Remote	С
US 11 (N Main St) @ E Gay St	City of Harrisonburg	Remote	С
US 11 (N Main St) @ N Liberty St	City of Harrisonburg	Remote	С
Rte 726 (Stone Spring Rd) @ Beery Rd	City of Harrisonburg	Remote	С
Rte 726 (Stone Spring Rd) @ Peach Grove Ave	VDOT	Remote	U
Rte 726 (Stone Spring Rd) @ Rte 253 (Port Republic Rd)	VDOT	On-Site	U
Rte 726 (Stone Spring Rd) @ Reservoir St	VDOT	Remote	U
Rte 726 (Stone Spring Rd) @ US 33 (E Market St)	VDOT	Remote	U
US 33 (E Market St) @ Boyers Rd	VDOT	Remote	U
US 33 (E Market St) @ Chestnut Ridge Rd	City of Harrisonburg	Remote	C
US 33 (E Market St) @ Evelyn Byrd Ave	City of Harrisonburg	Remote	C
US 33 (E Market St) @ Country Club Rd	City of Harrisonburg	Remote	С
US 33 (E Market St) @ University Blvd	City of Harrisonburg	Remote	C
US 33 (E Market St) @ Burgess Rd	City of Harrisonburg	Remote	C
(=a	, c, c. Hamboniang		

<sup>\*</sup> Control Type: Remote or On-Site



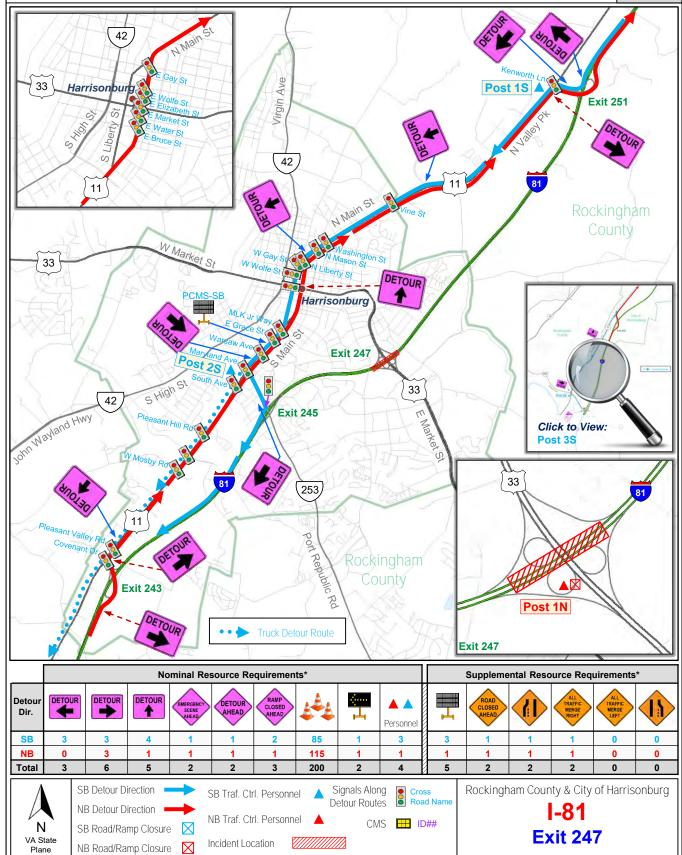






<sup>\*\*</sup> C = Coordinated; U = Uncoordinated; TBC = Time-Base Coordinated

Sheet 3 of 4















Sheet 1 of 4

## **I-81 SOUTHBOUND**

## TRAFFIC CONTROL POSTS

Post 1S - Close ramp indicated on map

Post 2S – Facilitate left-turn traffic from I-81 SB off-ramp onto US 11 (N Valley Pk) SB

Post 3S – Facilitate left-turn traffic from US 11 (S Main St) SB onto Rte 253 (Port Republic Rd) SB

Post 4S – Facilitate left-turn traffic from US 11 (S Valley Pk) SB onto Rte 257/Rte 628 (Friedens Church Rd) EB

### **DETOUR ROUTING INSTRUCTIONS**

- Take Exit 251 to US 11 (N Valley Pk)
- For car traffic:
  - o Continue along US 11 (S Main St) for 5.1 mi.
  - o Turn LEFT on Rte 253 (Port Republic Rd) SB
  - o Continue along Rte 253 (Port Republic Rd) for 0.5 mi
  - o Take RIGHT exit for the I-81 SB access ramp
- For truck traffic:
  - o Continue along US 11 (S Main St) for 10.8 mi.
  - Turn LEFT onto Rte 257/Rte 628 (Friedens Church Rd) EB
  - Continue along Rte 257/Rte 628 (Friedens Church Rd) for 0.8 mi.
  - o Take RIGHT exit for the I-81 SB access ramp

#### CHANGEABLE MESSAGE SIGNS\*\*\*\*

PCMS; I-81 SB, 1.0 mi. prior to Exit 251 Page 1: ROAD | CLOSED | AHEAD Page 2: FOLLOW | DETOUR

PCMS; I-81 SB, 5.0 mi. prior to Exit 251 Page 1: ACCIDENT | ROAD | CLOSED

Page 2: DETOUR | AHEAD

PCMS-SB; US 11 SB, 0.25 mi. prior to Rte 253
Page 1: TRUCKS | STAY ON | US 11 S

## **I-81 NORTHBOUND**

TRAFFIC CONTROL POSTS

Post 1N – Close ramp indicated on map Post 2N – Close ramp indicated on map

#### **DETOUR ROUTING INSTRUCTIONS**

- Take Exit 247 to US 33 (E Market St) WB
- Continue along US 33 (E Market St) for 1.7 mi.
- Turn RIGHT onto US 11 (S Main St) NB
- Continue along US 11 (S Main St) for 3.8 mi.
- Turn RIGHT for the I-81 access ramps
- Merge LEFT for the I-81 NB access ramp

#### CHANGEABLE MESSAGE SIGNS\*\*\*\*

PCMS; I-81 NB, 1.0 mi. prior to Exit 247
Page 1: ROAD | CLOSED | AHEAD
Page 2: FOLLOW | DETOUR
CMS ST-I-81 N 230; I-81 NB at MM 230.0

Page 1: ACCIDENT | ROAD CLOSED | AT EXIT 247

Page 2: USE | ALTERNATE | ROUTE

VDOT TOC, Staunton	Harrisonburg Public Works	
VSP Division 2		
Harrisonburg and Rockingham ECC		









Intersection	Operated By	Control Type*	Operation Type**
Rte 257 (Friedens Church Rd) @ I-81 SB (on/off ramp)	VDOT	Remote	С
Rte 257 (Dinkel Ave) @ US 11 (S Main St)	VDOT	Remote	U
US 11 (S Main St) @ Rte 704 (Oakwood Dr)	VDOT	On-Site	U
US 11 (S Main St) @ Covenant Dr	City of Harrisonburg	Remote	С
US 11 (S Main St) @ Pleasant Valley Rd	City of Harrisonburg	Remote	С
US 11 (S Main St) @ W Mosby Rd	City of Harrisonburg	Remote	С
US 11 (S Main St) @ Rte 726 (Stone Spring Rd)	City of Harrisonburg	Remote	С
US 11 (S Main St) @ Pleasant Hill Rd	City of Harrisonburg	Remote	С
US 11 (S Main St) @ South Ave	City of Harrisonburg	Remote	С
US 11 (S Main St) @ Rte 253 (Maryland Ave)	City of Harrisonburg	Remote	С
Rte 253 (Maryland Ave) @ I-81 SB (on/off ramp)	City of Harrisonburg	Remote	С
US 11 (S Main St) @ Warsaw Ave	City of Harrisonburg	Remote	С
US 11 (S Main St) @ Grace St	City of Harrisonburg	Remote	С
US 11 (S Main St) @ MLK Way Jr	City of Harrisonburg	Remote	С
US 11 (S Main St) @ US 33 (W Market St)	City of Harrisonburg	Remote	С
US 11 (N Main St) @ W Wolfe St	City of Harrisonburg	Remote	С
US 11 (N Main St) @ W Gay St	City of Harrisonburg	Remote	С
US 11 (N Main St) @ N Mason St	City of Harrisonburg	Remote	С
US 11 (N Main St) @ Washington St	City of Harrisonburg	Remote	С
US 11 (N Main St) @ Vine St	City of Harrisonburg	Remote	С
US 11 (N Valley Pk) @ Kenworth Ln	VDOT	On-Site	U
US 11 (S Main St) @ US 33 (E Market St)	City of Harrisonburg	Remote	С
US 33 (E Market St) @ S Mason St	City of Harrisonburg	Remote	С
US 33 (E Market St) @ S Reservoir St	City of Harrisonburg	Remote	С
US 33 (E Market St) @ Vine St	City of Harrisonburg	Remote	С
US 33 (E Market St) @ N Carlton St	City of Harrisonburg	Remote	С
US 11 (N Main St) @ E Elizabeth St	City of Harrisonburg	Remote	С
US 11 (N Main St) @ E Wolfe St	City of Harrisonburg	Remote	С
US 11 (N Main St) @ E Gay St	City of Harrisonburg	Remote	С
US 11 (N Main St) @ N Liberty St	City of Harrisonburg	Remote	С
* Control Type: Remote or On-Site	dinated; U = Uncoordinated; TBC	= Time-Base C	oordinated

<sup>\*</sup> Control Type: Remote or On-Site

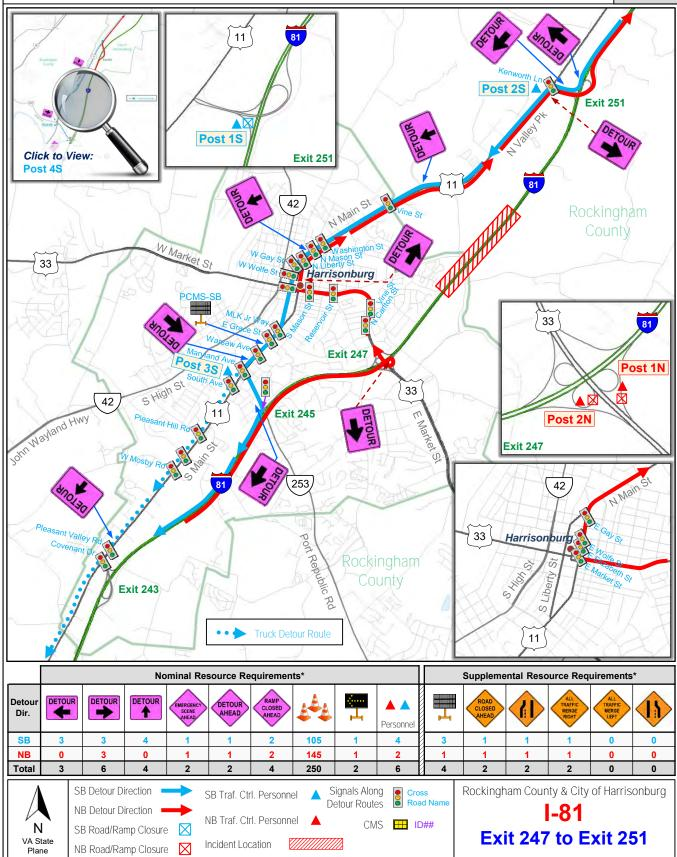








Sheet 3 of 4















NB Road/Ramp Closure

Plane

## I-81 SOUTHBOUND

## TRAFFIC CONTROL POSTS

Post 1S – Facilitate left-turn traffic from I-81 SB off-ramp onto Rte 259 (Mayland Rd) EB

Post 2S – Facilitate left-turn traffic from US 11 (N Valley Pk) SB onto I-81 SB access ramp

#### **DETOUR ROUTING INSTRUCTIONS**

- Take Exit 257 to Rte 259 (Mayland Rd) EB
- Continue along Rte 259 (Mayland Rd) for 400 ft.
- Take immediate RIGHT onto US 11 (N Valley Pk) SB
- Continue along US 11 (N Valley Pk) for 6.8 mi.
- Turn LEFT for the I-81 access ramps
- Merge RIGHT for the I-81 SB access ramp

## **CHANGEABLE MESSAGE SIGNS\*\*\*\***

PCMS; I-81 SB, 1.0 mi. prior to Exit 257 Page 1: ROAD | CLOSED | AHEAD Page 2: FOLLOW | DETOUR

CMS ST-I-81 S 267; I-81 SB at MM 267.0

Page 1: ACCIDENT | ROAD CLOSED | AT EXIT 251

Page 2: USE | ALTERNATE | ROUTE

## **I-81 NORTHBOUND**

TRAFFIC CONTROL POSTS

Post 1N – Close ramp indicated on map Post 2N – Close ramp indicated on map

Post 3N – Facilitate left-turn traffic from US 11 (N Valley Pk) NB onto I-81 NB access ramp

## **DETOUR ROUTING INSTRUCTIONS**

- Take Exit 247 to US 33 (E Market St) WB
- Continue along US 33 (E Market St) for 1.7 mi.
- Turn RIGHT onto US 11 (S Main St) NB
- Continue along US 11 (S Main St) for 10.8 mi.
- Turn LEFT for the I-81 NB access ramp

## CHANGEABLE MESSAGE SIGNS\*\*\*\*

PCMS; I-81 NB, 1.0 mi. prior to Exit 247 Page 1: ROAD | CLOSED | AHEAD Page 2: FOLLOW | DETOUR

CMS ST-I-81 N 230; I-81 NB at MM 230.0

Page 1: ACCIDENT | ROAD CLOSED | AT EXIT 247

Page 2: USE | ALTERNATE | ROUTE

## COORDINATING AGENCIES

	VDOT TOC, Staunton	Harrisonburg Public Works	
	VSP Division 2		
ı	Harrisonburg and Rockingham ECC		

Intersection	Operated By	Control Type*	Operation Type**
US 33 (E Market St) @ N Carlton St	City of Harrisonburg	Remote	С
US 33 (E Market St) @ Vine St	City of Harrisonburg	Remote	С
US 33 (E Market St) @ Reservoir St	City of Harrisonburg	Remote	С
US 33 (E Market St) @ S Mason St	City of Harrisonburg	Remote	С
US 33 (E Market St) @ US 11 (S Main St)	City of Harrisonburg	Remote	С
US 11 (S Main St) @ E Market St	City of Harrisonburg	Remote	С
US 11 (S Main St) @ E Elizabeth St	City of Harrisonburg	Remote	С
US 11 (S Main St) @ E Wolfe St	City of Harrisonburg	Remote	С
US 11 (N Liberty St) @ E Gay St	City of Harrisonburg	Remote	С
US 11 (N Main St) @ N Mason St	City of Harrisonburg	Remote	С
US 11 (N Main St) @ Washington St	City of Harrisonburg	Remote	С
US 11 (N Main St) @ Vine St	City of Harrisonburg	Remote	С
US 11 (N Valley Pk) @ Kenworth Ln	VDOT	On-Site	U
US 11 (N Valley Pk) @ Rte 259 (Mayland Rd)	VDOT	On-Site	U

<sup>\*</sup> Control Type: Remote or On-Site

<sup>\*\*</sup> C = Coordinated; U = Uncoordinated; TBC = Time-Base Coordinated



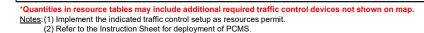




**Detour Routes** 

CMS

**Ⅲ** ID##



NB Traf. Ctrl. Personnel

Incident Location

NB Detour Direction

SB Road/Ramp Closure

NB Road/Ramp Closure

Ν

VA State

Plane



**I-81** 

**Exit 251** 





Sheet 1 of 3

# **I-64 EASTBOUND**

# TRAFFIC CONTROL POSTS

Post 1E – Close ramp indicated on map

#### DETOUR ROUTING INSTRUCTIONS (From I-64 EB)\*\*\*

- Take Exit 175 to Rte 288 SB
- Continue along Rte 288 for 0.3 mi.
- Take RIGHT exit onto US 250 (Broad Street Rd)
- Keep RIGHT at the fork to merge onto US 250 (Broad Street Rd) EB
- Continue along US 250 (Broad Street Rd) for 3.6 mi.
- · Take RIGHT exit for the I-64 EB access ramp

## DETOUR ROUTING INSTRUCTIONS (To I-295 SB)\*\*\*

- Take Exit 175 to Rte 288 SB
- Continue along Rte 288 for 0.6 mi.
- Take RIGHT exit onto US 250 (Broad Street Rd)
- Keep RIGHT at the fork to merge onto US 250 (Broad Street Rd) EB
- Continue along US 250 (Broad Street Rd) for 3.7 mi.
- Take RIGHT exit for the I-64 WB access ramp
- Continue along I-64 WB for 0.6 mi.
- Take RIGHT exit (Exit 177) to I-295 NB

## \*\*\*DETOURS OCCUR SIMULTANEOUSLY

#### CHANGEABLE MESSAGE SIGNS\*\*\*\*

CMS I-64 EB MM 172.9

Page 1: ROAD | CLOSED | AHEAD

Page 2: FOLLOW | DETOUR

PCMS; I-64 EB, 3.0 mi. prior to Exit 173
Page 1: ACCIDENT | ROAD | CLOSED

Page 2: USE | ALT | ROUTE

PCMS-EB; US 250 EB, 0.25 mi. prior to I-64 access ramps

Page 1: I-64 E | NEXT | EXIT

Page 2: I-295 S | USE RAMP | TO I-64W

## **I-64 WESTBOUND**

TRAFFIC CONTROL POSTS

Post 1W – Close ramp indicated on map Post 2W – Facilitate left-turn traffic from US 250 (Broad Street Rd) EB onto the ramp to Rte 288 NB

#### DETOUR ROUTING INSTRUCTIONS (From I-64 WB)\*\*\*

- Take Exit 178A to US 250 (Broad Street Rd) WB
- Continue along US 250 (Broad Street Rd) for 3.7 mi.
- Turn LEFT onto Rte 288 NB
- Continue along Rte 288 for 0.3 mi.
- Take LEFT exit for the I-64 WB access ramp

## DETOUR ROUTING INSTRUCTIONS (From I-295 NB)\*\*\*

- Take Exit 53B to I-64 EB
- Continue along I-64 EB for 0.6 mi
- Take Exit 178A to US 250 (Broad Street Rd) WB
- Continue along US 250 (Broad Street Rd) for 3.7 mi.
- Turn LEFT onto Rte 288 NB
- Continue along Rte 288 for 0.3 mi.
- Take LEFT exit for the I-64 WB access ramp

#### \*\*\*DETOURS OCCUR SIMULTANEOUSLY

#### CHANGEABLE MESSAGE SIGNS\*\*\*\*

PCMS; I-64 WB, 1.0 mi. prior to Exit 178

Page 1: ROAD | CLOSED | AHEAD

Page 2: FOLLOW | DETOUR

PCMS; I-64 WB, 1.0 mi. prior to Exit 183

Page 1: ACCIDENT | ROAD | CLOSED

Page 2: USE | ALT | ROUTE

PCMS; I-295 NB 0.5 mi. prior to Exit 53

Page 1: ROAD | CLOSED | AHEAD

Page 2: FOLLOW | DETOUR

PCMS; I-295 NB 1.0 mi. prior to Exit 49

Page 1: I-64 W | CLOSED | AT EX 53

Page 2: USE | ALT | ROUTE

VDOT TOC – Richmond	Henrico County Police Division	
Virginia State Police – Division 1		
Goochland County Sheriff's Dispatch		









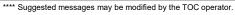
Intersection	Operated By	Control Type*	Operation Type**
US 250 (Broad Street Rd) @ Wilkes Ridge Pkwy	VDOT	Remote	С
US 250 (Broad Street Rd) @ N Gayton Dr	VDOT	Remote	С
US 250 (Broad Street Rd) @ Town Center West	VDOT	Remote	С
US 250 (Broad Street Rd) @ Short Pump	VDOT	Remote	С
US 250 (Broad Street Rd) @ Lauderdale Dr	VDOT	Remote	С
US 250 (Broad Street Rd) @ Spring Oak Dr	VDOT	Remote	С
US 250 (Broad Street Rd) @ Pouncy Tract	VDOT	Remote	С
US 250 (Broad Street Rd) @ John Rolfe Pkwy	VDOT	Remote	С
US 250 (Broad Street Rd) @ Brownstone Blvd	VDOT	Remote	С
US 250 (Broad Street Rd) @ Tom Leonard Dr	VDOT	Remote	С
US 250 (Broad Street Rd) @ I-64 EB Ramp	VDOT	Remote	С

<sup>\*</sup> Control Type: Remote or On-Site










<sup>\*\*</sup> C = Coordinated; U = Uncoordinated; TBC = Time-Base Coordinated









Sheet 1 of 3

## **I-64 EASTBOUND**

## TRAFFIC CONTROL POSTS

Post 1E - Close ramp indicated on map

Post 2E - Facilitate left-turn traffic from Rte 623 (Ashland Rd) SB onto US 250 (Broad Street Rd) EB

Post 3E - Close ramp indicated on map

## DETOUR ROUTING INSTRUCTIONS (From I-64 EB)\*\*\*

- Take Exit 173 to Rte 623 (Ashland Rd)
- Turn RIGHT onto Rte 623 (Ashland Rd) SB
- Continue along Rte 623 (Ashland Rd) for 1.0 mi.
- Turn LEFT onto US 250 (Broad Street Rd) EB
- Continue along US 250 (Broad Street Rd) for 4.5 mi.
- Take RIGHT exit for the I-64 EB access ramp

## DETOUR ROUTING INSTRUCTIONS (To I-295 SB)\*\*\*

- Take Exit 173 to Rte 623 (Ashland Rd) SB
- Continue along Rte 623 (Ashland Rd) for 1.0 mi.
- Turn LEFT onto US 250 (Broad Street Rd) EB
- Continue along US 250 (Broad Street Rd) for 4.5 mi.
- Take RIGHT exit for the I-64 WB access ramp
- Continue along I-64 WB for 0.6 mi.
- Take RIGHT exit (Exit 177) to I-295 NB

# \*\*\*DETOURS OCCUR SIMULTANEOUSLY

### CHANGEABLE MESSAGE SIGNS\*\*\*\*

CMS I-64 EB MM 172.9

Page 1: ROAD | CLOSED | AHEAD Page 2: FOLLOW | DETOUR

PCMS; I-64 EB, 5.0 mi. prior to Exit 173 Page 1: ACCIDENT | ROAD | CLOSED

Page 2: DETOUR | AHEAD

PCMS-EB; US 250 EB, 0.25 mi. prior to I-64 access ramps

Page 1: I-64 E | NEXT | EXIT

Page 2: I-295 S | USE RAMP | TO I-64W

## **I-64 WESTBOUND**

TRAFFIC CONTROL POSTS

Post 1W – Close ramp indicated on map

Post 2W - Facilitate left-turn traffic from Rte 623 (Ashland Rd) NB onto the ramp to I-64 WB

Post 3W - Close ramp indicated on map

#### DETOUR ROUTING INSTRUCTIONS (From I-64 WB)\*\*\*

- Take Exit 178A to US 250 (Broad Street Rd) WB
- Turn RIGHT onto US 250 (Broad Street Rd) WB
- Continue along US 250 (Broad Street Rd) for 4.7 mi.
- Turn RIGHT onto Rte 623 (Ashland Rd) NB
- Continue along Rte 623 (Ashland Rd) for 1.2 mi.
- Turn LEFT onto I-64 WB access ramp

# DETOUR ROUTING INSTRUCTIONS (From I-295 NB)\*\*\*

- Take Exit 53B to I-64 EB
- Continue along I-64 EB for 0.7 mi
- Take Exit 178A to US 250 (Broad Street Rd) WB
- Turn RIGHT onto US 250 (Broad Street Rd) WB
- Continue along US 250 (Broad Street Rd) for 4.7 mi.
- Turn RIGHT onto Rte 623 (Ashland Rd) NB
- Continue along Rte 623 (Ashland Rd) for 1.2 mi.
- Turn LEFT onto I-64 WB access ramp

#### \*\*\*DETOURS OCCUR SIMULTANEOUSLY

## CHANGEABLE MESSAGE SIGNS\*\*\*\*

PCMS; I-64 WB, 1.0 mi. prior to Exit 178

Page 1: ROAD | CLOSED | AHEAD

Page 2: FOLLOW | DETOUR

PCMS; I-64 WB, 1.0 mi. prior to Exit 183

Page 1: ACCIDENT | ROAD | CLOSED

Page 2: USE | ALT | ROUTE

PCMS; I-295 NB 0.5 mi. prior to Exit 53

Page 1: ROAD | CLOSED | AHEAD

Page 2: FOLLOW | DETOUR PCMS; I-295 NB 1.0 mi. prior to Exit 49

Page 1: I-64 W | CLOSED | AT EX 53

Page 2: USE | ALT | ROUTE

VDOT TOC – Richmond	Henrico County Police Division	
Virginia State Police – Division 1		
Goochland County Sheriff's Dispatch		









Sheet 2 of 3

Intersection	Operated By	Control Type*	Operation Type**
US 250 (Broad Street Rd) @ Wilkes Ridge Pkwy	Henrico County	Remote	U
US 250 (Broad Street Rd) @ N Gayton Dr	Henrico County	Remote	U
US 250 (Broad Street Rd) @ Town Center West	Henrico County	Remote	U
US 250 (Broad Street Rd) @ Short Pump	Henrico County	Remote	U
US 250 (Broad Street Rd) @ Lauderdale Dr	Henrico County	Remote	U
US 250 (Broad Street Rd) @ Spring Oak Dr	Henrico County	Remote	U
US 250 (Broad Street Rd) @ Pump Rd	Henrico County	Remote	U
US 250 (Broad Street Rd) @ John Rolfe Pkwy	Henrico County	Remote	U
US 250 (Broad Street Rd) @ Brownstone Blvd	Henrico County	Remote	U
US 250 (Broad Street Rd) @ Tom Leonard Dr	Henrico County	Remote	U

<sup>\*</sup> Control Type: Remote or On-Site









<sup>\*\*</sup> C = Coordinated; U = Uncoordinated; TBC = Time-Base Coordinated







Plane

Sheet 1 of 3

#### **I-64 EASTBOUND**

TRAFFIC CONTROL POSTS

Post 1E – Close ramp indicated on map Post 2E – Close ramp indicated on map

1 03t 2E Globe famp indicated on map

#### DETOUR ROUTING INSTRUCTIONS (From I-64 EB)\*\*\*

- Take Exit 175 to Rte 288 SB
- Continue along Rte 288 for 0.3 mi.
- Take RIGHT exit to US 250 (Broad Street Rd) EB
- Continue along US 250 (Broad Street Rd) for 3.6 mi.
- Take RIGHT exit for the I-64 EB access ramp

#### DETOUR ROUTING INSTRUCTIONS (From I-295 NB)\*\*\*

- Take Exit 53A to I-64 WB
- Continue along I-64 for 2.2 mi.
- Take Exit 175 to Rte 288 SB
- Continue along Rte 288 for 0.3 mi.
- Take RIGHT exit onto US 250 (Broad Street Rd) EB
- Continue along US 250 (Broad Street Rd) for 3.7 mi.
- Take RIGHT exit for the I-64 EB access ramp

#### \*\*\*DETOURS OCCUR SIMULTANEOUSLY

#### **CHANGEABLE MESSAGE SIGNS\*\*\*\***

CMS I-64 EB MM 172.9

Page 1: I-64 EAST | CLOSED | AT EXIT 177
Page 1: FOLLOW | DETOUR | AHEAD
PCMS; I-64 EB, 0.5 mi. prior to Exit 173
Page 1: ACCIDENT | ROAD | CLOSED

Page 2: USE | ALT | ROUTE

PCMS; I-295 NB 0.5 mi. prior to Exit 53
Page 1: ROAD | CLOSED | AHEAD
Page 2: FOLLOW | DETOUR

PCMS; I-295 NB 1.0 mi. prior to Exit 49 Page 1: I-64 E | CLOSED | AT EX 53

Page 2: USE | ALT | ROUTE

#### **I-64 WESTBOUND**

#### TRAFFIC CONTROL POSTS

Post 1W – Close ramp indicated on map

Post 2W – Close ramp indicated on map

Post 3W – Facilitate left-turn traffic from US 250 (Broad Street Rd) WB onto the Rte 288 NB access ramp

#### DETOUR ROUTING INSTRUCTIONS (From I-64 WB)\*\*\*

- Take Exit 178A to US 250 (Broad Street Rd) WB
- Continue along US 250 (Broad Street Rd) for 3.7 mi.
- Turn LEFT onto Rte 288 NB
- Continue along Rte 288 for 0.3 mi.
- Take LEFT exit for the I-64 WB access ramp

#### DETOUR ROUTING INSTRUCTIONS (To I-295 SB)\*\*\*

- Take Exit 178A to US 250 (Broad Street Rd) WB
- Continue along US 250 (Broad Street Rd) for 3.7 mi.
- Take LEFT exit for the Rte 288 NB access ramp
- Continue along Rte 288 for 0.3 mi.
- Take RIGHT exit for the I-64 EB access ramp
- Continue along I-64 EB for 2.2 mi.
- Take RIGHT exit (Exit 177) to I-295 SB

#### \*\*\*DETOURS OCCUR SIMULTANEOUSLY

#### **CHANGEABLE MESSAGE SIGNS\*\*\*\***

PCMS; I-64 WB, 1.0 mi. prior to Exit 178 Page 1: ROAD | CLOSED | AHEAD Page 2: FOLLOW | DETOUR

PCMS; I-64 WB, 1.0 mi. prior to Exit 183
Page 1: ACCIDENT | ROAD | CLOSED

Page 2: USE | ALT | ROUTE

PCMS-WB; US 250 EB, 0.25 mi. prior to I-64 access ramps

Page 1: I-64 E | EXIT | RIGHT Page 2: I-64 W | EXIT | LEFT

VDOT TOC – Richmond	Henrico County Police Division	
Virginia State Police – Division 1		
Goochland County Sheriff's Dispatch		









Intersection	Operated By	Control Type*	Operation Type**
US 250 (Broad Street Rd) @ Wilkes Ridge Pkwy	VDOT	Remote	С
US 250 (Broad Street Rd) @ N Gayton Dr	VDOT	Remote	С
US 250 (Broad Street Rd) @ Town Center West	VDOT	Remote	С
US 250 (Broad Street Rd) @ Short Pump	VDOT	Remote	С
US 250 (Broad Street Rd) @ Lauderdale Dr	VDOT	Remote	С
US 250 (Broad Street Rd) @ Spring Oak Dr	VDOT	Remote	С
US 250 (Broad Street Rd) @ Pump Rd	VDOT	Remote	С
US 250 (Broad Street Rd) @ John Rolfe Pkwy	VDOT	Remote	С
US 250 (Broad Street Rd) @ Brownstone Blvd	VDOT	Remote	С
US 250 (Broad Street Rd) @ Tom Leonard Dr	VDOT	Remote	С
US 250 (Broad Street Rd) @ I-64 EB Ramp	VDOT	Remote	С

<sup>\*</sup> Control Type: Remote or On-Site









<sup>\*\*</sup> C = Coordinated; U = Uncoordinated; TBC = Time-Base Coordinated



**Exit 177 to Exit 178** 





WB Road/Ramp Closure

Incident Location

VA State

Plane

Sheet 1 of 3

#### **I-64 EASTBOUND**

# TRAFFIC CONTROL POSTS

Post 1E – Close ramp indicated on map

Post 2E – Facilitate left-turn traffic from US 250 (Broad Street Rd) WB onto Cox Rd NB

Post 3E – Facilitate left-turn traffic from Cox Rd NB onto Nuckols Rd NB

#### **I-64 WESTBOUND**

TRAFFIC CONTROL POSTS

Post 1W – Close ramp indicated on map Post 2W – Close ramp indicated on map

Post 3W - Close ramp indicated on map

Post 4W – Close ramp indicated on map

Post 5W – Facilitate left-turn traffic from US 250 (Broad Street Rd) WB onto the I-64 EB access ramp

Post 6W – Facilitate left-turn traffic from US 250 (Broad Street Rd) WB onto the Rte 288 NB access ramp

#### DETOUR ROUTING INSTRUCTIONS (From I-64 EB)\*\*\*

- Take Exit 175 to Rte 288 SB
- Continue along Rte 288 for 0.3 mi.
- Take RIGHT exit to US 250 (Broad Street Rd) EB
- Continue along US 250 (Broad Street Rd) for 3.6 mi.
- Turn RIGHT to merge onto I-64 EB access ramp

#### DETOUR ROUTING INSTRUCTIONS (To I-295 SB)\*\*\*

- Take Exit 175 to Rte 288 SB
- Continue along Rte 288 for 0.3 mi.
- Take RIGHT exit onto US 250 (Broad Street Rd) EB
- Continue along US 250 (Broad Street Rd) for 4.3 mi.
- Turn LEFT onto Cox Rd NB
- Continue along Cox Rd for 1.5 mi.
- Turn LEFT onto Nuckols Rd NB
- Continue along Nuckols Rd 0.4 mi.
- Turn RIGHT onto I-295 SB access ramp

#### DETOUR ROUTING INSTRUCTIONS (From I-295 NB)\*\*\*

- Take Exit 51B to Nuckols Rd SB
- Continue along Nuckols Rd 0.6 mi.
- Turn RIGHT onto Cox Rd SB
- Continue along Cox Rd for 1.5 mi.
- Turn RIGHT onto US 250 (Broad Street Rd) WB
- Continue along US 250 (Broad Street Rd) for 0.7 mi.
- Turn LEFT onto I-64 EB access ramp

# DETOUR ROUTING INSTRUCTIONS (From I-64 WB)\*\*\*

- Take Exit 178A to US 250 (Broad Street Rd) WB
- Continue along US 250 (Broad Street Rd) for 3.7 mi.
- Turn LEFT onto Rte 288 NB
- Continue along Rte 288 for 0.3 mi.
- Take LEFT exit for the I-64 WB access ramp

#### DETOUR ROUTING INSTRUCTIONS (From I-295 NB)\*\*\*

- Take Exit 51B to Nuckols Rd SB
- Continue along Nuckols Rd 0.6 mi.
- . Turn RIGHT onto Cox Rd SB
- · Continue along Cox Rd for 1.5 mi.
- Turn RIGHT onto US 250 (Broad Street Rd) WB
- Continue along US 250 (Broad Street Rd) for 4.3 mi.
- Turn LEFT onto Rte 288 NB
- Continue along Rte 288 for 0.3 mi.
- Turn LEFT onto I-64 WB access ramp

#### \*\*\*DETOURS OCCUR SIMULTANEOUSLY











#### **I-64 EASTBOUND**

#### CHANGEABLE MESSAGE SIGNS\*\*\*\*

CMS I-64 EB MM 172.9

Page 1: ROAD | CLOSED | AHEAD Page 2: FOLLOW | DETOUR

PCMS; I-64 EB, 5.0 mi. prior to Exit 173
Page 1: ACCIDENT | ROAD | CLOSED

Page 2: DETOUR | AHEAD

PCMS-EB; US 250 EB, 0.25 mi. prior to I-64 access ramps

Page 1: I-64 E | NEXT | EXIT

Page 2: I-295 S | KEEP | STRAIGHT

#### **I-64 WESTBOUND**

#### CHANGEABLE MESSAGE SIGNS\*\*\*\*

PCMS; I-64 WB, 0.5 mi. prior to Exit 178 Page 1: ROAD | CLOSED | AHEAD

Page 2: FOLLOW | DETOUR

PCMS; I-64 WB, 1.0 mi. prior to Exit 183
Page 1: ACCIDENT | ROAD | CLOSED

Page 2: USE | ALT | ROUTE

PCMS; I-295 NB 0.5 mi. prior to Exit 51
Page 1: ROAD | CLOSED | AHEAD

Page 2: FOLLOW | DETOUR

PCMS; I-295 NB 3.0 mi. prior to Exit 49 Page 1: ACCIDENT | ROAD | CLOSED

Page 2: USE | ALT | ROUTE

PCMS-WB; US 250 EB, 0.25 mi. prior to I-64 access ramps

Page 1: I-64 E | LT EXIT | AHEAD Page 2: I-64 W | KEEP | STRAIGHT

### **COORDINATING AGENCIES**

VDOT TOC – Richmond	Henrico County Police Division	
Virginia State Police – Division 1		
Goochland County Sheriff's Dispatch		

Intersection	Operated By	Control Type*	Operation Type**
US 250 (Broad Street Rd) @ Wilkes Ridge Pkwy	VDOT	Remote	С
US 250 (Broad Street Rd) @ N Gayton Dr	VDOT	Remote	С
US 250 (Broad Street Rd) @ Town Center West	VDOT	Remote	С
US 250 (Broad Street Rd) @ Short Pump	VDOT	Remote	С
US 250 (Broad Street Rd) @ Lauderdale Dr	VDOT	Remote	С
US 250 (Broad Street Rd) @ Spring Oak Dr	VDOT	Remote	С
US 250 (Broad Street Rd) @ Pump Rd	VDOT	Remote	С
US 250 (Broad Street Rd) @ John Rolfe Pkwy	VDOT	Remote	С
US 250 (Broad Street Rd) @ Brownstone Blvd	VDOT	Remote	С
US 250 (Broad Street Rd) @ Tom Leonard Dr	VDOT	Remote	С
US 250 (Broad Street Rd) @ I-64 (on/off ramp)	VDOT	Remote	С
US 250 (Broad Street Rd) @ Dominion Blvd	VDOT	Remote	С
US 250 (Broad Street Rd) @ Cox Rd	VDOT	Remote	С
Cox Rd @ Innslake Dr	Henrico County	Remote	U
Cox Rd @ Waterfront PI	Henrico County	Remote	U
Cox Rd @ Sadler Rd	Henrico County	Remote	U
Cox Rd @ Nuckols Rd	Henrico County	Remote	С
Nucklos Rd @ Sadler Rd	Henrico County	Remote	С

<sup>\*</sup> Control Type: Remote or On-Site

<sup>\*\*</sup> C = Coordinated; U = Uncoordinated; TBC = Time-Base Coordinated









CMS

**Ⅲ** ID##



**Total Interchange Loss** 





Incident Location

Ν

VA State

Plane

EB Road/Ramp Closure

WB Road/Ramp Closure

# I-64 EASTBOUND

# TRAFFIC CONTROL POSTS

Post 1E – Close ramp indicated on map Post 2E – Close ramp indicated on map

#### **DETOUR ROUTING INSTRUCTIONS**

- Take Exit 178B to US 250 (Broad Street Rd) EB
- Continue along US 250 (Broad Street Rd) EB for 1.4 mi.
- Turn RIGHT onto Gaskins Rd SB
- Continue along Gaskins Rd for 0.7 mi.
- Take RIGHT exit for the I-64 EB access ramp

#### CHANGEABLE MESSAGE SIGNS\*\*\*\*

PCMS; I-64 EB, 1.0 mi. prior to Exit 177
Page 1: ROAD | CLOSED | AHEAD
Page 2: FOLLOW | DETOUR

CMS I-64 EB MM 172.9

Page 1: ACCIDENT | ROAD CLOSED | AT EXIT 178

Page 2: USE | ALTERNATE | ROUTE

#### **I-64 WESTBOUND**

TRAFFIC CONTROL POSTS

Post 1W - Close ramp indicated on map

Post 2W - Close ramp indicated on map

Post 3W – Facilitate left-turn traffic from Gaskin Rd NB onto US 250 (Broad Street Rd) WB

#### DETOUR ROUTING INSTRUCTIONS

- Take Exit 180B to Gaskins Rd NB
- Continue along Gaskins Rd for 0.5 mi.
- Turn LEFT onto US 250 (Broad Street Rd) WB
- Continue along US 250 (Broad Street Rd) for 1.3 mi
- Turn RIGHT onto I-64 WB access ramp

#### CHANGEABLE MESSAGE SIGNS\*\*\*\*

PCMS; I-64 WB, 1.0 mi. prior to Exit 180 Page 1: ROAD | CLOSED | AHEAD Page 2: FOLLOW | DETOUR

PCMS; I-64 WB, 1.0 mi. prior to Exit 185 Page 1: ACCIDENT | ROAD | CLOSED

Page 2: USE | ALT | ROUTE

#### **COORDINATING AGENCIES**

	VDOT TOC – Richmond	
	Virginia State Police – Division 1	
l	Henrico County Police Division	

Intersection	Operated By	Control Type*	Operation Type**
US 250 (Broad Street Rd) @ I-64 (on/off ramp)	VDOT	Remote	C
US 250 (Broad Street Rd) @ Dominion Blvd	VDOT	Remote	С
US 250 (Broad Street Rd) @ Cox Rd	VDOT	Remote	С
US 250 (Broad Street Rd) @ Westerre Pkwy	VDOT	Remote	С
US 250 (Broad Street Rd) @ Deep Rock Rd	VDOT	Remote	С
US 250 (Broad Street Rd) @ Gaskins Rd	VDOT	Remote	С
Gaskins Rd @ Mayland Dr	Henrico County	Remote	U

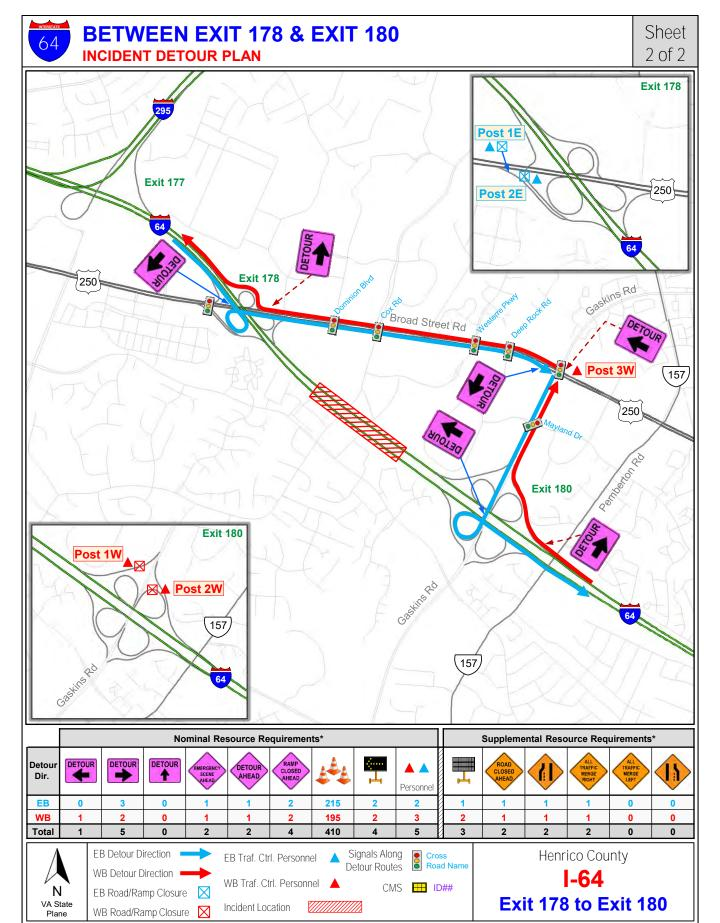
<sup>\*</sup> Control Type: Remote or On-Site







<sup>\*\*</sup> C = Coordinated; U = Uncoordinated; TBC = Time-Base Coordinated









# **I-64 EASTBOUND**

TRAFFIC CONTROL POSTS

Post 1E - Close ramp indicated on map Post 2E - Close ramp indicated on map

#### **DETOUR ROUTING INSTRUCTIONS**

- Take Exit 180 to Gaskins Rd NB
- Continue along Gaskins Rd for 0.7 mi.
- Turn RIGHT onto US 250 (W Broad St) EB
- Continue along US 250 (W Broad St) for 2.1 mi.
- Turn RIGHT onto Rte 150 (N Parham Rd) SB
- Continue along Rte 150 (N Parham Rd) for 1.2 mi.
- Take RIGHT exit for I-64 EB access ramp

#### CHANGEABLE MESSAGE SIGNS\*\*\*\*

PCMS; I-64 EB, 1.0 mi. prior to Exit 180 Page 1: ROAD | CLOSED | AHEAD Page 2: FOLLOW | DETOUR

PCMS; I-64 EB, 1.0 mi. prior to Exit 175 Page 1: ACCIDENT | ROAD | CLOSED

Page 2: USE | ALT | ROUTE

CMS I-64 EB MM 172.9

Page 1: ACCIDENT | ROAD CLOSED | AT EXIT 180

Page 2: USE | ALTERNATE | ROUTE

#### **I-64 WESTBOUND**

TRAFFIC CONTROL POSTS

Post 1W – Close ramp indicated on map

Post 2W – Facilitate left-turn traffic from Rte 150 (N Parham Rd) NB onto US 250 (W Broad St) WB

Post 3W - Facilitate left turn traffic from US 250 (W Broad St) WB onto Gaskins Rd SB

#### **DETOUR ROUTING INSTRUCTIONS**

- Take Exit 181 to Rte 150 (N Parham Rd) NB
- Continue along Rte 150 (N Parham Rd) for 1.0 mi.
- Turn LEFT onto US 250 (W Broad St) WB
- Continue along US 250 (W Broad St) for 2.1 mi.
- Turn LEFT onto Gaskins Rd SB
- Continue along Gaskins Rd for 0.4 mi.
- Take RIGHT exit for I-64 WB access ramp

#### CHANGEABLE MESSAGE SIGNS\*\*\*\*

PCMS; I-64 WB, 1.0 mi. prior to Exit 181 Page 1: ROAD | CLOSED | AHEAD

Page 2: FOLLOW | DETOUR

PCMS; I-64 WB, 1.0 mi. prior to Exit 183C Page 1: ACCIDENT | ROAD | CLOSED

Page 2: USE | ALT | ROUTE

#### COORDINATING AGENCIES

VDOT TOC – Richmond	Virginia State Police – Division 1	Henrico County Police Division

Intersection	Operated By	Control Type*	Operation Type**
Rte 150 (N Parham Rd) @ Mayland Dr	Henrico County	Remote	U
Rte 150 (N Parham Rd) @ Skipwith Rd	Henrico County	Remote	U
US 250 (W Broad St) @ Skipwith Rd	VDOT	Remote	С
US 250 (W Broad St) @ Homeview Dr	VDOT	Remote	С
US 250 (W Broad St) @ West End Dr	VDOT	Remote	С
US 250 (W Broad St) @ Tuckernuck Dr	VDOT	Remote	С
US 250 (W Broad St) @ Copper Mill Tr	VDOT	Remote	С
US 250 (W Broad St) @ Pemberton Rd	VDOT	Remote	С
US 250 (W Broad St) @ Stillman Pkwy	VDOT	Remote	С
US 250 (W Broad St) @ Gaskins Rd	VDOT	Remote	С
Gaskins Rd @ Mayland Dr	Henrico County	Remote	U

<sup>\*</sup> Control Type: Remote or On-Site

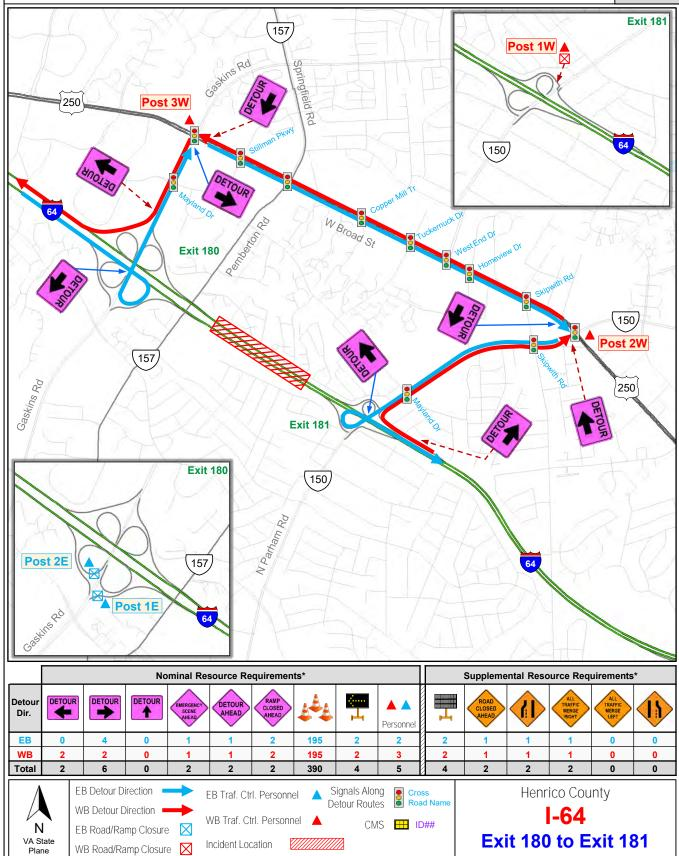
<sup>\*\*</sup> C = Coordinated; U = Uncoordinated; TBC = Time-Base Coordinated







Sheet 2 of 2









# **I-64 EASTBOUND**

TRAFFIC CONTROL POSTS

Post 1E - Close ramp indicated on map

Post 2E - Close ramp indicated on map

Post 3E – Facilitate left-turn traffic from the I-64 EB off-ramp onto Rte 73 (N Parham Rd) NB

#### **I-64 WESTBOUND**

TRAFFIC CONTROL POSTS

Post 1W – Close ramp indicated on map

Post 2W - Close ramp indicated on map

Post 3W – Close ramp indicated on map

Post 4W - Facilitate left-turn traffic from US 250 (W Broad St) WB onto Rte 73 (N Parham Rd) SB

#### **DETOUR ROUTING INSTRUCTIONS**

- Take Exit 181 to Rte 73 (N Parham Rd)
- Turn LEFT onto Rte 73 (N Parham Rd) NB
- Continue along Rte 73 (N Parham Rd) for 1.2 mi.
- Turn RIGHT onto US 250 (W Broad St) EB
- Continue along US 250 (W Broad St) for 1.8 mi.
- Turn RIGHT onto Glenside Dr SB
- Continue along Glenside Dr for 0.4 mi.
- Take RIGHT exit for I-64 EB access ramp

#### **DETOUR ROUTING INSTRUCTIONS**

- Take Exit 183C to US 250 (W Broad St) WB
- Continue along US 250 (W Broad St) for 1.9 mi.
- Turn LEFT onto Rte 73 (N Parham Rd) SB
- Continue along Rte 73 (N Parham Rd) for 1.1 mi.
- Turn RIGHT for I-64 WB access ramp

#### CHANGEABLE MESSAGE SIGNS\*\*\*\*

PCMS; I-64 EB, 1.0 mi. prior to Exit 181 Page 1: ROAD | CLOSED | AHEAD Page 2: FOLLOW | DETOUR

PCMS; I-64 EB, 1.0 mi. prior to Exit 177 Page 1: ACCIDENT | ROAD | CLOSED

Page 2: USE | ALT | ROUTE

CMS I-64 EB MM 172.9

Page 1: ACCIDENT | ROAD CLOSED | AT EXIT 181

Page 2: USE | ALTERNATE | ROUTE

#### CHANGEABLE MESSAGE SIGNS\*\*\*\*

PCMS; I-64 WB, 1.0 mi. prior to Exit 183C Page 1: ROAD | CLOSED | AHEAD Page 2: FOLLOW | DETOUR

PCMS; I-64 WB, 1.0 mi. prior to Exit 187 Page 1: ACCIDENT | ROAD | CLOSED

Page 2: USE | ALT | ROUTE

PCMS; I-195 NB at Rte 197 (Labernum Ave) Exit

Page 1: I-64 W | CLOSED | AT EX183

Page 2: USE | ALT | ROUTE

CMS I-95 SB MM 81.2

Page 1: ACCIDENT | I-64 W CLOSED | AT EXIT 183

Page 2: USE | ALTERNATE | ROUTE

VDOT TOC – Richmond	Virginia State Police – Division 1	Henrico County Police Division









Intersection	Operated By	Control Type*	Operation Type**
US 250 (W Broad St) @ Glenside Dr	VDOT	Remote	С
US 250 (W Broad St) @ Emerywood Pkwy	VDOT	Remote	С
US 250 (W Broad St) @ Bethlehem Rd	VDOT	Remote	С
US 250 (W Broad St) @ Willard Rd	VDOT	Remote	С
US 250 (W Broad St) @ Wistar Rd	VDOT	Remote	С
US 250 (W Broad St) @ Sunnybrook Rd	VDOT	Remote	С
US 250 (W Broad St) @ Hungary Spring Rd	VDOT	Remote	С
US 250 (W Broad St) @ Westland Shopping Center	VDOT	Remote	С
US 250 (W Broad St) @ Rte 73 (N Parham Rd)	VDOT	Remote	С
Rte 73 (N Parham Rd) @ Skipwith Rd	Henrico County	Remote	U
Rte 73 (N Parham Rd) @ Mayland Dr	Henrico County	Remote	U
Rte 73 (N Parham Rd) @ I-64 EB off-ramp	VDOT	On-Site	U

<sup>\*</sup> Control Type: Remote or On-Site







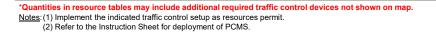


<sup>\*\*</sup> C = Coordinated; U = Uncoordinated; TBC = Time-Base Coordinated

**Detour Routes** 

CMS

**Ⅲ** ID##



WB Traf. Ctrl. Personnel

Incident Location

WB Detour Direction

EB Road/Ramp Closure

WB Road/Ramp Closure

Ν

VA State

Plane



**I-64** 

**Exit 181 to Exit 183** 





Sheet 1 of 2

#### **I-64 EASTBOUND**

#### TRAFFIC CONTROL POSTS

Post 1E – Facilitate left-turn traffic from the I-64 EB off-ramp onto Glenside Dr EB

Posts 2E-4E - Close ramp indicated on map

#### **DETOUR ROUTING INSTRUCTIONS**

- Take Exit 183 to Glenside Dr
- Turn LEFT onto Glenside Dr EB
- Continue along Glenside Dr for 1.7 mi.
- Turn RIGHT onto US 33 (Staples Mill Rd) SB
- Continue along US 33 (Staples Mill Rd) for 1.2 mi.
- Take RIGHT exit for I-64 EB access ramp

#### **CHANGEABLE MESSAGE SIGNS\*\*\*\***

CMS I-64 EB MM 182.0

Page 1: ACCIDENT | ROAD CLOSED | AT EXIT 183

Page 2: FOLLOW | DETOUR

PCMS; I-64 EB, 0.5 mi. prior to Exit 180A Page 1: ACCIDENT | ROAD | CLOSED

Page 2: USE | ALT | ROUTE

CMS I-64 EB MM 172.9

Page 1: ACCIDENT | ROAD CLOSED | AT EXIT 183

Page 2: USE | ALTERNATE | ROUTE

#### **I-64 WESTBOUND**

TRAFFIC CONTROL POSTS

Posts 1W & 2W – Close ramp indicated on map Post 3W – Facilitate left-turn traffic from US 33 (Staples Mill Rd) NB onto Glenside Dr WB

#### **DETOUR ROUTING INSTRUCTIONS**

- Take Exit 185 to US 33 (Staples Mill Rd) WB
- Continue along US 33 (Staples Mill Rd) for 1.1 mi.
- Turn LEFT onto Glenside Dr WB
- Continue along Glenside Dr for 1.4 mi.
- Take RIGHT exit for I-64 WB access ramp

### CHANGEABLE MESSAGE SIGNS\*\*\*\*

PCMS; I-64 WB, 1.0 mi. prior to Exit 185 Page 1: ROAD | CLOSED | AHEAD

Page 2: FOLLOW | DETOUR

PCMS; I-64 WB, 2.0 mi. prior to Exit 187 Page 1: ACCIDENT | ROAD | CLOSED

Page 2: USE | ALT | ROUTE

PCMS; I-195 NB at Rte 197 (Laburnum Ave) Exit

Page 1: I-64 W | CLOSED | AT EX185

Page 2: USE | ALT | ROUTE

CMS I-95 SB MM 81.2

Page 1: ACCIDENT | I-64 W CLOSED | AT EXIT 185

Page 2: USE | ALTERNATE | ROUTE

#### COORDINATING AGENCIES

VDOT TOC – Richmond	Virginia State Police – Division 1	Henrico County Police Division

Intersection	Operated By	Control Type*	Operation Type**
US 33 (Staples Mill Rd) @ Dickens Rd	VDOT	Remote	С
US 33 (Staples Mill Rd) @ Dumbarton Rd	VDOT	Remote	С
US 33 (Staples Mill Rd) @ Townhouse Rd / Aspen Ave	VDOT	Remote	С
US 33 (Staples Mill Rd) @ Glenside Dr / Hilliard Rd	VDOT	Remote	С
Glenside Dr @ Cloverdale St	Henrico County	Remote	U
Glenside Dr @ Bethlehem Dr	Henrico County	Remote	U
Glenside Dr @ Paragon Pl	Henrico County	Remote	U
Glenside Dr @ US 250 (W Broad St)	VDOT	Remote	С
Glenside Dr @ I-64 EB Off Ramp	VDOT	Remote	U

<sup>\*</sup> Control Type: Remote or On-Site

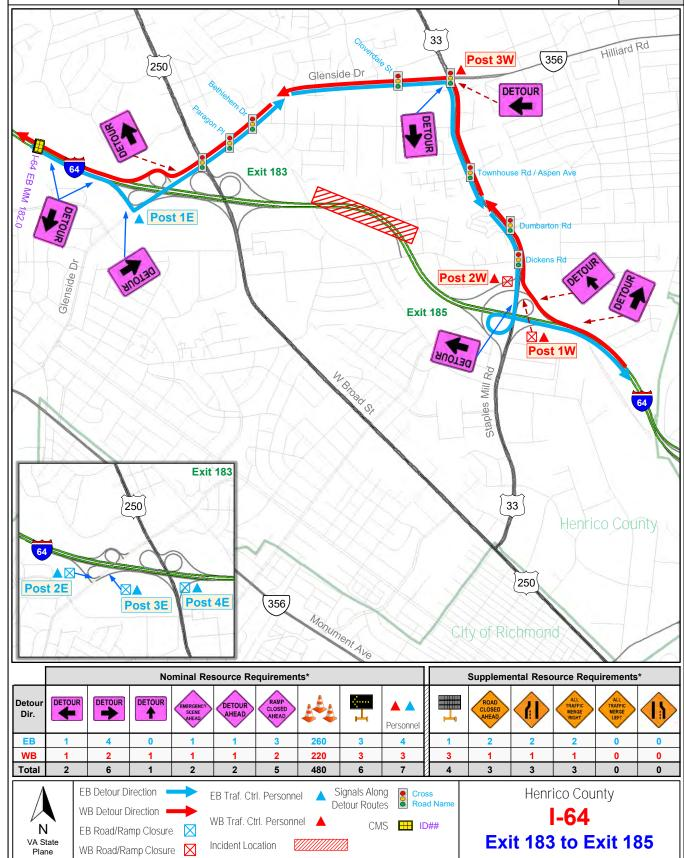
<sup>\*\*</sup> C = Coordinated; U = Uncoordinated; TBC = Time-Base Coordinated







Sheet 2 of 2









Sheet 1 of 3

#### **I-64 EASTBOUND I-64 WESTBOUND** TRAFFIC CONTROL POSTS TRAFFIC CONTROL POSTS Post 1W - Close ramp indicated on map Post 1E – Close ramp indicated on map Post 2E - Close ramp indicated on map Post 2W - Close ramp indicated on map Post 3E – Close ramp indicated on map Post 4E - Facilitate left-turn traffic from US 250 (W Broad St) EB onto US 33 (Staples Mill Rd) NB **DETOUR ROUTING INSTRUCTIONS**

- Take Exit 183 to US 250 (W Broad St) EB
- Continue along US 250 (W Broad St) for 2.2 mi.
- Turn LEFT onto US 33 (Staples Mill Rd) NB, if permitted. Note that *left-turn traffic prohibited from* 7AM - 6PM (Monday - Friday)
- Continue along US 33 (Staples Mill Rd) for 1.0 mi.
- Take RIGHT exit for I-64 EB access ramp

### CHANGEABLE MESSAGE SIGNS\*\*\*\*

CMS I-64 EB MM 182.0

Page 1: ACCIDENT | ROAD CLOSED | AT EXIT 183

Page 2: FOLLOW | DETOUR

PCMS; I-64 EB, 0.5 mi. prior to Exit 180A Page 1: ACCIDENT | ROAD | CLOSED

Page 2: USE | ALT | ROUTE

CMS I-64 EB MM 172.9

Page 1: ACCIDENT | ROAD CLOSED | AT EXIT 183

Page 2: USE | ALTERNATE | ROUTE

#### **DETOUR ROUTING INSTRUCTIONS**

- Take Exit 185 to US 33 (Staples Mill Rd) SB
- Continue along US 33 (Staples Mill Rd) for 1.5 mi.
- Turn RIGHT onto US 250 (W Broad St) WB
- Continue along US 250 (W Broad St) for 2.2 mi.
- Take RIGHT exit for I-64 WB access ramp

#### CHANGEABLE MESSAGE SIGNS\*\*\*\*

PCMS; I-64 WB, 1.0 mi. prior to Exit 185 Page 1: ROAD | CLOSED | AHEAD

Page 2: FOLLOW | DETOUR

PCMS; I-64 WB, 2.0 mi. prior to Exit 187 Page 1: ACCIDENT | ROAD | CLOSED

Page 2: USE | ALT | ROUTE

PCMS; I-195 NB at Rte 197 (Labernum Ave) Exit

Page 1: I-64 W | CLOSED | AT EX183

Page 2: USE | ALT | ROUTE

CMS I-95 SB MM 81.2

Page 1: ACCIDENT | I-64 W CLOSED | AT EX183

Page 2: USE | ALTERNATE | ROUTE

VDOT TOC – Richmond	Virginia State Police – Division 1	Henrico County Police Division
City of Richmond Department of		
Emergency Communications		









Intersection	Intersection Operated By		Operation
miter section	Operated By	Type*	Type**
US 33 (Staples Mill Rd) @ Bethlehem Rd	VDOT	Remote	С
US 33 (Staples Mill Rd) @ Libbie Mill Blvd	VDOT	Remote	С
US 33 (Staples Mill Rd) @ Waller Rd	VDOT	Remote	С
US 33 (Staples Mill Rd) @ Massie Rd	VDOT	Remote	С
US 33 (Staples Mill Rd) @ W Marshall St	VDOT	Remote	С
US 33 (Staples Mill Rd) @ US 250 (W Broad St)	City of Richmond		
US 250 (W Broad St) @ Willow Lawn Dr	VDOT	Remote	С
US 250 (W Broad St) @ Libbie Place	VDOT	Remote	С
US 250 (W Broad St) @ Libbie Ave	VDOT	Remote	С
US 250 (W Broad St) @ Horsepen Rd	VDOT	Remote	С
US 250 (W Broad St) @ Marriott	VDOT	Remote	С
US 250 (W Broad St) @ Dickens Rd	VDOT	Remote	С
US 250 (W Broad St) @ Forest Ave	VDOT	Remote	С

<sup>\*</sup> Control Type: Remote or On-Site

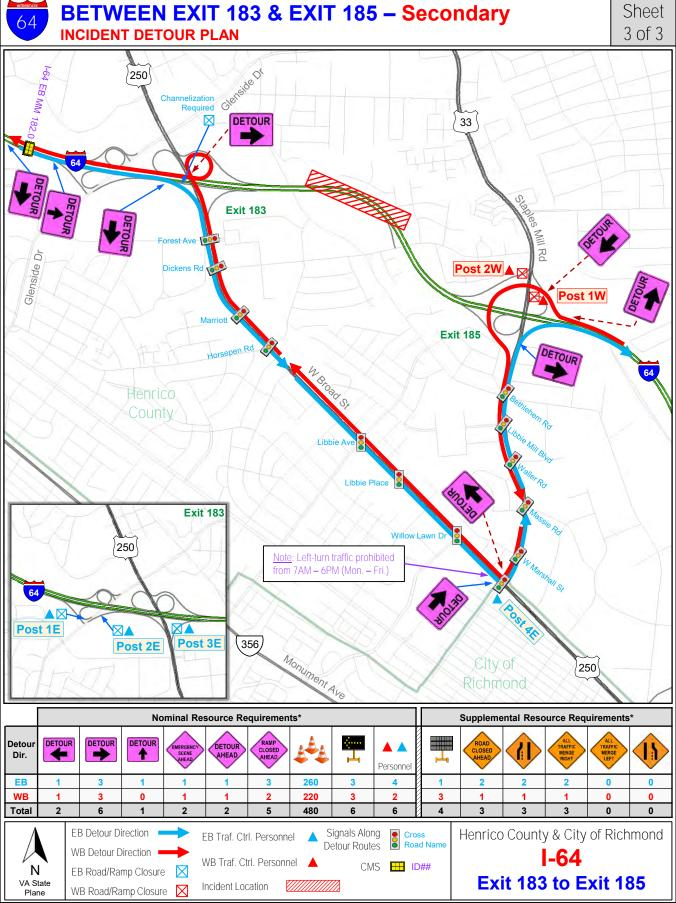








<sup>\*\*</sup> C = Coordinated; U = Uncoordinated; TBC = Time-Base Coordinated









Sheet 1 of 4

#### **I-64 EASTBOUND**

## TRAFFIC CONTROL POSTS

Posts 1E & 2E – Close ramp indicated on map

Post 3E – Facilitate left-turn traffic from US 33 (Staples Mill Rd) SB onto US 250 (W Broad St) EB

Post 4E – Facilitate left-turn traffic from US 250 (W Broad St) EB onto Rte 197 (Westwood Ave) NB

Post 5E – Facilitate left-turn traffic from N Hamilton St SB onto I-95 SB access ramp

#### DETOUR ROUTING INSTRUCTIONS (From I-64 EB)\*\*\*

- Take Exit 185 to US 33 (Staples Mill Rd) SB
- Continue along US 33 (Staples Mill Rd) for 0.9 mi.
- Turn LEFT onto US 250 (W Broad St) EB
- Continue along US 250 (W Broad St) for 0.8 mi.
- Turn LEFT onto Rte 197 (Westwood Ave) NB
- Continue along Rte 197 (Westwood Ave) for 0.6 mi.
- Turn RIGHT onto N Hamilton St SB
- Continue along N Hamilton St for 0.3 mi.
- Turn RIGHT onto the I-195 NB access ramp
- Continue along I-195 NB for 0.6 miles
- Keep RIGHT at fork towards Washington/Norfolk
- Take RIGHT exit for I-64 EB / I-95 SB access ramp

### DETOUR ROUTING INSTRUCTIONS (I-64 EB to I-195 SB)\*\*\*

- Take Exit 185 to US 33 (Staples Mill Rd) SB
- Continue along US 33 (Staples Mill Rd) for 0.9 mi.
- Turn LEFT onto US 250 (W Broad St) EB
- Continue along US 250 (W Broad St) for 0.8 mi.
- Turn LEFT onto Rte 197 (Westwood Ave)
- Continue along Rte 197 (Westwood Ave) for 0.6 mi.
- Turn RIGHT onto N Hamilton St SB
- Continue along N Hamilton St for 0.7 mi.
- Take LEFT exit for I-195 SB access ramp
   <u>Note</u>: A static sign "To I-195 South" with a straight
   arrow is needed where existing signs to I-95, I-64 and
   I-195 North are.

#### DETOUR ROUTING INSTRUCTIONS (I-64 EB to I-95 NB)\*\*\*

- Take Exit 185 to US 33 (Staples Mill Rd) SB
- Continue along US 33 (Staples Mill Rd) for 0.9 mi.
- Turn LEFT onto US 250 (W Broad St) EB
- Continue along US 250 (W Broad St) for 0.8 mi.
- Turn LEFT onto Rte 197 (Westwood Ave) NB
- Continue along Rte 197 (Westwood Ave) for 0.6 mi.
- Turn RIGHT onto N Hamilton St SB
- Continue along N Hamilton St for 0.3 mi.
- Take RIGHT exit for I-195 NB access ramp
- Follow signs to I-95 NB

#### \*\*\* DETOURS OCCUR SIMULTANEOUSLY

#### **I-64 WESTBOUND**

TRAFFIC CONTROL POSTS

Post 1W - Close ramp indicated on map

Post 2W - Close ramp indicated on map

Post 3W – Close ramp indicated on map

Post 4W – Close ramp indicated on map (2 personnel)

Post 5W – Facilitate left-turn traffic from Rte 73 (E Parham Rd) WB onto US 33 (Staples Mill Rd) SB

#### DETOUR ROUTING INSTRUCTIONS (From I-64 WB/I-95 NB)\*\*\*

- Follow signs to I-95 North
- Take I-95 North at Exit 79
- Continue along I-95 NB for 4.4 mi.
- Take RIGHT exit 83B onto Rte 73 (E Parham Rd) WB
- Continue along Rte 73 (E Parham Rd) for 3.5 mi.
- Turn LEFT onto US 33 (Staples Mill Rd) SB
- Continue along US 33 (Staples Mill Rd) for 2.5 mi.
- Take RIGHT exit for I-64 WB access ramp

#### DETOUR ROUTING INSTRUCTIONS (I-195 NB to I-64 WB)\*\*\*

- Follow signs to I-95 Washington
- After the fork with I-64 West, keep LEFT to merge onto I-95 NB
- Continue along I-95 NB for 4.3 mi.
- Take RIGHT exit 83B onto Rte 73 (E Parham Rd) WB
- Continue along Rte 73 (E Parham Rd) for 3.5 mi.
- Turn LEFT onto US 33 (Staples Mill Rd) SB
- Continue along US 33 (Staples Mill Rd) for 2.5 mi.
- Take RIGHT exit for I-64 WB access ramp

#### DETOUR ROUTING INSTRUCTIONS (I-95 SB to I-64 WB)\*\*\*


- Take RIGHT exit 83B to Rte 73 (E Parham Rd) WB
- Continue along Rte 73 (E Parham Rd) for 3.5 mi.
- Turn LEFT onto US 33 (Staples Mill Rd) SB
- Continue along US 33 (Staples Mill Rd) for 2.5 mi.
- Take RIGHT exit for I-64 WB access ramp

\*\*\* DETOURS OCCUR SIMULTANEOUSLY









Sheet 2 of 4

#### **I-64 / I-95 EASTBOUND**

## **CHANGEABLE MESSAGE SIGNS\*\*\*\***

PCMS; I-64 EB, 1.0 mi. prior to Exit 185 Page 1: ROAD | CLOSED | AHEAD Page 2: FOLLOW | DETOUR

CMS I-64 EB MM 182.0

Page 1: ACCIDENT | ROAD CLOSED | AT EXIT 185

Page 2: USE | ALTERNATE | ROUTE

CMS I-64 EB MM 172.9

Page 1: ACCIDENT | ROAD CLOSED | AT EXIT 185

Page 2: USE | ALTERNATE | ROUTE

#### **I-64 / I-95 WESTBOUND**

CHANGEABLE MESSAGE SIGNS\*\*\*\*

PCMS; I-64 WB/I-95 NB, 1.0 mi. prior to Exit 79

Page 1: I-64 W | CLOSED | AHEAD

Page 2: FOLLOW | DETOUR

PCMS; I-64 WB/I-95 NB, 2.3 mi. prior to Exit 79

Page 1: ACCIDENT | I-64 W | CLOSED

Page 2: USE | ALT | ROUTE

PCMS; I-195 NB, at Rte 197 (Laburnum Ave) exit

Page 1: I-64 W | CLOSED | AHEAD

Page 2: USE | ALT | ROUTE

CMS I-95 SB MM 81.2

Page 1: ACCIDENT | I-64 W CLOSED | AHEAD

Page 2: USE | ALTERNATE | ROUTE

VDOT TOC – Richmond	Virginia State Police – Division 1	Henrico County Police Division
City of Richmond Department of		
Emergency Communications		









Sheet 3 of 4

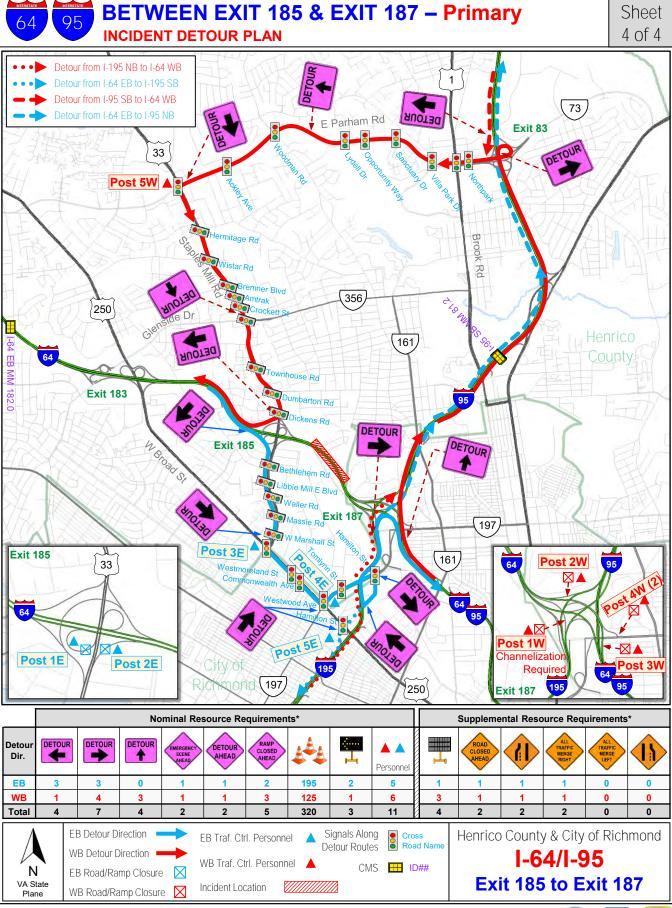
Intersection	Operated By	Control Type*	Operation Type**
US 33 (Staples Mill Rd) @ Bethlehem Rd	VDOT	Remote	С
US 33 (Staples Mill Rd) @ Libbie Mill East Blvd	VDOT	Remote	С
US 33 (Staples Mill Rd) @ Waller Rd	VDOT	Remote	С
US 33 (Staples Mill Rd) @ Massie Rd	VDOT	Remote	С
US 33 (Staples Mill Rd) @ W Marshall St	VDOT	Remote	С
US 33 (Staples Mill Rd) @ US 250 (W Broad St)	City of Richmond		
US 250 (W Broad St) @ Westmoreland St	City of Richmond		
US 250 (W Broad St) @ Commonwealth Ave	City of Richmond		
US 250 (W Broad St) @ Rte 197 (Westwood Ave)	City of Richmond		
US 250 (W Broad St) @ Hamilton St	City of Richmond		
Rte 197 (Westwood Ave) @ Tomlynn St	VDOT	On-Site	U
Rte 197 (Westwood Ave) @ Hamilton St	Henrico County	Remote	U
Rte 73 (E Parham Rd) @ Northpark	VDOT	Remote	С
Rte 73 (E Parham Rd) @ US 1 (Brook Rd)	VDOT	Remote	С
Rte 73 (E Parham Rd) @ Villa Park Dr	Henrico County	Remote	U
Rte 73 (E Parham Rd) @ Sanctuary Dr	Henrico County	Remote	U
Rte 73 (E Parham Rd) @ Opportunity Way	Henrico County	Remote	U
Rte 73 (E Parham Rd) @ Lydell Dr	Henrico County	Remote	U
Rte 73 (E Parham Rd) @ Woodman Rd	Henrico County	Remote	U
Rte 73 (E Parham Rd) @ Ackley Ave	Henrico County	Remote	U
Rte 73 (E Parham Rd) @ US 33 (Staples Mill Rd)	VDOT	Remote	С
US 33 (Staples Mill Rd) @ Hermitage Rd	VDOT	Remote	С
US 33 (Staples Mill Rd) @ Wistar Rd	VDOT	Remote	С
US 33 (Staples Mill Rd) @ Bremner Blvd	VDOT	Remote	С
US 33 (Staples Mill Rd) @ Amtrak Station	VDOT	Remote	С
US 33 (Staples Mill Rd) @ Crockett St	VDOT	Remote	С
US 33 (Staples Mill Rd) @ Glenside Dr	VDOT	Remote	С
US 33 (Staples Mill Rd) @ Townhouse Rd	VDOT	Remote	С
US 33 (Staples Mill Rd) @ Dumbarton Rd	VDOT	Remote	С
US 33 (Staples Mill Rd) @ Dickens Rd	VDOT	Remote	С
* Control Type: Remote or On-Site	dinated; U = Uncoordinated; TBC	C = Time-Base C	oordinated

















Sheet 1 of 3

#### **I-64 EASTBOUND**

# TRAFFIC CONTROL POSTS

Post 1E – Close ramp indicated on map Post 2E – Close ramp indicated on map

Post 3E – Facilitate left-turn traffic from US 250 (W Broad St) EB onto US 33 (Staples Mill Rd) NB

#### **DETOUR ROUTING INSTRUCTIONS**

- Take Exit 183 to US 250 (W Broad St) EB
- Continue along US 250 (W Broad St) for 2.2 mi.
- Turn LEFT onto US 33 (Staples Mill Rd) NB, if permitted. Note that <u>left-turn traffic prohibited from</u> 7AM – 6PM (Monday – Friday)
- Continue along US 33 (Staples Mill Rd) for 3.8 mi.
- Turn RIGHT onto Rte 73 (E Parham Rd) EB
- Continue along Rte 73 (E Parham Rd) for 3.6 mi.
- Take RIGHT exit for I-95 SB access ramp

#### **CHANGEABLE MESSAGE SIGNS\*\*\*\***

CMS I-64 EB MM 182.0

Page 1: ROAD | CLOSED | AHEAD Page 2: FOLLOW | DETOUR

PCMS; I-64 EB, 0.5 mi. prior to Exit 180 Page 1: ACCIDENT | ROAD | CLOSED

Page 2: USE | ALT | ROUTE

CMS I-64 EB MM 172.9

Page 1: ACCIDENT | ROAD CLOSED | AT EXIT 185

Page 2: USE | ALTERNATE | ROUTE

#### **I-64 WESTBOUND**

TRAFFIC CONTROL POSTS

Post 1W - Close ramp indicated on map

Post 2W – Close ramp indicated on map

Post 3W - Close ramp indicated on map

Post 4W – Close ramp indicated on map (2 personnel)

#### DETOUR ROUTING INSTRUCTIONS

- Follow signs to I-95 North
- Take I-95 North at Exit 79
- Continue along I-95 NB for 4.4 mi.
- Take RIGHT exit 83B onto Rte 73 (E Parham Rd) WB
- Continue along Rte 73 (E Parham Rd) for 6.1 mi.
- Take RIGHT exit for I-64 WB access ramp

#### **CHANGEABLE MESSAGE SIGNS\*\*\*\***

PCMS; I-64 WB/I-95 NB, 1.0 mi. prior to Exit 79

Page 1: I-64 W | CLOSED | AHEAD

Page 2: FOLLOW | DETOUR

PCMS; I-64 WB/I-95 NB, 2.3 mi. prior to Exit 79

Page 1: ACCIDENT | I-64 W | CLOSED

Page 2: USE | ALT | ROUTE

PCMS; I-195 NB, at Rte 197 (Laburnum Ave) exit

Page 1: I-64 W | CLOSED | AHEAD

Page 2: USE | ALT | ROUTE

CMS I-95 SB MM 81.2

Page 1: ACCIDENT | I-64 W CLOSED | AHEAD

Page 2: USE | ALTERNATE | ROUTE

VDOT TOC – Richmond	Virginia State Police – Division 1	Henrico County Police Division
City of Richmond Department of		
Emergency Communications		









Sheet 2 of 3

Intersection	Operated By	Control Type*	Operation Type**
US 250 (W Broad St) @ Forest Ave	VDOT	Remote	C
US 250 (W Broad St) @ Dickens Rd	VDOT	Remote	С
US 250 (W Broad St) @ Marriott	VDOT	Remote	С
US 250 (W Broad St) @ Horsepen Rd	VDOT	Remote	С
US 250 (W Broad St) @ Libbie Ave	VDOT	Remote	С
US 250 (W Broad St) @ Libbie Place	VDOT	Remote	С
US 250 (W Broad St) @ Willow Lawn Dr	VDOT	Remote	С
US 250 (W Broad St) @ US 33 (Staples Mill Rd)	VDOT	Remote	С
US 33 (Staples Mill Rd) @ W Marshall St	VDOT	Remote	С
US 33 (Staples Mill Rd) @ Massie Rd	VDOT	Remote	С
US 33 (Staples Mill Rd) @ Waller Rd	VDOT	Remote	С
US 33 (Staples Mill Rd) @ Libbie Mill East Blvd	VDOT	Remote	С
US 33 (Staples Mill Rd) @ Bethlehem Rd	VDOT	Remote	С
US 33 (Staples Mill Rd) @ Dickens Rd	VDOT	Remote	С
US 33 (Staples Mill Rd) @ Dumbarton Rd	VDOT	Remote	С
US 33 (Staples Mill Rd) @ Townhouse Rd	VDOT	Remote	С
US 33 (Staples Mill Rd) @ Glenside Dr	VDOT	Remote	С
US 33 (Staples Mill Rd) @ Crockett St	VDOT	Remote	С
US 33 (Staples Mill Rd) @ Brenmner Blvd	VDOT	Remote	С
US 33 (Staples Mill Rd) @ Wistar Rd	VDOT	Remote	С
US 33 (Staples Mill Rd) @ Hermitage Rd	VDOT	Remote	С
US 33 (Staples Mill Rd) @ Rte 73 (N Parham Rd)	VDOT	Remote	С
Rte 73 (N Parham Rd) @ Northpark	VDOT	Remote	С
Rte 73 (N Parham Rd) @ US 1 (Brook Rd)	VDOT	Remote	С
Rte 73 (N Parham Rd) @ Villa Park Dr	Henrico County	Remote	U
Rte 73 (N Parham Rd) @ Sanctuary Dr	Henrico County	Remote	U
Rte 73 (E Parham Rd) @ Opportunity Way	Henrico County	Remote	U
Rte 73 (E Parham Rd) @ Lydell Dr	Henrico County	Remote	U
Rte 73 (E Parham Rd) @ Woodman Rd	Henrico County	Remote	U
Rte 73 (E Parham Rd) @ Ackley Ave	Henrico County	Remote	U
Rte 73 (E Parham Rd) @ Prince Henry Dr	Henrico County	Remote	U
Rte 73 (E Parham Rd) @ Hungary Spring Rd	Henrico County	Remote	U
Rte 73 (E Parham Rd) @ Shrader Rd	Henrico County	Remote	U
Rte 73 (E Parham Rd) @ US 250 (W Broad St)	VDOT	Remote	С
Rte 73 (E Parham Rd) @ Skipwith Dr	Henrico County	Remote	U
Rte 73 (E Parham Rd) @ Mayland Dr	Henrico County	Remote	U

<sup>\*</sup> Control Type: Remote or On-Site

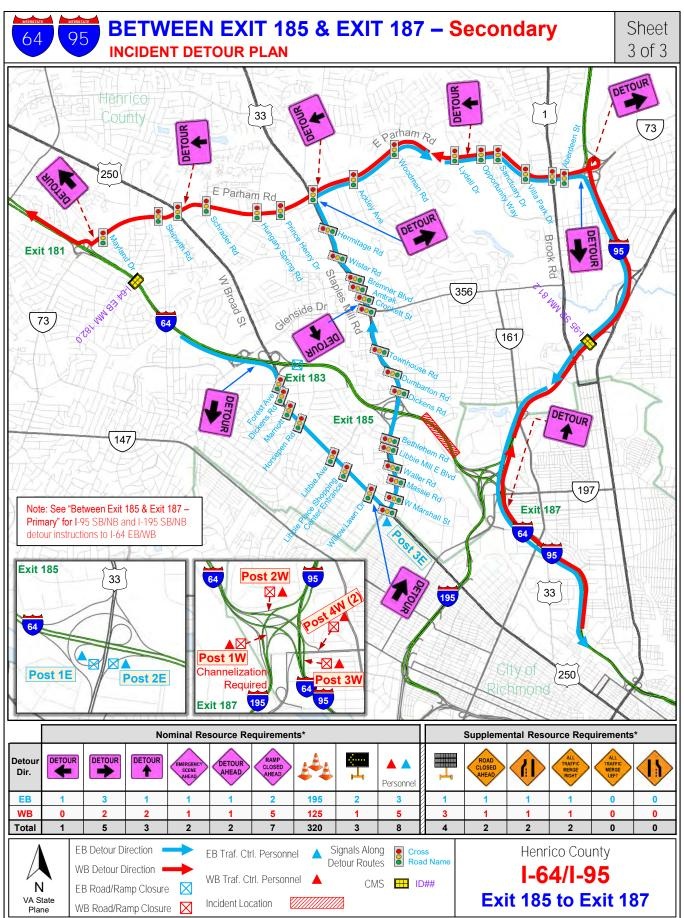








<sup>\*\*</sup> C = Coordinated; U = Uncoordinated; TBC = Time-Base Coordinated









#### **I-64 / I-95 EASTBOUND**

# TRAFFIC CONTROL POSTS

Post 1E - Facilitate left-turn traffic from I-64 EB/I-95 SB off ramp onto Rte 161 (North Blvd) NB

Post 2E - Close ramp indicated on map

Post 3E - Close ramp indicated on map

#### **I-64 / I-95 WESTBOUND**

#### TRAFFIC CONTROL POSTS

Post 1W – Close ramp indicated on map

Post 2W - Close ramp indicated on map

Post 3W - Facilitate left-turn traffic from US 360 (Mechanicsville Tpke) NB onto Rte 197 (W Laburnum Ave) WB

Post 4W - Facilitate left-turn traffic from Rte 197 (W Laburnum Ave) WB onto US 1/US 301 (Chamberlayne Ave) SB

Post 5W - Facilitate left-turn traffic from Rte 197 (W Laburnum Ave) WB onto the I-195 SB access ramp

#### **DETOUR ROUTING INSTRUCTIONS**

- Take Exit 78 on I-64 E/I-95 S for Rte 161 (North Blvd) then turn left onto Rte 161 NB
- Continue along North Blvd onto Hermitage Rd (Rte 161) for 0.5 mi.
- Turn RIGHT onto Rte 197 (W Laburnum Ave) EB
- Continue along W Laburnum Ave for 4.0 mi.
- Turn RIGHT onto US 360 (Mechanicsville Tpke) WB
- Continue along Mechanicsville Tpke for 1.7 mi.
- Take RIGHT exit for I-64 EB access ramp

#### DETOUR ROUTING INSTRUCTIONS (I-64 WB to I-64 WB)\*\*\*

- Take Exit 192 then turn RIGHT onto US 360 (Mechanicsville Tpke) EB
- Continue along Mechanicsville Tpke for 1.7 mi.
- Turn LEFT onto Rte 197 (W Laburnum Ave) WB
- Continue along W Laburnum Ave for 4.0 mi.
- Take RIGHT exit for I-64 WB access ramp

#### DETOUR ROUTING INSTRUCTIONS (I-64 WB to I-95 NB)\*\*\*

- Take Exit 192 then turn RIGHT onto US 360 (Mechanicsville Tpke) EB
- Continue along Mechanicsville Tpke for 1.7 mi.
- Turn LEFT onto Rte 197 (W Laburnum Ave) WB
- Continue along W Laburnum Ave for 3.0 mi.
- Turn RIGHT onto Chamberlayne Ave NB
- Continue on Chamberlayne Ave for 2.2 mi.
- Take LEFT exit for I-95 NB access ramp

#### DETOUR ROUTING INSTRUCTIONS (I-64 WB to I-95 SB)\*\*\*

- Take Exit 192 then turn RIGHT onto US 360 (Mechanicsville Tpke) EB
- Continue along Mechanicsville Tpke for 1.7 mi.
- Turn LEFT onto Rte 197 (W Laburnum Ave) WB
- Continue along W Laburnum Ave for 3.0 mi.
- Turn LEFT on US 1/US 301 (Chamberlayne Ave) SB
- Continue on Chamberlayne Ave for 2.8 mi.
- Take RIGHT exit for I-64 EB/I-95 SB access ramp

#### DETOUR ROUTING INSTRUCTIONS (I-64 WB to I-195 SB)\*\*\*

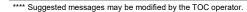
- Take Exit 192 then turn RIGHT onto US 360 (Mechanicsville Tpke) EB
- Continue along Mechanicsville Tpke for 1.7 mi.
- Turn LEFT onto Rte 197 (W Laburnum Ave) WB
- Continue along W Laburnum Ave for 4.8 mi.
- Take LEFT exit for I-195 SB access ramp

\*\*\* DETOURS OCCUR SIMULTANEOUSLY









Sheet 2 of 5

#### **I-64 / I-95 EASTBOUND**

**CHANGEABLE MESSAGE SIGNS\*\*\*\*** CMS; I-95 SB, 1.0 mi. prior to Exit 78 Page 1: ROAD | CLOSED | AHEAD Page 2: FOLLOW | DETOUR

CMS I-95 SB MM 81.2

Page 1: ACCIDENT | I-95 S CLOSED | AT EXIT 78

Page 2: USE | ALTERNATE | ROUTE

PCMS; I-64 EB at Exit 186

Page 1: I-95 S | CLOSED | AHEAD Page 2: FOLLOW | DETOUR

CMS I-64 EB MM 182.0

Page 1: ACCIDENT | I-95 S CLOSED | AT EXIT 78

Page 2: USE | ALTERNATE | ROUTE

PCMS; I-195 NB, at Rte 197 (Laburnum Ave) exit

Page 1: I-95 S | CLOSED | AHEAD Page 2: FOLLOW | DETOUR

#### I-64 / I-95 WESTBOUND

CHANGEABLE MESSAGE SIGNS\*\*\*\* PCMS; I-64 WB, 1.0 mi. prior to Exit 192 Page 1: ROAD | CLOSED | AHEAD Page 2: FOLLOW | DETOUR

CMS; I-64 WB at MM 194.3

Page 1: ACCIDENT | ROAD CLOSED | AT EXIT 192

Page 2: DETOUR | AHEAD

PCMS; I-95 NB, 1.0 mi. prior to Exit 75 Page 1: I-64 E | CLOSED | AHEAD Page 2: FOLLOW | DETOUR

PCMS; I-64 WB, 1.0 mi. prior to Exit 197 Page 1: ACCIDENT | ROAD | CLOSED

Page 2: USE | ALT | ROUTE CMS; I-64 WB at MM 207.0

Page 1: ACCIDENT | ROAD CLOSED | AT EXIT 192

Page 2: USE | ALTERNATE | ROUTE PCMS-WB; W Laburnum WB, 1000 ft. prior to

Chamberlayne Ave

Page 1: TO I-95N | RT AT | SIGNAL Page 2: TO I-95S | LFT AT | SIGNAL

#### COORDINATING AGENCIES

VDOT TOC – Richmond	Virginia State Police – Division 1	Henrico County Police Division
City of Richmond Department of		
Emergency Communications		

Intersection	Operated By	Control Type*	Operation Type**
Rte 161 (N Boulevard) @ I-64/I-95 Ramps	City of Richmond		
Rte 161 (N Boulevard) @ Westwood Ave	City of Richmond		
Rte 197 (W Laburnum Ave) @ Hermitage Rd	City of Richmond		
Rte 197 (W Laburnum Ave) @ Brook Rd	City of Richmond		
Rte 197 (W Laburnum Ave) @ US 1 / US 301 (Chamberlayne Ave)	City of Richmond		
Rte 197 (W Laburnum Ave) @ North Ave	City of Richmond		
Rte 197 (W Laburnum Ave) @ Pilots Ln	Henrico County	Remote	U
Rte 197 (W Laburnum Ave) @ Rte 627 (Richmond-Henrico Tpke)	Henrico County	Remote	U
Rte 197 (W Laburnum Ave) @ Carolina Ave	Henrico County	Remote	U
Rte 197 (W Laburnum Ave) @ Austin Ave	Henrico County	Remote	U
US 360 (Mechanicsville Tpke) @ Rte 197 (W Laburnum Ave)	VDOT	Remote	С
US 360 (Mechanicsville Tpke) @ Byron St	VDOT	Remote	С
US 360 (Mechanicsville Tpke) @ Dill Rd	VDOT	Remote	С
US 360 (Mechanicsville Tpke) @ Harvie Rd	VDOT	Remote	С

<sup>\*</sup> Control Type: Remote or On-Site


<sup>\*\*</sup> C = Coordinated; U = Uncoordinated; TBC = Time-Base Coordinated











# SIGNALS ALONG DETOUR ROUTES (CONT.)

Intersection Operated By		Control	Operation
110 000 (14 1 1 1 1 1 1 1 1 1 1 1 1 1 1 1 1 1 1	1 1	Type*	Type**
US 360 (Mechanicsville Tpke) @ Watts Ln	VDOT	Remote	C
US 360 (Mechanicsville Tpke) @ Crump St	VDOT	Remote	С
US 360 (Mechanicsville Tpke) @ Magnolia St	VDOT	Remote	С
Rte 161 (N Boulevard) @ I-64/I-95 Ramps	City of Richmond		
Rte 161 (N Boulevard) @ Westwood Ave	City of Richmond		
Rte 197 (W Laburnum Ave) @ Saunders Ave SB	City of Richmond		
Rte 197 (W Laburnum Ave) @ Saunders Ave NB	City of Richmond		
Rte 197 (W Laburnum Ave) @ Hermitage Rd	City of Richmond		
Rte 197 (W Laburnum Ave) @ Brook Rd	City of Richmond		
Rte 197 (W Laburnum Ave) @ US 1 / US 301 (Chamberlayne Ave)	City of Richmond		
Rte 197 (W Laburnum Ave) @ North Ave	City of Richmond		
Rte 197 (W Laburnum Ave) @ Pilots Ln	Henrico County	Remote	U
Rte 197 (W Laburnum Ave) @ Rte 627 (Richmond-Henrico Tpke)	Henrico County	Remote	U
Rte 197 (W Laburnum Ave) @ Carolina Ave	Henrico County	Remote	U
Rte 197 (W Laburnum Ave) @ Austin Ave	Henrico County	Remote	U
US 360 (Mechanicsville Tpke) @ Rte 197 (W Laburnum Ave)	VDOT	Remote	С
US 360 (Mechanicsville Tpke) @ Byron St	VDOT	Remote	С
US 360 (Mechanicsville Tpke) @ Dill Rd	VDOT	Remote	С
US 360 (Mechanicsville Tpke) @ Harvie Rd	VDOT	Remote	С
US 360 (Mechanicsville Tpke) @ Watts Ln	VDOT	Remote	С
US 360 (Mechanicsville Tpke) @ Crump St	VDOT	Remote	С
US 360 (Mechanicsville Tpke) @ Magnolia St	VDOT	Remote	С
US 1/US 301 @ Mitchell St	City of Richmond		
US 1/US 301 @ School St	City of Richmond		
US 1/US 301 @ Overbrook Rd	City of Richmond		
US 1/US 301 @ N Lombardy St	City of Richmond		
US 1/US 301 @ W Brookland Park Blvd	City of Richmond		
US 1/US 301 (Chamberlayne Ave) @ Westwood Ave	City of Richmond		
US 1/US 301 (Chamberlayne Ave) @ North Ave	City of Richmond		
US 1/US 301 (Chamberlayne Ave) @ Westbrook Ave	City of Richmond		
US 1/US 301 (Chamberlayne Ave) @ Azalea Ave	City of Richmond		
US 1/US 301 (Chamberlayne Ave) @ Wilmer Ave	VDOT	On-Site	U
US 1/US 301 (Chamberlayne Ave) @ I-95 off-ramp	VDOT	On-Site	U

<sup>\*</sup> Control Type: Remote or On-Site









<sup>\*\*</sup> C = Coordinated; U = Uncoordinated; TBC = Time-Base Coordinated



**Exit 190 to Exit 192** 





WB Road/Ramp Closure

Incident Location

VA State

Plane

**BETWEEN EXIT 190 & EXIT 192** Sheet 5 of 5 **INCIDENT DETOUR PLAN** Detour from I-64 WB to I-95 SB Detour from I-64 WB to I-95 NB Detour from I-64 WB to I-195 SB 161 County Vestbrook Ave **Exit 187** Exist. Sign to **Exit 186** Exist. Sign to W Laburnum Ave Post 4W Exit 79 DETOUR Post 1E Exit 78 Henrico County & City of Richmond EB Detour Direction Signals Along EB Traf. Ctrl. Personnel **Detour Routes** WB Detour Direction I-64/I-95 WB Traf. Ctrl. Personnel CMS **Ⅲ** ID## Ν EB Road/Ramp Closure **Exit 190 to Exit 192** VA State Incident Location Plane WB Road/Ramp Closure







Sheet 1 of 3

## **I-64 EASTBOUND**

### TRAFFIC CONTROL POSTS

Post 1E – Close ramp indicated on map

Post 2E - Close ramp indicated on map

Post 3E – Facilitate left-turn traffic from Rte 33 (Nine Mile Rd) WB onto the I-64 EB access ramp

# **I-64 WESTBOUND**

TRAFFIC CONTROL POSTS

Post 1W - Close ramp indicated on map

Post 2W – Close ramp indicated on map

Post 3W – Facilitate left-turn traffic from Rte 33 (Nine Mile Rd) EB onto Rte 197 (N Laburnum Ave) NB

Post 4W – Facilitate left-turn traffic from Rte 197 (N Laburnum Ave) NB onto US 360 (Mechanicsville Tpke) SB

## DETOUR ROUTING INSTRUCTIONS

- Take Exit 192 to US 360 (Mechanicsville Tpke) NB
- Continue along US 360 (Mechanicsville Tpke) for 1.7 mi.
- Turn RIGHT onto Rte 197 (N Laburnum Ave) SB
- Continue along Rte 197 (N Laburnum Ave) for 2.9 mi.
- Turn RIGHT onto Rte 33 (Nine Mile Rd) WB
- Continue along Rte 33 (Nine Mile Rd) for 1.5 mi.
- Turn LEFT onto the I-64 EB access ramp

#### **DETOUR ROUTING INSTRUCTIONS**

- Take Exit 193B towards Rte 33 (Nine Mile Rd)
- Turn RIGHT onto Rte 33 (Nine Mile Rd) EB
- Continue along Rte 33 (Nine Mile Rd) for 1.2 mi.
- Turn LEFT onto Rte 197 (N Laburnum Ave) NB
- Continue along Rte 197 (N Laburnum Ave) for 2.9 mi.
- Turn LEFT onto US 360 (Mechanicsville Tpke) SB
  Continue along US 360 (Mechanicsville Tpke) for 1.6
- mi.
- Take RIGHT exit for I-64 WB access ramp

#### CHANGEABLE MESSAGE SIGNS\*\*\*\*

PCMS; I-64 EB, 0.75 mi. prior to Exit 192 Page 1: ROAD | CLOSED | AHEAD Page 2: FOLLOW | DETOUR

PCMS; I-64 EB, at Exit 76B

Page 1: ACCIDENT | I-64 E | CLOSED

Page 2: DETOUR | AHEAD

#### CHANGEABLE MESSAGE SIGNS\*\*\*\*

CMS I-64 WB MM 194.3

Page 1: ROAD | CLOSED | AHEAD

Page 2: FOLLOW | DETOUR

PCMS; I-64 WB, 1.0 mi. prior to Exit 196
Page 1: ACCIDENT | ROAD | CLOSED

Page 2: USE | ALT | ROUTE

VDOT TOC – Richmond	Virginia State Police – Division 1	Henrico County Police Division
City of Richmond Department of		
Emergency Communications		









Intersection	Operated By	Control Type*	Operation Type**
US 360 (Mechanicsville Tpke) @ Magnolia St	VDOT	Remote	С
US 360 (Mechanicsville Tpke) @ Bloom Lan/Crump St	VDOT	Remote	С
US 360 (Mechanicsville Tpke) @ Watts Ln	VDOT	Remote	С
US 360 (Mechanicsville Tpke) @ Harvie Rd	VDOT	Remote	С
US 360 (Mechanicsville Tpke) @ Dill Rd	VDOT	Remote	С
US 360 (Mechanicsville Tpke) @ Byron St	VDOT	Remote	С
US 360 (Mechanicsville Tpke) @ Rte 197 (N Laburnum Ave)	VDOT	Remote	С
Rte 197 (N Laburnum Ave) @ Harvie Rd	Henrico County	Remote	U
Rte 197 (N Laburnum Ave) @ Creighton Rd	Henrico County	Remote	U
Rte 33 (Nine Mile Rd) @ Rte 197 (N Laburnum Ave)	VDOT	Remote	С
Rte 33 (Nine Mile Rd) @ Meadow Spring Rd	VDOT	Remote	С
Rte 33 (Nine Mile Rd) @ Masonic Ln	VDOT	Remote	С
Rte 33 (Nine Mile Rd) @ Dabbs House Rd / Taylor Rd	VDOT	Remote	С
Rte 33 (Nine Mile Rd) @ Gordon Ln	VDOT	Remote	С

<sup>\*</sup> Control Type: Remote or On-Site



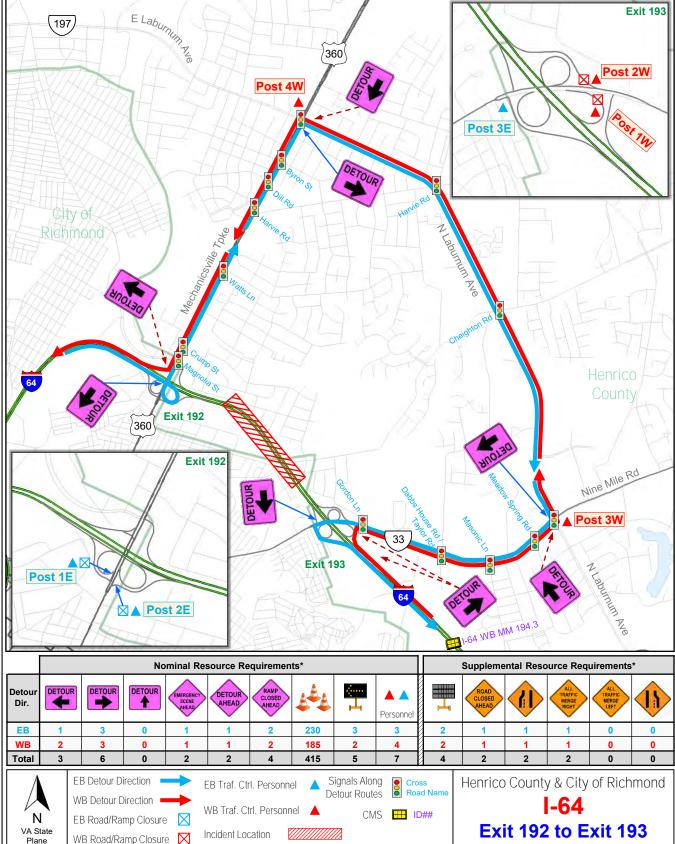






<sup>\*\*</sup> C = Coordinated; U = Uncoordinated; TBC = Time-Base Coordinated

Sheet 3 of 3









# LOUELOURING

# **I-64 EASTBOUND**

TRAFFIC CONTROL POSTS

Post 1E – Close ramp indicated on map

Post 2E – Facilitate left-turn traffic from S Laburnum Ave SB onto the I-64 EB access ramp

#### **I-64 WESTBOUND**

TRAFFIC CONTROL POSTS

Post 1W – Close ramp indicated on map Post 2W – Close ramp indicated on map

Post 3W – Facilitate left-turn traffic from S Laburnum Ave NB onto Rte 33 (Nine Mile Rd) WB

#### **DETOUR ROUTING INSTRUCTIONS**

- Take Exit 192 to US 360 (Mechanicsville Tpke) NB
- Continue along US 360 (Mechanicsville Tpke) for 1.7 mi.
- Turn RIGHT onto Rte 197 (N Laburnum Ave) SB
- Continue along Rte 197 (N Laburnum Ave) for 2.9 mi.
- Rte 197 (N Laburnum Ave) becomes S Laburnum Ave
- Continue along S Laburnum Ave for 1.1 mi.
- Turn LEFT onto the I-64 EB access ramp

## **DETOUR ROUTING INSTRUCTIONS**

- Take Exit 195
- Turn RIGHT onto S Laburnum Ave NB
- Continue along S Laburnum Ave for 0.9 mi.
- Turn LEFT onto Rte 33 (Nine Mile Rd) WB
- Continue along Rte 33 (Nine Mile Rd) for 1.3 mi.
- Take RIGHT exit for I-64 WB access ramp

#### CHANGEABLE MESSAGE SIGNS\*\*\*\*

PCMS; I-64 EB, 0.75 mi. prior to Exit 192 Page 1: ROAD | CLOSED | AHEAD Page 2: FOLLOW | DETOUR PCMS; I-64 EB, at Exit 76B

Page 1: ACCIDENT | I-64 E | CLOSED

Page 2: DETOUR | AHEAD

#### CHANGEABLE MESSAGE SIGNS\*\*\*\*

PCMS; I-64 WB, 1.0 mi. prior to Exit 195 Page 1: ROAD | CLOSED | AHEAD Page 2: FOLLOW | DETOUR

PCMS; I-64 WB, 1.0 mi. prior to Exit 197 Page 1: ACCIDENT | ROAD | CLOSED

Page 2: DETOUR | AEAD

PCMS; I-64 WB, 2.0 mi. prior to Exit 200 Page 1: ROAD | CLOSED | AT EXIT 195

Page 2: USE | ALT | ROUTE

VDOT TOC – Richmond	Virginia State Police – Division 1	Henrico County Police Division
City of Richmond Department of		
Emergency Communications		









Intersection	Operated By	Control Type*	Operation Type**
US 360 (Mechanicsville Tpke) @ Magnolia St	VDOT	Remote	С
US 360 (Mechanicsville Tpke) @ Crump St	VDOT	Remote	С
US 360 (Mechanicsville Tpke) @ Watts Ln	VDOT	Remote	С
US 360 (Mechanicsville Tpke) @ Harvie Rd	VDOT	Remote	С
US 360 (Mechanicsville Tpke) @ Dill Rd	VDOT	Remote	С
US 360 (Mechanicsville Tpke) @ Byron St	VDOT	Remote	С
US 360 (Mechanicsville Tpke) @ Rte 197 (N Laburnum Ave)	VDOT	Remote	С
Rte 197 (N Laburnum Ave) @ Harvie Rd	Henrico County	Remote	U
Rte 197 (N Laburnum Ave) @ Creighton Rd	Henrico County	Remote	U
Rte 197 (S Laburnum Ave) @ Rte 33 (Nine Mile Rd)	VDOT	VDOT	Remote
Rte 197 (S Laburnum Ave) @ I-64 WB off-ramp	VDOT	VDOT	Remote
Rte 197 (S Laburnum Ave) @ I-64 EB on-ramp	VDOT	VDOT	Remote
Rte 33 (Nine Mile Rd) @ Meadowspring Rd	VDOT	VDOT	Remote
Rte 33 (Nine Mile Rd) @ Masonic Ln	VDOT	VDOT	Remote
Rte 33 (Nine Mile Rd) @ Dabbs House Rd	VDOT	VDOT	Remote
Rte 33 (Nine Mile Rd) @ Gordons Ln	VDOT	VDOT	Remote

<sup>\*</sup> Control Type: Remote or On-Site



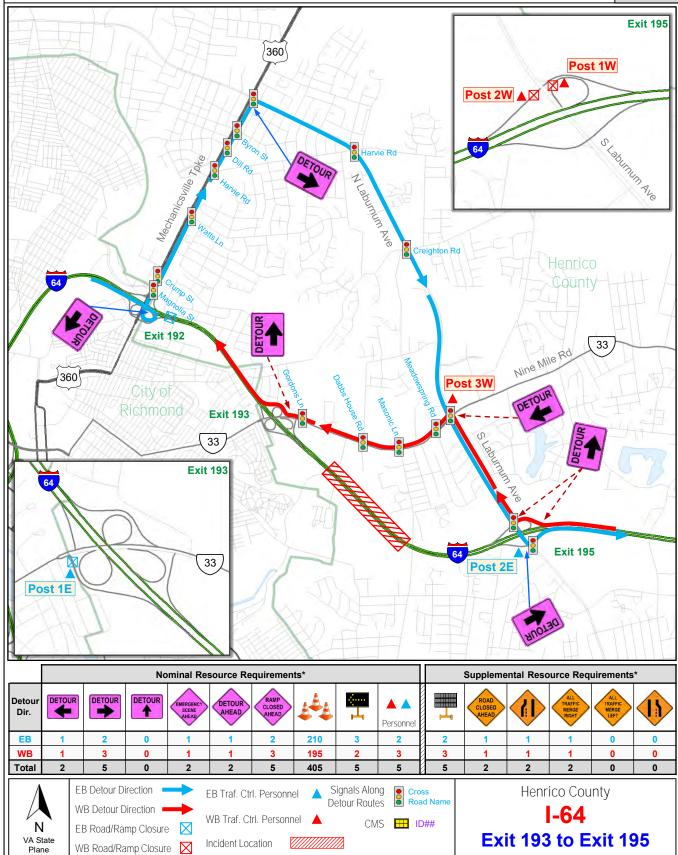






<sup>\*\*</sup> C = Coordinated; U = Uncoordinated; TBC = Time-Base Coordinated

Sheet 3 of 3









#### **I-64 EASTBOUND**

### **I-64 WESTBOUND**

#### TRAFFIC CONTROL POSTS

#### Post 1E - Close ramp indicated on map

Post 2E – Facilitate left-turn traffic from S Laburnum Ave SB onto US 60 (Williamsburg Rd) EB

Post 3E – Facilitate left-turn traffic from US 60 (Williamsburg Rd) EB onto Rte 156 (S Airport Dr) NB

#### **DETOUR ROUTING INSTRUCTIONS**

- Take Exit 195
- Keep RIGHT at fork onto S Laburnum Ave SB
- Continue along S Laburnum Ave for 1.1 mi.
- Turn LEFT onto US 60 (Williamsburg Rd) EB
- Continue along US 60 (Williamsburg Rd) for 1.2 mi.
- Turn LEFT onto Rte 156 (S Airport Dr) NB
- Continue along Rte 156 (S Airport Dr) for 0.4 mi.
- Take RIGHT exit for I-64 EB access ramp

#### CHANGEABLE MESSAGE SIGNS\*\*\*\*

PCMS; I-64 EB, 1.0 mi. prior to Exit 195 Page 1: ROAD | CLOSED | AHEAD Page 2: FOLLOW | DETOUR

PCMS; I-64 EB, 0.5 mi. prior to Exit 193
Page 1: ACCIDENT | ROAD | CLOSED

Page 2: DETOUR | AHEAD

#### TRAFFIC CONTROL POSTS

Post 1W – Close ramp indicated on map Post 2W – Close ramp indicated on map

#### **DETOUR ROUTING INSTRUCTIONS**

- Take Exit 197A to Rte 156 (S Airport Dr) SB
- Continue along Rte 156 (S Airport Dr) for 0.9 mi.
- Turn RIGHT onto US 60 (Williamsburg Rd) WB
- Continue along US 60 (Williamsburg Rd) for 1.2 mi.
- Turn RIGHT onto S Laburnum Ave NB
- Continue along S Laburnum Ave for 1.2 mi.
- Take RIGHT exit for I-64 WB access ramp

#### **CHANGEABLE MESSAGE SIGNS\*\*\*\***

PCMS; I-64 WB, 1.0 mi. prior to Exit 197A Page 1: ROAD | CLOSED | AHEAD

Page 2: FOLLOW | DETOUR

PCMS; I-64 WB, 2.2 mi. prior to Exit 197A Page 1: ACCIDENT | ROAD | CLOSED

Page 2: DETOUR | AHEAD

PCMS; I-64 WB, 2.0 mi. prior to Exit 200 Page 1: ROAD | CLOSED | AT EX197

Page 2: USE | ALT | ROUTE

PCMS; I-295 SB, 2.0 mi. prior to Exit 31 Page 1: I-64 W | CLOSED | AT EX197

Page 2: USE | ALT | ROUTE

PCMS; I-295 NB, 2.0 mi. prior to Exit 28 Page 1: I-64 W | CLOSED | AT EX197

Page 2: USE | ALT | ROUTE

VDOT TOC – Richmond	Virginia State Police – Division 1	Henrico County Police Division









Intersection	Operated By	Control Type*	Operation Type**
I-64 EB off-ramp @ S Laburnum Ave	VDOT	Remote	С
S Laburnum Ave @ Gay Ave	VDOT	Remote	С
S Laburnum Ave @ Jan Rd	VDOT	Remote	С
S Laburnum Ave @ Audubon Rd	VDOT	Remote	С
S Laburnum Ave @ Finlay St	VDOT	Remote	С
US 60 (Williamsburg Rd) @ S Laburnum Ave	VDOT	Remote	С
US 60 (Williamsburg Rd) @ Oakley's Ln	VDOT	Remote	С
US 60 (Williamsburg Rd) @ Airport Square Ln / Lewis Rd	VDOT	Remote	С
US 60 (Williamsburg Rd) @ Rte 156 (S Airport Dr)	VDOT	Remote	С
Rte 156 (S Airport Dr) @ Audubon Rd	VDOT	Remote	С

<sup>\*</sup> Control Type: Remote or On-Site

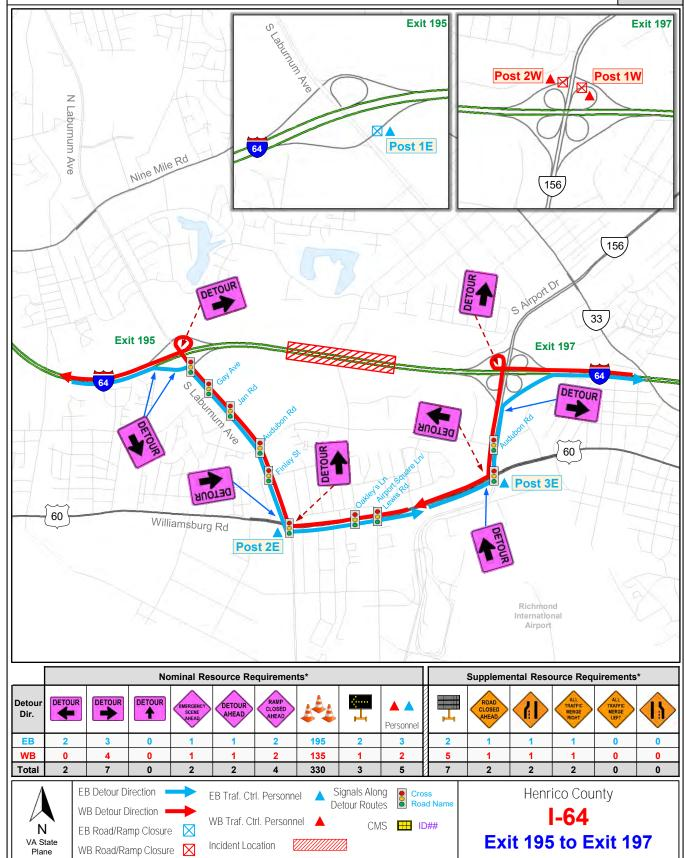






<sup>\*\*</sup> C = Coordinated; U = Uncoordinated; TBC = Time-Base Coordinated

Sheet 3 of 3









### **I-64 EASTBOUND**

### I-64 WESTBOUND

#### TRAFFIC CONTROL POSTS

# Post 1E – Close ramp indicated on map and facilitate left-

turn traffic from I-64 EB off-ramp onto S Laburnum Ave NB

#### TRAFFIC CONTROL POSTS

Post 1W – Close ramp indicated on map

Post 2W – Close ramp indicated on map

Post 3W – Facilitate left-turn traffic from Rte 156 (S Airport Dr) NB onto Rte 33 (Nine Mile Rd) WB

Post 4W – Facilitate left-turn traffic from Rte 33 (Nine Mile Rd) WB onto S Laburnum Ave SB

#### **DETOUR ROUTING INSTRUCTIONS**

- Take Exit 195
- Turn LEFT onto S Laburnum Ave NB
- Continue along S Laburnum Ave for 1.1 mi.
- Turn RIGHT onto Rte 33 (Nine Mile Rd) EB
- Continue along Rte 33 (Nine Mile Rd) for 3.3 mi.
- Turn RIGHT onto Rte 156 (S Airport Dr) SB
- Continue along Rte 156 (S Airport Dr) for 0.7 mi.
- Take RIGHT exit for I-64 EB access ramp

#### **DETOUR ROUTING INSTRUCTIONS**

- Take Exit 197A
- Turn RIGHT onto Rte 156 (S Airport Dr) SB
- Continue along Rte 156 (S Airport Dr) for 0.5 mi.
- Turn LEFT onto Rte 33 (Nine Mile Rd) WB
- Continue along Rte 33 (Nine Mile Rd) for 3.3 mi.
- Turn LEFT onto S Laburnum Ave NB
- Continue along S Laburnum Ave for 0.9 mi.
- Take RIGHT exit for I-64 WB access ramp

#### **CHANGEABLE MESSAGE SIGNS\*\*\*\***

PCMS; I-64 EB, 1.0 mi. prior to Exit 195 Page 1: ROAD | CLOSED | AHEAD Page 2: FOLLOW | DETOUR

PCMS; I-64 EB, 0.5 mi. prior to Exit 193
Page 1: ACCIDENT | ROAD | CLOSED

Page 2: DETOUR | AHEAD

### CHANGEABLE MESSAGE SIGNS\*\*\*\*

PCMS; I-64 WB, 1.0 mi. prior to Exit 197A Page 1: ROAD | CLOSED | AHEAD

Page 2: FOLLOW | DETOUR

PCMS; I-64 WB, 2.2 mi. prior to Exit 197A

Page 1: ACCIDENT | ROAD | CLOSED

Page 2: DETOUR | AHEAD

PCMS; I-64 WB, 2.0 mi. prior to Exit 200

Page 1: ROAD | CLOSED | AT EX197

Page 2: USE | ALT | ROUTE

PCMS; I-295 SB, 2.0 mi. prior to Exit 31

Page 1: I-64 W | CLOSED | AT EX197

Page 2: USE | ALT | ROUTE

PCMS; I-295 NB, 2.0 mi. prior to Exit 28

Page 1: I-64 W | CLOSED | AT EX197

Page 2: USE | ALT | ROUTE

VDOT TOC – Richmond	Virginia State Police – Division 1	Henrico County Police Division









Sheet 2 of 3

Intersection	Operated By	Control Type*	Operation Type**
S Laburnum Ave @ I-64 EB off-ramp	VDOT	Remote	С
S Laburnum Ave @ I-64 WB on-ramp	VDOT	Remote	С
S Laburnum Ave @ Colwyk Ave	Henrico County	Remote	U
S Laburnum Ave @ Rte 33 (Nine Mile Rd)	VDOT	Remote	С
Rte 33 (Nine Mile Rd) @ Kenway Ave	VDOT	Remote	С
Rte 33 (Nine Mile Rd) @ E Cedar Fork Rd	VDOT	Remote	С
Rte 33 (Nine Mile Rd) @ Pleasant St	VDOT	Remote	С
Rte 33 (Nine Mile Rd) @ Newbridge Rd	VDOT	Remote	С
Rte 33 (Nine Mile Rd) @ Holly Ave	VDOT	Remote	С
Rte 33 (Nine Mile Rd) @ Rte 156 (S Airport Dr)	VDOT	Remote	С

<sup>\*</sup> Control Type: Remote or On-Site



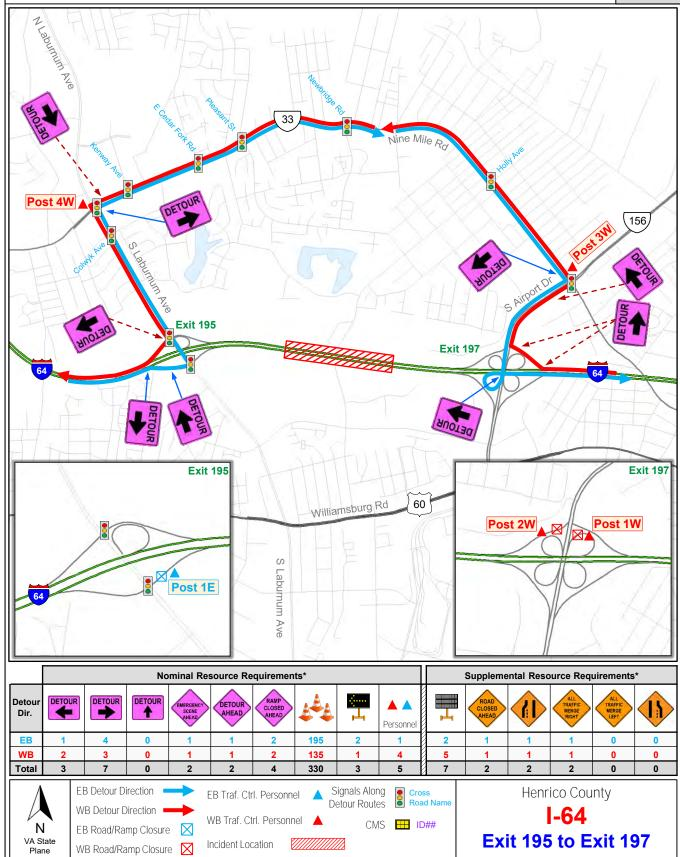






<sup>\*\*</sup> C = Coordinated; U = Uncoordinated; TBC = Time-Base Coordinated

Sheet 3 of 3









### **I-64 EASTBOUND**

#### TRAFFIC CONTROL POSTS

Post 1E – Close ramp indicated on map Post 2E – Close ramp indicated on map

#### DETOUR ROUTING INSTRUCTIONS (From I-64 EB)\*\*\*

- Take Exit 197B onto Rte 156 (N Airport Dr) NB
- Continue along Rte 156 (N Airport Dr) for 2.5 mi.
- Take RIGHT exit for I-295 SB access ramp
- Continue along I-295 SB for 1.7 mi.
- Take Exit 28A onto I-64 EB

#### DETOUR ROUTING INSTRUCTIONS (I-64 EB to I-295 NB)\*\*\*

- Take Exit 197B onto Rte 156 (N Airport Dr) NB
- Continue along Rte 156 (N Airport Dr) for 2.7 mi.
- Take RIGHT exit for I-295 NB access ramp

#### DETOUR ROUTING INSTRUCTIONS (I-64 EB to I-295 SB)\*\*\*

- Take Exit 197B onto Rte 156 (N Airport Dr) NB
- Continue along Rte 156 (N Airport Dr) for 2.5 mi.
- Take RIGHT exit for I-295 SB access ramp

#### \*\*\* DETOURS OCCUR SIMULTANEOUSLY

#### CHANGEABLE MESSAGE SIGNS\*\*\*\*

PCMS; I-64 EB, 1.0 mi. prior to Exit 197 Page 1: ROAD | CLOSED | AHEAD Page 2: FOLLOW | DETOUR

PCMS; I-64 EB, 1.0 mi. prior to Exit 195
Page 1: ACCIDENT | ROAD | CLOSED

Page 2: DETOUR | AHEAD

#### **I-64 WESTBOUND**

#### TRAFFIC CONTROL POSTS

Post 1W – Close ramp indicated on map Post 2W – Close ramp indicated on map

#### DETOUR ROUTING INSTRUCTIONS (From I-64 WB)\*\*\*

- Take Exit 200 onto I-295 NB C/D lane
- Continue along I-295 C/D lane for 0.5 mi.
- Take RIGHT exit onto I-295 NB
- Continue along I-295 for 1.8 mi.
- Take Exit 31B onto Rte 156 (N Airport Dr) SB
- Continue along Rte 156 (N Airport Dr) for 2.7 mi.
- Take RIGHT exit for I-64 WB access ramp

#### DETOUR ROUTING INSTRUCTIONS (I-295 NB to I-64 WB)\*\*\*

- Take Exit 31B to Rte 156 (N Airport Dr) SB
- Continue along Rte 156 (N Airport Dr) for 2.7 mi.
- Take RIGHT exit for I-64 WB access ramp

#### DETOUR ROUTING INSTRUCTIONS (I-295 SB to I-64 WB)\*\*\*

- Take Exit 31B to Rte 156 (N Airport Dr) SB
- Continue along Rte 156 (N Airport Dr) for 2.7 mi.
- Take RIGHT exit for I-64 WB access ramp

#### \*\*\* DETOURS OCCUR SIMULTANEOUSLY

#### CHANGEABLE MESSAGE SIGNS\*\*\*\*

PCMS; I-64 WB, 1.0 mi. prior to Exit 200

Page 1: ROAD | CLOSED | AHEAD

Page 2: FOLLOW | DETOUR

PCMS; I-64 WB, 3.0 mi. prior to Exit 200

Page 1: ACCIDENT | ROAD | CLOSED

Page 2: DETOUR | AHEAD

PCMS; I-64 WB, 2.0 mi. prior to Exit 205

Page 1: ROAD | CLOSED | AT EX200

Page 2: USE | ALT | ROUTE

PCMS; I-295 SB, 1.0 mi. prior to Exit 31

Page 1: EX 29 B | TO I-64W | CLOSED

Page 2: DETOUR | AHEAD

CMS I-295 SB MM 36.1

Page 1: ACCIDENT | I-64 WEST | EXIT 29B CLOSED

Page 2: USE | ALTERNATE | ROUTE

PCMS; I-295 NB, 2.0 mi. prior to Exit 28

Page 1: I-64 W | CLOSED | AT EX 28

Page 2: DETOUR | AHEAD









Sheet 2 of 3

### **COORDINATING AGENCIES**

VDOT TOC – Richmond	Virginia State Police – Division 1	Hanover Co. Communications Center
Henrico County Police Division		

Intersection	Operated By	Control Type*	Operation Type**
Rte 156 (N Airport Dr) @ E Washington St	VDOT	Remote	U
Rte 156 (N Airport Dr) @ Nine Mile Rd	VDOT	Remote	С

<sup>\*</sup> Control Type: Remote or On-Site



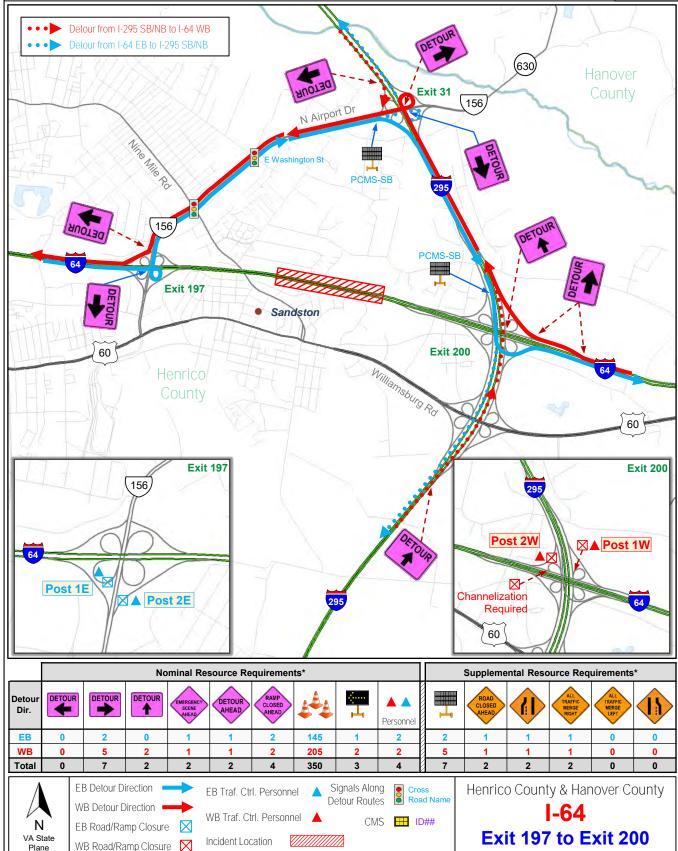






<sup>\*\*</sup> C = Coordinated; U = Uncoordinated; TBC = Time-Base Coordinated

Sheet 3 of 3









#### **I-64 EASTBOUND**

#### TRAFFIC CONTROL POSTS

Posts 1E, 2E - Close ramp indicated on map Post 3E - Facilitate left-turn traffic from Rte 156 (S Airport Dr) SB onto US 60 (Williamsburg Rd) EB

#### DETOUR ROUTING INSTRUCTIONS (From I-64 EB)\*\*\*

- Take Exit 197A onto Rte 156 (S Airport Dr) SB
- Continue along Rte 156 (S Airport Dr) for 0.4 mi.
- Turn LEFT onto US 60 (Hwy 60) EB
- Continue along US 60 (Hwy 60) for 3.3 mi.
- Take RIGHT exit onto I-295 NB
- Continue along I-295 SB C/D lane for 0.3 mi.
- Take RIGHT exit for I-64 EB access ramp

#### DETOUR ROUTING INSTRUCTIONS (I-64 EB to I-295 NB)\*\*\*

- Take Exit 197B onto Rte 156 (S Airport Dr) NB
- Continue along Rte 156 (N Airport Dr) for 2.7 mi.
- Take RIGHT exit for I-295 NB access ramp

#### DETOUR ROUTING INSTRUCTIONS (I-64 EB to I-295 SB)\*\*\*

- Take Exit 197A onto Rte 156 (S Airport Dr) SB
- Continue along Rte 156 (S Airport Dr) for 0.4 mi.
- Turn LEFT onto US 60 (Hwy 60) EB
- Continue along US 60 (Hwy 60) for 3.1 mi.
- Take RIGHT exit for I-295 SB access ramp

#### \*\*\* DETOURS OCCUR SIMULTANEOUSLY

#### CHANGEABLE MESSAGE SIGNS\*\*\*\*

PCMS; I-64 EB, 1.0 mi. prior to Exit 197 Page 1: ROAD | CLOSED | AHEAD Page 2: FOLLOW | DETOUR

PCMS; I-64 EB, 1.0 mi. prior to Exit 195 Page 1: ACCIDENT | ROAD | CLOSED

Page 2: DETOUR | AHEAD

#### **I-64 WESTBOUND**

#### TRAFFIC CONTROL POSTS

Posts 1W, 2W - Close ramp indicated on map

#### DETOUR ROUTING INSTRUCTIONS (From I-64 WB)\*\*\*

- Take Exit 200 towards I-295
- Continue along C/D lane for 0.9 mi.
- Take RIGHT exit onto I-295 SB
- Continue along I-295 SB C/D lane for 0.5 mi.
- Take RIGHT exit to US 60 (Hwy 60) WB
- Continue along US 60 (Hwy 60) for 2.8 mi.
- Turn RIGHT onto Rte 156 (S Airport Dr) NB
- Continue along Rte 156 (S Airport Dr) for 0.6 mi.
- Take RIGHT exit for I-64 WB access ramp

#### DETOUR ROUTING INSTRUCTIONS (I-295 NB to I-64 WB)\*

- Take Exit 28 to I-295 NB
- Continue along I-295 NB C/D lane for 0.7 mi.
- Take RIGHT exit onto US 60 (Hwy 60) WB
- Continue along US 60 (Hwy 60) for 3.3 mi.
- Turn RIGHT onto Rte 156 (S Airport Dr) NB
- Continue along Rte 156 (S Airport Dr) for 0.6 mi.
- Take RIGHT exit for I-64 WB access ramp

#### DETOUR ROUTING INSTRUCTIONS (I-295 SB to I-64 WB)\*\*\*

- Take Exit 31B onto Rte 156 (S Airport Dr) SB
- Continue along Rte 156 (S Airport Dr) for 2.5 mi.
- Take RIGHT exit for I-64 WB access ramp

#### \*\*\* DETOURS OCCUR SIMULTANEOUSLY

### CHANGEABLE MESSAGE SIGNS\*\*\*\*

PCMS; I-64 WB, 1.0 mi. prior to Exit 200

Page 1: ROAD | CLOSED | AHEAD

Page 2: FOLLOW | DETOUR

PCMS; I-64 WB, 3.0 mi. prior to Exit 200

Page 1: ACCIDENT | ROAD | CLOSED

Page 2: DETOUR | AHEAD

PCMS; I-64 WB, 2.0 mi. prior to Exit 205

Page 1: ROAD | CLOSED | AT EX200

Page 2: USE | ALT | ROUTE

PCMS; I-295 SB, 1.0 mi. prior to Exit 31

Page 1: EX 29 B | TO I-64W | CLOSED

Page 2: DETOUR | AHEAD

PCMS; I-295 NB, 2.0 mi. prior to Exit 28

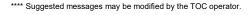
Page 1: I-64 W | CLOSED | AT EX 28

Page 2: DETOUR | AHEAD











Sheet 2 of 3

### **COORDINATING AGENCIES**

VDOT TOC – Richmond	Virginia State Police – Division 1	Hanover Co. Communications Center
Henrico County Police Division		

Intersection	Operated By	Control Type*	Operation Type**
Rte 156 (N Airport Dr) @ E Washington St	VDOT	Remote	U
Rte 156 (N Airport Dr) @ Nine Mile Rd	VDOT	Remote	С
Rte 156 (S Airport Dr) @ Audubon Dr	VDOT	Remote	С
Rte 156 (S Airport Dr) @ US 60 (Williamsburg Rd)	VDOT	Remote	С
US 60 (Williamsburg Rd) @ Rte 33 (Nine Mile Rd)	VDOT	Remote	U

<sup>\*</sup> Control Type: Remote or On-Site









<sup>\*\*</sup> C = Coordinated; U = Uncoordinated; TBC = Time-Base Coordinated

CMS

**Ⅲ** ID##



Ν

VA State

Plane

EB Road/Ramp Closure

WB Road/Ramp Closure

WB Traf. Ctrl. Personnel

Incident Location



**Exit 197 to Exit 200** 





#### **I-64 EASTBOUND**

### TRAFFIC CONTROL POSTS

Post 1E – Close ramp indicated on map

Post 2E - Close ramp indicated on map

Post 3E – Facilitate left-turn traffic from Rte 156 (S Airport Dr) SB onto US 60 (E Williamsburg Rd) EB

Post 4E – Facilitate left-turn traffic from US 60 (E Williamsburg Rd) EB onto Rte 33 (New Kent Hwy) NB

#### **I-64 WESTBOUND**

TRAFFIC CONTROL POSTS

Post 1W – Close ramp indicated on map Post 2W – Close ramp indicated on map

Post 3W – Facilitate left-turn traffic from I-64 WB off-ramp onto Rte 33 (New Kent Hwy) SB

#### **DETOUR ROUTING INSTRUCTIONS**

- Take Exit 197A for Rte 156 toward Sandston
- Continue along Rte 156 (S Airport Dr) for 0.4 mi.
- Turn LEFT onto US 60 (E Williamsburg Rd) EB
- Continue along US 60 (E Williamsburg Rd) for 8.5 mi.
- Turn LEFT onto Rte 33 (New Kent Hwy) NB
- Continue along Rte 33 (New Kent Hwy) for 0.2 mi.
- Take RIGHT exit for I-64 EB

#### **DETOUR ROUTING INSTRUCTIONS**

- Take Exit 205 for Rte 33/Rte 249 toward Bottoms Br/Quinton
- Turn LEFT onto Rte 33 (New Kent Hwy) SB
- Continue along Rte 33 (New Kent Hwy) for 0.5 mi.
- Turn RIGHT onto US 60 (E Williamsburg Rd) WB
- Continue along US 60 (E Williamsburg Rd) for 8.5 mi.
- Turn RIGHT onto Rte 156 (S Airport Dr) NB
- Continue along Rte 156 (S Airport Dr) for 0.7 mi.
- Take RIGHT exit for I-64 WB

#### CHANGEABLE MESSAGE SIGNS\*\*\*\*

PCMS; I-64 EB, MM 195.7

Page 1: ROAD | CLOSED | AHEAD Page 2: FOLLOW | DETOUR

CMS I-64 EB MM 182.0

Page 1: ACCIDENT | ROAD CLOSED | AT EXIT 197A

Page 2: USE | ALTERNATE | ROUTE

#### CHANGEABLE MESSAGE SIGNS\*\*\*\*

CMS; I-64 WB at Rte 665 NB (Hen Peck Rd)

Page 1: ROAD | CLOSED | AHEAD

Page 2: FOLLOW | DETOUR

CMS 64-W7; I-64 WB, 1.0 mi. prior to Exit 234, MM 235.5

Page 1: ACCIDENT | ROAD CLOSED | AT EXIT 205

Page 2: USE | ALTERNATE | ROUTE

#### **COORDINATING AGENCIES**

VDOT Richmond TOC	Henrico County Police	
VDOT Ashland Residency	Henrico County Public Works	
Virginia State Police		

Intersection	Operated By	Control Type*	Operation Type**
Rte 156 (N Airport Dr) @ E Washington St	VDOT		
Rte 156 (N Airport Dr) @ Rte 33 (W Nine Mile Rd)	VDOT		
US 60 (E Williamsburg Rd) @ Rte 156 (S Airport Dr)	VDOT		
US 60 (E Williamsburg Rd) @ Rte 33 (E Nine Mile Rd)	VDOT		
US 60 (E Williamsburg Rd) @ E Nine Mile Rd	VDOT		
US 60 (E Williamsburg Rd) @ Technology Blvd	VDOT		
US 60 (E Williamsburg Rd) @ Rte 156 (Elko Rd)	VDOT		
US 60 (E Williamsburg Rd) @ Rte 249 (New Kent Hwy)	VDOT		
Rte 249 (New Kent Hwy) @ I-64 EB Ramps	VDOT		

<sup>\*</sup> Control Type: Remote or On-Site

<sup>\*\*</sup> C = Coordinated; U = Uncoordinated; TBC = Time-Base Coordinated















#### **I-295 SOUTHBOUND**

#### **I-295 NORTHBOUND**

#### TRAFFIC CONTROL POSTS

### Post 1E - Close ramp indicated on map

Post 2E – Close ramp indicated on map

Post 3E - Close ramp indicated on map

Post 4E – Facilitate left-turn traffic from Rte 156 (S Airport Rd) onto US 60 (E Williamsburg Rd)

### TRAFFIC CONTROL POSTS

Post 1W – Close ramp indicated on map Post 2W – Close ramp indicated on map Post 3W – Close ramp indicated on map

#### **DETOUR ROUTING INSTRUCTIONS**

- Take Exit 31B toward Richmond International Airport/Sandston
- Continue along Rte 156 (N Airport Dr) for 3.4 mi.
- Turn LEFT onto US 60 (E Williamsburg Rd) EB
- Continue along US 60 (E Williamsburg Rd) for 2.8 mi.
- Take RIGHT exit for I-295 SB

#### **DETOUR ROUTING INSTRUCTIONS**

- Take Exit 28 for I-64/US 60 toward Norfolk/Richmond
- Keep LEFT toward US 60 WB to Seven Pines
- Continue 0.25 mi. and take RIGHT exit
- Continue along US 60 (E Williamsburg Rd) for 3.6 mi.
- Turn RIGHT onto Rte 156 (S Airport Rd) NB
- Continue along Rte 156 (S Airport Rd) for 3.4 mi.
- Take RIGHT exit for I-295 NB

#### **CHANGEABLE MESSAGE SIGNS\*\*\*\***

PCMS; I-295 SB, MM 33.3

Page 1: ROAD | CLOSED | AHEAD Page 2: FOLLOW | DETOUR

CMS; I-295 SB, prior to Exit 34 Rte 614 (Creighton Rd), MM

36.1

Page 1: ACCIDENT | ROAD CLOSED | AT EXIT 31B

Page 2: USE | ALTERNATE | ROUTE

### CHANGEABLE MESSAGE SIGNS\*\*\*\*

PCMS; I-295 NB, MM 29.4

Page 1: ROAD | CLOSED | AHEAD Page 2: FOLLOW | DETOUR

CMS; I-95 NB, prior to Rte 626 (Tavern Rd), MM 46.1

Page 1: ACCIDENT | ROAD CLOSED | AT I-64

Page 2: USE | ALTERNATE | ROUTE

#### **COORDINATING AGENCIES**

VDOT Richmond TOC	Henrico County Police	
VDOT Ashland Residency	Henrico County Public Works	
Virginia State Police		

Intersection	Operated By	Control Type*	Operation Type**
Rte 156 (N Airport Dr) @ E Washington St	VDOT		
Rte 156 (N Airport Dr) @ Rte 33 (W Nine Mile Rd)	VDOT		
US 60 (E Williamsburg Rd) @ Rte 156 (S Airport Dr)	VDOT		
US 60 (E Williamsburg Rd) @ E Nine Mile Rd	VDOT		
US 60 (E Williamsburg Rd) @ Technology Blvd	VDOT		

<sup>\*</sup> Control Type: Remote or On-Site

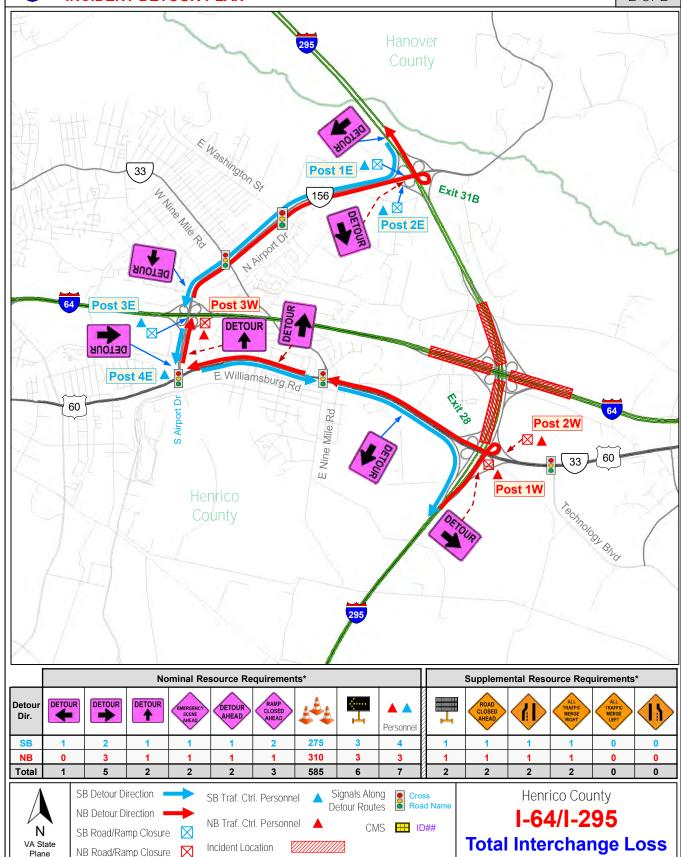






<sup>\*\*</sup> C = Coordinated; U = Uncoordinated; TBC = Time-Base Coordinated

Sheet 2 of 2









Plane

### **I-64 EASTBOUND**

### TRAFFIC CONTROL POSTS

Post 1E – Close ramp indicated on map

Post 2E – Close ramp indicated on map

Post 3E – Close ramp indicated on map Post 4E – Facilitate left-turn traffic from US 60 (E

Williamsburg Rd) onto Rte 33 (New Kent Hwy) NB

#### **DETOUR ROUTING INSTRUCTIONS**

- Take Exit 200 for I-295 SB/US 60 toward Rocky Mt NC/Washington
- · Keep RIGHT and take ramp toward Rocky Mt NC
- Continue STRAIGHT for 0.6 mi.
- Take RIGHT exit for US 60 (E Williamsburg Rd) towards Bottoms Br
- Continue along US 60 (E Williamsburg Rd) Rd for 5.0 mi.
- Turn LEFT onto Rte 33 (New Kent Hwy) NB
- Continue along Rte 33 (New Kent Hwy) for 0.2 mi.
- Take RIGHT exit for I-64 EB

#### **CHANGEABLE MESSAGE SIGNS\*\*\*\***

PCMS; I-64 EB, MM 198.4

Page 1: ROAD | CLOSED | AHEAD Page 2: FOLLOW | DETOUR

CMS; I-295 SB, prior to Exit 34 Rte 614 (Creighton Rd), MM

36.1

CMS; I-95 NB, prior to Rte 626 (Tavern Rd), MM 46.1 Page 1: ACCIDENT | ROAD CLOSED | AT EXIT 200

Page 2: USE | ALTERNATE | ROUTE

#### **I-64 WESTBOUND**

TRAFFIC CONTROL POSTS

Post 1W – Close ramp indicated on map

Post 2W – Close ramp indicated on map

Post 3W – Facilitate left-turn traffic from I-64 WB off-ramp onto Rte 33 (New Kent Hwy) SB

#### **DETOUR ROUTING INSTRUCTIONS**

- Take Exit 205 for Rte 33/Rte 249 toward Bottoms Br/Quinton
- Turn LEFT onto Rte 33 (New Kent Hwy) SB
- Continue along Rte 33 (New Kent Hwy) for 0.5 mi.
- Turn RIGHT onto US 60 (E Williamsburg Rd) WB
- Continue along US 60 (E Williamsburg Rd) for 4.3 mi.
- Take RIGHT exit for I-295 NB toward Washington
- Continue along I-295 for 1.1 mi.
- Take RIGHT exit for I-64 WB

#### CHANGEABLE MESSAGE SIGNS\*\*\*\*

CMS; I-64 WB at Rte 665 NB (Hen Peck Rd)

Page 1: ROAD | CLOSED | AHEAD

Page 2: FOLLOW | DETOUR

CMS 64-W7; I-64 WB, 1.0 mi. prior to Exit 234, MM 235.5

Page 1: ACCIDENT | ROAD CLOSED | AT EXIT 205

Page 2: USE | ALTERNATE | ROUTE

#### COORDINATING AGENCIES

VDOT Richmond TOC	Henrico County Police	
VDOT Ashland Residency	Henrico County Public Works	
Virginia State Police		

Intersection	Operated By	Control Type*	Operation Type**
US 60 (E Williamsburg Rd) @ Technology Blvd	VDOT		
US 60 (E Williamsburg Rd) @ Rte 156 (Elko Rd)	VDOT		
US 60 (E Williamsburg Rd) @ Rte 249 (New Kent Hwy)	VDOT		
Rte 249 (New Kent Hwy) @ I-64 EB Ramps	VDOT		

<sup>\*</sup> Control Type: Remote or On-Site

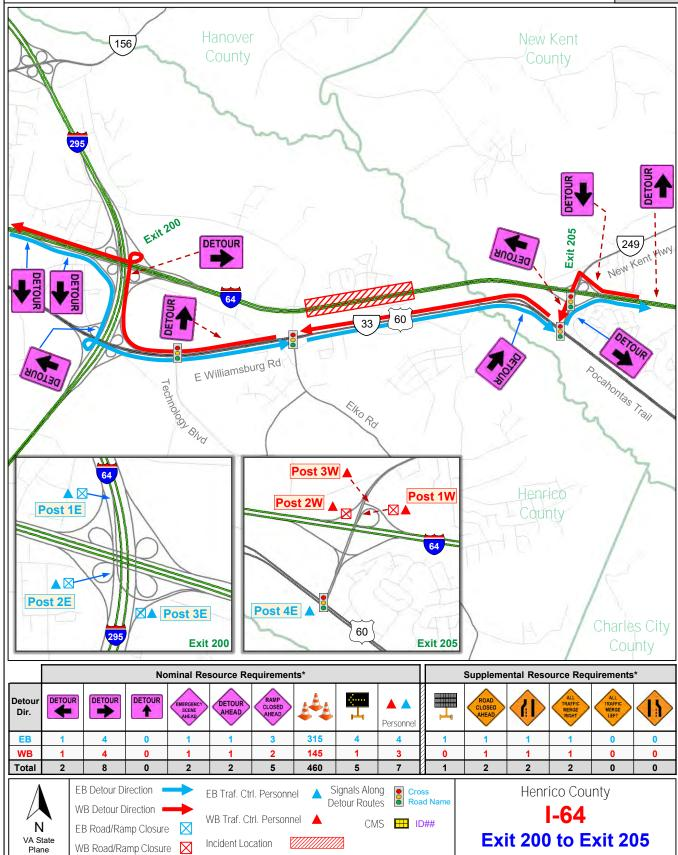






<sup>\*\*</sup> C = Coordinated; U = Uncoordinated; TBC = Time-Base Coordinated

Sheet 2 of 2










I-95 SOUTHBOUND	I-95 NORTHBOUND
TRAFFIC CONTROL POSTS	TRAFFIC CONTROL POSTS
NONE	Posts 1N-5N – Close ramp indicated on map
DETOUR ROUTING INSTRUCTIONS NONE	<ul> <li>DETOUR ROUTING INSTRUCTIONS</li> <li>Take Exit 62 to Rte 288 (World War II Veterans Memorial Hwy)</li> <li>Continue along Rte 288 (World War II Veterans Memorial Hwy) for 32.1 mi.</li> <li>Keep RIGHT to merge onto I-64 EB</li> <li>Continue along I-64 EB for 2.4 mi.</li> <li>Take Exit 177 to merge onto I-295 SB</li> <li>Continue along I-295 SB for 9.8 mi.</li> <li>Take Exit 43B to I-95 NB</li> </ul>
CHANGEABLE MESSAGE SIGNS**** NONE	CHANGEABLE MESSAGE SIGNS****  PCMS I-95 NB 1.0 mi. prior to Exit 62 Page 1: ROAD   CLOSED   AHEAD Page 2: FOLLOW   DETOUR  CMS I-95 NB MM 59.3 Page 1: ACCIDENT   ROAD CLOSED   AT EXIT 62 Page 2: DETOUR   AHEAD  PCMS; I-95 NB, 1.0 mi. prior to Exit 54 Page 1: ACCIDENT   ROAD   CLOSED Page 2: DETOUR   AHEAD  CMS I-95 NB MM 46.1, CMS I-95 NB MM 41.9 Page 1: ACCIDENT   I-95 N CLOSED   AT EXIT 62 Page 2: USE   ALTERNATE   ROUTE

VDOT TOC – Richmond	Powhatan County ECC	City of Richmond Department of
		Emergency Communications
Virginia State Police – Division 1	Goochland County Sheriff's Dispatch	
Chesterfield County ECC	Henrico County Police Division	















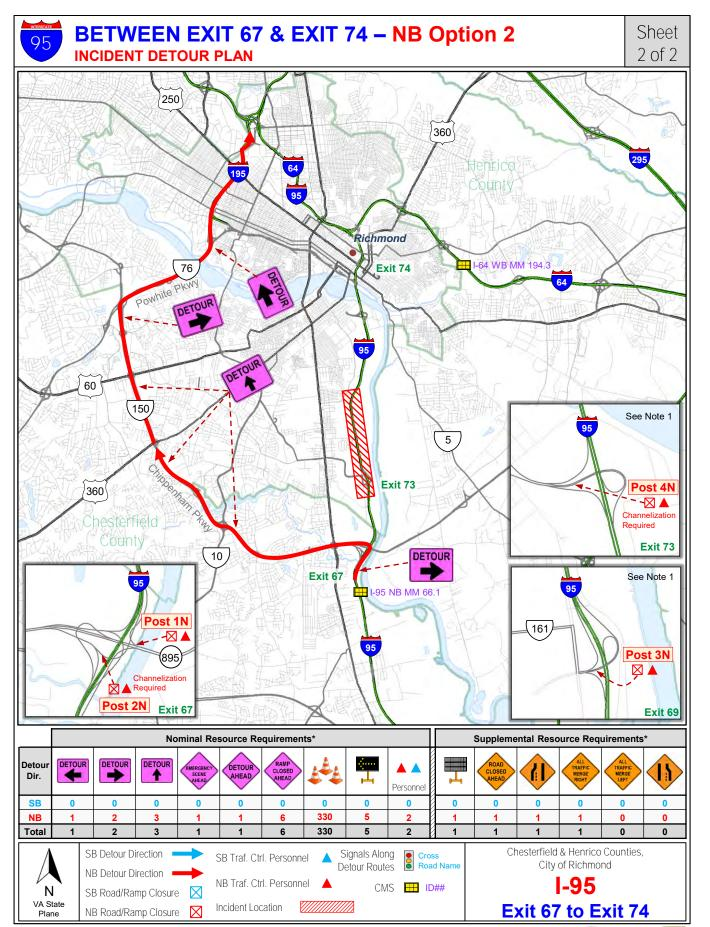
I-95 SOUTHBOUND I-95 NORTHBOUND	
1-33 CCC TTIDOCKD	1-35 NORTHBOOKB
TRAFFIC CONTROL POSTS	TRAFFIC CONTROL POSTS
NONE	Posts 1N-4N – Close ramp indicated on map
DETOUR ROUTING INSTRUCTIONS NONE	<ul> <li>DETOUR ROUTING INSTRUCTIONS</li> <li>Take Exit 67A to merge onto Rte 150 (Chippenham Pkwy) WB</li> <li>Continue along Rte 150 (Chippenham) Pkwy for 10.0 mi.</li> <li>Take RIGHT exit at Rte 76 (Powhite Pkwy)</li> <li>Continue along Rte76 (Powhite Pkwy) for 2.6 mi.</li> <li>Follow signs for I-95 North</li> </ul>
CHANGEABLE MESSAGE SIGNS**** NONE	CHANGEABLE MESSAGE SIGNS****  PCMS I-95 NB 1.0 mi. prior to Exit 67  Page 1: ROAD   CLOSED   AHEAD  Page 2: FOLLOW   DETOUR  CMS I-95 NB MM 66.1  Page 1: DETOUR   USE   EXIT 67 B  CMS I-95 NB MM 59.3  Page 1: ACCIDENT   ROAD CLOSED   AT EXIT 67  Page 2: USE   ALTERNATE   ROUTE  CMS I-95 NB MM 46.1, I-95 NB MM 41.9  Page 1: ACCIDENT   I-95 N CLOSED   AT EXIT 67  Page 2: USE   ALTERNATE   ROUTE

VDOT TOC – Richmond	Virginia State Police – Division 1	Henrico County Police Division
Chesterfield County ECC	City of Richmond Department of	
	Emergency Communications	















I-95 SOUTHBOUND	I-95 NORTHBOUND
TRAFFIC CONTROL POSTS	TRAFFIC CONTROL POSTS
NONE	Post 1N – Close ramp indicated on map Post 2N – Close ramp indicated on map
DETOUR ROUTING INSTRUCTIONS  NONE	<ul> <li>DETOUR ROUTING INSTRUCTIONS</li> <li>Take Exit 67A to merge onto Rte 895 (Pocahontas Pkwy)</li> <li>Continue along Rte 895 (Pocahontas Pkwy) for 8.0 mi.</li> <li>Keep LEFT to merge onto I-295 NB</li> <li>Continue along I-295 NB for 18.0 mi.</li> <li>Take LEFT exit 43A to merge onto I-95 NB</li> </ul>
CHANGEABLE MESSAGE SIGNS**** NONE	CHANGEABLE MESSAGE SIGNS****  PCMS I-95 NB 1.0 mi. prior to Exit 67  Page 1: ROAD   CLOSED   AHEAD  Page 2: FOLLOW   DETOUR  CMS I-95 NB MM 66.1  Page 1: DETOUR   USE   EXIT 67 A  CMS I-95 NB MM 59.3  Page 1: ACCIDENT   ROAD CLOSED   AT EXIT 67  Page 2: USE   ALTERNATE   ROUTE  CMS I-95 NB MM 46.1, I-95 NB MM 41.9  Page 1: ACCIDENT   I-95 N CLOSED   AT EXIT 67  Page 2: USE   ALTERNATE   ROUTE

VDOT TOC – Richmond	Virginia State Police – Division 1	Henrico County Police Division
Chesterfield County ECC	City of Richmond Department of	
	Emergency Communications	








**Detour Routes** 

CMS

**Ⅲ** ID##



NB Traf. Ctrl. Personnel

Incident Location

NB Detour Direction

SB Road/Ramp Closure

NB Road/Ramp Closure

Ν

VA State

Plane



**I-95** 

Exit 67 to Exit 74





I-95 SOUTHBOUND	I-95 NORTHBOUND
TRAFFIC CONTROL POSTS  NONE	TRAFFIC CONTROL POSTS  Post 1N – Close ramp indicated on map Post 2N – Close ramp indicated on map
DETOUR ROUTING INSTRUCTIONS  NONE	<ul> <li>DETOUR ROUTING INSTRUCTIONS</li> <li>Take Exit 67A to merge onto Rte 895 (Pocahontas Pkwy)</li> <li>Continue along Rte 895 (Pocahontas Pkwy) for 8.0 mi.</li> <li>Keep LEFT to merge onto I-295 NB</li> <li>Continue along I-295 NB for 4.5 mi.</li> <li>Take RIGHT exit to I-64 WB</li> <li>Continue along I-64 WB for 10.0 mi.</li> <li>Follow signs to I-95 NB</li> </ul>
CHANGEABLE MESSAGE SIGNS**** NONE	CHANGEABLE MESSAGE SIGNS****  PCMS I-95 NB 1.0 mi. prior to Exit 67  Page 1: ROAD   CLOSED   AHEAD  Page 2: FOLLOW   DETOUR  CMS I-95 NB MM 66.1  Page 1: DETOUR   USE   EXIT 67 A  CMS I-95 NB MM 59.3  Page 1: ACCIDENT   ROAD CLOSED   AT EXIT 67  Page 2: USE   ALTERNATE   ROUTE  CMS I-95 NB MM 46.1, I-95 NB MM 41.9  Page 1: ACCIDENT   I-95 N CLOSED   AT EXIT 67  Page 2: USE   ALTERNATE   ROUTE

VDOT TOC – Richmond	Virginia State Police – Division 1	Henrico County Police Division
City of Richmond Department of		
Emergency Communications		







**Detour Routes** 

CMS

**Ⅲ** ID##



**I-95** 

Exit 67 to Exit 74





NB Traf. Ctrl. Personnel

Incident Location

NB Detour Direction

SB Road/Ramp Closure

NB Road/Ramp Closure

Ν

VA State

Plane

I-95 SOUTHBOUND	I-95 NORTHBOUND
TRAFFIC CONTROL POSTS	TRAFFIC CONTROL POSTS
Post 1S – Close ramp indicated on map Post 2S – Close ramp indicated on map Post 3S – Close ramp indicated on map Post 4S – Close ramp indicated on map Post 5S – Close ramp indicated on map Post 6S – Close ramp indicated on map	NONE
<ul><li>DETOUR ROUTING INSTRUCTIONS</li><li>Take Exit 75 to I-64 EB</li></ul>	DETOUR ROUTING INSTRUCTIONS NONE
<ul><li>Continue along I-64 EB for 9.5 mi.</li><li>Take Exit 200 to I-295 SB</li></ul>	
Continue along I-295 SB for 4.3 mi.	
<ul> <li>Take Exit 25 to Rte 895 (Pocahontas Pkwy) WB</li> <li>Continue along Rte 895 (Pocahontas Pkwy) for 7.1</li> </ul>	
mi.	
Take RIGHT exit for the I-95 SB access ramp	
CHANGEABLE MESSAGE SIGNS****	CHANGEABLE MESSAGE SIGNS****
PCMS; I-95 SB, 1.2 mi. prior to Exit 75	NONE
Page 1: I-95 S   CLOSED   AHEAD Page 2: FOLLOW   DETOUR	
PCMS; I-95 SB / I-64 EB, 0.2 mi prior to Exit 78	
Page 1: I-95 S   CLOSED   AT EX 75	
Page 2: DETOUR   AHEAD  CMS I-64 WB MM 194.3, CMS I-95 SB MM 81.2, CMS I-64	
EB MM 182.0	
Page 1: ACCIDENT   I-95 S CLOSED   AT EXIT 75	
Page 2: USE   ALTERNATE   ROUTE	
PCMS; I-64 WB, 2.0 mi prior to Exit 200	
Page 1: EXIT 190   TO I-95S   CLOSED	
Page 2: ALT RTE   USE   I-295 S	
PCMS; I-64 WB, 12.0 mi prior to Exit 200	
Page 1: ACCIDENT   I-95 S   CLOSED	

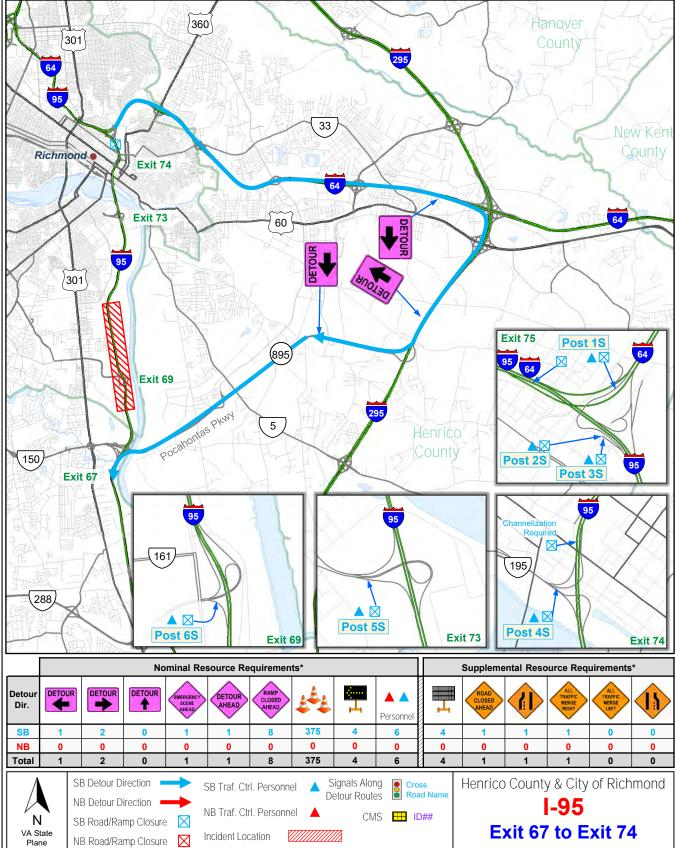
VDOT TOC – Richmond	City of Richmond Department of	
	Emergency Communications	
Virginia State Police – Division 1		
Henrico County Police Division		







Sheet 2 of 2









INGIDENT BETOOKT LAK	1012
I-95 SOUTHBOUND	I-95 NORTHBOUND
TRAFFIC CONTROL POSTS	TRAFFIC CONTROL POSTS
Post 1S – Close ramp indicated on map Post 2S – Close ramp indicated on map Post 3S – Close ramp indicated on map Post 4S – Close ramp indicated on map	NONE
DETOUR ROUTING INSTRUCTIONS	DETOUR ROUTING INSTRUCTIONS
<ul> <li>Take Exit 75 to I-64 WB</li> <li>Continue along I-64 WB for 9.5 mi.</li> <li>Take Exit 200 to I-295 SB</li> <li>Continue along I-295 SB for 28.9 mi.</li> <li>Keep STRAIGHT to merge onto I-95 SB</li> </ul>	NONE
CHANGEABLE MESSAGE SIGNS****	CHANGEABLE MESSAGE SIGNS****
PCMS; I-95 SB, 1.2 mi. prior to Exit 75 Page 1: I-95 S   CLOSED   AT EX 75 Page 2: ALT RTE   I-64E TO   I-295 S PCMS; I-95 SB / I-64 EB, 0.2 mi prior to Exit 78 Page 1: I-95 S   CLOSED   AT EX 75 Page 2: ALT RTE   I-64E TO   I-295 S CMS I-64 WB MM 194.3, CMS I-95 SB MM 81.2, CMS I-64	NONE
EB MM 182.0	
Page 1: ACCIDENT   I-95 S CLOSED   AT EXIT 75 Page 2: USE   ALTERNATE   ROUTE PCMS; I-64 WB, 2.0 mi prior to Exit 200 Page 1: EXIT 190   TO I-95S   CLOSED Page 2: ALT RTE   USE   I-295 S CMS; I-64 WB MM 207 Page 1: ACCIDENT   I-95 S   CLOSED	
Page 2: ALT RTE   USE   I-295 S	

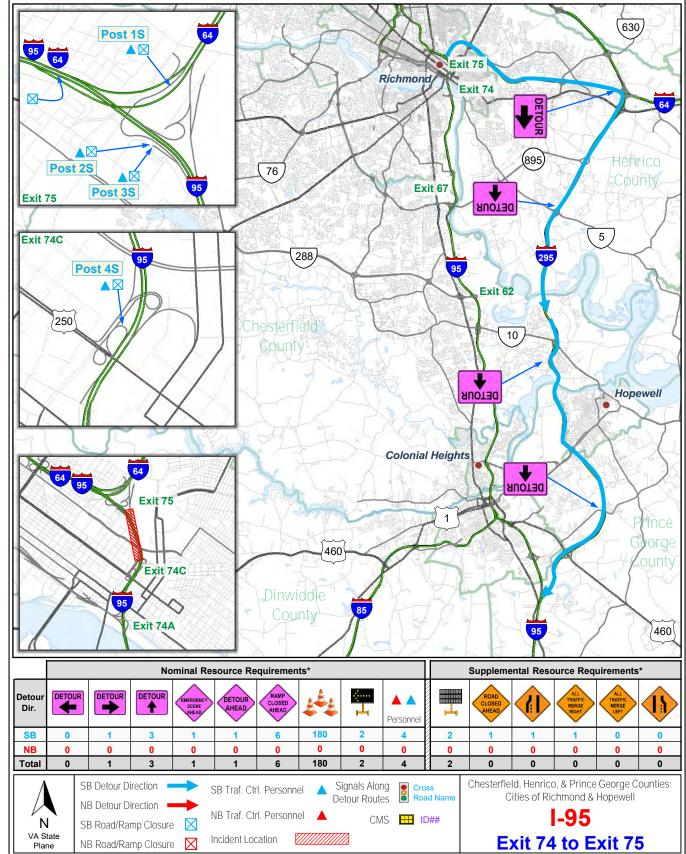
VDOT TOC – Richmond	Henrico County Police Division	City of Hopewell Communications
		Center
Virginia State Police – Division 1	Prince George County ECC	
Chesterfield County ECC	City of Richmond Department of	
	Emergency Communications	







Sheet 2 of 2









### I-95 SOUTHBOUND **I-95 NORTHBOUND** TRAFFIC CONTROL POSTS TRAFFIC CONTROL POSTS Post 1S - Close ramp indicated on map NONE Post 2S - Close ramp indicated on map Post 3S - Close ramp indicated on map Post 4S - Close ramp indicated on map **DETOUR ROUTING INSTRUCTIONS DETOUR ROUTING INSTRUCTIONS** Take Exit 75 to I-64 EB NONE Continue along I-64 EB for 9.5 mi. Take Exit 200 to I-295 SB • Continue along I-295 SB for 4.3 mi. • Take Exit 25 to Rte 895 (Pocahontas Pkwy) WB • Continue along Rte 895 (Pocahontas Pkwy) for 7.1 Take RIGHT exit for the I-95 SB access ramp **CHANGEABLE MESSAGE SIGNS\*\*\*\*** CHANGEABLE MESSAGE SIGNS\*\*\*\* PCMS; I-95 SB, 1.2 mi. prior to Exit 75 NONE Page 1: I-95 S | CLOSED | AT EX 75 Page 2: ALT RTE | I-64E TO | I-295 S PCMS; I-95 SB / I-64 EB, 0.2 mi prior to Exit 78 Page 1: I-95 S | CLOSED | AT EX 75 Page 2: ALT RTE | I-64E TO | I-295 S CMS I-64 WB MM 194.3, CMS I-95 SB MM 81.2, CMS I-64 EB MM 182.0 Page 1: ACCIDENT | I-95 S CLOSED | AT EXIT 75 Page 2: USE | ALTERNATE | ROUTE PCMS; I-64 WB, 2.0 mi prior to Exit 200 Page 1: EXIT 190 | TO I-95S | CLOSED Page 2: ALT RTE | USE | I-295 S PCMS; I-64 WB, 12.0 mi prior to Exit 200 Page 1: ACCIDENT | I-95 S | CLOSED Page 2: ALT RTE | USE | I-295 S

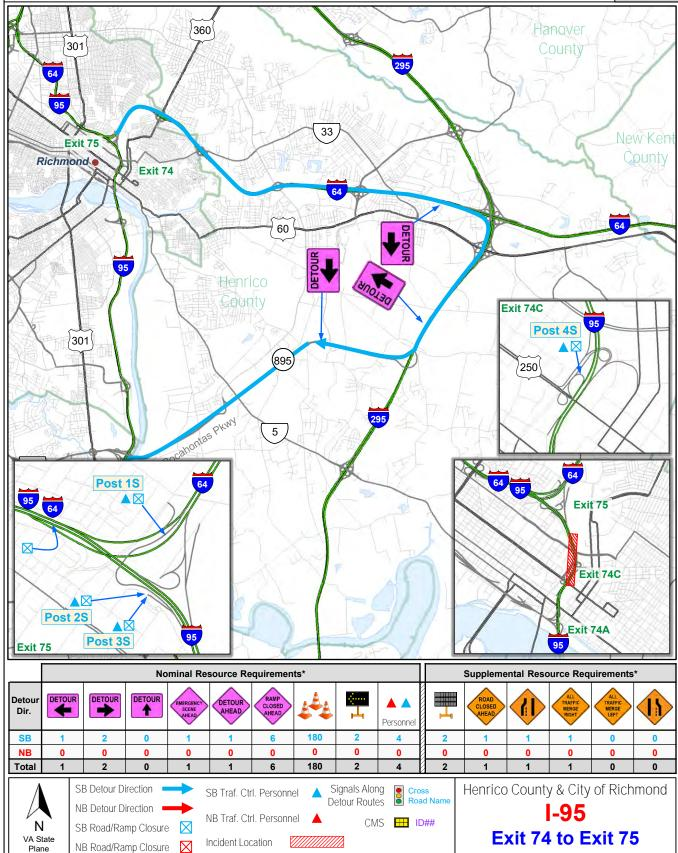
VDOT TOC – Richmond	Virginia State Police – Division 1	Henrico County Police Division
City of Richmond Department of		
Emergency Communications		







Sheet 2 of 2










I-95 SOUTHBOUND	I-95 NORTHBOUND
TRAFFIC CONTROL POSTS	TRAFFIC CONTROL POSTS
NONE	Post 1N – Close ramp indicated on map Post 2N – Close ramp indicated on map Post 3N – Close ramp indicated on map Post 4N – Close ramp indicated on map Post 5N – Close ramp indicated on map
DETOUR ROUTING INSTRUCTIONS NONE	<ul> <li>DETOUR ROUTING INSTRUCTIONS</li> <li>Take Exit 75 to I-64 EB</li> <li>Continue along I-64 EB for 9.3 mi.</li> <li>Take Exit 200 to I-295 NB</li> <li>Continue along I-295 NB for 14.5 mi.</li> <li>Take Exit 43 to I-95 NB</li> </ul>
CHANGEABLE MESSAGE SIGNS**** NONE	CHANGEABLE MESSAGE SIGNS****  PCMS; I-95 NB, 0.5 mi. prior to Exit 74A  Page 1: ROAD   CLOSED   AHEAD  Page 2: FOLLOW   DETOUR  PCMS; Rte 195 EB at S 10 <sup>th</sup> St  Page 1: I-95 N  CLOSED   AHEAD  Page 2: FOLLOW   DETOUR  PCMS; I-95 NB, 2.2 mi. prior to Exit 74A  Page 1: ACCIDENT   ROAD   CLOSED  Page 2: DETOUR   AHEAD  CMS I-95 NB MM 66.1, I-95 NB MM 59.3  Page 1: ACCIDENT   ROAD CLOSED   AT EXIT 75  Page 2: USE   ALTERNATE   ROUTE  CMS I-95 NB MM 46.1, I-95 NB MM 49.1  Page 1: ACCIDENT   I-95 N CLOSED   AT EXIT 75  Page 2: USE   ALTERNATE   ROUTE  CMS; I-64 WB MM 207  Page 1: ACCIDENT   I-64 W CLOSED   AT EXIT 190  Page 2: ALT RTE   USE   I-295 S

VDOT TOC – Richmond	Virginia State Police – Division 1	Henrico County Police Division
City of Richmond Department of	Hanover County Communications	
Emergency Communications	Center	















### **I-95 SOUTHBOUND**

TRAFFIC CONTROL POSTS

Posts 1S-3S – Close ramp indicated on map

### DETOUR ROUTING INSTRUCTIONS (I-95 SB to I-95 SB/I-64 EB) \*\*\*

- Take Exit 92 to US 301 (Chamberlayne Rd) SB
- Continue along US 301 (US 1/US 301) for 4.6 mi.
- Take RIGHT exit for the I-95 SB/I-64 EB access ramp

#### DETOUR ROUTING INSTRUCTIONS (I-95 SB to I-64 WB)\*\*\*

- Take Exit 92 to US 301 (Chamberlayne Rd) SB
- Continue along US 301 (US 1/US 301) for 2.3 mi.
- Turn RIGHT onto W Laburnum Ave.
- Continue on W Laburnum Ave for 1.1 mi.
- Take RIGHT exit for the I-64 WB access ramp

#### \*\*\*DETOURS OCCUR SIMULTANEOUSLY

#### **CHANGEABLE MESSAGE SIGNS\*\*\*\***

PCMS; I-95 SB,1.0 mi. prior to Exit 82 Page 1: ROAD | CLOSED | AHEAD Page 2: FOLLOW | DETOUR

PCMS; I-95 SB, 0.5 mi. prior to Exit 83

Page 1: ACCIDENT | ROAD | CLOSED

Page 2: USE | ALT | ROUTE

CMS I-95 SB MM 88.4

Page 1: ACCIDENT | ROAD CLOSED | AT EXIT 82

Page 2: USE | ALTERNATE | ROUTE

CMS I-95 SB MM 94.4

Page 1: ACCIDENT | ROAD CLOSED | AT EXIT 82

Page 2: USE | ALTERNATE | ROUTE

CMS I-64 EB MM 182.0

Page 1: ACCIDENT | I-95 N CLOSED | AT EXIT 79

Page 2: DETOUR | USE | I-195 S PCMS I-64 EB 2.0 mi. prior to Exit 186 Page 1: TO I-95N | USE | EXIT 186 Page 2: FOLLOW | DETOUR

**I-95 NORTHBOUND** 

#### TRAFFIC CONTROL POSTS

Posts 1N-4N – Close ramp indicated on map

Post 5N - Facilitate left-turn traffic from I-64 EB off-ramp onto Rte 197 (Laburnum Ave) EB

Post 6N – Facilitate left-turn traffic from Rte 197 (Laburnum Ave) EB onto US 1/US 301 (Chamberlayne Ave) NB

#### DETOUR ROUTING INSTRUCTIONS (I-95 NB/I-64 WB to I-95 NB)\*\*\*

- Take Exit 76A to Chamberlayne Pkwy
- Continue along Chamberlayne Pkwy for 0.3 mi.
- Take ramp onto US 1/US 301 NB
- Continue along US 1/US 301 for 4.1 mi.
- Take LEFT exit for I-95 NB access ramp

#### DETOUR ROUTING INSTRUCTIONS (I-64 EB to I-95 NB)\*\*\*

- Take Exit 186 to Rte 197 (Laburnum Ave)
- Turn LEFT onto W Laburnum Ave
- Continue along Laburnum Ave for 1.5 mi.
- Turn LEFT onto US 301 (Chamberlayne Ave) NB
- Continue along Chamberlayne Ave for 2.1 mi.
- Take LEFT exit for the I-95 NB access ramp

### \*\*\*DETOURS OCCUR SIMULTANEOUSLY

#### CHANGEABLE MESSAGE SIGNS\*\*\*\*

PCMS; I-95 NB,1.0 mi. prior to Exit 76 Page 1: ROAD | CLOSED | AT EX 79

Page 2: TO I-95N | USE | EXIT 76A

CMS I-95 NB MM 46.1; CMS I-95 NB MM 41.9

Page 1: ACCIDENT | ROAD CLOSED | AT EXIT 79

Page 2: USE | ALTERNATE | ROUTE PCMS; I-64 WB,0.4 mi. prior to Exit 161

Page 1: I-95 N | CLOSED | AT EX 79

Page 2: DETOUR | USE | EXIT 76A

CMS I-64 WB MM 194.3

Page 1: ACCIDENT I-95N | ROAD CLOSED | AT EXIT 79

Page 2: USE | ALTERNATE | ROUTE

PCMS; I-64 EB, at Exit 186

Page 1: ACCIDENT | I-95 N | CLOSED

Page 2: USE | ALT | ROUTE

CMS I-64 EB MM 172.9

Page 1: ACCIDENT I-95N | RAMP CLOSED | AT EXIT

Page 2: USE | ALTERNATE | ROUTE

PCMS I-195 NB 700 ft prior to Rte 6 (Patterson Ave) Exit


Page 1: ACCIDENT | I-95 N | CLOSED

Page 2: DETOUR | USE | RTE 197









### **COORDINATING AGENCIES**

VDOT TOC – Richmond	Virginia State Police – Division 1	Henrico County Police Division
City of Richmond Department of		
Emergency Communication		

Intersection	Operated By	Control Type*	Operation Type**
US 1 (Chamberlayne Ave) @ W Baker St	City of Richmond		
US 1 (Chamberlayne Ave) @ School St	City of Richmond		
US 1 (Chamberlayne Ave) @ Overbrook Rd	City of Richmond		
US 1 (Chamberlayne Ave) @ N Lombardy St	City of Richmond		
US 1 (Chamberlayne Ave) @ W Brookland Park Blvd	City of Richmond		
US 1 (Chamberlayne Ave) @ Westwood Ave	City of Richmond		
US 1 (Chamberlayne Ave) @ Rte 197 (W Laburnum Ave)	City of Richmond		
US 1 (Chamberlayne Ave) @ Claremont Ave	City of Richmond		
US 1 (Chamberlayne Ave) @ Westbrook Ave	City of Richmond		
US 1 (Chamberlayne Ave) @ Azalea Ave	VDOT	Remote	С
US 1 (Chamberlayne Ave) @ Wilmer Ave	Henrico County	Remote	U

<sup>\*</sup> Control Type: Remote or On-Site



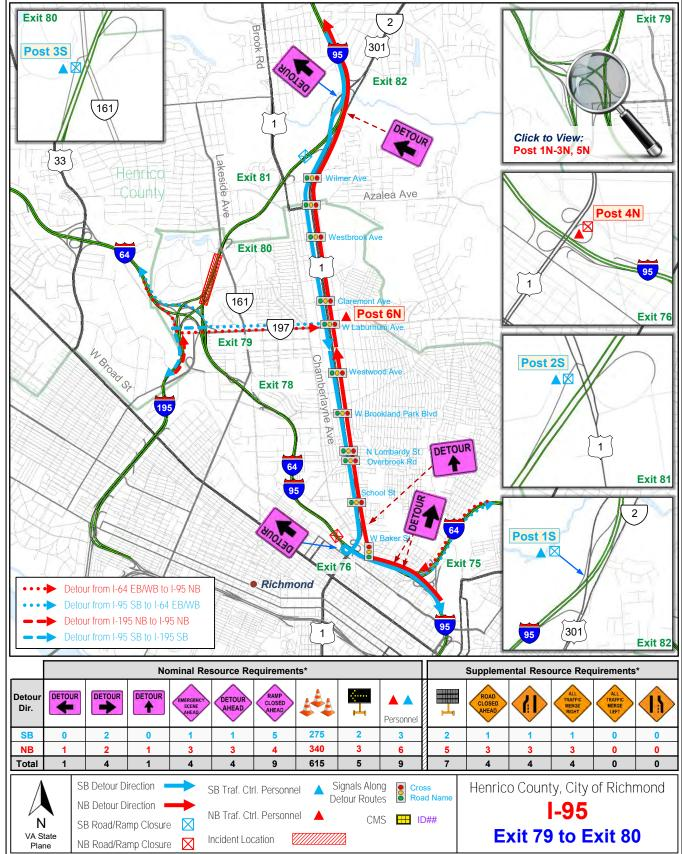






<sup>\*\*</sup> C = Coordinated; U = Uncoordinated; TBC = Time-Base Coordinated

Sheet 3 of 4









**Ⅲ** ID##



Exit 79 to Exit 80





Incident Location

Ν

VA State

Plane

SB Road/Ramp Closure

NB Road/Ramp Closure

# I-95 SOUTHBOUND TRAFFIC CONTROL POSTS Posts 1S-2S – Close ramp indicated on map DETOUR ROUTING INSTRUCTIONS (I-95 SB to I-95 SB/I-64 EB) \*\*\* • Take Exit 92 to US 301 (Chamberlayne Rd) SB Continue along US 301 (US 1/US 301) for 4.6 mi. • Take RIGHT exit for the I-95 SB/I-64 EB access ramp DETOUR ROUTING INSTRUCTIONS (I-95 SB to I-64 WB)\*\*\* • Take Exit 92 to US 301 (Chamberlayne Rd) SB Continue along US 301 (US 1/US 301) for 2.3 mi. Turn RIGHT onto W Laburnum Ave. • Continue on W Laburnum Ave for 1.1 mi. • Take RIGHT exit for the I-64 WB access ramp

#### \*\*\*DETOURS OCCUR SIMULTANEOUSLY

#### CHANGEABLE MESSAGE SIGNS\*\*\*\*

PCMS; I-95 SB,1.0 mi. prior to Exit 82 Page 1: ROAD | CLOSED | AHEAD Page 2: FOLLOW | DETOUR

PCMS; I-95 SB, 0.5 mi. prior to Exit 83 Page 1: ACCIDENT | ROAD | CLOSED

Page 2: USE | ALT | ROUTE

CMS I-95 SB MM 88.4

Page 1: ACCIDENT | ROAD CLOSED | AT EXIT 82

Page 2: USE | ALTERNATE | ROUTE

CMS I-95 SB MM 94.4

Page 1: ACCIDENT | ROAD CLOSED | AT EXIT 82

Page 2: USE | ALTERNATE | ROUTE

#### **I-95 NORTHBOUND**

TRAFFIC CONTROL POSTS

Posts 1N-4N - Close ramp indicated on map

Post 5N - Facilitate left-turn traffic from I-64 EB off-ramp onto Rte 197 (Laburnum Ave) EB

Post 6N – Facilitate left-turn traffic from Rte 197 (Laburnum Ave) EB onto US 1/US 301 (Chamberlayne Ave)

### DETOUR ROUTING INSTRUCTIONS (I-95 NB/I-64 WB to I-95 NB) \*\*\*

- Take Exit 76A to Chamberlayne Pkwy
- Continue along Chamberlayne Pkwy for 0.3 mi.
- Take ramp onto US 1/US 301 NB
- Continue along US 1/US 301 for 4.1 mi.
- Take LEFT exit for I-95 NB access ramp

### DETOUR ROUTING INSTRUCTIONS (I-64 EB to I-95 NB)\*\*\*

- Take Exit 186 to Rte 197 (Laburnum Ave)
- Turn LEFT onto W Laburnum Ave
- Continue along Laburnum Ave for 1.5 mi.
- Turn LEFT onto US 301 (Chamberlayne Ave) NB
- Continue along Chamberlayne Ave for 2.1 mi.
- Take LEFT exit for the I-95 NB access ramp

#### \*\*\*DETOURS OCCUR SIMULTANEOUSLY

### CHANGEABLE MESSAGE SIGNS\*\*\*\*

PCMS; I-95 NB,1.0 mi. prior to Exit 79

Page 1: ROAD | CLOSED | AHEAD

Page 2: ALL TRAF | MUST | EXIT

PCMS; I-95 NB, 1.0 mi. prior to Exit 76

Page 1: ROAD | CLOSED | AT EX 79

Page 2: TO I-95N | USE | EXIT 76A

CMS I-95 NB MM 46.1: CMS I-95 NB MM 41.9

Page 1: ACCIDENT | ROAD CLOSED | AT EXIT 79

Page 2: USE | ALTERNATE | ROUTE

PCMS; I-64 WB, 0.4 mi. prior to Exit 161

Page 1: I-95 N | CLOSED | AT EX 79

Page 2: DETOUR | USE | EXIT 76A

CMS I-64 WB MM 194.3

Page 1: ACCIDENT I-95N | ROAD CLOSED | AT EXIT 79

Page 2: USE | ALTERNATE | ROUTE

PCMS; I-64 EB, at Exit 186

Page 1: ACCIDENT | I-95 N | CLOSED

Page 2: USE | ALT | ROUTE

CMS I-64 EB MM 172.9

Page 1: ACCIDENT I-95N | RAMP CLOSED | AT EXIT 187

Page 2: USE | ALTERNATE | ROUTE

PCMS; I-195 NB at Rte 197 (Laburnum Ave) Exit

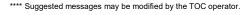
Page 1: ACCIDENT | I-95 N | CLOSED

Page 2: DETOUR | AHEAD









### **COORDINATING AGENCIES**

VDOT TOC – Richmond	Virginia State Police – Division 1	Henrico County Police Division
City of Richmond Department of		
Emergency Communication		

Intersection	Operated By	Control Type*	Operation Type**
US 1 (Chamberlayne Ave) @ W Baker St	City of Richmond		
US 1 (Chamberlayne Ave) @ School St	City of Richmond		
US 1 (Chamberlayne Ave) @ Overbrook Rd	City of Richmond		
US 1 (Chamberlayne Ave) @ N Lombardy St	City of Richmond		
US 1 (Chamberlayne Ave) @ W Brookland Park Blvd	City of Richmond		
US 1 (Chamberlayne Ave) @ Westwood Ave	City of Richmond		
US 1 (Chamberlayne Ave) @ Rte 197 (W Laburnum Ave)	City of Richmond		
US 1 (Chamberlayne Ave) @ Claremont Ave	City of Richmond		
US 1 (Chamberlayne Ave) @ Westbrook Ave	City of Richmond		
US 1 (Chamberlayne Ave) @ Azalea Ave	VDOT	Remote	С
US 1 (Chamberlayne Ave) @ Wilmer Ave	Henrico County	Remote	U

<sup>\*</sup> Control Type: Remote or On-Site

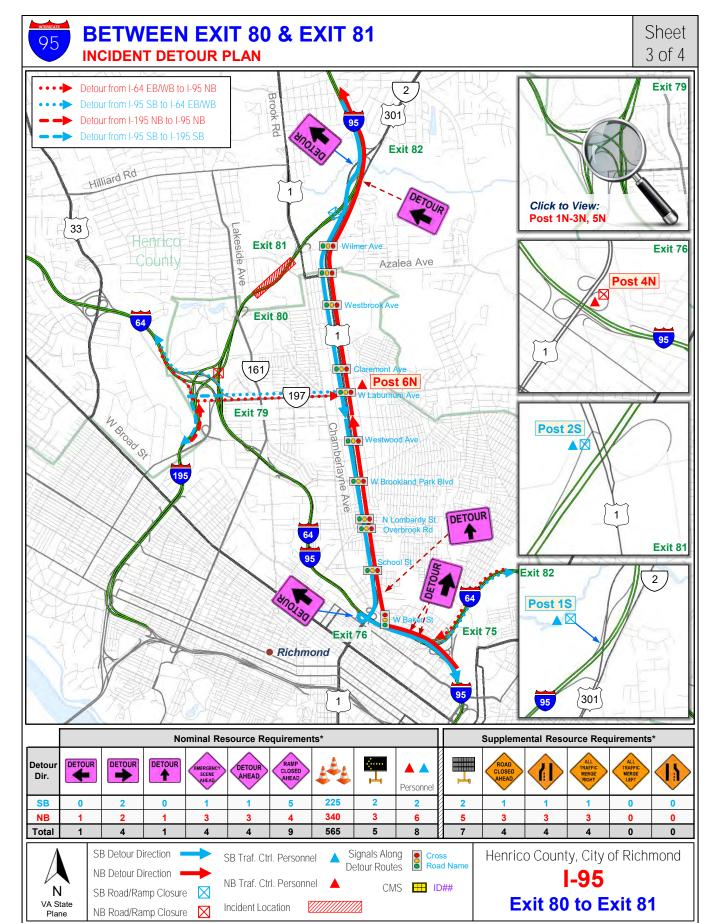








<sup>\*\*</sup> C = Coordinated; U = Uncoordinated; TBC = Time-Base Coordinated











Exit 80 to Exit 81





Incident Location

SB Road/Ramp Closure

NB Road/Ramp Closure

VA State

Plane

#### **I-95 SOUTHBOUND I-95 NORTHBOUND** TRAFFIC CONTROL POSTS TRAFFIC CONTROL POSTS Post 1S - Close ramp indicated on map NONE Post 2S - Close ramp indicated on map Post 3S - Close ramp indicated on map Post 4S – Facilitate left-turn traffic from Rte 73 (E Parham Rd) SB onto US 1 (Brook Rd) SB **DETOUR ROUTING INSTRUCTIONS** DETOUR ROUTING INSTRUCTIONS • Take Exit 83 to Rte 73 (E Parham Rd) SB Take Exit 81 to US 1 (Brook Rd) NB • Continue along Rte 73 (E Parham Rd) for 0.2 mi. • Continue along US 1 (Brook Rd) for 2.1 mi. • Turn LEFT onto US 1 (Brook Rd) SB • Turn RIGHT onto Rte 73 (E Parham Rd) NB • Continue along US 1 (Brook Rd) for 2.0 mi. • Continue along Rte 73 (E Parham Rd) for 0.4 mi. • Take RIGHT exit for the I-95 SB access ramp • Take RIGHT exit for the I-95 NB access ramp CHANGEABLE MESSAGE SIGNS\*\*\*\* CHANGEABLE MESSAGE SIGNS\*\*\*\* PCMS; I-95 SB, 1.0 mi. prior to Exit 83 PCMS; I-95 NB,1.0 mi. prior to Exit 81 Page 1: ROAD | CLOSED | AHEAD Page 1: ROAD | CLOSED | AHEAD Page 2: FOLLOW | DETOUR Page 2: FOLLOW | DETOUR CMS I-95 SB MM 88.4 PCMS; I-95 NB,1.0 mi. prior to Exit 79 Page 1: ACCIDENT | ROAD CLOSED | AT EXIT 83 Page 1: ACCIDENT | ROAD | CLOSED Page 2: USE | ALTERNATE | ROUTE Page 2: DETOUR | AHEAD CMS I-95 SB MM 94.4 CMS I-95 NB MM 46.1; CMS I-95 NB MM 41.9 Page 1: ACCIDENT | ROAD CLOSED | AT EXIT 83 Page 1: ACCIDENT | ROAD CLOSED | AT EXIT 81

Page 2: USE | ALTERNATE | ROUTE PCMS; I-64 EB, 1.0 mi. prior to Exit 43D Page 1: ACCIDENT | I-95 S | CLOSED

Page 2: USE | ALT | ROUTE

PCMS; I-64 WB,0.9 mi. prior to Exit 43 B-C-D Page 1: ACCIDENT | I-95 S | CLOSED

Page 2: USE | ALT | ROUTE

COORDINATING AGENCIES

VDOT TOC – Richmond	
Henrico County Police Division	
Virginia State Police – Division 1	

Page 2: USE | ALTERNATE | ROUTE

Page 1: ACCIDENT | I-95 N | CLOSED

Page 1: ACCIDENT | I-95 N | CLOSED

PCMS; I-195 NB at Rte 197 (Laburnum Ave) Exit

PCMS; I-64 EB, at Exit 186

Page 2: DETOUR | AHEAD

Page 2: DETOUR | AHEAD

Intersection	Operated By	Control Type*	Operation Type**
US 1 (Brook Rd) @ Wilmer Ave	VDOT	Remote	С
US 1 (Brook Rd) @ Brook Run Shopping Center	VDOT	Remote	С
US 1 (Brook Rd) @ Rte 161 (Hilliard Rd)	VDOT	Remote	С
US 1 (Brook Rd) @ Lakeside Ave	VDOT	Remote	С
US 1 (Brook Rd) @ Wilkinson Rd	VDOT	Remote	С
US 1 (Brook Rd) @ North Park Shopping Center	VDOT	Remote	С
US 1 (Brook Rd) @ Rte 73 (E Parham Rd)	VDOT	Remote	С
Rte 73 (Parham Rd) @ North Park Shopping Center	VDOT	Remote	С

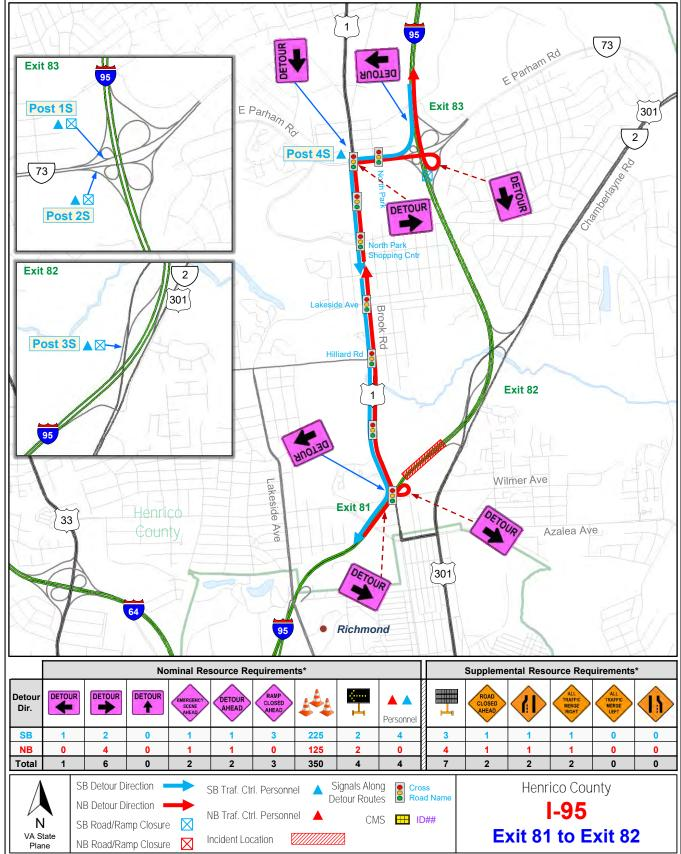
<sup>\*\*</sup> C = Coordinated; U = Uncoordinated; TBC = Time-Base Coordinated \* Control Type: Remote or On-Site







Sheet 2 of 2









Sheet 1 of 3

#### I-95 SOUTHBOUND **I-95 NORTHBOUND** TRAFFIC CONTROL POSTS TRAFFIC CONTROL POSTS NONE Post 1S – Close ramp indicated on map Post 2S - Facilitate left-turn traffic from US 1 (Brook Rd) NB onto I-95 SB access ramp **DETOUR ROUTING INSTRUCTIONS DETOUR ROUTING INSTRUCTIONS** • Take Exit 82 to Rte 2 (Chamberlayne Rd) WB • Take Exit 81 to US 1 (Brook Rd) NB • Continue along Rte 2 (Chamberlayne Rd) for 0.6 mi. • Continue along US 1 (Brook Rd) for 2.1 mi. • Turn RIGHT onto US 1 (Azalea Ave) SB • Turn RIGHT onto Rte 73 (E Parham Rd) NB • Continue along US 1 (Azalea Ave) for 0.2 mi. • Continue along Rte 73 (E Parham Rd) for 0.4 mi. • Turn RIGHT onto US 1 (Brook Rd) NB Take RIGHT exit for the I-95 NB access ramp Continue along US 1 (Brook Rd) for 0.3 mi. • Turn LEFT onto the I-95 SB access ramp **CHANGEABLE MESSAGE SIGNS\*\*\*\*** CHANGEABLE MESSAGE SIGNS\*\*\*\* PCMS; I-95 SB,1.0 mi. prior to Exit 82 PCMS; I-95 NB, 1.0 mi. prior to Exit 81 Page 1: ROAD | CLOSED | AHEAD Page 1: ROAD | CLOSED | AHEAD Page 2: FOLLOW | DETOUR Page 2: FOLLOW | DETOUR PCMS; I-95 SB,1.0 mi. prior to Exit 83 PCMS; I-95 NB, 1.0 mi. prior to Exit 79 Page 1: ACCIDENT | ROAD | CLOSED Page 1: ACCIDENT | ROAD | CLOSED Page 2: DETOUR | AHEAD Page 2: DETOUR | AHEAD CMS I-95 SB MM 88.4 CMS I-95 NB MM 46.1; CMS I-95 NB MM 41.9 Page 1: ACCIDENT | ROAD CLOSED | AT EXIT 82 Page 1: ACCIDENT | ROAD CLOSED | AT EXIT 81 Page 2: USE | ALTERNATE | ROUTE Page 2: USE | ALTERNATE | ROUTE CMS I-95 SB MM 94.4 PCMS; I-64 EB, at Exit 186 Page 1: ACCIDENT | ROAD CLOSED | AT EXIT 82 Page 1: ACCIDENT | I-95 N | CLOSED Page 2: USE | ALTERNATE | ROUTE Page 2: DETOUR | AHEAD PCMS; I-64 EB, 1.0 mi. prior to Exit 43D PCMS I-195 NB at Rte 197 (Laburnum Ave) Exit

## COORDINATING AGENCIES

Page 2: USE | ALT | ROUTE

Page 2: USE | ALT | ROUTE

Page 1: ACCIDENT | I-95 S | CLOSED

PCMS; I-64 WB,0.9 mi. prior to Exit 43 B-C-D Page 1: ACCIDENT | I-95 S | CLOSED

١.		
	VDOT TOC - Richmond	
	Henrico County Police Division	
П	Virginia State Police – Division 1	

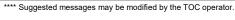
Page 1: ACCIDENT | I-95 N | CLOSED

Page 2: DETOUR | AHEAD













Sheet 2 of 3

Intersection	Operated By	Control Type*	Operation Type**
US 1 (Brook Rd) @ Wilmer Ave	VDOT	Remote	С
US 1 (Brook Rd) @ Brook Run Shopping Center	VDOT	Remote	С
US 1 (Brook Rd) @ Rte 161 (Hilliard Rd)	VDOT	Remote	С
US 1 (Brook Rd) @ Lakeside Ave	VDOT	Remote	С
US 1 (Brook Rd) @ Wilkinson Rd	VDOT	Remote	С
US 1 (Brook Rd) @ North Park Shopping Center	VDOT	Remote	С
US 1 (Brook Rd) @ Rte 73 (E Parham Rd)	VDOT	Remote	С
Rte 73 (Parham Rd) @ North Park Shopping Center	VDOT	Remote	С
US 301/Rte 2 (Chamberlayne Ave) @ Wilmer Ave	VDOT	On-site	U
US 301/Rte 2 (Chamberlayne Ave) @ I-95 NB Ramp	VDOT	On-site	U
US 301/Rte 2 (Chamberlayne Ave) @ Azalea Ave	Henrico County	Remote	U
US 1 (Brook Rd) @ Azalea Ave	Henrico County	Remote	U

<sup>\*</sup> Control Type: Remote or On-Site



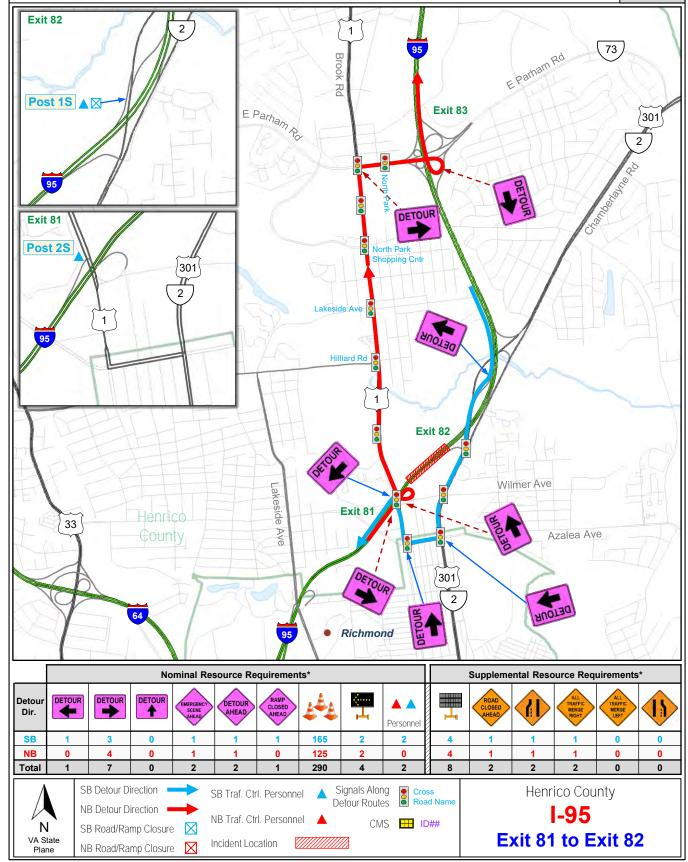






<sup>\*\*</sup> C = Coordinated; U = Uncoordinated; TBC = Time-Base Coordinated

Sheet 3 of 3









#### **I-95 SOUTHBOUND**

#### TRAFFIC CONTROL POSTS

Post 1S – Close ramp indicated on map Post 2S – Close ramp indicated on map

#### **DETOUR ROUTING INSTRUCTIONS**

- Take Exit 83 to Rte 73 (E Parham Rd) NB
- Continue along Rte 73 (E Parham Rd) for 1.9 mi.
- Turn RIGHT onto Rte 2 (Chamberlayne Rd) WB
- Continue along Rte 2 (Chamberlayne Rd) for 2.1 mi.
- Take RIGHT exit for the I-95 SB access ramp

#### CHANGEABLE MESSAGE SIGNS\*\*\*\*

PCMS; I-95 SB,1.0 mi. prior to Exit 83
Page 1: ROAD | CLOSED | AHEAD
Page 2: FOLLOW | DETOUR
PCMS; I-95 SB,1.0 mi. prior to Exit 84

Page 1: ACCIDENT | ROAD | CLOSED
Page 2: USE | ALT | ROUTE

CMS I-95 SB MM 88.4

Page 1: ACCIDENT | ROAD CLOSED | AT EXIT 83

Page 2: USE | ALTERNATE | ROUTE

CMS I-95 SB MM 94.4

Page 1: ACCIDENT | ROAD CLOSED | AT EXIT 83

Page 2: USE | ALTERNATE | ROUTE PCMS; I-64 EB, 1.0 mi. prior to Exit 43D Page 1: ACCIDENT | I-95 S | CLOSED

Page 2: USE | ALT | ROUTE

PCMS; I-64 WB, 0.9 mi. prior to Exit 43 B-C-D Page 1: ACCIDENT | I-95 S | CLOSED

Page 2: USE | ALT | ROUTE

#### **I-95 NORTHBOUND**

TRAFFIC CONTROL POSTS

Post 1N – Close ramp indicated on map Post 2N – Close ramp indicated on map

Post 3N & 4N – Facilitate left-turn traffic from I-95 NB off-

ramp onto US 301/Rte 2 (Chamberlayne Rd) EB

Post 5N – Facilitate left-turn traffic from Chamberlayne Rd EB onto Rte 73 (E Parham Rd) SB

#### **DETOUR ROUTING INSTRUCTIONS**

- Take Exit 82 to Rte 2 (Chamberlayne Rd) EB
- Continue along Rte 2 (Chamberlayne Rd) for 2.5 mi.
- Turn LEFT onto Rte 73 (E Parham Rd) SB
- Continue along Rte 73 (E Parham Rd) for 1.7 mi.
- Take RIGHT exit for the I-95 NB access ramp

#### CHANGEABLE MESSAGE SIGNS\*\*\*\*

PCMS; I-95 NB,1.0 mi. prior to Exit 82

Page 1: ROAD | CLOSED | AHEAD

Page 2: FOLLOW | DETOUR

PCMS; I-95 NB,1.0 mi. prior to Exit 79

Page 1: ACCIDENT | ROAD | CLOSED

Page 2: DETOUR | AHEAD

CMS I-95 NB MM 46.1; CMS I-95 NB MM 41.9

Page 1: ACCIDENT | ROAD CLOSED | AT EXIT 82

Page 2: USE | ALTERNATE | ROUTE

PCMS; I-64 EB, at Exit 186

Page 1: ACCIDENT | I-95 N | CLOSED

Page 2: DETOUR | AHEAD

PCMS; I-195 NB at Rte 197 (Laburnum Ave) Exit

Page 1: ACCIDENT | I-95 N | CLOSED

Page 2: DETOUR | AHEAD

#### COORDINATING AGENCIES

VDOT TOC – Richmond	
Henrico County Police Division	
Virginia State Police – Division 1	

#### SIGNALS ALONG DETOUR ROUTES

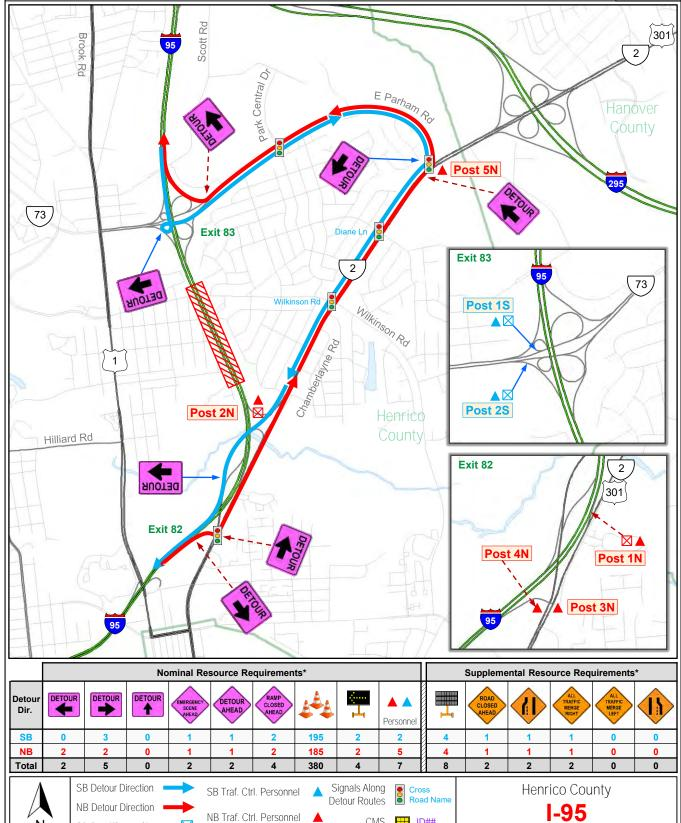
Intersection	Operated By	Control Type*	Operation Type**
US 301/Rte 2 (Chamberlayne Rd) @ I-95 NB ramp	VDOT	On-site	U
US 301/Rte 2 (Chamberlayne Rd) @ Wilkinson Rd	VDOT	Remote	С
US 301/Rte 2 (Chamberlayne Rd) @ Diane Ln	VDOT	Remote	С
US 301/Rte 2 (Chamberlayne Rd) @ Rte 73 (E Parham Rd)	VDOT	Remote	С
Rte 73 (E Parham Rd) @ Park Central Dr	Henrico County	Remote	U







Sheet 2 of 2



CMS

**Ⅲ** ID##



Exit 82 to Exit 83





Ν

VA State

Plane

SB Road/Ramp Closure

NB Road/Ramp Closure

NB Traf. Ctrl. Personnel

Incident Location

### **I-95 SOUTHBOUND**

#### TRAFFIC CONTROL POSTS

Post 1S – Close ramp indicated on map

Post 2S - Close ramp indicated on map

Post 3S – Facilitate left-turn traffic from US 1 (Brook Rd) SB onto Rte 73 (E Parham Rd) NB

#### **DETOUR ROUTING INSTRUCTIONS**

- Take Exit 84 to I-295 NB
- Continue along I-295 for 0.4 mi.
- Take RIGHT exit for US 1 (Brook Rd) SB
- Continue along US 1 (Brook Rd) for 1.7 mi.
- Turn LEFT onto Rte 73 (E Parham Rd) NB
- Continue along Rte 73 (E Parham Rd) for 0.3 mi.
- Take RIGHT exit for the I-95 SB access ramp

#### CHANGEABLE MESSAGE SIGNS\*\*\*\*

PCMS; I-95 SB,1.0 mi. prior to Exit 84
Page 1: ROAD | CLOSED | AHEAD
Page 2: FOLLOW | DETOUR

CMS I-95 SB MM 88.4

Page 1: ACCIDENT | ROAD CLOSED | AT EXIT 84

Page 2: USE | ALTERNATE | ROUTE

CMS I-95 SB MM 94.4

Page 1: ACCIDENT | ROAD CLOSED | AT EXIT 84

Page 2: USE | ALTERNATE | ROUTE PCMS; I-64 EB, 1.0 mi. prior to Exit 43D Page 1: ACCIDENT | I-95 S | CLOSED

Page 2: USE | ALT | ROUTE

PCMS; I-64 WB,0.9 mi. prior to Exit 43 B-C-D

Page 1: ACCIDENT | I-95 S | CLOSED

Page 2: USE | ALT | ROUTE

#### **I-95 NORTHBOUND**

TRAFFIC CONTROL POSTS

Post 1N – Close ramp indicated on map Post 2N – Close ramp indicated on map

#### **DETOUR ROUTING INSTRUCTIONS**

- Take Exit 83 to Rte 73 (E Parham Rd) SB
- Continue along Rte 73 (E Parham Rd) for 0.5 mi.
- Turn RIGHT onto US 1 (Brook Rd)
- Continue along US 1 (Brook Rd) for 1.4 mi.
- Take RIGHT exit for I-295 SB
- Continue along I-295 SB for 0.4 mi.
- Take RIGHT exit for the I-95 NB access ramp

#### CHANGEABLE MESSAGE SIGNS\*\*\*\*

PCMS; I-95 NB,1.0 mi. prior to Exit 83 Page 1: ROAD | CLOSED | AHEAD

Page 2: FOLLOW | DETOUR

PCMS; I-95 NB,1.0 mi. prior to Exit 79

Page 1: ACCIDENT | ROAD | CLOSED

Page 2: DETOUR | AHEAD

CMS I-95 NB MM 46.1; CMS I-95 NB MM 41.9

Page 1: ACCIDENT | ROAD CLOSED | AT EXIT 83

Page 2: USE | ALTERNATE | ROUTE

PCMS; I-64 EB, at Exit 186

Page 1: ACCIDENT | I-95 N | CLOSED

Page 2: DETOUR | AHEAD

PCMS; I-195 NB at Rte 197 (Laburnum Ave) Exit

Page 1: ACCIDENT | I-95 N | CLOSED

Page 2: DETOUR | AHEAD

#### **COORDINATING AGENCIES**

VDOT TOC – Richmond	
Henrico County Police Division	
Virginia State Police – Division 1	

Intersection	Operated By	Control Type*	Operation Type**
Rte 73 (E Parham Rd) @ North Park Shopping Center	VDOT	Remote	С
US 1 (Brook Rd) @ Rte 73 (E Parham Rd)	VDOT	Remote	С
US 1 (Brook Rd) @ Athens Ave	VDOT	Remote	С
US 1 (Brook Rd) @ Mountain Rd	VDOT	Remote	С
US 1 (Brook Rd) @ Connecticut Ave	VDOT	Remote	С

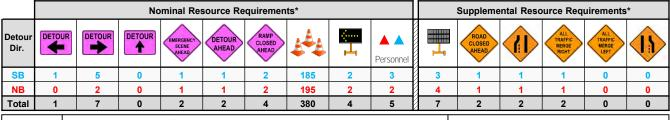
<sup>\*</sup> Control Type: Remote or On-Site

<sup>\*\*</sup> C = Coordinated; U = Uncoordinated; TBC = Time-Base Coordinated











SB Detour Direction NB Detour Direction SB Road/Ramp Closure

NB Road/Ramp Closure



Incident Location



CMS



**Ⅲ** ID##

Henrico County **I-95** Exit 83 to Exit 84









### **I-95 SOUTHBOUND**

#### **I-95 NORTHBOUND**

#### TRAFFIC CONTROL POSTS

#### Post 1S - Close ramp indicated on map

Post 2S - Close ramp indicated on map

Post 3S – Facilitate left-turn traffic from Rte 656 (Sliding Hill Rd) WB onto US 1 (Brook Rd) SB

#### **DETOUR ROUTING INSTRUCTIONS**

- Take Exit 86 to Rte 656 (Sliding Hill Rd) WB
- Continue along Rte 656 (Sliding Hill Rd) for 0.4 mi.
- Turn LEFT onto US 1 (Brook Rd) SB
- Continue along US 1 (Brook Rd) for 2.0 mi.
- Take RIGHT exit for I-295 SB
- Continue along I-295 for 0.4 mi.
- Take RIGHT exit for the I-95 SB access ramp

#### **CHANGEABLE MESSAGE SIGNS\*\*\*\***

CMS I-95 SB MM 88.4

Page 1: ACCIDENT | ROAD CLOSED | AT EXIT 84

Page 2: FOLLOW | DETOUR

CMS I-95 SB MM 94.4

Page 1: ACCIDENT | ROAD CLOSED | AT EXIT 84

Page 2: USE | ALTERNATE | ROUTE

PCMS; I-295 SB 2.0 mi. prior to Exit 43 D-C-B-A

Page 1: ACCIDENT | I-95 N | CLOSED Page 2: DETOUR | USE | US 1 N

#### TRAFFIC CONTROL POSTS

Post 1N - Close ramp indicated on map

#### **DETOUR ROUTING INSTRUCTIONS**

- Take Exit 84 to I-295 NB
- Continue along I-295 for 0.4 mi.
- Take RIGHT exit for US 1 (Brook Rd) NB
- Continue along US 1 (Brook Rd) for 1.7 mi.
- Turn RIGHT onto Rte 656 (Sliding Hill Rd) EB
- Continue along Rte 656 (Sliding Hill Rd) for 0.6 mi.
- Take RIGHT exit for the I-95 NB access ramp

#### CHANGEABLE MESSAGE SIGNS\*\*\*\*

PCMS; I-95 NB,1.0 mi. prior to Exit 84

Page 1: ROAD | CLOSED | AHEAD

Page 2: FOLLOW | DETOUR

PCMS; I-95 NB,1.5 mi. prior to Exit 83

Page 1: ACCIDENT | ROAD | CLOSED

Page 2: USE | ALT | ROUTE

PCMS; I-95 NB, 1.0 mi. prior to Exit 79

Page 1: ACCIDENT | ROAD | CLOSED

Page 2: USE | ALT | ROUTE

CMS I-95 NB MM 59.3

Page 1: ACCIDENT | ROAD CLOSED | AT EXIT 84

Page 2: USE | ALTERNATE | ROUTE

PCMS; I-295 SB 1.0 mi. prior to Exit 43 D-C-B-A

Page 1: ACCIDENT | I-95 N | CLOSED

Page 2: DETOUR | USE | US 1 N

PCMS; I-295 NB 1.0 mi. prior to Exit 43A

Page 1: I-95 N | CLOSED | AHEAD

Page 2: FOLLOW | DETOUR

PCMS; I-295 NB 1.0 mi. prior to Exit 41


Page 1: ACCIDENT | I-95 N | CLOSED

Page 2: DETOUR | USE | US 1 N











Sheet 2 of 3

### **COORDINATING AGENCIES**

VDOT TOC – Richmond	Hanover County Communications Center	
Virginia State Police – Division 1		
Henrico County Police Division		


Intersection	Operated By	Control Type*	Operation Type**
US 1 (Brook Rd) @ Virginia Center Pkwy	VDOT	Remote	С
US 1 (Brook Rd) @ Technology Park Dr	VDOT	Remote	С
US 1 (Brook Rd) @ Jeb Stuart Pkwy	VDOT	Remote	С
US 1 (Brook Rd) @ Virginia Center Commons	VDOT	Remote	С
US 1 (Brook Rd) @ Magnolia Ridge Rd	VDOT	Remote	С
US 1 (Brook Rd) @ King Acres Rd	VDOT	Remote	С
US 1 (Brook Rd) @ Rte 656 (Sliding Hill Rd)	VDOT	Remote	С

<sup>\*</sup> Control Type: Remote or On-Site









<sup>\*\*</sup> C = Coordinated; U = Uncoordinated; TBC = Time-Base Coordinated

CMS

**Ⅲ** ID##





Exit 84 to Exit 86



NB Traf. Ctrl. Personnel

Incident Location

SB Road/Ramp Closure

NB Road/Ramp Closure

Ν

VA State

Plane

#### **I-295 SOUTHBOUND**

### TRAFFIC CONTROL POSTS

Posts 1S-8S – Close ramp indicated on map

#### **DETOUR ROUTING INSTRUCTIONS**

- Take Exit 28B towards Richmond
- Take RIGHT exit for I-64 WB
- Continue along I-64 for 9.5 mi.
- Take Exit 190 for 5<sup>th</sup> Street
- Turn LEFT onto the I-95 SB access ramp
- Continue along I-95 for 13.9 mi.
- Take Exit 61A for Rte 10 (Hundred Rd) EB
- Continue along Rte 10 (Hundred Rd) for 3.7 mi.
- Take RIGHT exit for I-295 SB access ramp

#### CHANGEABLE MESSAGE SIGNS\*\*\*\*

PCMS; I-295 SB, 1.0 mi. prior to Exit 28A Page 1: ROAD | CLOSED | AHEAD Page 2: FOLLOW | DETOUR

CMS I-295 SB MM 36.1

Page 1: ACCIDENT | ROAD CLOSED | AT EXIT 28A

Page 2: DETOUR | USE I-64 WEST | TO I-95 SOUTH

CMS I-95 SB MM 88.4

Page 1: ACCIDENT I-295S | ROAD CLOSED | AT EXIT

28A

Page 2: USE | ALTERNATE | ROUTE

#### **I-295 NORTHBOUND**

TRAFFIC CONTROL POSTS

Posts 1N & 2N - Close ramp indicated on map

#### **DETOUR ROUTING INSTRUCTIONS**

- Take Exit 15B onto Rte 10 (Hundred Rd) WB
- Continue along Rte10 (Hundred Rd) for 3.8 mi.
- Turn RIGHT onto I-95 NB access ramp
- Continue along I-95 for 13.7 mi.
- Take Exit 75 for I-64 EB
- Continue along I-64 for 8.9 mi.
- Take Exit 200 for I-295
- · Keep LEFT at the fork
- Take RIGHT exit onto I-295 NB access ramp

#### CHANGEABLE MESSAGE SIGNS\*\*\*\*

PCMS; I-295 NB, 1.0 mi. prior to Exit 15 Page 1: ROAD | CLOSED | AHEAD

Page 2: FOLLOW | DETOUR

PCMS; I-295 NB, 5.0 mi. prior to Exit 15 Page 1: ACCIDENT | ROAD | CLOSED

Page 2: DETOUR | AHEAD

CMS I-95 NB MM 41.9

Page 1: ACCIDENT I-295N | ROAD CLOSED | AT EXIT

15

Page 2: USE | ALTERNATE | ROUTE

CMS I-95 NB MM 46.1

Page 1: ACCIDENT I-295N | ROAD CLOSED | AT EXIT

15

Page 2: USE | ALTERNATE | ROUTE

#### COORDINATING AGENCIES

VDOT TOC – Richmond	Henrico County Police Division	
Virginia State Police – Division 1	Chesterfield County ECC	
City of Richmond Department of		
Emergency Communications		

Intersection	Operated By	Control Type*	Operation Type**
Rte 10 (Hundred Rd) @ Kingston Ave	VDOT	Remote	С
Rte 10 (Hundred Rd) @ Bermuda Orchard Ln	VDOT	Remote	С
Rte 10 (Hundred Rd) @ Rivers Bend Blvd	VDOT	Remote	С
Rte 10 (Hundred Rd) @ Old Stage Rd	VDOT	Remote	С

<sup>\*</sup> Control Type: Remote or On-Site

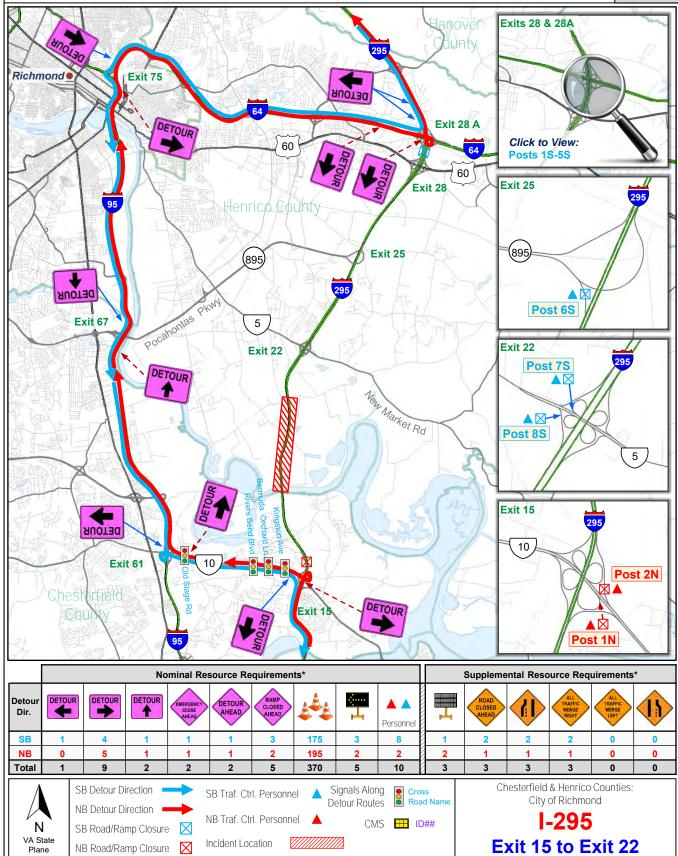






<sup>\*\*</sup> C = Coordinated; U = Uncoordinated; TBC = Time-Base Coordinated

Sheet 2 of 3











Exit 15 to Exit 22





Incident Location

Ν

VA State

Plane

SB Road/Ramp Closure

NB Road/Ramp Closure

Sheet 1 of 3

#### **I-295 SOUTHBOUND**

### TRAFFIC CONTROL POSTS

Post 1S – Close ramp indicated on map Post 2S – Close ramp indicated on map

Post 25 – Close ramp indicated on map

Post 3S – Facilitate left-turn traffic from Rte 5 (New Market Rd) WB onto S Laburnum Ave SB

#### **DETOUR ROUTING INSTRUCTIONS**

- Take Exit 22B onto Rte 5 (New Market Rd)
- Continue along Rte 5 (New Market Rd) for 3.2 mi.
- Turn LEFT onto S Laburnum Ave
- Continue along S Laburnum Ave for 0.4 mi.
- Take RIGHT exit onto Rte 895 (Pocahontas Pkwy) WB
- Continue along Rte 895 (Pocahontas Pkwy) for 2.6 mi.
- Take RIGHT exit onto I-95 SB
- Continue along I-95 for 6.3 mi.
- Take Exit 61A onto Rte 10 (Hundred Rd)
- Continue along Rte 10 (Hundred Rd) for 3.7 mi.
- Take RIGHT exit for the I-295 SB access ramp

### CHANGEABLE MESSAGE SIGNS\*\*\*\*

PCMS; I-295 SB, 1.0 mi. prior to Exit 22 Page 1: ROAD | CLOSED | AHEAD Page 2: FOLLOW | DETOUR

PCMS; I-295 SB, 2.0 mi. prior to Exit 25 Page 1: ACCIDENT | ROAD | CLOSED

Page 2: USE | ALT | ROUTE

CMS I-295 SB MM 36.1

Page 1: ACCIDENT | ROAD CLOSED | AT EXIT 22

Page 2: USE | ALTERNATE | ROUTE

CMS I-95 SB MM 88.4

Page 1: ACCIDENT I-295S | ROAD CLOSED | AT EXIT

22

Page 2: USE | ALTERNATE | ROUTE

#### **I-295 NORTHBOUND**

TRAFFIC CONTROL POSTS

Post 1N – Close ramp indicated on map

Post 2N - Close ramp indicated on map

Post 3N - Close ramp indicated on map

Post 4N - Close ramp indicated on map

#### **DETOUR ROUTING INSTRUCTIONS**

- Take Exit 15B onto Rte 10 (Hundred Rd) WB
- Continue along Rte 10 (Hundred Rd) for 3.8 mi.
- Take RIGHT exit for the I-95 NB access ramp
- Continue along I-95 for 5.5 mi.
- Take Exit 67A onto Rte 895 (Pocahontas Pkwy) EB
- Continue along Rte 895 (Pocahontas Pkwy) for 2.2 mi.
- Take RIGHT exit onto S Laburnum Ave
- Continue along S Laburnum Ave for 0.9 mi.
- Turn RIGHT onto Rte 5 (New Market Rd)
- Continue along Rte 5 (New Market Rd) for 3.5 mi.
- Take RIGHT exit for the I-295 NB access ramp

#### CHANGEABLE MESSAGE SIGNS\*\*\*\*

PCMS; I-295 NB, 1.0 mi. prior to Exit 15 Page 1: ROAD | CLOSED | AHEAD

Page 1: ROAD | CLOSED | AHEAD

Page 2: FOLLOW | DETOUR

PCMS; I-295 NB, 5.0 mi. prior to Exit 15 Page 1: ACCIDENT | ROAD | CLOSED

Page 2: DETOUR | AHEAD

CMS I-95 NB MM 41.9

Page 1: ACCIDENT I-295N | ROAD CLOSED | AT EXIT

15

Page 2: USE | ALTERNATE | ROUTE

CMS I-95 NB MM 46.1

Page 1: ACCIDENT I-295N | ROAD CLOSED | AT EXIT

15

Page 2: USE | ALTERNATE | ROUTE

#### **COORDINATING AGENCIES**

VDOT TOC – Richmond	Henrico County Police Division	
Virginia State Police – Division 1	Chesterfield County ECC	









Sheet 2 of 3

Intersection	Operated By	Control Type*	Operation Type**
Rte 10 (Hundred Rd) @ Kingston Ave	VDOT	Remote	С
Rte 10 (Hundred Rd) @ Bermuda Orchard Ln	VDOT	Remote	С
Rte 10 (Hundred Rd) @ Rivers Bend Blvd	VDOT	Remote	С
Rte 10 (Hundred Rd) @ Old Stage Rd	VDOT	Remote	С
Rte 5 (New Market Rd) @ S Laburnum Ave	VDOT	On-Site	U
Rte 5 (New Market Rd) @ Wilson Rd	VDOT	On-Site	U
Rte 5 (New Market Rd) @ Strath Rd	VDOT	On-Site	U

<sup>\*</sup> Control Type: Remote or On-Site










<sup>\*\*</sup> C = Coordinated; U = Uncoordinated; TBC = Time-Base Coordinated

Sheet 3 of 3









### **I-295 SOUTHBOUND**

### TRAFFIC CONTROL POSTS

Posts 1S-6S – Close ramp indicated on map

#### **DETOUR ROUTING INSTRUCTIONS**

- Take Exit 28B towards Richmond
- Take RIGHT exit for I-64 WB
- Continue along I-64 for 9.5 mi.
- Take Exit 190 for 5<sup>th</sup> Street
- Turn LEFT onto the I-95 SB access ramp
- Continue along I-95 for 13.9 mi.
- Take Exit 61A onto Rte 10 (Hundred Rd) EB
- Continue along Rte 10 (Hundred Rd) for 3.7 mi.
- Take RIGHT exit for the I-295 SB access ramp

#### CHANGEABLE MESSAGE SIGNS\*\*\*\*

PCMS; I-295 SB, 1.0 mi. prior to Exit 28A Page 1: ROAD | CLOSED | AHEAD Page 2: FOLLOW | DETOUR

CMS I-295 SB MM 36.1

Page 1: ACCIDENT | ROAD CLOSED | AT EXIT 28A

Page 2: DETOUR | USE I-64 WEST | TO I-95 SOUTH

CMS I-95 SB MM 88.4

Page 1: ACCIDENT I-295S | ROAD CLOSED | AT EXIT

28A

Page 2: USE | ALTERNATE | ROUTE

#### **I-295 NORTHBOUND**

TRAFFIC CONTROL POSTS

Post 1N-4N - Close ramp indicated on map

#### **DETOUR ROUTING INSTRUCTIONS**

- Take Exit 15B onto Rte 10 (Hundred Rd) WB
- Continue along Rte10 (Hundred Rd) for 3.8 mi.
- Turn RIGHT onto I-95 NB access ramp
- Continue along I-95 for 13.7 mi.
- Take Exit 75 for I-64 EB
- Continue along I-64 for 8.9 mi.
- Take Exit 200 for I-295
- Keep LEFT at the fork
- Take RIGHT exit for the I-295 NB access ramp

#### CHANGEABLE MESSAGE SIGNS\*\*\*\*

PCMS; I-295 NB, 1.0 mi. prior to Exit 15 Page 1: ROAD | CLOSED | AHEAD

Page 2: FOLLOW | DETOUR

PCMS; I-295 NB, 5.0 mi. prior to Exit 15 Page 1: ACCIDENT | ROAD | CLOSED

Page 2: DETOUR | AHEAD

CMS I-95 NB MM 41.9

Page 1: ACCIDENT I-295N | ROAD CLOSED | AT EXIT

15

Page 2: USE | ALTERNATE | ROUTE

CMS I-95 NB MM 46.1

Page 1: ACCIDENT I-295N | ROAD CLOSED | AT EXIT

15

Page 2: USE | ALTERNATE | ROUTE

#### COORDINATING AGENCIES

VDOT TOC – Richmond	Henrico County Police Division	
Virginia State Police – Division 1	Chesterfield County ECC	
City of Richmond Department of		
Emergency Communications		

Intersection	Operated By	Control Type*	Operation Type**
Rte 10 (Hundred Rd) @ Kingston Ave	VDOT	Remote	С
Rte 10 (Hundred Rd) @ Bermuda Orchard Ln	VDOT	Remote	С
Rte 10 (Hundred Rd) @ Rivers Bend Blvd	VDOT	Remote	С
Rte 10 (Hundred Rd) @ Old Stage Rd	VDOT	Remote	С

<sup>\*</sup> Control Type: Remote or On-Site








<sup>\*\*</sup> C = Coordinated; U = Uncoordinated; TBC = Time-Base Coordinated

Sheet 2 of 3











Exit 22 to Exit 25





Incident Location

VA State

Plane

NB Road/Ramp Closure

Sheet 1 of 4

### **I-295 SOUTHBOUND**

### TRAFFIC CONTROL POSTS

Post 1S-5S - Close ramp indicated on map

Post 6S – Facilitate left-turn traffic from US 60 (Hwy 60) WB onto S Laburnum Ave SB

Post 7S – Direct traffic at intersection with flashing beacons

Post 8S – Facilitate left-turn traffic from S Laburnum Ave SB onto Rte 5 (New Market Rd) EB

Post 9S - Close ramp indicated on map

#### **DETOUR ROUTING INSTRUCTIONS**

- Take Exit 28B onto US 64 WB
- Continue along US 64 for 2.4 mi.
- Take Exit 197A onto Rte 156 (Airport Dr) SB
- Continue along Rte 156 (Airport Dr) for 0.4 mi.
- Turn RIGHT onto US 60 (Hwy 60) WB
- Continue along US 60 (Hwy 60) for 1.2 mi.
- Turn LEFT onto S Laburnum Ave
- Continue along S Laburnum Ave for 4.3 mi.
- Turn LEFT onto Rte 5 (New Market Rd) EB
- Continue along Rte 5 (New Market Rd) for 3.0 mi.
- Take RIGHT exit for the I-295 SB access ramp

### CHANGEABLE MESSAGE SIGNS\*\*\*\*

PCMS; I-295 SB, 1.0 mi. prior to Exit 28A Page 1: ROAD | CLOSED | AHEAD

Page 2: FOLLOW | DETOUR

CMS I-295 SB MM 36.1

Page 1: ACCIDENT | ROAD CLOSED | AT EXIT 28A

Page 2: DETOUR | USE I-64 WEST | TO I-95 SOUTH

CMS I-95 SB MM 88.4

Page 1: ACCIDENT I-295S | ROAD CLOSED | AT EXIT

28A

Page 2: USE | ALTERNATE | ROUTE

#### **I-295 NORTHBOUND**

TRAFFIC CONTROL POSTS

Post 1N - Close ramp indicated on map

Post 2N - Close ramp indicated on map

Post 3N – Direct traffic at intersection with flashing beacons

Post 4N – Facilitate left-turn traffic from US 60 (Hwy 60) EB onto S Airport Dr NB

#### **DETOUR ROUTING INSTRUCTIONS**

- Take Exit 22B onto Rte 5 (New Market Rd) WB
- Continue along Rte 5 (New Market Rd) for 3.5 mi.
- Turn RIGHT on S Laburnum Ave
- Continue along S Laburnum Ave for 4.3 mi.
- Turn RIGHT on US 60 (Hwy 60) EB
- Continue along US 60 (Hwy 60) for 1.2 mi.
- Take LEFT onto VA 156 (Airport Dr) NB
- Continue along VA 156 (Airport Dr) for 0.4 mi.
- Take RIGHT exit onto I-64 EB
- Continue along I-64 for 1.9 mi.
- Take Exit 200 for I-295
- Keep LEFT at fork towards Washington
- Take RIGHT exit for I-295 NB access ramp

#### CHANGEABLE MESSAGE SIGNS\*\*\*\*

PCMS; I-295 NB, 1.0 mi. prior to Exit 15

Page 1: ROAD | CLOSED | AHEAD

Page 2: FOLLOW | DETOUR

PCMS; I-295 NB, 5.0 mi. prior to Exit 15

Page 1: ACCIDENT | ROAD | CLOSED

Page 2: DETOUR | AHEAD

CMS I-95 NB MM 41.9

Page 1: ACCIDENT I-295N | ROAD CLOSED | AT EXIT

15

Page 2: USE | ALTERNATE | ROUTE

CMS I-95 NB MM 46.1

Page 1: ACCIDENT I-295N | ROAD CLOSED | AT EXIT

15

Page 2: USE | ALTERNATE | ROUTE

#### **COORDINATING AGENCIES**

VDOT TOC – Richmond	Henrico County Police Division	
Virginia State Police – Division 1		









Intersection	Operated By	Control Type*	Operation Type**
Strath Rd @ Rte 5 (New Market Rd)	VDOT	On-Site	U
Varina Rd @ Rte 5 (New Market Rd)	VDOT	On-Site	U
Rte 5 (New Market Rd) @ S Laburnum Ave	VDOT	On-Site	U
Darbytown Rd @ S Laburnum Ave	Henrico County	Remote	U
7 Hills Blvd @ S Laburnum Ave	Henrico County	Remote	U
Charles City Rd @ S Laburnum Ave	Henrico County	Remote	U
Eubank Rd @ S Laburnum Ave	Henrico County	Remote	U
S Laburnum Ave @ US 60 (Hwy 60)	VDOT	Remote	С
Oakleys Ln @ US 60 (Hwy 60)	VDOT	Remote	С
Lewis Rd @ US 60 (Hwy 60)	VDOT	Remote	С
S Airport Dr @ US 60 (Hwy 60)	VDOT	Remote	С
Rte 156 (S Airport Dr) @ Audubon Dr	VDOT	Remote	С

<sup>\*</sup> Control Type: Remote or On-Site



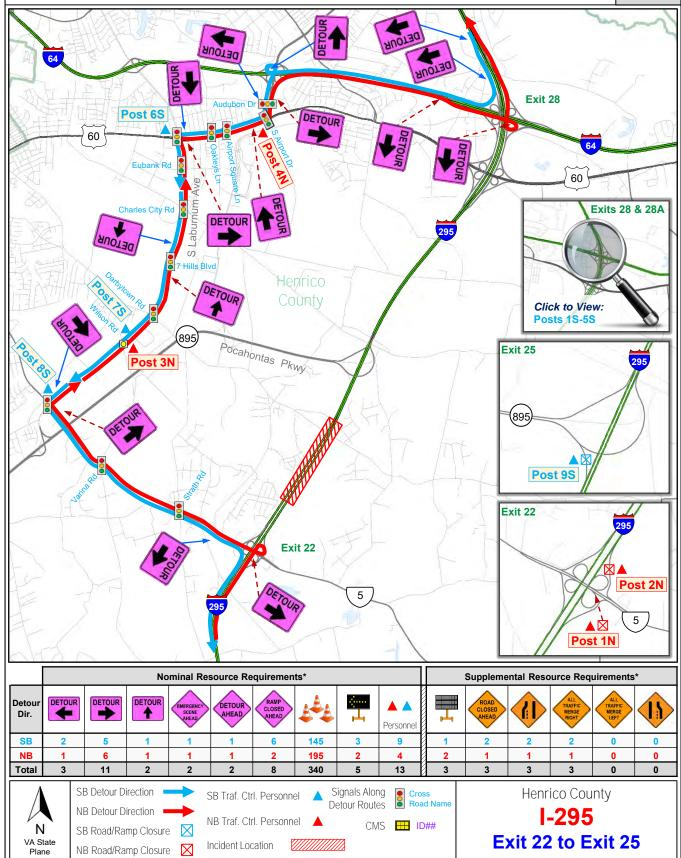






<sup>\*\*</sup> C = Coordinated; U = Uncoordinated; TBC = Time-Base Coordinated

Sheet 3 of 4











Exit 22 to Exit 25





Incident Location

NB Road/Ramp Closure

VA State

Plane

#### **I-295 SOUTHBOUND**

#### TRAFFIC CONTROL POSTS

Posts 1S-5S – Close ramp indicated on map

#### **DETOUR ROUTING INSTRUCTIONS**

- Take Exit 28B towards Richmond
- Take RIGHT exit for I-64 WB
- Continue along I-64 for 9.5 mi.
- Take Exit 190 for 5<sup>th</sup> Street
- Turn LEFT onto the I-95 SB access ramp
- Continue along I-95 for 13.9 mi.
- Take Exit 61A for Rte 10 (Hundred Rd) EB
- Continue along Rte 10 (Hundred Rd) for 3.7 mi.
- Take RIGHT exit for I-295 SB access ramp

#### CHANGEABLE MESSAGE SIGNS\*\*\*\*

PCMS; I-295 SB, 1.0 mi. prior to Exit 28A Page 1: ROAD | CLOSED | AHEAD

Page 2: FOLLOW | DETOUR

CMS I-295 SB MM 36.1

Page 1: ACCIDENT | ROAD CLOSED | AT EXIT 28A

Page 2: DETOUR | USE I-64 WEST | TO I-95 SOUTH

CMS I-95 SB MM 88.4

Page 1: ACCIDENT I-295S | ROAD CLOSED | AT EXIT

28A

Page 2: USE | ALTERNATE | ROUTE

#### **I-295 NORTHBOUND**

TRAFFIC CONTROL POSTS

Posts 1N-5N – Close ramp indicated on map

#### **DETOUR ROUTING INSTRUCTIONS**

- Take Exit 15B onto Rte 10 (Hundred Rd) WB
- Continue along Rte 10 (Hundred Rd) for 3.8 mi.
- Turn RIGHT onto I-95 NB access ramp
- Continue along I-95 for 13.7 mi.
- Take Exit 75 for I-64 EB
- Continue along I-64 for 8.9 mi.
- Take Exit 200 for I-295
- Keep LEFT at the fork
- Take RIGHT exit onto I-295 NB access ramp

#### CHANGEABLE MESSAGE SIGNS\*\*\*\*

PCMS; I-295 NB,  $1.0 \ \text{mi.}$  prior to Exit  $15 \ \text{mi.}$ 

Page 1: ROAD | CLOSED | AHEAD

Page 2: FOLLOW | DETOUR

PCMS; I-295 NB, 5.0 mi. prior to Exit 15 Page 1: ACCIDENT | ROAD | CLOSED

Page 2: DETOUR | AHEAD

CMS I-95 NB MM 41.9

Page 1: ACCIDENT I-295N | ROAD CLOSED | AT EXIT

15

Page 2: USE | ALTERNATE | ROUTE

CMS I-95 NB MM 46.1

Page 1: ACCIDENT I-295N | ROAD CLOSED | AT EXIT

15

Page 2: USE | ALTERNATE | ROUTE

#### COORDINATING AGENCIES

VDOT TOC – Richmond	Henrico County Police Division	
Virginia State Police – Division 1	Chesterfield County ECC	
City of Richmond Department of		
Emergency Communications		

Intersection	Operated By	Control Type*	Operation Type**
Rte 10 (Hundred Rd) @ Kingston Ave	VDOT	Remote	С
Rte 10 (Hundred Rd) @ Bermuda Orchard Ln	VDOT	Remote	С
Rte 10 (Hundred Rd) @ Rivers Bend Blvd	VDOT	Remote	С
Rte 10 (Hundred Rd) @ Old Stage Rd	VDOT	Remote	С

<sup>\*</sup> Control Type: Remote or On-Site








<sup>\*\*</sup> C = Coordinated; U = Uncoordinated; TBC = Time-Base Coordinated

Sheet 2 of 3











Exit 25 to Exit 28





Incident Location

SB Road/Ramp Closure

NB Road/Ramp Closure

VA State

Plane

Sheet 1 of 4

### **I-295 SOUTHBOUND**

### TRAFFIC CONTROL POSTS

Posts 1S-5S - Close ramp indicated on map

Post 6S – Facilitate left-turn traffic from US 60 (Hwy 60) WB onto S Laburnum Ave SB

Post 7S – Direct traffic at intersection with flashing beacons

Post 8S – Facilitate left-turn traffic from S Laburnum Ave SB onto Rte 5 (New Market Rd) EB

#### **DETOUR ROUTING INSTRUCTIONS**

- Take Exit 28B onto US 64 WB
- Continue along US 64 for 2.4 mi.
- Take Exit 197A onto Rte 156 (Airport Dr) SB
- Continue along Rte 156 (Airport Dr) for 0.4 mi.
- Turn RIGHT onto US 60 (Hwy 60) WB
- Continue along US 60 (Hwy 60) for 1.2 mi.
- Turn LEFT onto S Laburnum Ave
- Continue along S Laburnum Ave for 4.3 mi.
- Turn LEFT onto Rte 5 (New Market Rd) EB
- Continue along Rte 5 (New Market Rd) for 3.0 mi.
- Take RIGHT exit for the I-295 SB access ramp

#### CHANGEABLE MESSAGE SIGNS\*\*\*\*

PCMS; I-295 SB, 1.0 mi. prior to Exit 28A

Page 1: ROAD | CLOSED | AHEAD

Page 2: FOLLOW | DETOUR

CMS I-295 SB MM 36.1

Page 1: ACCIDENT | ROAD CLOSED | AT EXIT 28A

Page 2: DETOUR | USE I-64 WEST | TO I-95 SOUTH

CMS I-95 SB MM 88.4

Page 1: ACCIDENT I-295S | ROAD CLOSED | AT EXIT

28A

Page 2: USE | ALTERNATE | ROUTE

#### **I-295 NORTHBOUND**

TRAFFIC CONTROL POSTS

Post 1N - Close ramp indicated on map

Post 2N - Close ramp indicated on map

Post 3N – Close ramp indicated on map

Post 4N – Direct traffic at intersection with flashing beacons

Post 5N – Facilitate left-turn traffic from US 60 (Hwy 60) WB onto S Airport Dr NB

#### **DETOUR ROUTING INSTRUCTIONS**

- Take Exit 22B onto Rte 5 (New Market Rd) WB
- Continue along Rte 5 (New Market Rd) for 3.5 mi.
- Turn RIGHT on S Laburnum Ave
- Continue along S Laburnum Ave for 4.3 mi.
- Turn RIGHT on US 60 (Hwy 60) EB
- Continue along US 60 (Hwy 60) for 1.2 mi.
- Take LEFT onto Airport Dr (VA 156) NB
- Continue along Airport Dr (VA 156) for 0.4 mi.
- Take RIGHT exit onto I-64 EB
- Continue along I-64 for 1.9 mi.
- Take Exit 200 for I-295
- Keep LEFT at fork towards Washington
- Take RIGHT exit for I-295 NB access ramp

#### CHANGEABLE MESSAGE SIGNS\*\*\*\*

PCMS; I-295 NB, 1.0 mi. prior to Exit 15

Page 1: ROAD | CLOSED | AHEAD

Page 2: FOLLOW | DETOUR

PCMS; I-295 NB, 5.0 mi. prior to Exit 15

Page 1: ACCIDENT | ROAD | CLOSED

Page 2: DETOUR | AHEAD

CMS I-95 NB MM 41.9

Page 1: ACCIDENT I-295N | ROAD CLOSED | AT EXIT

15

Page 2: USE | ALTERNATE | ROUTE

CMS I-95 NB MM 46.1

Page 1: ACCIDENT I-295N | ROAD CLOSED | AT EXIT

15

Page 2: USE | ALTERNATE | ROUTE

#### **COORDINATING AGENCIES**

VDOT TOC – Richmond	Henrico County Police Division	
Virginia State Police – Division 1		









Intersection	Operated By	Control Type*	Operation Type**
Strath Rd @ Rte 5 (New Market Rd)	VDOT	On-Site	U
Varina Rd @ Rte 5 (New Market Rd)	VDOT	On-Site	U
Rte 5 (New Market Rd) @ S Laburnum Ave	VDOT	On-Site	U
Darbytown Rd @ S Laburnum Ave	Henrico County	Remote	U
7 Hills Blvd @ S Laburnum Ave	Henrico County	Remote	U
Charles City Rd @ S Laburnum Ave	Henrico County	Remote	U
Eubank Rd @ S Laburnum Ave	Henrico County	Remote	U
S Laburnum Ave @ US 60 (Hwy 60)	VDOT	Remote	С
Oakleys Ln @ US 60 (Hwy 60)	VDOT	Remote	С
Lewis Rd @ US 60 (Hwy 60)	VDOT	Remote	С
S Airport Dr @ US 60 (Hwy 60)	VDOT	Remote	С
Rte 156 (S Airport Dr) @ Audubon Dr	VDOT	Remote	С

<sup>\*</sup> Control Type: Remote or On-Site










<sup>\*\*</sup> C = Coordinated; U = Uncoordinated; TBC = Time-Base Coordinated

Sheet 3 of 4











Exit 25 to Exit 28





Incident Location

Ν

VA State

Plane

SB Road/Ramp Closure

NB Road/Ramp Closure

### TRAFFIC CONTROL POSTS

Posts 1S & 2S – Close ramp indicated on map

#### DETOUR ROUTING INSTRUCTIONS (I-295 SB to I-295 SB)\*\*\*

- Take Exit 31B onto Rte 156 (Airport Rd) SB
- Continue along Rte 156 (Airport Rd) for 2.6 mi.
- Take RIGHT exit onto I-64 EB towards Norfolk
- Continue along I-64 for 2.2 mi.
- Take Exit 200 for I-295
- Take RIGHT exit for I-295 SB access ramp

#### DETOUR ROUTING INSTRUCTIONS (I-295 SB to I-64 WB)\*\*\*

- Take Exit 31B onto Rte 156 (Airport Rd) SB
- Continue along Rte 156 (Airport Rd) for 2.4 mi.
- Take RIGHT exit for the I-64 WB access ramp

#### DETOUR ROUTING INSTRUCTIONS (I-295 SB to I-64 EB)\*\*\*

- Take Exit 31B onto Rte 156 (Airport Rd) SB
- Continue along Rte 156 (Airport Rd) for 2.6 mi.
- Take RIGHT exit for the I-64 EB access ramp

#### \*\*\*DETOURS OCCUR SIMULTANEOUSLY

### CHANGEABLE MESSAGE SIGNS\*\*\*\*

PCMS; I-295 SB, 1.0 mi. prior to Exit 31 Page 1: ROAD | CLOSED | AHEAD

Page 2: FOLLOW | DETOUR

CMS I-295 SB MM 36.1

Page 1: ACCIDENT | ROAD CLOSED | AT EXIT 31

Page 2: DETOUR | AHEAD

CMS I-95 SB MM 88.4

Page 1: ACCIDENT I-295S | ROAD CLOSED | AT EXIT

Page 2: USE | ALTERNATE | ROUTE

### **I-295 NORTHBOUND**

#### TRAFFIC CONTROL POSTS

Posts 1N-3N – Close ramp indicated on map

#### DETOUR ROUTING INSTRUCTIONS (I-295 NB to I-295 NB)\*\*\*

- Take Exit 28 towards Norfolk/Richmond
- Continue along C/D lane for 1.9 mi.
- Take RIGHT exit for I-64 WB
- Continue along I-64 for 2.8 mi.
- Take Exit 197B onto Rte 156 (Airport Rd) NB
- Continue along Rte 156 (Airport Rd) for 2.7 mi.
- Take RIGHT exit for the I-295 NB access ramp

### DETOUR ROUTING INSTRUCTIONS (I-64 WB to I-295 NB)\*\*\*

- Take Exit 197B onto Rte 156 (Airport Rd) NB
- Continue along Rte 156 (Airport Rd) for 2.7 mi.
- Take RIGHT exit for the I-295 NB access ramp

### \*\*\*DETOURS OCCUR SIMULTANEOUSLY

### CHANGEABLE MESSAGE SIGNS\*\*\*\*

PCMS; I-295 NB, 1.0 mi. prior to Exit 28

Page 1: ROAD | CLOSED | AHEAD

Page 2: FOLLOW | DETOUR

PCMS; I-295 NB, 5.0 mi. prior to Exit 28

Page 1: ACCIDENT | ROAD | CLOSED

Page 2: USE | ALT | ROUTE

CMS I-95 NB MM 46.1

Page 1: ACCIDENT I-295N | ROAD CLOSED | AT EXIT

Page 2: USE | ALTERNATE | ROUTE

CMS I-95 NB MM 41.9

Page 1: ACCIDENT I-295N | ROAD CLOSED | AT EXIT

Page 2: USE | ALTERNATE | ROUTE

PCMS; I-64 EB, 1.0 mi. prior to Exit 197

Page 1: ACCIDENT | I-295 N | CLOSED

Page 2: DETOUR | USE | EX 197 B

PCMS; I-64 WB, 1.0 mi. prior to Exit 200

Page 1: ACCIDENT | I-295 N | CLOSED

Page 2: DETOUR | USE | I-64 W

CMS I-64 WB MM 207.0


Page 1: ACCIDENT I-295N | ROAD CLOSED | AT EXIT

Page 2: USE | ALTERNATE | ROUTE









## **COORDINATING AGENCIES**

VDOT TOC – Richmond	Henrico County Police Division	
Virginia State Police – Division 1		

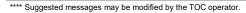
Intersection	Operated By	Control Type*	Operation Type**
Rte 156 (Airport Rd) @ E Nine Mile Rd	Henrico County	Remote	U
Rte 156 ( Airport Rd) @ E Washington St	VDOT	On-Site	U

<sup>\*</sup> Control Type: Remote or On-Site





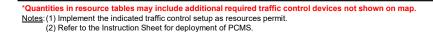




<sup>\*\*</sup> C = Coordinated; U = Uncoordinated; TBC = Time-Base Coordinated

CMS

**Ⅲ** ID##



NB Traf. Ctrl. Personnel

Incident Location

NB Detour Direction

SB Road/Ramp Closure

NB Road/Ramp Closure

Ν

VA State

Plane



**I-295** 

Exit 28 to Exit 31





### TRAFFIC CONTROL POSTS

Posts 1S-4S – Close ramp indicated on map

#### **DETOUR ROUTING INSTRUCTIONS**

- Take Exit 37B onto US 360 (Mechanicsville Turnpike) SB
- Continue along US 360 (Mechanicsville Turnpike) for 4 4 mi
- Take RIGHT exit for the I-64 EB access ramp
- Continue along I-64 for 5.4 mi.
- Take RIGHT exit onto Rte 156 (Airport Dr) NB
- Continue along Rte 156 (Airport Dr) for 2.9 mi.
- Take RIGHT exit for the I-295 SB access ramp

### CHANGEABLE MESSAGE SIGNS\*\*\*\*

PCMS; I-295 SB, 1.0 mi. prior to Exit 37 Page 1: ROAD | CLOSED | AHEAD Page 2: FOLLOW | DETOUR

PCMS; I-295 SB, 1.0 mi. prior to Exit 41 Page 1: ACCIDENT | ROAD | CLOSED

Page 2: USE | ALT | ROUTE

CMS I-95 SB MM 88.4

Page 1: ACCIDENT I-295S | ROAD CLOSED | AT EXIT

Page 2: USE | ALTERNATE | ROUTE

CMS I-95 SB MM 94.4

Page 1: ACCIDENT I-295S | ROAD CLOSED | AT EXIT

37

Page 2: USE | ALTERNATE | ROUTE PCMS; I-64 EB, 1.3 mi. prior to Exit 197

Page 1: TO | I-295 | SOUTH Page 2: USE | I-64 | EAST

### **I-295 NORTHBOUND**

### TRAFFIC CONTROL POSTS

Posts 1N & 2N – Close ramp indicated on map

#### **DETOUR ROUTING INSTRUCTIONS**

- Take Exit 31 onto Rte 156 (Airport Dr) SB
- Continue along Rte 156 (Airport Dr) for 2.6 mi.
- Take RIGHT exit onto I-64 WB
- Continue along I-64 for 4.9 mi.
- Take Exit 192 onto US 360 (Mechanicsville Turnpike) access ramp
- Turn RIGHT onto US 360 (Mechanicsville Turnpike)
   NB
- Continue along US 360 (Mechanicsville Turnpike) for 4.5 mi.
- Take RIGHT exit for the I-295 NB access ramp

### CHANGEABLE MESSAGE SIGNS\*\*\*\*

PCMS; I-295 NB, 1.0 mi. prior to Exit 31 Page 1: ROAD | CLOSED | AHEAD Page 2: FOLLOW | DETOUR

PCMS: L205 NR 2.0 mi prior to

PCMS; I-295 NB, 2.0 mi. prior to Exit 28 Page 1: ACCIDENT | ROAD | CLOSED

Page 2: USE | ALT | ROUTE

CMS I-95 NB MM 46.1

Page 1: ACCIDENT I-295N | ROAD CLOSED | AT EXIT

Page 2: USE | ALTERNATE | ROUTE

CMS I-95 NB MM 41.9

Page 1: ACCIDENT I-295N | ROAD CLOSED | AT EXIT

28

Page 2: USE | ALTERNATE | ROUTE

CMS I-64 WB MM 207.0

Page 1: ACCIDENT I-295N | ROAD CLOSED | AT EXIT

31

Page 2: USE | ALTERNATE | ROUTE

#### COORDINATING AGENCIES

VDOT TOC – Richmond	Henrico County Police Division	
Virginia State Police – Division 1	Hanover Co. Communications Center	
City of Richmond Department of		
Emergency Communications		









Intersection	Operated By	Control Type*	Operation Type**
Rte 156 (Airport Dr) @ E Washington St	VDOT	On-Site	U
Rte 156 (Airport Dr) @ E Nine Mile Rd	Henrico County	Remote	U
US 360 (Mechanicsville Turnpike) @ Magnolia St	VDOT	Remote	С
US 360 (Mechanicsville Turnpike) @ Crump St	VDOT	Remote	С
US 360 (Mechanicsville Turnpike) @ Watts Ln	VDOT	Remote	С
US 360 (Mechanicsville Turnpike) @ Harvie Rd	VDOT	Remote	С
US 360 (Mechanicsville Turnpike) @ Dill Rd	VDOT	Remote	С
US 360 (Mechanicsville Turnpike) @ Byron St	VDOT	Remote	С
US 360 (Mechanicsville Turnpike) @ E Laburnum Ave	VDOT	Remote	С
US 360 (Mechanicsville Turnpike) @ Neale St	VDOT	Remote	С
US 360 (Mechanicsville Turnpike) @ Elm Dr	VDOT	Remote	U

<sup>\*</sup> Control Type: Remote or On-Site










<sup>\*\*</sup> C = Coordinated; U = Uncoordinated; TBC = Time-Base Coordinated

Sheet 3 of 3









### TRAFFIC CONTROL POSTS

Posts 1S-4S - Close ramp indicated on map

#### **DETOUR ROUTING INSTRUCTIONS**

- Take Exit 37B onto US 360 (Mechanicsville Turnpike) SR
- Continue along US 360 (Mechanicsville Turnpike) for 4 4 mi
- Take RIGHT exit for the I-64 EB access ramp
- Continue along I-64 EB for 5.4 mi.
- Take RIGHT exit onto Rte 156 (Airport Dr) NB
- Continue along Rte 156 (Airport Dr) NB for 2.9 mi.
- Take RIGHT exit for the I-295 SB access ramp

### CHANGEABLE MESSAGE SIGNS\*\*\*\*

PCMS; I-295 SB, 1.0 mi. prior to Exit 37 Page 1: ROAD | CLOSED | AHEAD Page 2: FOLLOW | DETOUR

PCMS; I-295 SB, 1.0 mi. prior to Exit 41 Page 1: ACCIDENT | ROAD | CLOSED

Page 2: USE | ALT | ROUTE

CMS I-95 SB MM 88.4

Page 1: ACCIDENT I-295S | ROAD CLOSED | AT EXIT

Page 2: USE | ALTERNATE | ROUTE

CMS I-95 SB MM 94.4

Page 1: ACCIDENT I-295S | ROAD CLOSED | AT EXIT

37

Page 2: USE | ALTERNATE | ROUTE PCMS; I-64 EB, 1.3 mi. prior to Exit 197

Page 1: TO | I-295 | SOUTH Page 2: USE | I-64 | EAST

### **I-295 NORTHBOUND**

### TRAFFIC CONTROL POSTS

Posts 1N-4N – Close ramp indicated on map

#### **DETOUR ROUTING INSTRUCTIONS**

- Take Exit 31 onto Rte 156 (Airport Dr) SB
- Continue along Rte 156 (Airport Dr) for 2.6 mi.
- Take RIGHT exit onto I-64 WB
- Continue along I-64 for 4.9 mi.
- Take Exit 192 onto US 360 (Mechanicsville Turnpike) access ramp
- Turn RIGHT onto US 360 (Mechanicsville Turnpike)
   NB
- Continue along US 360 (Mechanicsville Turnpike) for 4.5 mi.
- Take RIGHT exit for the I-295 NB access ramp

#### CHANGEABLE MESSAGE SIGNS\*\*\*\*

PCMS; I-295 NB, 1.0 mi. prior to Exit 31 Page 1: ROAD | CLOSED | AHEAD Page 2: FOLLOW | DETOUR

PCMS; I-295 NB, 2.0 mi. prior to Exit 28 Page 1: ACCIDENT | ROAD | CLOSED

Page 2: USE | ALT | ROUTE

CMS I-95 NB MM 46.1

Page 1: ACCIDENT I-295N | ROAD CLOSED | AT EXIT

Page 2: USE | ALTERNATE | ROUTE

CMS I-95 NB MM 41.9

Page 1: ACCIDENT I-295N | ROAD CLOSED | AT EXIT

28

Page 2: USE | ALTERNATE | ROUTE

CMS I-64 WB MM 207.0

Page 1: ACCIDENT I-295N | ROAD CLOSED | AT EXIT

31

Page 2: USE | ALTERNATE | ROUTE

### **COORDINATING AGENCIES**

-			
l	VDOT TOC – Richmond	Henrico County Police Division	
l	Virginia State Police – Division 1	Hanover Co. Communications Center	
١	City of Richmond Department of		
l	Emergency Communications		









Intersection	Operated By	Control Type*	Operation Type**
Rte 156 (Airport Dr) @ E Washington St	VDOT	On-Site	U
Rte 156 (Airport Dr) @ E Nine Mile Rd	Henrico County	Remote	U
US 360 (Mechanicsville Turnpike) @ Magnolia St	VDOT	Remote	С
US 360 (Mechanicsville Turnpike) @ Crump St	VDOT	Remote	С
US 360 (Mechanicsville Turnpike) @ Watts Ln	VDOT	Remote	С
US 360 (Mechanicsville Turnpike) @ Harvie Rd	VDOT	Remote	С
US 360 (Mechanicsville Turnpike) @ Dill Rd	VDOT	Remote	С
US 360 (Mechanicsville Turnpike) @ Byron St	VDOT	Remote	С
US 360 (Mechanicsville Turnpike) @ E Laburnum Ave	VDOT	Remote	С
US 360 (Mechanicsville Turnpike) @ Neale St	VDOT	Remote	С
US 360 (Mechanicsville Turnpike) @ Elm Dr	VDOT	Remote	U

<sup>\*</sup> Control Type: Remote or On-Site



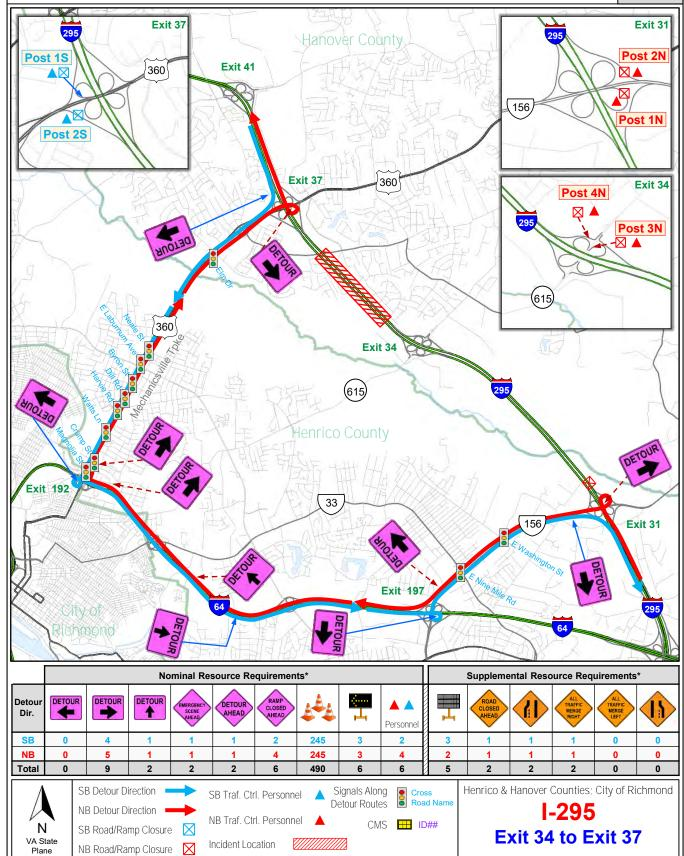






<sup>\*\*</sup> C = Coordinated; U = Uncoordinated; TBC = Time-Base Coordinated

Sheet 3 of 3









### **I-295 NORTHBOUND**

#### TRAFFIC CONTROL POSTS

Posts 1S-7S - Close ramp indicated on map

Post 8S - Facilitate left-turn traffic from US 301 (Chamberlayne Ave) SB onto Rte 197 (Laburnum Ave) EB

Post 9S - Facilitate left-turn traffic from Laburnum Ave EB onto US 360 (Mechanicsville Turnpike) EB

### **DETOUR ROUTING INSTRUCTIONS**

- Take RIGHT exit for I-95 towards Richmond/Washington
- Continue along C/D lane for 0.8 mi.
- Take Exit 43B onto I-95 SB
- Continue along I-95 for 2.7 mi.
- Take Exit 82 onto US 301 (Chamberlayne Ave) SB
- Continue along Chamberlayne Ave for 2.3 mi.
- Turn LEFT onto Rte 197 (Laburnum Ave) EB
- Continue along Laburnum Ave for 3.0 mi.
- Turn LEFT onto US 360 (Mechanicsville Turnpike) EB
- Continue along Mechanicsville Turnpike for 2.6 mi.
- Take RIGHT exit for the I-295 SB access ramp

## TRAFFIC CONTROL POSTS

Post 1N - Close ramp indicated on map Post 2N - Close ramp indicated on map

#### **DETOUR ROUTING INSTRUCTIONS**

- Take Exit 37 B onto US 360 (Mechanicsville Turnpike) WB
- Continue along US 360 (Mechanicsville Turnpike) for
- Turn RIGHT onto Rte 197 (Laburnum Ave) WB
- Continue along Laburnum Ave for 3.0 mi.
- Turn RIGHT onto US 301 (Chamberlayne Ave) NB
- Continue along Chamberlayne Ave for 2.1 mi.
- Merge LEFT onto I-95 NB
- Continue along I-95 for 3.1 mi.
- Take Exit 84B for the I-295 NB access ramp

#### CHANGEABLE MESSAGE SIGNS\*\*\*\*

PCMS; I-295 SB, 1.0 mi. prior to Exit 43 D-C-B-A

Page 1: ROAD | CLOSED | AHEAD

Page 2: FOLLOW | DETOUR

PCMS; I-295 SB, 2.0 mi. prior to Exit 45 Page 1: ACCIDENT | ROAD | CLOSED

Page 2: DETOUR | AHEAD

CMS I-64 EB MM 172.9

Page 1: ACCIDENT I-295S | ROAD CLOSED | AT EXIT

Page 2: USE | ALTERNATE | ROUTE

CMS I-95 SB MM 88.4

Page 1: ACCIDENT I-295S | ROAD CLOSED | AT EXIT

Page 2: USE | ALTERNATE | ROUTE

CMS I-95 SB MM 94.4

Page 1: ACCIDENT I-295S | ROAD CLOSED | AT EXIT

Page 2: USE | ALTERNATE | ROUTE

#### CHANGEABLE MESSAGE SIGNS\*\*\*\*

PCMS; I-295 NB, 1.0 mi. prior to Exit 37 Page 1: ROAD | CLOSED | AHEAD

Page 2: FOLLOW | DETOUR

PCMS; I-295 NB, 2.0 mi. prior to Exit 34 Page 1: ACCIDENT | ROAD | CLOSED

Page 2: USE | ALT | ROUTE

CMS I-95 NB MM 46.1

Page 1: ACCIDENT I-295N | ROAD CLOSED | AT EXIT

Page 2: USE | ALTERNATE | ROUTE

CMS I-95 NB MM 41.9

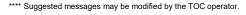
Page 1: ACCIDENT I-295N | ROAD CLOSED | AT EXIT

Page 2: USE | ALTERNATE | ROUTE









## **COORDINATING AGENCIES**

VDOT TOC – Richmond	Henrico County Police Division	
Virginia State Police – Division 1	Hanover Co. Communications Center	
City of Richmond Department of		
Emergency Communications		

Intersection	Operated By	Control Type*	Operation Type**
US 360 (Mechanicsville Turnpike) @ Elm Dr	VDOT	Remote	U
US 360 (Mechanicsville Turnpike) @ Neale Street	VDOT	Remote	С
US 360 (Mechanicsville Turnpike) @ Laburnum Ave	VDOT	Remote	С
Rte 197 (Laburnum Ave) @ Austin Ave	Henrico County	Remote	U
Rte 197 (Laburnum Ave) @ Richmond Henrico Turnpike	Henrico County	Remote	U
Rte 197 (Laburnum Ave) @ Pilots Ln	Henrico County	Remote	U
Rte 197 (Laburnum Ave) @ North Ave	Henrico County	Remote	U
Rte 197 (Laburnum Ave) @ Austin Ave	Henrico County	Remote	U
Rte 197 (Laburnum Ave) @ US 1/US 301 (Chamberlayne Ave)	City of Richmond	Remote	U
US 1/US 301 (Chamberlayne Ave) @ North Ave	City of Richmond	Remote	U
US 1/US 301 (Chamberlayne Ave) @ Westbrook Ave	City of Richmond	Remote	U
US 1/US 301 (Chamberlayne Ave) @ Azalea Ave	City of Richmond	Remote	U
US 301 (Chamberlayne Ave) @ Wilmer Ave	VDOT	On-Site	U
US 301 (Chamberlayne Ave) @ I-95 Off Ramp	VDOT	On-Site	U

<sup>\*</sup> Control Type: Remote or On-Site



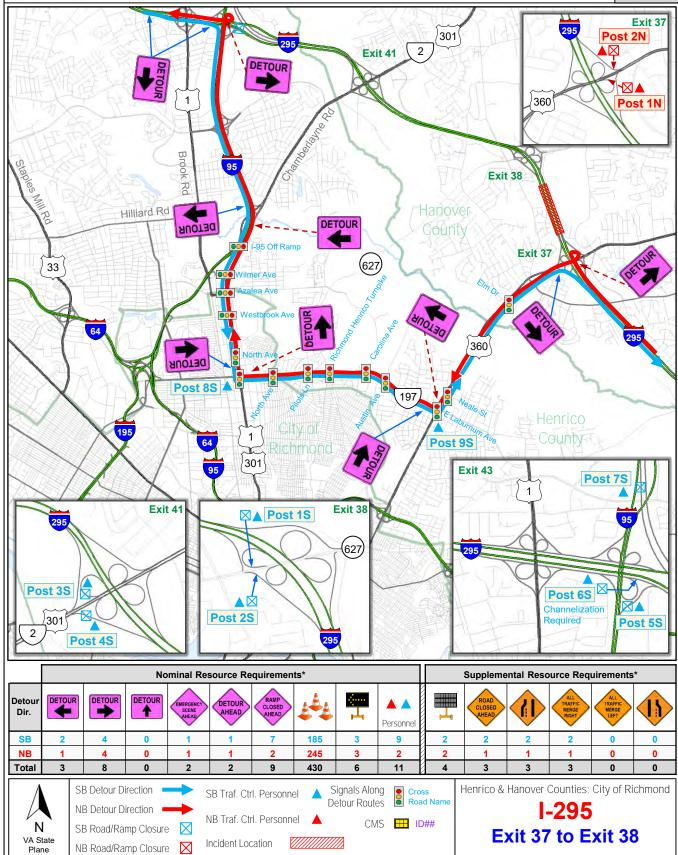






<sup>\*\*</sup> C = Coordinated; U = Uncoordinated; TBC = Time-Base Coordinated

Sheet 3 of 3









## **I-295 NORTHBOUND**

### TRAFFIC CONTROL POSTS

Posts 1S-5S - Close ramp indicated on map

Post 6S – Facilitate left-turn traffic from US 301 (Chamberlayne Ave) SB onto Rte 197 (Laburnum Ave) EB

Post 7S – Facilitate left-turn traffic from Rte 197 (Laburnum Ave) EB onto US 360 (Mechanicsville Turnpike) EB

### TRAFFIC CONTROL POSTS

Posts 1N-4N – Close ramp indicated on map

#### **DETOUR ROUTING INSTRUCTIONS**

- Take RIGHT exit for I-95 towards Richmond/Washington
- Continue along C/D lane for 0.8 mi.
- Take Exit 43B onto I-95 SB
- Continue along I-95 for 2.7 mi.
- Take Exit 82 onto US 301 (Chamberlayne Ave) SB
- Continue along US 301 (Chamberlayne Ave) for 2.3 mi.
- Turn LEFT onto Rte 197 (Laburnum Ave) EB
- Continue along Rte 197 (Laburnum Ave) for 3.0 mi.
- Turn LEFT onto US 360 (Mechanicsville Turnpike) EB
- Continue along US 360 (Mechanicsville Turnpike) for 2 6 mi.
- Take RIGHT exit for the I-295 SB access ramp

### **DETOUR ROUTING INSTRUCTIONS**

- Take Exit 37 B onto US 360 (Mechanicsville Turnpike) WB
- Continue along US 360 (Mechanicsville Turnpike) for 2.9 mi.
- Turn RIGHT onto Rte 197 (Laburnum Ave) WB
- Continue along Rte 197 (Laburnum Ave) for 3.0 mi.
- Turn RIGHT onto US 301 (Chamberlayne Ave) NB
- Continue along US 301 (Chamberlayne Ave) for 2.1 mi.
- Merge LEFT onto I-95 NB
- Continue along I-95 for 3.1 mi.
- Take Exit 84B for the I-295 NB access ramp

### **CHANGEABLE MESSAGE SIGNS\*\*\*\***

PCMS; I-295 SB, 1.0 mi. prior to Exit 43 D-C-B-A

Page 1: ROAD | CLOSED | AHEAD

Page 2: FOLLOW | DETOUR PCMS; I-295 SB, 2.0 mi. prior to Exit 45

Page 1: ACCIDENT | ROAD | CLOSED

Page 2: DETOUR | AHEAD CMS I-64 EB MM 172.9

Page 1: ACCIDENT I-295S | ROAD CLOSED | AT EXIT

43

Page 2: USE | ALTERNATE | ROUTE

CMS I-95 SB MM 88.4

Page 1: ACCIDENT I-295S | ROAD CLOSED | AT EXIT

43

Page 2: USE | ALTERNATE | ROUTE

CMS I-95 SB MM 94.4

Page 1: ACCIDENT I-295S | ROAD CLOSED | AT EXIT

43

Page 2: USE | ALTERNATE | ROUTE

#### CHANGEABLE MESSAGE SIGNS\*\*\*\*

PCMS; I-295 NB, 1.0 mi. prior to Exit 37 Page 1: ROAD | CLOSED | AHEAD

Page 2: FOLLOW | DETOUR

PCMS; I-295 NB, 2.0 mi. prior to Exit 34 Page 1: ACCIDENT | ROAD | CLOSED

Page 2: USE | ALT | ROUTE

CMS I-95 NB MM 46.1

Page 1: ACCIDENT I-295N | ROAD CLOSED | AT EXIT

37

Page 2: USE | ALTERNATE | ROUTE

CMS I-95 NB MM 41.9

Page 1: ACCIDENT I-295N | ROAD CLOSED | AT EXIT

37

Page 2: USE | ALTERNATE | ROUTE









### COORDINATING AGENCIES

VDOT TOC – Richmond	Henrico County Police Division	
Virginia State Police – Division 1	Hanover Co. Communications Center	
City of Richmond Department of		
Emergency Communications		

Intersection	Operated By	Control Type*	Operation Type**
US 360 (Mechanicsville Turnpike) @ Elm Dr	VDOT	Remote	U
US 360 (Mechanicsville Turnpike) @ Neale Street	VDOT	Remote	С
US 360 (Mechanicsville Turnpike) @ Laburnum Ave	VDOT	Remote	С
Rte 197 (Laburnum Ave) @ Austin Ave	Henrico County	Remote	U
Rte 197 (Laburnum Ave) @ Richmond Henrico Turnpike	Henrico County	Remote	U
Rte 197 (Laburnum Ave) @ Pilots Ln	Henrico County	Remote	U
Rte 197 (Laburnum Ave) @ North Ave	Henrico County	Remote	U
Rte 197 (Laburnum Ave) @ Austin Ave	Henrico County	Remote	U
Rte 197 (Laburnum Ave) @ US 1/US 301 (Chamberlayne Ave)	City of Richmond		
US 1/US 301 (Chamberlayne Ave) @ North Ave	City of Richmond		
US 1/US 301 (Chamberlayne Ave) @ Westbrook Ave	City of Richmond		
US 1/US 301 (Chamberlayne Ave) @ Azalea Ave	City of Richmond		
US 301 (Chamberlayne Ave) @ Wilmer Ave	VDOT	On-Site	U
US 301 (Chamberlayne Ave) @ I-95 Off Ramp	VDOT	On-Site	U

<sup>\*</sup> Control Type: Remote or On-Site









<sup>\*\*</sup> C = Coordinated; U = Uncoordinated; TBC = Time-Base Coordinated



245

430

Exit 38

N VA State

NB

Total

SB Detour Direction

NB Detour Direction

SB Road/Ramp Closure

0

SB Traf. Ctrl. Personnel

NB Traf. Ctrl. Personnel

Incident Location

9



CMS



**Ⅲ** ID##

11

Post 7S

Exit 43

Henrico & Hanover Counties; City of Richmond I-295

County

Post 5S

Exit 38 to Exit 41




Post 6S

Exit 41

301

Post 2N



NB Road/Ramp Closure







0

### TRAFFIC CONTROL POSTS

Post 1S-3S – Close ramp indicated on map Post 4S – Facilitate left-turn traffic from Rte 73 (E Parham

Rd) EB onto US 301 (Chamberlayne Rd) NB

### DETOUR ROUTING INSTRUCTIONS (I-295 SB to I-295 SB)\*\*\*

- Take RIGHT exit for I-95 towards Richmond/Washington
- Continue along C/D lane for 0.8 mi.
- Take Exit 43B onto I-95 SB
- Continue along I-95 SB for 1.3 mi.
- Take Exit 83A onto Rte 73 (E Parham Rd) EB
- Continue along Rte 73 (E Parham Rd) for 1.9 mi.
- Turn LEFT onto US 301 (Chamberlayne Rd) NB
- Continue along US 301 (Chamberlayne Rd) for 0.4
- Take RIGHT exit for I-295 SB off ramp

### DETOUR ROUTING INSTRUCTIONS (I-95 SB to I-295 SB)\*\*\*

- Take Exit 83A onto Rte 73 (E Parham Rd) EB
- Continue along Rte 73 (E Parham Rd) for 1.9 mi.
- Turn LEFT onto US 301 (Chamberlayne Rd) NB
- Continue along Chamberlayne Rd for 0.4 mi.
- Take RIGHT exit for I-295 SB off ramp

#### \*\*\*DETOURS OCCUR SIMULTANEOUSLY

#### CHANGEABLE MESSAGE SIGNS\*\*\*\*

PCMS; I-295 SB, 1.0 mi. prior to Exit 43 D-C-B-A

Page 1: ROAD | CLOSED | AHEAD

Page 2: FOLLOW | DETOUR

PCMS; I-295 SB, 2.0 mi. prior to Exit 45 Page 1: ACCIDENT | ROAD | CLOSED

Page 2: DETOUR | AHEAD

CMS I-64 EB MM 172.9

Page 1: ACCIDENT I-295S | ROAD CLOSED | AT EXIT

43

Page 2: USE | ALTERNATE | ROUTE

CMS I-95 SB MM 88.4

Page 1: ACCIDENT I-295S | ROAD CLOSED | AT EXIT

43

Page 2: USE | ALTERNATE | ROUTE

CMS I-95 SB MM 94.4

Page 1: ACCIDENT I-295S | ROAD CLOSED | AT EXIT

43

Page 2: USE | ALTERNATE | ROUTE

### **I-295 NORTHBOUND**

TRAFFIC CONTROL POSTS

Post 1N – Close ramp indicated on map

Post 2N - Close ramp indicated on map

### DETOUR ROUTING INSTRUCTIONS (I-295 NB to I-295 NB)\*\*\*

- Take Exit 41B onto US 301 (Chamberlayne Rd) SB
- Continue along US 301 (Chamberlayne Rd) for 0.7
- Turn RIGHT onto Rte 73 (Parham Rd) WB
- Continue along Rte 73 (Parham Rd ) for 1.6 mi.
- Take RIGHT exit onto I-95 NB
- Continue along I-95 for 1.3 mi.
- Take Exit 84B for the I-295 NB access ramp

### DETOUR ROUTING INSTRUCTIONS (I-295 NB to I-95 SB)\*\*\*

- Take Exit 41B onto US 301 (Chamberlayne Rd) SB
- Continue along US 301 (Chamberlayne Rd) for 0.7 mi.
- Turn RIGHT onto Rte 73 (Parham Rd) WB
- Continue along Rte 73 ( Parham Rd) for 1.9 mi.
- Take RIGHT exit onto I-95 SB

#### \*\*\*DETOURS OCCUR SIMULTANEOUSLY

#### CHANGEABLE MESSAGE SIGNS\*\*\*\*

PCMS; I-295 NB, 1.0 mi. prior to Exit 41

Page 1: ROAD | CLOSED | AHEAD

Page 2: FOLLOW | DETOUR

PCMS; I-295 NB, 1.0 mi. prior to Exit 37

Page 1: ACCIDENT | ROAD | CLOSED

Page 2: USE | ALT | ROUTE

CMS I-95 NB MM 46.1

Page 1: ACCIDENT I-295N | ROAD CLOSED | AT EXIT

4

Page 2: USE | ALTERNATE | ROUTE

CMS I-95 NB MM 41.9

Page 1: ACCIDENT I-295N | ROAD CLOSED | AT EXIT


41

Page 2: USE | ALTERNATE | ROUTE









Sheet 2 of 3

## **COORDINATING AGENCIES**

VDOT TOC – Richmond	Henrico County Police Division	
Virginia State Police – Division 1	Hanover Co. Communications Center	

Intersection	Operated By	Control Type*	Operation Type**
US 301 (Chamberlayne Rd) @ Rte 73 (E Parham Rd)	Henrico County	Remote	U
Rte 73 (E Parham Rd) @ Park Central Dr	Henrico County	Remote	U

<sup>\*</sup> Control Type: Remote or On-Site










<sup>\*\*</sup> C = Coordinated; U = Uncoordinated; TBC = Time-Base Coordinated









### TRAFFIC CONTROL POSTS

Posts 1S-5S – Close ramp indicated on map

Post 6S - Facilitate left-turn traffic from Spring Hill Rd WB onto US 1 (Brook Rd) SB

Post 7S - Facilitate left-turn traffic from Brook Rd SB onto Rte 73 (Parham Rd) EB

Post 8S - Facilitate left-turn traffic from Parham Rd EB onto US 301/Rte 2 (Chamberlayne Rd) NB

### **I-295 NORTHBOUND**

TRAFFIC CONTROL POSTS

Post 1N - Close ramp indicated on map Post 2N - Close ramp indicated on map

Post 3N - Close ramp indicated on map

Post 4N - Close ramp indicated on map

### DETOUR ROUTING INSTRUCTIONS (I-295 SB to I-295 SB)\*\*\*

- Take RIGHT exit for I-95 towards Richmond/Washington
- Take Exit 43D onto US 1 (Brook Rd) SB
- Continue along US 1 (Brook Rd) for 1.4 mi.
- Turn RIGHT onto Rte 73 (E Parham Rd) EB
- Continue along Rte 73 (E Parham Rd) for 2.3 mi.
- Turn LEFT onto US 301 (Chamberlayne Rd) NB
- Continue along Chamberlayne Rd for 0.4 mi.
- Take RIGHT exit for I-295 SB off ramp

#### DETOUR ROUTING INSTRUCTIONS (I-95 SB to I-95 SB)\*\*\*

- Take Exit 86B onto Sliding Hill Rd
- Continue along Sliding Hill Rd for 0.5 mi.
- Turn LEFT onto US 1 (Brook Rd) SB
- Continue along US1 (Brook Rd) for 3.6 mi.
- Turn LEFT onto Rte 73 (Parham Rd) EB
- Continue along Rte 73 (Parham Rd) for 0.3 mi.
- Take RIGHT exit onto I-95 SB access ramp

#### DETOUR ROUTING INSTRUCTIONS (I-95 SB to I-295 NB)\*\*\*

- Take Exit 86B onto Sliding Hill Rd
- Continue along Sliding Hill Rd for 0.5 mi.
- Turn LEFT onto US 1 (Brook Rd) SB
- Continue along US 1 (Brook Rd) for 1.7 mi.
- Take RIGHT exit onto I-295 NB

#### DETOUR ROUTING INSTRUCTIONS (I-95 SB to I-295 SB)\*\*\*

- Take Exit 86B onto Sliding Hill Rd
- Continue along Sliding Hill Rd for 0.5 mi.
- Turn LEFT onto US 1 (Brook Rd) SB
- Continue along US 1 (Brook Rd) for 3.6 mi.
- Turn LEFT onto Rte 73 (E Parham Rd) EB
- Continue along Rte 73 (E Parham Rd) for 2.3 mi.
- Turn LEFT onto US 301 (Chamberlayne Rd) NB
- Continue along Chamberlayne Rd for 0.4 mi.
- Take RIGHT exit for I-295 SB off ramp

\*\*\*DETOURS OCCUR SIMULTANEOUSLY

## DETOUR ROUTING INSTRUCTIONS (I-295 NB to I-295 NB)\*\*\*

- Take Exit 41B onto US 301 (Chamberlayne Rd) SB
- Continue along Chamberlayne Rd for 0.7 mi.
- Turn RIGHT onto Rte 73 (Parham Rd) WB
- Continue along Rte 73 (Parham Rd ) for 2.3 mi.
- Take RIGHT exit onto US 1 (Brook Rd) NB
- Continue along US 1 (Brook Rd) for 1.7 mi.
- Take RIGHT exit onto I-295 NB access ramp towards Charlottesville

### DETOUR ROUTING INSTRUCTIONS (I-95 NB to I-95 NB)\*\*\*

- Take RIGHT exit onto Rte 73 (Parham Rd) WB
- Continue along Rte 73 (Parham Rd) for 0.5 mi.
- Turn RIGHT onto US 1 (Brook Rd) NB
- Continue along US 1 (Brook Rd) for 3.6 mi.
- · Turn RIGHT onto Sliding Hill Rd
- · Continue along Sliding Hill Rd for 0.6 mi.
- Take RIGHT exit onto I-95 NB access ramp

## DETOUR ROUTING INSTRUCTIONS (I-95 NB to I-295 NB)\*\*\*

- Take RIGHT exit onto Rte 73 (Parham Rd) WB
- Continue along Rte 73 (Parham Rd) for 0.5 mi.
- Turn RIGHT onto US 1 (Brook Rd) NB
- Continue along US1 (Brook Rd) for 1.7 mi.
- Take RIGHT exit onto I-295 NB access ramp

\*\*\*DETOURS OCCUR SIMULTANEOUSLY









Sheet 2 of 4

## I-295 SOUTHBOUND

### **I-295 NORTHBOUND**

#### DETOUR ROUTING INSTRUCTIONS (I-95 NB to I-295 SB)\*\*\*

- Take Exit 83A onto Rte 73 (E Parham Rd)
- Continue along Rte 73 (E Parham Rd) for 1.7 mi.
- Turn LEFT onto US 301 (Chamberlayne Rd) NB
- Continue along Chamberlayne Rd for 0.4 mi.
- Take RIGHT exit for I-295 SB off ramp

#### \*\*\*DETOURS OCCUR SIMULTANEOUSLY

#### CHANGEABLE MESSAGE SIGNS\*\*\*\*

PCMS; I-295 SB, 1.0 mi. prior to Exit 43 D-C-B-A

Page 1: ROAD | CLOSED | AHEAD Page 2: FOLLOW | DETOUR

PCMS; I-295 SB, 2.0 mi. prior to Exit 45 Page 1: ACCIDENT | ROAD | CLOSED

Page 2: DETOUR | AHEAD CMS I-64 EB MM 172.9

Page 1: ACCIDENT I-295S | ROAD CLOSED | AT EXIT

43

Page 2: USE | ALTERNATE | ROUTE

PCMS; US 1 SB near Jeb Stuart Parkway (north side)

Page 1: RAMP TO | I-295 S | CLOSED Page 2: DETOUR | USE | US 1 S

CMS I-95 SB MM 88.4

Page 1: ACCIDENT | ROAD CLOSED | AT EXIT 86

Page 2: FOLLOW | DETOUR

CMS I-95 SB MM 94.4

Page 1: ACCIDENT | ROAD CLOSED | AT EXIT 86

Page 2: USE | ALTERNATE | ROUTE

### CHANGEABLE MESSAGE SIGNS\*\*\*\*

PCMS; I-295 NB, 1.0 mi. prior to Exit 41

Page 1: ROAD | CLOSED | AHEAD

Page 2: FOLLOW | DETOUR

PCMS; I-295 NB, 1.0 mi. prior to Exit 37 Page 1: ACCIDENT | ROAD | CLOSED

Page 2: USE | ALT | ROUTE

PCMS; I-95 NB, 1.0 mi. prior to Exit 83

Page 1: ACCIDENT | ROAD | CLOSED

Page 2: FOLLOW | DETOUR

PCMS; I-95 NB, 1.0 mi. prior to Exit 81

Page 1: ACCIDENT | ROAD | CLOSED

Page 2: DETOUR | AHEAD

CMS I-95 NB MM 66.1

Page 1: ACCIDENT | ROAD CLOSED | AT EXIT 83

Page 2: USE | ALTERNATE | ROUTE

PCMS; I-195 NB at MM 3.8

Page 1: ACCIDENT | I-95 N | CLOSED

Page 2: USE | ALT | ROUTE

CMS I-95 NB MM 46.1; CMS I-95 NB MM 41.9

Page 1: ACCIDENT | I-95 & I-295 | JCT CLOSED

Page 2: USE | ALTERNATE | ROUTE

PCMS; I-64 EB, at Exit 186

Page 1: ACCIDENT | I-95 N | CLOSED

Page 2: USE | ALT | ROUTE

CMS I-64 EB MM 182.0

Page 1: ACCIDENT I-95 N | ROAD CLOSED | AT EXIT

83

Page 2: USE | ALTERNATE | ROUTE

### **COORDINATING AGENCIES**


VDOT TOC – Richmond	Henrico County Police Division	
Virginia State Police – Division 1	Hanover Co. Communications Center	











Intersection	Operated By	Control Type*	Operation Type**
US 301 (Chamberlayne Rd) @ Rte 73 (E Parham Rd)	Henrico County	Remote	U
Rte 73 (E Parham Rd) @ Park Central Dr	Henrico County	Remote	U
Rte 73 (E Parham Rd) @ US 1 (Brook Rd)	VDOT	Remote	С
US 1 (Brook Rd) @ Athens Ave	VDOT	Remote	С
US 1 (Brook Rd) @ Mountain Rd	VDOT	Remote	С
US 1 (Brook Rd) @ Connecticut Ave	VDOT	Remote	С
US 1 (Brook Rd) @ Virginia Center Pkwy	VDOT	Remote	С
US 1 (Brook Rd) @ Technology Park Dr	VDOT	Remote	С
US 1 (Brook Rd) @ Jeb Stuart Pkwy	VDOT	Remote	С
US 1 (Brook Rd) @ Virginia Center Marketplace	VDOT	Remote	С
US 1 (Brook Rd) @ Magnolia Ridge	VDOT	Remote	С
US 1 (Brook Rd) @ Kings Acres Rd	VDOT	Remote	С
US 1 (Brook Rd) @ Sliding Hill Rd	VDOT	Remote	С
Sliding Hill Rd @ Lakeridge Pkwy	VDOT	Remote	С

<sup>\*</sup> Control Type: Remote or On-Site

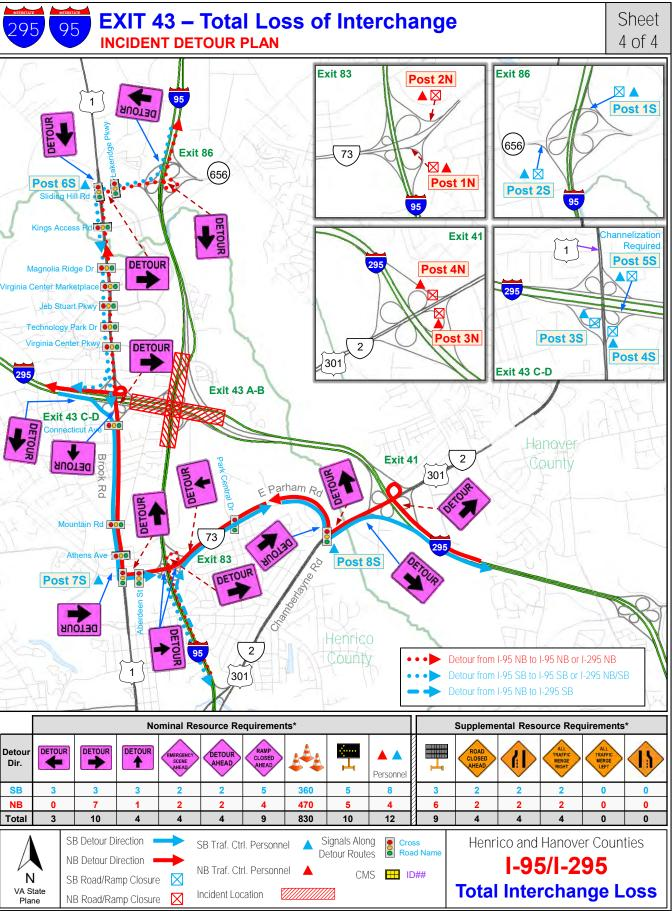








<sup>\*\*</sup> C = Coordinated; U = Uncoordinated; TBC = Time-Base Coordinated









## TRAFFIC CONTROL POSTS

Posts 1S-3S – Close ramp indicated on map Post 4S – Facilitate left-turn traffic from Rte 73 (Parham Rd) WB onto US 1 (Brook Rd) NB

### **DETOUR ROUTING INSTRUCTIONS**

- Take RIGHT exit towards Richmond/Washington
- Continue along access lane for 0.2 miles
- Take RIGHT exit onto US 1 (Brook Rd) SB
- Continue along US 1 (Brook Rd) for 1.4 mi.
- Turn LEFT onto Rte 73 (Parham Rd) EB
- Continue along Rte 73 (Parham Rd) for 0.4 mi.
- Take RIGHT exit for the I-95 NB access ramp
- Continue along I-95 NB for 1.3 mi.
- Take RIGHT exit for the I-295 SB access ramp

### **I-295 NORTHBOUND**

#### TRAFFIC CONTROL POSTS

Posts 1N-3N – Close ramp indicated on map

### DETOUR ROUTING INSTRUCTIONS (I-295 NB to I-295 NB)\*\*\*

- Keep RIGHT towards Richmond/Charlottesville
- Turn RIGHT onto Exit 43 B-C-D access lane
- Take Exit 43B for I-95 SB access ramp
- Continue along I-95 SB for 1.4 mi.
- Take Exit 83B onto Rte 73 (Parham Rd) WB
- Continue along Rte 73 (Parham Rd) for 0.2 mi.
- Turn RIGHT onto US 1 (Brook Rd)
- Continue along US 1 (Brook Rd) for 1.7 mi.
- Take RIGHT exit for the I-295 NB access ramp

### DETOUR ROUTING INSTRUCTIONS (I-95 SB to I-295 NB)\*\*\*

- Take Exit 83B onto Rte 73 (Parham Rd) WB
- Continue along Rte 73 (Parham Rd) for 0.2 mi.
- Turn RIGHT onto US 1 (Brook Rd)
- Continue along US 1 (Brook Rd) for 1.7 mi.
- Take RIGHT exit for the I-295 NB access ramp

### DETOUR ROUTING INSTRUCTIONS (I-95 NB to I-295 NB)\*\*\*

- Take Exit 83B onto Rte 73 (Parham Rd) WB
- Continue along Rte 73 (Parham Rd) for 0.5 mi.
- Turn RIGHT onto US 1 (Brook Rd)
- Continue along US 1 (Brook Rd) for 1.7 mi.
- Take RIGHT exit for the I-295 NB access ramp

#### \*\*\*DETOURS OCCUR SIMULTANEOUSLY

## CHANGEABLE MESSAGE SIGNS\*\*\*\*

PCMS; I-295 NB, 1.0 mi. prior to Exit 43 B-C-D

Page 1: ROAD | CLOSED | AHEAD

Page 2: FOLLOW | DETOUR

PCMS; I-295 NB, 1.0 mi. prior to Exit 41

Page 1: ACCIDENT | ROAD | CLOSED

Page 2: DETOUR | AHEAD

PCMS; I-95 NB, 1.0 mi. prior to Exit 83

Page 1: ACCIDENT | I-295N | CLOSED

Page 2: DETOUR | USE | EX 83B

CMS I-95 NB MM 46.1; CMS I-95 NB MM 41.9

Page 1: ACCIDENT I-295N | RAMP CLOSED | AT EXIT

Page 2: USE | ALTERNATE | ROUTE

#### CHANGEABLE MESSAGE SIGNS\*\*\*\*

PCMS; I-295 SB, 1.0 mi. prior to Exit 43 D-C-B-A

Page 1: ROAD | CLOSED | AHEAD

Page 2: FOLLOW | DETOUR

PCMS; I-295 SB, 2.0 mi. prior to Exit 45

Page 1: ACCIDENT | ROAD | CLOSED

Page 2: DETOUR | AHEAD

CMS I-64 EB MM 172.9

Page 1: ACCIDENT I-295S | ROAD CLOSED | AT EXIT

Page 2: USE | ALTERNATE | ROUTE

PCMS; US 1 SB near Jeb Stuart Parkway (north side)

Page 1: RAMP TO | I-295 S | CLOSED Page 2: DETOUR | USE | US 1 S

CMS I-95 SB MM 88.4, CMS I-95 SB MM 94.4

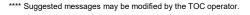
Page 1: ACCIDENT | I-295 NORTH | EXIT 84B CLOSED

Page 2: DETOUR | USE EXIT 86B | TO US 1









Sheet 2 of 3

### **COORDINATING AGENCIES**

VDOT TOC – Richmond	
Virginia State Police – Division 1	
Henrico County Police Division	

Intersection	Operated By	Control Type*	Operation Type**
US 1 (Brook Rd) @ Rte 73 (E Parham Rd)	VDOT	Remote	С
US 1 (Brook Rd) @ Athens Ave	VDOT	Remote	С
US 1 (Brook Rd) @ Mountain Rd	VDOT	Remote	С
US 1 (Brook Rd) @ Connecticut Ave	VDOT	Remote	С

<sup>\*</sup> Control Type: Remote or On-Site









<sup>\*\*</sup> C = Coordinated; U = Uncoordinated; TBC = Time-Base Coordinated

CMS

**Ⅲ** ID##



Ν

VA State

Plane

SB Road/Ramp Closure

NB Road/Ramp Closure

NB Traf. Ctrl. Personnel

Incident Location









Exit 43 A-B & Exit 43 C-D

### **I-295 NORTHBOUND**

#### TRAFFIC CONTROL POSTS

## Poets 19-19 — Close ramp indicated on man

Posts 1S-4S – Close ramp indicated on map Post 5S – Facilitate left-turn traffic from US 33 (Staples Mill Rd) SB onto Rte 73 (E Parham Rd) EB

#### **DETOUR ROUTING INSTRUCTIONS**

- Take Exit 49B towards US 33 (Staples Mill Rd) EB
- Turn RIGHT onto US 33 (Staples Mill Rd) EB
- Continue along US 33 (Staples Mill Rd) for 3.6 mi.
- Turn LEFT onto Rte 73 (Parham Rd) EB
- Continue along Rte 73 (Parham Rd) for 3.4 mi.
- Take RIGHT exit for the I-95 access ramp
- Continue along I-95 NB for 1.2 mi.
- Take RIGHT exit for I-295 SB access ramp

#### CHANGEABLE MESSAGE SIGNS\*\*\*\*

PCMS; I-295 SB, 1.0 mi. prior to Exit 49 Page 1: ROAD | CLOSED | AHEAD Page 2: FOLLOW | DETOUR

PCMS; I-64 EB, 1.5 mi. prior to Exit 177 Page 1: ACCIDENT | I-295 | CLOSED

Page 2: USE | ALT | ROUTE

CMS I-64 EB MM 172.9

Page 1: ACCIDENT I-295 | ROAD CLOSED | AT EXIT 49

Page 2: USE | ALTERNATE | ROUTE CMS I-95 SB MM 88.4, CMS I-95 SB MM 94.4

Page 1: ACCIDENT | I-295 NORTH | EXIT 84B CLOSED

Page 2: DETOUR | USE | EXIT 83B

#### TRAFFIC CONTROL POSTS

Posts 1N-5N – Close ramp indicated on map

#### **DETOUR ROUTING INSTRUCTIONS**

- Keep RIGHT towards Richmond/Charlottesville
- Turn RIGHT onto Exit 43 B-C-D access lane
- Take Exit 43B for I-95 SB access ramp
- Continue along I-95 for 1.4 mi.
- Take Exit 83B onto Rte 73 (Parham Rd) WB
- Continue along Rte 73 (Parham Rd) for 3.2 mi.
- Turn RIGHT onto US 33 (Staples Mill Rd) WB
- Continue along (Staples Mill Rd) for 3.8 mi.
- Take RIGHT exit for the I-295 NB access ramp

#### CHANGEABLE MESSAGE SIGNS\*\*\*\*

PCMS; I-295 NB, 1.0 mi. prior to Exit 43 B-C-D

Page 1: ROAD | CLOSED | AHEAD

Page 2: FOLLOW | DETOUR

PCMS; I-295 NB, 1.0 mi. prior to Exit 41 Page 1: ACCIDENT | ROAD | CLOSED

Page 2: DETOUR | AHEAD

CMS I-95 NB MM 46.1; CMS I-95 NB MM 41.9

Page 1: ACCIDENT I-295N | RAMP CLOSED | AT EXIT

43

Page 2: USE | ALTERNATE | ROUTE

### COORDINATING AGENCIES

VDOT TOC – Richmond	
Virginia State Police – Division 1	
Henrico County Police Division	









Intersection	Operated By	Control Type*	Operation Type**
Rte 73 (Parham Rd) @ Aberdeen	VDOT	Remote	С
US 1 (Brook Rd) @ Rte 73 (Parham Rd)	VDOT	Remote	С
Rte 73 (Parham Rd) @ Villa Park Dr	Henrico County	Remote	U
Rte 73 (Parham Rd) @ Sanctuary Dr	Henrico County	Remote	U
Rte 73 (Parham Rd) @ Opportunity Way	Henrico County	Remote	U
Rte 73 (Parham Rd) @ Lydell Dr	Henrico County	Remote	U
Rte 73 (Parham Rd) @ Woodman Rd	Henrico County	Remote	U
Rte 73 (Parham Rd) @ Ackley Ave	Henrico County	Remote	U
Rte 73 (Parham Rd) @ US 33 (Staples Mill Rd)	VDOT	Remote	С
US 33 (Staples Mill Rd) @ Lucas Rd	VDOT	Remote	С
US 33 (Staples Mill Rd) @ Staples Mill Square (Plaza)	VDOT	Remote	С
US 33 (Staples Mill Rd) @ Hungary Spring Rd	VDOT	Remote	С
US 33 (Staples Mill Rd) @ Hungary Rd	VDOT	Remote	С
US 33 (Staples Mill Rd) @ Waren Rd	VDOT	Remote	С
US 33 (Staples Mill Rd) @ Crossridge Glen way	VDOT	Remote	С
US 33 (Staples Mill Rd) @ Meadow Pond Ln	VDOT	Remote	С
US 33 (Staples Mill Rd) @ Mountain Rd	VDOT	Remote	С

<sup>\*</sup> Control Type: Remote or On-Site



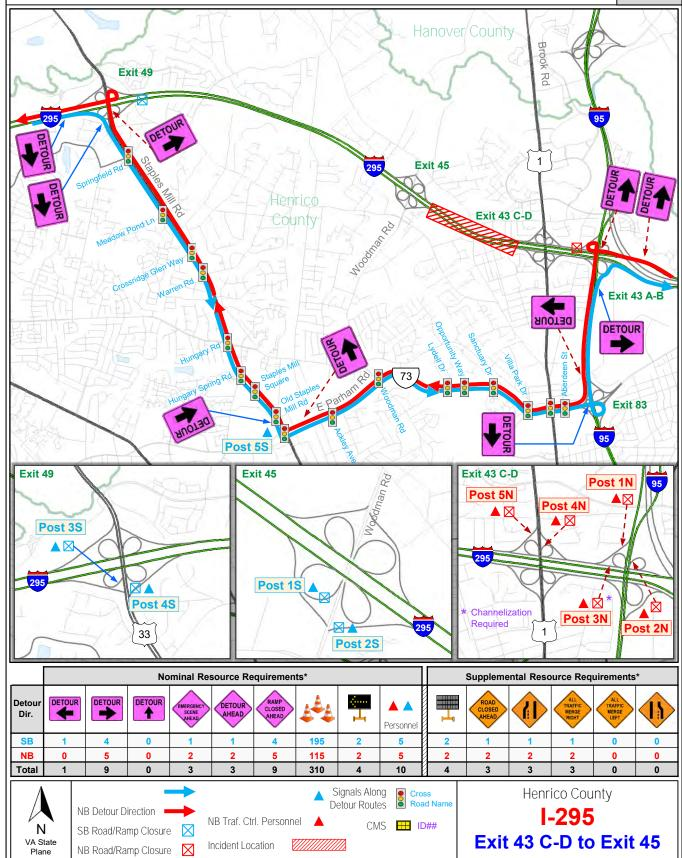






<sup>\*\*</sup> C = Coordinated; U = Uncoordinated; TBC = Time-Base Coordinated

Sheet 3 of 3









## **I-295 NORTHBOUND**

### TRAFFIC CONTROL POSTS

### TRAFFIC CONTROL POSTS

Posts 1S-4S - Close ramp indicated on map Post 5S - Facilitate left-turn traffic from US 33 (Staples Mill Rd) SB onto Rte 73 (E Parham Rd) EB

Posts 1N-7N – Close ramp indicated on map

#### **DETOUR ROUTING INSTRUCTIONS**

#### **DETOUR ROUTING INSTRUCTIONS**

- Take Exit 49B towards US 33 (Staples Mill Rd) EB
- Keep RIGHT towards Richmond/Charlottesville
- Turn RIGHT onto US 33 (Staples Mill Rd) EB
- Turn RIGHT onto Exit 43 B-C-D access lane Take Exit 43B for I-95 SB access ramp
- Continue along US 33 (Staples Mill Rd) for 3.6 mi.
- Continue along I-95 for 1.4 mi.
- Continue along Rte 73 (Parham Rd) for 3.4 mi.
- Take Exit 83B onto Rte 73 (Parham Rd) WB
- Take RIGHT exit for the I-95 access ramp

• Turn LEFT onto Rte 73 (Parham Rd) EB

• Continue along Rte 73 (Parham Rd) for 3.2 mi.

• Continue along I-95 for 1.2 mi.

- Turn RIGHT onto US 33 (Staples Mill Rd) WB
- Take RIGHT exit for I-295 SB access ramp
- Continue along (Staples Mill Rd) for 3.8 mi. Take RIGHT exit for the I-295 NB access ramp

#### CHANGEABLE MESSAGE SIGNS\*\*\*\*

### CHANGEABLE MESSAGE SIGNS\*\*\*\*

PCMS; I-295 SB, 1.0 mi. prior to Exit 49 Page 1: ROAD | CLOSED | AHEAD Page 2: FOLLOW | DETOUR

PCMS; I-295 NB, 1.0 mi. prior to Exit 43 B-C-D

PCMS; I-64 EB, 1.5 mi. prior to Exit 177 Page 1: ACCIDENT | I-295 | CLOSED Page 1: ROAD | CLOSED | AHEAD Page 2: FOLLOW | DETOUR

Page 2: USE | ALT | ROUTE

PCMS; I-295 NB, 1.0 mi. prior to Exit 41 Page 1: ACCIDENT | ROAD | CLOSED

CMS I-64 EB MM 172.9

Page 2: DETOUR | AHEAD

43

Page 1: ACCIDENT I-295 | ROAD CLOSED | AT EXIT 49

Page 1: ACCIDENT | I-295 NORTH | EXIT 84B CLOSED

CMS I-95 NB MM 46.1; CMS I-95 NB MM 41.9

Page 2: USE | ALTERNATE | ROUTE

Page 1: ACCIDENT I-295N | RAMP CLOSED | AT EXIT

CMS I-95 SB MM 88.4, CMS I-95 SB MM 94.4

Page 2: USE | ALTERNATE | ROUTE

Page 2: DETOUR | USE | EXIT 83B

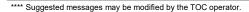
#### COORDINATING AGENCIES

VDOT TOC – Richmond	
Virginia State Police – Division 1	
Henrico County Police Division	











Intersection	Operated By	Control Type*	Operation Type**
Rte 73 (Parham Rd) @ Aberdeen	VDOT	Remote	С
US 1 (Brook Rd) @ Rte 73 (Parham Rd)	VDOT	Remote	С
Rte 73 (Parham Rd) @ Villa Park Dr	Henrico County	Remote	U
Rte 73 (Parham Rd) @ Sanctuary Dr	Henrico County	Remote	U
Rte 73 (Parham Rd) @ Opportunity Way	Henrico County	Remote	U
Rte 73 (Parham Rd) @ Lydell Dr	Henrico County	Remote	U
Rte 73 (Parham Rd) @ Woodman Rd	Henrico County	Remote	U
Rte 73 (Parham Rd) @ Ackley Ave	Henrico County	Remote	U
Rte 73 (Parham Rd) @ US 33 (Staples Mill Rd)	VDOT	Remote	С
US 33 (Staples Mill Rd) @ Lucas Rd	VDOT	Remote	С
US 33 (Staples Mill Rd) @ Staples Mill Square (Plaza)	VDOT	Remote	С
US 33 (Staples Mill Rd) @ Hungary Spring Rd	VDOT	Remote	С
US 33 (Staples Mill Rd) @ Hungary Rd	VDOT	Remote	С
US 33 (Staples Mill Rd) @ Waren Rd	VDOT	Remote	С
US 33 (Staples Mill Rd) @ Crossridge Glen way	VDOT	Remote	С
US 33 (Staples Mill Rd) @ Meadow Pond Ln	VDOT	Remote	С

<sup>\*</sup> Control Type: Remote or On-Site



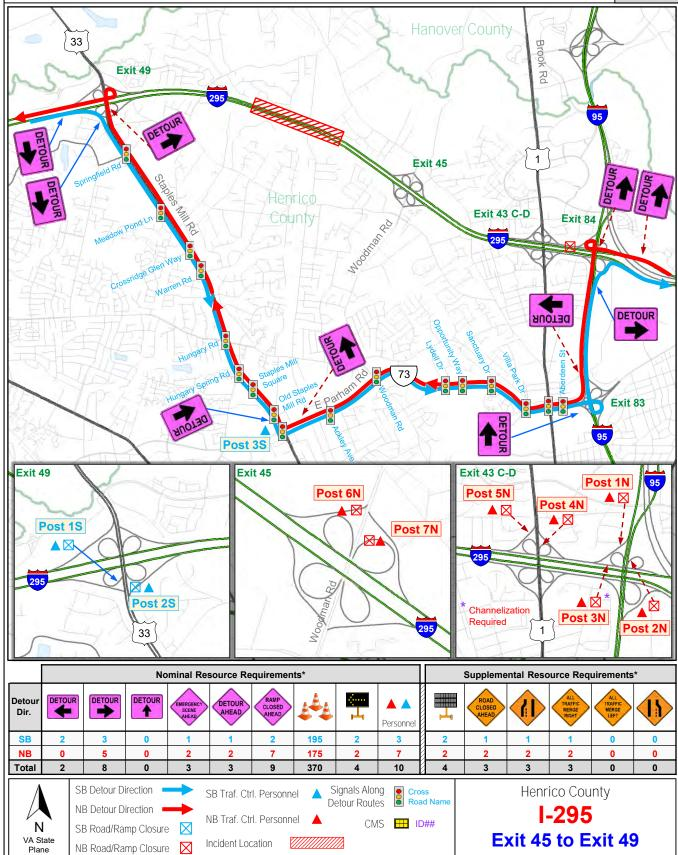






<sup>\*\*</sup> C = Coordinated; U = Uncoordinated; TBC = Time-Base Coordinated

Sheet 3 of 3









# TRAFFIC CONTROL POSTS

Posts 1S-3S – Close ramp indicated on map

Post 4S – Facilitate left-turn traffic from I-64 ramp onto Rte 73 (Parham Rd) EB

Post 5S – Facilitate left-turn traffic from Rte 73 (E Parham Rd) EB onto US 33 (Staples Mill Rd) NB

#### **DETOUR ROUTING INSTRUCTIONS**

- Take Exit 181 onto access ramp
- Turn LEFT onto Rte 73 (Parham Rd) EB
- Continue along Parham Rd for 2.8 mi.
- Turn LEFT onto US 33 (Staples Mill Rd) WB
- Continue along US 33 (Staples Mill Rd) for 3.6 mi.
- Take RIGHT exit for the I-295 access ramp

### **CHANGEABLE MESSAGE SIGNS\*\*\*\***

PCMS; I-64 EB, 1.0 mi. prior to Exit 177 Page 1: ACCIDENT | I-295 | CLOSED

Page 2: FOLLOW | DETOUR

CMS I-64 EB MM 172.9

Page 1: ACCIDENT I-295 | RAMP CLOSED | AT EXIT

177

Page 2: USE | ALTERNATE | ROUTE

CMS I-95 SB MM 88.4, CMS I-95 SB MM 94.4

Page 1: ACCIDENT I-295N | NO ACCESS | TO I-64 W

Page 2: USE | ALTERNATE | ROUTE

### TRAFFIC CONTROL POSTS

**I-295 NORTHBOUND** 

Post 1N – Close ramp indicated on map

Post 2N - Close ramp indicated on map

#### DETOUR ROUTING INSTRUCTIONS

- Take Exit 49B onto US 33 (Staples Mill Rd) EB
- Continue along US 33 (Staples Mill Rd) for 2.6 mi.
- Turn RIGHT onto Rte 73 (Parham Rd) WB
- Continue along Rte 73 (Parham Rd) for 3.8 mi.
- Take Exit 53A onto I-64 WB

### CHANGEABLE MESSAGE SIGNS\*\*\*\*

PCMS; I-295 NB, 1.0 mi. prior to Exit 49

Page 1: ROAD | CLOSED | AHEAD

Page 2: FOLLOW | DETOUR

PCMS; I-295 NB, 0.5 mi. prior to Exit 45

Page 1: ACCIDENT | ROAD | CLOSED

Page 2: DETOUR | AHEAD

PCMS; I-295 NB, 1.0 mi. prior to Exit 41

Page 1: ACCIDENT | ROAD | CLOSED

Page 2: TO I-64 W | USE | I-95 S

### **COORDINATING AGENCIES**

VDOT TOC – Richmond	
Virginia State Police – Division 1	
Henrico County Police Division	









Intersection	Operated By	Control Type*	Operation Type**
Rte 73 (Parham Rd) @ Mayland Dr	Henrico County	Remote	U
Rte 73 (Parham Rd) @ Skipwith Rd	Henrico County	Remote	U
Rte 73 (Parham Rd) @ US 250 (W Broad St)	VDOT	Remote	С
Rte 73 (Parham Rd) @ Shrader Rd	Henrico County	Remote	U
Rte 73 (Parham Rd) @ Hungary Spring Rd	Henrico County	Remote	U
Rte 73 (Parham Rd) @ Prince Henry Dr	Henrico County	Remote	U
Rte 73 (Parham Rd) @ US 33 (Staples Mill Rd)	VDOT	Remote	С
US 33 (Staples Mill Rd) @ Lucas Rd	VDOT	Remote	С
US 33 (Staples Mill Rd) @ Staples Mill Square	VDOT	Remote	С
US 33 (Staples Mill Rd) @ Hungary Spring Rd	VDOT	Remote	С
US 33 (Staples Mill Rd) @ Hungary Rd	VDOT	Remote	С
US 33 (Staples Mill Rd) @ Warren Rd	VDOT	Remote	С
US 33 (Staples Mill Rd) @ Crossridge Glen way	VDOT	Remote	С
US 33 (Staples Mill Rd) @ Meadow Pond Ln	VDOT	Remote	С
US 33 (Staples Mill Rd) @ Springfield Rd	VDOT	Remote	С

<sup>\*</sup> Control Type: Remote or On-Site



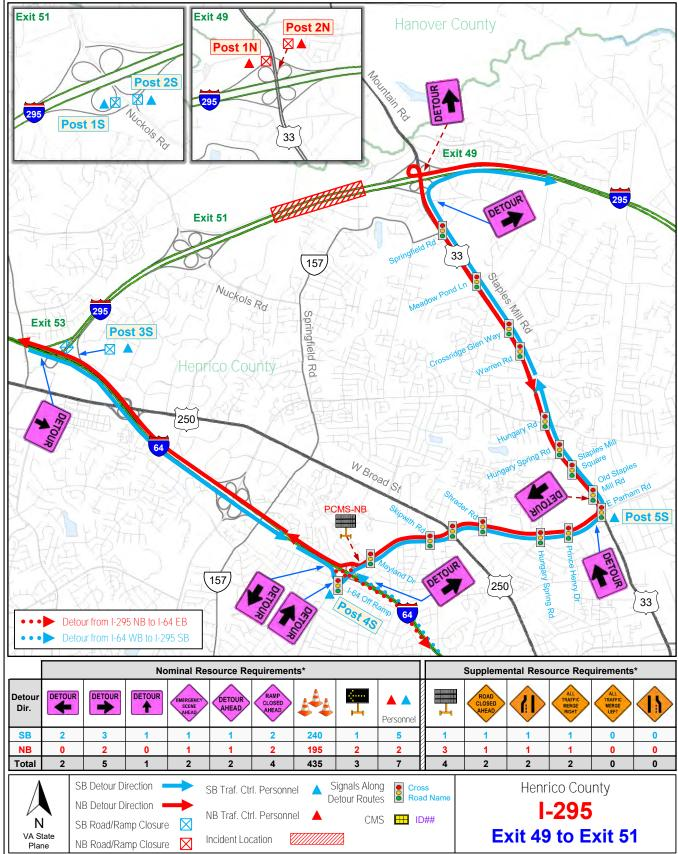






<sup>\*\*</sup> C = Coordinated; U = Uncoordinated; TBC = Time-Base Coordinated

Sheet 3 of 3









# **I-295 SOUTHBOUND**

TRAFFIC CONTROL POSTS

### Doct 10. Class warms in disasted on warm

Post 1S – Close ramp indicated on map

Post 2S – Facilitate left-turn traffic from US 250 (W Broad St) EB onto Cox Rd NB

Post 3S – Facilitate left-turn traffic from Cox Rd NB onto Nuckols Rd WB

#### DETOUR ROUTING INSTRUCTIONS (I-64 WB to I-295 SB)\*\*\*

- Take Exit 178 B onto US 250 (Broad St) EB
- Continue along US 250 (Broad St) for 0.3 mi.
- Turn LEFT onto Cox Rd
- Continue along Cox Rd for 1.4 mi.
- Turn LEFT onto Nuckols Rd
- Continue along Nuckols Rd for 0.3 mi.
- Take RIGHT exit for the I-295 SB access ramp

#### DETOUR ROUTING INSTRUCTIONS (I-64 EB to I-295 SB)\*\*\*

- Take Exit 178 B onto US 250 (Broad St) EB
- Continue along US 250 (Broad St) for 0.6 mi.
- Turn LEFT onto Cox Rd
- Continue along Cox Rd for 1.4 mi.
- Turn LEFT onto Nuckols Rd
- Continue along Nuckols Rd for 0.3 mi.
- · Take RIGHT exit for the I-295 SB access ramp

#### \*\*\*DETOURS OCCUR SIMULTANEOUSLY

#### CHANGEABLE MESSAGE SIGNS\*\*\*\*

PCMS; I-64 EB, 1.0 mi. prior to Exit 177 Page 1: ACCIDENT | I-295 | CLOSED

Page 2: FOLLOW | DETOUR

CMS I-64 EB MM 172.9

Page 1: ACCIDENT I-295 | RAMP CLOSED | AT EXIT

177

Page 2: USE | ALTERNATE | ROUTE

CMS I-95 SB MM 88.4, CMS I-95 SB MM 94.4

Page 1: ACCIDENT I-295N | NO ACCESS | TO I-64 W

Page 2: USE | ALTERNATE | ROUTE

### **I-295 NORTHBOUND**

TRAFFIC CONTROL POSTS

Post 1N – Close ramp indicated on map Post 2N – Close ramp indicated on map

Post 3N – Facilitate left-turn traffic from US 250 onto the I-64 EB access ramp

#### DETOUR ROUTING INSTRUCTIONS (I-295 NB to I-64 EB)\*\*\*

- Take Exit 51B onto Nuckols Rd
- Continue along Nuckols Rd for 0.7 mi.
- · Turn RIGHT onto Cox Rd
- Continue along Cox Rd for 1.4 mi.
- Take RIGHT exit onto US 250 (Broad St)
- Continue along US 250 (Broad St) for 0.7 mi.
- Turn LEFT onto I-64 EB access ramp

#### DETOUR ROUTING INSTRUCTIONS (I-295 NB to I-64 WB)\*\*\*

- Take Exit 51B onto Nuckols Rd
- Continue along Nuckols Rd for 0.7 mi.
- Turn RIGHT onto Cox Rd
- Continue along Cox Rd for 1.4 mi.
- Take RIGHT exit onto US 250 (Broad St)
- Continue along US 250 (Broad St) for 0.4 mi.

#### \*\*\*DETOURS OCCUR SIMULTANEOUSLY

#### CHANGEABLE MESSAGE SIGNS\*\*\*\*

PCMS; I-295 NB, 1.0 mi. prior to Exit 51 Page 1: ROAD | CLOSED | AHEAD

Page 2: FOLLOW | DETOUR

PCMS; I-295 NB, 2.0 mi. prior to Exit 49
Page 1: ACCIDENT | ROAD | CLOSED

Page 2: USE | ALT | ROUTE

PCMS-NB; US 250 WB, 1500 ft. prior to I-64 Junction

Page 1: DETOUR | I-64 W | KEEP RT Page 2: DETOUR | I-64 E | KEEP LFT

#### COORDINATING AGENCIES

VDOT TOC – Richmond	
Virginia State Police – Division 1	
Henrico County Police Division	









Intersection	Operated By	Control Type*	Operation Type**
US 250 (W Broad St) @ I-64 EB Ramp	VDOT	Remote	С
US 250 (W Broad St) @ Dominion Blvd	VDOT	Remote	С
US 250 (W Broad St) @ Cox Road	VDOT	Remote	С
Cox Road @ Innslake Dr	Henrico County	Remote	U
Cox Road @ Waterfront PI	Henrico County	Remote	U
Cox Road @ Sadler Pl	Henrico County	Remote	U
Cox Road @ Nuckols Rd	Henrico County	Remote	U
Nuckols Rd @ Sadler Rd / Lake Brook Dr	Henrico County	Remote	U

<sup>\*</sup> Control Type: Remote or On-Site

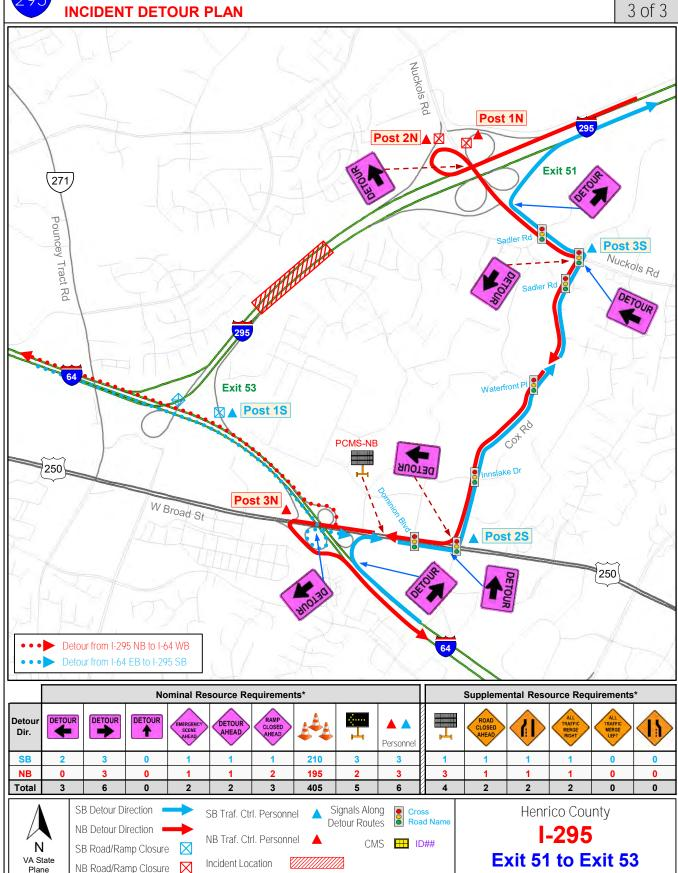








<sup>\*\*</sup> C = Coordinated; U = Uncoordinated; TBC = Time-Base Coordinated









Sheet

Sheet 1 of 2

I-95 SOUTHBOUND	I-95 NORTHBOUND
TRAFFIC CONTROL POSTS	TRAFFIC CONTROL POSTS
Post 1S – Close ramp indicated on map Post 2S – Close ramp indicated on map Post 3S – Close ramp indicated on map Post 4S – Close ramp indicated on map	NONE
<ul> <li>DETOUR ROUTING INSTRUCTIONS</li> <li>Take Exit 75 to I-64 WB</li> <li>Continue along I-64 WB for 9.5 mi.</li> <li>Take Exit 200 to I-295 SB</li> <li>Continue along I-295 SB for 28.9 mi.</li> <li>Keep STRAIGHT to merge onto I-95 SB</li> </ul>	DETOUR ROUTING INSTRUCTIONS  NONE
CHANGEABLE MESSAGE SIGNS****  PCMS; I-95 SB, 1.2 mi. prior to Exit 75  Page 1: I-95 S   CLOSED   AT EX 75  Page 2: ALT RTE   I-64E TO   I-295 S  PCMS; I-95 SB / I-64 EB, 0.2 mi prior to Exit 78  Page 1: I-95 S   CLOSED   AT EX 75  Page 2: ALT RTE   I-64E TO   I-295 S  CMS I-64 WB MM 194.3, CMS I-95 SB MM 81.2, CMS I-64  EB MM 182.0  Page 1: ACCIDENT   I-95 S CLOSED   AT EXIT 75  Page 2: USE   ALTERNATE   ROUTE  PCMS; I-64 WB, 2.0 mi prior to Exit 200  Page 1: EXIT 190   TO I-95S   CLOSED  Page 2: ALT RTE   USE   I-295 S  CMS; I-64 WB MM 207  Page 1: ACCIDENT   I-95 S   CLOSED	CHANGEABLE MESSAGE SIGNS**** NONE
Page 1: ACCIDENT   1-93 S   CLOSED  Page 2: ALT RTE   USE   I-295 S	

# **COORDINATING AGENCIES**


VDOT TOC – Richmond	Henrico County Police Division	City of Hopewell Communications Center
Virginia State Police – Division 1	Prince George County ECC	
Chesterfield County ECC	City of Richmond Department of	
	Emergency Communications	







Sheet 2 of 2









#### **I-295 SOUTHBOUND**

# TRAFFIC CONTROL POSTS

Post 1S – Close ramp indicated on map

Post 2S - Close ramp indicated on map

Post 3S – Facilitate left-turn traffic from Rte 144 (Temple Ave) SB to Rte 36 (Oaklawn Blvd) EB

### **DETOUR ROUTING INSTRUCTIONS**

- Take Exit 15 to Rte 10 (Hundred Rd) WB
- Continue along Rte 10 (Hundred Rd) WB for 3.7 mi.
- Take RIGHT exit onto I-95 SB access ramp
- Continue along I-95 for 7.1 mi.
- Take Exit 54
- Turn RIGHT onto Rte 144 (Temple Ave) SB
- Continue along Rte144 (Temple Ave) for 4.0 mi.
- Turn LEFT onto Rte 36 (Oaklawn Blvd) EB
- Continue along Rte 36 (Oaklawn Blvd) for 0.9 mi.
- Take RIGHT exit for the I-295 SB access ramp

### **CHANGEABLE MESSAGE SIGNS\*\*\*\***

PCMS; I-295 SB, 1.0 mi. prior to Exit 15 Page 1: ROAD | CLOSED | AHEAD Page 2: FOLLOW | DETOUR

PCMS; I-295 SB, 5.0 mi. prior to Exit 15 Page 1: ACCIDENT | ROAD | CLOSED

Page 2: DETOUR | AHEAD CMS I-295 SB MM 36.1

Page 1: ACCIDENT | ROAD CLOSED | AT EXIT 15

Page 2: USE | ALTERNATE | ROUTE

CMS I-95 SB MM 88.4

Page 1: ACCIDENT I-295S | ROAD CLOSED | AT EXIT

Page 2: USE | ALTERNATE | ROUTE

### **I-295 NORTHBOUND**

#### TRAFFIC CONTROL POSTS

Post 1N - Close ramp indicated on map

Post 2N - Close ramp indicated on map

#### **DETOUR ROUTING INSTRUCTIONS**

- Take Exit 9 onto Rte 36 (Oaklawn Blvd) WB
- Continue along Rte 36 (Oaklawn Blvd) for 0.8 mi.
- Take RIGHT exit onto Rte 144 (Temple Ave) NB
- Continue along Rte 144 (Temple Ave) for 3.9 mi.
- Take RIGHT exit onto I-95 NB access ramp
- Continue along I-95 for 6.3 mi.
- Take Exit 61 onto Rte 10 (Hundred Rd) EB
- Continue along Rte 10 (Hundred Rd) for 4.0 mi.
- Take RIGHT exit for the I-295 NB access ramp

#### CHANGEABLE MESSAGE SIGNS\*\*\*\*

PCMS; I-295 NB, 1.0 mi. prior to Exit 9 Page 1: ROAD | CLOSED | AHEAD Page 2: FOLLOW | DETOUR PCMS; I-295 NB, 5.0 mi. prior to Exit 9 Page 1: ACCIDENT | ROAD | CLOSED

Page 2: DETOUR | AHEAD

CMS I-95 NB MM 46.1

Page 1: ACCIDENT I-295N | ROAD CLOSED | AT EXIT 9

Page 2: DETOUR | STRAIGHT | ON I-95

CMS I-95 NB MM 41.9

Page 1: ACCIDENT I-295N | ROAD CLOSED | AT EXIT 9

Page 2: USE | ALTERNATE | ROUTE

# COORDINATING AGENCIES

VDOT TOC – Richmond	Prince George ECC	
Virginia State Police – Division 1	Chesterfield County ECC	
Colonial Heights ECC	City of Hopewell Communications	
	Center	









Intersection	Operated By	Control Type*	Operation Type**
Rte 36 (Oaklawn Blvd) WB @ Jefferspn Park Rd	VDOT	Remote	С
Rte 36 (Oaklawn Blvd) WB @ Tri-Cities Blvd	VDOT	Remote	С
Rte 36 (Oaklawn Blvd) WB @ Crossing Blvd	VDOT	Remote	С
Rte 36 (Oaklawn Blvd) EB @ Rte 144 (Temple Ave) Off-Ramp	VDOT	Remote	С
Rte 36 (Oaklawn Blvd) EB @ Temple Ave On Ramp/Sisisky Blvd	VDOT	Remote	С
Rte 144 (Temple Ave) NB @ River Rd	VDOT	Remote	С
Rte 144 (Temple Ave) WB @ Puddledock Rd	VDOT	Remote	С
Rte 144 (Temple Ave) WB @ Charles H Dimmock Pkwy	City of Petersburg		
Rte 144 (Temple Ave) WB @ Southpark Blvd	City of Petersburg		
Rte 144 (Temple Ave) WB @ Conduit Rd	City of Petersburg		
Rte 144 (Temple Ave) WB @ I-95 SB access ramp	City of Petersburg		
Rte 10 (Hundred Rd) EB @ Old Stage Rd	VDOT	Remote	С
Rte 10 (Hundred Rd) EB @ Rivers Bend Blvd	VDOT	Remote	С
Rte 10 (Hundred Rd) EB @ Bermuda Orchard Ln	VDOT	Remote	С
Rte 10 (Hundred Rd) EB @ Kingston Ave	VDOT	Remote	С

<sup>\*</sup> Control Type: Remote or On-Site



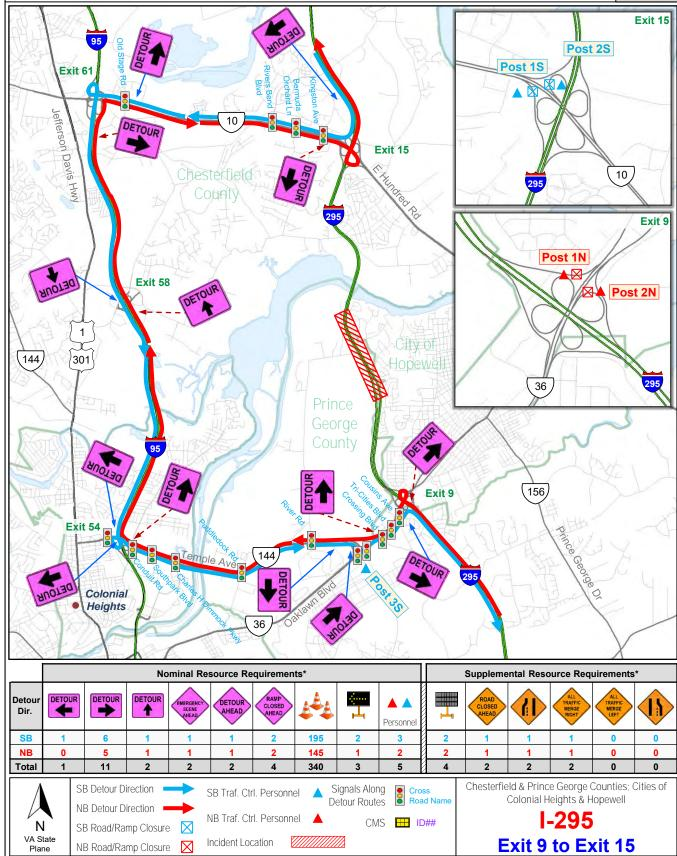






<sup>\*\*</sup> C = Coordinated; U = Uncoordinated; TBC = Time-Base Coordinated

Sheet 3 of 3









Sheet 1 of 2

### **I-64 EASTBOUND**

# TRAFFIC CONTROL POSTS

Post 1E – Facilitate left-turn traffic from Rte 30 (Barhamsville Rd) EB onto Rte 30 (Rochambeau Dr) EB

Post 2E – Facilitate left-turn traffic from Rte 30 (Rochambeau Dr) EB onto Rte 607 (Croaker Rd) NB

#### **I-64 WESTBOUND**

TRAFFIC CONTROL POSTS

Post 1W – Facilitate traffic from I-64 WB off-ramp onto I-64 WB on-ramp

#### **DETOUR ROUTING INSTRUCTIONS**

- Take Exit 227 to Rte 30 towards US 60/Williamsburg
- Turn RIGHT onto Rte 30 (Barhamsville Rd) EB
- Continue along Rte 30 (Barhamsville Rd) EB for 1.5 mi
- Turn LEFT to stay on Rte 30 (Rochambeau Dr) EB
- Continue along Rte 30 (Rochambeau Dr) EB for 3.0 mi.
- Turn LEFT onto Rte 607 (Croaker Rd) NB
- Use the RIGHT lane to take the ramp onto I-64 EB

# DETOUR ROUTING INSTRUCTIONS

- Take Exit 227 to Rte 30 toward Toano
- Keep LEFT on the off-ramp
- Proceed STRAIGHT onto the I-64 WB access ramp

### **CHANGEABLE MESSAGE SIGNS\*\*\*\***

PCMS; I-64 EB, 1.0 mi. prior to Exit 227
Page 1: ROAD | CLOSED | AHEAD
Page 2: FOLLOW | DETOUR

PCMS; I-64 EB, 5.0 mi. prior to Exit 227 Page 1: ACCIDENT | ROAD | CLOSED

Page 2: DETOUR | AHEAD

#### CHANGEABLE MESSAGE SIGNS\*\*\*\*

PCMS; I-64 WB, 1.0 mi. prior to Exit 227
Page 1: ROAD | CLOSED | AHEAD
Page 2: FOLLOW | DETOUR

PCMS; I-64 WB, 5.0 mi. prior to Exit 227 Page 1: ACCIDENT | ROAD | CLOSED

Page 2: DETOUR | AHEAD

#### **COORDINATING AGENCIES**

VDOT TOC - Hampton Roads	James City County Emergency Communications	
VDOT - Williamsburg Residency		
Virginia State Police – Division 5		

Intersection	Operated By	Control Type*	Operation Type**
Rte 30 (Old Stage Rd/Barhamsville Rd) @ US 60 (Richmond Rd)	VDOT	Remote	
Rte 607 (Croaker Rd) @ Rte 30/Rte 755 (Rochambeau Dr)	VDOT	Remote	

<sup>\*</sup> Control Type: Remote or On-Site







<sup>\*\*</sup> C = Coordinated; U = Uncoordinated; TBC = Time-Base Coordinated

CMS

**Ⅲ** ID##



WB Traf. Ctrl. Personnel

Incident Location

WB Detour Direction

EB Road/Ramp Closure

WB Road/Ramp Closure

Ν

VA State

Plane



**I-64** 

**Exit 227** 





## **I-64 EASTBOUND I-64 WESTBOUND** TRAFFIC CONTROL POSTS TRAFFIC CONTROL POSTS Post 1E – Close ramp indicated on map Post 1W – Close ramp indicated on map Post 2W – Facilitate left-turn traffic from Rte 30 (Old Stage Rd/New Kent Hwy) WB onto Rte 33 (Eltham Rd) **DETOUR ROUTING INSTRUCTIONS DETOUR ROUTING INSTRUCTIONS** Take Exit 220 toward West Point • Take Exit 227 toward West Point/Toano • Continue along Rte 33 (Eltham Rd) for 3.5 mi. • Keep RIGHT to follow Rte 30 NB (Old Stage Rd) • Turn RIGHT onto Rte 30 (New Kent Hwy) SB toward Barhamsville and West Point • Continue along Rte 30 (New Kent Hwy) for 6.5 mi. Continue along Rte 30 (Old Stage Rd) for 6.5 mi. Keep RIGHT to take the I-64 EB access ramp toward Turn LEFT at Rte 33 (Eltham Rd) WB Norfolk • Continue along Rte 33 (Eltham Rd) for 2.9 mi. Keep RIGHT to take the I-64 WB access ramp toward Richmond

#### CHANGEABLE MESSAGE SIGNS\*\*\*\*

PCMS; I-64 EB, 1.0 mi. prior to Exit 220 Page 1: ROAD | CLOSED | AHEAD Page 2: FOLLOW | DETOUR

CMS; I-295 SB, prior to Exit 34 Rte 614 (Creighton Rd), MM

36.1

CMS; I-95 NB, prior to Rte 626 (Tavern Rd), MM 46.1 Page 1: ACCIDENT | ROAD CLOSED | AT EXIT 220

Page 2: USE | ALTERNATE | ROUTE

# CHANGEABLE MESSAGE SIGNS\*\*\*\*

PCMS; I-64 WB, 1.0 mi. prior to Exit 227 Page 1: ROAD | CLOSED | AHEAD Page 2: FOLLOW | DETOUR

CMS 64-W7; I-64 WB, 1.0 mi before Exit 234, MM 235.5

CMS 64-W6; CMS 64-W5

Page 1: ACCIDENT | ROAD CLOSED | AT EXIT 227

Page 2: USE | ALTERNATE | ROUTE

# **COORDINATING AGENCIES**

VDOT TOC – Hampton Roads	Virginia State Police – Division 1	New Kent County Communications
		Center
VDOT TOC – Richmond	Virginia State Police – Division 5	
VDOT – Williamsburg Residency	James City County Emergency	
	Communications	

Intersection	Operated By	Control Type*	Operation Type**
Rte 249 (New Kent Hwy) @ Rte 33 (Eltham Rd)	VDOT		
Rte 30 (Barhamsville Rd) @ US 60 (Richmond Rd/Rochambeau Dr)	VDOT		

<sup>\*</sup> Control Type: Remote or On-Site







<sup>\*\*</sup> C = Coordinated; U = Uncoordinated; TBC = Time-Base Coordinated







Incident Location

WB Road/Ramp Closure

Plane

Sheet 1 of 2

# **I-64 EASTBOUND I-64 WESTBOUND** TRAFFIC CONTROL POSTS TRAFFIC CONTROL POSTS Post 1E – Facilitate left-turn traffic from Rte 607 (Croaker NONE Rd) SB onto US 60 (Richmond Rd) Post 2E - Close ramp indicated on map **DETOUR ROUTING INSTRUCTIONS DETOUR ROUTING INSTRUCTIONS** • Take Exit 231A for Rte 607 (Croaker Rd) toward NONE Norge • Continue along Rte 607 (Croaker Rd) for 1.0 mi. • Turn LEFT onto US 60 (Richmond Rd) EB • Continue along US 60 (Richmond Rd) for 3.1 mi. • Turn RIGHT to merge onto Rte 199 (Humelsine Pkwy) WB towards I-64 • Continue along Rte 199 (Humelsine Pkwy) for • Take RIGHT onto the ramp to I-64 EB CHANGEABLE MESSAGE SIGNS\*\*\*\* CHANGEABLE MESSAGE SIGNS\*\*\*\* PCMS; I-64 EB, 1.0 mi. prior to Exit 231 NONE Page 1: ROAD | CLOSED | AHEAD Page 2: FOLLOW | DETOUR PCMS; I-64 EB, 1.0 mi. prior to Exit 227 Page 1: ACCIDENT | ROAD | CLOSED Page 2: DETOUR | AHEAD

### COORDINATING AGENCIES

VDOT TOC - Hampton Roads	James City County Emergency	
	Communications	
VDOT - Williamsburg Residency	York-Poquoson-Williamsburg ECC	
Virginia State Police – Division 5		

Intersection	Operated By	Control Type*	Operation Type**
US 60 (Richmond Rd) @ Ramp to Rte 199 NB	VDOT	Remote	
US 60 (Richmond Rd) @ Ramp to Rte 199 SB	VDOT	Remote	
US 60 (Richmond Rd) @ Rte 614 (Centerville Rd)	VDOT	Remote	
US 60 (Richmond Rd) @ Rte 646 (Lightfoot Rd)	VDOT	Remote	
US 60 (Richmond Rd) @ East Entrance to Williamsburg Pottery	VDOT	Remote	
US 60 (Richmond Rd) @ Colonial Heritage Blvd (West Entrance to Williamsburg Pottery)	VDOT	Remote	
US 60 (Richmond Rd) @ Norge Elementary School Entrance	VDOT	Remote	
US 60 (Richmond Rd) @ Norge Ln	VDOT	Remote	
US 60 (Richmond Rd) @ Rte 607 (Croaker Rd)	VDOT	Remote	
Rte 607 (Croaker Rd) @ Rte 30/Rte 755 (Rochambeau Dr)	VDOT	Remote	

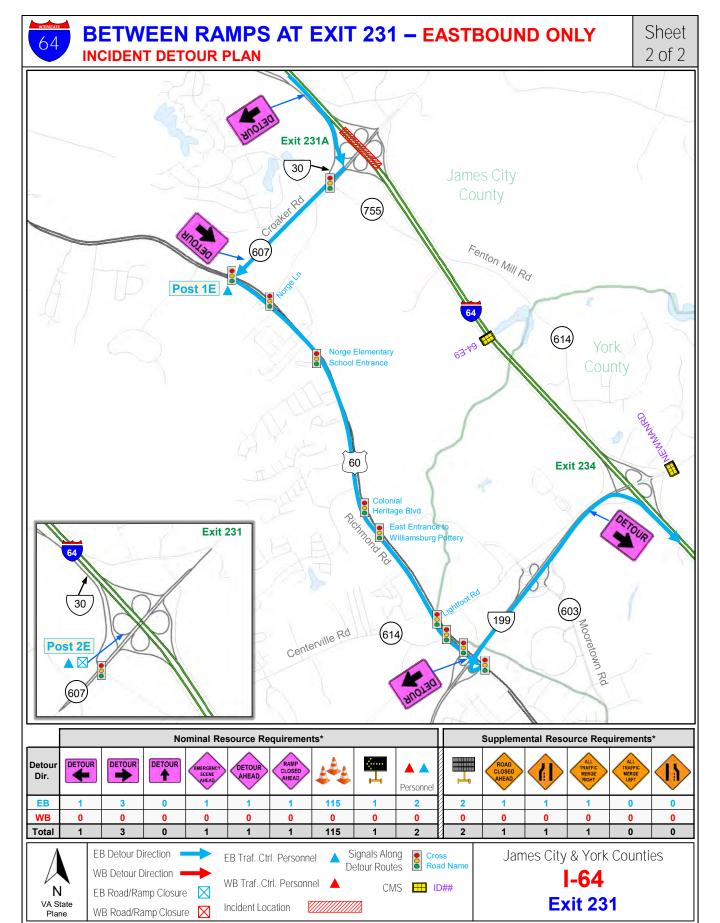
<sup>\*</sup> Control Type: Remote or On-Site

<sup>\*\*</sup> C = Coordinated; U = Uncoordinated; TBC = Time-Base Coordinated















Sheet 1 of 3

I-64 EASTBOUND	I-64 WESTBOUND	
TRAFFIC CONTROL POSTS  NONE	TRAFFIC CONTROL POSTS  Post 1W – Close ramp indicated on map Post 2W – Close ramp indicated on map Post 3W – Facilitate left-turn traffic from Rte 199 (Humelsine Pkwy) SB off-ramp onto Rte 603 / US 60 (Richmond Rd) WB Post 4W – Facilitate left-turn traffic from Rte 30 (Barhamsvill Rd) NB onto the I-64 WB access ramp Post 5W – Close ramp indicated on map	
DETOUR ROUTING INSTRUCTIONS NONE	<ul> <li>DETOUR ROUTING INSTRUCTIONS</li> <li>Take Exit 234A for Rte 199 (Humelsine Pkwy) WB toward Lightfoot</li> <li>Continue along Rte 199 (Humelsine Pkwy) for 1.6 mi.</li> <li>Take Exit to US 60 (Richmond Rd) toward Lightfoot/Williamsburg</li> <li>Turn LEFT onto US 60 / Rte 603 (Richmond Rd) WB</li> <li>Continue along US 60 (Richmond Rd) for 6.1 mi.</li> <li>Proceed STRAIGHT onto Rte 30 (Barhamsville Rd) NB</li> <li>Continue along Rte 30 (Barhamsville Rd) NB for 1.8 mi.</li> <li>Turn LEFT onto the ramp to I-64 WB</li> </ul>	
CHANGEABLE MESSAGE SIGNS**** NONE	CHANGEABLE MESSAGE SIGNS****  CMS 64-W7; I-64 WB, 1.0 mi. prior to Exit 234, MM 235.5  Page 1: ROAD   CLOSED   AHEAD  Page 2: FOLLOW   DETOUR  CMS 64-W6  Page 1: ACCIDENT   ROAD CLOSED   AT EXIT 234  Page 2: USE   ALTERNATE   ROUTE  CMS NEWMANRD  Page 1: ACCIDENT   I-64 W CLOSED   AT EXIT 234  Page 2: DETOUR   USE   RTE 199 W	

# **COORDINATING AGENCIES**

VDOT TOC - Hampton Roads	James City County Emergency	
VDOT TOC - Hampton Roads	Communications	
VDOT - Williamsburg Residency	York-Poquoson-Williamsburg ECC	
Virginia State Police – Division 5		









Intersection	Operated By	Control Type*	Operation Type**
US 60 (Richmond Rd) @ Ramp to Rte 199 NB	VDOT	Remote	
US 60 (Richmond Rd) @ Ramp to Rte 199 SB	VDOT	Remote	
US 60 (Richmond Rd) @ Rte 614 (Centerville Rd)	VDOT	Remote	
US 60 (Richmond Rd) @ Rte 646 (Lightfoot Rd)	VDOT	Remote	
US 60 (Richmond Rd) @ East Entrance to Williamsburg Pottery	VDOT	Remote	
US 60 (Richmond Rd) @ Colonial Heritage Blvd (West Entrance to Williamsburg Pottery)	VDOT	Remote	
US 60 (Richmond Rd) @ Norge Elementary School Entrance	VDOT	Remote	
US 60 (Richmond Rd) @ Norge Ln	VDOT	Remote	
US 60 (Richmond Rd) @ Rte 607 (Croaker Rd)	VDOT	Remote	
US 60 (Richmond Rd) @ Rte 30 (Barhamsville Rd)	VDOT	Remote	

<sup>\*</sup> Control Type: Remote or On-Site









<sup>\*\*</sup> C = Coordinated; U = Uncoordinated; TBC = Time-Base Coordinated

**Detour Routes** 

CMS

**Ⅲ** ID##



**I-64** 

**Exit 231** 





WB Traf. Ctrl. Personnel

Incident Location

WB Detour Direction

EB Road/Ramp Closure

WB Road/Ramp Closure

Ν

VA State

Plane

### **I-64 EASTBOUND**

#### TRAFFIC CONTROL POSTS

Post 1E – Close ramp indicated on map

Post 2E - Close ramp indicated on map

Post 3E - Facilitate left-turn traffic from US 60 (Richmond Rd) EB onto Rte 607 (Croaker Rd) NB

#### **DETOUR ROUTING INSTRUCTIONS**

- Take Exit 227 for Rte 30 toward US 60/ Toano/Williamsburg
- Continue along Rte 30 (Old Stage Rd) for 1.5 mi.
- Continue STRAIGHT onto US 60 (Richmond Rd) EB
- Continue along US 60 (Richmond Rd) for 3.2 mi.
- Turn LEFT onto Rte 607 (Croaker Rd) NB
- Continue along Rte 607 (Croaker Rd) for 1.0 mi.
- Take RIGHT onto the ramp to I-64 EB

# CHANGEABLE MESSAGE SIGNS\*\*\*\*

PCMS; I-64 EB, 1.0 mi. prior to Exit 227 Page 1: ROAD | CLOSED | AHEAD Page 2: FOLLOW | DETOUR

PCMS; I-64 EB, 5.0 mi prior to Exit 227 Page 1: ACCIDENT | ROAD | CLOSED

Page 2: DETOUR | AHEAD

#### **I-64 WESTBOUND**

Post 1W – Close ramp indicated on map

TRAFFIC CONTROL POSTS

Post 2W - Close ramp indicated on map

Post 3W - Facilitate left-turn traffic from Rte 30 (Old Stage Rd) NB onto I-64 WB

#### **DETOUR ROUTING INSTRUCTIONS**

- Take Exit 231A for Rte 607 toward Rte 30/Norge/
- Continue along Rte 607 (Croaker Rd) for 1.25 mi.
- Turn RIGHT onto US 60 (Richmond Rd)/Rte 603 WB
- Continue along US 60 (Richmond Rd) WB for 3.0 mi.
- Continue STRAIGHT onto Rte 30 (Barhamsville Rd)
- Continue along Rte 30 (Barhamsville Rd) for 1.8 mi.
- Turn LEFT onto the ramp to I-64 WB

#### CHANGEABLE MESSAGE SIGNS\*\*\*\*

PCMS; I-64 WB, 1.0 mi. prior to Exit 231 Page 1: ROAD | CLOSED | AHEAD Page 2: FOLLOW | DETOUR CMS 64-W5, 64-W6, 64-W7

Page 1: ACCIDENT | ROAD CLOSED | AT EXIT 231

Page 2: USE | ALTERNATE | ROUTE

CMS NEWMANRD, R132-N, R199-W1, R199-W2 Page 1: ACCIDENT | I-64 W CLOSED | AT EXIT 231

Page 2: USE | ALTERNATE | ROUTE

#### **COORDINATING AGENCIES**

VDOT TOC – Hampton Roads	James City County Emergency Communications	
VDOT – Williamsburg Residency		
Virginia State Police – Division 5		

Intersection	Operated By	Control Type*	Operation Type**
Rte 607 (Croaker Rd) @ Rte 30/Rte 755 (Rochambeau Dr)	VDOT	Remote	
Rte 30 (Old Stage Rd/Barhamsville Rd) @ US 60 (Richmond Rd)	VDOT	Remote	
US 60 (Richmond Rd) @ Rte 607 (Croaker Rd)	VDOT	Remote	

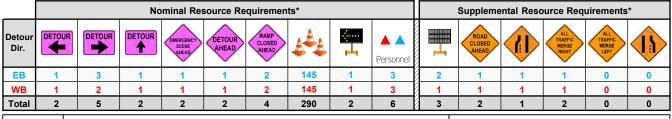
<sup>\*</sup> Control Type: Remote or On-Site







<sup>\*\*</sup> C = Coordinated; U = Uncoordinated; TBC = Time-Base Coordinated





**EB** Detour Direction WB Detour Direction

EB Road/Ramp Closure

WB Road/Ramp Closure



Incident Location



CMS



James City County **I-64** 

**Exit 227 to Exit 231** 









Sheet 1 of 3

I-64 EASTBOUND	I-64 WESTBOUND
TRAFFIC CONTROL POSTS	TRAFFIC CONTROL POSTS
NONE	Post 1W – Facilitate left-turn traffic from the I-64 WB off- ramp onto Rte 143 EB Post 2W – Close ramp indicated on map Post 3W – Close ramp indicated on map Post 4W – Close ramp indicated on map
DETOUR ROUTING INSTRUCTIONS NONE	<ul> <li>DETOUR ROUTING INSTRUCTIONS</li> <li>Take Exit 238 to Rte 143 EB</li> <li>Turn LEFT onto Rte 143 EB</li> <li>Continue along Rte 143 EB for 0.6 mi.</li> <li>Turn RIGHT onto Rte 132 SB</li> <li>Continue on Rte 132 SB for 1.2 mi.</li> <li>Turn RIGHT onto US 60 (Richmond Rd) WB</li> <li>Continue on US 60 (Richmond Rd) WB for 8.1 mi.</li> <li>Turn RIGHT onto Rte 607 (Croaker Rd) NB</li> <li>Continue on Rte 607 (Croaker Rd) NB for 1.2 mi.</li> <li>Take RIGHT exit for the I-64 WB access ramp</li> </ul>
CHANGEABLE MESSAGE SIGNS**** NONE	CHANGEABLE MESSAGE SIGNS****  CMS 64-W6; I-64 WB, 0.4 mi. prior to Exit 234, MM 239  Page 1: ROAD   CLOSED   AHEAD  Page 2: FOLLOW   DETOUR  CMS 64-W5  Page 1: ACCIDENT   ROAD CLOSED   AT EXIT 238  Page 2: USE   ALTERNATE   ROUTE

# **COORDINATING AGENCIES**

VDOT TOC - Hampton Roads	James City County Emergency Communications	
VDOT - Williamsburg Residency	York-Poquoson-Williamsburg ECC	
Virginia State Police – Division 5		









Intersection	Operated By	Control Type*	Operation Type**
Rte 143 (Merrimac Trail) @ E Rochambeau Dr & Ramp to I-64 EB	VDOT		
Rte 143 (Merrimac Trail) @ Rte 132	VDOT		
Rte 132 @ US 60 (Bypass Rd)	VDOT		
US 60 (Bypass Rd) @ Place Ln	VDOT		
US 60 (Bypass Rd) @ Walter Mill Rd	VDOT		
US 60 (Bypass Rd) @ Place Ln & Commons Way	VDOT		
US 60 (Bypass Rd) @ Richmond Rd	VDOT		
US 60 (Richmond Rd) @ High St	VDOT		
US 60 (Richmond Rd) @ Rte 612 (Ironbound Rd)	VDOT		
US 60 (Richmond Rd) @ Gov Berkeley Rd	VDOT		
US 60 (Richmond Rd) @ Airport Rd	VDOT		
US 60 (Richmond Rd) @ Olde Towne Rd	VDOT		
US 60 (Richmond Rd) @ Outlet Mall Entrance #1	VDOT		
US 60 (Richmond Rd) @ Outlet Mall Entrance #2	VDOT		
US 60 (Richmond Rd) @ Ramp to Rte 199 NB	VDOT	Remote	
US 60 (Richmond Rd) @ Ramp to Rte 199 SB	VDOT	Remote	
US 60 (Richmond Rd) @ Rte 614 (Centerville Rd)	VDOT	Remote	
US 60 (Richmond Rd) @ Rte 646 (Lightfoot Rd)	VDOT	Remote	
US 60 (Richmond Rd) @ East Entrance to Williamsburg Pottery	VDOT	Remote	
US 60 (Richmond Rd) @ Colonial Heritage Blvd (West Entrance to Williamsburg Pottery)	VDOT	Remote	
US 60 (Richmond Rd) @ Norge Elementary School Entrance	VDOT	Remote	
US 60 (Richmond Rd) @ Norge Ln	VDOT	Remote	
US 60 (Richmond Rd) @ Rte 607 (Croaker Rd)	VDOT	Remote	
Rte 607 (Croaker Rd) @ Rte 30/Rte 755 (Rochambeau Dr)	VDOT	Remote	

<sup>\*</sup> Control Type: Remote or On-Site

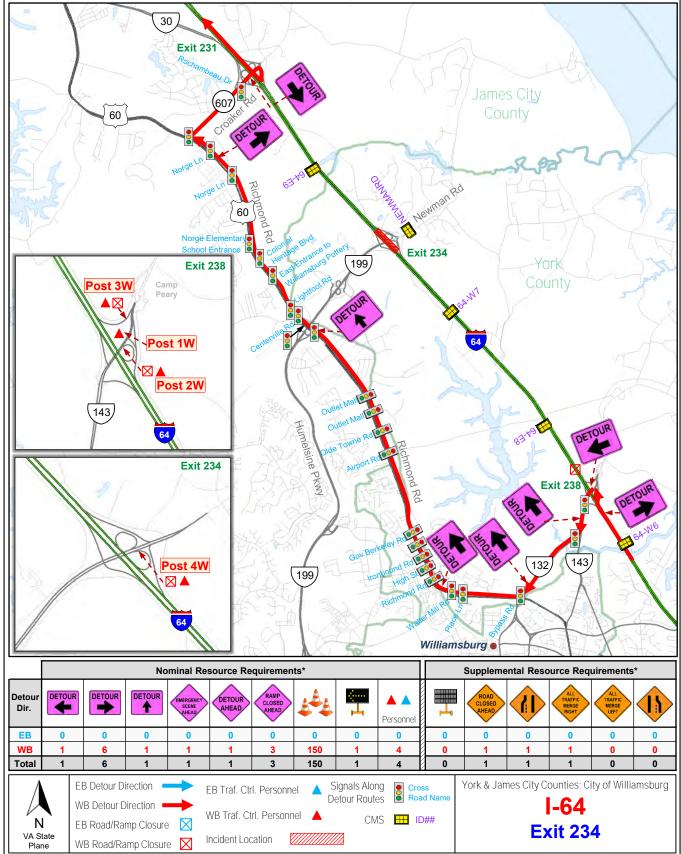






<sup>\*\*</sup> C = Coordinated; U = Uncoordinated; TBC = Time-Base Coordinated

Sheet 3 of 3









# **I-64 EASTBOUND**

# TRAFFIC CONTROL POSTS

Post 1E – Close ramp indicated on map

Post 2E - Close ramp indicated on map

Post 3E – Facilitate left-turn traffic from Rte 607 (Croaker Rd) SB to US 60 (Richmond Rd) EB

### **DETOUR ROUTING INSTRUCTIONS**

- Take Exit 231A for Rte 607 (Croaker Rd) toward Norge
- Continue along Rte 607 (Croaker Rd) for 1.0 mi.
- Turn LEFT onto US 60 (Richmond Rd)/Rte 603 EB
- Continue along US 60 (Richmond Rd)/Rte 603 for 3.1 mi.
- Turn RIGHT to merge onto Rte 199 (Humelsine Pkwy) WB towards I-64
- Continue along Rte 199 (Humelsine Pkwy) for 1.6 mi.
- Take RIGHT onto the ramp to I-64 EB

#### CHANGEABLE MESSAGE SIGNS\*\*\*\*

PCMS; I-64 EB, 1.0 mi. prior to Exit 231 Page 1: ROAD | CLOSED | AHEAD Page 2: FOLLOW | DETOUR

PCMS; I-64 EB, 1.0 mi prior to Exit 227
Page 1: ACCIDENT | ROAD | CLOSED

Page 2: USE | ALT | ROUTE

#### **I-64 WESTBOUND**

TRAFFIC CONTROL POSTS

Post 1W – Close ramp indicated on map

Post 2W – Close ramp indicated on map

Post 3W – Facilitate left-turn traffic from Rte 199 (Humelsine Pkwy) EB ramp onto US 60 (Richmond Rd)/ Rte 603 WB

# **DETOUR ROUTING INSTRUCTIONS**

- Take Exit 234A for Rte 199 EB toward Lightfoot
- Continue along Rte 199 for 1.5 mi.
- Take Exit to US 60 (Richmond Rd) toward Lightfoot/Williamsburg
- Turn LEFT onto US 60 (Richmond Rd)/Rte 603 WB
- Continue along US 60 (Richmond Rd) for 3.0 mi.
- Turn RIGHT onto Rte 607(Croaker Rd) NB
- Continue along Rte 607 (Croaker Rd) for 1.2 mi.
- Turn RIGHT onto the ramp to I-64 WB

### CHANGEABLE MESSAGE SIGNS\*\*\*\*

CMS 64-W7; I-64 WB, 1.0 mi. prior to Exit 234, MM 235.5

Page 1: ROAD | CLOSED | AHEAD

Page 2: FOLLOW | DETOUR

CMS 64-W5, 64-W6

Page 1: ACCIDENT | ROAD CLOSED | AT EXIT 231

Page 2: USE | ALTERNATE | ROUTE

CMS NEWMANRD

Page 1: ACCIDENT | RAMP TO I-64 W | CLOSED

Page 2: USE | ALTERNATE | ROUTE

CMS R132-N, R199-W1, R199-W2

Page 1: ACCIDENT | I-64 W CLOSED | AT EXIT 231

Page 2: USE | ALTERNATE | ROUTE

# **COORDINATING AGENCIES**

VDOT TOC – Hampton Roads	James City County Emergency	
VDOT TOC = Hampton Roads	Communications	
VDOT – Williamsburg Residency	York-Poquoson-Williamsburg ECC	
Virginia State Police – Division 5		









Intersection	Operated By	Control Type*	Operation Type**
US 60 (Richmond Rd)/Rte 603 @ Ramp to Rte 199 NB	VDOT	Remote	
US 60 (Richmond Rd)/Rte 603 @ Ramp to Rte 199 SB	VDOT	Remote	
US 60 (Richmond Rd)/Rte 603 @ Rte 614 (Centerville Rd)	VDOT	Remote	
US 60 (Richmond Rd)/Rte 603 @ Rte 646 (Lightfoot Rd)	VDOT	Remote	
US 60 (Richmond Rd)/Rte 603 @ East Entrance to Williamsburg Pottery	VDOT	Remote	
US 60 (Richmond Rd)/Rte 603 @ Colonial Heritage Blvd (West Entrance to Williamsburg Pottery)	VDOT	Remote	
US 60 (Richmond Rd)/Rte 603 @ Norge Elementary School Entrance	VDOT	Remote	
US 60 (Richmond Rd)/Rte 603 @ Norge Ln	VDOT	Remote	
US 60 (Richmond Rd)/Rte 603 @ Rte 607 (Croaker Rd)	VDOT	Remote	
US 60 (Richmond Rd)/Rte 30/Rte 603 @ Rte 755 (Rochambeau Dr)	VDOT	Remote	

<sup>\*</sup> Control Type: Remote or On-Site



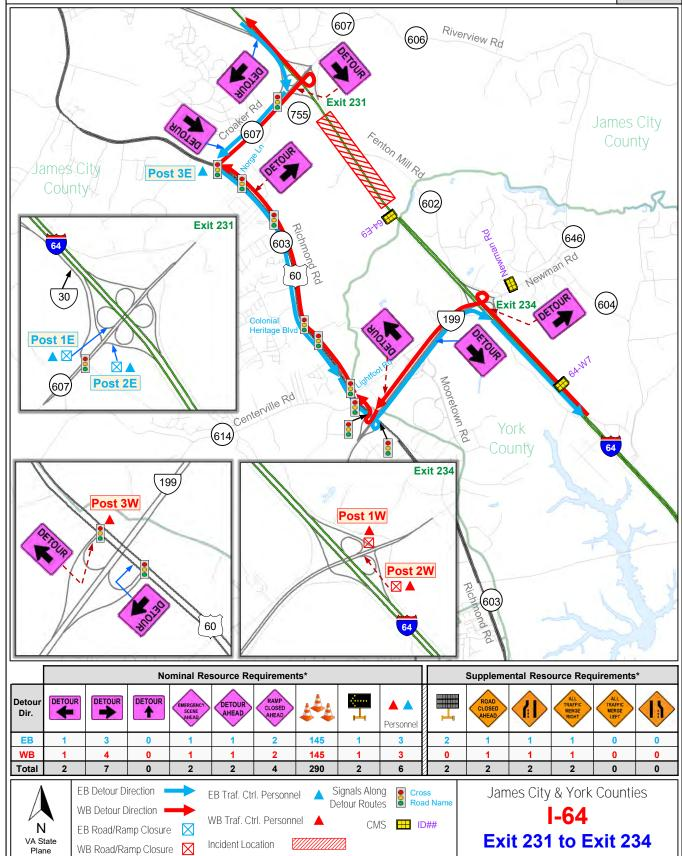






<sup>\*\*</sup> C = Coordinated; U = Uncoordinated; TBC = Time-Base Coordinated

Sheet 3 of 3









I-64 EASTBOUND	I-64 WESTBOUND		
TRAFFIC CONTROL POSTS	TRAFFIC CONTROL POSTS		
NONE	Post 1W – Close ramp indicated on map		
DETOUR ROUTING INSTRUCTIONS	DETOUR ROUTING INSTRUCTIONS		
NONE	Take Exit 242A for Rte 199 WB (Humelsine Pkwy)		
	Continue along Rte 199 WB for 13.1 mi.		
	Take RIGHT exit for the I-64 WB access ramp		
QUANCEARI E MECCACE CIONO****	OLIANIOFARI E MESSA OF OLONIO****		
CHANGEABLE MESSAGE SIGNS****	CHANGEABLE MESSAGE SIGNS****		
NONE	CMS 64-W5; I-64 WB, 0.3 mi. past Exit 243B, MM 243.7		
	Page 1: ROAD   CLOSED   AHEAD		
	Page 2: FOLLOW   DETOUR		
	PCMS; I-64 WB, 0.5 mi. past Exit 247		
	Page 1: ACCIDENT   ROAD   CLOSED		
	Page 2: USE   ALT   ROUTE		
	CMS R132-N		
	Page 1: I-64 WB   CLOSED   AHEAD		
	Page 2: USE   ALTERNATE   ROUTE		

# **COORDINATING AGENCIES**

VDOT TOC - Hampton Roads	James City County Emergency Communications	
VDOT - Williamsburg Residency	York-Poquoson-Williamsburg ECC	
Virginia State Police – Division 5		

Intersection	Operated By	Control Type*	Operation Type**
Rte 199 (Humelsine Pkwy) @ Mounts Bay Rd & Quarterpath Rd	VDOT	Remote	U
Rte 199 (Humelsine Pkwy) @ Kingspoint Dr & S Henry St	VDOT	Remote	U
Rte 199 (Humelsine Pkwy) @ Brookwood Dr	VDOT	Remote	С
Rte 199 (Humelsine Pkwy) @ Rte 31 (Jamestown Rd)	VDOT	Remote	С
Rte 199 (Humelsine Pkwy) @ Rte 5 (John Tyler Hwy)	VDOT	Remote	С
Rte 199 (Humelsine Pkwy) @ Monticello Ave	VDOT	Remote	
Rte 199 (Humelsine Pkwy) @ Longhill Rd	VDOT	Remote	
Rte 199 (Humelsine Pkwy) @ DePue Dr	VDOT	Remote	

<sup>\*</sup> Control Type: Remote or On-Site

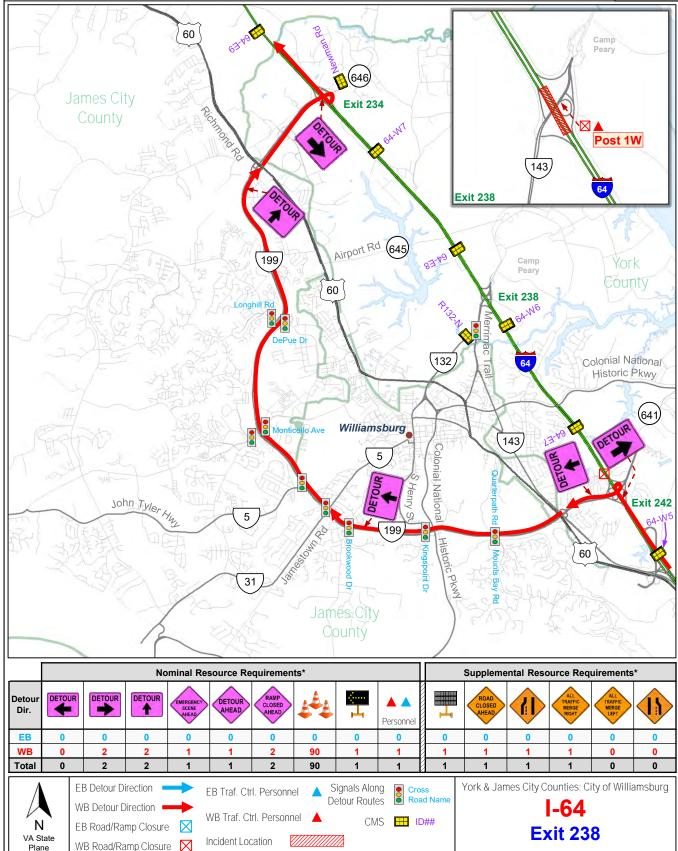






<sup>\*\*</sup> C = Coordinated; U = Uncoordinated; TBC = Time-Base Coordinated

Sheet 2 of 2









I-64 EASTBOUND	I-64 WESTBOUND
TRAFFIC CONTROL POSTS  NONE	TRAFFIC CONTROL POSTS  Post 1W – Close ramp indicated on map Post 2W – Close ramp indicated on map Post 3W & 4W – Manage traffic at intersection indicated on map Post 5W & 6W – Manage traffic at intersection indicated on map
DETOUR ROUTING INSTRUCTIONS NONE	<ul> <li>DETOUR ROUTING INSTRUCTIONS</li> <li>Take Exit 243B for Rte 143 (Merrimac Trl) WB</li> <li>Continue along Rte 143 (Merrimac Trl) for 3.9 mi.</li> <li>Keep STRAIGHT for Rte 162 (2<sup>nd</sup> St) WB</li> <li>Continue along Rte 162 (2<sup>nd</sup> St) for 0.6 mi.</li> <li>Turn RIGHT onto US 60 / Rte 5 (Capitol Landing Rd) NB</li> <li>Continue along US 60 / Rte 5 (Capitol Landing Rd) for 1.3 mi.</li> <li>US 60 / Rte 5 (Capitol Landing Rd) NB becomes Rte 143 (Merrimac Trl) NB; continue along Rte 143 (Merrimac Trl) for 0.7 mi.</li> <li>Take RIGHT exit for the I-64 WB access ramp</li> </ul>
CHANGEABLE MESSAGE SIGNS**** NONE	CHANGEABLE MESSAGE SIGNS****  PCMS; I-64 WB, 1.0 mi. prior to Exit 243  Page 1: ROAD   CLOSED   AHEAD  Page 2: FOLLOW   DETOUR  CMS 64-W4; I-64 WB, 0.4 mi. prior to Exit 250B  Page 1: ACCIDENT   ROAD CLOSED   AT EXIT 242  Page 2: USE   ALTERNATE   ROUTE

# **COORDINATING AGENCIES**

VDOT TOC - Hampton Roads	James City County Emergency	
'	Communications	
VDOT - Williamsburg Residency	York-Poquoson-Williamsburg ECC	
Virginia State Police – Division 5		

Intersection	Operated By	Control Type*	Operation Type**
Rte 143 (Merrimac Trail) @ Ramp to Rte 199 (Humelsine Pkwy) EB	VDOT	Remote	
Rte 143 (Merrimac Trail) @ Rte 641 (Penniman Rd)	VDOT	Remote	
Rte 143 (Merrimac Trail) @ James York Plaza Entrance	VDOT	Remote	
Rte 143 (Merrimac Trail) @ Rte 162 (2 <sup>nd</sup> St)	VDOT	Remote	
US 60 / Rte 5 (Capitol Landing Rd) @ Rte 162 (2 <sup>nd</sup> St)	VDOT	Remote	
Rte 143 (Merrimac Trail ) @ Rte 132	VDOT	Remote	
Rte 143 (Merrimac Trail ) @ Rochambeau Dr	VDOT	Remote	

<sup>\*</sup> Control Type: Remote or On-Site

<sup>\*\*</sup> C = Coordinated; U = Uncoordinated; TBC = Time-Base Coordinated







CMS

**Ⅲ** ID##



**I-64** 

**Exit 242** 





WB Traf. Ctrl. Personnel

Incident Location

WB Detour Direction

EB Road/Ramp Closure

WB Road/Ramp Closure

Ν

VA State

Plane

I-64 EASTBOUND	I-64 WESTBOUND		
TRAFFIC CONTROL POSTS	TRAFFIC CONTROL POSTS		
NONE	Post 1W – Close ramp indicated on map Post 2W – Close ramp indicated on map Post 3W – Facilitate left-turn traffic from I-64 WB ramp to US 60 WB Post 4W – Facilitate left-turn traffic US 60 WB onto Rte 199 (Humelsine Pkwy) WB		
DETOUR ROUTING INSTRUCTIONS	DETOUR ROUTING INSTRUCTIONS		
NONE	<ul> <li>Take Exit 243A for US 60</li> <li>Continue along the ramp for 1.3 mi.</li> <li>Take RIGHT exit to continue on US 60 WB</li> <li>Take LEFT to merge onto US 60 (Pocahontas Trail) WB</li> <li>Continue on US 60 (Pocahontas Trail) WB for 2.0 mi.</li> <li>Turn LEFT onto Rte 199 (Humelsine Pkwy) WB</li> <li>Continue on Rte 199 (Humelsine Pkwy) for 12.0 mi.</li> <li>Take RIGHT exit for the I-64 WB access ramp</li> </ul>		
CHANGEABLE MESSAGE SIGNS****	CHANGEABLE MESSAGE SIGNS****		
NONE	PCMS; I-64 WB, 1.0 mi. prior to Exit 243 Page 1: ROAD   CLOSED   AHEAD Page 2: FOLLOW   DETOUR CMS 64-W4; I-64 WB, 0.4 mi. prior to Exit 250B Page 1: ACCIDENT   ROAD CLOSED   AT EXIT 242 Page 2: USE   ALTERNATE   ROUTE		

# **COORDINATING AGENCIES**

VDOT TOC - Hampton Roads	James City County Emergency Communications	
VDOT - Williamsburg Residency	York-Poquoson-Williamsburg ECC	
Virginia State Police – Division 5		

Intersection	Operated By	Control Type*	Operation Type**
Rte 143 (Merrimac Trail) @ Ramp to Rte 199 (Humelsine Pkwy) EB	VDOT	Remote	
US 60 (Pocahontas Trail) @ Ramp from Rte 199 (Humelsine Pkwy) EB	VDOT		
Rte 199 (Humelsine Pkwy) @ Mounts Bay Rd & Quarterpath Rd	VDOT	Remote	U
Rte 199 (Humelsine Pkwy) @ Kingspoint Dr & S Henry St	VDOT	Remote	U
Rte 199 (Humelsine Pkwy) @ Brookwood Dr	VDOT	Remote	С
Rte 199 (Humelsine Pkwy) @ Rte 31 (Jamestown Rd)	VDOT	Remote	С
Rte 199 (Humelsine Pkwy) @ Rte 5 (John Tyler Hwy)	VDOT	Remote	С

<sup>\*</sup> Control Type: Remote or On-Site

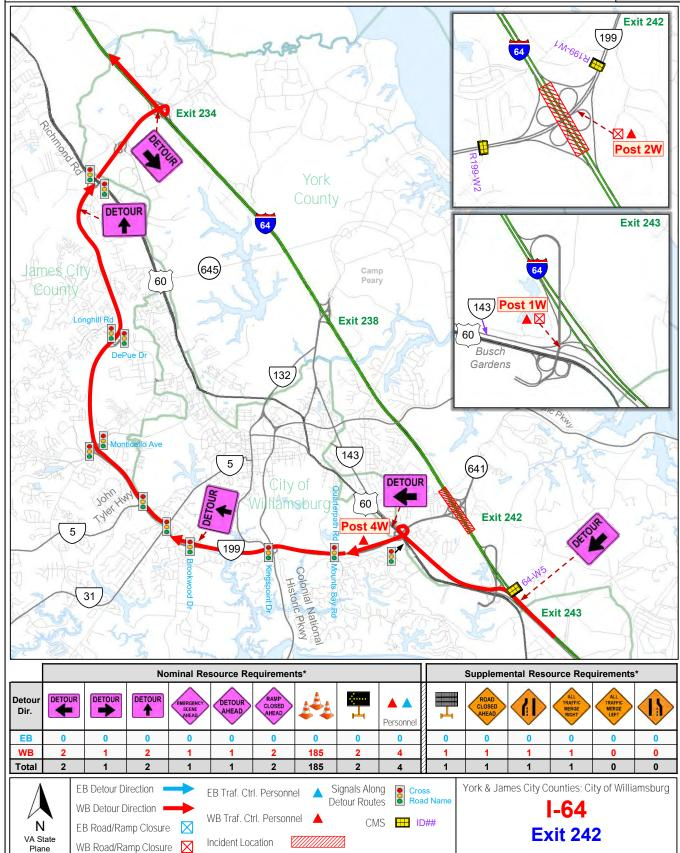






<sup>\*\*</sup> C = Coordinated; U = Uncoordinated; TBC = Time-Base Coordinated

Sheet 2 of 2









Sheet 1 of 2

I-64 EASTBOUND	I-64 WESTBOUND
TRAFFIC CONTROL POSTS	TRAFFIC CONTROL POSTS
NONE	Post 1W – Close ramp indicated on map Post 2W – Close ramp indicated on map Post 3W & 4W – Manage traffic at intersection indicated on map Post 5W & 6W – Manage traffic at intersection indicated on map
DETOUR ROUTING INSTRUCTIONS NONE	<ul> <li>DETOUR ROUTING INSTRUCTIONS</li> <li>Take Exit 243B for Rte 143 (Merrimac Trl) WB</li> <li>Continue along Rte 143 (Merrimac Trl) for 3.9 mi.</li> <li>Keep STRAIGHT for Rte 162 (2<sup>nd</sup> St) WB</li> <li>Continue along Rte 162 (2<sup>nd</sup> St) for 0.6 mi.</li> <li>Turn RIGHT onto US 60 / Rte 5 (Capitol Landing Rd) NB</li> <li>Continue along US 60 / Rte 5 (Capitol Landing Rd) for 1.3 mi.</li> <li>US 60 / Rte 5 (Capitol Landing Rd) NB becomes Rte 143 (Merrimac Trl) NB; continue along Rte 143 (Merrimac Trl) for 0.7 mi.</li> <li>Take RIGHT exit for the I-64 WB access ramp</li> </ul>
CHANGEABLE MESSAGE SIGNS****	CHANGEABLE MESSAGE SIGNS****
NONE	PCMS; I-64 WB, 1.0 mi. prior to Exit 243 Page 1: ROAD   CLOSED   AHEAD Page 2: FOLLOW   DETOUR CMS 64-W4; I-64 WB, 0.4 mi. prior to Exit 250B Page 1: ACCIDENT   ROAD CLOSED   AT EXIT 243 Page 2: USE   ALTERNATE   ROUTE

# **COORDINATING AGENCIES**

VDOT TOC - Hampton Roads	James City County Emergency Communications	
VDOT - Williamsburg Residency	York-Poquoson-Williamsburg ECC	
Virginia State Police – Division 5		

Intersection	Operated By	Control Type*	Operation Type**
Rte 143 (Merrimac Trail) @ Ramp to Rte 199 (Humelsine Pkwy) EB	VDOT	Remote	
Rte 143 (Merrimac Trail) @ Rte 641 (Penniman Rd)	VDOT	Remote	
Rte 143 (Merrimac Trail) @ James York Plaza Entrance	VDOT	Remote	
Rte 143 (Merrimac Trail) @ Rte 162 (2 <sup>nd</sup> St)	VDOT	Remote	
US 60 / Rte 5 (Capitol Landing Rd) @ Rte 162 (2 <sup>nd</sup> St)	VDOT	Remote	
Rte 143 (Merrimac Trail ) @ Rte 132	VDOT	Remote	
Rte 143 (Merrimac Trail ) @ Rochambeau Dr	VDOT	Remote	

<sup>\*</sup> Control Type: Remote or On-Site

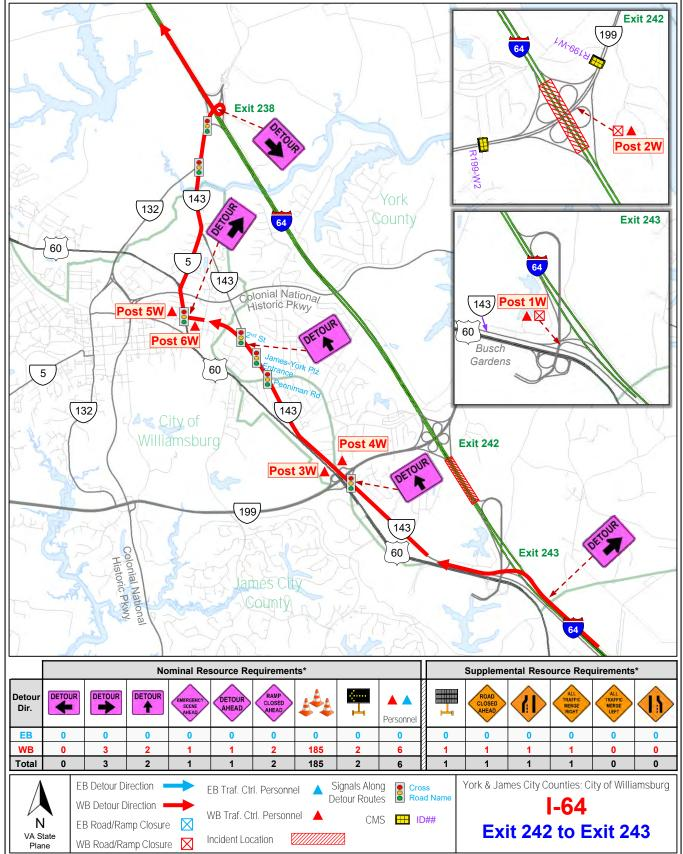
<sup>\*\*</sup> C = Coordinated; U = Uncoordinated; TBC = Time-Base Coordinated







Sheet 2 of 2









# **I-64 EASTBOUND**

#### TRAFFIC CONTROL POSTS

Post 1E – Close ramp indicated on map

Post 2E - Close ramp indicated on map

Post 3E – Facilitate left-turn traffic from Rte 143 (Merrimac Trail) SB onto Rte 143 (Merrimac Trail)

Post 4E – Facilitate left-turn traffic from Rte 143 (Merrimac Trail) SB onto Rte 199 (Humelsine Pkwy)

Post 5E - Close ramp indicated on map

### **DETOUR ROUTING INSTRUCTIONS**

- Take Exit 242A for Rte 199 (Humelsine Pkwy) WB toward Williamsburg/Jamestown
- Continue along Rte 199 (Humelsine Pkwy) for 1 mi.
- Take the ramp to Rte 143 (Merrimac Trail)
- Keep LEFT at the fork to Rte 143 (Merrimac Trail) EB toward Newport News
- Continue along Rte 143 (Merrimac Trail) for 5.9 mi.
- Take RIGHT onto the ramp to I-64 EB

# CHANGEABLE MESSAGE SIGNS\*\*\*\*

CMS 64-E7; I-64 EB, past Colonial National Historic Pkwy overpass, MM 241.2

Page 1: ROAD | CLOSED | AHEAD Page 2: FOLLOW | DETOUR

CMS 64-E8, 64-E9

Page 1: ACCIDENT | ROAD CLOSED | AT EXIT 242

Page 2: USE | ALTERNATE | ROUTE

CMS R199-W1. CMS R199-W2

Page 1: I-64 EB | CLOSED | AHEAD Page 2: USE | ALTERNATE | ROUTE

### **I-64 WESTBOUND**

TRAFFIC CONTROL POSTS

Post 1W – Facilitate left-turn traffic from Rte 238 (Yorktown Rd) NB onto Rte 143 (Jefferson Ave) WB

Post 2W – Close ramp indicated on map Post 3W – Close ramp indicated on map

#### **DETOUR ROUTING INSTRUCTIONS**

- Take Exit 247 for Rte 238 (Yorktown Rd) EB toward Yorktown
- Turn LEFT onto Rte 143 (Jefferson Ave) WB
- Continue along Rte 143 (Jefferson Ave) for 6.0 mi.
- Turn RIGHT to merge onto Rte 199 (Humelsine Pkwy) EB
- Continue along Rte 199 (Humelsine Pkwy) for 1.0 mi.
- Take RIGHT onto the ramp to I-64 WB

#### CHANGEABLE MESSAGE SIGNS\*\*\*\*

PCMS; I-64 WB, 1.0 mi. prior to Exit 247 Page 1: ROAD | CLOSED | AHEAD Page 2: FOLLOW | DETOUR

CMS 64-W1, 64-W4

Page 1: ACCIDENT | ROAD CLOSED | AT EXIT 247

Page 2: USE | ALTERNATE | ROUTE

CMS FTEUS-E1, FTEUS-W1, WARWK-N2, R17-N5, R17-

S6, JEFF-S2

Page 1: ACCIDENT | I-64 W CLOSED | AT EXIT 247

Page 2: USE | ALTERNATE | ROUTE

CMS YTOWN-E1 on Rte 238 (Yorktown Rd) EB, 0.2 mi

before ramp to I-64 EB

Page 1: ACCIDENT | RAMP TO I-64 W | CLOSED

Page 2: USE | ALTERNATE | ROUTE

#### COORDINATING AGENCIES

	VDOT TOC – Hampton Roads	James City County Emergency	
	VDOT TOC – Hampton Roads	Communications	
V/DOT M/SIIS - mare become Decision - mare	City of Newport News Communications		
	VDOT – Williamsburg Residency	Division (PD)	
	Virginia State Police – Division 5	York-Poquoson-Williamsburg ECC	

Intersection	Operated By	Control Type*	Operation Type**
Rte 143 (Jefferson Ave) @ Rte 238 (Yorktown Rd)	VDOT	Remote	
Rte 143 (Merrimac Trail) @ Ramp to Rte 199 (Humelsine Pkwy) EB	VDOT	Remote	

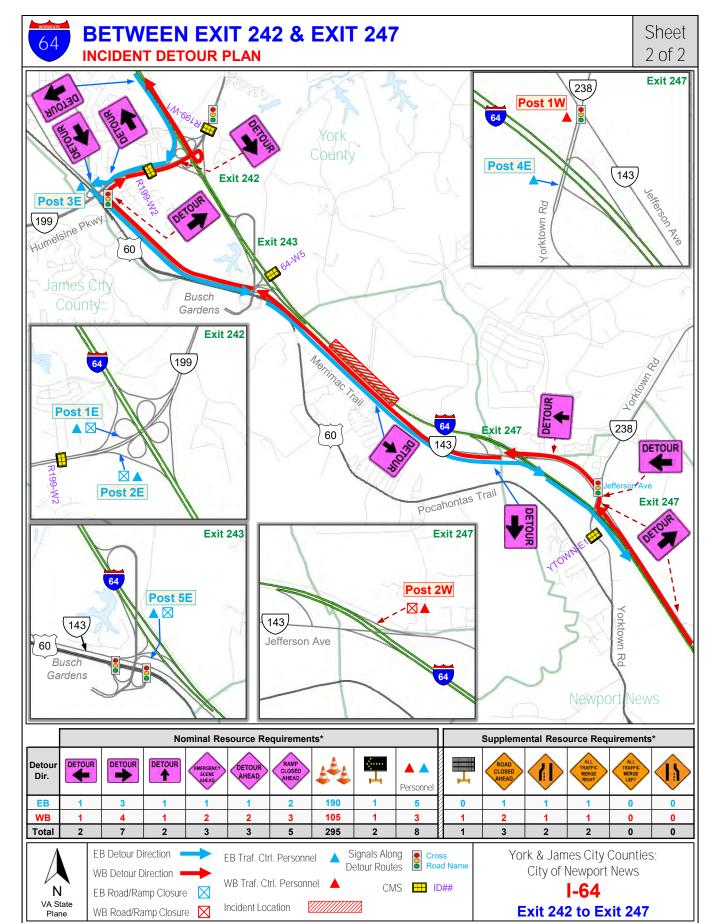
<sup>\*</sup> Control Type: Remote or On-Site

<sup>\*\*</sup> C = Coordinated; U = Uncoordinated; TBC = Time-Base Coordinated















Sheet 1 of 2

#### **I-64 EASTBOUND**

# TRAFFIC CONTROL POSTS

Post 1E - Close ramp indicated on map

Post 2E – Facilitate left-turn traffic from Rte 629 (Old Fredericksburg Rd) WB onto US 250 (Broad Street Rd) EB

Post 3E – Facilitate left-turn traffic from US 250 (Broad Street Rd) EB onto US 522 (Cross County Rd) NB

### **DETOUR ROUTING INSTRUCTIONS**

- Take Exit 152 to Rte 629 (Old Fredericksburg Rd)
- Turn RIGHT onto Rte 629 (Old Fredericksburg Rd)
   WB
- Continue along Rte 629 (Old Fredericksburg Rd) for 0.6 mi.
- Turn LEFT onto US 250 (Broad Street Rd) EB
- Continue along US 250 (Broad Street Rd) for 7.0 mi.
- Turn LEFT onto US 522 (Cross County Rd) NB
- Continue along US 522 (Cross County Rd) for 0.5 mi.
- Turn RIGHT to merge onto I-64 EB access ramp

#### CHANGEABLE MESSAGE SIGNS\*\*\*\*

PCMS; I-64 EB, 1.0 mi. prior to Exit 152 Page 1: ROAD | CLOSED | AHEAD Page 2: FOLLOW | DETOUR

PCMS; I-64 EB, 3.0 mi. prior to Exit 148
Page 1: ACCIDENT | ROAD | CLOSED

Page 2: USE | ALT | ROUTE

#### **I-64 WESTBOUND**

TRAFFIC CONTROL POSTS

Post 1W – Close ramp indicated on map and facilitate leftturn traffic from I-64 WB off-ramp onto US 522 (Cross County Rd) SB

Post 2W – Facilitate left-turn traffic from Rte 629 (Old Fredericksburg Rd) EB onto the ramp to I-64 WB

#### **DETOUR ROUTING INSTRUCTIONS**

- Take Exit 159 to US 522 (Cross County Rd) SB
- Turn LEFT onto US 522 (Cross County Rd) SB
- Continue along US 522 (Cross County Rd) for 0.5 mi.
- Turn RIGHT onto US 250 (Broad Street Rd) WB
- Continue along US 250 (Broad Street Rd) for 7.0 mi.
- Turn RIGHT onto Rte 629 (Old Fredericksburg Rd)
   FB
- Continue along Rte 629 (Old Fredericksburg Rd) for 0.6 mi.
- Turn LEFT onto I-64 WB access ramp

#### CHANGEABLE MESSAGE SIGNS\*\*\*\*

PCMS; I-64 WB, 1.0 mi. prior to Exit 159 Page 1: ROAD | CLOSED | AHEAD Page 2: FOLLOW | DETOUR

PCMS; I-64 WB, 5.0 mi. prior to Exit 159 Page 1: ACCIDENT | ROAD | CLOSED

Page 2: DETOUR | AHEAD

#### **COORDINATING AGENCIES**

	VDOT TOC – Richmond	Louisa County Communications	
l		Division	
l	Virginia State Police – Division 1		
l	Goochland County Sheriff's Dispatch		

Intersection	Operated By	Control Type*	Operation Type**
US 250 (Broad Street Rd) @ US 522 (Cross County Rd)	VDOT		

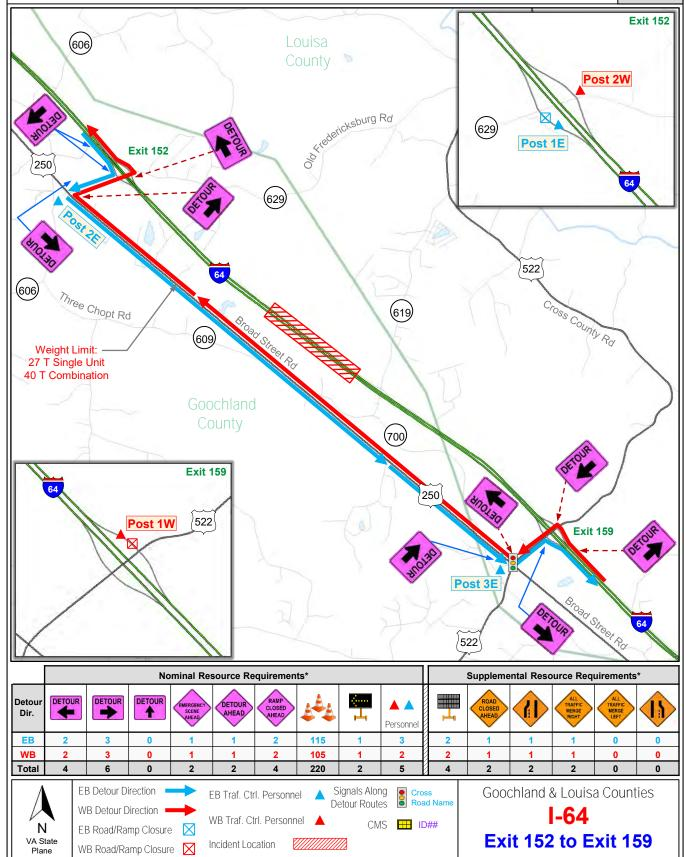
<sup>\*</sup> Control Type: Remote or On-Site







<sup>\*\*</sup> C = Coordinated; U = Uncoordinated; TBC = Time-Base Coordinated









# TRAFFIC CONTROL POSTS

Post 1E - Close ramp indicated on map

Post 2E – Facilitate left-turn traffic from US 522 (Cross County Rd) SB onto US 250 (Broad Street Rd) EB

Post 3E – Facilitate left-turn traffic from US 250 (Broad Street Rd) EB onto Rte 617 (Oilville Rd) NB

#### **DETOUR ROUTING INSTRUCTIONS**

- Take Exit 159 to US 522 (Cross County Rd) SB
- Turn RIGHT onto US 522 (Cross County Rd) SB
- Continue along US 522 (Cross County Rd) for 0.5 mi.
- Turn LEFT onto US 250 (Broad Street Rd) EB
- Continue along US 250 (Broad Street Rd) for 7.8 mi.
- Turn LEFT onto Rte 617 (Oilville Rd) NB
- Continue along Rte 617 (Oilville Rd) for 0.4 mi.
- Turn RIGHT to merge onto I-64 EB access ramp

#### CHANGEABLE MESSAGE SIGNS\*\*\*\*

PCMS; I-64 EB, 1.0 mi. prior to Exit 159 Page 1: ROAD | CLOSED | AHEAD Page 2: FOLLOW | DETOUR

PCMS; I-64 EB, 5.0 mi. prior to Exit 159
Page 1: ACCIDENT | ROAD | CLOSED

Page 2: DETOUR | AHEAD

#### **I-64 WESTBOUND**

Post 1W – Close ramp indicated on map and facilitate left turn from I-64 WB off-ramp onto Rte 617 (Oilville

Rd) SB

TRAFFIC CONTROL POSTS

Post 2W – Facilitate left-turn traffic from from US 522 (Cross County Rd) NB onto the ramp to I-64 WB

#### **DETOUR ROUTING INSTRUCTIONS**

- Take Exit 167 to Rte 617 (Oilville Rd) SB
- Turn LEFT onto Rte 617 (Oilville Rd) SB
- Continue along Rte 617 (Oilville Rd) for 0.6 mi.
- Turn RIGHT onto US 250 (Broad Street Rd) WB
- Continue along US 250 (Broad Street Rd) for 7.8 mi.
- Turn RIGHT onto US 522 (Cross County Rd) NB
- Continue along US 522 (Cross County Rd) for 0.7mi.
- Turn LEFT onto I-64 WB access ramp

#### CHANGEABLE MESSAGE SIGNS\*\*\*\*

PCMS; I-64 WB, 1.0 mi. prior to Exit 167 Page 1: ROAD | CLOSED | AHEAD Page 2: FOLLOW | DETOUR

PCMS; I-64 WB, 5.0 mi. prior to Exit 167 Page 1: ACCIDENT | ROAD | CLOSED

Page 2: DETOUR | AHEAD

#### **COORDINATING AGENCIES**

VDOT TOC – Richmond	Louisa County Communications	
	Division	
Virginia State Police – Division 1		
Goochland County Sheriff's Dispatch		

Intersection	Operated By	Control Type*	Operation Type**
US 250 (Broad Street Rd) @ US 522 (Cross County Rd)	VDOT		
US 250 (Broad Street Rd) @ Rte 617 (Oilville Rd)	VDOT	On-Site	U

<sup>\*</sup> Control Type: Remote or On-Site








<sup>\*\*</sup> C = Coordinated; U = Uncoordinated; TBC = Time-Base Coordinated











# TRAFFIC CONTROL POSTS

Post 1E– Facilitate thru traffic from I-64 EB off-ramp to I-64 EB on-ramp

#### **DETOUR ROUTING INSTRUCTIONS**

- Take Exit 205 toward Bottoms Br/Quinton and keep LEFT
- Continue STRAIGHT to take the I-64 EB access ramp toward Norfolk

# CHANGEABLE MESSAGE SIGNS\*\*\*\*

PCMS; I-64 EB, 1.0 mi. prior to Exit 205
Page 1: ROAD | CLOSED | AHEAD
Page 2: FOLLOW | DETOUR

PCMS; I-64 EB, 0.5 mi. prior to Exit 200
Page 1: ACCIDENT | ROAD | CLOSED

Page 2: USE | ALT | ROUTE

CMS I-295 SB MM 36.1, CMS I-95 NB MM 46.1

Page 1: ACCIDENT | I-64 E CLOSED | AT EXIT 205

Page 2: USE | ALTERNATE | ROUTE

#### **I-64 WESTBOUND**

TRAFFIC CONTROL POSTS

Post 1W – Close ramp indicated on map

Post 2W – Close ramp indicated on map

Post 3W – Facilitate left-turn traffic from Rte 106 (Emmaus Church Rd) NB onto Rte 249 (New Kent Hwy) WB

#### **DETOUR ROUTING INSTRUCTIONS**

- Take Exit 211 for Rte 106 toward Talleysville/Roxbury
- Turn RIGHT onto Rte 106 (Emmaus Church Rd) NB
- Continue along Rte 106 (Emmaus Church Rd) for 1.4 mi.
- Turn LEFT onto Rte 249 (New Kent Hwy) WB
- Continue along Rte 249 (New Kent Hwy) for 6.6 mi.
- Take ramp to I-64 WB toward Richmond

#### CHANGEABLE MESSAGE SIGNS\*\*\*\*

PCMS; I-64 WB, 1.0 mi. prior to Exit 211
Page 1: ROAD | CLOSED | AHEAD
Page 2: FOLLOW | DETOUR

PCMS; I-64 WB, 2.0 mi. prior to Exit 214 Page 1: ACCIDENT | ROAD | CLOSED

Page 2: USE | ALT | ROUTE

# **COORDINATING AGENCIES**

VDOT TOC - Richmond	
New Kent Co. Communications Center	
Virginia State Police - Division 1	

Intersection	Operated By	Control Type*	Operation Type**
I-64 EB off-ramp @ Rte 249 (New Kent Hwy)	VDOT	On-Site	U

<sup>\*</sup> Control Type: Remote or On-Site







<sup>\*\*</sup> C = Coordinated; U = Uncoordinated; TBC = Time-Base Coordinated







Plane

Sheet 1 of 2

#### **I-64 EASTBOUND**

# TRAFFIC CONTROL POSTS

Post 1E – Close ramp indicated on map

Post 2E - Close ramp indicated on map

Post 3E – Facilitate left-turn traffic from Rte 33 (New Kent Hwy) SB onto US 60 (Pocahontas Trail) EB

Post 4E – Facilitate left-turn traffic from US 60 (Pocahontas Trail) EB onto Rte 106 (Emmaus Church Rd) NB

#### **I-64 WESTBOUND**

TRAFFIC CONTROL POSTS

Post 1E – Close ramp indicated on map and facilitate leftturn traffic from I-64 WB off-ramp onto Rte 106 (Emmaus Church Rd) SB

Post 2E – Close ramp indicated on map

#### **DETOUR ROUTING INSTRUCTIONS**

- Take Exit 205 toward Bottoms Br/Quinton
- Keep RIGHT toward Rte 33 (New Kent Hwy) SB
- Continue along Rte 33 (New Kent Hwy) for 0.2 mi.
- Turn LEFT onto US 60 (Pocahontas Trail) EB
- Continue along US 60 (Pocahontas Trail) for 4.0 mi.
- Turn LEFT onto Rte 106 (Emmaus Church Rd) NB
- Continue along Rte 106 (Emmaus Church Rd) for 3.0 mi.
- Turn RIGHT onto I-64 EB access ramp

### **DETOUR ROUTING INSTRUCTIONS**

- Take Exit 211 for Rte 106 toward Talleysville/Roxbury
- Turn LEFT at Rte 106 (Emmaus Church Rd) SB
- Continue along Rte 106 (Emmaus Church Rd) for 3.2 mi.
- Turn RIGHT onto US 60 (Pocahontas Trail) WB
- Continue along US 60 (Pocahontas Trail) for 4.0 mi.
- Turn RIGHT onto Rte 33 (New Kent Hwy) NB
- Continue along Rte 33 (New Kent Hwy) for 0.2 mi.
- Take the I-64 WB access ramp

# CHANGEABLE MESSAGE SIGNS\*\*\*\*

PCMS; I-64 EB, 1.0 mi. prior to Exit 205 Page 1: ROAD | CLOSED | AHEAD Page 2: FOLLOW | DETOUR

CMS; I-295 SB, prior to Exit 34 Rte 614 (Creighton Rd), MM

36.1

CMS; I-95 NB, prior to Rte 626 (Tavern Rd), MM 46.1
Page 1: ACCIDENT | ROAD CLOSED | AT EXIT 205

Page 2: USE | ALTERNATE | ROUTE

#### CHANGEABLE MESSAGE SIGNS\*\*\*\*

PCMS; I-64 WB, 1.0 mi. prior to Exit 211
Page 1: ROAD | CLOSED | AHEAD
Page 2: FOLLOW | DETOUR

CMS 64-W7; I-64 WB, 1.0 mi. prior to Exit 234, MM 235.5 Page 1: ACCIDENT | ROAD CLOSED | AT EXIT 211

Page 2: USE | ALTERNATE | ROUTE

#### COORDINATING AGENCIES

VDOT Richmond TOC	New Kent County Police	
VDOT Ashland Residency	New Kent County Public Works	
Virginia State Police		

Intersection	Operated By	Control Type*	Operation Type**
Rte 249 (New Kent Hwy) @ US 60 (Pocahontas Trail)	VDOT		
Rte 106 (Emmaus Church Rd) @ US 60 (Pocahontas Trail)	VDOT		

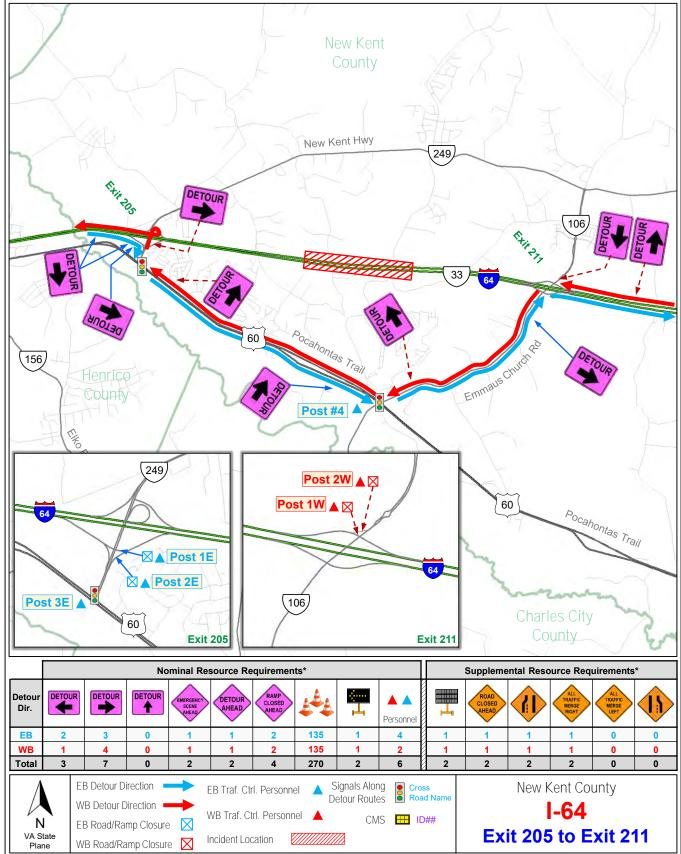
<sup>\*</sup> Control Type: Remote or On-Site







<sup>\*\*</sup> C = Coordinated; U = Uncoordinated; TBC = Time-Base Coordinated









Sheet 1 of 2

#### **I-64 EASTBOUND**

# TRAFFIC CONTROL POSTS

Post #1 – Close ramp indicated on map

Post #2 - Close ramp indicated on map

Post #3 – Facilitate left-turn traffic from Rte 106 (Emmaus Church Rd) SB onto the I-64 EB access ramp

#### **DETOUR ROUTING INSTRUCTIONS**

- Take Exit 205 toward Bottoms Br/Quinton and keep LEFT
- Turn LEFT for Rte 249 (New Kent Hwy) EB
- Continue along Rte 249 (New Kent Hwy) for 6.9 mi.
- Turn RIGHT onto Rte 106 (Emmaus Church Rd) SB
- Continue along Rte 106 (Emmaus Church Rd) for 1.7
- Turn LEFT to take the I-64 EB access ramp toward Norfolk

#### CHANGEABLE MESSAGE SIGNS\*\*\*\*

PCMS; I-64 EB, 1.0 mi. prior to Exit 205 Page 1: ROAD | CLOSED | AHEAD Page 2: FOLLOW | DETOUR

CMS; I-295 SB, prior to Exit 34 Rte 614 (Creighton Rd), MM

36.1

CMS; I-95 NB, prior to Rte 626 (Tavern Rd), MM 46.1

Page 1: ACCIDENT | ROAD CLOSED | AT EXIT 205

Page 2: USE | ALTERNATE | ROUTE

#### **I-64 WESTBOUND**

TRAFFIC CONTROL POSTS

Post #4 - Close ramp indicated on map

Post #5 - Close ramp indicated on map

Post #6 – Facilitate left-turn traffic from Rte 106 (Emmaus Church Rd) NB onto Rte 249 (New Kent Hwy) WB

#### **DETOUR ROUTING INSTRUCTIONS**

- Take Exit 211 for Rte 106 toward Talleysville/Roxbury
- Turn RIGHT onto Rte 106 (Emmaus Church Rd) NB
- Continue along Rte 106 (Emmaus Church Rd) for 1.4 mi.
- Turn LEFT onto Rte 249 (New Kent Hwy) WB
- Continue along Rte 249 (New Kent Hwy) for 6.6 mi.
- Take ramp to I-64 WB toward Richmond

# CHANGEABLE MESSAGE SIGNS\*\*\*\*

PCMS; I-64 WB, 1.0 mi. prior to Exit 211 Page 1: ROAD | CLOSED | AHEAD Page 2: FOLLOW | DETOUR

CMS 64-W7; I-64 WB, 1.0 mi. prior to Exit 234, MM 235.5 Page 1: ACCIDENT | ROAD CLOSED | AT EXIT 211

Page 2: USE | ALTERNATE | ROUTE

# **COORDINATING AGENCIES**

VDOT Richmond TOC	New Kent County Police	
VDOT Ashland Residency	New Kent County Public Works	
Virginia State Police		

Intersection	Operated By	Control Type*	Operation Type**
Rte 249 (New Kent Hwy) @ US 60 (Pocahontas Trail)	VDOT		
Rte 106 (Emmaus Church Rd) @ US 60 (Pocahontas Trail)	VDOT		

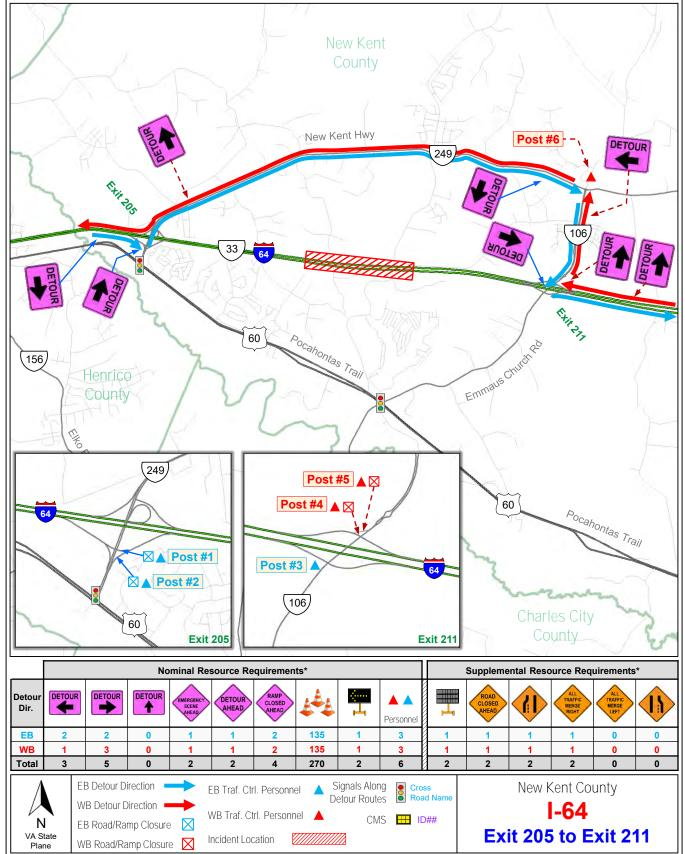
<sup>\*</sup> Control Type: Remote or On-Site







<sup>\*\*</sup> C = Coordinated; U = Uncoordinated; TBC = Time-Base Coordinated









#### TRAFFIC CONTROL POSTS

Post 1E – Facilitate thru traffic from I-64 EB off-ramp onto the I-64 EB on-ramp

#### **DETOUR ROUTING INSTRUCTIONS**

- Take Exit 211 for Rte 106 (Emmaus Church Rd) toward Talleysvida/Roxbury
- Continue STRAIGHT to take the I-64 EB access ramp toward Norfolk

#### CHANGEABLE MESSAGE SIGNS\*\*\*\*

PCMS; I-64 EB, 1.0 mi. prior to Exit 211
Page 1: ROAD | CLOSED | AHEAD
Page 2: FOLLOW | DETOUR
PCMS; I-64 EB, 5.0 mi. prior to 211
Page 1: ACCIDENT | ROAD | CLOSED

Page 2: DETOUR | AHEAD

#### **I-64 WESTBOUND**

TRAFFIC CONTROL POSTS

Post 1W – Facilitate thru traffic from I-64 WB off-ramp onto the I-64 WB on-ramp

#### **DETOUR ROUTING INSTRUCTIONS**

- Take Exit 211 for Rte 106 toward Talleysville/Roxbury
- Continue STRAIGHT to take the I-64 WB access ramp

#### CHANGEABLE MESSAGE SIGNS\*\*\*\*

PCMS; I-64 WB, 1.0 mi. prior to Exit 211
Page 1: ROAD | CLOSED | AHEAD
Page 2: FOLLOW | DETOUR
PCMS; I-64 WB, 2.0 mi. prior to Exit 214
Page 1: ACCIDENT | ROAD | CLOSED

Page 1: ACCIDENT | ROAD | CLOSE Page 2: USE | ALT | ROUTE

#### **COORDINATING AGENCIES**

VDOT TOC - Richmond	
New Kent Co. Communications Center	
Virginia State Police - Division 1	













Sheet 1 of 2

# **I-64 EASTBOUND**

# **I-64 WESTBOUND**

#### TRAFFIC CONTROL POSTS

### Post 1E - Close ramp indicated on map

Post 2E – Facilitate left-turn traffic from Rte 106 (Emmaus Church Rd) SB onto US 60 (Pocahontas Trail) EB

Post 3E – Facilitate left-turn traffic from US 60 (Pocahontas Trail) EB onto Rte 155 (N Courthouse Rd) NB

# TRAFFIC CONTROL POSTS

Post 1W – Facilitate left-turn traffic from Rte 106 (Emmaus Church Rd) NB onto the I-64 WB access ramp

Post 2W - Close ramp indicated on map

#### **DETOUR ROUTING INSTRUCTIONS**

- Take Exit 211 for Rte 106 toward Talleysville/Roxbury
- Turn RIGHT at Rte 106 (Emmaus Church Rd) SB
- Continue along Rte 106 (Emmaus Church Rd) for 3.1 mi.
- Turn LEFT onto US 60 (Pocahontas Trail) EB
- Continue along US 60 (Pocahontas Trail) for 4.0 mi.
- Turn LEFT onto Rte 155 (N Courthouse Rd) NB
- Continue along Rte 155 (N Courthouse Rd) for 3.8 mi
- Turn RIGHT to take the I-64 EB access ramp toward Norfolk

#### **DETOUR ROUTING INSTRUCTIONS**

- Take Exit 214 to Rte 155 toward New Kent Courthouse/Providence Forge
- Turn LEFT at Rte 155 (N Courthouse Rd) SB
- Continue along Rte 155 (Courthouse Rd) for 4.0 mi.
- Turn RIGHT onto US 60 (Pocahontas Trail) WB
- Continue along US 60 (Pocahontas Trail) for 4.0 mi.
  Turn RIGHT onto Rte 106 (Emmaus Church Rd) NB
- Continue along Rte 106 (Emmaus Church Rd) for 3.1
- Turn LEFT to take the I-64 WB access ramp toward Richmond

#### CHANGEABLE MESSAGE SIGNS\*\*\*\*

PCMS; I-64 EB, MM 209

Page 1: ROAD | CLOSED | AHEAD Page 2: FOLLOW | DETOUR

CMS; I-295 SB, prior to Exit 34 Rte 614 (Creighton Rd), MM

36.1

CMS; I-95 NB, prior to Rte 626 (Tavern Rd), MM 46.1 Page 1: ACCIDENT | ROAD CLOSED | AT EXIT 211

Page 2: USE | ALTERNATE | ROUTE

#### CHANGEABLE MESSAGE SIGNS\*\*\*\*

PCMS; I-64 WB, MM 216

Page 1: ROAD | CLOSED | AHEAD Page 2: FOLLOW | DETOUR

CMS 64-W7; I-64 WB, 1.0 mi. prior to Exit 234, MM 235.5 Page 1: ACCIDENT | ROAD CLOSED | AT EXIT 214

Page 2: USE | ALTERNATE | ROUTE

#### COORDINATING AGENCIES

VDOT Richmond TOC	New Kent County Police	
VDOT Ashland Residency	New Kent County Public Works	
Virginia State Police		

Intersection	Operated By	Control Type*	Operation Type**
Rte 106 (Emmaus Church Rd) @ US 60 (Pocahontas Trail)	VDOT		
Rte 155 (N Courthouse Rd) @ US 60 (Pocahontas Trail)	VDOT		

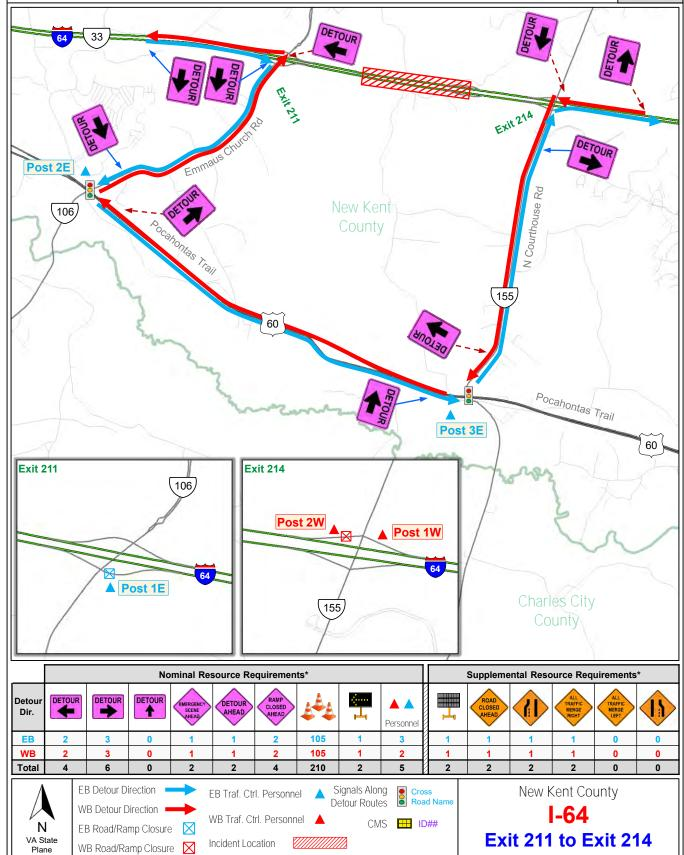
<sup>\*</sup> Control Type: Remote or On-Site







<sup>\*\*</sup> C = Coordinated; U = Uncoordinated; TBC = Time-Base Coordinated









# TRAFFIC CONTROL POSTS

Post 1E – Close ramp indicated on map and facilitate leftturn traffic from the I-64 EB off-ramp onto Rte 106 (Emmaus Church Rd) NB

Post 2E – Facilitate left-turn traffic from Rte 155 (N Courthouse Rd) SB onto the I-64 EB access-ramp

#### **I-64 WESTBOUND**

TRAFFIC CONTROL POSTS

Post 1W - Close ramp indicated on map

Post 2W – Facilitate left-turn traffic from Rte 155 (N Courthouse Rd) NB onto Rte 249 (New Kent Hwy) WB

Post 3W – Facilitate left-turn traffic from Rte 249 (New Kent Hwy) WB onto Rte 106 (Emmaus Church Rd) SB

### **DETOUR ROUTING INSTRUCTIONS**

- Take Exit 211 for Rte 106 (Emmaus Church Rd)
- Turn LEFT onto Rte 106 (Emmaus Church Rd) NB
- Continue along Rte 106 (Emmaus Church Rd) for 1.6
  mi
- At the third traffic circle, take the 1<sup>st</sup> RIGHT onto Rte 249 (New Kent Hwy) EB
- Continue along Rte 249 (New Kent Hwy) for 3.7 mi.
- Turn RIGHT onto Rte 155 (N Courthouse Rd) SB
- Continue along Rte 155 (N Courthouse Rd) for 2.1 mi
- Turn LEFT to take the I-64 EB access ramp

# **DETOUR ROUTING INSTRUCTIONS**

- Take Exit 214 for Rte 155 toward New Kent Courthouse/Providence Forge
- Turn RIGHT onto Rte 155 (N Courthouse Rd) NB
- Continue along Rte 155 (N Courthouse Rd) for 2.2 mi.
- Turn LEFT onto Rte 249 (New Kent Hwy) WB
- Continue along Rte 249 (New Kent Hwy) for 3.7 mi.
- At the traffic circle, take the 3<sup>rd</sup> exit onto Rte 106 (Emmaus Church Rd) SB
- Continue along Rte 106 (Emmaus Church Rd) for 1.4 mi.
- Keep RIGHT and take the I-64 WB access ramp

#### CHANGEABLE MESSAGE SIGNS\*\*\*\*

PCMS: I-64 EB. MM 209

Page 1: ROAD | CLOSED | AHEAD Page 2: FOLLOW | DETOUR

CMS; I-295 SB, prior to Exit 34 Rte 614 (Creighton Rd), MM

36.1

CMS; I-95 NB, prior to Rte 626 (Tavern Rd), MM 46.1 Page 1: ACCIDENT | ROAD CLOSED | AT EXIT 211

Page 2: USE | ALTERNATE | ROUTE

#### CHANGEABLE MESSAGE SIGNS\*\*\*\*

PCMS: I-64 WB, MM 216

Page 1: ROAD | CLOSED | AHEAD

Page 2: FOLLOW | DETOUR

CMS 64-W7; I-64 WB, 1.0 mi. prior to Exit 234, MM 235.5 Page 1: ACCIDENT | ROAD CLOSED | AT EXIT 214

Page 2: USE | ALTERNATE | ROUTE

#### COORDINATING AGENCIES

VDOT Richmond TOC	New Kent County Police	
VDOT Ashland Residency	New Kent County Public Works	
Virginia State Police		

Intersection	Operated By	Control Type*	Operation Type**
Rte 106 (Emmaus Church Rd) @ US 60 (Pocahontas Trail)	VDOT		
Rte 155 (N Courthouse Rd) @ US 60 (Pocahontas Trail)	VDOT		

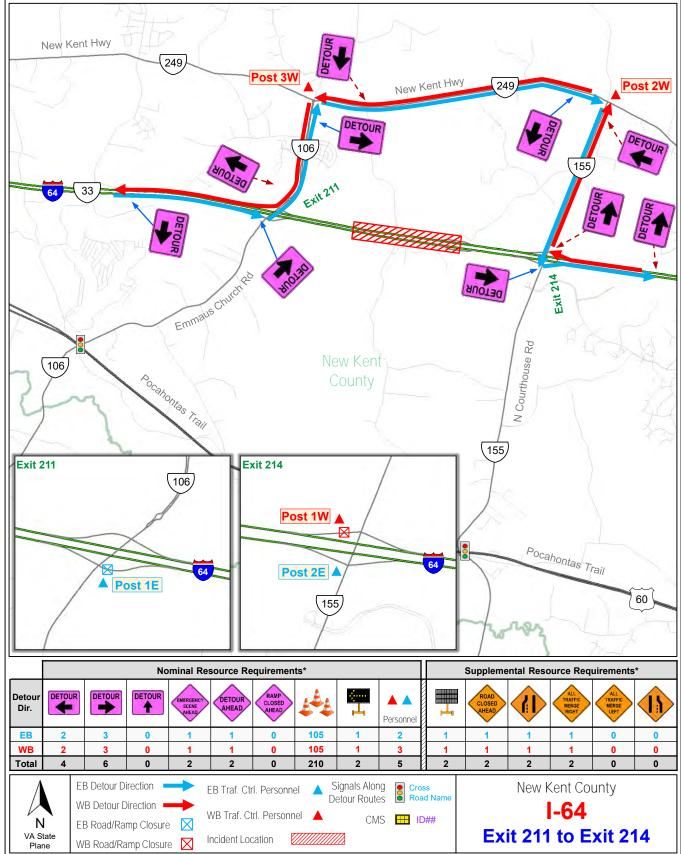
<sup>\*</sup> Control Type: Remote or On-Site







<sup>\*\*</sup> C = Coordinated; U = Uncoordinated; TBC = Time-Base Coordinated









### TRAFFIC CONTROL POSTS

Post 1E – Facilitate thru traffic from I-64 EB off-ramp onto the I-64 EB on-ramp

#### **DETOUR ROUTING INSTRUCTIONS**

- Take Exit 214 for Rte 155 (N Courthouse Rd) toward New Kent/Providence Forge
- Continue STRAIGHT to take the I-64 EB access ramp toward Norfolk

#### CHANGEABLE MESSAGE SIGNS\*\*\*\*

PCMS; I-64 EB, 1.0 mi. prior to Exit 214
Page 1: ROAD | CLOSED | AHEAD
Page 2: FOLLOW | DETOUR
PCMS; I-64 EB, 1.5 mi. prior to 211
Page 1: ACCIDENT | ROAD | CLOSED

Page 2: USE | ALT | ROUTE

#### **I-64 WESTBOUND**

TRAFFIC CONTROL POSTS

Post 1W – Facilitate thru traffic from I-64 WB off-ramp onto the I-64 WB on-ramp

#### **DETOUR ROUTING INSTRUCTIONS**

- Take Exit 214 for Rte 155 (N Courthouse Rd) toward New Kent/Providence Forge
- Continue STRAIGHT to take the I-64 WB access ramp

#### CHANGEABLE MESSAGE SIGNS\*\*\*\*

PCMS; I-64 WB, 1.0 mi. prior to Exit 214 Page 1: ROAD | CLOSED | AHEAD Page 2: FOLLOW | DETOUR PCMS; I-64 WB, 5.0 mi. prior to Exit 214

PCMS; I-64 WB, 5.0 mi. prior to Exit 214

Page 1: ACCIDENT | ROAD | CLOSED

Page 2: DETOUR | AHEAD

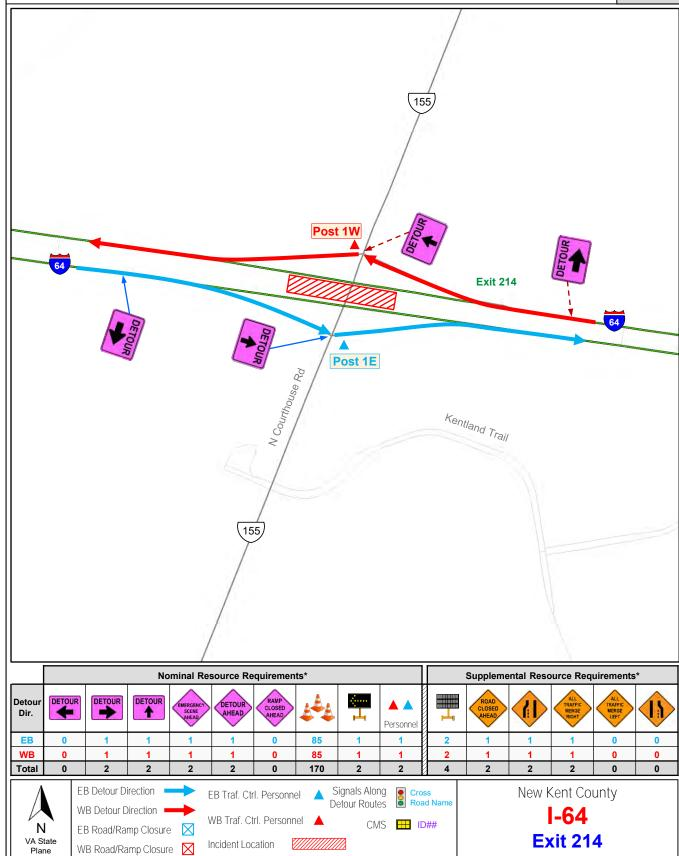
#### COORDINATING AGENCIES

VDOT TOC - Richmond	
New Kent Co. Communications Center	
Virginia State Police - Division 1	















Sheet 1 of 2

# **I-64 EASTBOUND**

# TRAFFIC CONTROL POSTS

Post 1E – Close ramp indicated on map and facilitate leftturn traffic from the I-64 EB off-ramp onto Rte 155 (N Courthouse Rd) NB

#### **DETOUR ROUTING INSTRUCTIONS**

- Take Exit 214 for Rte 155 toward New Kent Courthouse/Providence Forge
- Turn LEFT at Rte 155 (N Courthouse Rd) NB
- Continue along Rte 155 (N Courthouse Rd) for 2.2 mi
- Turn RIGHT onto Rte 249 (New Kent Hwy) EB
- Continue along Rte 249 (New Kent Hwy) for 8.0 mi.
- Turn RIGHT onto Rte 33 (Eltham Rd) SB
- Continue along Rte 33 (Eltham Rd) for 2.7 mi.
- Stay STRAIGHT to take the I-64 EB access ramp toward Norfolk

#### **CHANGEABLE MESSAGE SIGNS\*\*\*\***

PCMS; I-64 EB, MM 212

Page 1: I-64 EB | CLOSED | AHEAD

Page 2: FOLLOW | DETOUR

CMS; I-295 SB, prior to Exit 34 Rte 614 (Creighton Rd), MM

36.1

CMS; I-95 NB, prior to Rte 626 (Tavern Rd), MM 46.1

Page 1: I-64 EB | CLOSED | AT EXIT 214 Page 2: USE | ALTERNATE | ROUTE

#### **I-64 WESTBOUND**

TRAFFIC CONTROL POSTS

Post 1W - Close ramp indicated on map

Post 2W – Facilitate left-turn traffic from Rte 33 (Eltham Rd) NB onto Rte 249 (New Kent Hwy) WB

Post 3W – Facilitate left-turn traffic from Rte 249 (New Kent Hwy) WB onto Rte 155 (N Courthouse Rd) SB

#### **DETOUR ROUTING INSTRUCTIONS**

- Take Exit 220 toward Rte 33 EB (West Point)
- Continue along Rte 33 (Eltham Rd) for 2.7 mi.
- Turn LEFT onto Rte 249 (New Kent Hwy) WB
- Continue along Rte 249 (New Kent Hwy) for 8.0 mi.
- Turn LEFT onto Rte 155 (N Courthouse Rd) SB
- Continue along Rte 155 (N Courthouse Rd) for 2.0 mi.
- Turn RIGHT to take the I-64 WB access ramp

#### **CHANGEABLE MESSAGE SIGNS\*\*\*\***

PCMS; I-64 WB, MM 222

Page 1: I-64 WB | CLOSED | AHEAD

Page 2: FOLLOW | DETOUR

CMS 64-W7; I-64 WB, MM 235.5, 1.0 mi. prior to Exit 234

Page 1: I-64 WB | CLOSED | AT EXIT 220 Page 2: USE | ALTERNATE | ROUTE

# **COORDINATING AGENCIES**

VDOT Richmond TOC	New Kent County Police	
VDOT Ashland Residency	New Kent County Public Works	
Virginia State Police		

Intersection	Operated By	Control Type*	Operation Type**
Rte 155 (N Courthouse Rd) @ US 60 (Pocahontas Trail)	VDOT		
Rte 249 (New Kent Hwy) @ Rte 33 (Eltham Rd)	VDOT		

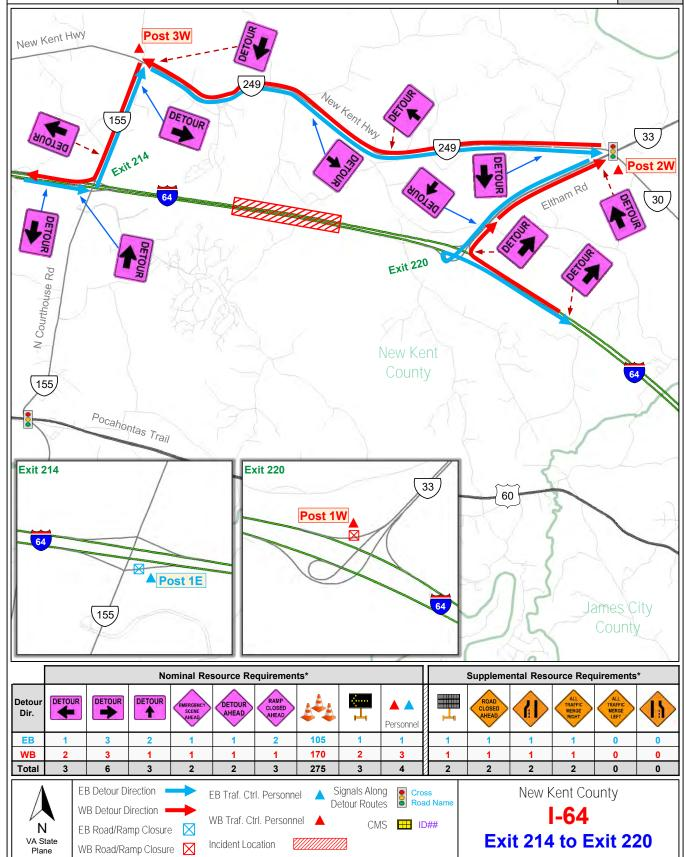
<sup>\*</sup> Control Type: Remote or On-Site







<sup>\*\*</sup> C = Coordinated; U = Uncoordinated; TBC = Time-Base Coordinated









# **I-64 EASTBOUND** TRAFFIC CONTROL POSTS

Post 1E – Close ramp indicated on map

#### **DETOUR ROUTING INSTRUCTIONS**

- Take Exit 220 toward West Point
- Continue along Rte 33 (Eltham Rd) for 3.5 mi.
- Turn RIGHT onto Rte 30 (New Kent Hwy) SB
- Continue along Rte 30 (New Kent Hwy) for 6.5 mi.
- Keep RIGHT to take the I-64 EB access ramp toward Norfolk

# CHANGEABLE MESSAGE SIGNS\*\*\*\*

PCMS; I-64 EB, MM 218

Page 1: I-64 EB | CLOSED | AHEAD

Page 2: FOLLOW | DETOUR

CMS; I-295 SB, prior to Exit 34 Rte 614 (Creighton Rd), MM

36.1

CMS; I-95 NB, prior to Rte 626 (Tavern Rd), MM 46.1

Page 1: I-64 EB | CLOSED | AT EXIT 220 Page 2: USE | ALTERNATE | ROUTE

#### **I-64 WESTBOUND**

TRAFFIC CONTROL POSTS

Post 1W – Close ramp indicated on map Post 2W – Facilitate left-turn traffic from Rte 30 (Old Stage Rd/New Kent Hwy) WB onto Rte 33 (Eltham Rd)

#### **DETOUR ROUTING INSTRUCTIONS**

- Take Exit 227 toward West Point/Toano
- Keep RIGHT to follow Rte 30 NB (Old Stage Rd) toward Barhamsville and West Point
- Continue along Rte 30 (Old Stage Rd) for 6.5 mi.
- Turn LEFT at Rte 33 (Eltham Rd) WB
- Continue along Rte 33 (Eltham Rd) for 2.9 mi.
- Keep RIGHT to take the I-64 WB access ramp toward Richmond

#### CHANGEABLE MESSAGE SIGNS\*\*\*\*

PCMS; I-64 WB, MM 229

Page 1: I-64 WB | CLOSED | AHEAD

Page 2: FOLLOW | DETOUR

CMS 64-W7; I-64 WB, 1.0 mi before Exit 234, MM 235.5

CMS 64-W6; CMS 64-W5

Page 1: I-64 WB | CLOSED | AT EXIT 227 Page 2: USE | ALTERNATE | ROUTE

### **COORDINATING AGENCIES**

VDOT Richmond TOC	New Kent County Police	James City County Public Works
VDOT Ashland Residency	New Kent County Public Works	
Virginia State Police	James City County Police	

Intersection	Operated By	Control Type*	Operation Type**
Rte 249 (New Kent Hwy) @ Rte 33 (Eltham Rd)	VDOT		
Rte 30 (Barhamsville Rd) @ US 60 (Richmond Rd/Rochambeau Dr)	VDOT		

<sup>\*</sup> Control Type: Remote or On-Site







<sup>\*\*</sup> C = Coordinated; U = Uncoordinated; TBC = Time-Base Coordinated







Incident Location

WB Road/Ramp Closure

VA State

Plane

# TRAFFIC CONTROL POSTS

Post 1E - Close ramp indicated on map

Post 2E - Close ramp indicated on map

Post 3E – Facilitate left-turn traffic from Rte 143 (Merrimac Trail) SB onto Rte 143 (Merrimac Trail)

Post 4E – Facilitate left-turn traffic from Rte 143 (Merrimac Trail) SB onto Rte 199 (Humelsine Pkwy)

Post 5E - Close ramp indicated on map

#### **DETOUR ROUTING INSTRUCTIONS**

- Take Exit 242A for Rte 199 (Humelsine Pkwy) WB toward Williamsburg/Jamestown
- Continue along Rte 199 (Humelsine Pkwy) for 1 mi.
- Take the ramp to Rte 143 (Merrimac Trail)
- Keep LEFT at the fork to Rte 143 (Merrimac Trail) EB toward Newport News
- Continue along Rte 143 (Merrimac Trail) for 5.9 mi.
- Take RIGHT onto the ramp to I-64 EB

#### CHANGEABLE MESSAGE SIGNS\*\*\*\*

CMS 64-E7 on I-64 EB, past Colonial National Historic Pkwy

overpass, MM 241.2

Page 1: ROAD | CLOSED | AHEAD Page 2: FOLLOW | DETOUR CMS R199-W1, CMS R199-W2

Page 1: ACCIDENT | I-64 E CLOSED | AT EXIT 242

Page 2: USE | ALTERNATE | ROUTE

#### **I-64 WESTBOUND**

TRAFFIC CONTROL POSTS

Post 1W – Facilitate left-turn traffic from Rte 238 (Yorktown Rd) NB onto Rte 143 (Jefferson Ave) WB

Post 2W - Close ramp indicated on map

Post 3W - Close ramp indicated on map

#### **DETOUR ROUTING INSTRUCTIONS**

- Take Exit 247 for Rte 238 (Yorktown Rd) EB toward Yorktown
- Turn LEFT onto Rte 143 (Jefferson Ave) WB
- Continue along Rte 143 (Jefferson Ave) for 6.0 mi.
- Turn RIGHT to merge onto Rte 199 (Humelsine Pkwy) EB
- Continue along Rte 199 (Humelsine Pkwy) for 1.0 mi.
- Take RIGHT onto the ramp to I-64 WB

#### CHANGEABLE MESSAGE SIGNS\*\*\*\*

PCMS; I-64 WB, MM 249.0

Page 1: ROAD | CLOSED | AHEAD

Page 2: FOLLOW | DETOUR

CMS YTOWN-E1 on Rte 238 (Yorktown Rd) EB, 0.2 mi

before ramp to I-64 EB

Page 1: ACCIDENT | I-64 W CLOSED | AT EXIT 247

Page 2: EXPECT | DELAYS | USE ALT ROUTE

#### COORDINATING AGENCIES

VDOT TOC – Hampton Roads	York-Poquoson-Williamsburg ECC	
VDOT – Williamsburg Residency	James City County Emergency	
	Communications	
Virginia State Police – Division 5	City of Newport News Communications	
	Division (PD)	

Intersection	Operated By	Control Type*	Operation Type**
Rte 143 (Jefferson Ave) @ Rte 238 (Yorktown Rd)	VDOT	Remote	
Rte 143 (Merrimac Trail) @ Ramp to Rte 199 (Humelsine Pkwy) EB	VDOT	Remote	

<sup>\*</sup> Control Type: Remote or On-Site







<sup>\*\*</sup> C = Coordinated; U = Uncoordinated; TBC = Time-Base Coordinated

CMS

**Ⅲ** ID##



WB Traf. Ctrl. Personnel

WB Detour Direction

EB Road/Ramp Closure

Ν

VA State



City of Newport News

**I-64** 





Sheet 1 of 2

# **I-64 EASTBOUND**

# **I-64 WESTBOUND**

TRAFFIC CONTROL POSTS

#### TRAFFIC CONTROL POSTS

Post 1E – Facilitate left-turn traffic from I-64 EB off-ramp onto Rte 143 (Jefferson Ave) EB

Post 2E - Close ramp indicated on map

Post 3E - Facilitate left-turn traffic from Rte 238 (Yorktown Rd) SB onto the I-64 EB access ramp

# DETOUR ROUTING INSTRUCTIONS

• Take Exit 247 for Rte 238 toward Yorktown/Lee Hall and keep RIGHT

Post 1W – Facilitate left-turn traffic from Rte 238 (Yorktown

Rd) NB onto Rte 143 (Jefferson Ave) WB

- Turn RIGHT onto Rte 238 (Yorktown Rd) NB
- Continue along Rte 238 (Yorktown Rd) for 500 ft.
- Take immediate LEFT onto Rte 143 (Jefferson Ave)
- Continue along Rte 143 (Jefferson Ave) for 0.7 mi.
- Take RIGHT exit for the I-64 WB access ramp

#### **DETOUR ROUTING INSTRUCTIONS**

- Take Exit 247 for Rte 143 to Rte 238 toward Yorktown/Lee Hall
- Turn LEFT onto Rte 143 (Jefferson Ave) EB
- Continue along Rte 143 (Jefferson Ave) for 1.2 mi.
- Turn RIGHT onto Rte 238 (Yorktown Rd) SB
- Continue along Rte 238 (Yorktown Rd) for 0.2 mi.
- Turn LEFT for the I-64 EB access ramp

#### CHANGEABLE MESSAGE SIGNS\*\*\*\*

PCMS; I-64 EB, MM 244.5

Page 1: ROAD | CLOSED | AHEAD Page 2: FOLLOW | DETOUR

CMS 64-E7; I-64 EB, 0.6 mi. past Colonial Pkwy overpass,

MM 241.2

CMS YTOWN-E1, 0.2 mi. on Yorktown Rd EB, 0.2 mi before

I-64 EB ramp

Page 1: ACCIDENT | I-64 E CLOSED | AT EXIT 247

Page 2: USE | ALTERNATE | ROUTE

#### CHANGEABLE MESSAGE SIGNS\*\*\*\*

PCMS; I-64 WB, MM 249.0

Page 1: ROAD | CLOSED | AHEAD

Page 2: FOLLOW | DETOUR

CMS 64-W4; I-64 WB, 1.0 mi. before Ft Eustis Blvd, MM

250.8

CMS YTOWN-E1, 0.2 mi. on Yorktown Rd EB, 0.2 mi before

I-64 EB ramp

Page 1: ACCIDENT | I-64 W CLOSED | AT EXIT 247

Page 2: USE | ALTERNATE | ROUTE

#### COORDINATING AGENCIES

VDOT TOC – Hampton Roads	City of Newport News Communications	
	Division (PD)	
VDOT – Williamsburg Residency		
Virginia State Police – Division 5		

Intersection	Operated By	Control Type*	Operation Type**
Rte 143 (Jefferson Ave) @ Rte 238 (Yorktown Rd)	VDOT	Remote	

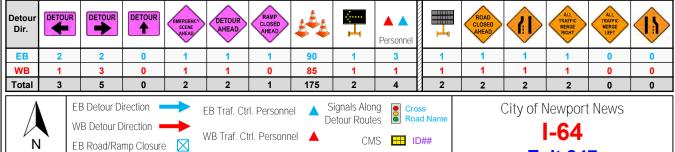
<sup>\*</sup> Control Type: Remote or On-Site








<sup>\*\*</sup> C = Coordinated; U = Uncoordinated; TBC = Time-Base Coordinated





WB Road/Ramp Closure

Incident Location

VA State

Plane



**Exit 247** 





I-64 EASTBOUND	I-64 WESBOUND	
TRAFFIC CONTROL POSTS	TRAFFIC CONTROL POSTS	
Post 1E – Close ramp indicated on map	Post 1W – Facilitate left-turn traffic from the I-64 WB off- ramp onto Rte 143 (Jefferson Ave) WB Post 2W – Facilitate left-turn traffic from Rte 143 (Jefferson Ave) WB onto the I-64 WB access ramp Post 3W – Close ramp indicated on map	
DETOUR ROUTING INSTRUCTIONS	DETOUR ROUTING INSTRUCTIONS	
<ul> <li>Take Exit 250A to Rte 105 (Fort Eustis Blvd)</li> <li>Continue on Rte 105 (Fort Eustis Blvd) WB for 0.7 mi.</li> <li>Take RIGHT exit to merge onto US 60 (Warwick Blvd) EB</li> <li>Continue on US 60 (Warwick Blvd) EB for 295 ft.</li> <li>Take RIGHT exit to Rte 105 (Fort Eustis Blvd) toward I-64/Yorktown</li> <li>Continue on Rte 105 (Fort Eustis Blvd) for 0.9 mi.</li> <li>Take RIGHT exit to merge onto I-64 EB</li> </ul>	<ul> <li>Take Exit 250B to Rte 105 (Fort Eustis Blvd)</li> <li>Turn LEFT onto Rte 143 (Jefferson Ave) WB</li> <li>Continue on Rte 143 (Jefferson Ave) WB for 0.2 mi.</li> <li>Turn LEFT to merge onto I-64 WB access ramp</li> </ul>	
CHANGEABLE MESSAGE SIGNS****	CHANGEABLE MESSAGE SIGNS****	
CMS 64-E6; I-64 EB, 0.75 mi. prior to Exit 250A Page 1: ROAD   CLOSED   AHEAD	CMS 64-W4; I-64 WB, 0.4 mi. prior to Exit 250B Page 1: ROAD   CLOSED   AHEAD	
Page 2: FOLLOW   DETOUR	Page 2: FOLLOW   DETOUR	
PCMS; I-64 EB, 1.5 mi. prior to Exit 247	PCMS; I-64 WB, 0.5 mi. prior to Exit 256	
Page 1: ACCIDENT   ROAD   CLOSED	Page 1: ACCIDENT   ROAD   CLOSED	
Page 2: USE   ALT   ROUTE	Page 2: USE   ALT   ROUTE	

# **COORDINATING AGENCIES**

VDOT TOC - Hampton Roads	City of Newport News Communications Divisions (PD)	
VDOT - Williamsburg Residency		
Virginia State Police – Division 5		

Intersection	Operated By	Control Type*	Operation Type**
Rte 143 (Jefferson Ave) @ I-64 WB Off-ramp	VDOT		
Rte 143 (Jefferson Ave) @ Rte 105 (Fort Eustis Blvd)	VDOT		

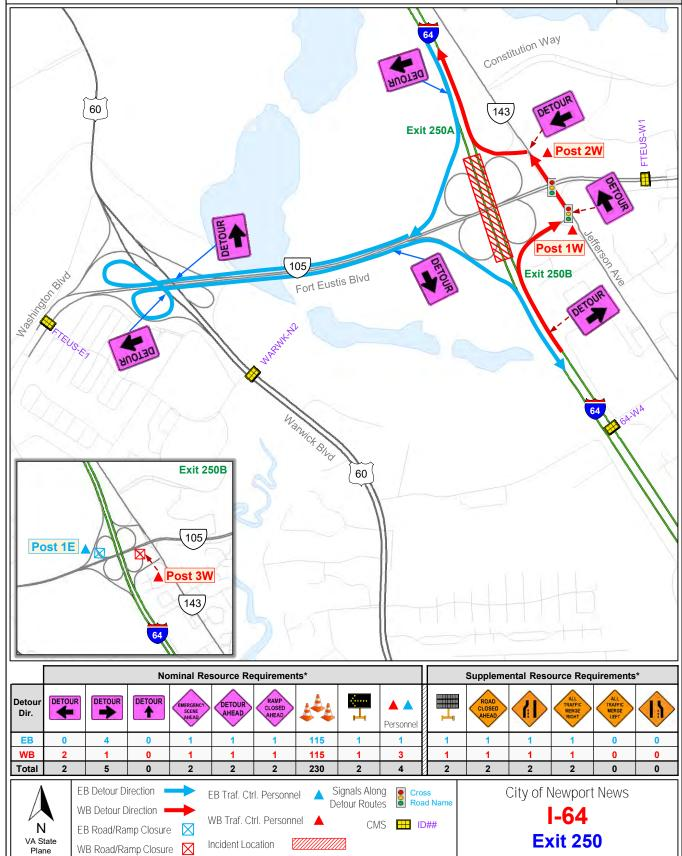
<sup>\*</sup> Control Type: Remote or On-Site







<sup>\*\*</sup> C = Coordinated; U = Uncoordinated; TBC = Time-Base Coordinated









# TRAFFIC CONTROL POSTS

Post 1E – Facilitate left-turn traffic from I-64 EB off-ramp onto Rte 143 (Jefferson Ave) EB

Post 2E – Close ramp indicated on map Post 3E – Close ramp indicated on map

#### **DETOUR ROUTING INSTRUCTIONS**

- Take Exit 247 for Rte 143 to Rte 238 toward Yorktown/I ee Hall
- Turn LEFT onto Rte 143 (Jefferson Ave) EB
- Continue along Rte 143 (Jefferson Ave) for 3.8 mi.
- Turn RIGHT onto Rte 105 (Ft Eustis Blvd) WB
- Continue along Rte 105 (Ft Eustis Blvd) for 0.2 mi.
- Take RIGHT exit for the I-64 EB access ramp

#### CHANGEABLE MESSAGE SIGNS\*\*\*\*

PCMS; I-64 EB, MM 244.5

Page 1: ROAD | CLOSED | AHEAD Page 2: FOLLOW | DETOUR

CMS 64-E7; I-64 EB, 0.6 mi. past Colonial Pkwy overpass,

MM 241.2

CMS YTOWN-E1, 0.2 mi. on Yorktown Rd EB, 0.2 mi before

I-64 EB ramp

Page 1: ACCIDENT | I-64 E CLOSED | AT EXIT 247

Page 2: USE | ALTERNATE | ROUTE

#### **I-64 WESTBOUND**

TRAFFIC CONTROL POSTS

Post 1W – Close ramp indicated on map Post 2W – Close ramp indicated on map

Post 3W – Close ramp indicated on map

Post 4W – Facilitate left-turn traffic from I-64 WB off-ramp onto Rte 143 (Jefferson Ave) WB

#### DETOUR ROUTING INSTRUCTIONS

- Take Exit 250B for Rte 105 (Ft Eustis Blvd) toward Yorktown
- Turn LEFT onto Rte 143 (Jefferson Ave) WB
- Continue along Rte 143 (Jefferson Ave) for 3.4 mi.
- Take RIGHT exit for the I-64 WB access ramp

#### CHANGEABLE MESSAGE SIGNS\*\*\*\*

CMS 64-W4; I-64 WB, 1.0 mi. before Ft Eustis Blvd, MM 250.8

200.0

Page 1: ROAD | CLOSED | AHEAD

Page 2: FOLLOW | DETOUR

CMS 64-W1; CMS FTEUS-W1; CMS FTEUS-E1; CMS

WARWK-N2

Page 1: ACCIDENT | I-64 W CLOSED | AT EXIT 250

Page 2: USE | ALTERNATE | ROUTE

#### COORDINATING AGENCIES

VDOT TOC – Hampton Roads	City of Newport News Communications	
	Division (PD)	
VDOT – Williamsburg Residency		
Virginia State Police – Division 5		

Intersection	Operated By	Control Type*	Operation Type**
Rte 143 (Jefferson Ave) @ I-64 WB off-ramp	VDOT	Remote	
Rte 143 (Jefferson Ave) @ Rte 105 (Ft Eustis Blvd)	VDOT	Remote	
Rte 143 (Jefferson Ave) @ Rte 238 (Yorktown Rd)	VDOT	Remote	

<sup>\*</sup> Control Type: Remote or On-Site







<sup>\*\*</sup> C = Coordinated; U = Uncoordinated; TBC = Time-Base Coordinated



**Exit 247 to Exit 250** 





Incident Location

EB Road/Ramp Closure

WB Road/Ramp Closure

VA State

Plane

TRAFFIC CONTROL POSTS

Post 1E - Monitor traffic on I-64 EB C-D Lane

#### **DETOUR ROUTING INSTRUCTIONS**

- Take Exit 255A-255B to Rte 143 (Jefferson Ave)
- Keep LEFT at the fork to continue on Exit 255B
- Continue on the Collector-Distributor lane for 0.3 mi.
- Merge LEFT onto I-64 EB

#### **CHANGEABLE MESSAGE SIGNS\*\*\*\***

CMS 64-E5; I-64 EB, 1.75 mi. prior to Exit 255

Page 1: ROAD | CLOSED | AHEAD Page 2: FOLLOW | DETOUR

CMS 64-E6

Page 1: ACCIDENT | ROAD | CLOSED Page 2: USE | ALTERNATE | ROUTE

#### **I-64 WESTBOUND**

TRAFFIC CONTROL POSTS

Post 1W - Monitor traffic on I-64 WB C-D Lane

#### **DETOUR ROUTING INSTRUCTIONS**

- Take Exit 255A-255B to Rte 143 (Jefferson Ave)
- Keep LEFT at the fork to continue toward I-64 WB
- Continue on the Collector-Distributor lane for 0.7 mi.
- Merge LEFT onto I-64 WB

#### CHANGEABLE MESSAGE SIGNS\*\*\*\*

PCMS; I-64 WB, 0.5 mi. prior to Exit 256 Page 1: ROAD | CLOSED | AHEAD

Page 2: FOLLOW | DETOUR

CMS 64-W1; I-64 WB, 1.0 mi. prior to Exit 258 Page 1: ACCIDENT | ROAD | CLOSED Page 2: USE | ALTERNATE | ROUTE

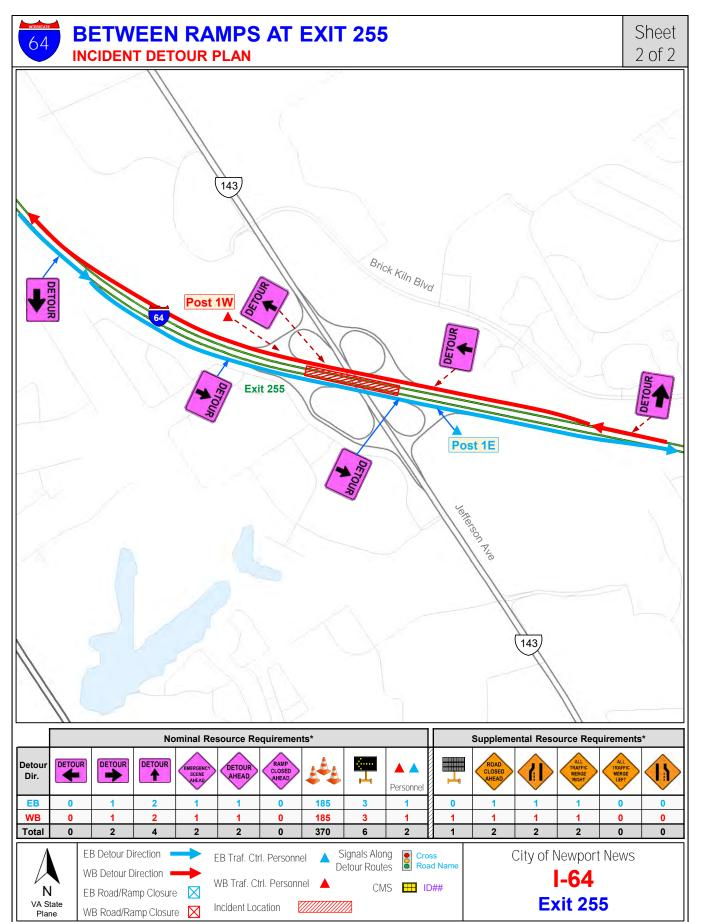
#### **COORDINATING AGENCIES**

VDOT TOC - Hampton Roads	City of Newport News Communications Divisions (PD)	
VDOT - Williamsburg Residency		
Virginia State Police – Division 5		















#### **I-64 EASTBOUND I-64 WESTBOUND** TRAFFIC CONTROL POSTS TRAFFIC CONTROL POSTS Post 1W – Facilitate left-turn traffic from Rte 143 (Jefferson Post 1E – Close ramp indicated on map Post 2E - Close ramp indicated on map Ave) WB onto the I-64 WB access ramp Post 2W - Close ramp indicated on map Post 3W - Close ramp indicated on map **DETOUR ROUTING INSTRUCTIONS DETOUR ROUTING INSTRUCTIONS** • Take Exit 250B for Rte 105 (Ft Eustis Blvd) toward • Take Exit 255B for Rte 143 (Jefferson Ave) NB Yorktown • Continue along Rte 143 (Jefferson Ave) for 4.7 mi. • Continue along Rte 105 (Ft Eustis Blvd) for 0.2 mi. • Take LEFT exit for the I-64 WB access ramp • Turn RIGHT onto Rte 143 (Jefferson Ave) SB • Continue along Rte 143 (Jefferson Ave) for 4.8 mi. • Take RIGHT exit for the I-64 EB access ramp CHANGEABLE MESSAGE SIGNS\*\*\*\* CHANGEABLE MESSAGE SIGNS\*\*\*\* CMS 64-E6; I-64 EB, at Newport News Reservoir, MM 249.2 PCMS; I-64 WB, MM 256 Page 1: ROAD | CLOSED | AHEAD Page 1: ROAD | CLOSED | AHEAD Page 2: FOLLOW | DETOUR Page 2: FOLLOW | DETOUR CMS 64-E7; CMS FTEUS-E1; CMS FTEUS-W1; CMS CMS 64-W1; I-64 WB, 1.0 mi. before J Clyde Morris Blvd, WARWK-N2 MM 259.8 Page 1: ACCIDENT | I-64 E CLOSED | AT EXIT 250 Page 1: ACCIDENT | I-64 W CLOSED | AT EXIT 255 Page 2: USE | ALTERNATE | ROUTE Page 2: FOLLOW | DETOUR | AHEAD CMS 64-O26; I-64 WB, 0.1 mi. before ramp to I-664 SB, MM 265.1 Page 1: ACCIDENT | I-64 W CLOSED | AT EXIT 255 Page 2: USE | ALTERNATE | ROUTE

#### COORDINATING AGENCIES

VDOT TOC – Hampton Roads	City of Newport News Communications Division (PD)	
VDOT – Williamsburg Residency		
Virginia State Police – Division 5		









Intersection	Operated By	Control Type*	Operation Type**
Rte 143 (Jefferson Ave) @ Brick Kiln Blvd	City of Newport News	Remote	С
Rte 143 (Jefferson Ave) @ Habersham Dr	City of Newport News	Remote	С
Rte 143 (Jefferson Ave) @ Boykin Ln	City of Newport News	Remote	С
Rte 143 (Jefferson Ave) @ Bland Blvd	City of Newport News	Remote	С
Rte 143 (Jefferson Ave) @ Jefferson Commons Shopping Center Entrance	City of Newport News	Remote	С
Rte 143 (Jefferson Ave) @ Turnberry Blvd	City of Newport News	Remote	С
Rte 143 (Jefferson Ave) @ Rte 173 (Denbigh Blvd)	City of Newport News	Remote	С
Rte 143 (Jefferson Ave) @ Stoney Creek Ln	City of Newport News	Remote	С
Rte 143 (Jefferson Ave) @ Buchanan Dr	City of Newport News	Remote	С
Rte 143 (Jefferson Ave) @ Richneck Rd	City of Newport News	Remote	С
Rte 143 (Jefferson Ave) @ McMorrow Dr	City of Newport News	Remote	С
Rte 143 (Jefferson Ave) @ Green Grove Ln	City of Newport News	Remote	С
Rte 143 (Jefferson Ave) @ Kings Ridge Dr	City of Newport News	Remote	С
Rte 143 (Jefferson Ave) @ Industrial Park Dr	City of Newport News	Remote	С
Rte 143 (Jefferson Ave) @ Shields Rd	City of Newport News	Remote	С
Rte 143 (Jefferson Ave) @ Woodcreek Dr	City of Newport News	Remote	С
Rte 143 (Jefferson Ave) @ I-64 WB off-ramp	City of Newport News	Remote	С
Rte 143 (Jefferson Ave) @ Rte 105 (Ft Eustis Blvd)	City of Newport News	Remote	С

<sup>\*</sup> Control Type: Remote or On-Site

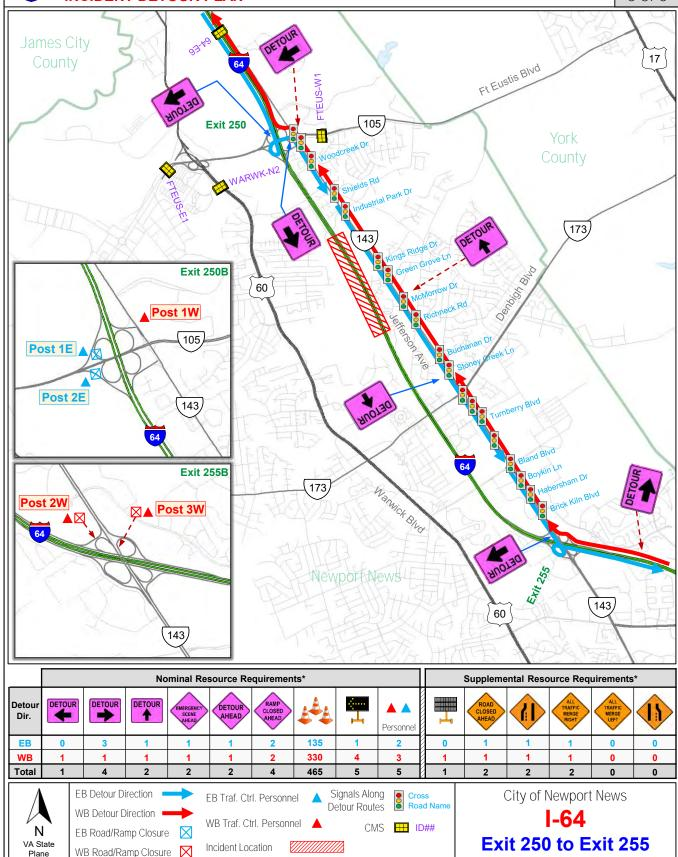






<sup>\*\*</sup> C = Coordinated; U = Uncoordinated; TBC = Time-Base Coordinated

Sheet 3 of 3









# TRAFFIC CONTROL POSTS

Post 1E – Facilitate left-turn traffic from Rte 171 (Oyster Point Rd) WB onto Rte 143 (Jefferson Ave) EB

Post 2E – Facilitate left-turn traffic from Rte 143 (Jefferson Ave) EB onto US 17 (J Clyde Morris Blvd) NB

Post 3E - Close ramp indicated on map

# **DETOUR ROUTING INSTRUCTIONS**

- Take Exit 256A for Oyster Point Rd
- Continue along Rte 171 (Oyster Point Rd) for 0.9 mi.
- Turn LEFT onto Rte 143 (Jefferson Ave) SB
- Continue along Rte 143 (Jefferson Ave) for 2.4 mi.
- Turn LEFT onto US 17 (J Clyde Morris Blvd) NB
- Continue along US 17 (J Clyde Morris Blvd) for 1.3 mi.
- Take RIGHT exit for the I-64 EB access ramp

#### CHANGEABLE MESSAGE SIGNS\*\*\*\*

PCMS; I-64 EB, 1.0 mi. prior to Exit 247 Page 1: ACCIDENT | ROAD | CLOSED

Page 2: DETOUR | AHEAD CMS 64-E5, CMS 64-E6

Page 1: ACCIDENT | ROAD CLOSED | AT EXIT 256

Page 2: USE | ALTERNATE | ROUTE

#### **I-64 WESTBOUND**

TRAFFIC CONTROL POSTS

Post 1W – Close ramp indicated on map Post 2W – Close ramp indicated on map

Post 3W – Facilitate left-turn traffic from US 17 SB (J Clyde

Morris Blvd) NB onto Rte 171 (Victory Blvd) WB Post 4W – Close ramp indicated on map

#### **DETOUR ROUTING INSTRUCTIONS**

- Take Exit 258B for US 17 (J Clyde Morris Blvd) NB
- Continue along US 17 (J Clyde Morris Blvd) for 2.2 mi
- Turn LEFT onto Rte 171 (Victory Blvd) WB
- Continue along Rte 171 (Victory Blvd) for 1.1 mi.
- Take RIGHT exit for the I-64 WB access ramp

#### CHANGEABLE MESSAGE SIGNS\*\*\*\*

CMS 64-W1; I-64 WB, 1.0 mi. before J Clyde Morris Blvd,

MM 259.8

Page 1: ROAD | CLOSED | AHEAD

Page 2: FOLLOW | DETOUR

CMS 64-O26

Page 1: ACCIDENT | ROAD | CLOSED

Page 2: USE | ALTERNATE | ROUTE

#### **COORDINATING AGENCIES**

VDOT TOC - Hampton Roads	City of Newport News Communications Divisions (PD)	
VDOT - Williamsburg Residency	York-Poquoson-Williamsburg ECC	
Virginia State Police – Division 5		









Intersection	Operated By	Control Type*	Operation Type**
US 17 (J Clyde Morris Blvd) @ Diligence Dr	City of Newport News	Remote	С
US 17 (J Clyde Morris Blvd) @ San Jose Dr	City of Newport News	Remote	С
US 17 (J Clyde Morris Blvd) @ Thimble Shoals Blvd	City of Newport News	Remote	С
US 17 (J Clyde Morris Blvd) @ Woods Rd	City of Newport News	Remote	С
Rte 143 (Jefferson Ave) @ US 17 (J Clyde Morris Blvd)	City of Newport News	Remote	С
Rte 143 (Jefferson Ave) @ Pilot House Dr	City of Newport News	Remote	С
Rte 143 (Jefferson Ave) @ Thimble Shoals Blvd	City of Newport News	Remote	С
Rte 143 (Jefferson Ave) @ Loftis Blvd	City of Newport News	Remote	С
Rte 143 (Jefferson Ave) @ City Center Blvd	City of Newport News	Remote	С
Rte 143 (Jefferson Ave) @ St Thomas Dr	City of Newport News	Remote	С
Rte 143 (Jefferson Ave) @ Muller Ln	City of Newport News	Remote	С
Rte 143 (Jefferson Ave) @ Bell King Rd	City of Newport News	Remote	С
Rte 143 (Jefferson Ave) @ Hogan Dr	City of Newport News	Remote	С
Rte 143 (Jefferson Ave) @ Rte 171 (Oyster Point Rd)	City of Newport News	Remote	С
Rte 171 (Oyster Point Rd) @ Criston Dr	City of Newport News	Remote	С
Rte 171 (Oyster Point Rd) @ Village Green Pkwy	City of Newport News	Remote	С
Rte 171 (Oyster Point Rd) @ Canon Blvd	City of Newport News	Remote	С
US 17 (J Clyde Morris Blvd) @ Louise Dr	City of Newport News	Remote	С
US 17 (J Clyde Morris Blvd) @ Traverse Rd	City of Newport News	Remote	С
US 17 (J Clyde Morris Blvd) @ Harpersville Rd	City of Newport News	Remote	С
US 17 (J Clyde Morris Blvd) @ Commerce Cir	VDOT		
US 17 (J Clyde Morris Blvd) @ Coventry Blvd	VDOT		
US 17 (J Clyde Morris Blvd) @ Production Dr	VDOT		
US 17 (J Clyde Morris Blvd) @ Rte 171 (Victory Blvd)	VDOT		
US 17 (J Clyde Morris Blvd) @ Walmart Entrance	VDOT		
US 17 (J Clyde Morris Blvd) @ Kirk Creek Pkwy/Village A ve	VDOT		
US 17 (J Clyde Morris Blvd) @ Kirk Creek Pkwy/Commonwealth Dr	VDOT		

<sup>\*</sup> Control Type: Remote or On-Site



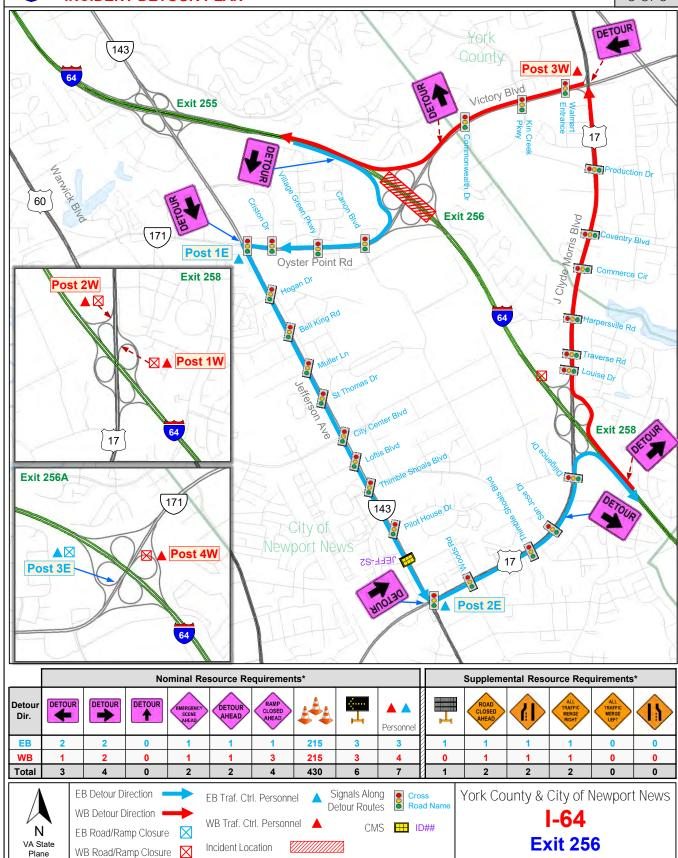






<sup>\*\*</sup> C = Coordinated; U = Uncoordinated; TBC = Time-Base Coordinated

Sheet 3 of 3









## I-64 EASTBOUND

## **I-64 WESTBOUND**

## TRAFFIC CONTROL POSTS

Post 1E - Close ramp indicated on map

Post 2E - Close ramp indicated on map

Post 3E – Facilitate left-turn traffic from Rte 143 (Jefferson Ave) EB onto Rte 171 (Victory Blvd) EB

#### **DETOUR ROUTING INSTRUCTIONS**

- Take Exit 255A for Rte 143 (Jefferson Ave)
- Continue along Rte 143 (Jefferson Ave) for 0.7 mi.
- Turn LEFT onto Rte 171 (Oyster Point Rd) EB
- Continue along Rte 171 (Oyster Point Rd) for 0.9 mi.
- Take RIGHT exit for the I-64 EB access ramp

### CHANGEABLE MESSAGE SIGNS\*\*\*\*

CMS 64-E5; I-64 EB, at Denbeigh Blvd, MM 254.8

Page 1: ROAD | CLOSED | AHEAD

Page 2: FOLLOW | DETOUR

CMS 64-E6; CMS FTEUS-E1; CMS FTEUS-W1; CMS

WARWK-N2

Page 1: ACCIDENT | I-64 E CLOSED | AT EXIT 255

Page 2: USE | ALTERNATE | ROUTE

## TRAFFIC CONTROL POSTS

Post 1W – Close ramp indicated on map Post 2W – Close ramp indicated on map

#### **DETOUR ROUTING INSTRUCTIONS**

- Take Exit 256A for Oyster Point Rd
- Continue along Rte 171 (Oyster Point Rd) for 1.2 mi.
- Turn RIGHT onto Rte 143 (Jefferson Ave) NB
- Continue along Rte 143 (Jefferson Ave) for 1.0 mi.
- Take RIGHT exit for the I-64 WB access ramp

## CHANGEABLE MESSAGE SIGNS\*\*\*\*

PCMS; I-64 WB, MM 257.5

Page 1: ROAD | CLOSED | AHEAD

Page 2: FOLLOW | DETOUR

CMS 64-W1; I-64 WB, 1.0 mi. before J Clyde Morris Blvd,

MM 259.8

Page 1: ACCIDENT | I-64 W CLOSED | AT EXIT 256

Page 2: FOLLOW | DETOUR | AHEAD

CMS 64-O26; I-64 WB, 0.1 mi. before ramp to I-664 SB, MM

265.1

Page 1: ACCIDENT | I-64 W CLOSED | AT EXIT 256

Page 2: USE | ALTERNATE | ROUTE

## **COORDINATING AGENCIES**

VDOT TOC – Hampton Roads	City of Newport News Communications	
	Division (PD)	
VDOT – Williamsburg Residency		
Virginia State Police – Division 5		

Intersection	Operated By	Control Type*	Operation Type**
Rte 171 (Oyster Point Rd) @ Canon Blvd	City of Newport News	Remote	С
Rte 171 (Oyster Point Rd) @ Village Green Pkwy	City of Newport News	Remote	С
Rte 171 (Oyster Point Rd) @ Criston Dr	City of Newport News	Remote	С
Rte 143 (Jefferson Ave) @ Rte 171 (Oyster Point Rd)	City of Newport News	Remote	С
Rte 143 (Jefferson Ave) @ HQ Way	City of Newport News	Remote	С
Rte 143 (Jefferson Ave) @ Roger Brown Dr	City of Newport News	Remote	С
Rte 143 (Jefferson Ave) @ Freedom Way	City of Newport News	Remote	С

<sup>\*</sup> Control Type: Remote or On-Site







<sup>\*\*</sup> C = Coordinated; U = Uncoordinated; TBC = Time-Base Coordinated



**Exit 255 to Exit 256** 





Incident Location

Ν

VA State

Plane

EB Road/Ramp Closure

WB Road/Ramp Closure

## I-64 EASTBOUND

## TRAFFIC CONTROL POSTS

## Post 1E – Facilitate left-turn traffic from US 17 SB (J Clyde Morris Blvd) onto US 17/Rte 143 (Jefferson Ave) SR

Post 2E – Facilitate left-turn traffic from US 17 SB (J Clyde Morris Blvd) onto Hampton Roads Center Pkwy

Post 3E - Close ramp indicated on map

## **DETOUR ROUTING INSTRUCTIONS**

- Take Exit 258A to merge onto US 17 (J Clyde Morris Blvd) SB
- Continue along US 17 (J Clyde Morris Blvd) SB for 1.6 mi
- Turn LEFT at Rte 143 (Jefferson Ave) SB
- Continue along Rte 143 (Jefferson Ave) for 1.2 mi.
- Turn LEFT onto Harpersville Rd EB
- Continue along Harpersviille EB for 0.5 mi.
- Proceed STRAIGHT onto Hampton Roads Center Pkwy
- Continue on Hampton Roads Center Pkwy for 2.1 mi.
- Take RIGHT exit for I-64 EB

#### CHANGEABLE MESSAGE SIGNS\*\*\*\*

PCMS; I-64 EB, 1.0 mi. prior to Exit 258
Page 1: ROAD | CLOSED | AHEAD
Page 2: FOLLOW | DETOUR

CMS 64-E5, CMS 64-E6

Page 1: ACCIDENT | ROAD CLOSED | AT EXIT 258

Page 2: USE | ALTERNATE | ROUTE

#### **I-64 WESTBOUND**

TRAFFIC CONTROL POSTS

Post 1W – Facilitate left-turn traffic from US 17 SB (J Clyde Morris Blvd) NB onto Rte 171 (Victory Blvd) WB Post 2W – Close ramp indicated on map

## DETOUR ROUTING INSTRUCTIONS

- Take Exit 258B for US 17 (J Clyde Morris Blvd) NB
- Continue along US 17 (J Clyde Morris Blvd) NB for 2.2 mi.
- Turn LEFT onto Rte 171 (Victory Blvd) WB
- Continue along Rte 171 (Victory Blvd) WB for 1.1 mi.
- Take RIGHT exit for the I-64 WB access ramp

#### CHANGEABLE MESSAGE SIGNS\*\*\*\*

CMS 64-W1; I-64 WB, 1.0 mi. before J Clyde Morris Blvd,

MM 259.8

Page 1: ROAD | CLOSED | AHEAD Page 2: FOLLOW | DETOUR

CMS 64-O26

Page 1: ACCIDENT | ROAD CLOSED | AT EXIT 258

Page 2: USE | ALTERNATE | ROUTE

## **COORDINATING AGENCIES**

VDOT TOC Hampton Boards	City of Newport News Communications	
VDOT TOC - Hampton Roads	Divisions (PD)	
VDOT - Williamsburg Residency	York-Poquoson-Williamsburg ECC	
Virginia State Police – Division 5	City of Hampton Communications	
virginia State Fonce – Division 5	Center	









Intersection	Operated By	Control Type*	Operation Type**
US 17 (J Clyde Morris Blvd) @ Diligence Dr	City of Newport News	Remote	С
US 17 (J Clyde Morris Blvd) @ San Jose Dr	City of Newport News	Remote	С
US 17 (J Clyde Morris Blvd) @ Thimble Shoals Blvd	City of Newport News	Remote	С
US 17 (J Clyde Morris Blvd) @ Woods Rd	City of Newport News	Remote	С
US 17 (J Clyde Morris Blvd) @ Rte 143 (Jefferson Ave)	City of Newport News	Remote	С
Rte 143 (Jefferson Ave) @ Groomer Rd	City of Newport News	Remote	С
Rte 143 (Jefferson Ave) @ Winston Ave	City of Newport News	Remote	С
US 17/Rte 143 (Jefferson Ave) @ Harpersville Rd	City of Newport News	Remote	С
Harpersville Rd @ Walmart Entrance	City of Newport News	Remote	С
Hampton Roads Center Pkwy @ Harpersville Rd/Terrace Dr	City of Newport News	Remote	С
Hampton Roads Center Pkwy @ Meridian Pkwy	City of Newport News	Remote	С
Hampton Roads Center Pkwy @ Micale Ave	City of Hampton	Remote	U
Hampton Roads Center Pkwy @ Big Bethel Rd	City of Hampton	Remote	TBC
US 17 (J Clyde Morris Blvd) @ Louise Dr	City of Newport News	Remote	С
US 17 (J Clyde Morris Blvd) @ Traverse Rd	City of Newport News	Remote	С
US 17 (J Clyde Morris Blvd) @ Harpersville Rd	City of Newport News	Remote	С
US 17 (J Clyde Morris Blvd) @ Commerce Cir	VDOT		
US 17 (J Clyde Morris Blvd) @ Coventry Blvd	VDOT		
US 17 (J Clyde Morris Blvd) @ Production Dr	VDOT		
US 17 (J Clyde Morris Blvd) @ Rte 171 (Victory Blvd)	VDOT		
US 17 (J Clyde Morris Blvd) @ Walmart Entrance	VDOT		
US 17 (J Clyde Morris Blvd) @ Kirk Creek Pkwy/Village A ve	VDOT		
US 17 (J Clyde Morris Blvd) @ Kirk Creek Pkwy/Commonwealth Dr	VDOT		

<sup>\*</sup> Control Type: Remote or On-Site










<sup>\*\*</sup> C = Coordinated; U = Uncoordinated; TBC = Time-Base Coordinated

Sheet 3 of 3









## I-64 EASTBOUND

## TRAFFIC CONTROL POSTS

Post 1E - Close ramp indicated on map

Post 2E - Close ramp indicated on map

Post 3E – Facilitate left-turn traffic from Rte 171 (Victory Blvd) WB onto Rte 143 (Jefferson Ave) EB

Post 4E – Facilitate left-turn traffic from Rte 143 (Jefferson Ave) EB onto US 17 (J Clyde Morris Blvd) NB

## **DETOUR ROUTING INSTRUCTIONS**

- Take Exit 256A for Oyster Point Rd
- Continue along Rte 171 (Oyster Point Rd) for 0.9 mi.
- Turn LEFT onto Rte 143 (Jefferson Ave) SB
- Continue along Rte 143 (Jefferson Ave) for 2.4 mi.
- Turn LEFT onto US 17 (J Clyde Morris Blvd) NB
- Continue along US 17 (J Clyde Morris Blvd) for 1.3 mi
- Take RIGHT exit for the I-64 EB access ramp

## **CHANGEABLE MESSAGE SIGNS\*\*\*\***

CMS 64-E5; I-64 EB, at Denbeigh Blvd, MM 254.8

Page 1: ROAD | CLOSED | AHEAD Page 2: FOLLOW | DETOUR

CMS 64-E6; I-64 EB, at Newport News Reservoir, MM 249.2

Page 1: I-64 EB | CLOSED | AT 256 A Page 2: USE | ALTERNATE | ROUTE

CMS JEFF-S2

Page 1: I-64 EAST | DETOUR | NEXT LEFT

## **I-64 WESTBOUND**

TRAFFIC CONTROL POSTS

Post 1W – Close ramp indicated on map Post 2W – Close ramp indicated on map

## **DETOUR ROUTING INSTRUCTIONS**

- Take Exit 258A for US 17 (J Clyde Morris Blvd)
- Continue along US 17 (J Clyde Morris Blvd) for 1.7 mi.
- Turn RIGHT onto Rte 143 (Jefferson Ave) NB
- Continue along Rte 143 (Jefferson Ave) for 2.3 mi.
- Turn RIGHT onto Rte 171 (Oyster Point Rd) EB
- Continue along Rte 171 (Oyster Point Rd) for 1.1 mi.
- Take RIGHT exit for the I-64 WB access ramp

## CHANGEABLE MESSAGE SIGNS\*\*\*\*

CMS 64-W1; I-64 WB, 1.0 mi. before J Clyde Morris Blvd, MM 259.8

Page 1: ROAD | CLOSED | AHEAD Page 2: FOLLOW | DETOUR

CMS 64-O26; CMS MAG-S1; CMS HRCP-W1

Page 1: ACCIDENT | I-64 W CLOSED | AT EXIT 258

Page 2: USE | ALTERNATE | ROUTE

### **COORDINATING AGENCIES**

VDOT TOC – Hampton Roads	City of Newport News Communications Division (PD)	
VDOT – Williamsburg Residency	211101011 (1 2)	
Virginia State Police – Division 5		









Intersection	Operated By	Control Type*	Operation Type**
US 17 (J Clyde Morris Blvd) @ Diligence Dr	City of Newport News	Remote	С
US 17 (J Clyde Morris Blvd) @ San Jose Dr	City of Newport News	Remote	С
US 17 (J Clyde Morris Blvd) @ Thimble Shoals Blvd	City of Newport News	Remote	С
US 17 (J Clyde Morris Blvd) @ Woods Rd	City of Newport News	Remote	С
Rte 143 (Jefferson Ave) @ US 17 (J Clyde Morris Blvd)	City of Newport News	Remote	С
Rte 143 (Jefferson Ave) @ Pilot House Dr	City of Newport News	Remote	С
Rte 143 (Jefferson Ave) @ Thimble Shoals Blvd	City of Newport News	Remote	С
Rte 143 (Jefferson Ave) @ Loftis Blvd	City of Newport News	Remote	С
Rte 143 (Jefferson Ave) @ City Center Blvd	City of Newport News	Remote	С
Rte 143 (Jefferson Ave) @ St Thomas Dr	City of Newport News	Remote	С
Rte 143 (Jefferson Ave) @ Muller Ln	City of Newport News	Remote	С
Rte 143 (Jefferson Ave) @ Bell King Rd	City of Newport News	Remote	С
Rte 143 (Jefferson Ave) @ Hogan Dr	City of Newport News	Remote	С
Rte 143 (Jefferson Ave) @ Rte 171 (Oyster Point Rd)	City of Newport News	Remote	С
Rte 171 (Oyster Point Rd) @ Criston Dr	City of Newport News	Remote	С
Rte 171 (Oyster Point Rd) @ Village Green Pkwy	City of Newport News	Remote	С
Rte 171 (Oyster Point Rd) @ Canon Blvd	City of Newport News	Remote	С

<sup>\*</sup> Control Type: Remote or On-Site



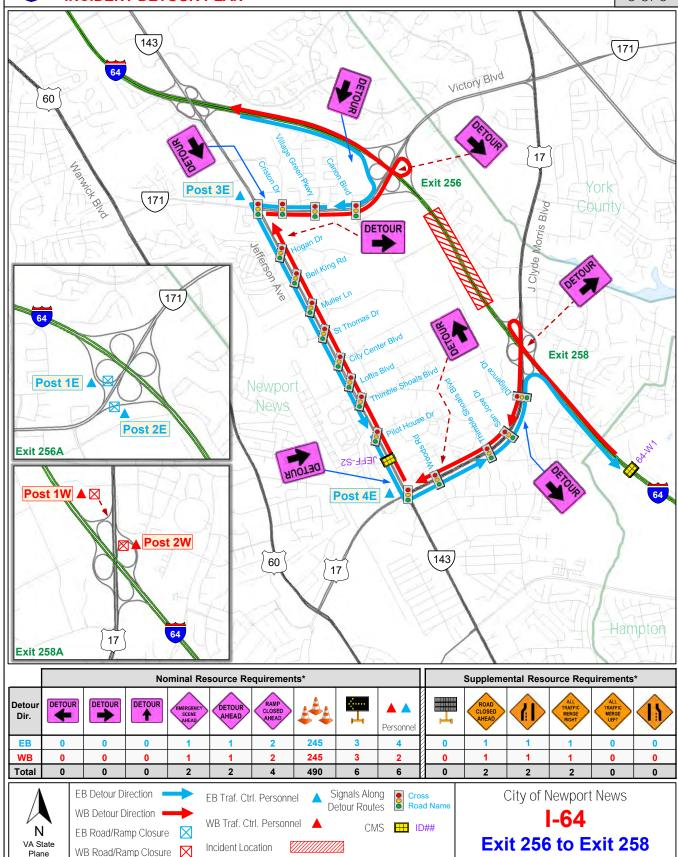






<sup>\*\*</sup> C = Coordinated; U = Uncoordinated; TBC = Time-Base Coordinated

Sheet 3 of 3









# **BETWEEN EXIT 258 & EXIT 261**

## TRAFFIC CONTROL POSTS

**I-64 EASTBOUND** 

Post 1E – Close ramp indicated on map

Post 2E - Close ramp indicated on map

Post 3E – Facilitate left-turn traffic from US 17 SB (J Clyde Morris Blvd) onto Rte 143 SB (Jefferson Ave)

## **DETOUR ROUTING INSTRUCTIONS**

- Take Exit 258A to merge onto US 17 SB (J Clyde Morris Blvd)
- Continue along US 17 (J Clyde Morris Blvd) for 1.4
- Turn LEFT at Rte 143 (Jefferson Ave) SB
- Continue along Rte 143 (Jefferson Ave) for 2.5 mi.
- Turn LEFT onto Harpersville Rd EB
- Continue along Harpersville Rd for 2.6 mi.
- Take RIGHT Exit for I-64 EB

## CHANGEABLE MESSAGE SIGNS\*\*\*\*

PCMS; I-64 EB, MM 258.0

Page 1: ROAD | CLOSED | AHEAD Page 2: FOLLOW | DETOUR

CMS 64-E5; I-64 EB, at Denbigh Blvd, MM 254.8

CMS JEFF-S2; Rte 143 SB before US 17 (J Clyde Morris

Blvd)

Page 1: ACCIDENT | I-64 E CLOSED | AT EXIT 258

Page 2: USE | ALTERNATE | ROUTE

## **I-64 WESTBOUND**

TRAFFIC CONTROL POSTS

Post 1W – Close ramp indicated on map

Post 2W - Close ramp indicated on map

#### DETOUR ROUTING INSTRUCTIONS

- Take Exit 261A to merge onto Hampton Roads Center
- Continue along Hampton Roads Center Pkwy for 2.9
- Turn RIGHT onto Rte 143 (Jefferson Ave) NB
- Continue along Rte 143 (Jefferson Ave) for 1.1 mi.
- Turn RIGHT onto US 17 (J Clyde Morris Blvd) NB
- Continue along US 17 (J Clyde Morris Blvd) for 1.6 mi.
- Take RIGHT Exit for I-64 WB

## CHANGEABLE MESSAGE SIGNS\*\*\*\*

PCMS; I-64 WB, MM 262.0

Page 1: ROAD | CLOSED | AHEAD

Page 2: FOLLOW | DETOUR

CMS HRCP-W1; Hampton Roads Center Pkwy WB before

Page 1: ACCIDENT | I-64 W CLOSED | AT EXIT 258

Page 2: USE | ALTERNATE | ROUTE

\*\* C = Coordinated; U = Uncoordinated; TBC = Time-Base Coordinated

## COORDINATING AGENCIES

VDOT TOC – Hampton Roads	City of Newport News Communications Division (PD)	City of Hampton Communications Center
VDOT – Williamsburg Residency		
Virginia State Police – Division 5		

Intersection	Operated By	Control Type*	Operation Type**
US 17 (J Clyde Morris Blvd) @ Diligence Dr	City of Newport News	Remote	С
US 17 (J Clyde Morris Blvd) @ San Jose Dr	City of Newport News	Remote	С
US 17 (J Clyde Morris Blvd) @ Thimble Shoals Blvd	City of Newport News	Remote	С
US 17 (J Clyde Morris Blvd) @ Woods Rd	City of Newport News	Remote	С
US 17 (J Clyde Morris Blvd) @ Rte 143 (Jefferson Ave)	City of Newport News	Remote	С
Rte 143 (Jefferson Ave) @ Groomer Rd	City of Newport News	Remote	С
Rte 143 (Jefferson Ave) @ Winston Ave	City of Newport News	Remote	С
Rte 143 (Jefferson Ave) @ Harpersville Rd	City of Newport News	Remote	С
Hampton Roads Center Pkwy @ Harpersville Rd	City of Hampton	Remote	TBC
Hampton Roads Center Pkwy @ Meridian Pkwy	City of Hampton	Remote	TBC
Hampton Roads Center Pkwy @ Micale Ave	City of Hampton	Remote	TBC
Hampton Roads Center Pkwy @ Big Bethel Rd	City of Hampton	Remote	TBC

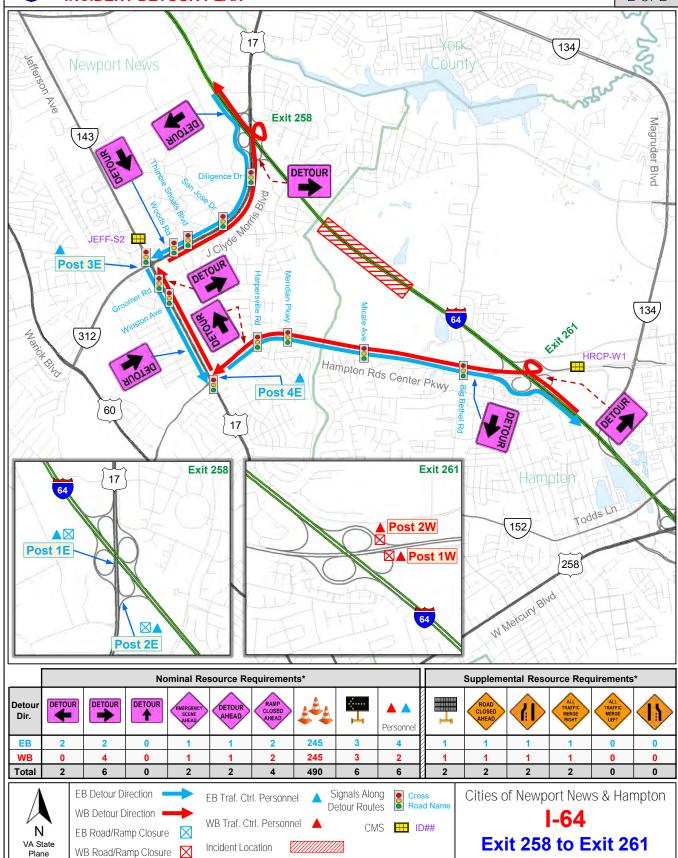
<sup>\*</sup> Control Type: Remote or On-Site







Sheet 2 of 2









## **I-664 SOUTHBOUND**

#### TRAFFIC CONTROL POSTS

Post 1S – Close ramp indicated on map and facilitate leftturn traffic from the I-664 SB off-ramp onto Aberdeen Rd SB

Post 2S – Facilitate left-turn traffic from Roanoke Ave NB onto the I-664 SB access ramp

#### **DETOUR ROUTING INSTRUCTIONS**

- Take Exit 3 to Aberdeen Rd SB
- Continue along Aberdeen Rd for 0.2 mi.
- Turn RIGHT onto Rte 351 (W Pembroke Ave) WB
- Continue along W Pembroke Ave for 1.0 mi.
- Turn RIGHT on Roanoke Ave NB
- · Continue along Roanoke Ave for 450 ft.
- Turn LEFT onto the I-664 SB access ramp

## CHANGEABLE MESSAGE SIGNS\*\*\*\*

CMS 664-O6; I-664 SB at MM 2.1

Page 1: DETOUR | USE | EXIT 3
Page 2: KEEP | LEFT | ON RAMP

CMS 664-O7; I-664 SB at MM 0.5

Page 1: ROAD | CLOSED | AHEAD

Page 2: FOLLOW | DETOUR

CMS 64-E1, 64-E2, 64-E5, 64-E6, 64-O25, 64-O26, LSAL-

N1, LSAL-S1, ARM-N1, MAG-S1, HRCP-W1

Page 1: ACCIDENT | I-664 S CLOSED | AT EXIT 3

Page 2: USE | ALTERNATE | ROUTE

CMS ABDN-N1, ABDN-S1

Page 1: ACCIDENT | RAMP TO I-664 S | CLOSED

Page 2: USE | ALTERNATE | ROUTE

#### I-664 NORTHBOUND

## TRAFFIC CONTROL POSTS

Post 1N – Close ramp indicated on map

Post 2N – Facilitate left-turn traffic from Roanoke Ave SB onto Rte 351 (W Pembroke Ave) EB

Post 3N – Facilitate left-turn traffic from Rte 351 (W Pembroke Ave) EB onto Aberdeen Rd NB

#### DETOUR ROUTING INSTRUCTIONS

- Take Exit 4 to Roanoke Ave SB
- Take immediate LEFT onto Rte 351 (W Pembroke Ave) EB
- Continue along W Pembroke Ave for 0.8 mi.
- Turn LEFT onto Aberdeen Ave NB
- Continue along Aberdeen Ave for 500 ft.
- Turn RIGHT onto the I-664 NB access ramp

## CHANGEABLE MESSAGE SIGNS\*\*\*\*

CMS MBT-? at MM 6.5

Page 1: ROAD | CLOSED | AHEAD

Page 2: FOLLOW | DETOUR

CMS MBT-5055, 664-I4, 664-I3, 664-I2, 664-I1

Page 1: ACCIDENT | ROAD CLOSED | AT EXIT 4

Page 2: USE | ALTERNATE | ROUTE

CMS HUNT-S2, HUNT-S1, 23rd-N1, 34th-RP

Page 1: ACCIDENT | I-664 N CLOSED | AT EXIT 4

Page 2: USE | ALTERNATE | ROUTE

CMS 164-W1, 164-W2, 164-W3, R58-E1, AIRLN-W1, 264-

W1, 264-W1A, 264-W2, 64-I1, 64-I2

Page 1: ACCIDENT | I-664 N CLOSED | AT EXIT 4

Page 2: USE | ALTERNATE | ROUTE

## **COORDINATING AGENCIES**

VDOT TOC - Hampton Roads	James City County Emergency Communications	City of Hampton Communications Center
Virginia State Police – Division 5		

Intersection	Operated By	Control Type*	Operation Type**
I-664 NB off-ramp @ Roanoke Ave	City of Newport News	Remote	С
Rte 351 (39th Ave) @ Roanoke Ave	City of Newport News	Remote	С
Rte 351 (39th Ave) @ Chestnut Ave	City of Newport News	Remote	С
Rte 351 (39th Ave) @ Aberdeen Rd	City of Hampton	Remote	TBC
Aberdeen Rd @ I-664 NB on/off-ramp	City of Hampton	Remote	TBC
Aberdeen Rd @ I-664 SB on/off-ramp	City of Hampton	Remote	TBC

<sup>\*</sup> Control Type: Remote or On-Site


<sup>\*\*</sup> C = Coordinated; U = Uncoordinated; TBC = Time-Base Coordinated







Sheet 2 of 2









## **I-664 SOUTHBOUND**

### TRAFFIC CONTROL POSTS

Post 1S – Facilitate left-turn traffic from the I-664 SB offramp onto Chestnut Ave SB

Post 2S – Facilitate left-turn traffic from Roanoke Ave NB onto the I-664 SB access ramp

## **DETOUR ROUTING INSTRUCTIONS**

- Take Exit 4 to Chestnut Ave SB
- Continue along Chestnut Ave for 400 ft.
- Turn RIGHT onto Rte 351 (39th St) WB
- Continue along Rte 351 (39th St) for 0.1 mi.
- Turn RIGHT onto Roanoke Ave NB
- Continue along Roanoke Ave for 450 ft.
- Turn LEFT onto the I-664 SB access ramp

## **CHANGEABLE MESSAGE SIGNS\*\*\*\***

CMS 664-O7; I-664 SB at MM 0.5

Page 1: ROAD | CLOSED | AHEAD

Page 2: FOLLOW | DETOUR

CMS 64-E1, 64-E2, 64-E5, 64-E6, 64-O25, 64-O26, LSAL-

N1, LSAL-S1, ARM-N1, MAG-S1, HRCP-W1

Page 1: ACCIDENT | I-664 S CLOSED | AT EXIT 4

Page 2: DETOUR | AHEAD

## **I-664 NORTHBOUND**

## TRAFFIC CONTROL POSTS

Post 1N – Facilitate left-turn traffic from Roanoke Ave SB onto Rte 351 (39th St) EB

Post 2N – Facilitate left-turn traffic from Rte 351 (39<sup>th</sup> St) EB onto Chestnut Ave NB

## **DETOUR ROUTING INSTRUCTIONS**

- Take Exit 4 to Roanoke Ave SB
- Take Immediate LEFT onto Rte 351 (39<sup>th</sup> St) EB
- Continue along Rte 351 (39th St) for 0.1 mi.
- Turn LEFT onto Chestnut Ave NB
- Take immediate RIGHT onto the I-664 NB access ramp

### CHANGEABLE MESSAGE SIGNS\*\*\*\*

CMS MBT-? at MM 6.5

Page 1: ROAD | CLOSED | AHEAD

Page 2: FOLLOW | DETOUR

CMS MBT-5055, 664-I4, 664-I3, 664-I2, 664-I1

Page 1: ACCIDENT | ROAD CLOSED | AT EXIT 4

Page 2: USE | ALTERNATE | ROUTE

CMS HUNT-S2, HUNT-S1, 23rd-N1, 34th-RP

Page 1: ACCIDENT | I-664 N CLOSED | AT EXIT 4

Page 2: USE | ALTERNATE | ROUTE

CMS 164-W1, 164-W2, 164-W3, R58-E1, AIRLN-W1, 264-

W1, 264-W1A, 264-W2, 64-I1, 64-I2

Page 1: ACCIDENT | I-664 N CLOSED | AT EXIT 4

Page 2: USE | ALTERNATE | ROUTE

#### **COORDINATING AGENCIES**

VDOT TOC - Hampton Roads	Virginia State Police – Division 5	City of Newport News Communications Division (PD)

Intersection	Operated By	Control Type*	Operation Type**
I-664 NB off-ramp @ Roanoke Ave	City of Newport News	Remote	С
Rte 351 (39th Ave) @ Roanoke Ave	City of Newport News	Remote	С
Rte 351 (39th Ave) @ Chestnut Ave	City of Newport News	Remote	С
Chestnut Ave @ I-664 NB On-Ramp	City of Newport News	Remote	С
Chestnut Ave @ I-664 SB off-ramp	City of Newport News	Remote	С

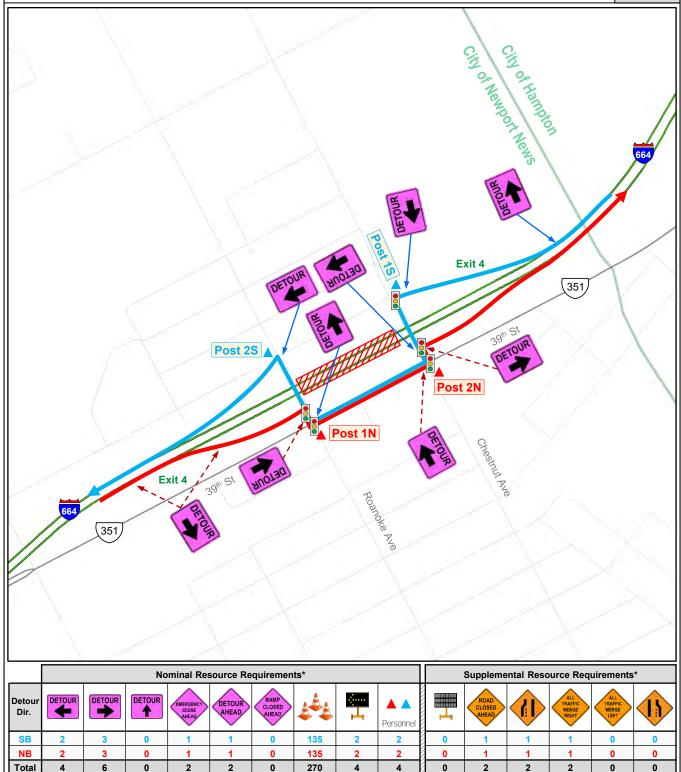
<sup>\*</sup> Control Type: Remote or On-Site

<sup>\*\*</sup> C = Coordinated; U = Uncoordinated; TBC = Time-Base Coordinated









Signals Along

**Detour Routes** 

CMS

**Ⅲ** ID##



City of Newport News

**I-664** 

Exit 4





SB Traf. Ctrl. Personnel

NB Traf. Ctrl. Personnel

Incident Location

SB Detour Direction

NB Detour Direction

SB Road/Ramp Closure

NB Road/Ramp Closure

Ν

VA State

Plane

## **I-664 SOUTHBOUND**

### TRAFFIC CONTROL POSTS

Post 1S – Close ramp indicated on map

Post 2S – Facilitate left-turn traffic from the I-664 SB offramp onto Chestnut Ave SB

Post 3S – Facilitate left-turn traffic from Madison Ave NB onto 40<sup>th</sup> St WB

Post 4S – Facilitate left-turn traffic from 40<sup>th</sup> St WB onto Rte 143 (Jefferson Ave) SB

#### **DETOUR ROUTING INSTRUCTIONS**

- Take Exit 4 to Chestnut Ave SB
- Continue along Chestnut Ave for 400 ft.
- Turn RIGHT onto Rte 351 (39th St) WB
- Continue along Rte 351 (39<sup>th</sup> St) for 0.7 mi.
- Turn RIGHT onto Madison Ave NB
- Turn immediately LEFT onto 40<sup>th</sup> St WB
- Continue along 40th St for 0.2 mi.
- Turn LEFT onto Rte 143 (Jefferson Ave) SB
- Take immediate RIGHT exit for the I-664 SB access ramp

## CHANGEABLE MESSAGE SIGNS\*\*\*\*

CMS 664-O7; I-664 SB at MM 0.5

Page 1: ROAD | CLOSED | AHEAD

Page 2: FOLLOW | DETOUR

CMS 64-E1, 64-E2, 64-E5, 64-E6, 64-O25, 64-O26, LSAL-

N1, LSAL-S1, ARM-N1, MAG-S1, HRCP-W1

Page 1: ACCIDENT | I-664 S CLOSED | AT EXIT 4

Page 2: DETOUR | AHEAD

## **I-664 NORTHBOUND**

## TRAFFIC CONTROL POSTS

Post 1N – Close ramp indicated on map

Post 2N – Facilitate left-turn traffic from 36<sup>th</sup> St EB onto Marshall Ave NB

Post 3N – Facilitate left-turn traffic from Rte 351 (39<sup>th</sup> St) EB onto Chestnut Ave NB

#### **DETOUR ROUTING INSTRUCTIONS**

- Take Exit 5 to 36<sup>th</sup> St EB
- Continue along 36th St for 0.3 mi.
- Turn LEFT onto Marshall Ave NB
- Continue along Marshall Ave for 0.1 mi.
- Turn RIGHT onto Rte 351 (39th St) EB
- Continue along Rte 351 (39th St) for 0.6 mi.
- Turn LEFT onto Chestnut Ave NB
- Take immediate RIGHT exit for the I-664 NB access ramp

## CHANGEABLE MESSAGE SIGNS\*\*\*\*

CMS MBT-? at MM 6.5

Page 1: ROAD | CLOSED | AHEAD

Page 2: FOLLOW | DETOUR

CMS MBT-5055, I-664 NB at MM 7.8; CMS 664-I4 MM 12.9

Page 1: ROAD | CLOSED AHEAD | AT EXIT 5

Page 2: FOLLOW | DETOUR

CMS 664-I3, 664-I2, 664-I1, R17-S4

Page 1: ACCIDENT | ROAD CLOSED | AT EXIT 5

Page 2: USE | ALTERNATE | ROUTE

CMS HUNT-S2, HUNT-S1, 23rd-N1, 34th-RP

Page 1: ACCIDENT | I-664 NB RAMP | CLOSED AHEAD

Page 2: USE | ALTERNATE | ROUTE

CMS 164-W1, 164-W2, 164-W3, R58-E1, AIRLN-W1, 264-

W1, 264-W1A, 264-W2, 64-I1, 64-I2

Page 1: ACCIDENT | I-664 N CLOSED | AT EXIT 5

Page 2: USE | ALTERNATE | ROUTE

#### COORDINATING AGENCIES

VDOT TOC - Hampton Roads	Virginia State Police – Division 5	City of Newport News Communications Division (PD)









Intersection	Operated By	Control Type*	Operation Type**
36th St @ Rte 143 (Jefferson Ave)	City of Newport News	Remote	С
36 <sup>th</sup> St @ Marshall Ave	City of Newport News	Remote	С
39th Ave @ Chestnut Ave	City of Newport News	Remote	С
Chestnut Ave @ I-664 NB On-Ramp	City of Newport News	Remote	С
Chestnut Ave @ I-664 SB off-ramp	City of Newport News	Remote	С
Rte 351 (39th St) @ Roanoke Ave	City of Newport News	Remote	С
Rte 351 (39th St) @ Marshall Ave	City of Newport News	Remote	С
Rte 143 (Jefferson Ave) @ 40 <sup>th</sup> St	City of Newport News	Remote	С

<sup>\*</sup> Control Type: Remote or On-Site



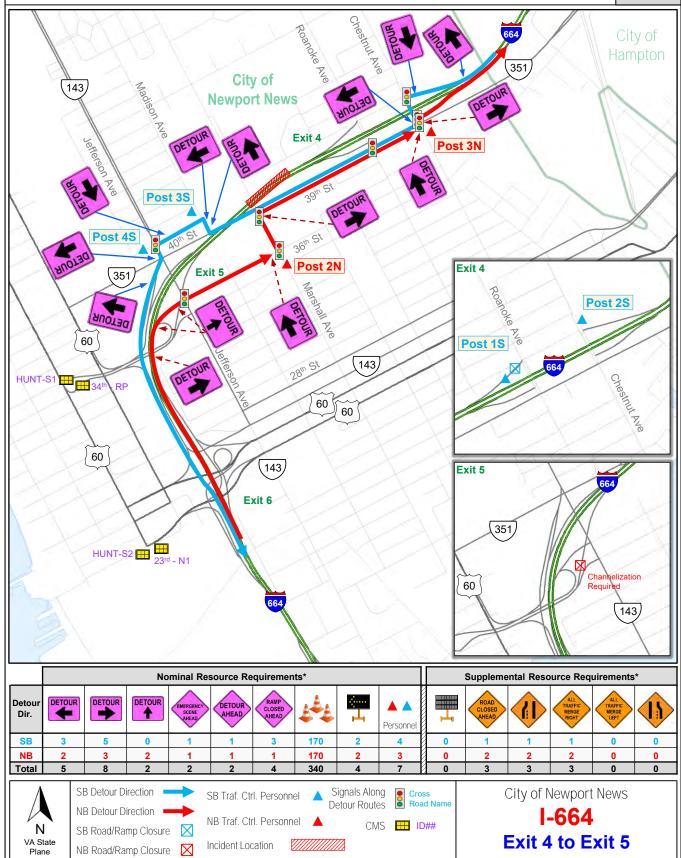






<sup>\*\*</sup> C = Coordinated; U = Uncoordinated; TBC = Time-Base Coordinated

Sheet 3 of 3









Sheet 1 of 2

## I-664 SOUTHBOUND

## **I-664 NORTHBOUND**

#### TRAFFIC CONTROL POSTS

## D--+40 Ol--- ---- indi--+-d -- ---

Post 1S – Close ramp indicated on map Post 2S – Close ramp indicated on map

Post 3S – Close ramp indicated on map

Post 4S – Close ramp indicated on map

Post 5S - Close ramp indicated on map

#### **DETOUR ROUTING INSTRUCTIONS**

- All I-664 SB traffic prior to MMMBT will be diverted to HRBT
- Motorists whose destination is before Exit 7 will be allowed to continue to their destination

## CHANGEABLE MESSAGE SIGNS\*\*\*\*

CMS 664-05

Page 1: ROAD | CLOSED | AHEAD Page 2: ALL TRAFFIC | MUST EXIT

CMS 664-06

Page 1: ROAD | CLOSED | AT EXIT 5
Page 2: LOCAL | TRAFFIC | ONLY

CMS 664-07

Page 1: ACCIDENT | I-664 MMMBT | CLOSED

Page 2: LOCAL | TRAFFIC | ONLY CMS 64-E1, 64-E2, 64-E5, 64-E6

Page 1: ACCIDENT | I-664 MMMBT | CLOSED Page 2: ALTERNATE | ROUTE | I-64 HRBT

CMS 64-O25, 64-O26, LSAL-N1, LSAL-S1, ARM-N1, MAG-S1, HRCP-W1, HUNT-S2, HUNT-S1, 23rd-N1, 34th-RP,

R17-S4

Page 1: ACCIDENT | I-664 MMMBT | CLOSED

Page 2: USE | ALTERNATE | ROUTE

## TRAFFIC CONTROL POSTS

Post 1N – Close ramp indicated on map

Post 2N – Close ramp indicated on map

Post 3N - Close ramp indicated on map

Post 4N - Close ramp indicated on map

### **DETOUR ROUTING INSTRUCTIONS**

- All I-664 NB traffic on the south side of MMMBT will be diverted to HRBT
- Motorists whose destination is before Exit 8 will be allowed to continue to their destination

## CHANGEABLE MESSAGE SIGNS\*\*\*\*

CMS 664-I4; I-664 NB at MM 12.9

Page 1: ACCIDENT | I-664 MMMBT | CLOSED

Page 2: LOCAL | TRAFFIC | ONLY

CMS 664-I3, 664-I2, 664-I1

Page 1: ACCIDENT | I-664 MMMBT | CLOSED

Page 2: USE | ALTERNATE | ROUTE

CMS 164-W1, 164-W2, 164-W3, R58-E1, AIRLN-W1, 264-

W1, 264-W1A, 264-W2, 64-I1, 64-I2, 168BY-N1
Page 1: ACCIDENT | I-664 MMMBT | CLOSED
Page 2: ALTERNATE | ROUTE | I-64 HRBT

## **COORDINATING AGENCIES**


VDOT TOO III I D	City of Newport News Communications	City of Suffalk ECC
VDOT TOC - Hampton Roads	Division (PD)	City of Suffolk ECC
Vincinia Otata Balian Bisiana E	City of Norfolk Emergency	City of Hampton Communications
Virginia State Police – Division 5	Communications	Center
Portsmouth ECC		







Sheet 2 of 2









## I-64 EASTBOUND

## TRAFFIC CONTROL POSTS

Post 1E - Close ramp indicated on map

Post 2E – Facilitate left-turn traffic from 4<sup>th</sup> View St onto I-64

Post 3E – Facilitate traffic on Rte 168 (W Ocean View Ave) at 13<sup>th</sup> View St

## **DETOUR ROUTING INSTRUCTIONS**

- Take Exit 272 to merge onto Bayville St
- Turn LEFT onto Bayville St
- Continue along Bayville St for 0.4 mi.
- Route becomes 13th View St
- Continue along 13<sup>th</sup> View St for 0.2 mi.
- Turn RIGHT onto Rte 168 (W Ocean View Ave)
- Continue along Rte 168 (W Ocean View Ave) for 1.6 mi.
- Turn RIGHT onto 4<sup>th</sup> View St
- Continue along 4<sup>th</sup> View St for 0.3 mi.
- Turn LEFT to merge onto I-64 EB

## **CHANGEABLE MESSAGE SIGNS\*\*\*\***

PCMS; I-64 EB, MM 271.0

Page 1: ROAD | CLOSED | AHEAD

Page 2: FOLLOW | DETOUR

CMS 64-I22; I-64 EB, between King St and Settlers Landing

Rd, MM 266.5

Page 1: ACCIDENT | ROAD CLOSED | AT EXIT 272

Page 2: USE | ALTERNATE | ROUTE

#### **I-64 WESTBOUND**

## TRAFFIC CONTROL POSTS

Post 1W – Close ramp indicated on map

Post 2W – Facilitate left-turn traffic from 4<sup>th</sup> View St onto Rte 168 (W Ocean View Ave)

Post 3W – Facilitate left-turn traffic from Rte 168 (W Ocean View Ave) onto I-64 WB

#### **DETOUR ROUTING INSTRUCTIONS**

- Take Exit 273 to merge onto 4<sup>th</sup> View St
- Turn RIGHT onto 4<sup>th</sup> View St
- Continue along 4th View St for 0.2 mi.
- Turn LEFT onto Rte 168 (W Ocean View Ave)
- Continue along Rte 168 (W Ocean View Ave) for 1.9 mi
- Turn LEFT onto I-64 WB

#### CHANGEABLE MESSAGE SIGNS\*\*\*\*

CMS 64-O24; I-64 WB, Before Mason Creek Rd, MM 274.5

Page 1: ROAD | CLOSED | AHEAD

Page 2: FOLLOW | DETOUR

CMS 64-O23

Page 1: ACCIDENT | ROAD CLOSED | AT EXIT 273

Page 2: USE | ALTERNATE | ROUTE

## COORDINATING AGENCIES

- 1		
l	VDOT TOC – Hampton Roads	
l	Virginia State Police – Division 5	
l	City of Norfolk Emergency	
l	Communications	

Intersection	Operated By	Control Type*	Operation Type**
Rte 168 (W Ocean View Ave) @ 4th View Ave	City of Norfolk		

<sup>\*</sup> Control Type: Remote or On-Site

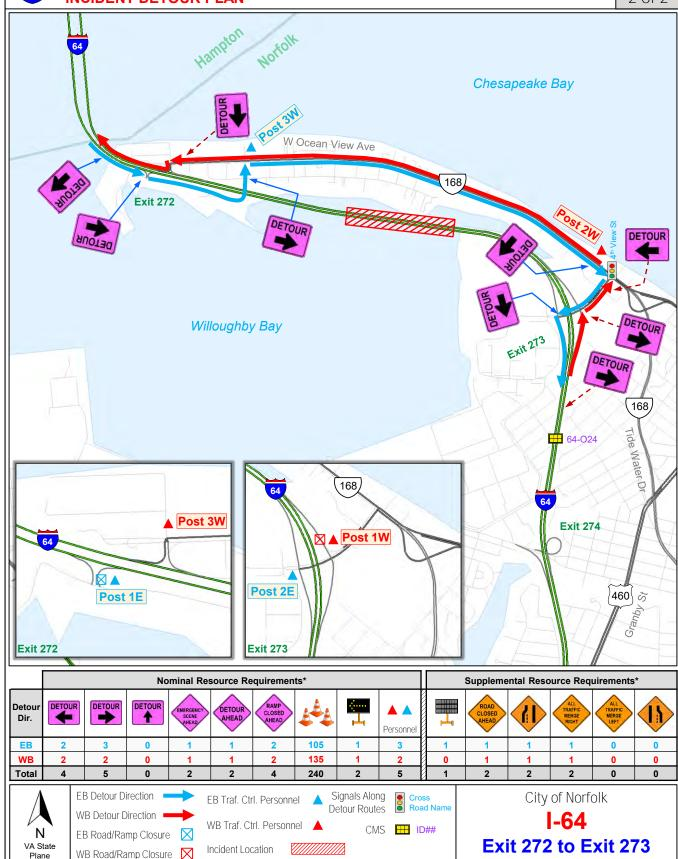






<sup>\*\*</sup> C = Coordinated; U = Uncoordinated; TBC = Time-Base Coordinated

Sheet 2 of 2









## TRAFFIC CONTROL POSTS

**I-64 EASTBOUND** 

Post 1E – Facilitate thru traffic from the I-64 EB off-ramp onto the I-64 EB on-ramp

#### **DETOUR ROUTING INSTRUCTIONS**

- Take Exit 273 to US 60/4th View St/Ocean View
- Proceed STRAIGHT onto the I-64 EB access ramp

## **CHANGEABLE MESSAGE SIGNS\*\*\*\***

CMS 64-I21; I-64 EB, 0.2 mi prior to Exit 273
Page 1: ROAD | CLOSED | AHEAD

Page 2: FOLLOW | DETOUR

**CMS HRT-5057** 

Page 1: ACCIDENT | I-64 E CLOSED | AT EXIT 267

Page 2: DETOUR | AHEAD

## **I-64 WESTBOUND**

## TRAFFIC CONTROL POSTS

Post 1W – Facilitate thru traffic from the I-64 WB off-ramp onto the I-64 WB on-ramp

#### **DETOUR ROUTING INSTRUCTIONS**

- Take Exit 273 to 4<sup>th</sup> View St/Ocean View
- Proceed STRAIGHT onto the I-64 WB access ramp

## CHANGEABLE MESSAGE SIGNS\*\*\*\*

CMS 64-024; I-64 EB, 0.2 mi prior to Exit 273

Page 1: ROAD | CLOSED | AHEAD

Page 2: FOLLOW | DETOUR

CMS 64-O23, CMS 64-O22

Page 1: ACCIDENT | I-64 W CLOSED | AT EXIT 273

Page 2: USE | ALTERNATE | ROUTE

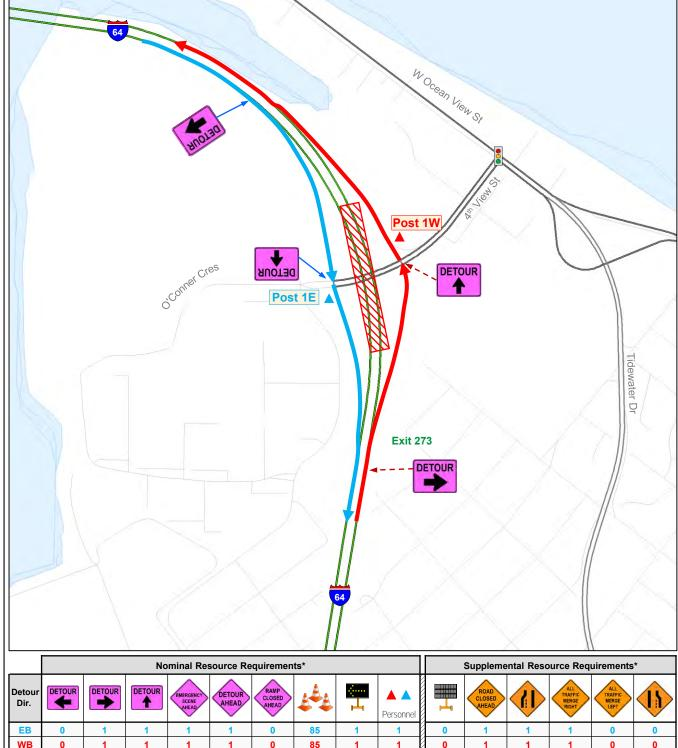
## **COORDINATING AGENCIES**


VDOT TOC - Hampton Roads	City of Norfolk Emergency Communications	
VDOT - Williamsburg Residency		
Virginia State Police – Division 5		











CMS Ⅲ ID## Incident Location

City of Norfolk **I-64** 









WB Road/Ramp Closure

VA State

Plane

## **I-64 EASTBOUND**

#### TRAFFIC CONTROL POSTS

Post 1E - Close ramp indicated on map and facilitate leftturn traffic from I-64 IL off-ramp onto 4th View St NB

Post 2E - Close ramp indicated on map

Post 3E – Facilitate left-turn traffic from US 460 (Granby St) WB onto Rte 165 (E Little Creek Rd) EB

#### DETOUR ROUTING INSTRUCTIONS\*\*\*

- Take Exit 273 to 4<sup>th</sup> View St NB
- Continue along 4<sup>th</sup> View St for 0.3 mi.
- Turn RIGHT onto Rte 168 (Tidewater Dr) SB
- Continue along Rte 168 (Tidewater Dr) for 0.9 mi.
- Turn RIGHT onto US 460 (Granby St) WB
- Continue along US 460 (Granby St) for 2.4 mi.
- Turn LEFT onto Rte 165 (E Little Creek Rd) EB
- Continue along Rte 165 (E Little Creek Rd) for 0.4 mi.
- Turn RIGHT onto the I-64 EB access ramp

## DETOUR ROUTING INSTRUCTIONS (To I-564 EB)\*\*\*

- Take Exit 273 to 4<sup>th</sup> View St NB
- Continue along 4<sup>th</sup> View St for 0.3 mi.
- Turn RIGHT onto Rte 168 (Tidewater Dr) SB
- Continue along Rte 168 (Tidewater Dr) for 0.9 mi.
- Turn RIGHT onto US 460 (Granby St) WB
- Continue along US 460 (Granby St) for 2.4 mi.
- Turn RIGHT onto Rte 165 (W Little Creek Rd) WB

#### \*\*\*DETOURS OCCUR SIMULTANEOUSLY

#### CHANGEABLE MESSAGE SIGNS\*\*\*\*

CMS 64-I21, HRT-5057 (East Portal) Page 1: ROAD | CLOSED | AHEAD

Page 2: FOLLOW | DETOUR

CMS 64-I22, 64-I23

Page 1: ACCIDENT | ROAD CLOSED | AT EXIT 273

Page 2: EXPECT | DELAY

CMS 64-E1, 64-E2, 664-I7, 664-I6, ARM-N1, LSAL-N1,

LSAL-S1

Page 1: ACCIDENT | I-64 E CLOSED | AT EXIT 273

Page 2: ALT ROUTE | USE | I-664 MMMBT

## **I-64 WESTBOUND**

#### TRAFFIC CONTROL POSTS

Post 1W - Close ramp indicated on map

Post 2W - Close left-turn lane from US 460 (Granby St) EB onto Maple Ave

Post 3W – Facilitate left-turn traffic from Granby St EB onto Rte 168 (Tidewater Dr) NB

Post 4W – Facilitate left-turn traffic from Rte 168 (Tidewater Dr) NB to 4th View St SB

Post 5W - Close ramp indicated on map

## **DETOUR ROUTING INSTRUCTIONS\*\*\***

- Take Exit 276A to US 460 (Granby St) EB
- Continue along US 460 (Granby St) for 2.4 mi.
- Turn LEFT onto Rte 168 (Tidewater Dr) NB
- Continue along Rte 168 (Tidewater Dr) for 0.9 mi.
- Turn LEFT onto 4th View St SB
- Continue along 4<sup>th</sup> View St for 0.2 mi.
- Take RIGHT exit for the I-64 WB access ramp

### DETOUR ROUTING INSTRUCTIONS (From I-564 WB)\*\*\*

- Take Exit 276C to Rte 165 (E Little Creek Rd) WB
- Continue along E Little Creek Rd WB for 0.3 mi.
- Turn RIGHT onto US 460 (Granby St) EB
- Continue along US 460 (Granby St) for 2.4 mi.
- Turn LEFT onto Rte 168 (Tidewater Dr NB
- Continue along Rte 168 (Tidewater Dr) for 0.9 mi.
- Turn LEFT onto 4<sup>th</sup> View St SB
- Continue along 4<sup>th</sup> View St for 0.2 mi.
- Take RIGHT exit for the I-64 WB access ramp

## \*\*\*DETOURS OCCUR SIMULTANEOUSLY

## CHANGEABLE MESSAGE SIGNS\*\*\*\*

CMS 64-O21

Page 1: ROAD | CLOSED | AHEAD

Page 2: FOLLOW | DETOUR

CMS 64-O17, 64-O18, 64-O19, 64-O20

Page 1: ACCIDENT | ROAD CLOSED | AT EXIT 276

Page 2: DETOUR | AHEAD

CMS 64-O15, 64-O16, NORV-W1, NH-S1, NH-N1, 264-W9, 264-W10, 264-W12, 264-W13, 264-E5, 264-E6, 264-E7

Page 1: ACCIDENT | I-64 W CLOSED | AT EXIT 276

Page 2: USE | ALTERNATE | ROUTE CMS 564-E1, 564-E2, 564-E3, 564-E4

Page 1: ACCIDENT | ROAD CLOSED | AT I-64 WEST

Page 2: DETOUR | AHEAD CMS USN-1, USN-2, USN-3

Page 1: ACCIDENT | ROAD CLOSED | AT I-64 WEST

Page 2: USE | ALTERNATE | ROUTE









## **COORDINATING AGENCIES**

VDOT TOC – Hampton Roads	oton Roads Virginia State Police – Division 5 City of Norfo	

Intersection	Operated By	Control Type*	Operation Type**
Rte 168 (Tidewater Dr) @ 4 <sup>th</sup> View St	City of Norfolk	Remote	С
Rte 168 (Tidewater Dr) @ Mason Creek Rd	City of Norfolk	Remote	С
US 460 (Granby St) @ Maple Ave	City of Norfolk	Remote	С
US 460 (Granby St) @ Ocean Ave	City of Norfolk	Remote	С
US 460 (Granby St) @ Bay Ave	City of Norfolk	Remote	С
US 460 (Granby St) @ Bayview Blvd	City of Norfolk	Remote	С
US 460 (Granby St) @ E Admiral Taussig Blvd	City of Norfolk	Remote	С
US 460 (Granby St) @ Rte 165 (W Little Creek Rd)	City of Norfolk	Remote	С
Rte 165 (Little Creek Rd) @ K&K Square Shopping Center Entrance	City of Norfolk	Remote	С
Rte 165 (Little Creek Rd) @ Farm Fresh Shopping Center Entrance	City of Norfolk	Remote	С
Rte 165 (Little Creek Rd) @ Waco St	City of Norfolk	Remote	С
Rte 165 (Little Creek Rd) @ I-64 on-ramp	City of Norfolk	Remote	С
Rte 337 (Bellinger Blvd) @ Bainbridge Ave	City of Norfolk	Remote	С

<sup>\*</sup> Control Type: Remote or On-Site



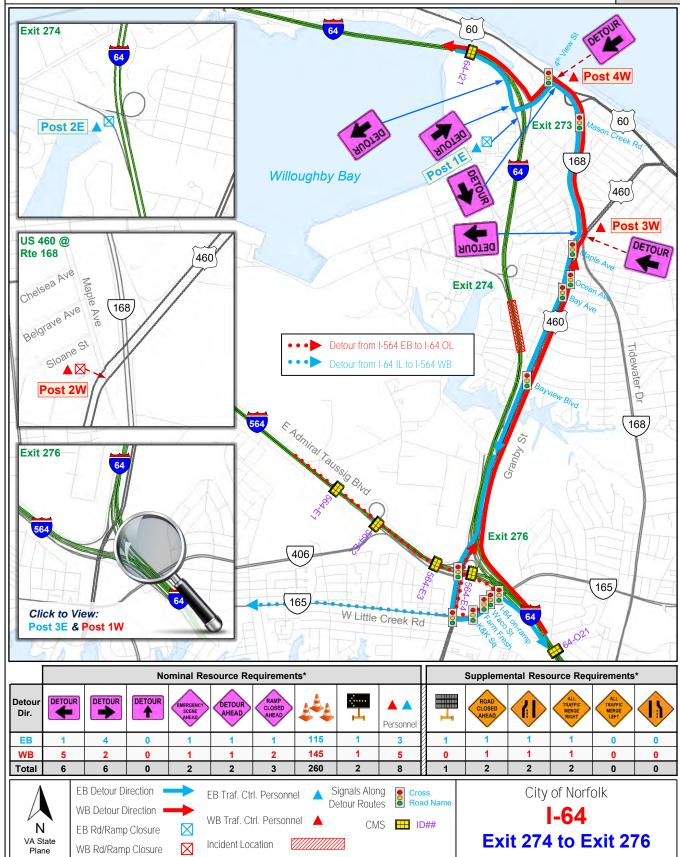






<sup>\*\*</sup> C = Coordinated; U = Uncoordinated; TBC = Time-Base Coordinated

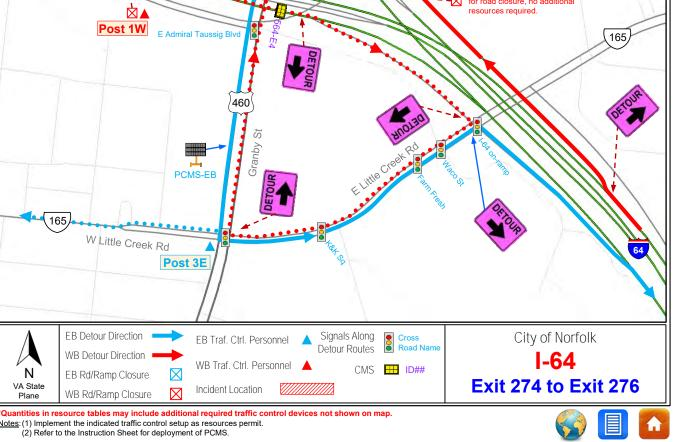
Sheet 3 of 4











## **I-64 EASTBOUND**

#### TRAFFIC CONTROL POSTS

Post 1E – Facilitate left-turn traffic from US 460 (Granby St) EB onto Rte 165 (E Little Creek Rd) EB

Post 2E - Close ramp indicated on map

#### **DETOUR ROUTING INSTRUCTIONS\*\*\***

- Take Exit 276 to US 460 (Granby St) SB
- Continue along US 460 (Granby St) for 0.3 mi.
- Turn LEFT onto Rte 165 (E Little Creek Rd) EB
- Continue along Rte 165 (E Little Creek Rd) for 1.1 mi.
- Turn RIGHT onto Rte 168 (Tidewater Dr SB
- Continue along Rte 168 (Tidewater Dr) for 0.7 mi.
- Take RIGHT exit for the I-64 EB access ramp

### DETOUR ROUTING INSTRUCTIONS (From I-564 EB)\*\*\*

- Take Exit 276C
- Turn LEFT onto Rte 165 (E Little Creek Rd) EB
- Continue along Rte 165 (E Little Creek Rd) for 0.8 mi.
- Turn RIGHT onto Rte 168 (Tidewater Dr) SB
- Continue along Rte 168 (Tidewater Dr) for 0.7 mi.
- Take RIGHT exit for the I-64 EB access ramp

## \*\*\*DETOURS OCCUR SIMULTANEOUSLY

#### CHANGEABLE MESSAGE SIGNS\*\*\*\*

CMS 64-I19, 64-I20

Page 1: ROAD | CLOSED | AHEAD

Page 2: FOLLOW | DETOUR

CMS 64-I21, HRT-5057

Page 1: ACCIDENT | ROAD CLOSED | AT EXIT 276

Page 2: DETOUR | AHEAD

CMS 64-I22, 64-I23

Page 1: ACCIDENT | ROAD CLOSED | AT EXIT 276

Page 2: EXPECT | DELAY

CMS 64-E1, 64-E2, 664-I7, 664-I6, ARM-N1, LSAL-N1,

LSAL-S1

Page 1: ACCIDENT | I-64 E CLOSED | AT EXIT 276

Page 2: USE | ALTERNATE | ROUTE CMS 564-E1, 564-E2, 564-E3, 564-E4

Page 1: ACCIDENT | ROAD CLOSED | AT I-64 EAST

Page 2: DETOUR | AHEAD CMS USN-1, USN-2, USN-3

Page 1: ACCIDENT | ROAD CLOSED | AT I-64 EAST

Page 2: USE | ALTERNATE | ROUTE

## **I-64 WESTBOUND**

## TRAFFIC CONTROL POSTS

Posts 1W-3W – Close ramp indicated on map Post 4W – Facilitate left-turn traffic from Rte 168 (Tidewater Dr) NB onto Rte 165 (W Little Creek Rd) WB

Post 5W – Facilitate left-turn traffic from US 460 (Granby St)
WB onto the I-64 WB access ramp

## **DETOUR ROUTING INSTRUCTIONS\*\*\***

- Take Exit 277 to Rte168 (Tidewater Dr) NB
- Continue along Rte168 (Tidewater Dr) for 0.5 mi
- Turn LEFT onto Rte 165 (E Little Creek Rd) WB
- Continue along Rte 165 (E Little Creek Rd) for 1.1 mi.
- Turn RIGHT onto US 460 (Granby St) NB
- Continue along US 460 (Granby St) for 1.2 mi.
- Take LEFT exit for the I-64 WB access ramp

## DETOUR ROUTING INSTRUCTIONS (To I-564 WB)\*\*\*

- Take Exit 277 to Rte168 (Tidewater Dr) NB
- Continue along Rte168 (Tidewater Dr) for 0.5 mi
- Turn LEFT onto Rte 165 (E Little Creek Rd) WB
- Continue along Rte 165 (E Little Creek Rd) for 1.1 mi.
- Turn RIGHT onto US 460 (Granby St) NB
- Continue along US 460 (Granby St) for 0.3 mi.
- Take RIGHT exit for the I-564 WB access ramp

## \*\*\*DETOURS OCCUR SIMULTANEOUSLY

## CHANGEABLE MESSAGE SIGNS\*\*\*\*

CMS 64-O20

Page 1: ROAD | CLOSED | AHEAD

Page 2: FOLLOW | DETOUR CMS 64-O17, 64-O18, 64-O19

Page 1: ACCIDENT | ROAD CLOSED | AT EXIT 277

Page 2: DETOUR | AHEAD

CMS 64-O15, 64-O16, NORV-W1, NH-S1, NH-N1, 264-W9,

264-W10, 264-W12, 264-W13, 264-E5, 264-E6, 264-E7

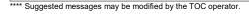
Page 1: ACCIDENT | I-64 W CLOSED | AT EXIT 277

Page 2: USE | ALTERNATE | ROUTE









## **COORDINATING AGENCIES**

	VDOT TOC – Hampton Roads	Virginia State Police – Division 5	City of Norfolk Emergency Communications
l			

Intersection	Operated By	Control Type*	Operation Type**
US 460 (Granby St) @ E Admiral Taussig Blvd	City of Norfolk	Remote	С
US 460 (Granby St) @ Rte 165 (W Little Creek Rd)	City of Norfolk	Remote	С
Rte 165 (Little Creek Rd) @ K&K Square Shopping Center Entrance	City of Norfolk	Remote	С
Rte 165 (Little Creek Rd) @ Farm Fresh Shopping Center Entrance	City of Norfolk	Remote	С
Rte 165 (Little Creek Rd) @ Waco St	City of Norfolk	Remote	С
Rte 165 (Little Creek Rd) @ I-64 on-ramp	City of Norfolk	Remote	С
Rte 165 (Little Creek Rd) @ I-64 off-ramp	City of Norfolk	Remote	С
Rte 165 (Little Creek Rd) @ Galveston Blvd	City of Norfolk	Remote	С
Rte 165 (Little Creek Rd) @ Simons Dr	City of Norfolk	Remote	С
Rte 165 (Little Creek Rd) @ Van Patten Rd	City of Norfolk	Remote	С
Rte 165 (Little Creek Rd) @ Southern Shopping Center Entrance	City of Norfolk	Remote	С
Rte 165 (Little Creek Rd) @ Rte 168 (Tidewater Dr)	City of Norfolk	Remote	С
Rte 168 (Tidewater Dr) @ Southern Shopping Center Entrance	City of Norfolk	Remote	С
Rte 168 (Tidewater Dr) @ Stanley St	City of Norfolk	Remote	С
Rte 168 (Tidewater Dr) @ Biltmore Rd	City of Norfolk	Remote	С

<sup>\*</sup> Control Type: Remote or On-Site









<sup>\*\*</sup> C = Coordinated; U = Uncoordinated; TBC = Time-Base Coordinated



**Exit 276 to Exit 277** 





Incident Location

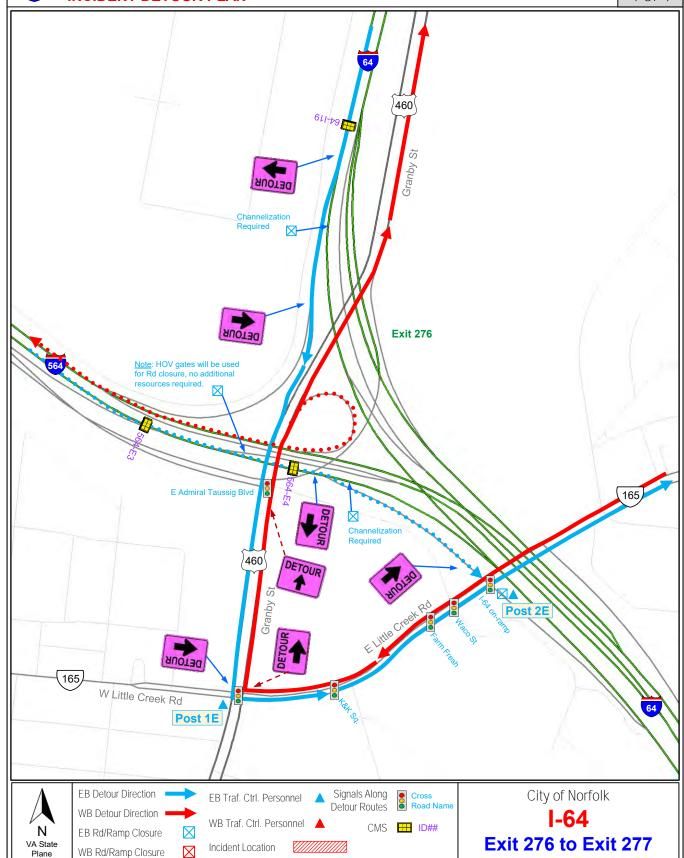
EB Rd/Ramp Closure

WB Rd/Ramp Closure

VA State

Plane

Sheet 4 of 4









Sheet 1 of 3

## **I-64 EASTBOUND**

#### TRAFFIC CONTROL POSTS

Post 1E - Close ramp indicated on map

Post 2E - Close ramp indicated on map

#### **DETOUR ROUTING INSTRUCTIONS**

- Take Exit 277 to Rte 168 (Tidewater Dr) NB
- Continue along Rte 168 (Tidewater Dr) for 0.5 mi.
- Turn RIGHT onto Rte 165 (E Little Creek Rd) EB
- Continue along Rte 165 (E Little Creek Rd) for 0.7 mi.
- Turn RIGHT onto Rte 194 (Chesapeake Blvd) SB
- Continue along Rte 194 (Chesapeake Blvd) for 0.9 mi.
- Take RIGHT exit for the I-64 EB access ramp

## **I-64 WESTBOUND**

TRAFFIC CONTROL POSTS

Post 1W - Close ramp indicated on map

Post 2W - Facilitate left-turn traffic from Rte 194 (Chesapeake Blvd) NB onto Rte 165 (E Little Creek Rd) WB

Post 3W – Facilitate left-turn traffic from US 460 (Granby St) WB onto the I-64 WB access ramp

## **DETOUR ROUTING INSTRUCTIONS\*\*\***

- Take Exit 278 to Rte 194 (Chesapeake Blvd) NB
- Continue along Chesapeake Blvd for 0.6 mi.
- Turn LEFT onto Rte 165 (E Little Creek Rd) WB
- Continue along Rte 165 (E Little Creek Rd) for 1.8 mi.
- Turn RIGHT onto US 460 (Granby St) WB
- Continue along US 460 (Granby St) for 1.1 mi
- Turn LEFT for the I-64 WB access ramp

## DETOUR ROUTING INSTRUCTIONS (To I-564 WB)\*\*\*

- Take Exit 278 to Rte 194 (Chesapeake Blvd) NB
- Continue along Chesapeake Blvd for 0.6 mi.
- Turn LEFT onto Rte 165 (E Little Creek Rd) WB
- Continue along Rte 165 (E Little Creek Rd) for 1.8 mi.
- Turn RIGHT onto US 460 (Granby St) WB
- Continue along US 460 (Granby St) for 0.3 mi.
- Take RIGHT exit for the I-564 WB access ramp

## \*\*\*DETOURS OCCUR SIMULTANEOUSLY

## CHANGEABLE MESSAGE SIGNS\*\*\*\*

CMS 64-I17, 64-I18, 64-I19

Page 1: ROAD | CLOSED | AHEAD

Page 2: FOLLOW | DETOUR CMS 64-i20, 64-I21, HRT-5057

Page 1: ACCIDENT | ROAD CLOSED | AT EXIT 277

Page 2: DETOUR | AHEAD

CMS 64-I22, 64-I23

Page 1: ACCIDENT | ROAD CLOSED | AT EXIT 277

Page 2: EXPECT | DELAY

CMS 64-E1, 64-E2, 664-I7, 664-I6, ARM-N1, LSAL-N1, LSAL-S1, 564-E1, 564-E2, 564-E3, 564-E4, USN-1, USN-2, USN-3

Page 1: ACCIDENT | I-64 E CLOSED | AT EXIT 277

Page 2: USE | ALTERNATE | ROUTE

## CHANGEABLE MESSAGE SIGNS\*\*\*\*

CMS 64-O20

Page 1: ROAD | CLOSED | AHEAD

Page 2: FOLLOW | DETOUR CMS 64-O17, 64-O18, 64-O19

Page 1: ACCIDENT | ROAD CLOSED | AT EXIT 278

Page 2: DETOUR | AHEAD

CMS 64-O15, 64-O16, NORV-W1, NH-S1, NH-N1, 264-W9, 264-W10, 264-W12, 264-W13, 264-E5, 264-E6, 264-E7

Page 1: ACCIDENT | I-64 W CLOSED | AT EXIT 278

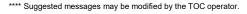
Page 2: USE | ALTERNATE | ROUTE













Sheet 2 of 3

## **COORDINATING AGENCIES**

VDOT TOC – Hampton Roads	Roads Virginia State Police – Division 5 City of Norfolk Communication	

Intersection	Operated By	Control Type*	Operation Type**
US 460 (Granby St) @ E Admiral Taussig Blvd	City of Norfolk	Remote	С
US 460 (Granby St) @ Rte 165 (W Little Creek Rd)	City of Norfolk	Remote	С
Rte 165 (Little Creek Rd) @ K&K Square Shopping Center Entrance	City of Norfolk	Remote	С
Rte 165 (Little Creek Rd) @ Farm Fresh Shopping Center Entrance	City of Norfolk	Remote	С
Rte 165 (Little Creek Rd) @ Waco St	City of Norfolk	Remote	С
Rte 165 (Little Creek Rd) @ I-64 on-ramp	City of Norfolk	Remote	С
Rte 165 (Little Creek Rd) @ I-64 off-ramp	City of Norfolk	Remote	С
Rte 165 (Little Creek Rd) @ Galveston Blvd	City of Norfolk	Remote	С
Rte 165 (Little Creek Rd) @ Simons Dr	City of Norfolk	Remote	С
Rte 165 (Little Creek Rd) @ Van Patten Rd	City of Norfolk	Remote	С
Rte 165 (Little Creek Rd) @ Southern Shopping Center Entrance	City of Norfolk	Remote	С
Rte 165 (Little Creek Rd) @ Rte 168 (Tidewater Dr)	City of Norfolk	Remote	С
Rte 165 (Little Creek Rd) @ Old Ocean View Rd	City of Norfolk	Remote	С
Rte 165 (Little Creek Rd) @ Swells Point Rd	City of Norfolk	Remote	С
Rte 165 (Little Creek Rd) @ Rte 194 (Chesapeake Blvd)	City of Norfolk	Remote	С
Rte 194 (Chesapeake Blvd) @ Johnstons Rd	City of Norfolk	Remote	С
Rte 168 (Tidewater Dr) @ Southern Shopping Center Entrance	City of Norfolk	Remote	С
Rte 168 (Tidewater Dr) @ Stanley St	City of Norfolk	Remote	С
Rte 168 (Tidewater Dr) @ Biltmore Rd	City of Norfolk	Remote	С

<sup>\*</sup> Control Type: Remote or On-Site



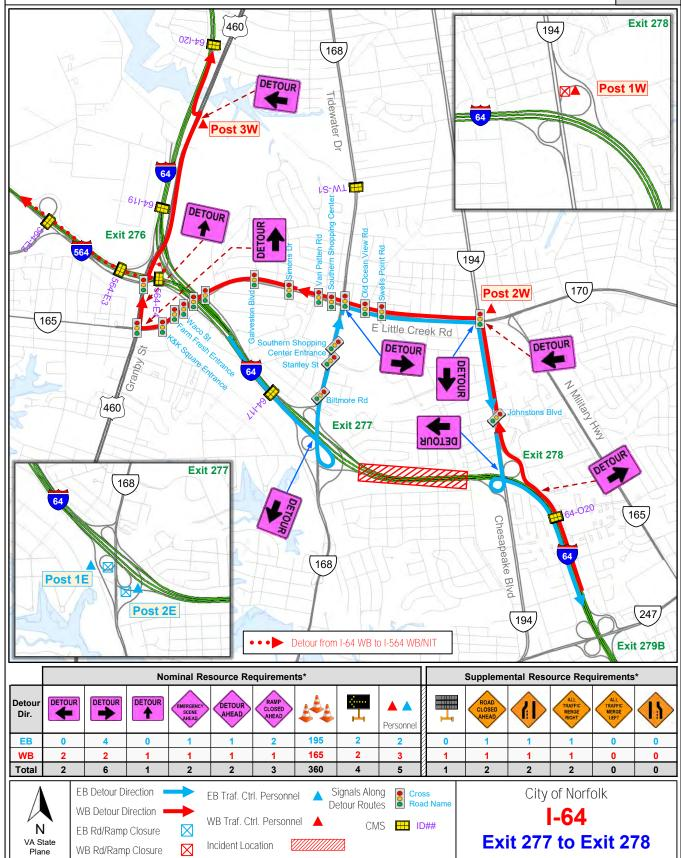






<sup>\*\*</sup> C = Coordinated; U = Uncoordinated; TBC = Time-Base Coordinated

Sheet 3 of 3









Sheet 1 of 3

# **I-64 EASTBOUND**

## TRAFFIC CONTROL POSTS

Post 1E – Close ramp indicated on map Post 2E – Close ramp indicated on map

#### **DETOUR ROUTING INSTRUCTIONS**

- Take Exit 277 to Rte 168 (Tidewater Dr) NB
- Continue along Rte 168 (Tidewater Dr) for 0.5 mi.
- Turn RIGHT onto Rte 165 (E Little Creek Rd) EB
- Continue along Rte 165 (E Little Creek Rd) for 0.7 mi.
- Turn RIGHT onto Rte 194 (Chesapeake Blvd) SB
  Continue along Rte 194 (Chesapeake Blvd) for 0.9
- mi.
- Take RIGHT exit for the I-64 EB access ramp

#### **CHANGEABLE MESSAGE SIGNS\*\*\*\***

CMS 64-I17, 64-I18, 64-I19

Page 1: ROAD | CLOSED | AHEAD Page 2: FOLLOW | DETOUR

CMS 64-i20, 64-I21, HRT-5057

Page 1: ACCIDENT | ROAD CLOSED | AT EXIT 277

Page 2: DETOUR | AHEAD

CMS 64-I22, 64-I23

Page 1: ACCIDENT | ROAD CLOSED | AT EXIT 277

Page 2: EXPECT | DELAY

CMS 64-E1, 64-E2, 664-I7, 664-I6, ARM-N1, LSAL-N1, LSAL-S1, 564-E1, 564-E2, 564-E3, 564-E4, USN-1, USN-2,

USN-3

Page 1: ACCIDENT | I-64 E CLOSED | AT EXIT 277

Page 2: USE | ALTERNATE | ROUTE

#### **I-64 WESTBOUND**

Post 1W – Close ramp indicated on map

TRAFFIC CONTROL POSTS

Post 2W – Facilitate left-turn traffic from Rte 194 (Chesapeake Blvd) NB onto Rte 165 (E Little Creek Rd) WB

Post 3W – Facilitate left-turn traffic from Rte 165 (E Little Creek Rd) WB onto Rte 168 (Tidewater Dr) SB

#### DETOUR ROUTING INSTRUCTIONS

- Take Exit 278 to Rte 194 (Chesapeake Blvd) NB
- Continue along Rte 194 (Chesapeake Blvd) for 0.4 mi
- Turn LEFT onto Rte 165 (E Little Creek Rd) WB
- Continue along Rte 165 (E Little Creek Rd) for 0.7 mi.
- Turn LEFT onto Rte 168 (Tidewater Dr) SB
- Continue along Rte 168 (Tidewater Dr) for 0.5 mi.
- Take RIGHT exit for the I-64 WB access ramp

#### CHANGEABLE MESSAGE SIGNS\*\*\*\*

CMS 64-O20

Page 1: ROAD | CLOSED | AHEAD

Page 2: FOLLOW | DETOUR CMS 64-O17, 64-O18, 64-O19

Page 1: ACCIDENT | ROAD CLOSED | AT EXIT 278

Page 2: USE | ALTERNATE | ROUTE

CMS 64-O15, 64-O16, NORV-W1, NH-S1, NH-N1, 264-W9, 264-W10, 264-W12, 264-W13, 264-E5, 264-E6, 264-E7

Page 1: ACCIDENT | I-64 W CLOSED | AT EXIT 278

Page 2: USE | ALTERNATE | ROUTE

#### **COORDINATING AGENCIES**

	VDOT TOC – Hampton Roads	Virginia State Police – Division 5	City of Norfolk Emergency Communications
l			









Sheet 2 of 3

Intersection	Operated By	Control Type*	Operation Type**
Rte 194 (Chesapeake Blvd) @ Johnstons Rd.	City of Norfolk	Remote	С
Rte 165 (Little Creek Rd) @ Rte 194 (Chesapeake Blvd)	City of Norfolk	Remote	С
Rte 165 (Little Creek Rd) @ Old Ocean View Rd	City of Norfolk	Remote	С
Rte 165 (Little Creek Rd) @ Swells Point Rd	City of Norfolk	Remote	С
Rte 165 ( Little Creek Rd) @ Rte 168 (Tidewater Dr)	City of Norfolk	Remote	С
Rte 168 (Tidewater Dr) @ Shopping Center Entrance	City of Norfolk	Remote	С
Rte 168 (Tidewater Dr) @ Stanley St	City of Norfolk	Remote	С
Rte 168 (Tidewater Dr) @ Biltmore Rd	City of Norfolk	Remote	С

<sup>\*</sup> Control Type: Remote or On-Site

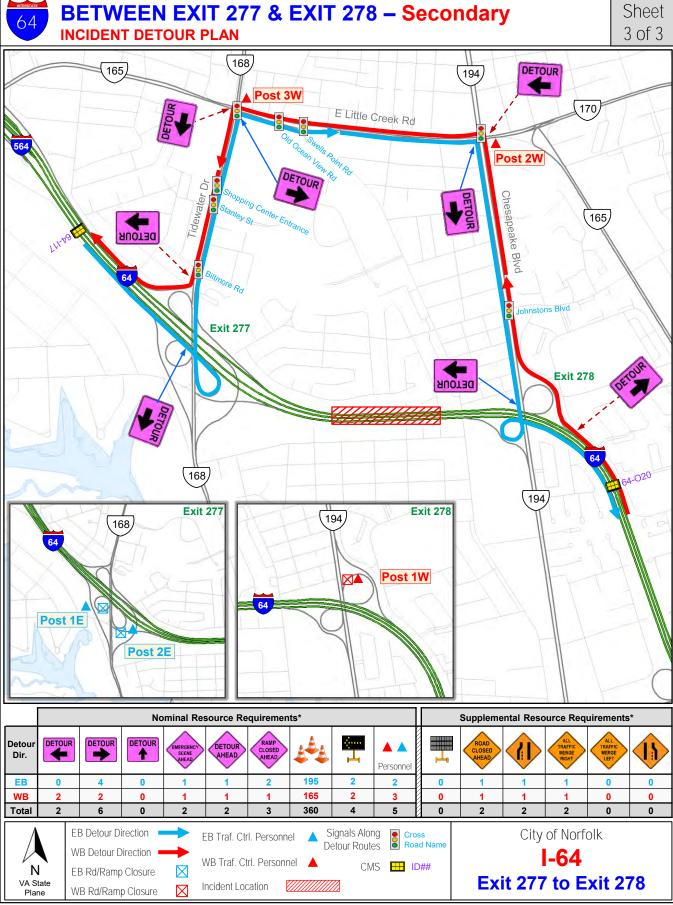








<sup>\*\*</sup> C = Coordinated; U = Uncoordinated; TBC = Time-Base Coordinated









# **BETWEEN EXIT 278 & EXIT 279 - Primary INCIDENT DETOUR PLAN**

# **I-64 EASTBOUND**

TRAFFIC CONTROL POSTS

Post 1E - Close ramp indicated on map

#### **DETOUR ROUTING INSTRUCTIONS**

- Take Exit 277 to Rte 168 (Tidewater Dr) NB
- Continue along Rte 168 (Tidewater Dr) for 0.7 mi.
- Turn RIGHT onto Rte 165 (E Little Creek Rd) EB
- Continue along Rte 165 (E Little Creek Rd) for 0.7 mi.
- Turn RIGHT onto Rte 165 (N Military Hwy) SB
- Continue along Rte 165 (N Military Hwy) for 1.6 mi.
- Turn LEFT onto Rte 247 (Norview Ave) WB
- Continue along Rte 247 (Norview Ave) for 0.5 mi.
- Take RIGHT exit for the I-64 EB access ramp

#### **I-64 WESTBOUND**

TRAFFIC CONTROL POSTS

Post 1W & 2W - Close ramp indicated on map

Post 3W - Facilitate left-turn traffic from Rte 247 (Norview Ave) EB onto Rte 165 (N Military Hwy) NB

Post 4W – Facilitate left-turn traffic from Rte 165 (N Military Hwy) NB onto Rte 165 (E Little Creek Rd) WB

Post 5W – Facilitate left-turn traffic from US 460 (Granby St) WB onto the I-64 WB access ramp

#### DETOUR ROUTING INSTRUCTIONS\*\*\*

- Take Exit 279B to Rte 247 (Norview Ave) EB
- Continue along Rte 247 (Norview Ave) for 0.3 mi.
- Turn LEFT onto Rte 165 (N Military Hwy) NB
- Continue along Rte 165 (N Military Hwy) for 1.6 mi.
- Turn LEFT onto Rte 165 (E Little Creek Rd) WB
- Continue along Rte 165 (E Little Creek Rd) for 2.0 mi
- Turn RIGHT onto US 460 (Granby St) WB
- Continue along US 460 (Granby St) for 1.1 mi.
- Turn LEFT onto I-64 WB

#### DETOUR ROUTING INSTRUCTIONS (To I-564 WB)\*\*\*

- Take Exit 279B to Rte 247 (Norview Ave) EB
- Continue along Rte 247 (Norview Ave) for 0.3 mi.
- Turn LEFT onto Rte 165 (N Military Hwy) NB
- Continue along Rte 165 (N Military Hwy) for 1.6 mi.
- Turn LEFT onto Rte 165 (E Little Creek Rd) WB
- Continue along Rte 165 (E Little Creek Rd) for 2.0 mi
- Turn RIGHT onto US 460 (Granby St) WB
- Continue along US 460 (Granby St) for 0.2 mi.
- Take RIGHT exit for the I-64 WB access ramp

#### \*\*\*DETOURS OCCUR SIMULTANEOUSLY

#### CHANGEABLE MESSAGE SIGNS\*\*\*\*

#### CMS 64-O19

Page 1: ROAD | CLOSED | AHEAD

Page 2: FOLLOW | DETOUR

CMS 64-O17, 64-O18

Page 1: ACCIDENT | ROAD CLOSED | AT EXIT 279

Page 2: DETOUR | AHEAD

CMS 64-O15, 64-O16, NH-S1, NH-N1, 264-W9, 264-W10,

264-W12, 264-W13, 264-E5, 264-E6, 264-E7

Page 1: ACCIDENT | I-64 W CLOSED | AT EXIT 279

Page 2: USE | ALTERNATE | ROUTE

CMS NORV-W1, Norview Ave WB

Page 1: ACCIDENT | RAMP TO I-64 W | CLOSED

**AHEAD** 

Page 2: USE | ALTERNATE | ROUTE

# CHANGEABLE MESSAGE SIGNS\*\*\*\*

CMS 64-I17, 64-I18, 64-I19

Page 1: ROAD | CLOSED | AHEAD

Page 2: FOLLOW | DETOUR CMS 64-I20, 64-I21, HRT-5057

Page 1: ACCIDENT | ROAD CLOSED | AT EXIT 277

Page 2: DETOUR | AHEAD

CMS 64-I22, 64-I23

Page 1: ACCIDENT | ROAD CLOSED | AT EXIT 277

Page 2: EXPECT | DELAY


CMS 64-E1, 64-E2, 664-I7, 664-I6, ARM-N1, LSAL-N1, LSAL-S1, 564-E1, 564-E2, 564-E3, 564-E4, USN-1, USN-2, USN-3

Page 1: ACCIDENT | I-64 E CLOSED | AT EXIT 277









# **COORDINATING AGENCIES**

VDOT TOC – Hampton Roads	Virginia State Police – Division 5	City of Norfolk Emergency Communications	

Intersection	Operated By	Control Type*	Operation Type**
US 460 (Granby St) @ E Admiral Taussig Blvd	City of Norfolk	Remote	С
US 460 (Granby St) @ Rte 165 (W Little Creek Rd)	City of Norfolk	Remote	С
Rte 165 (W Little Creek Rd) @ K&K Square Shopping Center Entrance	City of Norfolk	Remote	С
Rte 165 (Little Creek Rd) @ Farm Fresh Entrance	City of Norfolk	Remote	С
Rte 165 (Little Creek Rd) @ Waco St	City of Norfolk	Remote	С
Rte 165 (Little Creek Rd) @ I-64 on-ramp	City of Norfolk	Remote	С
Rte 165 (Little Creek Rd) @ I-64 off-ramp	City of Norfolk	Remote	С
Rte 165 (Little Creek Rd) @ Galveston Blvd	City of Norfolk	Remote	С
Rte 165 (Little Creek Rd) @ Simons Dr	City of Norfolk	Remote	С
Rte 165 (Little Creek Rd) @ Van Patten Rd	City of Norfolk	Remote	С
Rte 165 (Little Creek Rd) @ Southern Shopping Center Entrance	City of Norfolk	Remote	С
Rte 165 (Little Creek Rd) @ Rte 168 (Tidewater Dr)	City of Norfolk	Remote	С
Rte 165 (Little Creek Rd) @ Old Ocean View Rd	City of Norfolk	Remote	С
Rte 165 (Little Creek Rd) @ Swells Point Rd	City of Norfolk	Remote	С
Rte 165 (Little Creek Rd) @ Rte 194 (Chesapeake Blvd)	City of Norfolk	Remote	С
Rte 168 (Tidewater Dr) @ Southern Shopping Center Entrance	City of Norfolk	Remote	С
Rte 168 (Tidewater Dr) @ Stanley St	City of Norfolk	Remote	С
Rte 168 (Tidewater Dr) @ Biltmore Rd	City of Norfolk	Remote	С
Rte 165 (W Little Creek Rd) @ Rte 165 (N Military Hwy)	City of Norfolk	Remote	С
Rte 165 (N Military Hwy) @ Johnstons Rd	City of Norfolk	Remote	С
Rte 165 (N Military Hwy) @ Springmeadow Blvd	City of Norfolk	Remote	С
Rte 165 (N Military Hwy) @ International Blvd	City of Norfolk	Remote	С
Rte 165 (N Military Hwy) @ Norview Ave	City of Norfolk	Remote	С
Norview Ave @ Shopping Center Entrance	City of Norfolk	Remote	С
Norview Ave @ John St	City of Norfolk	Remote	С

<sup>\*</sup> Control Type: Remote or On-Site

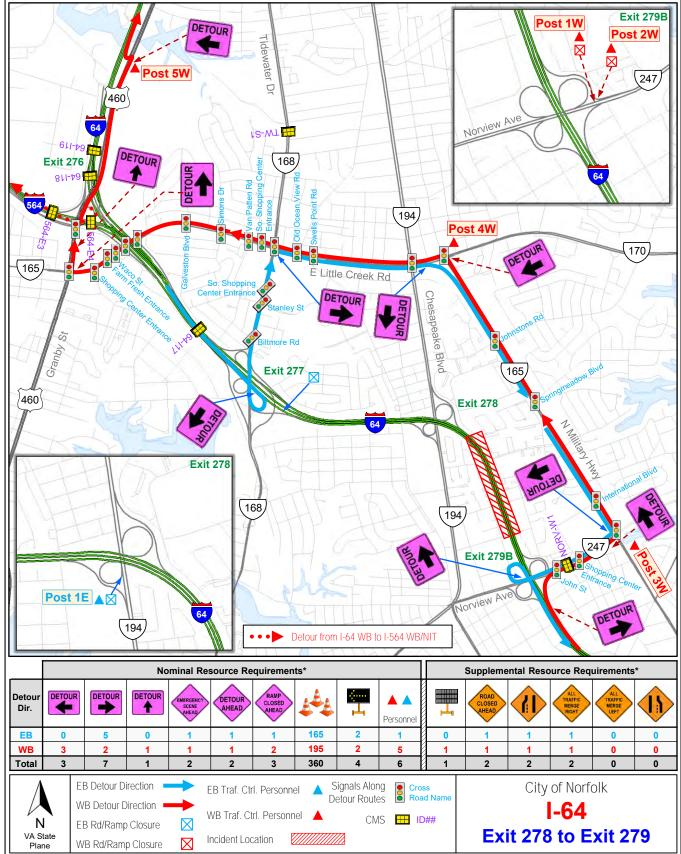






<sup>\*\*</sup> C = Coordinated; U = Uncoordinated; TBC = Time-Base Coordinated

Sheet 3 of 3









Sheet 1 of 3

# I-64 WESTBOUND TRAFFIC CONTROL POSTS Post 1E – Close ramp indicated on map Post 2W – Close ramp indicated on map Post 3W – Facilitate left-turn traffic from Rte 247 (Norview Ave) EB onto Rte 165 (N Military Hwy) NB Post 4W – Facilitate left-turn traffic from Rte 165 (N Military Hwy) NB onto Rte 165 (E Little Creek Rd) WB Post 5W – Facilitate left-turn traffic from Rte 165 (E Little Creek Rd) WB onto Rte 168 (Tidewater Dr) SB DETOUR ROUTING INSTRUCTIONS

- Take Exit 277 to Rte 168 (Tidewater Dr) NB
- Continue along Rte 168 (Tidewater Dr) for 0.7 mi.
- Turn RIGHT onto Rte 165 (E Little Creek Rd) EB
- Continue along Rte 165 (E Little Creek Rd) for 0.7 mi.
- Turn RIGHT onto Rte 165 (N Military Hwy) SB
- Continue along Rte 165 (N Military Hwy) for 1.6 mi.
- Turn LEFT onto Rte 247 (Norview Ave) WB
- Continue along Rte 247 (Norview Ave) for 0.5 mi.
- Take RIGHT exit for the I-64 EB access ramp

#### CHANGEABLE MESSAGE SIGNS\*\*\*\*

CMS 64-I17, 64-I18, 64-I19

Page 1: ROAD | CLOSED | AHEAD

Page 2: FOLLOW | DETOUR

CMS 64-I19, 64-I20, 64-I21, HRT-5057

Page 1: ACCIDENT | ROAD CLOSED | AT EXIT 277

Page 2: DETOUR | AHEAD

CMS 64-I22, 64-I23

Page 1: ACCIDENT | ROAD CLOSED | AT EXIT 277

Page 2: EXPECT | DELAY

CMS 64-E1, 64-E2, 664-I7, 664-I6, ARM-N1, LSAL-N1, LSAL-S1, 564-E1, 564-E2, 564-E3, 564-E4, USN-1, USN-2, USN-3

Page 1: ACCIDENT | I-64 E CLOSED | AT EXIT 277

Page 2: USE | ALTERNATE | ROUTE

- Take Exit 279B to Rte 247 (Norview Ave) EB
- Continue along Rte 247 (Norview Ave) for 0.3 mi.
- Turn LEFT onto Rte 165 (N Military Hwy) NB
- Continue along Rte 165 (N Military Hwy) for 1.6 mi.
- Turn LEFT onto Rte 165 (E Little Creek Rd) WB
- Continue along Rte 165 (E Little Creek Rd) for 0.7 mi
- Turn LEFT onto Rte 168 (Tidewater Dr) SB
- Continue along Rte 168 (Tidewater Dr) for 0.5 mi.
- Take RIGHT exit for the I-64 WB access ramp

#### CHANGEABLE MESSAGE SIGNS\*\*\*\*

CMS 64-O19

Page 1: ROAD | CLOSED | AHEAD

Page 2: FOLLOW | DETOUR

CMS 64-O17, 64-O18

Page 1: ACCIDENT | ROAD CLOSED | AT EXIT 279

Page 2: DETOUR | AHEAD

CMS 64-O15, 64-O16, NH-S1, NH-N1, 264-W9, 264-W10,

264-W12, 264-W13, 264-E5, 264-E6, 264-E7

Page 1: ACCIDENT | I-64 W CLOSED | AT EXIT 279

Page 2: USE | ALTERNATE | ROUTE

CMS NORV-W1, Norview Ave WB

Page 1: ACCIDENT | RAMP TO I-64 W | CLOSED

AHEAD

Page 2: USE | ALTERNATE | ROUTE

#### COORDINATING AGENCIES

VDOT TOC – Hampton Roads	Virginia State Police – Division 5	City of Norfolk Emergency Communications









Sheet 2 of 3

Intersection	Operated By	Control Type*	Operation Type**
Rte 165 (W Little Creek Rd) @ Rte 168 (Tidewater Dr)	City of Norfolk	Remote	С
Rte 165 (W Little Creek Rd) @ Old Ocean View Rd	City of Norfolk	Remote	С
Rte 165 (W Little Creek Rd) @ Swells Point Rd	City of Norfolk	Remote	С
Rte 165 (W Little Creek Rd) @ Rte 194 (Chesapeake Blvd)	City of Norfolk	Remote	С
Rte 168 (Tidewater Dr) @ Shopping Center Entrance	City of Norfolk	Remote	С
Rte 168 (Tidewater Dr) @ Stanley St	City of Norfolk	Remote	С
Rte 168 (Tidewater Dr) @ Biltmore Rd	City of Norfolk	Remote	С
Rte 165 (W Little Creek Rd) @ Rte 165 (N Military Hwy)	City of Norfolk	Remote	С
Rte 165 (N Military Hwy) @ Johnstons Rd	City of Norfolk	Remote	С
Rte 165 (N Military Hwy) @ Springmeadow Blvd	City of Norfolk	Remote	С
Rte 165 (N Military Hwy) @ International Blvd	City of Norfolk	Remote	С
Rte 165 (N Military Hwy) @ Rte 247 (Norview Ave)	City of Norfolk	Remote	С
Rte 247 (Norview Ave) @ Shopping Center Entrance	City of Norfolk	Remote	С
Rte 247 (Norview Ave) @ John St	City of Norfolk	Remote	С

<sup>\*</sup> Control Type: Remote or On-Site

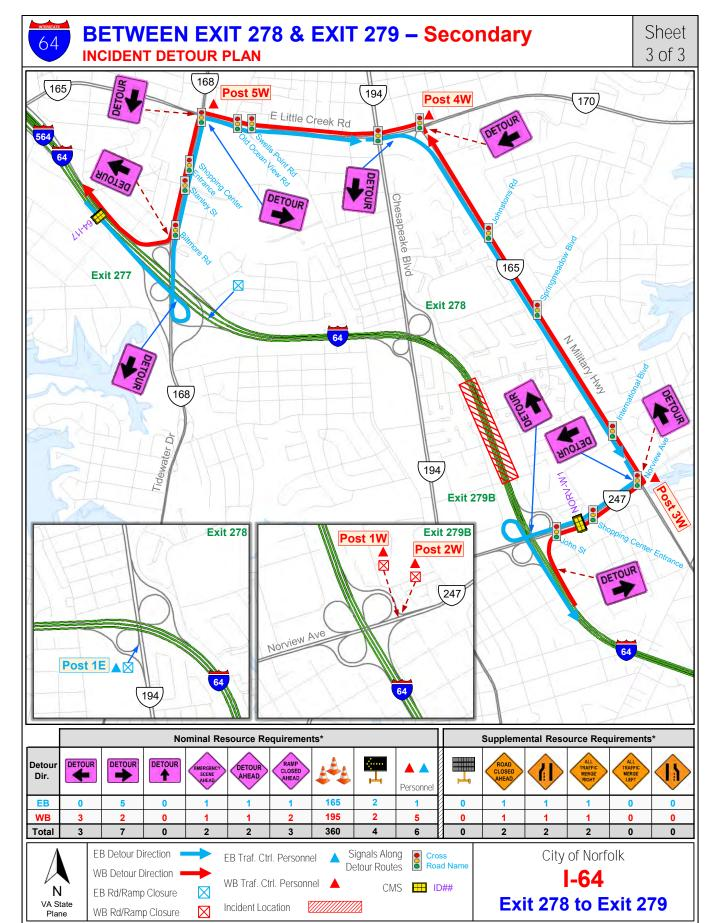








<sup>\*\*</sup> C = Coordinated; U = Uncoordinated; TBC = Time-Base Coordinated









#### **I-64 EASTBOUND**

## TRAFFIC CONTROL POSTS

Post 1E – Close ramp indicated on map

Post 2E - Close ramp indicated on map

Post 3E – Facilitate left-turn traffic from I-64 EB off-ramp onto Rte 247 (Norview Ave) EB

Post 4E – Facilitate left-turn traffic from Rte 165 (N Military Hwy) SB onto Rte 166 (Northampton Blvd) EB

#### **DETOUR ROUTING INSTRUCTIONS**

- Take Exit 279B to Rte 247 (Norview Ave) EB
- Continue along Rte 247 (Norview Ave) for 0.6 mi.
- Turn RIGHT onto Rte 165 (N Military Hwy) SB
- Continue along Rte 165 (N Military Hwy) for 1.5 mi.
- Turn LEFT onto Rte 166 (Northampton Blvd) EB
- Continue along Rte 166 (Northampton Blvd) for 0.5 mi.
- Take RIGHT exit for the I-64 EB access ramp

#### CHANGEABLE MESSAGE SIGNS\*\*\*\*

PCMS; I-64 EB, 1.0 mi. prior to Exit 279 Page 1: ROAD | CLOSED | AHEAD

Page 2: FOLLOW | DETOUR

CMS 64-I17, 64-I18, 64-I19

Page 1: ROAD | CLOSED | AHEAD

Page 2: DETOUR | AHEAD

CMS 64-I20, 64-I21, 64-I22, 64-I23, HRT-5057, 564-E1,

564-E2, 564-E3, 564-E4, USN-1, USN-2, USN-3

Page 1: ACCIDENT | ROAD CLOSED | AT EXIT 279

Page 2: USE | ALTERNATE | ROUTE

CMS NORV-W1

Page 1: ACCIDENT | RAMP TO I-64 E | CLOSED AHEAD

Page 2: USE | ALTERNATE | ROUTE

CMS 64-E1, 64-E2, 664-I7, 664-I6, ARM-N1, LSAL-N1,

LSAL-S1

Page 1: ACCIDENT | I-64 E CLOSED | AT EXIT 279

Page 2: ALT ROUTE | USE | I-64 MMMBT

#### **I-64 WESTBOUND**

#### TRAFFIC CONTROL POSTS

Post 1W - Close ramp indicated on map

Post 2W – Close ramp indicated on map

Post 3W – Facilitate left-turn traffic from I-64 WB off-ramp onto Robin Hood Rd SB

Post 4W – Facilitate left-turn traffic from Rte 165 (N Military Hwy) NB onto Rte 247 (Norview Ave) EB

Post 5W - Maintain access for nearby Fire Station 14

#### **DETOUR ROUTING INSTRUCTIONS**

- Take Exit 281
- Turn LEFT onto Robin Hood Rd WB
- Continue along Robin Hood Rd for 0.1 mi
- Turn RIGHT onto Rte 165 (N Military Hwy) NB
- Continue along Rte 165 (N Military Hwy) for 0.9 mi.
- Turn LEFT onto Rte 247 (Norview Ave) WB
- Continue along Rte 247 (Norview Ave) for 0.3 mi.
- Take RIGHT exit for the I-64 WB access ramp

#### CHANGEABLE MESSAGE SIGNS\*\*\*\*

CMS 64-O19

Page 1: ROAD | CLOSED | AHEAD

Page 2: FOLLOW | DETOUR

CMS 64-O17, 64-O18

Page 1: ACCIDENT | ROAD CLOSED | AT EXIT 281

Page 2: DETOUR | AHEAD

CMS 64-O15, 64-O16

Page 1: ACCIDENT | ROAD CLOSED | AT EXIT 281

Page 2: USE | ALTERNATE | ROUTE

CMS NH-S1, NH-N1, 264-W9, 264-W10, 264-W12, 264-

W13, 264-E5, 264-E6, 264-E7

Page 1: ACCIDENT | I-64 W CLOSED | AT EXIT 281

Page 2: USE | ALTERNATE | ROUTE

#### COORDINATING AGENCIES

VDOT TOC – Hampton Roads	Virginia State Police – Division 5	City of Norfolk Emergency Communications









Intersection	Operated By	Control Type*	Operation Type**
Norview Ave @ I-64 on/off ramp	City of Norfolk	Remote	С
Norview Ave @ Rte 165 (N Military Hwy)	City of Norfolk	Remote	С
Norview Ave @ Shopping Center Entrance	City of Norfolk	Remote	С
Norview Ave @ John St	City of Norfolk	Remote	С
Rte 165 (N Military Hwy) @ Azalea Garden Rd	City of Norfolk	Remote	С
Rte 165 (N Military Hwy) @ Robin Hood Rd	City of Norfolk	Remote	С
Rte 165 (N Military Hwy) @ I-64 off-ramp	City of Norfolk	Remote	С
Rte 165 (N Military Hwy) @ Elizabeth Ave	City of Norfolk	Remote	С
Rte 165 (N Military Hwy) @ Northampton Blvd	City of Norfolk	Remote	С
Northampton Blvd @ Kempsville Rd	City of Norfolk	Remote	С

<sup>\*</sup> Control Type: Remote or On-Site



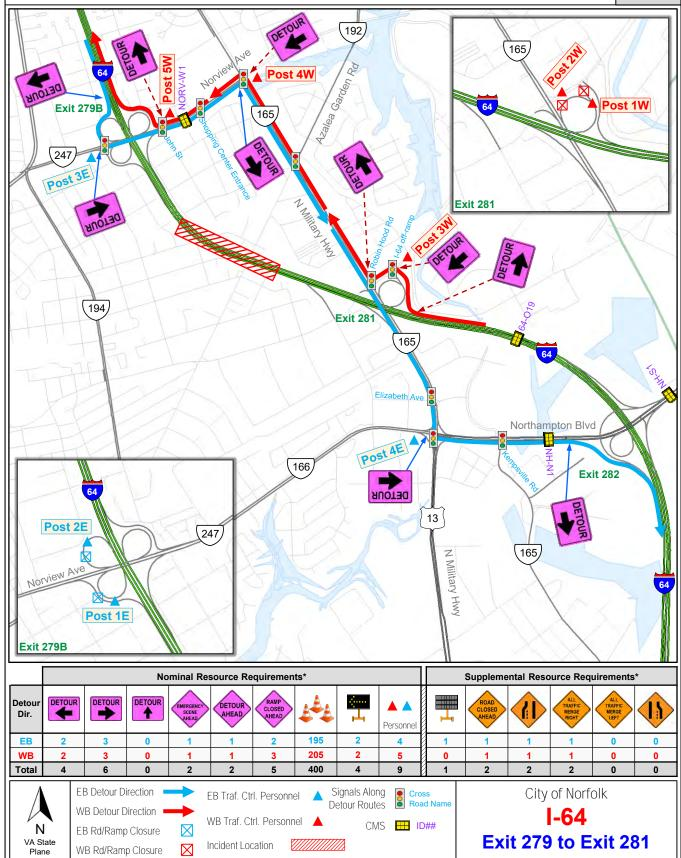






<sup>\*\*</sup> C = Coordinated; U = Uncoordinated; TBC = Time-Base Coordinated

Sheet 3 of 3









#### **I-64 EASTBOUND**

#### TRAFFIC CONTROL POSTS

Post 1E – Facilitate left-turn traffic from Rte 165 (N Military Hwy) SB onto Rte 166 (Northampton Blvd) EB

#### **DETOUR ROUTING INSTRUCTIONS**

- Take Exit 281B to Rte 165 (N Military Hwy) SB
- Continue along Rte 165 (N Military Hwy) for 0.3 mi.
- Turn LEFT onto Rte 166 (Northampton Blvd) EB
- Continue along Rte 166 (Northampton Blvd) for 0.5 mi.
- Take RIGHT exit for the I-64 EB access ramp

#### **CHANGEABLE MESSAGE SIGNS\*\*\*\***

PCMS I-64 EB, 1.5 mi. prior to Exit 281

Page 1: ROAD | CLOSED | AHEAD

Page 2: FOLLOW | DETOUR

CMS 64-I16

Page 1: ACCIDENT | ROAD CLOSED | AHEAD

Page 2: DETOUR | USE | EXIT 281B

CMS 64-I17, 64-I18, 64-I19

Page 1: ACCIDENT | ROAD CLOSED | AT EXIT 281

Page 2: DETOUR | AHEAD

CMS 64-I20, 64-I22, 64-I23, 64-I21, HRT-5057

Page 1: ACCIDENT | ROAD CLOSED | AT EXIT 281

Page 2: USE | ALTERNATE | ROUTE

CMS NORV-W1, 64-E1, 64-E2, 664-I7, 664-I6, ARM-N1, LSAL-N1, LSAL-S1, 564-E1, 564-E2, 564-E3, 564-E4, USN-

1, USN-2, USN-3

Page 1: ACCIDENT | I-64 E CLOSED | AT EXIT 281

Page 2: USE | ALTERNATE | ROUTE

#### **I-64 WESTBOUND**

#### TRAFFIC CONTROL POSTS

Post 1W – Close ramp indicated on map

Post 2W – Facilitate left-turn traffic from I-64 WB off-ramp onto Rte 166 (Northampton Blvd) WB

#### DETOUR ROUTING INSTRUCTIONS

- Take Exit 282 to Rte 166 (Northampton Blvd) WB
- Continue along Rte 166 (Northampton Blvd) for 0.7 mi
- Turn RIGHT onto Rte 165 (N Military Hwy) NB
- Continue along Rte 165 (N Military Hwy) for 0.5 mi.
- Take RIGHT exit for the I-64 WB access ramp

#### CHANGEABLE MESSAGE SIGNS\*\*\*\*

CMS 64-O18, 64-O17

Page 1: ROAD | CLOSED | AHEAD

Page 2: FOLLOW | DETOUR

CMS 64-O16

Page 1: ACCIDENT | ROAD CLOSED | AT EXIT 282

Page 2: DETOUR | AHEAD

CMS 64-O10, 64-O11, 64-O12, 64-O13, 64-O14, 64-O15

Page 1: ACCIDENT | ROAD CLOSED | AT EXIT 282

Page 2: USE | ALTERNATE | ROUTE

CMS NH-S1, NH-N1, 264-W9, 264-W10, 264-W12, 264-

W13, 264-E5, 264-E6, 264-E7

Page 1: ACCIDENT | I-64 W CLOSED | AT EXIT 282

Page 2: USE | ALTERNATE | ROUTE

#### COORDINATING AGENCIES

VDOT TOC – Hampton Roads	Virginia State Police – Division 5	City of Norfolk Emergency Communications

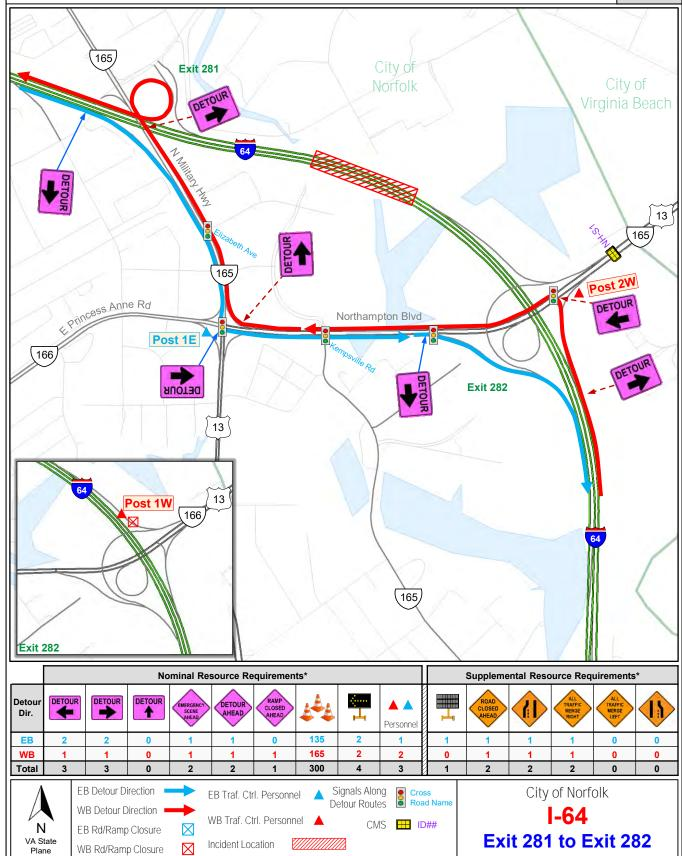
Intersection	Operated By	Control Type*	Operation Type**
Rte 165 (N Military Hwy) @ Elizabeth Ave	City of Norfolk	Remote	С
Rte 165 (N Military Hwy) @ US 13 / Rte 165 (Northampton Blvd)	City of Norfolk	Remote	С
US 13 / Rte 165 (Northampton Blvd) @ Kempsville Rd	City of Norfolk	Remote	С
US 13 / Rte 165 (Northampton Blvd) @ I-64 on-ramp	City of Norfolk	Remote	С
US 13 / Rte 165 (Northampton Blvd) @ I-64 off-ramp	City of Norfolk	Remote	С







Sheet 2 of 2









#### **I-64 EASTBOUND**

#### TRAFFIC CONTROL POSTS

Post 1E – Close ramp indicated on map Post 2E – Close ramp indicated on map

#### **DETOUR ROUTING INSTRUCTIONS\*\*\***

- Take Exit 281B to US 13 (N Military Hwy) SB
- Continue along US 13 (N Military Hwy) for 2.6 mi.
- Take RIGHT exit onto I-264 WB access ramp
- Continue along I-264 for 0.4 mi.
- Take RIGHT exit for the I-64 EB access ramp

#### DETOUR ROUTING INSTRUCTIONS (To I-264 EB)\*\*\*

- Take Exit 281B to US 13 (N Military Hwy) SB
- Continue along US 13 (N Military Hwy) for 2.6 mi.
- Take RIGHT exit onto I-264 EB access ramp

#### DETOUR ROUTING INSTRUCTIONS (To I-264 WB)\*\*\*

- Take Exit 281B to US 13 (N Military Hwy) SB
- Continue along US 13 (N Military Hwy) for 2.4 mi.
- Take RIGHT exit onto I-264 WB access ramp

#### \*\*\*DETOURS OCCUR SIMULTANEOUSLY

#### CHANGEABLE MESSAGE SIGNS\*\*\*\*

PCMS I-64 EB, 1.5 mi. prior to Exit 281 Page 1: ROAD | CLOSED | AHEAD

Page 2: FOLLOW | DETOUR

CMS 64-I16

Page 1: ACCIDENT | ROAD CLOSED | AHEAD

Page 2: DETOUR | USE | EXIT 281B

CMS 64-I17, 64-I18, 64-I19

Page 1: ACCIDENT | ROAD CLOSED | AT EXIT 281

Page 2: DETOUR | AHEAD

CMS 64-I20, 64-I22, 64-I23, 64-I21, HRT-5057

Page 1: ACCIDENT | ROAD CLOSED | AT EXIT 281

Page 2: USE | ALTERNATE | ROUTE

CMS NH-S1, NH-N1

Page 1: ACCIDENT | RAMP TO I-64 E | CLOSED AHEAD

Page 2: USE | ALTERNATE | ROUTE

CMS NORV-W1, 564-E1, 564-E2, 564-E3, 564-E4, USN-1,

USN-2, USN-3

Page 1: ACCIDENT | I-64 E CLOSED | AT EXIT 281

Page 2: USE | ALTERNATE | ROUTE

#### **I-64 WESTBOUND**

#### TRAFFIC CONTROL POSTS

Post 1W - Close ramp indicated on map

Post 2W - Close ramp indicated on map

Post 3W - Close ramp indicated on map

#### **DETOUR ROUTING INSTRUCTIONS\*\*\***

- Take Exit 286A to Rte 407 (Indian River Rd) WB
- Continue along Rte 407 (Indian River Rd) for 1.2 mi.
- Turn RIGHT onto US 13 (N Military Hwy) NB
- Continue along US 13 (N Military Hwy) for 4.6 mi.
- Take RIGHT exit for the I-64 WB access ramp

#### DETOUR ROUTING INSTRUCTIONS (From I-264 EB)\*\*\*

- Take RIGHT exit onto C/D lane towards Exit 13-14-15
- Continue along C/D lane for 0.3 mi.
- Take Exit 13 B onto US 13 (N Military Hwy) NB
- Continue along US 13 (N Military Hwy) for 2.7 mi.
- Take RIGHT exit for the I-64 WB access ramp

# DETOUR ROUTING INSTRUCTIONS (From I-264 WB)\*\*\*

- Take RIGHT exit onto C/D lane towards Exit 15-14-13
- Continue along C/D lane for 2.0 mi.
- Take Exit 13 B onto US 13 (N Military Hwy) NB
- Continue along US 13 (N Military Hwy) for 2.9 mi.
- Take RIGHT exit for the I-64 WB access ramp

#### \*\*\*DETOURS OCCUR SIMULTANEOUSLY

# **CHANGEABLE MESSAGE SIGNS\*\*\*\***

CMS 64-O11

Page 1: ACCIDENT | ROAD CLOSED | AHEAD

Page 2: ALL TRAFFIC | MUST EXIT

CMS 64-O10, 64-O9, 64-07

Page 1: ACCIDENT | ROAD CLOSED | AT EXIT 286

Page 2: FOLLOW | DETOUR

CMS 64-O6, 64-O5, 64-O4, 64-O4A, 64-O4B, 64-O4C, 64-

04E, IR-E1, IR-W1, GBP-S1, GBP-N2

Page 1: ACCIDENT | ROAD CLOSED | AT EXIT 286

Page 2: USE | ALTERNATE | ROUTE

CMS 264-W9, 264-E7

Page 1: ACCIDENT | I-64 W CLOSED | AT EXIT 14

Page 2: DETOUR | AHEAD

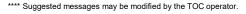
CMS 264-W10, 264-W12, 264-W13, 264-E5, 264-E6

Page 1: ACCIDENT | I-64 W CLOSED | AT EXIT 14









# **COORDINATING AGENCIES**

VDOT TOC – Hampton Roads	Virginia State Police – Division 5	City of Norfolk Emergency Communications
City of Virginia Beach Emergency		
Communications		

Intersection	Operated By	Control Type*	Operation Type**
US 13 (N Military Hwy) @ Haggard Rd	City of Norfolk	Remote	С
US 13 (N Military Hwy) @ Poplar Hall Rd	City of Norfolk	Remote	С
US 13 (N Military Hwy) @ Military Cir	City of Norfolk	Remote	С
US 13 (N Military Hwy) @ Janaf Ctr	City of Norfolk	Remote	С
US 13 (N Military Hwy) @ Raby Rd	City of Norfolk	Remote	С
US 13 (N Military Hwy) @ Lowery Rd	City of Norfolk	Remote	С
US 13 (N Military Hwy) @ Shopping Center Entrance	City of Norfolk	Remote	С
US 13 (N Military Hwy) @ Lake Herbert Dr	City of Norfolk	Remote	С
US 13 (N Military Hwy) @ Elizabeth Ave	City of Norfolk	Remote	С
US 13 (S Military Hwy) @ Corporate Blvd	City of VA Beach	Remote	С
US 13 (S Military Hwy) @ Solace Apt Entrance	City of VA Beach	Remote	С
US 13 (S Military Hwy) @ Brockman Ave	City of VA Beach	Remote	С
US 13 (S Military Hwy) @ Drift Tide Rd	City of VA Beach	Remote	С
US 13 (S Military Hwy) @ Rte 407 (Indian River Rd)	City of VA Beach	Remote	С
Rte 407 (Indian River Rd) @ Sunny Side Dr	City of VA Beach	Remote	С
Rte 407 (Indian River Rd) @ Providence Rd	City of VA Beach	Remote	С
Rte 407 (Indian River Rd) @ Level Green Blvd	City of VA Beach	Remote	С
Rte 407 (Indian River Rd) @ Reon Dr	City of VA Beach	Remote	С

<sup>\*</sup> Control Type: Remote or On-Site









<sup>\*\*</sup> C = Coordinated; U = Uncoordinated; TBC = Time-Base Coordinated



Incident Location

VA State

Plane

WB Rd/Ramp Closure



**Exit 282 to Exit 284** 





#### **I-64 EASTBOUND**

#### TRAFFIC CONTROL POSTS

Post 1E – Close ramp indicated on map Post 2E – Close ramp indicated on map

#### **DETOUR ROUTING INSTRUCTIONS\*\*\***

- Take Exit 281B to US 13 (N Military Hwy) SB
- Continue along US 13 (N Military Hwy) for 2.6 mi.
- Take RIGHT exit onto I-264 WB access ramp
- Continue along I-264 for 0.5 mi.
- Take RIGHT exit for the I-64 EB access ramp

#### DETOUR ROUTING INSTRUCTIONS (To I-264 EB)\*\*\*

- Take Exit 281B to US 13 (N Military Hwy) SB
- Continue along US 13 (N Military Hwy) for 2.6 mi.
- Take RIGHT exit onto I-264 EB access ramp

#### **DETOUR ROUTING INSTRUCTIONS (To I-264 WB)\*\*\***

- Take Exit 281B to US 13 (N Military Hwy) SB
- Continue along US 13 (N Military Hwy) for 2.4 mi
- Take RIGHT exit onto I-264 WB access ramp

#### \*\*\*DETOURS OCCUR SIMULTANEOUSLY

#### CHANGEABLE MESSAGE SIGNS\*\*\*\*

PCMS I-64 EB, 1.5 mi. prior to Exit 281 Page 1: ROAD | CLOSED | AHEAD

Page 2: FOLLOW | DETOUR

CMS 64-I16

Page 1: ACCIDENT | ROAD CLOSED | AHEAD

Page 2: DETOUR | USE | EXIT 281B

CMS 64-I17, 64-I18, 64-I19

Page 1: ACCIDENT | ROAD CLOSED | AT EXIT 281

Page 2: DETOUR | AHEAD

CMS 64-I20, 64-I22, 64-I23, 64-I21, HRT-5057

Page 1: ACCIDENT | ROAD CLOSED | AT EXIT 282

Page 2: USE | ALTERNATE | ROUTE

CMS NH-S1, NH-N1

Page 1: ACCIDENT | RAMP TO I-64 E | CLOSED AHEAD

Page 2: USE | ALTERNATE | ROUTE

CMS NORV-W1, 564-E1, 564-E2, 564-E3, 564-E4, USN-1,

USN-2, USN-3

Page 1: ACCIDENT | I-64 E CLOSED | AT EXIT 281

Page 2: USE | ALTERNATE | ROUTE

#### **I-64 WESTBOUND**

#### TRAFFIC CONTROL POSTS

Post 1W – Close ramp indicated on map

Post 2W - Close ramp indicated on map

Post 3W - Close ramp indicated on map

#### **DETOUR ROUTING INSTRUCTIONS\*\*\***

- Take Exit 284A to I-264 WB access ramp
- Continue along I-264 for 0.6 mi.
- Take Exit 13 B to US 13 (N Military Hwy) NB
- Continue along US 13 (N Military Hwy) for 2.6 mi.
- Take RIGHT exit for the I-64 WB access ramp

#### DETOUR ROUTING INSTRUCTIONS (From I-264 EB)\*\*\*

- Take RIGHT exit onto C/D lane towards Exit 13-14-15
- Continue along C/D lane for 0.3 mi.
- Take Exit 13 B onto US 13 (N Military Hwy) NB
- Continue along US 13 (N Military Hwy) for 2.7 mi.
- Take RIGHT exit for the I-64 WB access ramp

#### DETOUR ROUTING INSTRUCTIONS (From I-264 WB)\*\*\*

- Take RIGHT exit onto C/D lane towards Exit 15-14-13
- Continue along C/D lane for 2.0 mi.
- Take Exit 13 B onto US 13 (N Military Hwy) NB
- Continue along US 13 (N Military Hwy) for 2.9 mi.
- Take RIGHT exit for the I-64 WB access ramp

#### \*\*\*DETOURS OCCUR SIMULTANEOUSLY

# CHANGEABLE MESSAGE SIGNS\*\*\*\*

CMS 64-O12, 64-O13, 64-O14, 64-O15, 64-O16

Page 1: ROAD | CLOSED | AHEAD

Page 2: FOLLOW | DETOUR

CMS 64-O10, 64-O11

Page 1: ACCIDENT | ROAD CLOSED | AHEAD

Page 2: DETOUR | AHEAD

CMS 64-O9, 64-O7, 64-O6, 64-O5, 64-O4, 64-O4A, 64-O4B,

64-O4C, 64-O4E, IR-E1, IR-W1, GBP-S1, GBP-N2

Page 1: ACCIDENT | ROAD CLOSED | AT EXIT 284

Page 2: USE | ALTERNATE | ROUTE


CMS 264-W10, 264-W12, 264-W13, 264-E5, 264-E6

Page 1: ACCIDENT | I-64 W CLOSED | AT EXIT 14









Sheet 2 of 3

Intersection	Operated By	Control Type*	Operation Type**
US 13 (N Military Hwy) @ Haggard Rd	City of Norfolk	Remote	С
US 13 (N Military Hwy) @ Poplar Hall Rd	City of Norfolk	Remote	С
US 13 (N Military Hwy) @ Military Cir	City of Norfolk	Remote	С
US 13 (N Military Hwy) @ Janaf Ctr	City of Norfolk	Remote	С
US 13 (N Military Hwy) @ Raby Rd	City of Norfolk	Remote	С
US 13 (N Military Hwy) @ Lowery Rd	City of Norfolk	Remote	С
US 13 (N Military Hwy) @ Shopping Center Entrance	City of Norfolk	Remote	С
US 13 (N Military Hwy) @ Lake Herbert Dr	City of Norfolk	Remote	С
US 13 (N Military Hwy) @ Elizabeth Ave	City of Norfolk	Remote	С

<sup>\*</sup> Control Type: Remote or On-Site

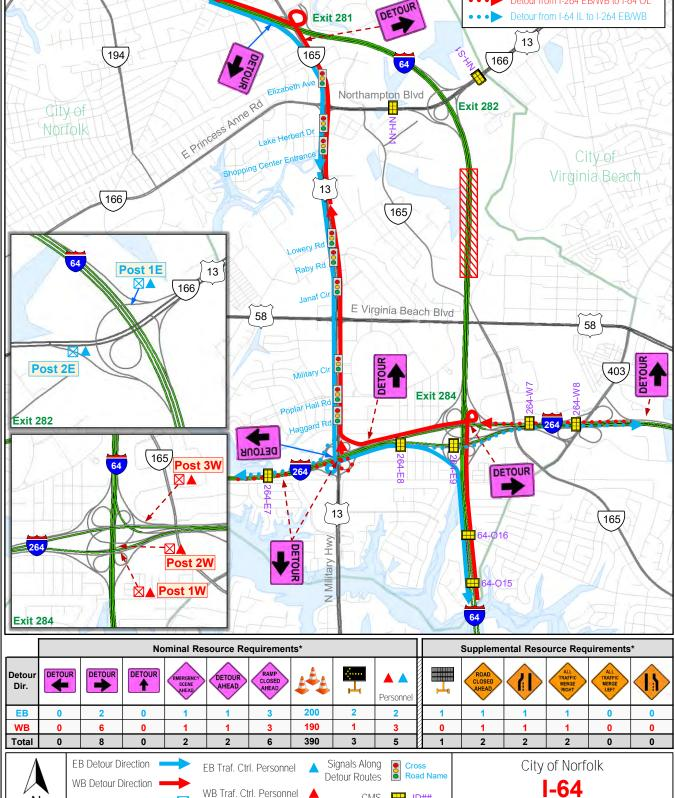









<sup>\*\*</sup> C = Coordinated; U = Uncoordinated; TBC = Time-Base Coordinated



CMS

**Ⅲ** ID##



Incident Location

Ν

VA State

Plane

EB Rd/Ramp Closure

WB Rd/Ramp Closure



**Exit 282 to Exit 284** 





Sheet 1 of 3

#### **I-64 EASTBOUND**

# TRAFFIC CONTROL POSTS

Post 1E-3E – Close ramp indicated on map Post 4E – Facilitate left-turn traffic from US 13 (N Military Hwy) SB onto Rte 407 (Indian River Rd) EB

#### **DETOUR ROUTING INSTRUCTIONS\*\*\***

- Take Exit 281B to US 13 (N Military Hwy) SB
- Continue along US 13 (N Military Hwy) for 4.6mi.
- Turn LEFT onto Rte 407 (Indian River Rd) EB
- Continue along Rte 407 (Indian River Rd) for 1.2 mi
- Take RIGHT exit for the I-64 EB access ramp

#### DETOUR ROUTING INSTRUCTIONS (From I-264 EB)\*\*\*

- Take RIGHT exit onto C/D lane towards Exit 13-14-15
- Continue along C/D lane for 0.2 mi.
- Take Exit 13 A onto US 13 (N Military Hwy) SB
- Continue along US 13 (N Military Hwy) for 1.8 mi.
- Turn LEFT onto Rte 407 (Indian River Rd) EB
- Continue along Rte 407 (Indian River Rd) for 1.2 mi
- Take RIGHT exit for the I-64 EB access ramp

#### DETOUR ROUTING INSTRUCTIONS (From I-264 WB)\*\*\*

- Take RIGHT exit onto C/D lane towards Exit 15-14-13
- Continue along C/D lane for 2.2 mi.
- Take Exit 13 A ono US 13 (N Military Hwy) SB
- Continue along US 13 (N Military Hwy) for 1.8 mi.
- Turn LEFT onto Rte 407 (Indian River Rd) EB
- Continue along Rte 407 (Indian River Rd) for 1.2 mi
- Take RIGHT exit for the I-64 EB access ramp

#### \*\*\*DETOURS OCCUR SIMULTANEOUSLY

#### **CHANGEABLE MESSAGE SIGNS\*\*\*\***

PCMS I-64 EB, 1.5 mi. prior to Exit 281

Page 1: ROAD | CLOSED | AHEAD

Page 2: FOLLOW | DETOUR

CMS 64-I16

Page 1: ACCIDENT | ROAD CLOSED | AHEAD

Page 2: DETOUR | USE | EXIT 281B

CMS 264-W9, 264-E7

Page 1: ACCIDENT | I-64 E CLOSED | AT EXIT 14

Page 2: DETOUR | AHEAD

CMS 64-I17, 64-I18, 64-I19, 64-I20 64-I22, 64-I23, 64-I21,

HRT-5057

Page 1: ACCIDENT | ROAD CLOSED | AT EXIT 281

Page 2: USE | ALTERNATE | ROUTE

#### **I-64 WESTBOUND**

## TRAFFIC CONTROL POSTS

Post 1W – Close ramp indicated on map Post 2W – Close ramp indicated on map

#### **DETOUR ROUTING INSTRUCTIONS\*\*\***

- Take Exit 286A onto Rte 407 (Indian River Rd) WB
- Continue along Rte 407 (Indian River Rd) for 1.3 mi.
- Turn RIGHT onto US 13 (N Military Hwy) NB
- Continue along US 13 (N Military Hwy) for 1.7 mi.
- Take RIGHT exit onto the I-264 EB access ramp
- Continue along I-264 for 0.6 mi.
- Take Exit 14B onto the I-64 WB access ramp

#### DETOUR ROUTING INSTRUCTIONS (To I-264 EB)\*\*\*

- Take Exit 286A onto Rte 407 (Indian River Rd) WB
- Continue along Rte 407 (Indian River Rd) for 1.3 mi.
- Turn RIGHT onto US 13 (N Military Hwy) NB
- Continue along US 13 (N Military Hwy) for 1.7 mi.
- Take RIGHT exit onto I-264 EB access ramp

#### DETOUR ROUTING INSTRUCTIONS (To I-264 WB)\*\*\*

- Take Exit 286A onto Rte 407 (Indian River Rd) WB
- Continue along Rte 407 (Indian River Rd) for 1.3 mi.
- Turn RIGHT onto US 13 (N Military Hwy) NB
- Continue along US 13 (N Military Hwy) for 1.9 mi.
- Take RIGHT exit onto the I-264 WB access ramp

#### \*\*\*DETOURS OCCUR SIMULTANEOUSLY

#### CHANGEABLE MESSAGE SIGNS\*\*\*\*

CMS 64-O12, 64-O13, 64-O14, 64-O15, 64-O16

Page 1: ROAD | CLOSED | AHEAD

Page 2: FOLLOW | DETOUR

CMS 64-O10, 64-O11

Page 1: ACCIDENT | ROAD CLOSED | AHEAD

Page 2: DETOUR | AHEAD

CMS 64-O9, 64-07, 64-O6, 64-O5, 64-O4, 64-O4A, 64-O4B,

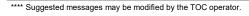
64-O4C, 64-O4E, IR-E1, IR-W1, GBP-S1, GBP-N2

Page 1: ACCIDENT | ROAD CLOSED | AT EXIT 286









Sheet 2 of 3

# I-64 EASTBOUND CHANGEABLE MESSAGE SIGNS\*\*\*\* CMS NORV-W1, CMS NH-S1, NH-N1, 564-E1, 564-E2, 564-E3, 564-E4, USN-1, USN-2, USN-3 Page 1: ACCIDENT | I-64 E CLOSED | AT EXIT 284 Page 2: USE | ALTERNATE | ROUTE

# **COORDINATING AGENCIES**

VDOT TOC – Hampton Roads	City of Virginia Beach Emergency Communications	City of Norfolk Emergency Communications
Virginia State Police – Division 5		

#### SIGNALS ALONG DETOUR ROUTES

Page 2: USE | ALTERNATE | ROUTE

CMS 264-W10, 264-W12, 264-W13, 264-E5, 264-E6 Page 1: ACCIDENT | I-64 E CLOSED | AT EXIT 14

Intersection Operated By		Control Type*	Operation Type**
US 13 (N Military Hwy) @ Haggard Rd	City of Norfolk	Remote	С
US 13 (N Military Hwy) @ Poplar Hall Rd	City of Norfolk	Remote	С
US 13 (N Military Hwy) @ Military Cir	City of Norfolk	Remote	С
US 13 (N Military Hwy) @ Janaf Ctr	City of Norfolk	Remote	С
US 13 (N Military Hwy) @ Raby Rd	City of Norfolk	Remote	С
US 13 (N Military Hwy) @ Lowery Rd	City of Norfolk	Remote	С
US 13 (N Military Hwy) @ Shopping Center Entrance	City of Norfolk	Remote	С
US 13 (N Military Hwy) @ Lake Herbert Dr	City of Norfolk	Remote	С
US 13 (N Military Hwy) @ Elizabeth Ave	City of Norfolk	Remote	С
US 13 (S Military Hwy) @ Corporate Blvd	City of VA Beach	Remote	С
US 13 (S Military Hwy) @ Solace Apt Entrance	City of VA Beach	Remote	С
US 13 (S Military Hwy) @ Brockman Ave	City of VA Beach	Remote	С
US 13 (S Military Hwy) @ Drift Tide Rd	City of VA Beach	Remote	С
US 13 (S Military Hwy) @ Rte 407 (Indian River Rd)	City of VA Beach	Remote	С
Rte 407 (Indian River Rd) @ Sunny Side Dr	City of VA Beach	Remote	С
Rte 407 (Indian River Rd) @ Providence Rd	City of VA Beach	Remote	С
Rte 407 (Indian River Rd) @ Level Green Blvd	City of VA Beach	Remote	С
Rte 407 (Indian River Rd) @ Reon Dr	City of VA Beach	Remote	С

<sup>\*</sup> Control Type: Remote or On-Site

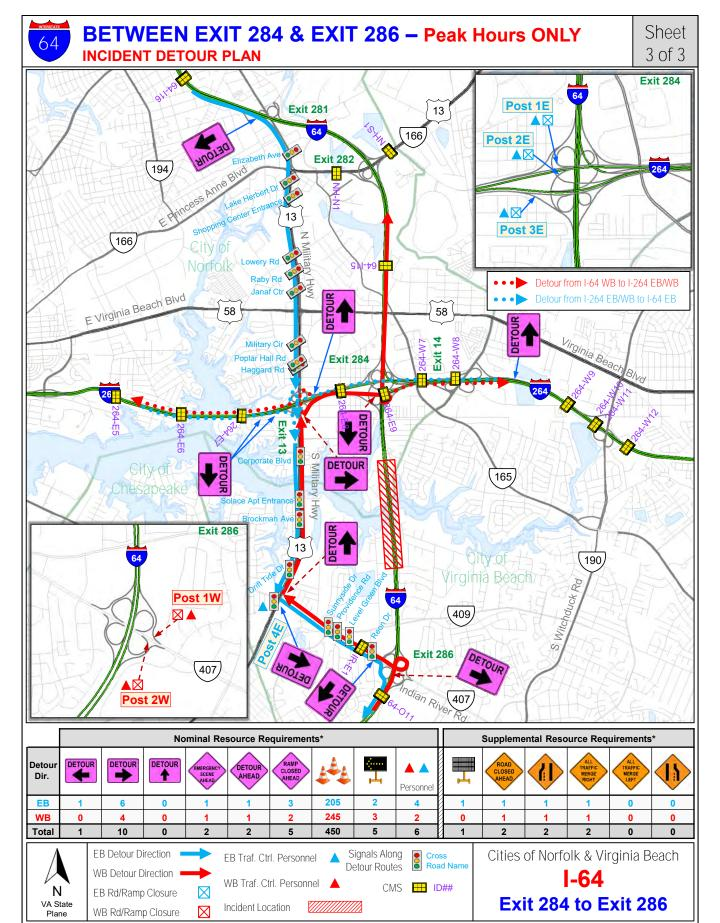








<sup>\*\*</sup> C = Coordinated; U = Uncoordinated; TBC = Time-Base Coordinated









#### **I-64 EASTBOUND**

#### TRAFFIC CONTROL POSTS

Post 1E-3E - Close ramp indicated on map Post 4E – Facilitate left-turn traffic from US 13 (N Military Hwy) SB onto Rte 407 (Indian River Rd) EB

#### **DETOUR ROUTING INSTRUCTIONS\*\*\***

- Take Exit 284A onto I-264 WB
- Continue along I-264 for 0.6 mi.
- Take Exit 13 A to US 13 (N Military Hwy) SB
- Continue along US 13 (N Military Hwy) for 1.8 mi.
- Turn LEFT onto Rte 407 (Indian River Rd) EB
- Continue along Rte 407 (Indian River Rd) for 1.0 mi.
- Take RIGHT exit for the I-64 EB access ramp

#### DETOUR ROUTING INSTRUCTIONS (From I-264 EB)\*\*\*

- Take RIGHT exit onto C/D lane towards Exit 13-14-15
- Continue along C/D lane for 0.2 mi.
- Take Exit 13 A to US 13 (N Military Hwy) SB
- Continue along US 13 (N Military Hwy) for 1.7 mi.
- Turn LEFT onto Rte 407 (Indian River Rd) EB
- Continue along Rte 407 (Indian River Rd) for 1.0 mi.
- Take RIGHT exit for the I-64 EB access ramp

#### DETOUR ROUTING INSTRUCTIONS (From I-264 WB)\*\*\*

- Take RIGHT exit onto C/D lane towards Exit 15-14-13
- Continue along C/D lane for 2.2 mi.
- Take Exit 13 A to US 13 (N Military Hwy) SB
- Continue along US 13 (N Military Hwy) for 1.8 mi.
- Turn LEFT onto Rte 407 (Indian River Rd) EB
- Continue along Rte 407 (Indian River Rd) for 1.0 mi.
- Take RIGHT exit for the I-64 EB access ramp

#### \*\*\*DETOURS OCCUR SIMULTANEOUSLY

#### CHANGEABLE MESSAGE SIGNS\*\*\*\*

PCMS I-64 EB, 2.0 mi. prior to Exit 284; CMS 64-I15

Page 1: ROAD | CLOSED | AHEAD

Page 2: FOLLOW | DETOUR

CMS 64-I16

Page 1: ACCIDENT | ROAD CLOSED | AT EXIT 284

Page 2: DETOUR | AHEAD

CMS 64-I17, 64-I18, 64-I19, 64-I20, 64-I22, 64-I23, 64-I21,

HRT-5057

Page 1: ACCIDENT | ROAD CLOSED | AT EXIT 284

Page 2: USE | ALTERNATE | ROUTE

CMS NORV-W1, NH-S1, NH-N1, 564-E1, 564-E2, 564-E3,

564-E4, USN-1, USN-2, USN-3

Page 1: ACCIDENT | I-64 E CLOSED | AT EXIT 284

Page 2: USE | ALTERNATE | ROUTE

# \*\*\*\* Suggested messages may be modified by the TOC operator.

#### **I-64 WESTBOUND**

#### TRAFFIC CONTROL POSTS

Post 1W - Close ramp indicated on map Post 2W - Close ramp indicated on map

#### DETOUR ROUTING INSTRUCTIONS\*\*\*

- Take Exit 286A onto Rte 407 (Indian River Rd) WB
- Continue along Rte 407 (Indian River Rd) for 1.3 mi.
- Turn RIGHT onto US 13 (N Military Hwy) NB
- Continue along US 13 (N Military Hwy) for 1.7 mi.
- Take RIGHT exit onto I-264 EB access ramp
- Continue along I-264 for 0.6 mi.
- Take RIGHT exit for the I-64 WB access ramp

#### DETOUR ROUTING INSTRUCTIONS (To I-264 EB)\*\*\*

- Take Exit 286A onto Rte 407 (Indian River Rd) WB
- Continue along Rte 407 (Indian River Rd) for 1.3 mi.
- Turn RIGHT onto US 13 (N Military Hwy) NB
- Continue along US 13 (N Military Hwy) for 1.7 mi.
- Take RIGHT exit for the I-264 EB access ramp

#### DETOUR ROUTING INSTRUCTIONS (To I-264 WB)\*\*\*

- Take Exit 286A onto Rte 407 (Indian River Rd) WB
- Continue along Rte 407 (Indian River Rd) for 1.3 mi.
- Turn RIGHT onto US 13 (N Military Hwy) NB
- Continue along US 13 (N Military Hwy) for 1.7 mi.
- Take RIGHT exit for the I-264 WB access ramp

#### \*\*\*DETOURS OCCUR SIMULTANEOUSLY

#### CHANGEABLE MESSAGE SIGNS\*\*\*\*

CMS 64-O6, 64-O7, 64-O9

Page 1: ROAD | CLOSED | AHEAD

Page 2: FOLLOW | DETOUR

CMS 64-O10, 64-O11

Page 1: ROAD | CLOSED | AHEAD

Page 2: DETOUR | AHEAD

CMS 64-O4A, 64-O4B, 64-O4C, 64-O4E, 64-O5, IR-E1,

GBP-S1, GBP-N2

Page 1: ACCIDENT | ROAD CLOSED | AT EXIT 284









# **I-64 EASTBOUND**

#### CHANGEABLE MESSAGE SIGNS\*\*\*\*

PCMS I-64 EB, 2.0 mi. prior to Exit 284; CMS 64-I15

Page 1: ROAD | CLOSED | AHEAD Page 2: FOLLOW | DETOUR

CMS 64-I16

Page 1: ACCIDENT | ROAD CLOSED | AT EXIT 284

Page 2: DETOUR | AHEAD

CMS 64-I17, 64-I18, 64-I19, 64-I20, 64-I22, 64-I23, 64-I21,

HRT-5057

Page 1: ACCIDENT | ROAD CLOSED | AT EXIT 284

Page 2: USE | ALTERNATE | ROUTE

CMS NORV-W1, NH-S1, NH-N1, 564-E1, 564-E2, 564-E3,

564-E4, USN-1, USN-2, USN-3

Page 1: ACCIDENT | I-64 E CLOSED | AT EXIT 284

Page 2: USE | ALTERNATE | ROUTE

#### **I-64 WESTBOUND**

#### CHANGEABLE MESSAGE SIGNS\*\*\*\*

CMS 64-O6, 64-O7, 64-O9

Page 1: ROAD | CLOSED | AHEAD Page 2: FOLLOW | DETOUR

CMS 64-O10, 64-O11

Page 1: ROAD | CLOSED | AHEAD

Page 2: DETOUR | AHEAD

CMS 64-O4A, 64-O4B, 64-O4C, 64-O4E, 64-O5, IR-E1,

GBP-S1, GBP-N2

Page 1: ACCIDENT | ROAD CLOSED | AT EXIT 284

Page 2: USE | ALTERNATE | ROUTE

#### **COORDINATING AGENCIES**

VDOT TOC – Hampton Roads	City of Virginia Beach Emergency Communications	
Virginia State Police – Division 5		
City of Norfolk Emergency		
Communications		

Intersection	Operated By	Control Type*	Operation Type**
US 13 (S Military Hwy) @ Corporate Blvd	City of VA Beach	Remote	С
US 13 (S Military Hwy) @ Solace Apt Entrance	City of VA Beach	Remote	С
US 13 (S Military Hwy) @ Brockman Ave	City of VA Beach	Remote	С
US 13 (S Military Hwy) @ Drift Tide Rd	City of VA Beach	Remote	С
US 13 (S Military Hwy) @ Rte 407 (Indian River Rd)	City of VA Beach	Remote	С
Rte 407 (Indian River Rd) @ Sunny Side Dr	City of VA Beach	Remote	С
Rte 407 (Indian River Rd) @ Providence Rd	City of VA Beach	Remote	С
Rte 407 (Indian River Rd) @ Level Green Blvd	City of VA Beach	Remote	С
Rte 407 (Indian River Rd) @ Reon Dr	City of VA Beach	Remote	С

<sup>\*</sup> Control Type: Remote or On-Site









<sup>\*\*</sup> C = Coordinated; U = Uncoordinated; TBC = Time-Base Coordinated

Signals Along

**Detour Routes** 

CMS

**Ⅲ** ID##



EB Traf. Ctrl. Personnel

WB Traf. Ctrl. Personnel

Incident Location

**EB** Detour Direction

WB Detour Direction

EB Rd/Ramp Closure

WB Rd/Ramp Closure

Ν

VA State

Plane



Cities of Norfolk & Virginia Beach

**I-64** 

**Exit 284 to Exit 286** 





#### **I-264 EASTBOUND**

#### TRAFFIC CONTROL POSTS

Post 1E - Close ramp indicated on map

Post 2E - Close ramp indicated on map

Post 3E - Close ramp indicated on map

Post 4E – Close ramp indicated on map

Post 5E – Facilitate left-turn traffic from the I-264 EB offramp onto US 17 (Frederick Blvd) NB

#### DETOUR ROUTING INSTRUCTIONS (To I-264 EB) \*\*\*

- Take Exit 5 and keep LEFT to US 17 (Frederick Blvd) NB
- Continue along US 17 (Frederick Blvd) for 1.0 mi.
- Turn RIGHT onto US 58 (Airline Blvd) EB
- Continue along US 58 (Airline Blvd) for 0.9 mi.
- Take RIGHT exit for US 58 (Martin Luther King Fwy)
   FR
- Continue along US 58 (Martin Luther King Fwy) for 0.4 mi.
- Take exit for US 58 (Midtown Tunnel to Norfolk) EB
- Continue along US 58 (Midtown Tunnel to Norfolk) for 2.0 mi
- Take RIGHT exit for US 58/US 460/Rte 337 (Brambleton Ave) EB
- Continue along US 58/US 460/Rte 337 (Brambleton Ave) for 2.6 mi.
- Take RIGHT exit for the I-264 EB access ramp

#### **I-264 WESTBOUND**

TRAFFIC CONTROL POSTS

Post 1W – Close ramp indicated on map Post 2W – Close ramp indicated on map

Post 3W – Facilitate left-turn traffic from US 58 (Airline Blvd) WB onto US 17 (Frederick Blvd) SB

#### DETOUR ROUTING INSTRUCTIONS (To I-264 WB) \*\*\*

- Take Exit 11B to US 58/US 460/Rte 337 (Brambleton Ave) WB
- Continue along US 58/US 460/Rte 337 (Brambleton Ave) for 2.6 mi.
- Take RIGHT exit for US 58 (Midtown Tunnel to Portsmouth) WB
- Continue along US 58 (Midtown Tunnel to Portsmouth) for 1.4 mi.
- Take LEFT exit for US 58 (Martin Luther King Fwy)
   SB and keep LEFT to remain on US 58 (Martin Luther King Fwy)
   SB
- Continue along US 58 (Martin Luther King Fwy) for 0.7 mi
- Take RIGHT exit for US 58 (London Blvd) WB
- Continue along US 58 (London Blvd) for 0.9 mi.
- Turn LEFT onto US 17 (Frederick Blvd) SB
- Continue along US 17 (Frederick Blvd) for 0.7 mi.
- Take RIGHT exit and keep RIGHT for the I-264 WB access ramp









#### **I-264 EASTBOUND**

#### DETOUR ROUTING INSTRUCTIONS (I-264 EB to I-464 SB) \*\*\*

- Take Exit 5 and keep LEFT to US 17 (Frederick Blvd)
- Continue along US 17 (Frederick Blvd) for 1.0 mi.
- Turn RIGHT onto US 58 (Airline Blvd) EB
- Continue along US 58 (Airline Blvd) for 0.9 mi.
- Take RIGHT exit for US 58 (Martin Luther King Fwy)
- Continue along US 58 (Martin Luther King Fwy) for
- Take exit for US 58 (Midtown Tunnel to Norfolk) EB
- Continue along US 58 (Midtown Tunnel to Norfolk) for 2.0 mi.
- Take RIGHT exit for US 58/US 460/Rte 337 (Brambleton Ave) EB
- Continue along US 58/US 460/Rte 337 (Brambleton Ave) for 1.4 mi.
- Turn RIGHT onto St Pauls Blvd SB
- Continue along St Pauls Blvd for 0.4 mi.
- Turn LEFT onto the I-264 WB access ramp (Market St) SB
- Continue along I-264 WB for 0.7 mi.
- Take RIGHT exit for the I-464 SB access ramp

#### **DETOURS OCCUR SIMULTANEOUSLY \*\*\***

#### CHANGEABLE MESSAGE SIGNS\*\*\*\*

PCMS; I-264 EB, 1.0 mi. prior to Exit 5 Page 1: ROAD | CLOSED | AHEAD Page 2: FOLLOW | DETOUR

CMS 264-E2, I-264 EB at MM 5.59 Page 1: ROAD | CLOSED | AHEAD Page 2: USE | ALTERNATE | ROUTE

CMS 264-E0, 264-E1

Page 1: ACCIDENT | ROAD CLOSED | AT EXIT 7

Page 2: USE | ALTERNATE | ROUTE

CMS R58-E1, 664-O2, 664-O3, 64-I1, 64-I2, PRTB-W2,

R17-N2

Page 1: ACCIDENT | I-264 E CLOSED | AT EXIT 7

Page 2: USE | ALTERNATE | ROUTE

### **I-264 WESTBOUND**

#### DETOUR ROUTING INSTRUCTIONS (I-464 NB to I-264 WB) \*\*\*

- Take Exit 6B to I-264 EB
- Continue along I-264 EB for 0.7 mi. and keep LEFT to Market St NB
- Continue along Market St for 0.5 mi.
- Turn RIGHT onto St Pauls Blvd NB
- Continue along St Pauls Blvd for 0.4 mi.
- Turn LEFT onto US 58/US 460/Rte 337 (Brambleton Ave) WB
- Continue along US 58/US 460/Rte 337 (Brambleton Ave) for 1.6 mi.
- Take RIGHT exit for US 58 (Midtown Tunnel to Portsmouth) WB
- Continue along US 58 (Midtown Tunnel to Portsmouth) for 1.4 mi.
- Take LEFT exit for US 58 (Martin Luther King Fwy) SB and keep LEFT to remain on US 58 (Martin Luther King Fwy) SB
- Continue along US 58 (Martin Luther King Fwy) for
- Take RIGHT exit for US 58 (London Blvd) WB
- Continue along US 58 (London Blvd) for 0.9 mi.
- Turn LEFT onto US 17 (Frederick Blvd) SB
- Continue along US 17 (Frederick Blvd) for 0.7 mi.
- Take RIGHT exit and keep RIGHT for the I-264 WB access ramp

#### **DETOURS OCCUR SIMULTANEOUSLY \*\*\***

# CHANGEABLE MESSAGE SIGNS\*\*\*\*

CMS 264-W4, I-264 WB at MM 9.93

Page 1: ROAD | CLOSED | AHEAD

Page 2: FOLLOW | DETOUR

CMS 264-W3, 264-W5, 264-W6, 264-W7, 264-W8

Page 1: ACCIDENT | ROAD CLOSED | AT EXIT 8

Page 2: USE | ALTERNATE | ROUTE

CMS 464-N3, 464-N2, 464-N1, 64-I2B, 64-I2C, 64-I2D, 64-O1, 64-O2, 64-O3, 64-O4, 64-I2B, 64-I2C, 64-I2D, 64-O13, 64-O14, 64-O15, 64-O16, 64-I15, 64-I16, 168BY-N1,

DOMIN-N1

Page 1: ACCIDENT | I-264 W CLOSED | AT EXIT 8











# **COORDINATING AGENCIES**

VDOT TOC – Hampton Roads	City of Norfolk Emergency Communications	
Virginia State Police – Division 5		
Portsmouth ECC		

Intersection Operation		Control Type*	Operation Type**
US 17 (Frederick Blvd) @ I-264 EB off-ramp	City of Portsmouth		
US 17 (Frederick Blvd) @ Rte 337 (Turnpike Rd)	City of Portsmouth		
US 17 (Frederick Blvd) @ Scott St	City of Portsmouth		
US 17 (Frederick Blvd) @ Hamilton Ave	City of Portsmouth		
US 17 (Frederick Blvd) @ Bart St	City of Portsmouth		
US 17 (Frederick Blvd) @ US 58 (Airline Blvd)	City of Portsmouth		
US 58 (Airline Blvd) @ High St	City of Portsmouth		
US 58 (London Blvd) @ Mount Vernon Ave	City of Portsmouth		
US 58 (London Blvd) @ Broad St	City of Portsmouth		
US 58/US 460/Rte 337 (Brambleton Ave) @ Colley Ave	City of Norfolk	Remote	С
US 58/US 460/Rte 337 (Brambleton Ave) @ 2 <sup>nd</sup> St	City of Norfolk	Remote	С
US 58/US 460/Rte 337 (Brambleton Ave) @ Botetourt St	City of Norfolk	Remote	С
US 58/US 460/Rte 337 (Brambleton Ave) @ Yarmouth St	City of Norfolk	Remote	С
US 58/US 460/Rte 337 (Brambleton Ave) @ Duke St	City of Norfolk	Remote	С
US 58/US 460/Rte 337 (Brambleton Ave) @ Boush St	City of Norfolk	Remote	С
US 58/US 460/Rte 337 (Brambleton Ave) @ Granby St	City of Norfolk	Remote	С
US 58/US 460/Rte 337 (Brambleton Ave) @ Monticello Ave	City of Norfolk	Remote	С
US 58/US 460/Rte 337 (Brambleton Ave) @ St Pauls Blvd	City of Norfolk	Remote	С
US 58/US 460/Rte 337 (Brambleton Ave) @ Church St	City of Norfolk	Remote	С
US 58/US 460/Rte 337 (Brambleton Ave) @Tidewater Dr	City of Norfolk	Remote	С
US 58/US 460/Rte 337 (Brambleton Ave) @ Park Ave	City of Norfolk	Remote	С

<sup>\*</sup> Control Type: Remote or On-Site

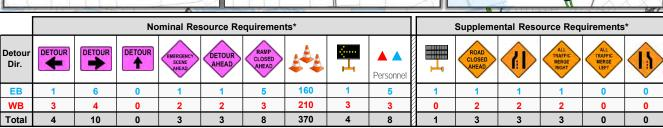








<sup>\*\*</sup> C = Coordinated; U = Uncoordinated; TBC = Time-Base Coordinated





**EB** Detour Direction WB Detour Direction WB Traf. Ctrl. Personnel EB Road/Ramp Closure

WB Road/Ramp Closure

EB Traf. Ctrl. Personnel

Incident Location



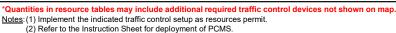
CMS



**Ⅲ** ID##

Cities of Portsmouth & Norfolk

**I-264** Exit 7 to Exit 8









#### **I-264 EASTBOUND**

#### TRAFFIC CONTROL POSTS

Post 1E - Close ramp indicated on map

Post 2E - Close ramp indicated on map

Post 3E - Close ramp indicated on map

Post 4E – Facilitate left-turn traffic from the I-264 EB offramp onto US 17 (Frederick Blvd) NB

Post 5E – Facilitate left-turn traffic from Rte 407 (E Berkley Ave) WB onto S Main St SB

Post 6E – Facilitate left-turn traffic from S Main St SB onto the I-464 SB access ramp

#### DETOUR ROUTING INSTRUCTIONS (To I-264 EB) \*\*\*

- Take Exit 5 and keep LEFT to US 17 (Frederick Blvd) NB
- Continue along US 17 (Frederick Blvd) for 1.0 mi.
- Turn RIGHT onto US 58 (Airline Blvd) EB
- Continue along US 58 (Airline Blvd) for 0.9 mi.
- Take RIGHT exit for US 58 (Martin Luther King Fwy)
   FB
- Continue along US 58 (Martin Luther King Fwy) for 0.4 mi
- Take exit for US 58 (Midtown Tunnel to Norfolk) EB
- Continue along US 58 (Midtown Tunnel to Norfolk) for 2 0 mi
- Take RIGHT exit for US 58/US 460/Rte 337 (Brambleton Ave) EB
- Continue along US 58/US 460/Rte 337 (Brambleton Ave) for 2.6 mi.
- Take RIGHT exit for the I-264 EB access ramp

### **I-264 WESTBOUND**

# TRAFFIC CONTROL POSTS

Post 1W - Close ramp indicated on map

Post 2W - Close ramp indicated on map

Post 3W - Close ramp indicated on map

Post 4W – Facilitate left-turn traffic from US 58 (Airline Blvd) WB onto US 17 (Frederick Blvd) SB

Post 5W – Facilitate left-turn traffic from Rte 407 (E Indian River Rd) EB onto Wilson Rd EB

Post 6W – Facilitate left-turn traffic from Wilson Rd EB onto US 460 (Compostella Rd) WB

#### DETOUR ROUTING INSTRUCTIONS (To I-264 WB) \*\*\*

- Take Exit 11B to US 58/US460/Rte 337
- (Brambleton Ave) WB
- Continue along US 58/US 460/Rte 337 (Brambleton Ave) for 2.6 mi.
- Take RIGHT exit for US 58 (Midtown Tunnel to Portsmouth) WB
- Continue along US 58 (Midtown Tunnel to Portsmouth) for 1.4 mi.
- Take LEFT exit for US 58 (Martin Luther King Fwy)
   SB and keep LEFT to remain on US 58 (Martin Luther King Fwy)
   SB
- Continue along US 58 (Martin Luther King Fwy) for 0.7 mi.
- Take RIGHT exit for US 58 (London Blvd) WB
- Continue along US 58 (London Blvd) for 0.9 mi.
- Turn LEFT onto US 17 (Frederick Blvd) SB
- Continue along US 17 (Frederick Blvd) for 0.7 mi.
- Take RIGHT exit and keep RIGHT for the I-264 WB access ramp









#### **I-264 EASTBOUND**

#### DETOUR ROUTING INSTRUCTIONS (I-264 EB to I-464 SB) \*\*\*

- Take Exit 5 and keep LEFT to US 17 (Frederick Blvd) NB
- Continue along US 17 (Frederick Blvd) for 1.0 mi.
- Turn RIGHT onto US 58 (Airline Blvd) EB
- Continue along US 58 (Airline Blvd) for 0.9 mi.
- Take RIGHT exit for US 58 (Martin Luther King Fwy)
   FR
- Continue along US 58 (Martin Luther King Fwy) for 0.4 mi.
- Take exit for US 58 (Midtown Tunnel to Norfolk) EB
- Continue along US 58 (Midtown Tunnel to Norfolk) for 2.0 mi.
- Take RIGHT exit for US 58/US 460/Rte 337 (Brambleton Ave) EB
- Continue along US 58/US 460/Rte 337 (Brambleton Ave) for 2.7 mi.
- US 58/US 460/Rte 337 (Brambleton Ave) becomes US 460 (Campostella Rd); continue along US 460 (Campostella Rd) EB for 0.9 mi.
- · Turn RIGHT onto Wilson Rd SB
- Continue along Wilson Rd for 0.2 mi.
- Turn RIGHT onto Rte 407 (E Indian River Rd) WB
- Continue along Rte 407 (E Indian River Rd) for 0.4 mi.
- Rte 407 (E Indian River Rd) becomes Rte 407 (E Berkley Ave); continue along Rte 407 (E Berkley Ave) WB for 0.9 mi.
- Turn LEFT onto the I-464 SB access ramp

#### **DETOURS OCCUR SIMULTANEOUSLY \*\*\***

#### **CHANGEABLE MESSAGE SIGNS\*\*\*\***

PCMS; I-264 EB, 1.0 mi. prior to Exit 5 Page 1: ROAD | CLOSED | AHEAD Page 2: FOLLOW | DETOUR

CMS 264-E0, 264-E1, 264-E2

Page 1: ACCIDENT | ROAD CLOSED | AT EXIT 8

Page 2: USE | ALTERNATE | ROUTE

CMS 464-N3, 464-N2, 464-N1

Page 1: ACCIDENT | ROAD CLOSED| AT I-264 EAST

Page 2: USE | ALTERNATE | ROUTE

CMS R58-E1, 664-O2, 664-O3, 64-I1, 64-I2, PRTB-W2, R17-N2, 64-I2B, 64-I2C, 64-I2D, 64-O1, 64-O2, 64-O3, 64-O4, 64-I2B, 64-I2C, 64-I2D168BY-N1, DOMIN-N1

Page 1: ACCIDENT | I-264 E CLOSED | AT EXIT 8

Page 2: USE | ALTERNATE | ROUTE

#### **I-264 WESTBOUND**

#### DETOUR ROUTING INSTRUCTIONS (I-464 NB to I-264 WB) \*\*\*

- Take Exit 5 to S Main St NB
- Continue along S Main St for 0.3 mi.
- Turn RIGHT onto Rte 407 (E Berkley Ave) EB
- Continue along Rte 407 (E Berkley Ave) for 0.7 mi.
- Rte 407 (E Berkley Ave) becomes Rte 407 (E Indian River Rd); continue along Rte 407 (E Indian River Rd) EB for 0.4 mi.
- Turn LEFT onto Wilson Rd EB
- Continue along Wilson Rd for 0.2 mi.
- Turn LEFT onto US 460 (Compostella Rd) WB
- Continue along US 460 (Campostella Rd) for 0.9 mi.
- US 460 (Campostella Rd) becomes US 58/US 460/Rte 337 (Brambleton Ave); continue along US 58/US460/Rte 337 (Brambletone Ave) WB for 2.8 mi.
- Take RIGHT exit for US 58 (Midtown Tunnel to Portsmouth) WB
- Continue along US 58 (Midtown Tunnel to Portsmouth) for 1.4 mi.
- Take LEFT exit for US 58 (Martin Luther King Fwy)
   SB and keep LEFT to remain on US 58 (Martin Luther King Fwy)
   SB
- Continue along US 58 (Martin Luther King Fwy) for 0.7 mi.
- Take RIGHT exit for US 58 (London Blvd) WB
- Continue along US 58 (London Blvd) for 0.9 mi.
- Turn LEFT onto US 17 (Frederick Blvd) SB
- Continue along US 17 (Frederick Blvd) for 0.7 mi.
- Take RIGHT exit and keep RIGHT for the I-264 WB access ramp

#### **DETOURS OCCUR SIMULTANEOUSLY \*\*\***

#### CHANGEABLE MESSAGE SIGNS\*\*\*\*

CMS 264-W4, 264-W4A

Page 1: ROAD | CLOSED | AHEAD

Page 2: FOLLOW | DETOUR

CMS 264-W3, 264-W5, 264-W6, 264-W7, 264-W8

Page 1: ACCIDENT | ROAD CLOSED | AT EXIT 9

Page 2: USE | ALTERNATE | ROUTE

CMS 64-O13, 64-O14, 64-O15, 64-O16, 64-I15, 64-I16

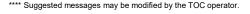
Page 1: ACCIDENT | I-264 W CLOSED | AT EXIT 9











# **COORDINATING AGENCIES**

VDOT TOC – Hampton Roads	Portsmouth ECC	
Virginia State Police – Division 5	City of Norfolk Emergency	
	Communications	
City of Chesapeake Emergency		
Communications		

Intersection Operated By		Control Type*	Operation Type**
US 17 (Frederick Blvd) @ I-264 EB off-ramp	City of Portsmouth		
US 17 (Frederick Blvd) @ Rte 337 (Turnpike Rd)	City of Portsmouth		
US 17 (Frederick Blvd) @ Scott St	City of Portsmouth		
US 17 (Frederick Blvd) @ Hamilton Ave	City of Portsmouth		
US 17 (Frederick Blvd) @ Bart St	City of Portsmouth		
US 17 (Frederick Blvd) @ US 58 (Airline Blvd)	City of Portsmouth		
US 58 (Airline Blvd) @ High St	City of Portsmouth		
US 58 (London Blvd) @ Mount Vernon Ave	City of Portsmouth		
US 58 (London Blvd) @ Broad St	City of Portsmouth		
US 58/US 460/Rte 337 (Brambleton Ave) @ Colley Ave	City of Norfolk	Remote	С
US 58/US 460/Rte 337 (Brambleton Ave) @ 2nd St	City of Norfolk	Remote	С
US 58/US 460/Rte 337 (Brambleton Ave) @ Botetourt St	City of Norfolk	Remote	С
US 58/US 460/Rte 337 (Brambleton Ave) @ Yarmouth St	City of Norfolk	Remote	С
US 58/US 460/Rte 337 (Brambleton Ave) @ Duke St	City of Norfolk	Remote	С
US 58/US 460/Rte 337 (Brambleton Ave) @ Boush St	City of Norfolk	Remote	С
US 58/US 460/Rte 337 (Brambleton Ave) @ Granby St	City of Norfolk	Remote	С
US 58/US 460/Rte 337 (Brambleton Ave) @ Monticello Ave	City of Norfolk	Remote	С
US 58/US 460/Rte 337 (Brambleton Ave) @ St Pauls Blvd	City of Norfolk	Remote	С
US 58/US 460/Rte 337 (Brambleton Ave) @ Church St	City of Norfolk	Remote	С
US 58/US 460/Rte 337 (Brambleton Ave) @Tidewater Dr	City of Norfolk	Remote	С
US 58/US 460/Rte 337 (Brambleton Ave) @ Park Ave	City of Norfolk	Remote	С
S Main St @ W Berkley Ave	City of Norfolk	Remote	С
Rte 407 (E Berkley Ave) @ Fauquier St	City of Norfolk	Remote	С
Rte 407 (E Berkley Ave) @ Marsh St	City of Norfolk	Remote	С
Rte 407 (E Indian River Rd) @ Wilson Rd	City of Norfolk	Remote	С
Wilson Rd @ US 460 (Campostella Rd)	City of Norfolk	Remote	С
US 460 (Campostella Rd) @ Fillmore St	City of Norfolk	Remote	С
US 460 (Campostella Rd) @ Kimball Ter	City of Norfolk	Remote	С

<sup>\*</sup> Control Type: Remote or On-Site



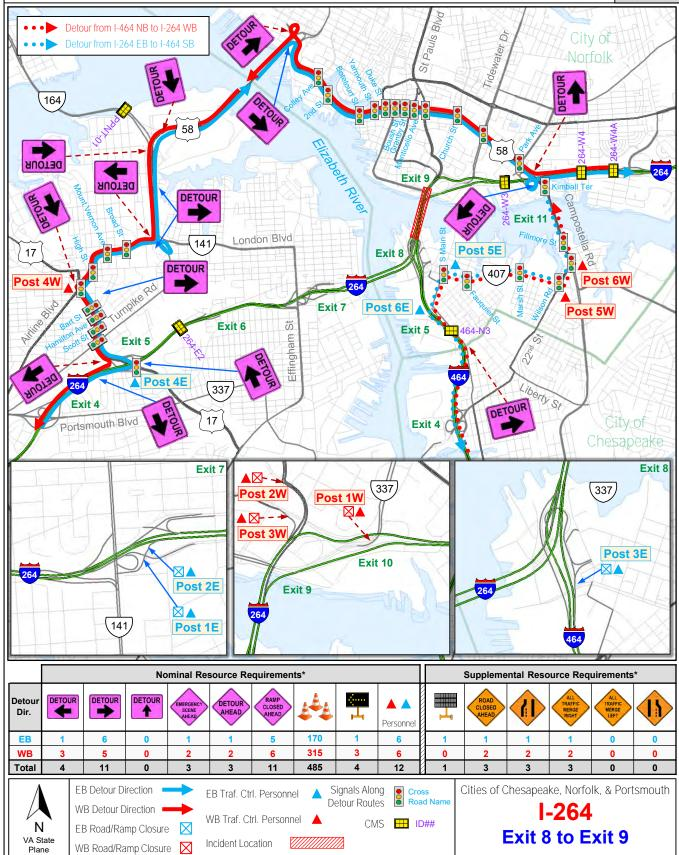






<sup>\*\*</sup> C = Coordinated; U = Uncoordinated; TBC = Time-Base Coordinated

Sheet 4 of 4









#### **I-264 EASTBOUND I-264 WESTBOUND** TRAFFIC CONTROL POSTS TRAFFIC CONTROL POSTS NONE Post 1W - Close ramp indicated on map Post 2W - Facilitate left-turn traffic from US 58/US 460/Rte 337 (Brambleton Ave) WB onto St Pauls Blvd SB Post 3W – Facilitate left-turn traffic from St Pauls Blvd SB onto the I-264 SB access ramp (Market St) **DETOUR ROUTING INSTRUCTIONS** DETOUR ROUTING INSTRUCTIONS Take Exit 9 and keep LEFT to Market St NB Take Exit 11B to US 58/US 460/Rte 337 (Brambleton) Turn RIGHT onto St Pauls Blvd NB Ave) WB • Continue along St Pauls Blvd for 0.4 mi. Continue along US 58/US 460/Rte 337 (Brambleton Turn RIGHT onto US 58/US 460/Rte 337 Ave) for 1.1 mi. • (Brambleton Ave) EB Turn LEFT onto St Pauls Blvd SB • Continue along US 58/US 460/Rte 337 (Brambleton Continue along St Pauls Blvd for 0.4 mi. • Turn LEFT onto the I-264 WB access ramp (Market Ave) for 2.1 mi. Take RIGHT exit for the I-264 EB access ramp Keep LEFT onto I-264 WB CHANGEABLE MESSAGE SIGNS\*\*\*\* CHANGEABLE MESSAGE SIGNS\*\*\*\* **CMS DTT-6815** CMS 264-W4, 264-W4A Page 1: ROAD | CLOSED | AHEAD Page 1: ROAD | CLOSED | AHEAD Page 2: FOLLOW | DETOUR Page 2: FOLLOW | DETOUR CMS 264-E0, 264-E1, 264-E2 CMS 264-W3, 264-W5, 264-W6, 264-W7, 264-W8 Page 1: ACCIDENT | ROAD CLOSED | AT EXIT 9 Page 1: ACCIDENT | ROAD CLOSED | AT EXIT 10 Page 2: USE | ALTERNATE | ROUTE Page 2: USE | ALTERNATE | ROUTE CMS 64-O13, 64-O14, 64-O15, 64-O16, 64-I15, 64-I16 CMS 464-N3, 464-N2, 464-N1, R58-E1, 664-O2, 664-O3, 64-I1, 64-I2, PRTB-W2, R17-N2, 64-I2B, 64-I2C, 64-I2D, 64-Page 1: ACCIDENT | I-264 W CLOSED | AT EXIT 10 O1, 64-O2, 64-O3, 64-O4, 64-I2B, 64-I2C, 64-I2D168BY-N1, Page 2: USE | ALTERNATE | ROUTE DOMIN-N1

#### COORDINATING AGENCIES

Page 2: USE | ALTERNATE | ROUTE

VDOT TOC – Hampton Roads	City of Norfolk Emergency	
VBOT TOO - Hampton Roads	Communications	
Virginia State Police – Division 5		

#### SIGNALS ALONG DETOUR ROUTES

Page 1: ACCIDENT | I-264 E CLOSED | AT EXIT 9

Intersection	Operated By	Control Type*	Operation Type**
Market St @ St Pauls Blvd	City of Norfolk	Remote	С
St Pauls Blvd @ Wood St	City of Norfolk	Remote	С
St Pauls Blvd @ E Charlotte St	City of Norfolk	Remote	С
St Pauls Blvd @ E Bute St	City of Norfolk	Remote	С
St Pauls Blvd @ US 58/US 460/Rte 337 (Brambleton Ave)	City of Norfolk	Remote	С
US 58/US 460/Rte 337 (Brambleton Ave) @ Church St	City of Norfolk	Remote	С
US 58/US 460/Rte 337 (Brambleton Ave) @ Rte 168 (Tidewater Dr)	City of Norfolk	Remote	С
US 58/US 460/Rte 337 (Brambleton Ave) @ Park Ave	City of Norfolk	Remote	С

<sup>\*</sup> Control Type: Remote or On-Site



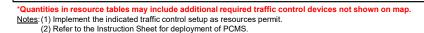
\*\* C = Coordinated: U = Uncoordinated: TBC = Time-Base Coordinated





CMS

**Ⅲ** ID##



Ν

VA State

Plane

EB Road/Ramp Closure

WB Road/Ramp Closure

WB Traf. Ctrl. Personnel

Incident Location



Exit 9 to Exit 10





I-264 EASTBOUND	I-264 WESTBOUND
TRAFFIC CONTROL POSTS	TRAFFIC CONTROL POSTS
NONE	Post 1W – Facilitate left-turn traffic from US 58/US 460/Rte 337 (Brambleton Ave) WB onto US 460 ALT /

#### **DETOUR ROUTING INSTRUCTIONS**

- Take Exit 10 to Tidewater Dr NB
- Continue along Tidewater Dr for 0.3 mi.
- Turn RIGHT onto US 58/US 460/Rte 337 (Brambleton Ave) EB
- Continue along US 58/US 460/Rte 337 (Brambleton Ave) for 0.6 mi.
- Take RIGHT exit for the I-264 EB access ramp

### CHANGEABLE MESSAGE SIGNS\*\*\*\*

**CMS DTT-6815** 

Page 1: ROAD | CLOSED | AHEAD Page 2: FOLLOW | DETOUR CMS 264-E0, 264-E1, 264-E2

Page 1: ACCIDENT | ROAD CLOSED | AT EXIT 10

Page 2: USE | ALTERNATE | ROUTE

CMS 464-N3, 464-N2, 464-N1, R58-E1, 664-O2, 664-O3, 64-I1, 64-I2, PRTB-W2, R17-N2, 64-I2B, 64-I2C, 64-I2D, 64-O1, 64-O2, 64-O3, 64-O4, 64-I2B, 64-I2C, 64-I2D168BY-N1, DOMIN-N1

Page 1: ACCIDENT | I-264 E CLOSED | AT EXIT 10

Page 2: USE | ALTERNATE | ROUTE

### DETOUR ROUTING INSTRUCTIONS

- Take Exit 11B to US 58/US 460/Rte 337 (Brambleton Ave) WB
- Continue along US 58/US 460/Rte 337 (Brambleton Ave) for 0.3 mi.
- Turn LEFT onto Tidewater Dr SB
- Continue along Tidewater Dr for 0.3 mi.

Rte 337 (Tidewater Dr) SB

- Take RIGHT exit for the I-264 WB access ramp
- Keep LEFT onto I-264 WB

#### CHANGEABLE MESSAGE SIGNS\*\*\*\*

CMS 264-W4, 264-W4A

Page 1: ROAD | CLOSED | AHEAD

Page 2: FOLLOW | DETOUR

CMS 264-W3, 264-W5, 264-W6, 264-W7, 264-W8

Page 1: ACCIDENT | ROAD CLOSED | AT EXIT 11

Page 2: USE | ALTERNATE | ROUTE

CMS 64-O13, 64-O14, 64-O15, 64-O16, 64-I15, 64-I16

Page 1: ACCIDENT | I-264 W CLOSED | AT EXIT 11

Page 2: USE | ALTERNATE | ROUTE

#### **COORDINATING AGENCIES**

VDOT TOC – Hampton Roads	
Virginia State Police – Division 5	
City of Norfolk Emergency	
Communications	

Intersection	Operated By	Control Type*	Operation Type**
Tidewater Dr @ US 58/US 460/Rte 337 (Brambleton Ave)	City of Norfolk	Remote	С
US 58/US 460/Rte 337 (Brambleton Ave) @ Park Ave	City of Norfolk	Remote	С

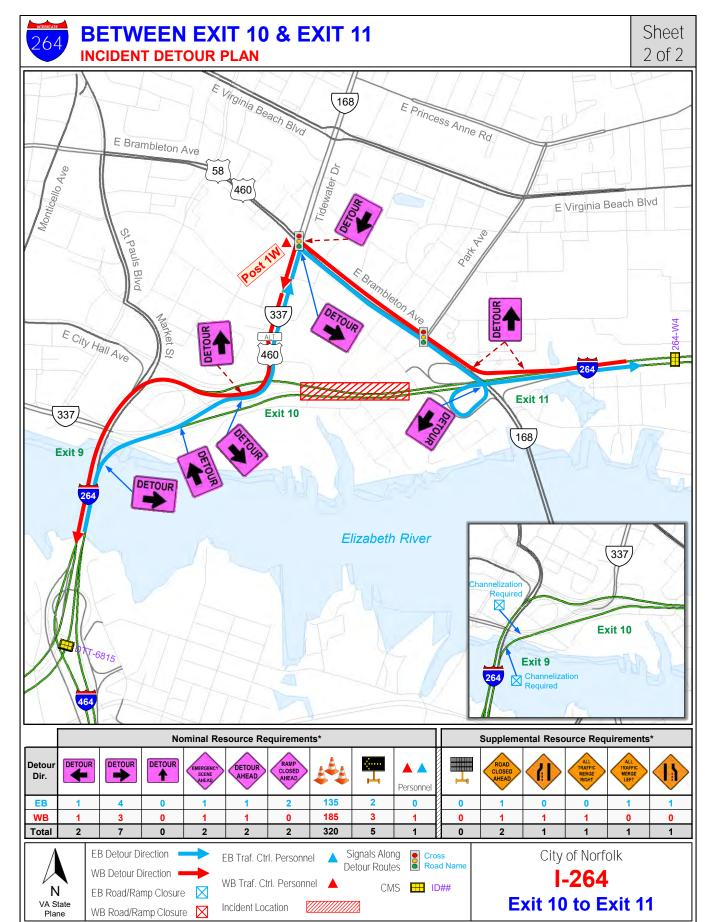
<sup>\*</sup> Control Type: Remote or On-Site







<sup>\*\*</sup> C = Coordinated; U = Uncoordinated; TBC = Time-Base Coordinated









#### TRAFFIC CONTROL POSTS

Posts 1E, 2E – Close ramp indicated on map

Post 3E – Facilitate left-turn traffic from US 460/Rte 168 (Campostella Rd) EB onto Rte 407 (Indian River Rd) EB

Post 4E – Facilitate left-turn traffic from Rte 407 (Indian River Rd) EB onto US 13 (S Military Hwy) NB

Posts 5E, 6E - Close ramp indicated on map

### **I-264 WESTBOUND**

TRAFFIC CONTROL POSTS

Post 1W – Close ramp indicated on map

Post 3W – Facilitate left-turn traffic from Rte 405 (Ballentine Blvd) NB onto US 58 (E Virginia Beach Blvd) WB

Post 4W – Facilitate left-turn traffic from US 58 (E Virginia Beach Blvd) WB onto Rte 168 (Tidewater Dr) SB

#### **DETOUR ROUTING INSTRUCTIONS**

- Take Exit 11 to US 460/Rte 168 (Campostella Rd) SB
- Continue along US 460/Rte 168 (Campostella Rd) for 1.0 mi.
- Turn LEFT onto Rte 407 (Indian River Rd) EB
- Continue along Rte 407 (Indian River Rd) for 2.8 mi.
- Turn LEFT onto US 13 (S Military Hwy) NB
- Continue along US 13 (S Military Hwy) for 1.7 mi.
- Take RIGHT exit for the I-264 EB access ramp

#### **DETOUR ROUTING INSTRUCTIONS**

- Take Exit 12 to Rte 405 (Ballentine Blvd) NB
- Continue along Rte 405 (Ballentine Blvd) for 0.6 mi.
- Turn LEFT onto US 58 (E Virginia Beach Blvd) WB
- Continue along US 58 (E Virginia Beach Blvd) for 1.5 mi.
- Turn LEFT onto Rte 168 (Tidewater Dr) SB
- Continue along Rte 168 (Tidewater Dr) for 0.7 mi.
- Take RIGHT exit for the I-264 WB access ramp

#### CHANGEABLE MESSAGE SIGNS\*\*\*\*

CMS; I-264 NB on Berkley Bridge

Page 1: ACCIDENT | I-264 CLOSED | AT EXIT 11

Page 2: FOLLOW | DETOUR

CMS 264-E3 at MM 9.5

Page 1: ROAD | CLOSED | AHEAD Page 2: ALL TRAFFIC | MUST EXIT

CMS; I-464-N3 prior to Exit 5

Page 1: ACCIDENT | I-264 CLOSED | AT EXIT 11

Page 2: USE | ALTERNATE | ROUTE

CMS 264-E2 at MM 5.6

Page 1: ACCIDENT | ROAD CLOSED | AT EXIT 11

Page 2: USE | ALTERNATE | ROUTE

### CHANGEABLE MESSAGE SIGNS\*\*\*\*

CMS 264-W5, prior to Exit 12

Page 1: ROAD | CLOSED | AHEAD Page 2: ALL TRAFFIC | MUST EXIT CMS 264-W6; I-264 WB prior to Exit 12

Page 1: ACCIDENT | ROAD CLOSED | AT EXIT 12

Page 2: FOLLOW | DETOUR

CMS 264-W7, 264-W8, 264-W9, 264-W11

Page 1: ACCIDENT | ROAD CLOSED | AT EXIT 12

Page 2: USE | ALTERNATE | ROUTE CMS 64-I15, 64-I16, 64-O16, 64-O15, 64-O14

Page 1: ACCIDENT | I-264 W CLOSED | AT EXIT 12

Page 2: USE | ALTERNATE | ROUTE

VDOT TOC - Hampton Roads	Virginia State Police – Division 5	
City of Norfolk Emergency	City of Virginia Beach Emergency	City of Chesapeake Emergency
Communications	Communications	Communications









Intersection	Operated By	Control Type*	Operation Type**
Rte 168 (Tidewater Dr) @ US 460 (E Brambleton Ave)	City of Norfolk	Remote	С
US 58 (E Virginia Beach Blvd) @ Rte 168 (Tidewater Dr)	City of Norfolk	Remote	С
US 58 (E Virginia Beach Blvd) @ Rte 166 (Park Ave)	City of Norfolk	Remote	С
US 58 (E Virginia Beach Blvd) @ Merrimac Ave	City of Norfolk	Remote	С
US 58 (E Virginia Beach Blvd @ Rte 405 (Ballentine Blvd)	City of Norfolk	Remote	С
Rte 405 (Ballentine Blvd) @ S Stonebridge Dr	City of Norfolk	Remote	С
Rte 405 (Ballentine Blvd) @ N Lakebridge Dr	City of Norfolk	Remote	С
Rte 405 (Ballentine Blvd) @ I-264 WB on/off-ramp	City of Norfolk	Remote	С
US 460/Rte 168 (Campostella Rd) @ Kimball Ter	City of Norfolk	Remote	С
US 460/Rte 168 (Campostella Rd) @ US 460 (Wilson Rd)	City of Norfolk	Remote	С
US 460/Rte 168 (Campostella Rd) @ Rte 407 (Indian River Rd)	City of Norfolk	Remote	С
US 460/Rte 168 (Campostella Rd) @ Fillmore St	City of Norfolk	Remote	С
Rte 407 (Indian River Rd) @ Ford Dr	City of Norfolk	Remote	С
Rte 407 (Indian River Rd) @ Tatemstown Rd	City of Chesapeake	Remote	U
Rte 407 (Indian River Rd) @ Hazel Ct	City of Chesapeake	Remote	U
Rte 407 (Indian River Rd) @ Sparrow Rd	City of Chesapeake	Remote	U
Rte 407 (Indian River Rd) @ MacDonald Rd	City of Chesapeake	Remote	U
Rte 407 (Indian River Rd) @ Leland Cir	City of VA Beach	Remote	С
Rte 407 (Indian River Rd) @ US 13 (S Military Hwy)	City of VA Beach	Remote	С
US 13 (S Military Hwy) @ Drift Tide Rd	City of VA Beach	Remote	С
US 13 (S Military Hwy) @ Brockman Ave	City of VA Beach	Remote	С
US 13 (S Military Hwy) @ Solace Apt Entrance	City of VA Beach	Remote	С
US 13 (S Military Hwy) @ Corporate Blvd	City of VA Beach	Remote	С

<sup>\*</sup> Control Type: Remote or On-Site



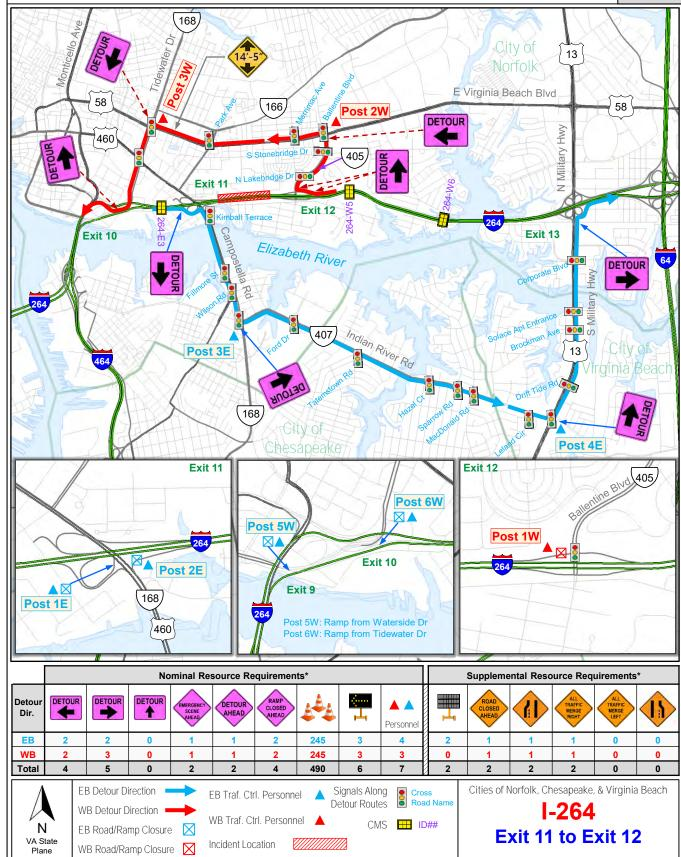






<sup>\*\*</sup> C = Coordinated; U = Uncoordinated; TBC = Time-Base Coordinated

Sheet 3 of 3









#### TRAFFIC CONTROL POSTS

Post 1E – Close ramp indicated on map and facilitate leftturn traffic from the I-264 EB off-ramp onto Rte 405 (Ballentine Blvd) NB

#### **DETOUR ROUTING INSTRUCTIONS**

- Take Exit 12 to Rte 405 (Ballentine Blvd) NB
- Continue along Rte 405 (Ballentine Blvd) for 0.6 mi.
- Turn RIGHT onto US 58 (E Virginia Beach Blvd) EB
- Continue along US 58 (E Virginia Beach Blvd) for 2.1
- Turn RIGHT onto US 13 (N Military Hwy) SB
- Continue along US 13 (N Military Hwy) for 0.9 mi.
- Take RIGHT exit for the I-264 EB access ramp

#### CHANGEABLE MESSAGE SIGNS\*\*\*\*

CMS 264-E4; I-264 EB prior to Exit 12 Page 1: ROAD | CLOSED | AHEAD

Page 2: DETOUR EXIT 12 | LEFT ON | BALLENTINE

CMS 264-E3, I-264 EB prior to Exit 11 Page 1: ROAD | CLOSED | AHEAD Page 2: FOLLOW | DETOUR

CMS; I-264 NB on Berkley Bridge, DTT North Portal Page 1: ACCIDENT | I-264 E CLOSED | AT EXIT 12

Page 2: DETOUR | AHEAD

PCMS; I-464 NB, 1.0 mi. prior to Exit 5 Page 1: I-264 E | CLOSED | AT EX 12

Page 2: USE | ALT | ROUTE

CMS 264-E2

Page 1: ACCIDENT | ROAD CLOSED | AT EXIT 12

Page 2: USE | ALTERNATE | ROUTE

#### **I-264 WESTBOUND**

### TRAFFIC CONTROL POSTS

Post 1W – Facilitate left-turn traffic from US 13 (N Military Hwy) NB onto US 58 (E Virginia Beach Blvd) WB

Post 2W - Facilitate left-turn traffic from E Virginia Beach Blvd WB onto Rte 405 (Ballentine Blvd) SB

Posts 3W-6W - Close ramp indicated on map

#### **DETOUR ROUTING INSTRUCTIONS**

- Take Exit 15 to the I-264 WB C/D lanes
- Continue along I-264 C/D lanes for 2.0 mi.
- Take Exit 13 to US 13 (N Military Hwy) NB
- Continue along US 13 (N Military Hwy) for 0.7 mi.
- Turn LEFT onto US 58 (E Virginia Beach Blvd) WB
- Continue along US 58 (E Virginia Beach Blvd) for 2.2
- Turn LEFT onto Rte 405 (Ballentine Blvd) SB
- Continue along Rte 405 (Ballentine Blvd) for 0.6 mi.
- Turn RIGHT onto the I-264 WB access ramp

#### CHANGEABLE MESSAGE SIGNS\*\*\*\*

PCMS I-264 WB 1.7 mi. prior to Exit 13B

Page 1: ROAD | CLOSED | AHEAD

Page 2: FOLLOW | DETOUR

CMS 264-W7 to 264-W9; I-264 WB prior to Exit 13

Page 1: ROAD | CLOSED | AT EXIT 13

Page 2: FOLLOW | DETOUR

CMS 264-W10 to 264-W18; I-264 WB

Page 1: ACCIDENT | ROAD CLOSED | AT EXIT 13

Page 2: USE | ALTERNATE | ROUTE

CMS 64-I15 to 64-I17, 64-O12, 64-O14 to 64-O16

Page 1: ACCIDENT | RAMP TO I-264 W | CLOSED

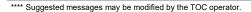
Page 2: USE | ALTERNATE | ROUTE

VDOT TOC - Hampton Roads	
Virginia State Police – Division 5	
City of Norfolk Emergency	
Communications	









Intersection	Operated By	Control Type*	Operation Type**
Rte 405 (Ballentine Blvd) @ I-264 WB on/off-ramp	City of Norfolk	Remote	С
Rte 405 (Ballentine Blvd) @ I-264 EB on/off-ramp	City of Norfolk	Remote	С
Rte 405 (Ballentine Blvd) @ N Lakebridge Dr	City of Norfolk	Remote	С
Rte 405 (Ballentine Blvd) @ S Stonebridge Dr	City of Norfolk	Remote	С
Rte 405 (Ballentine Blvd) @ US 58 (E Virginia Beach Blvd)	City of Norfolk	Remote	С
US 58 (E Virginia Beach Blvd) @ Ingleside Rd	City of Norfolk	Remote	С
US 58 (E Virginia Beach Blvd) @ Kingwood Ave	City of Norfolk	Remote	С
US 58 (E Virginia Beach Blvd) @ Azalea Garden Rd	City of Norfolk	Remote	С
US 58 (E Virginia Beach Blvd) @ Jett St	City of Norfolk	Remote	С
US 58 (E Virginia Beach Blvd) @ Stanart St	City of Norfolk	Remote	С
US 58 (E Virginia Beach Blvd) @ Round Bay Rd	City of Norfolk	Remote	С
US 58 (E Virginia Beach Blvd) @ US 13 (N Military Hwy)	City of Norfolk	Remote	С
US 13 (N Military Hwy) @ Military Cir	City of Norfolk	Remote	С
US 13 (N Military Hwy) @ Poplar Hall Dr	City of Norfolk	Remote	С
US 13 (N Military Hwy) @ Hoggard Rd	City of Norfolk	Remote	С

<sup>\*</sup> Control Type: Remote or On-Site

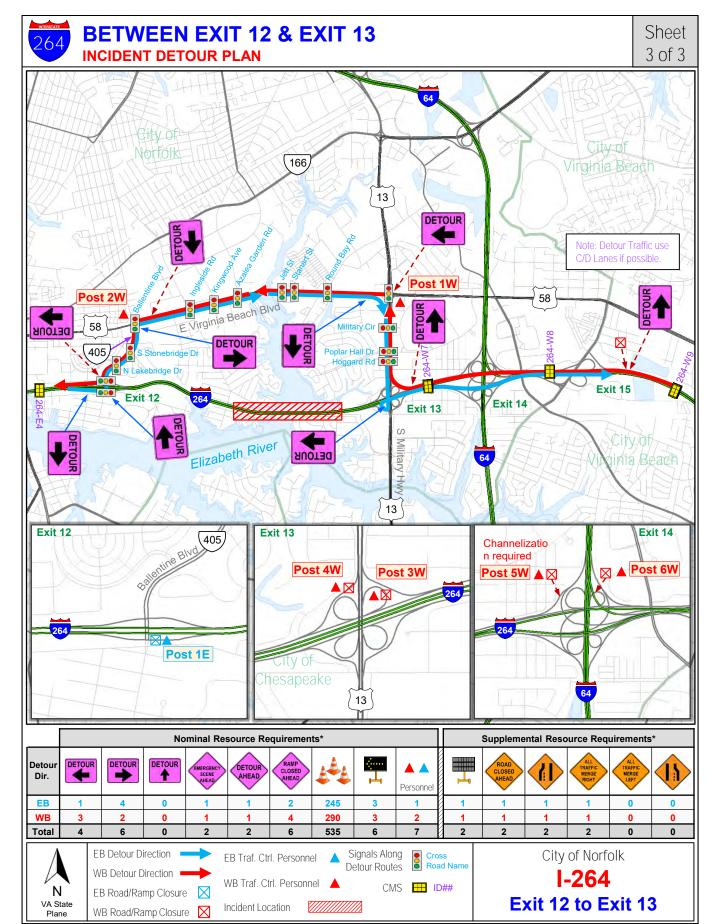








<sup>\*\*</sup> C = Coordinated; U = Uncoordinated; TBC = Time-Base Coordinated









### TRAFFIC CONTROL POSTS

Post 1E – Close ramp indicated on map

Post 2E - Close ramp indicated on map

Post 3E – Facilitate left-turn traffic from US 13 (S Military Hwy) SB onto Rte 407 (Indian River Rd) EB

#### DETOUR ROUTING INSTRUCTIONS (To I-264 EB)\*\*\*

- Take Exit 13 towards US 13 (Military Hwy)
- Continue along I-264 C/D lanes for 0.3 mi.
- Take RIGHT exit for US 13 (N Military Hwy) NB
- Continue along US 13 (N Military Hwy) for 2.1 mi.
- Take RIGHT exit for US 13 (Northampton Blvd) EB
- Continue along US 13 (Northampton Blvd) for 0.4 mi.
- Take RIGHT exit for I-64 IL
- Continue along I-64 for 1.5 mi.
- Take RIGHT exit for the I-264 EB/WB access ramp
- Continue along the I-264 EB/WB access ramp for 0.2 mi.
- Take LEFT exit for the I-264 EB access ramp

### DETOUR ROUTING INSTRUCTIONS (To I-64 OL)\*\*\*

- Take Exit 13 towards US 13 (Military Hwy)
- Continue along I-264 C/D lanes for 0.3 mi.
- Take RIGHT exit for US 13 (N Military Hwy) NB
- Continue along US 13 (N Military Hwy) for 2.8 mi.
- Take RIGHT exit for the I-64 OL access ramp

#### DETOUR ROUTING INSTRUCTIONS (To I-64 IL)\*\*\*

- Take Exit 13 towards US 13 (Military Hwy)
- Continue along I-264 C/D lanes for 0.2 mi.
- Take RIGHT exit for US 13 (S Military Hwy) SB
- Continue along US 13 (S Military Hwy) for 1.7 mi.
- Turn LEFT onto Rte 407 (Indian River Rd) EB
- Continue along Rte 407 (Indian River Rd) for 1.1 mi.
- Take RIGHT exit for the I-64 IL access ramp

#### \*\*\*DETOURS OCCUR SIMULTANEOUSLY

#### CHANGEABLE MESSAGE SIGNS\*\*\*\*

CMS 264-E7; I-264 EB prior to Exit 13

Page 1: TO I-264 E | AND I-64 W | USE EXIT 13B

Page 2: TO I-64 E | USE | EXIT 13A CMS 264-E6; I-264 EB prior to Exit 13

Page 1: ACCIDENT | ROAD CLOSED | AT EXIT 13

Page 2: FOLLOW | DETOUR

#### **I-264 WESTBOUND**

### TRAFFIC CONTROL POSTS

Post 1W – Close ramp indicated on map

Post 2W – Close ramp indicated on map

Post 3W – Facilitate left-turn traffic from the I-64 OL off-ramp onto US 13 (Northampton Blvd) WB

Post 4W – Facilitate left-turn traffic from US 13 (Northampton Blvd) WB onto US 13 (N Military Hwy) SB

#### DETOUR ROUTING INSTRUCTIONS (To I-264 WB)\*\*\*

- Take Exit 15 to I-64 OL towards Richmond
- Continue along I-264 C/D lanes for 1.3 mi.
- Take Exit 14 to I-64 OL
- Continue along I-64 for 1.6 mi.
- Take RIGHT exit for the US 13 (Northampton Blvd) EB/SB access ramp
- Continue along the US 13 (Northampton Blvd) EB/SB access ramp for 0.1 mi.
- Take LEFT exit for US 13 (Northampton Blvd) WB
- Continue along US 13 (Northampton Blvd) for 0.8 mi.
- Turn LEFT on to US 13 (N Military Hwy) SB
- Continue along US 13 (N Military Hwy) for 2.0 mi.
- Take RIGHT exit for the I-264 WB access ramp

### DETOUR ROUTING INSTRUCTIONS (From I-64 IL)\*\*\*

- Take Exit 281 to Rte 165 (N Military Hwy) SB
- Continue along Rte 165 (N Military Hwy) for 0.4 mi
- Rte 165 (N Military Hwy) becomes US 13 (N Military Hwy); continue along US 13 (N Military Hwy) SB for 2.0 mi.
- Take RIGHT exit for the I-264 WB access ramp

#### DETOUR ROUTING INSTRUCTIONS (From I-64 OL)\*\*\*

- Take Exit 286 to Rte 407 (Indian River Rd) WB
- Continue along Rte 407 (Indian River Rd) for 1.3 mi.
- Turn RIGHT onto US 13 (S Military Hwy) NB
- Continue along US 13 (S Military Hwy) for 1.9 mi.
- Take RIGHT exit for the I-264 WB access ramp

#### \*\*\*DETOURS OCCUR SIMULTANEOUSLY

### CHANGEABLE MESSAGE SIGNS\*\*\*\*

PCMS I-264 WB, 1.0 mi. prior to Exit 14B

Page 1: ROAD | CLOSED | AT EX14B

Page 2: FOLLOW | DETOUR


CMS 264-W9, 264-W10; I-264 WB prior to Exit 15

Page 1: ROAD | CLOSED | AHEAD Page 2: FOLLOW | DETOUR











### CHANGEABLE MESSAGE SIGNS\*\*\*\*

CMS 264-E5

Page 1: ACCIDENT | ROAD CLOSED | AT EXIT 13

Page 2: DETOUR | AHEAD

CMS 264-E3, 264-E4

Page 1: ACCIDENT | ROAD CLOSED | AT EXIT 13

Page 2: USE | ALTERNATE | ROUTE

CMS 64-I15, 64-O14 to 64-O16

Page 1: ACCIDENT | RAMP TO I-264 W | CLOSED

CMS 64-I16, 64-I17

Page 1: ACCIDENT | I-264 W CLOSED | AT EXIT 284

Page 2: DETOUR | USE | EXIT 281B

#### **I-264 WESTBOUND**

**CHANGEABLE MESSAGE SIGNS\*\*\*\*** 

CMS 264-W12, 264-W13, 264-W15, 264-W16, 264-W18

Page 1: ACCIDENT | ROAD CLOSED | AT EXIT 14

Page 2: USE | ALTERNATE | ROUTE

CMS 64-O14 to 64-O16

Page 1: ACCIDENT | RAMP TO I-264 W | CLOSED

CMS 64-O8, 64-O10

Page 1: ACCIDENT | I-264 E CLOSED | AT EXIT 284

Page 2: DETOUR | USE | EXIT 286A

CMS 64-O17, CMS 64-O18

Page 1: TO I-264 WEST | USE EXIT 282 | TO US 13

SOUTH

Page 2: FOLLOW | DETOUR

#### **COORDINATING AGENCIES**

VDOT TOC - Hampton Roads	Virginia State Police – Division 5	
City of Norfolk Emergency Comms	City of VA Beach Emergency Comms	

Intersection	Operated By	Control Type*	Operation Type**
US 13 (N Military Hwy) @ Hoggard Rd	City of Norfolk	Remote	С
US 13 (N Military Hwy) @ Poplar Hall Dr	City of Norfolk	Remote	С
US 13 (N Military Hwy) @ Military Cir	City of Norfolk	Remote	С
US 13 (N Military Hwy) @ US 58 (E Virginia Beach Blvd)	City of Norfolk	Remote	С
US 13 (N Military Hwy) @ Janaf Ctr	City of Norfolk	Remote	С
US 13 (N Military Hwy) @ Raby Rd	City of Norfolk	Remote	С
US 13 (N Military Hwy) @ Lowery Rd	City of Norfolk	Remote	С
US 13 (N Military Hwy) @ Shopping Center Entrance	City of Norfolk	Remote	С
US 13 (N Military Hwy) @ Lake Herbert Dr	City of Norfolk	Remote	С
US 13 (N Military Hwy) @ Rte 166 (E Princess Anne Rd)	City of Norfolk	Remote	С
US 13 (N Military Hwy) @ Elizabeth Ave	City of Norfolk	Remote	С
US 13 (Northampton Blvd) @ Rte 165 (Kempsville Rd)	City of Norfolk	Remote	С
US 13 (Northampton Blvd) @ I-64 IL access ramp	City of Norfolk	Remote	С
US 13 (Northampton Blvd) @ I-64 OL off-ramp	City of Norfolk	Remote	С
US 13 (S Military Hwy) @ Corporate Blvd	City of Norfolk	Remote	С
US 13 (S Military Hwy) @ Solace Apt Entrance	City of VA Beach	Remote	С
US 13 (S Military Hwy) @ Brockman Ave	City of VA Beach	Remote	С
US 13 (S Military Hwy) @ Drift Tide Dr	City of VA Beach	Remote	С
US 13 (S Military Hwy) @ Rte 407 (Indian River Rd)	City of VA Beach	Remote	С
Rte 407 (Indian River Rd) @ Sunnyside Dr	City of VA Beach	Remote	С
Rte 407 (Indian River Rd) @ Rte 409 (Providence Rd)	City of VA Beach	Remote	С
Rte 407 (Indian River Rd) @ Level Green Blvd	City of VA Beach	Remote	С
Rte 407 (Indian River Rd) @ Reon Dr	City of VA Beach	Remote	С

<sup>\*</sup> Control Type: Remote or On-Site

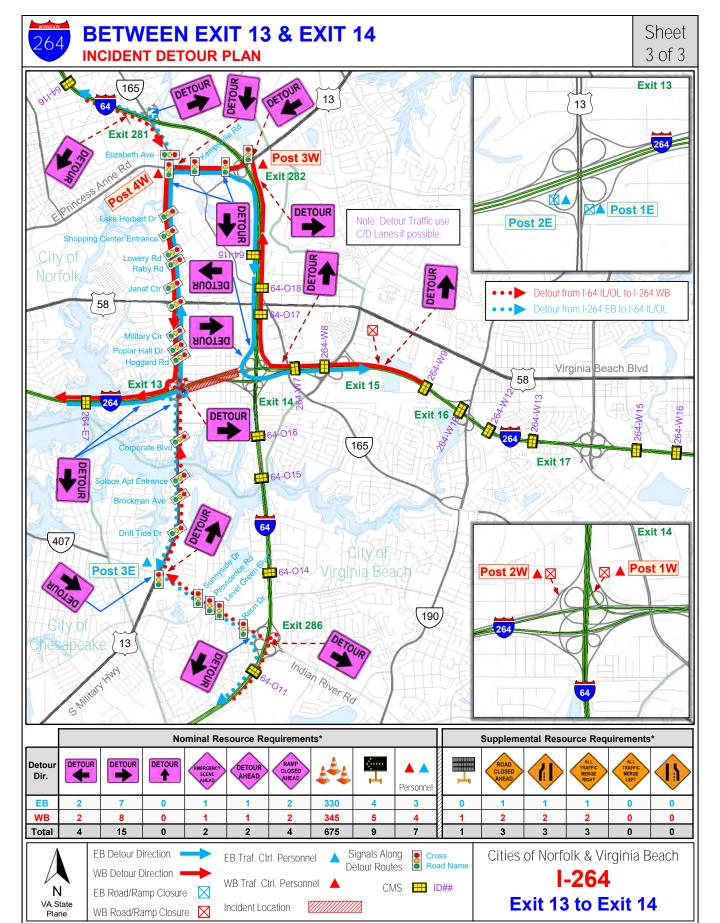
<sup>\*\*</sup> C = Coordinated; U = Uncoordinated; TBC = Time-Base Coordinated

















### TRAFFIC CONTROL POSTS

Post 1E – Close ramp indicated on map

Post 2E - Close ramp indicated on map

Post 3E – Close ramp indicated on map

Post 4E – Facilitate left-turn traffic from US 13 (N Military Hwy) SB onto US 58 (E Virginia Beach Blvd) EB

# DETOUR ROUTING INSTRUCTIONS (To I-264 EB)\*\*\*

- Take Exit 13 towards US 13 (Military Hwy)
- Continue along I-264 C/D lanes for 0.3 mi.
- Take RIGHT exit for US 13 (N Military Hwy) NB
- Continue along US 13 (N Military Hwy) for 0.7 mi.
- Take RIGHT exit for the US 13 (N Military Hwy) NB underpass
- Continue along the US 13 (N Military Hwy) NB underpass for 0.1 mi.
- Take RIGHT exit for US 58 (E Virginia Beach Blvd)
   FB
- Continue along US 58 (E Virginia Beach Blvd) for 1.7 mi.
- Turn RIGHT onto Rte 403 (Newton Rd) SB
- Continue along Rte 403 (Newton Rd) for 0.7 mi.
- Take RIGHT exit for the I-264 EB access ramp

#### DETOUR ROUTING INSTRUCTIONS (From I-64 OL)\*\*\*

- Take Exit 286 to Rte 407 (Indian River Rd) WB
- Continue along Rte 407 (Indian River Rd) for 1.3 mi.
- Turn RIGHT onto US 13 (S Military Hwy) NB
- Continue along US 13 (S Military Hwy) for 2.5 mi.
- Take RIGHT exit for the US 13 (N Military Hwy) NB underpass
- Continue along the US 13 (N Military Hwy) NB underpass for 0.1 mi.
- Take RIGHT exit for US 58 (E Virginia Beach Blvd)
   EB
- Continue along US 58 (E Virginia Beach Blvd) for 1.7 mi.
- Turn RIGHT onto Rte 403 (Newton Rd) SB
- Continue along Rte 403 (Newton Rd) for 0.7 mi.
- Take RIGHT exit for the I-264 EB access ramp

\*\*\*DETOURS OCCUR SIMULTANEOUSLY

#### **I-264 WESTBOUND**

### TRAFFIC CONTROL POSTS

Post 1W – Close ramp indicated on map

Post 2W – Close ramp indicated on map

Post 3W – Facilitate left-turn traffic from Rte 403 (Newton Rd) NB onto US 58 (E Virginia Beach Blvd) WB

Post 4W – Facilitate left-turn traffic from US 58 (E Virginia Beach Blvd) WB onto US 13 (N Military Hwy) SB

Post 5W – Facilitate left-turn traffic from US 13 (S Military Hwy) SB onto Rte 407 (Indian River Rd) EB

### DETOUR ROUTING INSTRUCTIONS (To I-264 WB)\*\*\*

- Take Exit 15 to I-64 OL towards Newton Rd
- Continue along I-264 C/D lanes for 0.3 mi.
- Take RIGHT exit for Rte 403 (Newton Rd) NB
- Continue along Rte 403 (Newton Rd) for 0.4 mi.
- Turn LEFT onto US 58 (E Virginia Beach Blvd) WB
- Continue along US 58 (E Virginia Beach Blvd) for 1.8 mi.
- Turn LEFT onto US 13 (N Military Hwy) SB
- Continue along US 13 (N Military Hwy) for 0.7 mi.
- Take RIGHT exit for the I-264 WB access ramp

#### DETOUR ROUTING INSTRUCTIONS (To I-64 IL)\*\*\*

- Take Exit 15 to I-64 OL towards Newton Rd
- Continue along I-264 C/D lanes for 0.3 mi.
- Take RIGHT exit for Rte 403 (Newton Rd) NB
- Continue along Rte 403 (Newton Rd) for 0.4 mi.
- Turn LEFT onto US 58 (E Virginia Beach Blvd) WB
- Continue along US 58 (E Virginia Beach Blvd) for 1.8 mi.
- Turn LEFT onto US 13 ( N Military Hwy) SB
- Continue along US 13 (N Military Hwy) for 2.7 mi.
- Turn LEFT onto Rte 407 (Indian River Rd) EB
- Continue along Rte 407 (Indian River Rd) for 1.1 mi.
- · Take RIGHT exit for the I-64 IL access ramp

\*\*\*DETOURS OCCUR SIMULTANEOUSLY









#### DETOUR ROUTING INSTRUCTIONS (From I-64 IL)\*\*\*

- Take Exit 281 to Rte 165 (N Military Hwy) SB
- Continue along Rte 165 (N Military Hwy) for 0.4 mi
- Rte 165 (N Military Hwy) becomes US 13 (N Military Hwy); continue along US 13 (N Military Hwy) SB for 1.1 mi.
- Take RIGHT exit for the US 13 (N Military Hwy) SB underpass
- Continue along the US 13 (N Military Hwy) underpass for 0.2 mi.
- Turn LEFT onto US 58 (E Virginia Beach Blvd) EB
- Continue along US 58 (E Virginia Beach Blvd) for 1.8 mi.
- Turn RIGHT onto Rte 403 (Newton Rd) SB
- Continue along Rte 403 (Newton Rd) for 0.7 mi.
- Take RIGHT exit for the I-264 EB access ramp

#### \*\*\*DETOURS OCCUR SIMULTANEOUSLY

#### CHANGEABLE MESSAGE SIGNS\*\*\*\*

CMS 264-E7; I-264 EB prior to Exit 13 Page 1: ROAD | CLOSED | AHEAD Page 2: ALL TRAFFIC | MUST EXIT

CMS 264-E5, 264-E6

Page 1: ACCIDENT | ROAD CLOSED | AT EXIT 13

Page 2: DETOUR | AHEAD

CMS 264-E3, 264-E4

Page 1: ACCIDENT | ROAD CLOSED | AT EXIT 13

Page 2: USE | ALTERNATE | ROUTE

CMS 64-O11

Page 1: TO I-264 EAST | USE EXIT 286A | TO US 13 N

CMS 64-O8, 64-O10

Page 1: ACCIDENT | I-264 E CLOSED | AT EXIT 284

Page 2: DETOUR | USE | EXIT 286A

CMS 64-O12, 64-O14, 64-O15, 64-O16, 64-I15

Page 1: ACCIDENT | RAMP TO I-264 E | CLOSED

CMS 64-I16, 64-I17

Page 1: ACCIDENT | I-264 E CLOSED | AT EXIT 284

Page 2: DETOUR | USE | EXIT 281B

#### **I-264 WESTBOUND**

#### DETOUR ROUTING INSTRUCTIONS (To I-64 OL)\*\*\*

- Take Exit 15 to I-64 OL towards Newton Rd
- Continue along I-264 C/D lanes for 0.3 mi.
- Take RIGHT exit for Rte 403 (Newton Rd) NB
- Continue along Rte 403 (Newton Rd) for 0.4 mi.
- Turn LEFT onto US 58 (E Virginia Beach Blvd) WB
- Continue along US 58 (E Virginia Beach Blvd) for 1.8 mi.
- Turn RIGHT onto US 13 (N Military Hwy) NB
- Continue along US 13 (N Military Hwy) for 1.3 mi.
- US 13 (N Military Hwy) becomes Rte 165 (N Military Hwy); continue along Rte 165 (N Military Hwy) NB for 0.6 mi.
- Take RIGHT exit for the I-64 OL access ramp

#### \*\*\*DETOURS OCCUR SIMULTANEOUSLY

#### CHANGEABLE MESSAGE SIGNS\*\*\*\*

CMS 264-W9, 264-W10; I-264 WB prior to Exit 15

Page 1: ROAD | CLOSED | AHEAD Page 2: FOLLOW | DETOUR

CMS 264-W12, 264-W13, 264-W15, 264-W16, 264-W18

Page 1: ACCIDENT | ROAD CLOSED | AT EXIT 15

Page 2: USE | ALTERNATE | ROUTE

CMS 64-O12, 64-O14, 64-O15, 64-O16, 64-I15, 64-I15 Page 1: ACCIDENT | RAMP TO I-264 E | CLOSED

VDOT TOC - Hampton Roads	Virginia State Police – Division 5	
City of Norfolk Emergency Comms	City of VA Beach Emergency Comms	









Intersection	Operated By	Control Type*	Operation Type**
US 13 (N Military Hwy) @ Hoggard Rd	City of Norfolk	Remote	С
US 13 (N Military Hwy) @ Poplar Hall Dr	City of Norfolk	Remote	С
US 13 (N Military Hwy) @ Military Cir	City of Norfolk	Remote	С
US 13 (N Military Hwy) @ US 58 (E Virginia Beach Blvd)	City of Norfolk	Remote	С
US 58 (E Virginia Beach Blvd) @ Shopping Center Entrance	City of Norfolk	Remote	С
US 58 (E Virginia Beach Blvd) @ Glenrock Rd	City of Norfolk	Remote	С
US 58 (E Virginia Beach Blvd) @ Burling Ave	City of Norfolk	Remote	С
US 58 (E Virginia Beach Blvd) @ Rte 165 (Kempsville Rd)	City of Norfolk	Remote	С
US 58 (E Virginia Beach Blvd) @ George St	City of Norfolk	Remote	С
US 58 (E Virginia Beach Blvd) @ Rte 403 (Newtown Rd)	City of Norfolk	Remote	С
Rte 403 (Newtown Rd) @ Cleveland St	City of Norfolk	Remote	С
US 13 (N Military Hwy) @ Janaf Ctr	City of Norfolk	Remote	С
US 13 (N Military Hwy) @ Raby Rd	City of Norfolk	Remote	С
US 13 (N Military Hwy) @ Lowery Rd	City of Norfolk	Remote	С
US 13 (N Military Hwy) @ Shopping Center Entrance	City of Norfolk	Remote	С
US 13 (N Military Hwy) @ Lake Herbert Dr	City of Norfolk	Remote	С
US 13 (N Military Hwy) @ Rte 166 (E Princess Anne Rd)	City of Norfolk	Remote	С
US 13 (N Military Hwy) @ Elizabeth Ave	City of Norfolk	Remote	С
US 13 (S Military Hwy) @ Corporate Blvd	City of Norfolk	Remote	С
US 13 (S Military Hwy) @ Solace Apt Entrance	City of VA Beach	Remote	С
US 13 (S Military Hwy) @ Brockman Ave	City of VA Beach	Remote	С
US 13 (S Military Hwy) @ Drift Tide Dr	City of VA Beach	Remote	С
US 13 (S Military Hwy) @ Rte 407 (Indian River Rd)	City of VA Beach	Remote	С
Rte 407 (Indian River Rd) @ Sunnyside Dr	City of VA Beach	Remote	С
Rte 407 (Indian River Rd) @ Rte 409 (Providence Rd)	City of VA Beach	Remote	С
Rte 407 (Indian River Rd) @ Level Green Blvd	City of VA Beach	Remote	С
Rte 407 (Indian River Rd) @ Reon Dr	City of VA Beach	Remote	С

<sup>\*</sup> Control Type: Remote or On-Site







<sup>\*\*</sup> C = Coordinated; U = Uncoordinated; TBC = Time-Base Coordinated

CMS

**Ⅲ** ID##



Ν

VA State

Plane

EB Road/Ramp Closure

WB Road/Ramp Closure

WB Traf. Ctrl. Personnel

Incident Location



Exit 14 to Exit 15



### I-664 SOUTHBOUND

#### **I-664 NORTHBOUND**

#### TRAFFIC CONTROL POSTS

### Post 1S – Close ramp indicated on map

Post 2S - Close ramp indicated on map

Post 3S - Close ramp indicated on map

Post 4S - Close ramp indicated on map

Post 5S - Close ramp indicated on map

#### **DETOUR ROUTING INSTRUCTIONS**

- All I-664 SB traffic prior to MMMBT will be diverted to HRBT
- Motorists whose destination is before Exit 7 will be allowed to continue to their destination

#### CHANGEABLE MESSAGE SIGNS\*\*\*\*

CMS 664-05

Page 1: ROAD | CLOSED | AHEAD Page 2: ALL TRAFFIC | MUST EXIT

CMS 664-06

Page 1: ROAD | CLOSED | AT EXIT 5
Page 2: LOCAL | TRAFFIC | ONLY

CMS 664-07

Page 1: ACCIDENT | I-664 MMMBT | CLOSED

Page 2: LOCAL | TRAFFIC | ONLY CMS 64-E1, 64-E2, 64-E5, 64-E6

Page 1: ACCIDENT | I-664 MMMBT | CLOSED Page 2: ALTERNATE | ROUTE | I-64 HRBT

CMS 64-O25, 64-O26, LSAL-N1, LSAL-S1, ARM-N1, MAG-S1, HRCP-W1, HUNT-S2, HUNT-S1, 23rd-N1, 34th-RP,

R17-S4

Page 1: ACCIDENT | I-664 MMMBT | CLOSED

Page 2: USE | ALTERNATE | ROUTE

### TRAFFIC CONTROL POSTS

Post 1N – Close ramp indicated on map

Post 2N – Close ramp indicated on map

Post 3N - Close ramp indicated on map

Post 4N - Close ramp indicated on map

#### **DETOUR ROUTING INSTRUCTIONS**

- All I-664 NB traffic on the south side of MMMBT will be diverted to HRBT
- Motorists whose destination is before Exit 8 will be allowed to continue to their destination

#### CHANGEABLE MESSAGE SIGNS\*\*\*\*

CMS 664-I4; I-664 NB at MM 12.9

Page 1: ACCIDENT | I-664 MMMBT | CLOSED

Page 2: LOCAL | TRAFFIC | ONLY

CMS 664-I3, 664-I2, 664-I1

Page 1: ACCIDENT | I-664 MMMBT | CLOSED

Page 2: USE | ALTERNATE | ROUTE

CMS 164-W1, 164-W2, 164-W3, R58-E1, AIRLN-W1, 264-

W1, 264-W1A, 264-W2, 64-I1, 64-I2, 168BY-N1
Page 1: ACCIDENT | I-664 MMMBT | CLOSED
Page 2: ALTERNATE | ROUTE | I-64 HRBT


VDOT TOO III I D	City of Newport News Communications	0.7 10 10 11 100
VDOT TOC - Hampton Roads	Division (PD)	City of Suffolk ECC
Virginia State Delice Division F	City of Norfolk Emergency	City of Hampton Communications
Virginia State Police – Division 5	Communications	Center
Portsmouth ECC		







Sheet 2 of 2









#### TRAFFIC CONTROL POSTS

Post 1S – Facilitate merging traffic from I-295 off-ramp onto the left-turn lane of US 460 (County Dr) WB

Post 2S & 3S – Facilitate left-turn traffic from US 460 (County Dr) WB onto US 460 (Wagner Rd) WB

Post 4S – Facilitate left-turn traffic from US 460 (Wagner Rd) WB onto US 301 (S Crater Rd) SB

Post 5S – Facilitate left-turn traffic from Rte 629 (Rives Rd) WB onto US 301 (S Crater Rd) SB

Post 6S - Close ramp indicated on map

#### DETOUR ROUTING INSTRUCTIONS (From I-95 SB)\*\*\*

- Take Exit 47 to Rte 629 (Rives Rd) SB
- Continue along Rte 629 (Rives Rd) for 0.5 mi.
- Turn LEFT onto US 301 (S Crater Rd) SB
- Continue along US 301 (S Crater Rd) for 2.4 mi.
- Turn RIGHT onto the I-95 SB access ramp

### DETOUR ROUTING INSTRUCTIONS (I-295 SB to I-95 SB)\*\*\*

- Take Exit 3 to US 460 (County Dr) WB
- Continue along US 460 (County Dr) for 0.2 mi.
- Turn LEFT onto US 460 (Wagner Rd) WB
- Continue along US 460 (Wagner Rd) for 2.3 mi.
- Turn LEFT onto US 301 (S Crater Dr) SB
- Continue along US 301 (S Crater Dr) for 3.5 mi.
- Take RIGHT exit for the I-95 SB access ramp

#### \*\*\*DETOURS OCCUR SIMULTANEOUSLY

#### CHANGEABLE MESSAGE SIGNS\*\*\*\*

PCMS; I-95 SB, 0.5 mi. prior to Exit 47 Page 1: ROAD | CLOSED | AHEAD Page 2: FOLLOW | DETOUR

PCMS; I-95 SB, 0.5 mi. prior to Exit 50
Page 1: ACCIDENT | ROAD | CLOSED

Page 2: USE | ALT | ROUTE

PCMS; I-295 SB 1.0 mi. prior to Exit 3
Page 1: ROAD | CLOSED | AHEAD
Page 2: DETOUR | AT EX 3 | US 460 W

PCMS; I-295 SB 5.0 mi. prior to Exit 3
Page 1: ACCIDENT | ROAD | CLOSED

Page 2: DETOUR | AHEAD

#### **I-95 NORTHBOUND**

### TRAFFIC CONTROL POSTS

Post 1N – Facilitate left-turn traffic from the I-95 NB off-ramp onto US 301 (S Crater Rd) NB

Post 2N – Close ramp indicated on map

Post 3N – Facilitate left-turn traffic from Rte 629 (Rives Rd) NB onto the I-95 NB access ramp

#### DETOUR ROUTING INSTRUCTIONS (From I-95 NB)\*\*\*

- Take Exit 45 to US 301 (S Crater Rd) NB
- Continue along US 301 (S Crater Rd) for 2.5 mi.
- Turn RIGHT onto Rte 629 (Rives Rd) NB
- Continue along Rte 629 (Rives Rd) for 0.6 mi.
- Turn LEFT onto the I-95 NB access ramp

### DETOUR ROUTING INSTRUCTIONS (I-95 NB to I-295 NB)\*\*\*

- Take Exit 45 to US 301 (S Crater Rd) NB
- Continue along US 301 (S Crater Rd) for 2.5 mi.
- Turn RIGHT onto Rte 629 (Rives Rd) EB
- Continue along Rte 629 (Rives Rd) for 0.5 mi.
- Take RIGHT exit for the I-95 SB access ramp
- Continue along I-95 SB for 0.3 mi.
- Take LEFT exit for the I-295 NB access ramp

#### \*\*\*DETOURS OCCUR SIMULTANEOUSLY

#### CHANGEABLE MESSAGE SIGNS\*\*\*\*

PCMS; I-95 NB, 1.0 mi. prior to Exit 45 Page 1: ROAD | CLOSED | AHEAD Page 2: FOLLOW | DETOUR

CMS I-95 NB MM 41.9

Page 1: ACCIDENT | ROAD CLOSED | AT EXIT 45

Page 2: USE | ALTERNATE | ROUTE

PCMS-NB; Rte 629 EB, 0.25 mi. prior to Exit 47

Page 1: TO 295 N | FOLLOW | I-95 S

VDOT TOC – Richmond	Petersburg Communications Center	
Virginia State Police – Division 1		
Prince George County ECC		









Intersection	Operated By	Control Type*	Operation Type**
US 301 (S Crater Rd) @ Rte 629 (Rives Rd)	City of Petersburg		
US 301 (S Crater Rd) @ Walmart Entrance	City of Petersburg		
US 301 (S Crater Rd) @ Medical Park Blvd	City of Petersburg		
US 301 (S Crater Rd) @ Crater Cir	City of Petersburg		
US 301 (S Crater Rd) @ US 460 (Wagner Rd)	City of Petersburg		
US 460 (Wagner Rd) @ Medical Park Blvd	City of Petersburg		
US 460 (Wagner Rd) @ N Normandy Dr	City of Petersburg		
US 460 (Wagner Rd) @ US 460 BUS (County Dr)	City of Petersburg		

<sup>\*</sup> Control Type: Remote or On-Site









<sup>\*\*</sup> C = Coordinated; U = Uncoordinated; TBC = Time-Base Coordinated

CMS

**Ⅲ** ID##



Exit 46 to Exit 46





NB Traf. Ctrl. Personnel

Incident Location

SB Road/Ramp Closure

NB Road/Ramp Closure

Ν

VA State

Plane

Sheet 1 of 3

#### **I-95 SOUTHBOUND**

#### TRAFFIC CONTROL POSTS

Post 1S – Close ramp indicated on map

Post 2S – Facilitate left-turn traffic from US 460 (Wagner Rd) WB onto US 301 (S Crater Rd) SB

Post 3S & 4S – Facilitate left-turn traffic from US 460 (County Dr) WB onto US 460 (Wagner Rd) WB

Post 5S – Facilitate merging traffic from I-295 off-ramp onto the left-turn lane of US 460 (County Dr) WB

Post 6S, 7S, 8S, & 9S - Close ramp indicated on map

#### DETOUR ROUTING INSTRUCTIONS (From I-95 SB)\*\*\*

- Take Exit 48 to US 460 (Wagner Rd) WB
- Continue along US 460 (Wagner Rd) for 0.4 mi.
- Turn LEFT onto US 301 (S Crater Rd) SB
- Continue along US 301 (S Crater Rd) for 3.5 mi.
- Take RIGHT exit for the I-95 SB access ramp

#### DETOUR ROUTING INSTRUCTIONS (I-295 SB to I-95 NB)\*\*

- Take Exit 3 to US 460 (County Dr) WB
- Continue along US 460 (County Dr) for 0.2 mi.
- Turn LEFT onto US 460 (Wagner Rd) WB
- Continue along US 460 (Wagner Rd) for 1.3 mi
- Take RIGHT exit for the I-95 NB access ramp

#### DETOUR ROUTING INSTRUCTIONS (I-295 SB to I-95 SB)\*\*\*

- Take Exit 3 to US 460 (County Dr) WB
- Continue along US 460 (County Dr) for 0.2 mi.
- Turn LEFT onto US 460 (Wagner Rd) WB
- Continue along US 460 (Wagner Rd) for 2.3 mi.
- Turn LEFT onto US 301 (S Crater Rd) SB
- Continue along US 301 (S Crater Rd) for 3.5 mi.
- Take RIGHT exit for the I-95 SB access ramp

#### \*\*\*DETOURS OCCUR SIMULTANEOUSLY

#### CHANGEABLE MESSAGE SIGNS\*\*\*\*

PCMS; I-95 SB, 1.0 mi. prior to Exit 48

Page 1: ROAD | CLOSED | AHEAD

Page 2: FOLLOW | DETOUR

PCMS; I-95 SB, 1.0 mi. prior to Exit 52 Page 1: ACCIDENT | ROAD | CLOSED

Page 2: USE | ALT | ROUTE

PCMS; I-295 SB 1.0 mi. prior to Exit 3 Page 1: ROAD | CLOSED | AHEAD

Page 2: DETOUR | AT EX 3 | US 460 W

PCMS; I-295 SB 5.0 mi. prior to Exit 3
Page 1: ACCIDENT | ROAD | CLOSED

Page 2: DETOUR | AHEAD

PCMS-SB; US 460 WB, 0.25 mi. prior to Exit 48 Page 1: TO I-295 | STRAIGHT | ON US460

#### **I-95 NORTHBOUND**

Post 1N – Close ramp indicated on map

TRAFFIC CONTROL POSTS

Post 2N – Facilitate left-turn traffic from the I-95 SB off-ramp onto US 301 (S Crater Rd) NB

#### DETOUR ROUTING INSTRUCTIONS (From I-95 NB)\*\*\*

- Take Exit 45 to US 301 (S Crater Rd) NB
- Continue along US 301 (S Crater Rd) for 3.6 mi.
- Turn RIGHT onto US 460 (Wagner Rd) EB
- Continue along US 460 (Wagner Rd) for 0.8 mi.
- Take RIGHT exit for the I-95 NB access ramp

#### DETOUR ROUTING INSTRUCTIONS (I-95 NB to I-295 NB)\*\*\*

- Take Exit 45 to US 301 (S Crater Rd) NB
- Continue along US 301 (S Crater Rd) for 3.6 mi.
- Turn RIGHT onto US 460 (Wagner Rd) EB
- Continue along US 460 (Wagner Rd) for 2.3 mi.
- Turn RIGHT onto US 460 (County Dr) EB
- Continue along US 460 (County Dr) for 0.7 mi.
- Take RIGHT exit for the I-295 NB access ramp

#### \*\*\*DETOURS OCCUR SIMULTANEOUSLY

#### CHANGEABLE MESSAGE SIGNS\*\*\*\*

CMS I-95 NB MM 41.9

Page 1: ROAD | CLOSED | AHEAD

Page 2: FOLLOW | DETOUR

PCMS; I-95 NB, 1.0 mi. prior to Exit 41

Page 1: ACCIDENT | ROAD | CLOSED

Page 2: USE | ALT | ROUTE

PCMS-NB; US 460 EB, 0.25 mi. prior to Exit 48

Page 1: TO I-295 | STRAIGHT | ON US460









Sheet 2 of 3

### **COORDINATING AGENCIES**

VDOT TOC – Richmond	Petersburg Communications Center	
Virginia State Police – Division 1		
Prince George County ECC		

Intersection	Operated By	Control Type*	Operation Type**
US 301 (S Crater Rd) @ Rte 629 (Rives Rd)	City of Petersburg		
US 301 (S Crater Rd) @ Walmart Entrance	City of Petersburg		
US 301 (S Crater Rd) @ Medical Park Blvd	City of Petersburg		
US 301 (S Crater Rd) @ Crater Cir	City of Petersburg		
US 301 (S Crater Rd) @ US 460 (Wagner Rd)	City of Petersburg		
US 460 (Wagner Rd) @ Medical Park Blvd	City of Petersburg		
US 460 (Wagner Rd) @ Normandy Dr	City of Petersburg		
US 460 (Wagner Rd) @ US 460 BUS (County Dr)	City of Petersburg		

<sup>\*</sup> Control Type: Remote or On-Site

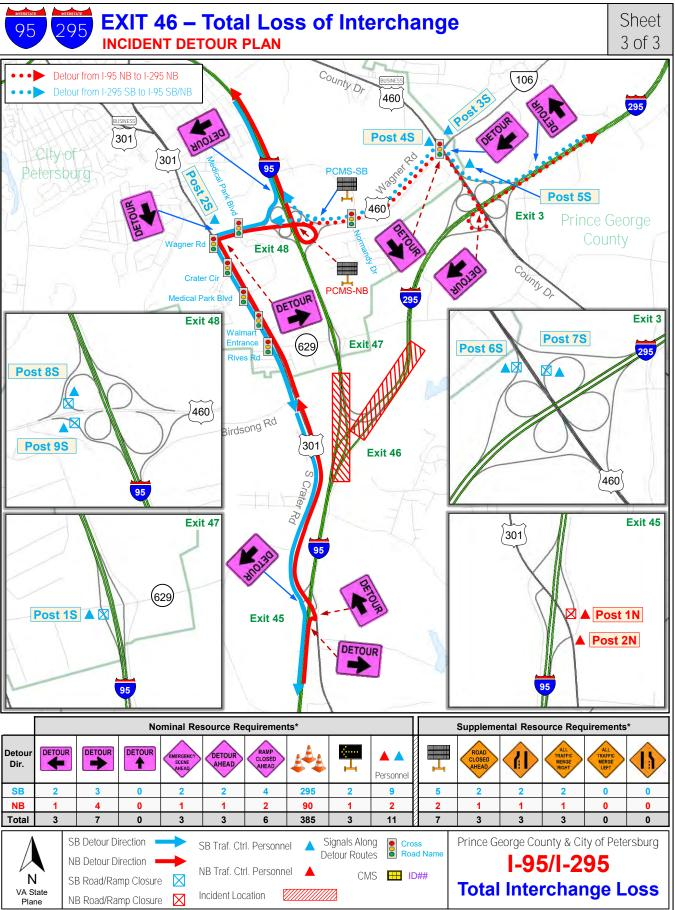








<sup>\*\*</sup> C = Coordinated; U = Uncoordinated; TBC = Time-Base Coordinated









#### TRAFFIC CONTROL POSTS

Post 1S - Close ramp indicated on map

Post 2S – Facilitate left-turn traffic from Rte 629 (Rives Rd) WB onto US 301 (S Crater Rd) SB

#### DETOUR ROUTING INSTRUCTIONS (From I-95 SB)\*\*\*

- Take Exit 47 to Rte 629 (Rives Rd) WB
- Continue along Rte 629 (Rives Rd) for 0.5 mi.
- Turn LEFT onto US 301 (S Crater Rd) SB
- Continue along US 301 (S Crater Rd) for 2.4 mi.
- Turn RIGHT onto the I-95 SB access ramp

#### DETOUR ROUTING INSTRUCTIONS (I-95 SB to I-295 NB)\*\*\*

- Take Exit 48 to US 460 (Wagner Rd) EB
- Continue along US 460 (Wagner Rd) for 1.6 mi.
- Turn RIGHT onto US 460 (County Dr) EB
- Continue along US 460 (County Dr) for 0.7 mi.
- Take RIGHT exit for the I-295 NB access ramp

#### \*\*\*DETOURS OCCUR SIMULTANEOUSLY

#### **CHANGEABLE MESSAGE SIGNS\*\*\*\***

PCMS-SB; I-95 SB, 0.25 mi. prior to Exit 48A

Page 1: I-295 N | USE | EXIT 48A
Page 2: I-95 S | DETOUR | AHEAD
PCMS; I-95 SB, 1.0 mi. prior to Exit 52
Page 1: ACCIDENT | ROAD | CLOSED

Page 2: USE | ALT | ROUTE

#### **I-95 NORTHBOUND**

#### TRAFFIC CONTROL POSTS

Post 1N – Facilitate left-turn traffic from the I-95 NB off-ramp onto US 301 (S Crater Rd) NB

Post 2N – Facilitate left-turn traffic from Rte 629 (Rives Rd) EB onto the I-95 NB access ramp

Post 3N – Facilitate left-turn traffic from US 460 (County Dr) WB onto US 460 (Wagner Rd) WB

Post 4N – Close ramp indicated on map

### DETOUR ROUTING INSTRUCTIONS (From I-95 NB)\*\*\*

- Take Exit 45 to US 301 (S Crater Rd) NB
- Continue along US 301 (S Crater Rd) for 2.5 mi.
- Turn RIGHT onto Rte 629 (Rives Rd) EB
- Continue along Rte 629 (Rives Rd) for 0.6 mi.
- Turn LEFT onto the I-95 NB access ramp

#### DETOUR ROUTING INSTRUCTIONS (I-295 SB to I-95 NB)\*\*\*

- Take Exit 3 to US 460 (County Dr) WB
- Continue along US 460 (County Dr) for 0.2 mi.
- Turn LEFT onto US 460 (Wagner Rd) WB
- Continue along US 460 (Wagner Rd) for 1.3 mi
- Take RIGHT exit for the I-95 NB access ramp

#### \*\*\*DETOURS OCCUR SIMULTANEOUSLY

#### CHANGEABLE MESSAGE SIGNS\*\*\*\*

CMS I-95 NB MM 41.9

Page 1: ROAD | CLOSED | AHEAD

Page 2: FOLLOW | DETOUR

PCMS; I-95 NB, 1.0 mi. prior to Exit 41

Page 1: ACCIDENT | ROAD | CLOSED

Page 2: USE | ALT | ROUTE

PCMS; I-295 SB 1.0 mi. prior to Exit 3

Page 1: ROAD | CLOSED | AHEAD

Page 2: DETOUR | AT EX 3 | US 460 W

PCMS; I-295 SB 5.0 mi. prior to Exit 3

Page 1: ACCIDENT | ROAD | CLOSED

Page 2: DETOUR | AHEAD

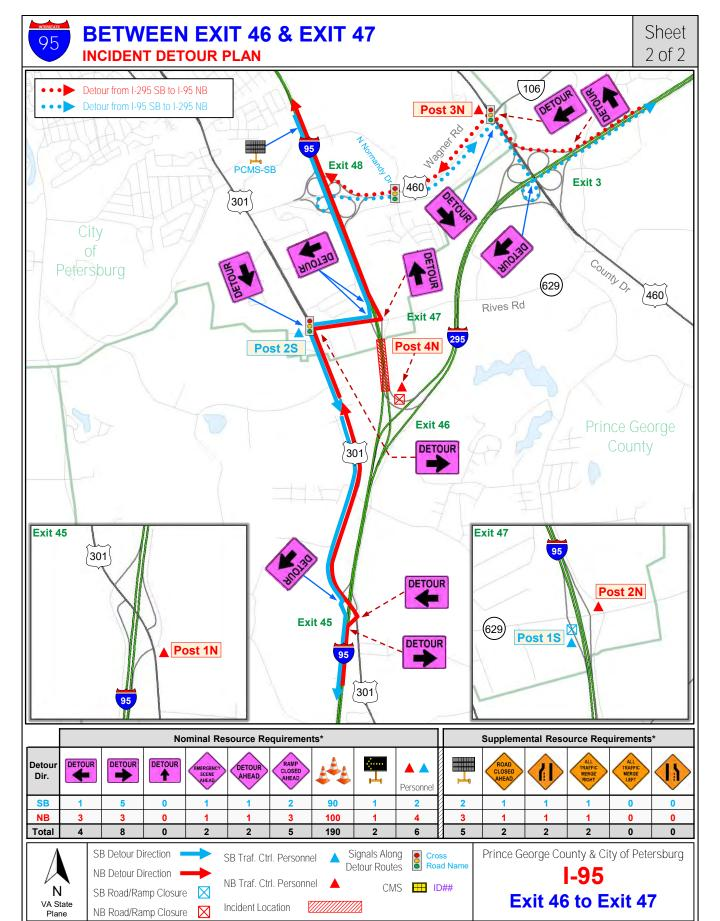
#### COORDINATING AGENCIES

VDOT TOC – Richmond	Petersburg Communications Center	
Virginia State Police – Division 1		
Prince George County ECC		

	Intersection	Operated By	Control Type*	Operation Type**
ι	JS 301 (S Crater Rd) @ Rte 629 (Rives Rd)	City of Petersburg		
ι	JS 460 (Wagner Rd) @ N Normandy Dr	City of Petersburg		
l	JS 460 (Wagner Rd) @ US 460 BUS (County Dr)	City of Petersburg		













### TRAFFIC CONTROL POSTS

Post 1S – Close ramp indicated on map

Post 2S - Close ramp indicated on map

Post 3S – Facilitate left-turn traffic from US 460 (Wagner Rd) WB onto US 301 (S Crater Rd) SB

Post 4S – Facilitate left-turn traffic from US 301 (S Crater Rd) SB onto Rte 629 (Rives Rd) EB

### **DETOUR ROUTING INSTRUCTIONS**

- Take Exit 48 to US 460 (Wagner Rd) WB
- Continue along US 460 (Wagner Rd) for 0.4 mi.
- Turn LEFT onto US 301 (S Crater Rd) SB
- Continue along US 301 (S Crater Rd) for 1.1 mi.
- Turn LEFT onto Rte 629 (Rives Rd) EB
- Continue along Rte 629 (Rives Rd) for 0.5 mi.
- Turn RIGHT onto the I-95 SB access ramp

#### **CHANGEABLE MESSAGE SIGNS\*\*\*\***

PCMS; I-95 SB, 1.0 mi. prior to Exit 48
Page 1: ROAD | CLOSED | AHEAD
Page 2: FOLLOW | DETOUR

PCMS; I-95 SB, 1.0 mi. prior to Exit 52
Page 1: ACCIDENT | ROAD | CLOSED

Page 2: USE | ALT | ROUTE

#### **I-95 NORTHBOUND**

TRAFFIC CONTROL POSTS

Post 1N – Close ramp indicated on map and facilitate leftturn traffic from the I-95 NB off-ramp onto Rte

#### **DETOUR ROUTING INSTRUCTIONS**

629 (Rives Rd) WB

- Take Exit 47 to Rte 629 (Rives Rd) WB
- Continue along Rte 629 (Rives Rd) for 0.6 mi.
- Turn RIGHT onto US 301 (S Crater Rd) NB
- Continue along US 301 (S Crater Rd) NB for 1.1 mi.
- Turn RIGHT onto US 460 (Wagner Rd) EB
- Continue along US 460 (Wagner Rd) for 0.8 mi.
- Take RIGHT exit for the I-95 NB access ramp

#### CHANGEABLE MESSAGE SIGNS\*\*\*\*

CMS I-95 NB MM 46.1

Page 1: ROAD | CLOSED | AHEAD Page 2: FOLLOW | DETOUR

CMS I-95 NB MM 41.9

Page 1: ACCIDENT | ROAD CLOSED | AT EXIT 47

Page 2: USE | ALTERNATE | ROUTE
PCMS; I-295 SB 1.0 mi. prior to Exit 3
Page 1: ROAD | CLOSED | AHEAD
Page 2: DETOUR | AT EX 3 | US 460 W
PCMS; I-295 SB 5.0 mi. prior to Exit 3
Page 1: ACCIDENT | ROAD | CLOSED

Page 2: DETOUR | AHEAD

#### **COORDINATING AGENCIES**

	VDOT TOC – Richmond	Petersburg Communications Center	
	Virginia State Police – Division 1		
1	Prince George County ECC		

Intersection	Operated By	Control Type*	Operation Type**
US 301 (S Crater Rd) @ Rte 629 (Rives Rd)	City of Petersburg		
US 301 (S Crater Rd) @ Walmart Entrance	City of Petersburg		
US 301 (S Crater Rd) @ Medical Park Blvd	City of Petersburg		
US 301 (S Crater Rd) @ Crater Cir	City of Petersburg		
US 301 (S Crater Rd) @ US 460 (Wagner Rd)	City of Petersburg		
US 460 (Wagner Rd) @ Medical Park Blvd	City of Petersburg		

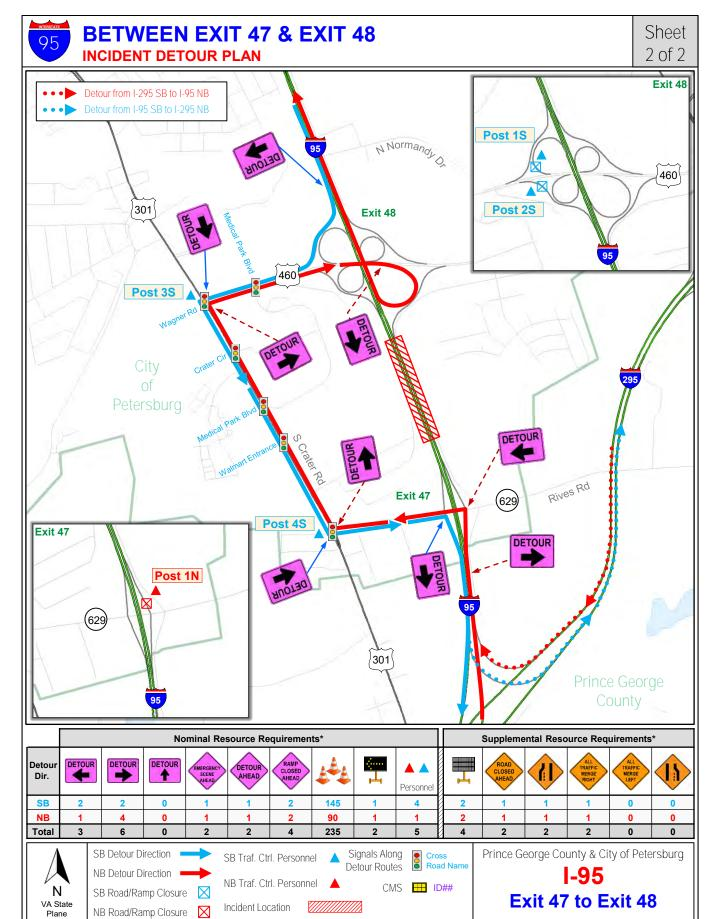
<sup>\*</sup> Control Type: Remote or On-Site

<sup>\*\*</sup> C = Coordinated; U = Uncoordinated; TBC = Time-Base Coordinated















### TRAFFIC CONTROL POSTS

Post 1S – Close ramp indicated on map

Post 2S – Facilitate left-turn traffic from the I-95 SB off-ramp onto Graham Rd EB

Post 3S – Facilitate left-turn traffic from US 301 (S Crater Rd) SB onto US 460 (Wagner Rd) EB

#### **DETOUR ROUTING INSTRUCTIONS**

- Take Exit 50 to Graham Rd EB
- Continue along Graham Rd for 0.1 mi.
- Turn RIGHT onto US 301 (S Crater Rd) SB
- Continue along US 301 (S Crater Rd) for 2.0 mi.
- Turn LEFT onto US 460 (Wagner Rd) EB
- Continue along US 460 (Wagner Rd) for 0.5 mi.
- Take RIGHT exit for the I-95 SB access ramp

#### CHANGEABLE MESSAGE SIGNS\*\*\*\*

PCMS; I-95 SB, 1.0 mi. prior to Exit 51 Page 1: ROAD | CLOSED | AHEAD Page 2: FOLLOW | DETOUR

PCMS; I-95 SB, 2.0 mi. prior to Exit 54
Page 1: ACCIDENT | ROAD | CLOSED

Page 2: USE | ALT | ROUTE

#### **I-95 NORTHBOUND**

TRAFFIC CONTROL POSTS

Post 1N - Close ramp indicated on map

Post 2N - Close ramp indicated on map

Post 3N – Facilitate left-turn traffic from US 301 (S Crater Rd) NB onto the I-95 NB access ramp

#### **DETOUR ROUTING INSTRUCTIONS**

- Take Exit 48 to US 460 (Wagner Rd) WB
- Continue along US 460 (Wagner Rd) for 0.7 mi.
- Turn RIGHT onto US 301 (S Crater Rd) NB
- Continue along US 301 (S Crater Rd) for 2.2 mi.
- Turn LEFT onto the I-95 NB access ramp

#### CHANGEABLE MESSAGE SIGNS\*\*\*\*

PCMS; I-95 NB, 0.5 mi. prior to Exit 48 Page 1: ROAD | CLOSED | AHEAD Page 2: FOLLOW | DETOUR

CMS I-95 NB MM 46.1

Page 1: ACCIDENT | ROAD CLOSED | AT EXIT 48

Page 2: USE | ALTERNATE | ROUTE

#### **COORDINATING AGENCIES**

VDOT TOC – Richmond	
Virginia State Police – Division 1	
Petersburg Communications Center	

Intersection	Operated By	Control Type*	Operation Type**
US 301 (S Crater Rd) @ US 460 (Wagner Rd)	City of Petersburg		
US 301 (S Crater Rd) @ Flank Rd	City of Petersburg		
US 301 (S Crater Rd) @ Holly Hill Rd	City of Petersburg		
US 301 (S Crater Rd) @ Morton Ave	City of Petersburg		
US 301 (S Crater Rd) @ Walnut Blvd	City of Petersburg		
US 301 (S Crater Rd) @ E South Blvd	City of Petersburg		
US 301 (S Crater Rd) @ Myrick Ave	City of Petersburg		
US 301 (S Crater Rd) @ Graham Rd	City of Petersburg		

<sup>\*</sup> Control Type: Remote or On-Site

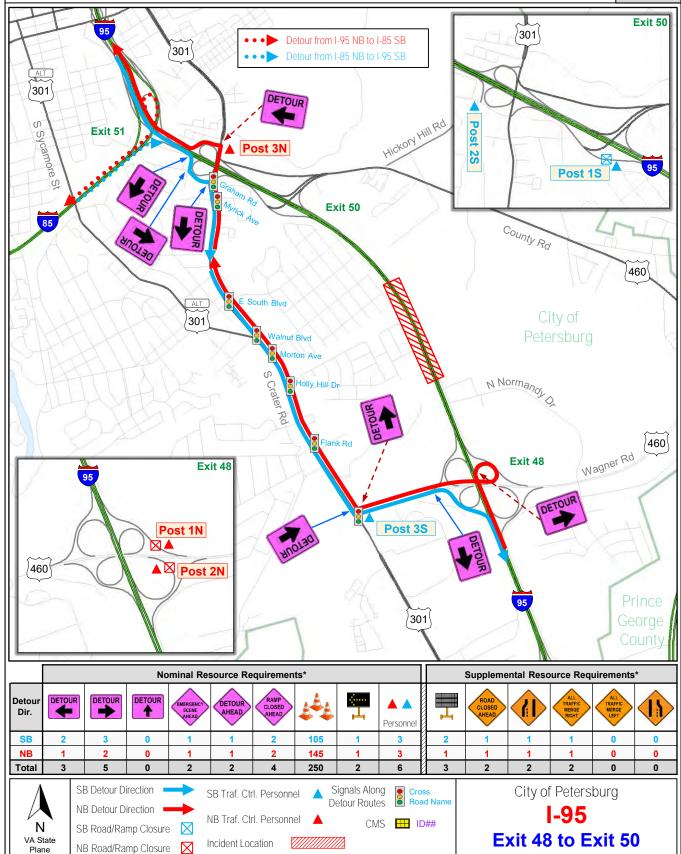






<sup>\*\*</sup> C = Coordinated; U = Uncoordinated; TBC = Time-Base Coordinated

Sheet 2 of 2









### TRAFFIC CONTROL POSTS

Post 1S - Close ramp indicated on map

Post 2S – Close ramp indicated on map and facilitate leftturn traffic from I-95 off-ramp onto US 460 BUS/US 1/US 301 (E Wythe St) EB

Post 3S – Facilitate left-turn traffic from US 460 BUS/US 1/US 301 (E Wythe St) EB onto US 460 BUS/US 301 (S Crater Rd) NB

#### DETOUR ROUTING INSTRUCTIONS (From I-95 SB)\*\*\*

- Take 52 to US 460 BUS/US 1(E Wythe St) EB
- Continue along US 460 BUS/US 1(E Wythe St) for 0.3 mi
- Turn RIGHT onto US 460 BUS/US 301 (S Crater Rd) SB
- Continue along US 460 BUS/US 301 (S Crater Rd) for 1.1 mi.
- Take RIGHT exit for the I-95 SB access ramp

#### DETOUR ROUTING INSTRUCTIONS (I-85 NB to I-95 NB)\*\*\*

- Take Exit 63 to US 460 BUS/US 1 (Boydton Plank Rd) EB
- Continue along US 460 BUS/US 1 (Boydton Plank Rd) for 1.2 mi.
- Turn RIGHT onto US 460 BUS/US 1 (E Washington St) EB
- Continue along US 460 BUS/US 1 (E Washington St) for 3.7 mi.
- Turn LEFT onto US 460 BUS/US 301 (S Crater Rd)
   NR
- Continue along US 460 BUS/US 301 (S Crater Rd) for 0.1 mi.
- Turn LEFT onto US 460 BUS/US 301 (E Washington St) WB
- Continue along US 460 BUS/US 301 (E Washington St) for 0.1 mi.
- Take RIGHT exit for the I-85 NB access ramp

\*\*\*DETOURS OCCUR SIMULTANEOUSLY

#### **I-95 NORTHBOUND**

#### TRAFFIC CONTROL POSTS

Post 1N - Close ramp indicated on map

Post 2N – Facilitate left-turn traffic from US 460 BUS/US 301 (S Crater Rd) NB onto US 460 BUS/US 1/US 301 (E Washington St) WB

Post 3N – Facilitate left-turn traffic from US 460 BUS/US 1/US 301 (E Washington Rd) WB onto US 460 BUS/US 1 (Boydton Plank Rd) SB

Post 4N - Close ramp indicated on map

#### DETOUR ROUTING INSTRUCTIONS (From I-95 NB)\*\*\*

- Take Exit 50B to US 460 BUS/US 301 (S Crater Rd) NB
- Continue along US 460 BUS/US 301 (S Crater Rd) for 1.1 mi.
- Turn LEFT onto US 460 BUS/US 301 (E Washington St) WB
- Continue along US 460 BUS/US 301 (E Washington St) for 0.1 mi.
- Take RIGHT exit for the I-95 NB access ramp

#### DETOUR ROUTING INSTRUCTIONS (I-95 SB TO I-85 SB)\*\*\*

- Take 52 to US 460 BUS/US 1 (E Washington St) WB
- Continue along US 460 BUS/US 1 (E Washington St) for 3.4 mi.
- Turn LEFT onto US 460 BUS/US 1 (Boydton Plank Rd) SB
- Continue along US 460 BUS/US 1 (Boydton Plank Rd) for 1.1 mi.
- Take RIGHT exit for the I-85 SB access ramp

\*\*\*DETOURS OCCUR SIMULTANEOUSLY









Sheet 2 of 5

#### **I-95 SOUTHBOUND**

#### DETOUR ROUTING INSTRUCTIONS (I-85 NB to I-95 SB)\*\*\*

- Take Exit 63 to US 460 BUS/US 1 (Boydton Plank Rd) EB
- Continue along Boydton Plank Rd for 1.2 mi.
- Turn RIGHT onto US 460 BUS/US 1 (E Washington St) EB
- Continue along E Washington St for 3.7 mi.
- Turn RIGHT onto US 460 BUS/US 301 (S Crater Rd) SB
- Continue along S Crater Rd for 1.1 mi.
- Take RIGHT exit for the I-95 SB access ramp

#### \*\*\*DETOURS OCCUR SIMULTANEOUSLY

#### CHANGEABLE MESSAGE SIGNS\*\*\*\*

PCMS; I-95 SB, 0.5 mi. prior to Exit 52
Page 1: TO I-95 S | USE | US 301 S
Page 2: TO I-85 S | USE | US 301 N
PCMS; I-95 SB, 2.0 mi. prior to Exit 54
Page 1: ACCIDENT | ROAD | CLOSED

Page 2: USE | ALT | ROUTE

PCMS-SB; US 460 BUS (E Wythe St) EB, at the end of the

ramp from I-95 N to E Wythe St

Page 1: TO I-95S | RIGHT AT | US 301

#### **I-95 NORTHBOUND**

#### DETOUR ROUTING INSTRUCTIONS (I-95 NB to I-85 SB)\*\*\*

- Take Exit 50B to US 460 BUS/US 301 (S Crater Rd)
   NB
- Continue along S Crater Rd for 1.1 mi.
- Turn LEFT onto US 460 BUS/US 1 (E Washington St)
   WB
- Continue along E Washington St for 3.5 mi.
- Turn LEFT onto US 460 BUS/US 1 (Boydton Plank Rd) SB
- Continue along Boydton Plank Rd for 1.1 mi.
- Take RIGHT exit for the I-85 SB access ramp

#### \*\*\*DETOURS OCCUR SIMULTANEOUSLY

#### CHANGEABLE MESSAGE SIGNS\*\*\*\*

PCMS; I-95 NB, 1.0 mi. prior to Exit 50 Page 1: ROAD | CLOSED | AHEAD Page 2: FOLLOW | DETOUR

CMS I-95 NB MM 46.1

Page 1: ACCIDENT | ROAD CLOSED | AT EXIT 50

Page 2: USE | ALTERNATE | ROUTE PCMS; I-85 NB 1.0 mi. prior to Exit 63 Page 1: I-85 N | CLOSED | AT EX 65 Page 2: TO I-95 | FOLLOW | DETOUR

CMS I-85 NB MM 60.3

Page 1: ACCIDENT | ROAD CLOSED | AT EXIT 65
Page 2: DETOUR TO I-95 | USE EXIT 63A | TO US 1

PCMS-NB1; US 460 BUS (E Washington St) WB, 500 ft.

prior to I-95 NB access ramp

Page 1: SB RAMP | CLOSED | AHEAD Page 2: TO I-85 S | FOLLOW | DETOUR

PCMS-NB2; Rte 36 (E Washington St) WB, 500 ft. east of

Eastover Ave

Page 1: ROAD | CLOSED | AHEAD Page 2: USE RTE | BUS 460 | EAST


VDOT TOC – Richmond	Dinwiddie ECC	
Virginia State Police – Division 1		
Petersburg Communications Center		














Intersection	Operated By	Control Type*	Operation Type**
US 1/US 460 BUS (W Washington St) @ US 1/US 460 BUS (Boydton Plank Rd)	VDOT	Remote	С
US 1/US 460 BUS (W Washington St) @ Elm St	City of Petersburg		
US 1/US 460 BUS (W Washington St) @ N West St	City of Petersburg		
US 1/US 460 BUS (W Wythe St) @ S West St	City of Petersburg		
US 1/US 460 BUS (W Washington St) @ N South St	City of Petersburg		
US 1/US 460 BUS (W Wythe St) @ S South St	City of Petersburg		
US 1/US 460 BUS (W Washington St) @ N Market St	City of Petersburg		
US 1/US 460 BUS (W Wythe St) @ S Market St	City of Petersburg		
US 1/US 460 BUS (W Washington St) @ N Union St	City of Petersburg		
US 1/US 460 BUS (W Wythe St) @ S Union St	City of Petersburg		
US 1/US 460 BUS (W Washington St) @ US 301 ALT (S Sycamore St)	City of Petersburg		
US 1/US 460 BUS (W Wythe St) @ US 301 ALT (S Sycamore St)	City of Petersburg		
US 1/US 460 BUS (E Washington St) @ US 1 (N Adams St)	City of Petersburg		
US 1/US 460 BUS (E Wythe St) @ US 1 (S Adams St)	City of Petersburg		
US 1/US 460 BUS (E Washington St) @ N Jefferson St	City of Petersburg		
US 1/US 460 BUS (E Wythe St) @ S Jefferson St	City of Petersburg		
US 301/US 460 BUS (E Wythe St) @ I-95 SB off-ramp	City of Petersburg		
US 301 (E Washington St) @ US 301/US 460 BUS (N Crater Rd)	City of Petersburg		
US 301/US 460 BUS (E Wythe St) @ US 301/US 460 BUS (S Crater Rd)	City of Petersburg		
US 301/US 460 BUS (S Crater Rd) @ Windham St	City of Petersburg		

<sup>\*</sup> Control Type: Remote or On-Site










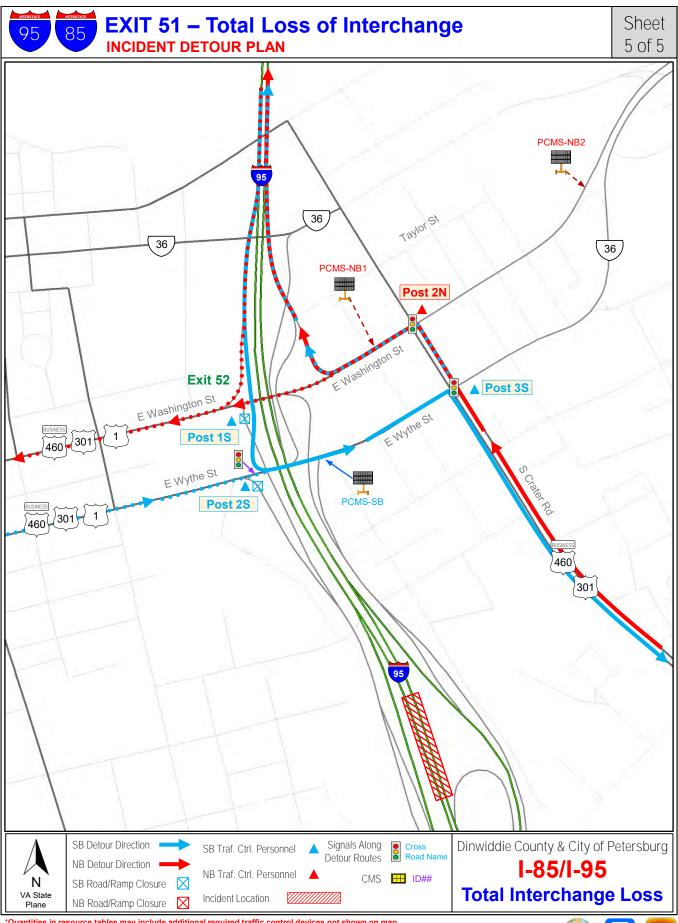
<sup>\*\*</sup> C = Coordinated; U = Uncoordinated; TBC = Time-Base Coordinated

















TRAFFIC CONTROL POSTS

Post 1S – Close ramp indicated on map Post 2S - Close ramp indicated on map

## DETOUR ROUTING INSTRUCTIONS (From I-95 SB)\*\*\*

- Take 52 to US 460 BUS/US 1(E Wythe St) EB
- Continue along E Wythe St for 0.3 mi.
- Turn RIGHT onto US 460 BUS/US 301 (S Crater Rd)
- Continue along S Crater Rd for 1.1 mi.
- Take RIGHT exit for the I-95 SB access ramp

### DETOUR ROUTING INSTRUCTIONS (I-95 SB to I-85 SB)\*\*\*

- Take 52 to US 460 BUS/US 1(E Wythe St) EB
- Continue along E Wythe St for 0.3 mi.
- Turn RIGHT onto US 460 BUS/US 301 (S Crater Rd) SB
- Continue along S Crater Rd for 0.9 mi.
- Take RIGHT exit for the I-95 NB access ramp
- Continue along I-95 NB for 0.3 mi.
- Take RIGHT exit for the I-85 SB access ramp

#### \*\*\*DETOURS OCCUR SIMULTANEOUSLY

#### CHANGEABLE MESSAGE SIGNS\*\*\*\*

PCMS; I-95 SB, 1.0 mi. prior to Exit 52 Page 1: ROAD | CLOSED | AHEAD Page 2: FOLLOW | DETOUR PCMS; I-95 SB, 3.0 mi. prior to Exit 54 Page 1: ACCIDENT | ROAD | CLOSED

Page 2: USE | ALT | ROUTE

#### **I-95 NORTHBOUND**

#### TRAFFIC CONTROL POSTS

- Post 1N Facilitate left-turn traffic from US 460 BUS/US 301 (S Crater Rd) NB onto US 460 BUS/US 301 (E Washington St) WB
- Post 2N Facilitate left-turn traffic from the I-95 SB off-ramp onto Graham Rd EB
- Post 3N Facilitate left-turn traffic from Graham Rd EB onto US 460 BUS/US 301 (S Crater Rd) NB

#### DETOUR ROUTING INSTRUCTIONS (From I-95 NB)\*\*\*

- Take Exit 50B to US 460 BUS/US 301 (S Crater Rd) NB
- Continue along S Crater Rd for 1.1 mi.
- Turn LEFT onto US 460 BUS/US 301 (E Washington St) WB
- Continue along E Washington St for 0.1 mi.
- Take RIGHT exit for the I-95 NB access ramp

#### DETOUR ROUTING INSTRUCTIONS (I-85 NB to I-95 NB)\*\*\*

- Take Exit 51 to I-95 SB
- Continue along I-95 for 248 ft.
- Take RIGHT exit for Graham Rd EB
- Continue along Graham Rd for 0.1 mi.
- Turn LEFT onto US 460 BUS/US 301 (S Crater Rd) NB
- Continue along S Crater Rd for 1.3 mi.
- Turn LEFT onto US 460 BUS/US 301 (E Washington St) WB
- Continue along E Washington St for 0.1 mi.
- Take RIGHT exit for the I-95 NB access ramp

#### \*\*\*DETOURS OCCUR SIMULTANEOUSLY

### CHANGEABLE MESSAGE SIGNS\*\*\*\*

PCMS; I-95 NB, 1.0 mi. prior to Exit 50 Page 1: ROAD | CLOSED | AHEAD

Page 2: FOLLOW | DETOUR

CMS I-85 NB MM 46.1

Page 1: ACCIDENT | ROAD CLOSED | AT EXIT 50

Page 2: USE | ALTERNATE | ROUTE PCMS; I-85 NB 1.0 mi. prior to Exit 65 Page 1: ROAD | CLOSED | AHEAD Page 2: FOLLOW | DETOUR

CMS I-85 NB MM 60.3

Page 1: ACCIDENT | I-95 NORTH | ROAD CLOSED Page 2: DETOUR | USE I-95 SOUTH | TO US 301 N









Sheet 2 of 3

### **COORDINATING AGENCIES**

VDOT TOC – Richmond	
Virginia State Police – Division 1	
Petersburg Communications Center	

Intersection	Operated By	Control Type*	Operation Type**
US 301/US 460 BUS (E Wythe St) @ I-95 SB off-ramp	City of Petersburg		
US 301/US 460 BUS (E Washington St) @ US 301/US 460 BUS (N Crater Rd)	City of Petersburg		
US 301/US 460 BUS (E Wythe St) @ US 301/US 460 BUS (S Crater Rd)	City of Petersburg		
US 301/US 460 BUS (S Crater Rd) @ Windham St	City of Petersburg		

<sup>\*</sup> Control Type: Remote or On-Site

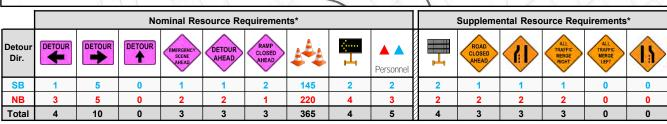








<sup>\*\*</sup> C = Coordinated; U = Uncoordinated; TBC = Time-Base Coordinated





SB Detour Direction

NB Detour Direction

SB Road/Ramp Closure

NB Road/Ramp Closure

Detour from I-85 NB to I-95 NB Detour from I-95 SB to I-85 SB

SB Traf. Ctrl. Personnel

NB Traf. Ctrl. Personnel

Incident Location

Signals Along Detour Routes

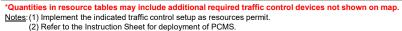
CMS



301

City of Petersburg

Exit 51 to Exit 52









### **I-95 SOUTHBOUND**

## TRAFFIC CONTROL POSTS

Post 1S - Close ramp indicated on map

Post 2S - Close ramp indicated on map

Post 3S – Facilitate left-turn traffic from US 460 BUS/US 301 (E Washington St) WB onto the I-95 SB access ramp

# I-95 NORTHBOUND

# TRAFFIC CONTROL POSTS

Post 1N – Close ramp indicated on map

Post 2N – Facilitate left-turn traffic from Rte 36 (E Bank St) EB onto Rte 36 (E Washington St) EB

Post 3N – Facilitate left-turn traffic from Rte 36 (Oaklawn Blvd) EB onto Rte 144 (Temple Ave) WB

Post 4N - Close ramp indicated on map

#### **DETOUR ROUTING INSTRUCTIONS**

- Take Exit 54 to Rte 144 (Temple Ave) EB
- Continue along Rte 144 (Temple Ave) for 3.9 mi.
- Take RIGHT exit for Rte 36 (Oaklawn Blvd) WB
- Continue along Rte 36 (Oaklawn Blvd) for 3.8 mi.
- Take LEFT exit for the I-95 SB access ramp

## **DETOUR ROUTING INSTRUCTIONS**

- Take Exit 52 to Rte 36 (E Bank St) EB
- Continue along Rte 36 (E Bank St) for 0.5 mi.
- Turn LEFT onto Rte 36 (E Washington St) EB
- Continue along Rte 36 (E Washington St) for 3.3 mi.
- Turn LEFT onto Rte 144 (Temple Ave) WB
- Continue along Rte 144 (Temple Ave) for 3.4 mi
- Take RIGHT exit for the I-95 NB access ramp

### CHANGEABLE MESSAGE SIGNS\*\*\*\*

PCMS; I-95 SB, 1.0 mi. prior to Exit 54
Page 1: ROAD | CLOSED | AHEAD
Page 2: FOLLOW | DETOUR

PCMS; I-95 SB, 1.0 mi. prior to Exit 58
Page 1: ACCIDENT | ROAD | CLOSED

Page 2: USE | ALT | ROUTE

# CHANGEABLE MESSAGE SIGNS\*\*\*\*

PCMS; I-95 NB, 1.0 mi. prior to Exit 52 Page 1: ROAD | CLOSED | AHEAD Page 2: FOLLOW | DETOUR

CMS I-95 NB MM 46.1

Page 1: ACCIDENT | ROAD CLOSED | AT EXIT 52

Page 2: USE | ALTERNATE | ROUTE

## **COORDINATING AGENCIES**

VDOT TOC – Richmond	City of Colonial Heights ECC	
Prince George County ECC	Petersburg Communications Center	
Virginia State Police – Division 1		

Intersection	Operated By	Control Type*	Operation Type**
US 301/US 460 BUS (E Washington St) @ US 301 (S Crater Rd)	City of Petersburg		
Rte 36 (E Bank St) @ Rte 36 (E Washington St)	City of Petersburg		
Rte 36 (E Washington St) @ Courthouse Rd	City of Petersburg		
Rte 36 (Oaklawn Blvd) @ Lee Ave	VDOT		
Rte 36 (Oaklawn Blvd) @ Rte 144 EB off-ramp	VDOT		
Rte 36 (Oaklawn Blvd) @ Sisisky Blvd	VDOT		
Rte 144 (Temple Ave) @ Rte 645 (River Rd)	VDOT		
Rte 144 (Temple Ave) @ Rte 645 (Puddledock Rd)	VDOT		
Rte 144 (Temple Ave) @ Charles H Dimmock Pkwy	City of Colonial Heights		
Rte 144 (Temple Ave) @ Southpark Blvd	City of Colonial Heights		
Rte 144 (Temple Ave) @ Conduit Rd	City of Colonial Heights		


<sup>\*</sup> Control Type: Remote or On-Site

<sup>\*\*</sup> C = Coordinated; U = Uncoordinated; TBC = Time-Base Coordinated















Sheet 1 of 3

## **I-295 SOUTHBOUND**

# TRAFFIC CONTROL POSTS

Posts 1S & 2S – Close ramp indicated on map

Post 3S – Facilitate merging traffic from I-295 off-ramp onto the left-turn lane of US 460 (County Dr) WB

Posts 4S & 5S – Facilitate left-turn traffic from US 460 (County Dr) WB onto US 460 (Wagner Rd) WB

Post 6S – Facilitate left-turn traffic from US 460 (County Dr) WB onto US 301 (S Crater Rd) SB

Posts 7S-9S - Close ramp indicated on map

## DETOUR ROUTING INSTRUCTIONS (I-95 SB to I-95 SB)\*\*\*

- Take Exit 48 to US 460 (Wagner Rd) WB
- Continue along US 460 (Wagner Rd) for 0.4 mi.
- Turn LEFT onto US 301 (Crater Rd) SB
- Continue along US 301 (Crater Rd) SB for 3.4 mi.
- Take RIGHT exit for the I-95 SB access ramp

#### DETOUR ROUTING INSTRUCTIONS (I-295 SB to I-95 NB)\*\*

- Take Exit 3 to US 460 (County Dr) NB
- Continue along US 460 (County Dr) for 0.2 mi.
- Take LEFT onto US 460 (Wagner Rd) WB
- Continue along US 460 (Wagner Rd) for 1.3 mi
- Take RIGHT exit for the I-95 NB access ramp

#### DETOUR ROUTING INSTRUCTIONS (I-295 SB to I-95 SB)\*\*\*

- Take Exit 3 to US 460 (County Dr) NB
- Continue along US 460 (County Dr) for 0.2 mi.
- Take LEFT onto US 460 (Wagner Rd) WB
- Continue along US 460 (Wagner Rd) for 2.3 miles
- Turn LEFT onto US 301 (Crater Rd) SB
- Continue along US 301 (Crater Rd) for 3.4 mi.
- Take RIGHT exit for the I-95 SB access ramp

#### \*\*\*DETOURS OCCUR SIMULTANEOUSLY

#### CHANGEABLE MESSAGE SIGNS\*\*\*\*

PCMS; I-95 SB, 1.0 mi. prior to Exit 48

Page 1: ROAD | CLOSED | AHEAD

Page 2: FOLLOW | DETOUR

PCMS; I-95 SB, 1.0 mi. prior to Exit 52

Page 1: ACCIDENT | ROAD | CLOSED

Page 2: USE | ALT | ROUTE

PCMS; I-295 SB, 1.0 mi. prior to Exit 3

Page 1: ROAD | CLOSED | AHEAD

Page 2: FOLLOW | DETOUR

PCMS; I-295 SB, 2.0 mi. prior to Exit 9

Page 1: ACCIDENT | ROAD | CLOSED

Page 2: USE | ALT | ROUTE

PCMS; US 460 WB, 0.25 mi. prior to Exit 48

Page 1: TO I-95S | STRAIGHT | ON US460

Page 2: FOLLOW | DETOUR

## **I-295 NORTHBOUND**

TRAFFIC CONTROL POSTS

Post 1N – Close ramp indicated on map

Post 2N – Facilitate left-turn traffic from the I-95 SB off-ramp onto US 301 (S Crater Rd) NB

#### DETOUR ROUTING INSTRUCTIONS (To I-95 NB)\*\*\*

- Take Exit 45 for the US 301(Crater Rd) access ramp
- Turn LEFT onto US 301 (Crater Rd) NB
- Continue along US 301 (Crater Rd) for 3.6 mi.
- Turn RIGHT onto US 460 (Wagner Rd) EB
- Continue along US 460 (Wagner Rd) for 0.8 mi.
- Take RIGHT exit for the I-95 NB access ramp

## DETOUR ROUTING INSTRUCTIONS (To I-295 NB)\*\*\*

- Take Exit 45 for the US 301 (Crater Rd) access ramp
- Turn LEFT onto US 301 (Crater Rd) NB
- Continue along US 301 (Crater Rd) for 3.6 mi.
- Turn RIGHT onto US 460 (Wagner Rd) EB
- Continue along US 460 (Wagner Rd) for 2.3 mi.
- Take RIGHT onto US 460 (County Dr) SB
- Continue along US 460 (County Dr) for 0.7 mi.
- Take RIGHT exit for the I-295 NB access ramp

#### \*\*\*DETOURS OCCUR SIMULTANEOUSLY

## CHANGEABLE MESSAGE SIGNS\*\*\*\*

PCMS; I-95 NB, 1.0 mi. prior to Exit 45

Page 1: ROAD | CLOSED | AHEAD

Page 2: FOLLOW | DETOUR

CMS I-95 NB at MM 41.9

Page 1: ACCIDENT | ROAD CLOSED | AT EXIT 45

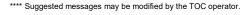
Page 2: USE | ALTERNATE | ROUTE PCMS; US 460 EB, 0.25 mi. prior to Exit 48 Page 1: TO I-295 | STRAIGHT | ON US460

Page 2: FOLLOW | DETOUR









# **COORDINATING AGENCIES**

VDOT TOC – Richmond	Prince George ECC	
Virginia State Police – Division 1	City of Petersburg Communications Center	

Intersection	Operated By	Control Type*	Operation Type**
US 301 (Crater Rd) @ N Plains Dr	City of Petersburg		
US 301 (Crater Rd) @ Walmart Entrance	City of Petersburg		
US 301 (Crater Rd) @ Medical Park Blvd	City of Petersburg		
US 301 (Crater Rd) @ Crater Cir	City of Petersburg		
US 301 (Crater Rd) @ Wagner Rd	City of Petersburg		
US 460 (Wagner Rd) @ Medical Park Blvd	City of Petersburg		
US 460 (Wagner Rd) @ Normandy Dr	City of Petersburg		
US 460 (Wagner Rd) @ US 460 (County Dr)	City of Petersburg		

<sup>\*</sup> Control Type: Remote or On-Site

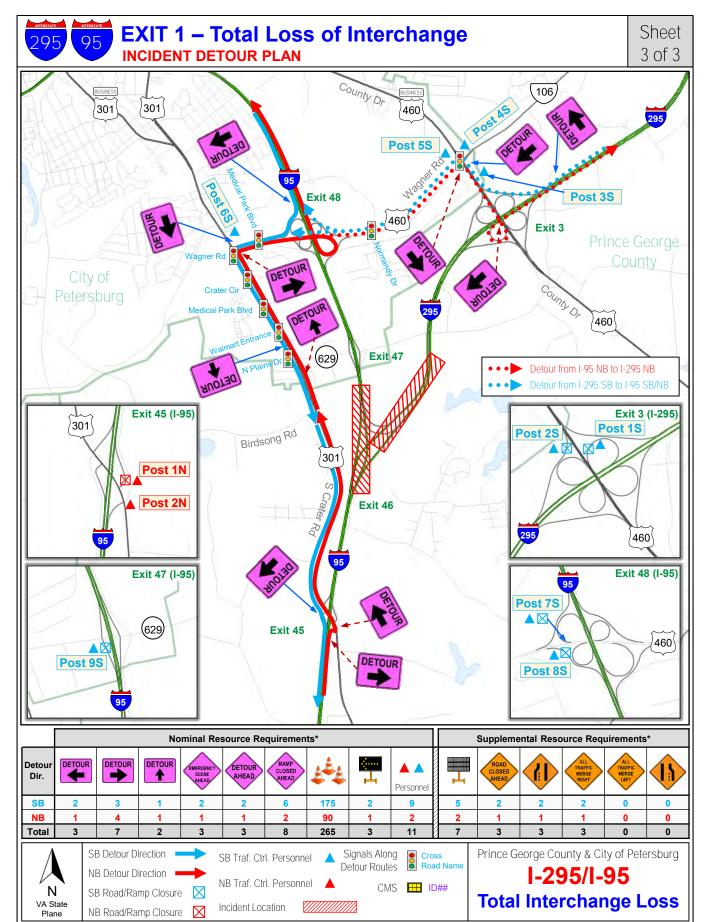








<sup>\*\*</sup> C = Coordinated; U = Uncoordinated; TBC = Time-Base Coordinated









### **I-295 SOUTHBOUND**

## **I-295 NORTHBOUND**

#### TRAFFIC CONTROL POSTS

## Posts 1S & 2S - Close ramp indicated on map

Post 3S – Facilitate merging traffic from I-295 off-ramp onto the left-turn lane of US 460 (County Dr) WB Posts 4S & 5S – Facilitate left-turn traffic from US 460

(County Dr) WB onto US 460 (Wagner Rd) WB

#### DETOUR ROUTING INSTRUCTIONS (I-295 SB to I-95 SB)\*\*\*

- Take Exit 3 to US 460 (County Dr) WB
- Continue along US 460 (County Dr) for 0.2 mi.
- Turn LEFT onto US 460 (Wagner Rd) WB
- Continue along US 460 (Wagner Rd) for 1.7 mi.
- Take RIGHT exit for the I-95 SB access ramp

## DETOUR ROUTING INSTRUCTIONS (I-295 SB to I-95 NB)\*\*\*

- Take Exit 3 to US 460 (County Dr) WB
- Continue along US 460 (County Dr) for 0.2 mi.
- Turn LEFT onto US 460 (Wagner Rd) WB
- Continue along US 460 (Wagner Rd) for 1.3 mi.
- Take RIGHT exit for the I-95 NB access ramp

#### \*\*\*DETOURS OCCUR SIMULTANEOUSLY

### CHANGEABLE MESSAGE SIGNS\*\*\*\*

PCMS; I-95 SB, 1.0 mi. prior to Exit 48 Page 1: TO I-295 | USE | EXIT 48 Page 2: FOLLOW | DETOUR

PCMS; I-95 SB, 1.0 mi. prior to Exit 52
Page 1: ACCIDENT | I-295 N | CLOSED

Page 2: USE | ALT | ROUTE

PCMS; I-295 SB, 1.0 mi. prior to Exit 3 Page 1: ROAD | CLOSED | AHEAD Page 2: FOLLOW | DETOUR

PCMS; I-295 SB, 2.0 mi. prior to Exit 9

Page 1: ACCIDENT | ROAD | CLOSED

Page 2: USE | ALT | ROUTE

CMS I-95 SB MM 88.4

Page 1: ACCIDENT I-295S | ROAD CLOSED | AT EXIT 3

Page 2: USE | ALTERNATE | ROUTE

## TRAFFIC CONTROL POSTS

Post 1N - Close ramp indicated on map

Post 2N - Close ramp indicated on map

#### DETOUR ROUTING INSTRUCTIONS (I-95 NB to I-295 NB)\*\*\*

- Take LEFT exit onto I-95 NB
- Continue along I-95 for 1.9 mi.
- Take Exit 48 for US 460 (Wagner Rd) EB
- Continue along US 460 (Wagner Rd) for 1.2 mi.
- Turn RIGHT onto US 460 (County Dr) EB
- Continue along US 460 (County Dr) for 0.7 mi.
- Take LEFT exit for the I-295 NB access ramp

## DETOUR ROUTING INSTRUCTIONS (I-95 SB to I-295 NB)\*\*\*

- Take RIGHT exit to US 460 (Wagner Rd) EB
- Continue along US 460 (Wagner Rd) for 1.6 mi.
- Turn RIGHT onto US 460 (County Dr) EB
- Continue along US 460 (County Dr) for 0.7 mi.
- Take LEFT exit for the I-295 NB access ramp

#### \*\*\*DETOURS OCCUR SIMULTANEOUSLY

### CHANGEABLE MESSAGE SIGNS\*\*\*\*

CMS I-95 NB MM 46.1

Page 1: I-295 | CLOSED | AHEAD Page 2: DETOUR | USE | EXIT 48

CMS I-95 NB MM 41.9


Page 1: ACCIDENT | I-295 NORTH | EXIT 46 CLOSED

Page 2: USE | ALTERNATE | ROUTE









## **COORDINATING AGENCIES**

VDOT TOC – Richmond	Prince George ECC	
Virginia State Police – Division 1	City of Petersburg Communications Center	

Intersection	Operated By	Control Type*	Operation Type**
US 460 (Wagner Rd) @ Normandy Dr	City of Petersburg		
US 460 (Wagner Rd) @ US 460 (County Dr)	City of Petersburg		

<sup>\*</sup> Control Type: Remote or On-Site









<sup>\*\*</sup> C = Coordinated; U = Uncoordinated; TBC = Time-Base Coordinated

CMS

**Ⅲ** ID##



Exit 1 to Exit 3





Ν

VA State

Plane

SB Road/Ramp Closure

NB Road/Ramp Closure

NB Traf. Ctrl. Personnel

Incident Location

### **I-295 SOUTHBOUND**

## TRAFFIC CONTROL POSTS

Post 1S - Close ramp indicated on map

Post 2S - Close ramp indicated on map

Post 3S – Facilitate left-turn traffic from Rte 144 (Temple Ave) WB onto I-95 SB access ramp

## **DETOUR ROUTING INSTRUCTIONS**

- Take Exit 9 onto Rte 36 (Oaklawn Blvd) WB
- Continue along Rte 36 (Oaklawn Blvd) for 0.6 mi.
- Take RIGHT exit onto Rte 144 (Temple Ave) NB
- Continue along Rte 144 (Temple Ave) for 4.2 mi.
- Take LEFT onto I-95 SB access ramp
- · Continue along I-95 for 3.2 mi.
- Take Exit 50
- Continue along exit ramp for 0.6 mi.
- Take LEFT exit onto US 460 (County Dr) EB
- Continue along US 460 (County Dr) for 3.2 mi.
- Take RIGHT exit for the I-295 access ramp

## CHANGEABLE MESSAGE SIGNS\*\*\*\*

PCMS; I-295 SB, 1.0 mi. prior to Exit 9 Page 1: ROAD | CLOSED | AHEAD Page 2: FOLLOW | DETOUR

PCMS; I-295 SB, 1.0 mi. prior to Exit 15 Page 1: ACCIDENT | ROAD | CLOSED

Page 2: USE | ALT | ROUTE

CMS I-295 SB MM 36.1

Page 1: ACCIDENT | ROAD CLOSED | AT EXIT 9

Page 2: USE | ALTERNATE | ROUTE

CMS I-95 SB MM 88.4

Page 1: ACCIDENT I-295S | ROAD CLOSED | AT EXIT 9

Page 2: USE | ALTERNATE | ROUTE

## **I-295 NORTHBOUND**

TRAFFIC CONTROL POSTS

Post 1N – Close ramp indicated on map Post 2N – Close ramp indicated on map

Post 3N – Facilitate left-turn traffic from Rte 144 (Temple

Ave) EB onto Rte 36 (Oaklawn Blvd) EB

### **DETOUR ROUTING INSTRUCTIONS**

- Take Exit 3 for US 460 (County Dr) WB
- Continue along US 460 (County Dr) for 3.2 mi.
- · Keep LEFT at fork to I-95 NB
- Continue along I-95 for 3.6 mi.
- Take Exit 54 onto Rte144 (Temple Ave) NB
- Continue along Rte 144 (Temple Ave) for 4.0 mi.
- Turn LEFT at Rte 36 (Oaklawn Blvd) EB
- Continue along Rte 36 (Oaklawn Blvd) for 1.2 mi.
- Take RIGHT exit for the I-295 NB access ramp

## CHANGEABLE MESSAGE SIGNS\*\*\*\*

PCMS; I-295 NB, MM 1.2

Page 1: ROAD | CLOSED | AHEAD Page 2: FOLLOW | DETOUR

CMS I-95 NB MM 41.9

Page 1: ACCIDENT I-295N | ROAD CLOSED | AT EXIT 3

Page 2: USE | ALTERNATE | ROUTE

CMS I-95 NB MM 46.1

Page 1: ACCIDENT I-295N | ROAD CLOSED | AT EXIT 3

Page 2: DETOUR | USE | I-95 EXIT 54

#### COORDINATING AGENCIES

VDOT TOC – Richmond	Prince George ECC	
Virginia State Police – Division 1	City of Petersburg Communications	
	Center	
Colonial Heights ECC		









Intersection	Operated By	Control Type*	Operation Type**
US 460 (County Dr) @ Wagner Road	City of Petersburg		
US 460 (County Dr) @ Hickory Hill Road	City of Petersburg		
Rte 144 (Temple Ave) @ I-95 SB Ramp	City of Petersburg		
Rte 144 (Temple Ave) @ Conduit Rd	City of Petersburg		
Rte 144 (Temple Ave) @ Southpark Blvd	City of Petersburg		
Rte 144 (Temple Ave) @ Dimmock Ct	City of Petersburg		
Rte 144 (Temple Ave) @ Puddledock Rd	VDOT	On-Site	U
Rte 144 (Temple Ave) @ River Rd	VDOT	On-site	U
Rte 36 (Oaklawn Blvd) @ Rte 144 (Temple Ave) Off Ramp	VDOT	Remote	С
Rte 36 (Oaklawn Blvd) @ Temple Ave On Ramp/Sisisky Blvd	VDOT	Remote	С
Rte 36 (Oaklawn Blvd) @ Crossing Blvd	VDOT	Remote	С
Rte 36 (Oaklawn Blvd) @ Tri-Cities Blvd	VDOT	Remote	С
Rte 36 (Oaklawn Blvd) @ Jefferson Park Rd	VDOT	Remote	С

<sup>\*</sup> Control Type: Remote or On-Site










<sup>\*\*</sup> C = Coordinated; U = Uncoordinated; TBC = Time-Base Coordinated

Sheet 3 of 3









## TRAFFIC CONTROL POSTS

Post 1E - Close ramp indicated on map

Post 2E – Facilitate left-turn traffic from Greenwood Dr NB onto Rte 58/US 460 ALT (Airline Blvd) WB

Post 3E – Facilitate left-turn traffic from Rte 58 / US 460 (Airline Blvd) WB onto US 13 / US 460 (W Military Hwy) WB

Post 4E – Facilitate left-turn traffic from US 13 / US 460 (W Military Hwy) WB onto US 13 SB / US 460 (S Military Hwy) EB

## **DETOUR ROUTING INSTRUCTIONS\*\*\***

- Take Exit 14
- Turn LEFT onto US 13 / US 460 (S Military Hwy) EB
- Continue along US 13 / US 460 (S Military Hwy) for 2.1 mi.
- Take RIGHT exit for the I-64 EB access ramp

#### DETOUR ROUTING INSTRUCTIONS (From I-262 WB)\*\*\*

- Take Exit 2B to Greenwood Dr NB
- Continue along Greenwood Dr for 0.3 mi.
- Turn LEFT onto Rte 58/ US 460 ALT (Airline Blvd) WB
- Continue along Rte 58/ US 460 ALT (Airline Blvd) for 2.0 mi
- Turn LEFT onto US 13 (W Military Hwy) SB
- Continue along US 13 (W Military Hwy) for 0.1 mi.
- Turn LEFT onto US 13 / US 460 (S Military Hwy) EB
- Continue along US 13 / US 460 (S Military Hwy) for 2.6 mi.
- Take RIGHT exit for the I-64 EB access ramp

\*\*\*DETOURS OCCUR SIMULTANEOUSLY

#### **I-64 WESTBOUND**

TRAFFIC CONTROL POSTS

Post 1W – Facilitate left-turn traffic from I-64 off-ramp onto US 13 / US 460 (S Military Hwy) WB

Post 2W - Close ramp indicated on map

Post 3W – Facilitate left-turn traffic from US 13 / US 460 (W Military Hwy) EB onto Rte 58 / US 460 ALT (W Military Hwy) WB

## DETOUR ROUTING INSTRUCTIONS (To I-664 NB)\*\*\*

- Take Exit 297 to US 13 / US 460 (S Military Hwy) WB
- Continue along US 13 (S Military Hwy) for 3.3 mi.
- Turn RIGHT onto US 13 (W Military Hwy) NB
- Continue along US 13 (W Military Hwy) for 0.1 mi.
- Turn LEFT onto Rte 58/ US 460 ALT (W Military Hwy) WB
- Continue along Rte 58/ US 460 ALT (W Military Hwy) for 0.3 mi.
- Take RIGHT exit for the I-664 NB access ramp

# **DETOUR ROUTING INSTRUCTIONS (To I-264 EB)\*\*\***

- Take Exit 297 to US 13 / US 460 (S Military Hwy) WB
- Continue along US 13 (S Military Hwy) for 3.3 mi.
- Turn RIGHT onto US 13 (W Military Hwy) NB
- Continue along US 13 (W Military Hwy) for 0.1 mi.
- Turn RIGHT onto Rte 58 / US 460 ALT (Airline Blvd)
   FR
- Continue along Rte 58 / US 460 ALT (Airline Blvd) for 2.2 mi.
- Turn RIGHT onto Greenwood Dr SB
- Continue along Greenwood Dr for 0.5 mi.
- Take RIGHT exit for the I-264 EB access ramp

\*\*\*DETOURS OCCUR SIMULTANEOUSLY









#### I-64 EASTBOUND

## **CHANGEABLE MESSAGE SIGNS\*\*\*\***

CMS 264-W1; I-264 WB before Greenwood Dr Page 1: ACCIDENT | I-64 CLOSED | AHEAD

Page 2: DETOUR | USE | EXIT 2B CMS 664-O2; I-664 SB at MM 17.5 Page 1: ROAD | CLOSED | AHEAD Page 2: FOLLOW | DETOUR

CMS 264-W1A, 264-W2, PRTB-W2, R58-E1, 664-O2, 664-

О3

Page 1: ACCIDENT | I-64 CLOSED | CLOSED

Page 2: USE | ALTERNATE | ROUTE

### **I-64 WESTBOUND**

## CHANGEABLE MESSAGE SIGNS\*\*\*\*

CMS 64-I1, I-64 EB MM 296.9

Page 1: ROAD | CLOSED | AHEAD

Page 2: FOLLOW | DETOUR

CMS 64-I2, 64-I2A1, 64-I2B, 64-I2C, 64-I2D, 64-I3, 64-I5,

64-16

Page 1: ACCIDENT | ROAD CLOSED | AT EXIT 296

Page 2: USE | ALTERNATE | ROUTE

CMS 168BY-N1, 464-S1, 464-S2, 464-S3, 464-S4, PD-E1,

PD-W1, MIL-S1, DOMIN-N1, R17-N1, R17-N2

Page 1: ACCIDENT | I-64 E CLOSED | AT EXIT 296

Page 2: USE | ALTERNATE | ROUTE

PCMS-WB; US 13 / US 460 (W Military Hwy) EB, 1000 ft.

prior to US 58 / US 460 ALT (Airline Blvd)
Page 1: I-664 N | LEFT AT | SIGNAL
Page 2: I-264 E | RT AT | SIGNAL

## **COORDINATING AGENCIES**

VDOT TOC – Hampton Roads	Portsmouth ECC	
Virginia State Police – Division 5		
City of Chesapeake Emergency		
Communications		

Intersection	Operated By	Control Type*	Operation Type**
US 13 / US 460 (S Military Hwy) @ I-64 on/off ramp	City of Chesapeake	Remote	U
US 13 / US 460 (S Military Hwy) @ I-64 on/off ramp	City of Chesapeake	Remote	U
US 13 (S Military Hwy) @ Rte 58 / US 460 ALT (Airline Blvd)	City of Chesapeake	Remote	U
Rte 58 / US 460 ALT (Airline Blvd) @ Holy Cove Dr	City of Chesapeake	Remote	U
Rte 58 / US 460 ALT (Airline Blvd) @ Ahoy Dr	City of Chesapeake	Remote	U
Rte 58 / US 460 ALT (Airline Blvd) @ Greenwood Dr	City of Portsmouth		
Greenwood Dr @ Garwood Ave	City of Portsmouth		

<sup>\*</sup> Control Type: Remote or On-Site



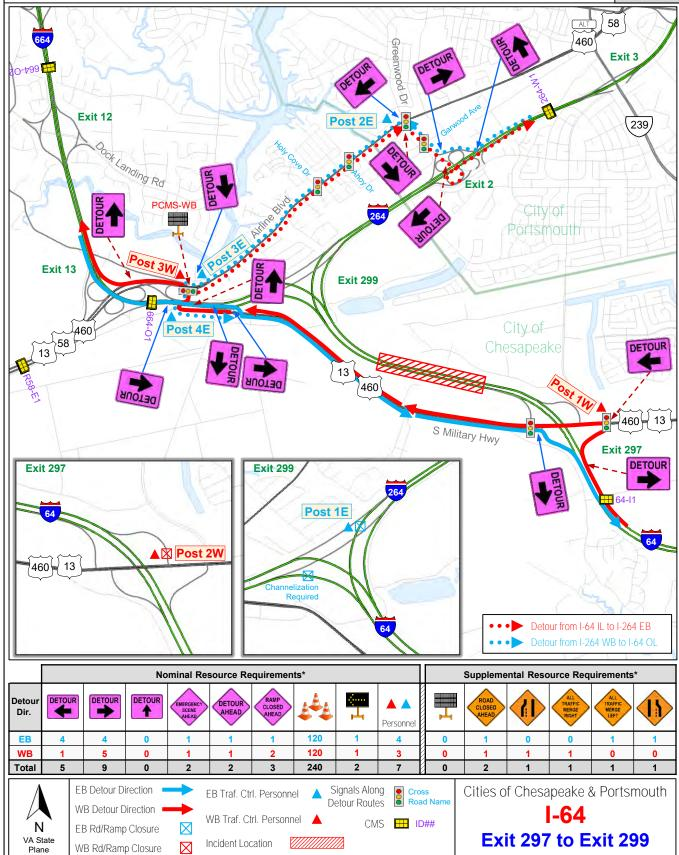






<sup>\*\*</sup> C = Coordinated; U = Uncoordinated; TBC = Time-Base Coordinated

Sheet 3 of 3









## TRAFFIC CONTROL POSTS

Post 1E - Close ramp indicated on map

Post 2E - Close ramp indicated on map

Post 3E - Close ramp indicated on map

# DETOUR ROUTING INSTRUCTIONS (I-664 SB to I-264 EB) \*\*\*

- Take Exit 13B to US 58 (W Military Hwy) EB
- Continue along US 58 (W Military Hwy) for 0.6 mi.
- US 58 (W Military Hwy) becomes US 58 (Airline Blvd); continue along US 58 (Airline Blvd) EB for 2.0 mi.
- Turn RIGHT onto Greenwood Dr SB
- Continue along Greenwood Dr for 0.5 mi.
- Take RIGHT exit for the I-264 EB access ramp

## DETOUR ROUTING INSTRUCTIONS (I-64 IL to I-264 NB) \*\*\*

- Take Exit 299B to I-664 NB
- Continue along I-664 for 0.7 mi.
- Take RIGHT exit 13B for US 58 (Airline Blvd) EB
- Continue along US 58 (Airline Blvd) for 2.3 mi.
- Turn RIGHT onto Greenwood Dr SB
- Continue along Greenwood Dr for 0.5 mi.
- Take RIGHT exit for the I-264 EB access ramp

#### **DETOURS OCCUR SIMULTANEOUSLY \*\*\***

#### CHANGEABLE MESSAGE SIGNS\*\*\*\*

CMS 664-O2, 64-I1

Page 1: ACCIDENT | I-264 EAST | CLOSED

Page 2: FOLLOW | DETOUR | AHEAD

CMS 664-O3, 664-O4, 664-O5, 664-O6, 664-O7, 64-E1, 64-

E2, 23RD-N1, 34TH-RP, HUNT-S1, HUNT-S2, R17-S4,

ABDN-N1, ABDN-S1, POW-N1, POW-S1

Page 1: ACCIDENT | I-264 E CLOSED | AT EXIT 1

Page 2: USE | ALTERNATE | ROUTE

64-I2, 64-I2A1, 64-I2B, 64-I2C, 64-I2D

Page 1: ACCIDENT | I-264 E CLOSED | AT EXIT 299

Page 2: USE | ALTERNATE | ROUTE

R58-E1; US 58/US 460 (S Military Hwy) EB, prior to I-64/I-

264/I-664

Page 1: ACCIDENT | I-264 E CLOSED | AHEAD

Page 2: USE | ALTERNATE | ROUTE

# **I-264 WESTBOUND**

### TRAFFIC CONTROL POSTS

Post 1W - Close ramp indicated on map

Post 2W – Close ramp indicated on map

Post 3W – Facilitate left-turn traffic from Greenwood Dr NB onto US 58 (Airline Blvd) WB

#### DETOUR ROUTING INSTRUCTIONS (I-264 WB to I-664 NB) \*\*\*

- Take Exit 2B to Greenwood Dr NB
- Continue along Greenwood Dr for 0.3 mi.
- Turn LEFT onto US 58 (Airline Blvd) WB
- Continue along US 58 (Airline Blvd) for 2.0 mi.
- US 58 (Airline Blvd) becomes US 58 (W Military Hwy); continue along US 58 (W Military Hwy) WB for 0.4 mi.
- Take RIGHT exit for the I-664 NB access ramp

## DETOUR ROUTING INSTRUCTIONS (I-264 WB to I-64 OL) \*\*\*

- Take Exit 2B to Greenwood Dr NB
- Continue along Greenwood Dr for 0.3 mi.
- Turn LEFT onto US 58 (Airline Blvd) WB
- Continue along US 58 (Airline Blvd) for 2.0 mi.
- US 58 (Airline Blvd) becomes US 58 (W Military Hwy); continue along US 58 (W Military Hwy) WB for 0.6 mi
- Take RIGHT exit for the I-664 SB access ramp
- Continue along I-664 SB for 1.2 mi.
- Take RIGHT exit for the I-64 SB access ramp

#### **DETOURS OCCUR SIMULTANEOUSLY \*\*\***

## CHANGEABLE MESSAGE SIGNS\*\*\*\*

CMS 264-W1; I-264 WB at MM 2.35

Page 1: ROAD | CLOSED | AHEAD

Page 2: FOLLOW | DETOUR

CMS 264-W1A, 264-W2, 264-W3, 264-W4, 264-W4A, 264-

W5, 264-W6, 264-W7, 264-W8

Page 1: ACCIDENT | ROAD CLOSED | AT EXIT 2

Page 2: USE | ALTERNATE | ROUTE

CMS PRTB-W2, R17-N2

Page 1: ACCIDENT | I-264 W CLOSED | AT EXIT 2

Page 2: USE | ALTERNATE | ROUTE









# **COORDINATING AGENCIES**

VDOT TOC – Hampton Roads	Portsmouth ECC	
Virginia State Police – Division 5		
City of Chesapeake Emergency		
Communications		

Intersection	Operated By	Control Type*	Operation Type**
US 58 (Airline Blvd) @ Jolliff Rd	City of Chesapeake	Remote	U
US 58 (Airline Blvd) @ Holly Cove Dr	City of Chesapeake	Remote	U
US 58 (Airline Blvd) @ Ahoy Dr	City of Chesapeake	Remote	U
US 58 (Airline Blvd) @ Greenwood Dr	City of Portsmouth		

<sup>\*</sup> Control Type: Remote or On-Site



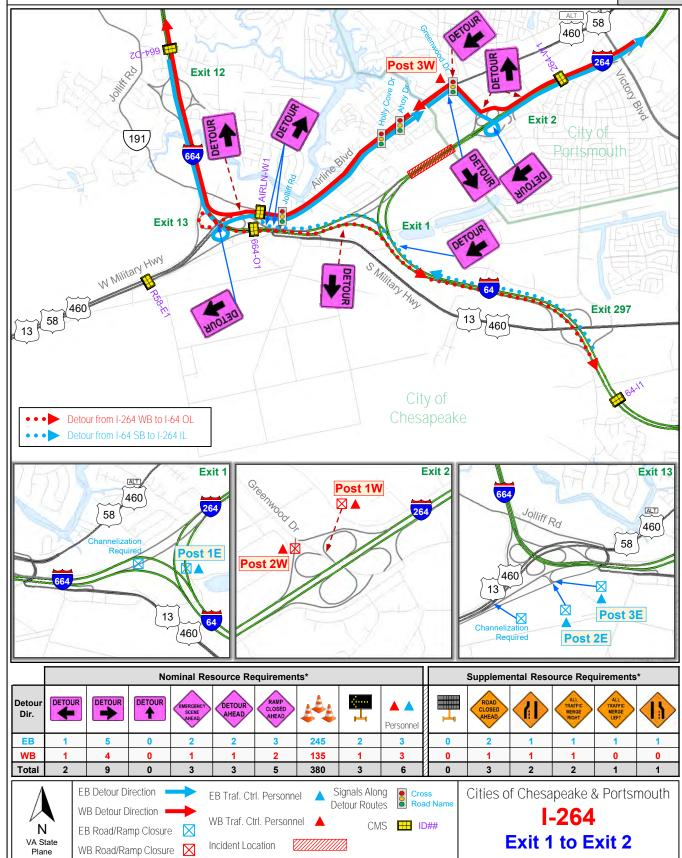






<sup>\*\*</sup> C = Coordinated; U = Uncoordinated; TBC = Time-Base Coordinated

Sheet 3 of 3









# TRAFFIC CONTROL POSTS

Post 1E – Close ramp indicated on map

Post 2E – Close ramp indicated on map

Post 3E – Close ramp indicated on map

Post 4E – Facilitate left-turn traffic from Rte 239 (Victory Blvd) SB onto the I-264 EB access ramp

#### **DETOUR ROUTING INSTRUCTIONS**

- Take Exit 2B to Greenwood Dr NB
- Continue along Greenwood Dr for 0.7 mi.
- Turn RIGHT onto US 58 (Airline Blvd) EB
- Continue along US 58 (Airline Blvd) for 1.5 mi.
- Turn RIGHT onto Rte 239 (Victory Blvd) SB
- Continue along Rte 239 (Victory Blvd) for 0.7 mi.
- Turn LEFT onto Cavalier Blvd
- Take immediate LEFT onto the I-264 EB access ramp

## CHANGEABLE MESSAGE SIGNS\*\*\*\*

CMS 264-E0; I-264 EB at MM 1.01

Page 1: ROAD | CLOSED | AHEAD

Page 2: FOLLOW | DETOUR

CMS R58-E1, 664-O2, 664-O3, 64-I1, 64-I2

Page 1: ACCIDENT | I-264 E CLOSED | AT EXIT 2

Page 2: USE | ALTERNATE | ROUTE

## **I-264 WESTBOUND**

#### TRAFFIC CONTROL POSTS

Post 1W - Close ramp indicated on map

Post 2W – Facilitate left-turn traffic from Rte 239 (Victory Blvd) NB onto US 58 (Airline Blvd) WB

Post 3W – Facilitate left-turn traffic from US 58 (Airline Blvd)
WB onto Greenwood Dr SB

## **DETOUR ROUTING INSTRUCTIONS**

- Take Exit 3 to Rte 239 (Victory Blvd) NB
- Continue along Rte 239 (Victory Blvd) for 0.5 mi.
- Turn LEFT onto US 58 (Airline Blvd) WB
- Continue along US 58 (Airline Blvd) for 1.5 mi.
- Turn LEFT onto Greenwood Dr SBContinue along Greenwood Dr for 0.3 mi.
- Take RIGHT exit for the I-264 WB access ramp

## CHANGEABLE MESSAGE SIGNS\*\*\*\*

CMS 264-W1A; I-264 WB at MM 4.73

Page 1: ROAD | CLOSED | AHEAD

Page 2: FOLLOW | DETOUR

CMS 264-W2, 264-W3, 264-W4, 264-W4A, 264-W5, 264-

W6, 264-W7, 264-W8

Page 1: ACCIDENT | ROAD CLOSED | AT EXIT 3

Page 2: USE | ALTERNATE | ROUTE

CMS PRTB-W2, R17-N2

Page 1: ACCIDENT | I-264 W CLOSED | AT EXIT 3

Page 2: USE | ALTERNATE | ROUTE

## **COORDINATING AGENCIES**

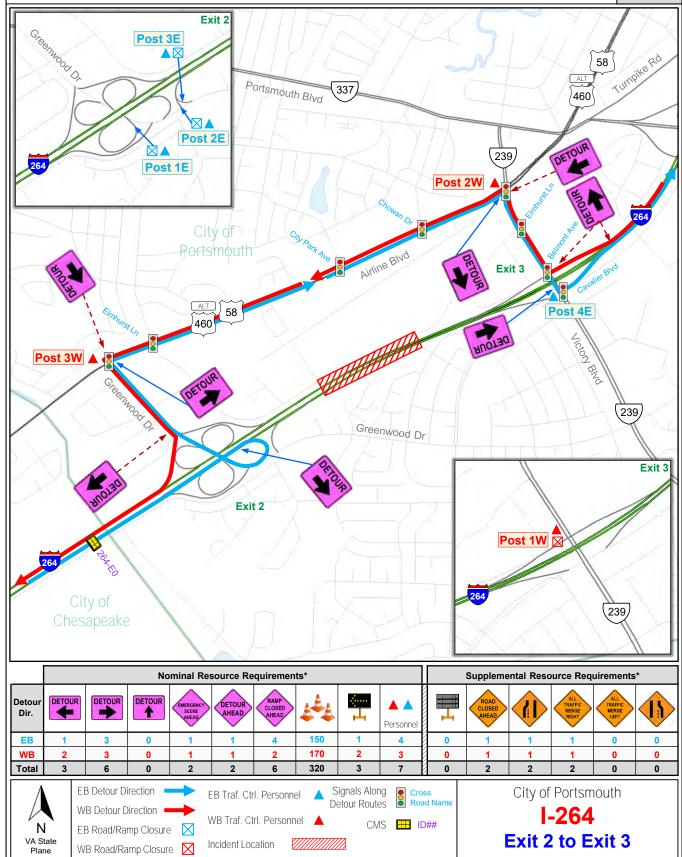
VDOT TOC – Hampton Roads	
Virginia State Police – Division 5	
Portsmouth ECC	

Intersection	Operated By	Control Type*	Operation Type**
US 58 (Airline Blvd) @ Greenwood Dr	City of Portsmouth		
US 58 (Airline Blvd) @ Elmhurst Ln	City of Portsmouth		
US 58 (Airline Blvd) @ City Park Ave	City of Portsmouth		
US 58 (Airline Blvd) @ Chowan Dr	City of Portsmouth		
US 58 (Airline Blvd) @ Rte 239 (Victory Blvd)	City of Portsmouth		
Rte 239 (Victory Blvd) @ Elmhurst Ln	City of Portsmouth		
Rte 239 (Victory Blvd) @ Belmont Ave	City of Portsmouth		
Rte 239 (Victory Blvd) @ Cavalier Blvd	City of Portsmouth		















### TRAFFIC CONTROL POSTS

Post 1E – Close ramp indicated on map

Post 2E – Facilitate left-turn traffic from the I-264 EB offramp onto Rte 239 (Victory Blvd) NB

## **I-264 WESTBOUND**

TRAFFIC CONTROL POSTS

Post 1W - Close ramp indicated on map.

Post 2W – Facilitate left-turn traffic from Rte 337 (Portsmouth Blvd) WB to remain on Rte 337 (Portsmouth Blvd) WB

Post 3W – Facilitate left-turn traffic from US 58 (Airline Blvd) WB onto Rte 239 (Victory Blvd) SB

#### **DETOUR ROUTING INSTRUCTIONS**

- Take Exit 3 to Rte 239 (Victory Blvd) NB
- Continue along Rte 239 (Victory Blvd) for 0.7 mi.
- Turn RIGHT onto US 58 (Airline Blvd) EB
- Continue along US 58 (Airline Blvd) EB for 0.3 mi.
- US 58 (Airline Blvd) becomes Rte 337 (Portsmouth Blvd); continue along Rte 337 (Portsmouth Blvd) EB for 500 ft.
- Turn RIGHT to stay on Rte 337 (Portsmouth Blvd) EB
- Continue along Rte 337 (Portsmouth Blvd) for 0.1 mi.
- Take RIGHT exit for the I-264 EB access ramp

# **DETOUR ROUTING INSTRUCTIONS**

- Take Exit 4 to Rte 337 (Portsmouth Blvd) WB
- Continue along Rte 337 (Portsmouth Blvd) for 450 ft.
- Rte 337 (Portsmouth Blvd) becomes US 58 (Airline Blvd); continue along US 58 (Airline Blvd) WB for 0.3 mi.
- Turn LEFT onto Rte 239 (Victory Blvd) SB
- Continue along Rte 239 (Victory Blvd) for 0.7 mi.
- Turn RIGHT onto Belmont Ave
- Take immediate LEFT onto the I-264 WB access ramp

## **CHANGEABLE MESSAGE SIGNS\*\*\*\***

CMS 264-E1; I-264 EB at MM 2.33
Page 1: ROAD | CLOSED | AHEAD
Page 2: FOLLOW | DETOUR
CMS 264-E0; I-264 EB at MM 1.01

Page 1: ACCIDENT | ROAD CLOSED | AT EXIT 3

Page 2: USE | ALTERNATE | ROUTE CMS R58-E1, 664-O2, 664-O3, 64-I1, 64-I2

Page 1: ACCIDENT | I-264 E CLOSED | AT EXIT 3

Page 2: USE | ALTERNATE | ROUTE

## CHANGEABLE MESSAGE SIGNS\*\*\*\*

CMS 264-W1A; I-264 WB at MM  $4.73\,$ 

Page 1: ROAD | CLOSED | AHEAD

Page 2: FOLLOW | DETOUR

CMS 264-W2, 264-W3, 264-W4, 264-W4A, 264-W5, 264-

W6, 264-W7, 264-W8

Page 1: ACCIDENT | ROAD CLOSED | AT EXIT 4

Page 2: USE | ALTERNATE | ROUTE

CMS PRTB-W2, R17-N2

Page 1: ACCIDENT | I-264 W CLOSED | AT EXIT 4

Page 2: USE | ALTERNATE | ROUTE

### **COORDINATING AGENCIES**

VDOT TOC – Hampton Roads	
\\\\\\\\\\\\\\\\\\\\\\\\\\\\\\\\\\\\\\	
Virginia State Police – Division 5	
Portsmouth ECC	

Intersection	Operated By	Control Type*	Operation Type**
Rte 239 (Victory Blvd) @ Elmhurst Ln	City of Portsmouth		
Rte 239 (Victory Blvd) @ Belmont Ave	City of Portsmouth		
Rte 239 (Victory Blvd) @ Cavalier Blvd	City of Portsmouth		
Rte 239 (Victory Blvd) @ US 58 (Airline Blvd)	City of Portsmouth		
US 58 (Airline Blvd) @ Rte 337 (Portsmouth Blvd)	City of Portsmouth		
Rte 337 (Portsmouth Blvd) @ Rte 337 Alt (Turnpike Rd)	City of Portsmouth		

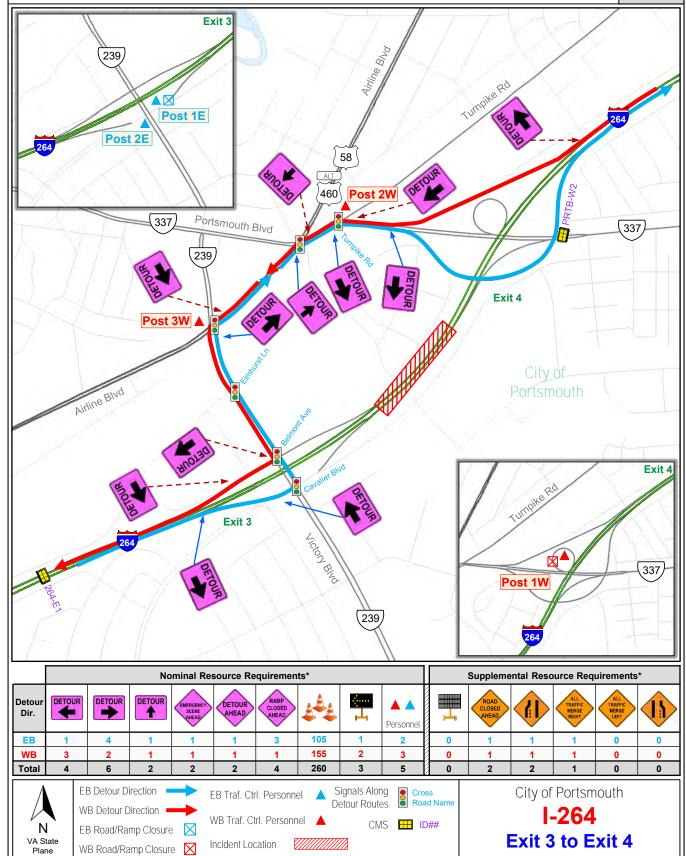
<sup>\*</sup> Control Type: Remote or On-Site

<sup>\*\*</sup> C = Coordinated; U = Uncoordinated; TBC = Time-Base Coordinated















# TRAFFIC CONTROL POSTS

Post 1E – Close ramp indicated on map

Post 2E – Facilitate left-turn traffic from Rte 337 (Portsmouth Blvd) EB onto US 17 (Frederick Blvd) NB

#### **DETOUR ROUTING INSTRUCTIONS**

- Take Exit 4 to Rte 337 (Portsmouth Blvd) EB
- Continue along Rte 337 (Portsmouth Blvd) for 1.1 mi.
- Turn LEFT onto US 17 (Frederick Blvd) NB
- Continue along US 17 (Frederick Blvd) for 0.5 mi.
- Take RIGHT exit for the I-264 EB access ramp

#### CHANGEABLE MESSAGE SIGNS\*\*\*\*

CMS 264-E1; I-264 EB at MM 2.33
Page 1: ROAD | CLOSED | AHEAD

Page 2: FOLLOW | DETOUR

CMS 264-E0; I-264 EB at MM 1.01

Page 1: ACCIDENT | ROAD CLOSED | AT EXIT 4

Page 2: USE | ALTERNATE | ROUTE CMS R58-E1, 664-O2, 664-O3, 64-I1, 64-I2

Page 1: ACCIDENT | I-264 E CLOSED | AT EXIT 4

Page 2: USE | ALTERNATE | ROUTE

## **I-264 WESTBOUND**

TRAFFIC CONTROL POSTS

Post 1W - Close ramp indicated on map

Post 2W – Facilitate left-turn traffic from the I-264 WB offramp onto US 17 (Frederick Blvd) SB

Post 3W - Close ramp indicated on map

#### **DETOUR ROUTING INSTRUCTIONS**

- Take Exit 5 to US 17 (Frederick Blvd) SB
- Continue along US 17 (Frederick Blvd) for 0.7 mi.
- Turn RIGHT onto Rte 337 (Portsmouth Blvd) WB
- Continue along Rte 337 (Portsmouth Blvd) for 1.2 mi.
- Take RIGHT exit for the I-264 WB access ramp

#### CHANGEABLE MESSAGE SIGNS\*\*\*\*

CMS 264-W2; I-264 WB at MM 5.83

Page 1: ROAD | CLOSED | AHEAD

Page 2: FOLLOW | DETOUR

CMS 264-W3, 264-W4, 264-W4A, 264-W5, 264-W6, 264-

W7, 264-W8

Page 1: ACCIDENT | ROAD CLOSED | AT EXIT 5

Page 2: USE | ALTERNATE | ROUTE

CMS PRTB-W2, R17-N2

Page 1: ACCIDENT | I-264 W CLOSED | AT EXIT 5

Page 2: USE | ALTERNATE | ROUTE

### COORDINATING AGENCIES

VDOT TOC – Hampton Roads	
Virginia State Police – Division 5	
Portsmouth ECC	

Intersection	Operated By	Control Type*	Operation Type**
Rte 337 (Portsmouth Blvd) @ Rodman Ave	City of Portsmouth		
Rte 337 (Portsmouth Blvd) @ Deep Creek Blvd	City of Portsmouth		
Rte 337 (Portsmouth Blvd) @ US 17 (Frederick Blvd)	City of Portsmouth		
US 17 (Frederick Blvd) @ Deep Creek Blvd	City of Portsmouth		
US 17 (Frederick Blvd) @ I-264 EB off-ramp	City of Portsmouth		

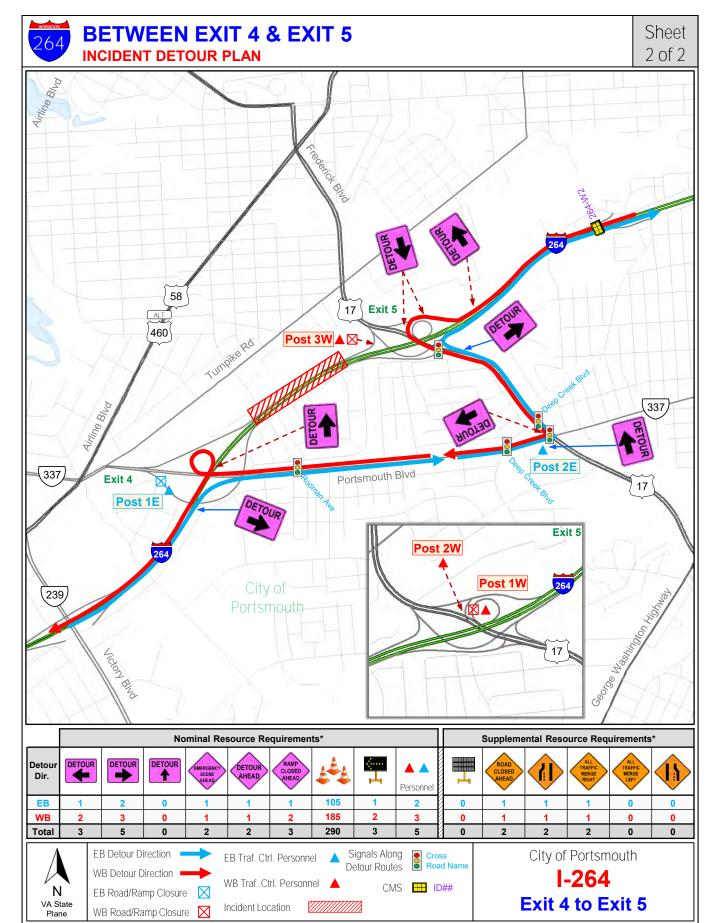
<sup>\*</sup> Control Type: Remote or On-Site







<sup>\*\*</sup> C = Coordinated; U = Uncoordinated; TBC = Time-Base Coordinated









#### TRAFFIC CONTROL POSTS

Post 1E – Close ramp indicated on map

Post 2E - Close ramp indicated on map

Post 3E – Facilitate left-turn traffic from US 17 (Frederick Blvd) SB onto Rte 337 (Portsmouth Blvd) EB

Post 4E – Facilitate left-turn traffic from Rte 337 (Portsmouth Blvd) EB onto Rte 141 (Effingham St) NB

#### **DETOUR ROUTING INSTRUCTIONS**

- Take Exit 5 to US 17 (Frederick Blvd) SB
- Continue along US 17 (Frederick Blvd) for 0.8 mi.
- Turn LEFT onto Rte 337 (Portsmouth Blvd) EB
- Continue along Rte 337 (Portsmouth Blvd) for 1.1 mi.
- Turn LEFT onto Rte 141 (Effingham St) NB
- Continue along Rte 141 (Effingham St) for 0.7 mi.
- Turn RIGHT onto Pavilion Dr
- Take immediate LEFT onto the I-295 EB access ramp

#### CHANGEABLE MESSAGE SIGNS\*\*\*\*

PCMS; I-264 EB, 1.0 mi. prior to Exit 5
Page 1: ROAD | CLOSED | AHEAD
Page 2: FOLLOW | DETOUR

CMS 264-E0, 264-E1

Page 1: ACCIDENT | ROAD CLOSED | AT EXIT 5

Page 2: USE | ALTERNATE | ROUTE

CMS R58-E1, 664-O2, 664-O3, 64-I1, 64-I2, PRTB-W2,

R17-N2

Page 1: ACCIDENT | I-264 E CLOSED | AT EXIT 5

Page 2: USE | ALTERNATE | ROUTE

## **I-264 WESTBOUND**

#### TRAFFIC CONTROL POSTS

Post 1W - Close ramp indicated on map

Post 2W – Close ramp indicated on map and facilitate leftturn traffic from Bart St WB onto Rte 141 (Effingham St) SB

Post 3W - Close ramp indicated on map

#### DETOUR ROUTING INSTRUCTIONS

- Take Exit 7 to Bart St WB
- Take immediate LEFT onto Rte 141 (Effingham St) SB
- Continue along Rte 141 (Effingham St) for 0.9 mi.
- Turn RIGHT onto Rte 337 (Portsmouth Blvd) WB
- Continue along Rte 337 (Portsmouth Blvd) for 1.1 mi.
- Turn RIGHT onto US 17 (Frederick Blvd) NB
- Continue along US 17 (Frederick Blvd) for 0.6 mi.
- Take RIGHT exit for the I-264 WB access ramp

### CHANGEABLE MESSAGE SIGNS\*\*\*\*

PCMS; I-264 WB, at Exit 8

Page 1: ROAD | CLOSED | AHEAD

Page 2: FOLLOW | DETOUR

CMS 264-W3, 264-W4, 264-W4A, 264-W5, 264-W6, 264-

W7, 264-W8

Page 1: ACCIDENT | ROAD CLOSED | AT EXIT 7

Page 2: USE | ALTERNATE | ROUTE

CMS 464-N3, 464-N2, 464-N1, 64-I2B, 64-I2C, 64-I2D, 64-

O1, 64-O2, 64-O3, 64-O4, 168BY-N1, DOMIN-N1

Page 1: ACCIDENT | I-264 W CLOSED | AT EXIT 7

Page 2: USE | ALTERNATE | ROUTE

#### COORDINATING AGENCIES

VDOT TOC – Hampton Roads	
Virginia State Police – Division 5	
Portsmouth ECC	

Intersection	Operated By	Control Type*	Operation Type**
I-264 EB off-ramp @ US 17 (Frederick Blvd)	City of Portsmouth		
Deep Creek Blvd @ US 17 (Frederick Blvd)	City of Portsmouth		
Rte 337 (Portsmouth Blvd) @ US 17 (Frederick Blvd)	City of Portsmouth		
Rte 337 (Portsmouth Blvd) @ Elm Ave	City of Portsmouth		
Rte 141 (George Washington Hwy) @ Rte 337 (Portsmouth Blvd)	City of Portsmouth		
Rte 141 (Effingham St) @ Lincoln St	City of Portsmouth		

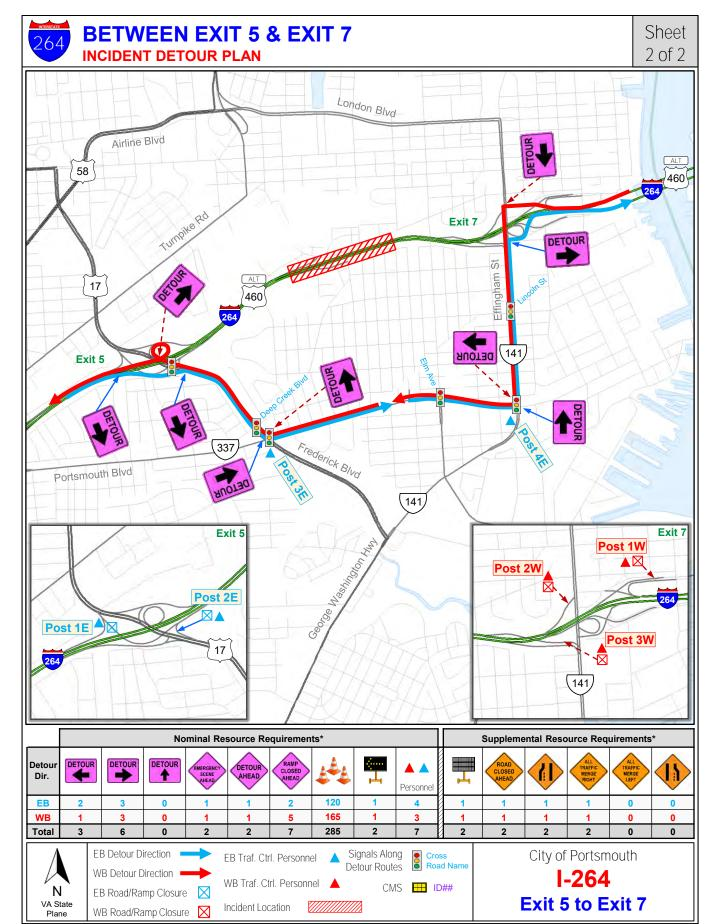
<sup>\*</sup> Control Type: Remote or On-Site

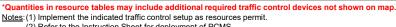
<sup>\*\*</sup> C = Coordinated; U = Uncoordinated; TBC = Time-Base Coordinated

















#### TRAFFIC CONTROL POSTS

Post 1E - Close ramp indicated on map

Post 2E - Close ramp indicated on map

Post 3E - Close ramp indicated on map

Post 4E – Close ramp indicated on map

Post 5E – Facilitate left-turn traffic from the I-264 EB offramp onto US 17 (Frederick Blvd) NB

#### DETOUR ROUTING INSTRUCTIONS (To I-264 EB) \*\*\*

- Take Exit 5 and keep LEFT to US 17 (Frederick Blvd) NB
- Continue along US 17 (Frederick Blvd) for 1.0 mi.
- Turn RIGHT onto US 58 (Airline Blvd) EB
- Continue along US 58 (Airline Blvd) for 0.9 mi.
- Take RIGHT exit for US 58 (Martin Luther King Fwy)
   FR
- Continue along US 58 (Martin Luther King Fwy) for 0.4 mi.
- Take exit for US 58 (Midtown Tunnel to Norfolk) EB
- Continue along US 58 (Midtown Tunnel to Norfolk) for 2.0 mi
- Take RIGHT exit for US 58/US 460/Rte 337 (Brambleton Ave) EB
- Continue along US 58/US 460/Rte 337 (Brambleton Ave) for 2.6 mi.
- Take RIGHT exit for the I-264 EB access ramp

## **I-264 WESTBOUND**

TRAFFIC CONTROL POSTS

Post 1W – Close ramp indicated on map Post 2W – Close ramp indicated on map

Post 3W – Facilitate left-turn traffic from US 58 (Airline Blvd) WB onto US 17 (Frederick Blvd) SB

#### DETOUR ROUTING INSTRUCTIONS (To I-264 WB) \*\*\*

- Take Exit 11B to US 58/US 460/Rte 337 (Brambleton Ave) WB
- Continue along US 58/US 460/Rte 337 (Brambleton Ave) for 2.6 mi.
- Take RIGHT exit for US 58 (Midtown Tunnel to Portsmouth) WB
- Continue along US 58 (Midtown Tunnel to Portsmouth) for 1.4 mi.
- Take LEFT exit for US 58 (Martin Luther King Fwy)
   SB and keep LEFT to remain on US 58 (Martin Luther King Fwy)
   SB
- Continue along US 58 (Martin Luther King Fwy) for 0.7 mi
- Take RIGHT exit for US 58 (London Blvd) WB
- Continue along US 58 (London Blvd) for 0.9 mi.
- Turn LEFT onto US 17 (Frederick Blvd) SB
- Continue along US 17 (Frederick Blvd) for 0.7 mi.
- Take RIGHT exit and keep RIGHT for the I-264 WB access ramp









## DETOUR ROUTING INSTRUCTIONS (I-264 EB to I-464 SB) \*\*\*

- Take Exit 5 and keep LEFT to US 17 (Frederick Blvd)
- Continue along US 17 (Frederick Blvd) for 1.0 mi.
- Turn RIGHT onto US 58 (Airline Blvd) EB
- Continue along US 58 (Airline Blvd) for 0.9 mi.
- Take RIGHT exit for US 58 (Martin Luther King Fwy)
- Continue along US 58 (Martin Luther King Fwy) for
- Take exit for US 58 (Midtown Tunnel to Norfolk) EB
- Continue along US 58 (Midtown Tunnel to Norfolk) for 2.0 mi.
- Take RIGHT exit for US 58/US 460/Rte 337 (Brambleton Ave) EB
- Continue along US 58/US 460/Rte 337 (Brambleton Ave) for 1.4 mi.
- Turn RIGHT onto St Pauls Blvd SB
- Continue along St Pauls Blvd for 0.4 mi.
- Turn LEFT onto the I-264 WB access ramp (Market St) SB
- Continue along I-264 WB for 0.7 mi.
- Take RIGHT exit for the I-464 SB access ramp

#### **DETOURS OCCUR SIMULTANEOUSLY \*\*\***

#### CHANGEABLE MESSAGE SIGNS\*\*\*\*

PCMS; I-264 EB, 1.0 mi. prior to Exit 5 Page 1: ROAD | CLOSED | AHEAD Page 2: FOLLOW | DETOUR

CMS 264-E2, I-264 EB at MM 5.59 Page 1: ROAD | CLOSED | AHEAD Page 2: USE | ALTERNATE | ROUTE

CMS 264-E0, 264-E1

Page 1: ACCIDENT | ROAD CLOSED | AT EXIT 7

Page 2: USE | ALTERNATE | ROUTE

CMS R58-E1, 664-O2, 664-O3, 64-I1, 64-I2, PRTB-W2,

R17-N2

Page 1: ACCIDENT | I-264 E CLOSED | AT EXIT 7

Page 2: USE | ALTERNATE | ROUTE

# **I-264 WESTBOUND**

#### DETOUR ROUTING INSTRUCTIONS (I-464 NB to I-264 WB) \*\*\*

- Take Exit 6B to I-264 EB
- Continue along I-264 EB for 0.7 mi. and keep LEFT to Market St NB
- Continue along Market St for 0.5 mi.
- Turn RIGHT onto St Pauls Blvd NB
- Continue along St Pauls Blvd for 0.4 mi.
- Turn LEFT onto US 58/US 460/Rte 337 (Brambleton Ave) WB
- Continue along US 58/US 460/Rte 337 (Brambleton Ave) for 1.6 mi.
- Take RIGHT exit for US 58 (Midtown Tunnel to Portsmouth) WB
- Continue along US 58 (Midtown Tunnel to Portsmouth) for 1.4 mi.
- Take LEFT exit for US 58 (Martin Luther King Fwy) SB and keep LEFT to remain on US 58 (Martin Luther King Fwy) SB
- Continue along US 58 (Martin Luther King Fwy) for
- Take RIGHT exit for US 58 (London Blvd) WB
- Continue along US 58 (London Blvd) for 0.9 mi.
- Turn LEFT onto US 17 (Frederick Blvd) SB
- Continue along US 17 (Frederick Blvd) for 0.7 mi.
- Take RIGHT exit and keep RIGHT for the I-264 WB access ramp

#### **DETOURS OCCUR SIMULTANEOUSLY \*\*\***

# CHANGEABLE MESSAGE SIGNS\*\*\*\*

CMS 264-W4, I-264 WB at MM 9.93

Page 1: ROAD | CLOSED | AHEAD

Page 2: FOLLOW | DETOUR

CMS 264-W3, 264-W5, 264-W6, 264-W7, 264-W8

Page 1: ACCIDENT | ROAD CLOSED | AT EXIT 8

Page 2: USE | ALTERNATE | ROUTE

CMS 464-N3, 464-N2, 464-N1, 64-I2B, 64-I2C, 64-I2D, 64-O1, 64-O2, 64-O3, 64-O4, 64-I2B, 64-I2C, 64-I2D, 64-O13, 64-O14, 64-O15, 64-O16, 64-I15, 64-I16, 168BY-N1,

DOMIN-N1

Page 1: ACCIDENT | I-264 W CLOSED | AT EXIT 8

Page 2: USE | ALTERNATE | ROUTE











# **COORDINATING AGENCIES**

VDOT TOC – Hampton Roads	City of Norfolk Emergency Communications	
Virginia State Police – Division 5		
Portsmouth ECC		

Intersection	Operated By	Control Type*	Operation Type**
US 17 (Frederick Blvd) @ I-264 EB off-ramp	City of Portsmouth		
US 17 (Frederick Blvd) @ Rte 337 (Turnpike Rd)	City of Portsmouth		
US 17 (Frederick Blvd) @ Scott St	City of Portsmouth		
US 17 (Frederick Blvd) @ Hamilton Ave	City of Portsmouth		
US 17 (Frederick Blvd) @ Bart St	City of Portsmouth		
US 17 (Frederick Blvd) @ US 58 (Airline Blvd)	City of Portsmouth		
US 58 (Airline Blvd) @ High St	City of Portsmouth		
US 58 (London Blvd) @ Mount Vernon Ave	City of Portsmouth		
US 58 (London Blvd) @ Broad St	City of Portsmouth		
US 58/US 460/Rte 337 (Brambleton Ave) @ Colley Ave	City of Norfolk	Remote	С
US 58/US 460/Rte 337 (Brambleton Ave) @ 2 <sup>nd</sup> St	City of Norfolk	Remote	С
US 58/US 460/Rte 337 (Brambleton Ave) @ Botetourt St	City of Norfolk	Remote	С
US 58/US 460/Rte 337 (Brambleton Ave) @ Yarmouth St	City of Norfolk	Remote	С
US 58/US 460/Rte 337 (Brambleton Ave) @ Duke St	City of Norfolk	Remote	С
US 58/US 460/Rte 337 (Brambleton Ave) @ Boush St	City of Norfolk	Remote	С
US 58/US 460/Rte 337 (Brambleton Ave) @ Granby St	City of Norfolk	Remote	С
US 58/US 460/Rte 337 (Brambleton Ave) @ Monticello Ave	City of Norfolk	Remote	С
US 58/US 460/Rte 337 (Brambleton Ave) @ St Pauls Blvd	City of Norfolk	Remote	С
US 58/US 460/Rte 337 (Brambleton Ave) @ Church St	City of Norfolk	Remote	С
US 58/US 460/Rte 337 (Brambleton Ave) @Tidewater Dr	City of Norfolk	Remote	С
US 58/US 460/Rte 337 (Brambleton Ave) @ Park Ave	City of Norfolk	Remote	С

<sup>\*</sup> Control Type: Remote or On-Site










<sup>\*\*</sup> C = Coordinated; U = Uncoordinated; TBC = Time-Base Coordinated





**EB** Detour Direction WB Detour Direction WB Traf. Ctrl. Personnel EB Road/Ramp Closure

WB Road/Ramp Closure

EB Traf. Ctrl. Personnel

Incident Location




CMS



**Ⅲ** ID##

Cities of Portsmouth & Norfolk

**I-264** Exit 7 to Exit 8









## TRAFFIC CONTROL POSTS

Post 1E - Close ramp indicated on map

Post 2E - Close ramp indicated on map

Post 3E - Close ramp indicated on map

Post 4E – Facilitate left-turn traffic from the I-264 EB offramp onto US 17 (Frederick Blvd) NB

Post 5E – Facilitate left-turn traffic from Rte 407 (E Berkley Ave) WB onto S Main St SB

Post 6E – Facilitate left-turn traffic from S Main St SB onto the I-464 SB access ramp

### DETOUR ROUTING INSTRUCTIONS (To I-264 EB) \*\*\*

- Take Exit 5 and keep LEFT to US 17 (Frederick Blvd) NB
- Continue along US 17 (Frederick Blvd) for 1.0 mi.
- Turn RIGHT onto US 58 (Airline Blvd) EB
- Continue along US 58 (Airline Blvd) for 0.9 mi.
- Take RIGHT exit for US 58 (Martin Luther King Fwy)
   FB
- Continue along US 58 (Martin Luther King Fwy) for 0.4 mi
- Take exit for US 58 (Midtown Tunnel to Norfolk) EB
- Continue along US 58 (Midtown Tunnel to Norfolk) for 2 0 mi
- Take RIGHT exit for US 58/US 460/Rte 337 (Brambleton Ave) EB
- Continue along US 58/US 460/Rte 337 (Brambleton Ave) for 2.6 mi.
- Take RIGHT exit for the I-264 EB access ramp

# **I-264 WESTBOUND**

# TRAFFIC CONTROL POSTS

Post 1W - Close ramp indicated on map

Post 2W - Close ramp indicated on map

Post 3W - Close ramp indicated on map

Post 4W – Facilitate left-turn traffic from US 58 (Airline Blvd) WB onto US 17 (Frederick Blvd) SB

Post 5W – Facilitate left-turn traffic from Rte 407 (E Indian River Rd) EB onto Wilson Rd EB

Post 6W – Facilitate left-turn traffic from Wilson Rd EB onto US 460 (Compostella Rd) WB

### DETOUR ROUTING INSTRUCTIONS (To I-264 WB) \*\*\*

- Take Exit 11B to US 58/US460/Rte 337
- (Brambleton Ave) WB
- Continue along US 58/US 460/Rte 337 (Brambleton Ave) for 2.6 mi.
- Take RIGHT exit for US 58 (Midtown Tunnel to Portsmouth) WB
- Continue along US 58 (Midtown Tunnel to Portsmouth) for 1.4 mi.
- Take LEFT exit for US 58 (Martin Luther King Fwy)
   SB and keep LEFT to remain on US 58 (Martin Luther King Fwy)
   SB
- Continue along US 58 (Martin Luther King Fwy) for 0.7 mi.
- Take RIGHT exit for US 58 (London Blvd) WB
- Continue along US 58 (London Blvd) for 0.9 mi.
- Turn LEFT onto US 17 (Frederick Blvd) SB
- Continue along US 17 (Frederick Blvd) for 0.7 mi.
- Take RIGHT exit and keep RIGHT for the I-264 WB access ramp









#### DETOUR ROUTING INSTRUCTIONS (I-264 EB to I-464 SB) \*\*\*

- Take Exit 5 and keep LEFT to US 17 (Frederick Blvd) NB
- Continue along US 17 (Frederick Blvd) for 1.0 mi.
- Turn RIGHT onto US 58 (Airline Blvd) EB
- Continue along US 58 (Airline Blvd) for 0.9 mi.
- Take RIGHT exit for US 58 (Martin Luther King Fwy)
- Continue along US 58 (Martin Luther King Fwy) for 0.4 mi
- Take exit for US 58 (Midtown Tunnel to Norfolk) EB
- Continue along US 58 (Midtown Tunnel to Norfolk) for 2.0 mi.
- Take RIGHT exit for US 58/US 460/Rte 337 (Brambleton Ave) EB
- Continue along US 58/US 460/Rte 337 (Brambleton Ave) for 2.7 mi.
- US 58/US 460/Rte 337 (Brambleton Ave) becomes US 460 (Campostella Rd); continue along US 460 (Campostella Rd) EB for 0.9 mi.
- · Turn RIGHT onto Wilson Rd SB
- Continue along Wilson Rd for 0.2 mi.
- Turn RIGHT onto Rte 407 (E Indian River Rd) WB
- Continue along Rte 407 (E Indian River Rd) for 0.4 mi.
- Rte 407 (E Indian River Rd) becomes Rte 407 (E Berkley Ave); continue along Rte 407 (E Berkley Ave) WB for 0.9 mi.
- Turn LEFT onto the I-464 SB access ramp

#### **DETOURS OCCUR SIMULTANEOUSLY \*\*\***

## **CHANGEABLE MESSAGE SIGNS\*\*\*\***

PCMS; I-264 EB, 1.0 mi. prior to Exit 5 Page 1: ROAD | CLOSED | AHEAD Page 2: FOLLOW | DETOUR

CMS 264-E0, 264-E1, 264-E2

Page 1: ACCIDENT | ROAD CLOSED | AT EXIT 8

Page 2: USE | ALTERNATE | ROUTE

CMS 464-N3, 464-N2, 464-N1

Page 1: ACCIDENT | ROAD CLOSED| AT I-264 EAST

Page 2: USE | ALTERNATE | ROUTE

CMS R58-E1, 664-O2, 664-O3, 64-I1, 64-I2, PRTB-W2, R17-N2, 64-I2B, 64-I2C, 64-I2D, 64-O1, 64-O2, 64-O3, 64-O4, 64-I2B, 64-I2C, 64-I2D168BY-N1, DOMIN-N1

Page 1: ACCIDENT | I-264 E CLOSED | AT EXIT 8

Page 2: USE | ALTERNATE | ROUTE

## **I-264 WESTBOUND**

#### DETOUR ROUTING INSTRUCTIONS (I-464 NB to I-264 WB) \*\*\*

- Take Exit 5 to S Main St NB
- Continue along S Main St for 0.3 mi.
- Turn RIGHT onto Rte 407 (E Berkley Ave) EB
- Continue along Rte 407 (E Berkley Ave) for 0.7 mi.
- Rte 407 (E Berkley Ave) becomes Rte 407 (E Indian River Rd); continue along Rte 407 (E Indian River Rd) EB for 0.4 mi.
- Turn LEFT onto Wilson Rd EB
- Continue along Wilson Rd for 0.2 mi.
- Turn LEFT onto US 460 (Compostella Rd) WB
- Continue along US 460 (Campostella Rd) for 0.9 mi.
- US 460 (Campostella Rd) becomes US 58/US 460/Rte 337 (Brambleton Ave); continue along US 58/US460/Rte 337 (Brambletone Ave) WB for 2.8 mi.
- Take RIGHT exit for US 58 (Midtown Tunnel to Portsmouth) WB
- Continue along US 58 (Midtown Tunnel to Portsmouth) for 1.4 mi.
- Take LEFT exit for US 58 (Martin Luther King Fwy)
   SB and keep LEFT to remain on US 58 (Martin Luther King Fwy)
   SB
- Continue along US 58 (Martin Luther King Fwy) for 0.7 mi
- Take RIGHT exit for US 58 (London Blvd) WB
- Continue along US 58 (London Blvd) for 0.9 mi.
- Turn LEFT onto US 17 (Frederick Blvd) SB
- Continue along US 17 (Frederick Blvd) for 0.7 mi.
- Take RIGHT exit and keep RIGHT for the I-264 WB access ramp

#### **DETOURS OCCUR SIMULTANEOUSLY \*\*\***

## CHANGEABLE MESSAGE SIGNS\*\*\*\*

CMS 264-W4, 264-W4A

Page 1: ROAD | CLOSED | AHEAD

Page 2: FOLLOW | DETOUR

CMS 264-W3, 264-W5, 264-W6, 264-W7, 264-W8

Page 1: ACCIDENT | ROAD CLOSED | AT EXIT 9

Page 2: USE | ALTERNATE | ROUTE

CMS 64-O13, 64-O14, 64-O15, 64-O16, 64-I15, 64-I16

Page 1: ACCIDENT | I-264 W CLOSED | AT EXIT 9


Page 2: USE | ALTERNATE | ROUTE













## **COORDINATING AGENCIES**

VDOT TOC – Hampton Roads	Portsmouth ECC	
Virginia State Police – Division 5	City of Norfolk Emergency	
	Communications	
City of Chesapeake Emergency		
Communications		

Intersection	Operated By	Control Type*	Operation Type**
US 17 (Frederick Blvd) @ I-264 EB off-ramp	City of Portsmouth		
US 17 (Frederick Blvd) @ Rte 337 (Turnpike Rd)	City of Portsmouth		
US 17 (Frederick Blvd) @ Scott St	City of Portsmouth		
US 17 (Frederick Blvd) @ Hamilton Ave	City of Portsmouth		
US 17 (Frederick Blvd) @ Bart St	City of Portsmouth		
US 17 (Frederick Blvd) @ US 58 (Airline Blvd)	City of Portsmouth		
US 58 (Airline Blvd) @ High St	City of Portsmouth		
US 58 (London Blvd) @ Mount Vernon Ave	City of Portsmouth		
US 58 (London Blvd) @ Broad St	City of Portsmouth		
US 58/US 460/Rte 337 (Brambleton Ave) @ Colley Ave	City of Norfolk	Remote	С
US 58/US 460/Rte 337 (Brambleton Ave) @ 2nd St	City of Norfolk	Remote	С
US 58/US 460/Rte 337 (Brambleton Ave) @ Botetourt St	City of Norfolk	Remote	С
US 58/US 460/Rte 337 (Brambleton Ave) @ Yarmouth St	City of Norfolk	Remote	С
US 58/US 460/Rte 337 (Brambleton Ave) @ Duke St	City of Norfolk	Remote	С
US 58/US 460/Rte 337 (Brambleton Ave) @ Boush St	City of Norfolk	Remote	С
US 58/US 460/Rte 337 (Brambleton Ave) @ Granby St	City of Norfolk	Remote	С
US 58/US 460/Rte 337 (Brambleton Ave) @ Monticello Ave	City of Norfolk	Remote	С
US 58/US 460/Rte 337 (Brambleton Ave) @ St Pauls Blvd	City of Norfolk	Remote	С
US 58/US 460/Rte 337 (Brambleton Ave) @ Church St	City of Norfolk	Remote	С
US 58/US 460/Rte 337 (Brambleton Ave) @Tidewater Dr	City of Norfolk	Remote	С
US 58/US 460/Rte 337 (Brambleton Ave) @ Park Ave	City of Norfolk	Remote	С
S Main St @ W Berkley Ave	City of Norfolk	Remote	С
Rte 407 (E Berkley Ave) @ Fauquier St	City of Norfolk	Remote	С
Rte 407 (E Berkley Ave) @ Marsh St	City of Norfolk	Remote	С
Rte 407 (E Indian River Rd) @ Wilson Rd	City of Norfolk	Remote	С
Wilson Rd @ US 460 (Campostella Rd)	City of Norfolk	Remote	С
US 460 (Campostella Rd) @ Fillmore St	City of Norfolk	Remote	С
US 460 (Campostella Rd) @ Kimball Ter	City of Norfolk	Remote	С

<sup>\*</sup> Control Type: Remote or On-Site



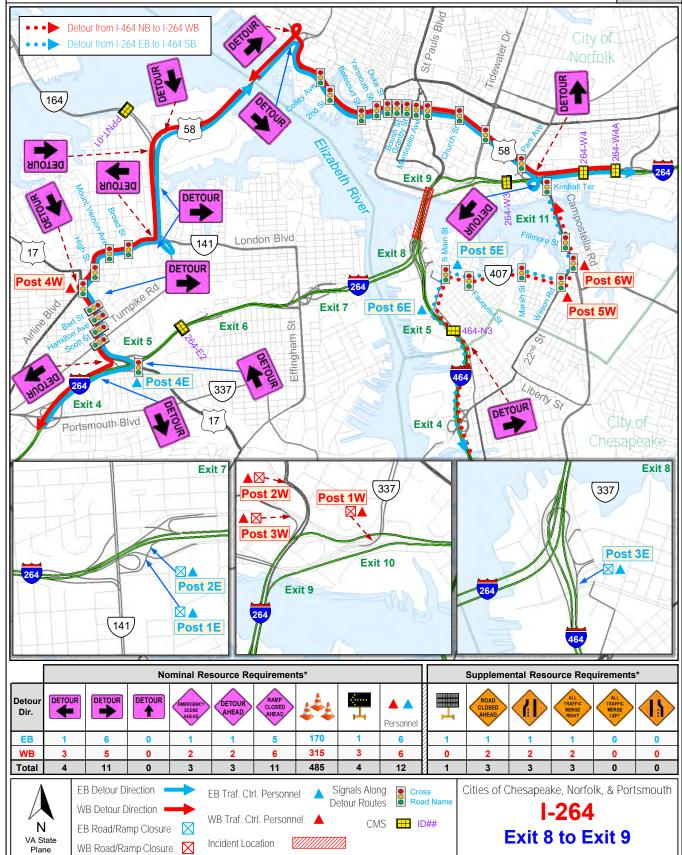






<sup>\*\*</sup> C = Coordinated; U = Uncoordinated; TBC = Time-Base Coordinated

Sheet 4 of 4









# I-664 SOUTHBOUND

### **I-664 NORTHBOUND**

### TRAFFIC CONTROL POSTS

# Post 1S – Close ramp indicated on map

Post 2S - Close ramp indicated on map

Post 3S - Close ramp indicated on map

Post 4S - Close ramp indicated on map

Post 5S - Close ramp indicated on map

#### **DETOUR ROUTING INSTRUCTIONS**

- All I-664 SB traffic prior to MMMBT will be diverted to HRBT
- Motorists whose destination is before Exit 7 will be allowed to continue to their destination

#### CHANGEABLE MESSAGE SIGNS\*\*\*\*

CMS 664-05

Page 1: ROAD | CLOSED | AHEAD Page 2: ALL TRAFFIC | MUST EXIT

CMS 664-06

Page 1: ROAD | CLOSED | AT EXIT 5
Page 2: LOCAL | TRAFFIC | ONLY

CMS 664-07

Page 1: ACCIDENT | I-664 MMMBT | CLOSED

Page 2: LOCAL | TRAFFIC | ONLY CMS 64-E1, 64-E2, 64-E5, 64-E6

Page 1: ACCIDENT | I-664 MMMBT | CLOSED Page 2: ALTERNATE | ROUTE | I-64 HRBT

CMS 64-O25, 64-O26, LSAL-N1, LSAL-S1, ARM-N1, MAG-S1, HRCP-W1, HUNT-S2, HUNT-S1, 23rd-N1, 34th-RP,

R17-S4

Page 1: ACCIDENT | I-664 MMMBT | CLOSED

Page 2: USE | ALTERNATE | ROUTE

# TRAFFIC CONTROL POSTS

Post 1N – Close ramp indicated on map

Post 2N – Close ramp indicated on map

Post 3N - Close ramp indicated on map

Post 4N - Close ramp indicated on map

#### **DETOUR ROUTING INSTRUCTIONS**

- All I-664 NB traffic on the south side of MMMBT will be diverted to HRBT
- Motorists whose destination is before Exit 8 will be allowed to continue to their destination

#### CHANGEABLE MESSAGE SIGNS\*\*\*\*

CMS 664-I4; I-664 NB at MM 12.9

Page 1: ACCIDENT | I-664 MMMBT | CLOSED

Page 2: LOCAL | TRAFFIC | ONLY

CMS 664-I3, 664-I2, 664-I1

Page 1: ACCIDENT | I-664 MMMBT | CLOSED

Page 2: USE | ALTERNATE | ROUTE

CMS 164-W1, 164-W2, 164-W3, R58-E1, AIRLN-W1, 264-

W1, 264-W1A, 264-W2, 64-I1, 64-I2, 168BY-N1
Page 1: ACCIDENT | I-664 MMMBT | CLOSED
Page 2: ALTERNATE | ROUTE | I-64 HRBT

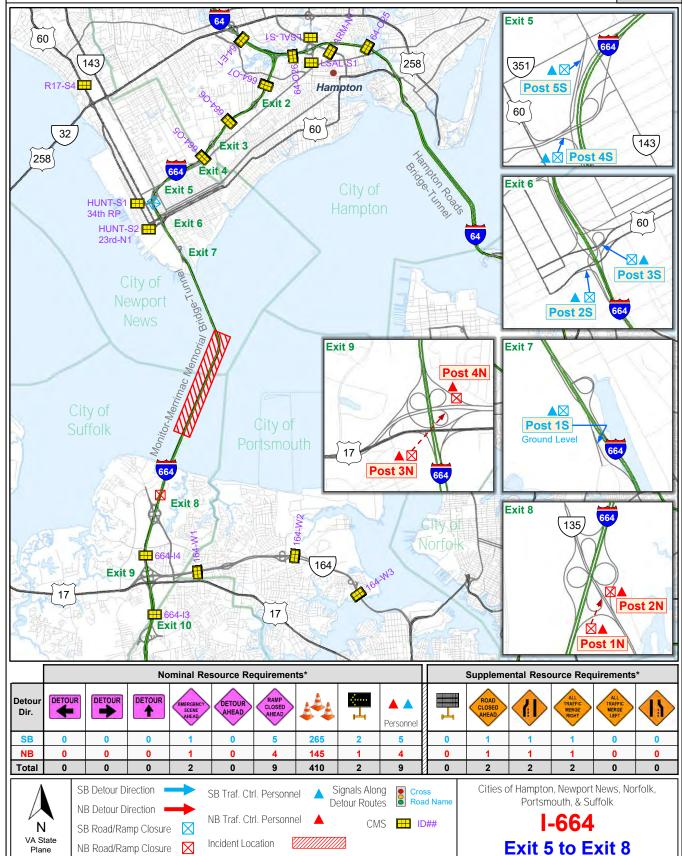
### **COORDINATING AGENCIES**

VDOT TOC - Hampton Roads	City of Newport News Communications	City of Suffolk ECC
	Division (PD)	
Virginia State Police – Division 5	City of Norfolk Emergency	City of Hampton Communications
	Communications	Center
Portsmouth ECC		















#### **I-664 SOUTHBOUND**

#### TRAFFIC CONTROL POSTS

Post 1S - Close ramp indicated on map

Post 2S - Close ramp indicated on map Post 3S - Close ramp indicated on map

Post 4S – Facilitate left-turn traffic from US 13 NB/US 460 ALT (W Military Way) WB onto US 13 NB/US 460 (S Military Hwy) EB

#### DETOUR ROUTING INSTRUCTIONS (To I-64 EB)\*\*\*

- Take Exit 13B to US 13 / US 58 (W Military Hwy) EB
- Continue along US 13 / US 58 (W Military Hwy) for
- Turn RIGHT onto US 13 / US 460 ALT (W Military
- Continue along W Military Way for 0.2 mi.
- Turn LEFT onto US 13 / US 460 (S Military Hwy) EB
- Continue along S Military Hwy for 2.9 mi.
- Turn RIGHT onto the I-64 EB access ramp

#### DETOUR ROUTING INSTRUCTIONS (To I-264 EB)\*\*\*

- Take Exit 13B to US 13 / US 58 (W Military Hwy) EB
- Continue along W Military Hwy for 0.6 mi.
- US 13 / US 58 (W Military Hwy) EB becomes US 58 (Airline Blvd); continue along Airline Blvd for 2.0 mi.
- Turn RIGHT onto Greenwood Dr EB
- Continue along Greenwood Dr EB for 0.5 mi.
- Take RIGHT exit for the I-264 EB access ramp

#### \*\*\* DETOUR OCCURS SIMULTANEOUSLY

#### CHANGEABLE MESSAGE SIGNS\*\*\*\*

CMS 664-O2: I-664 SB at MM 17.5

Page 1: ROAD | CLOSED | AHEAD

Page 2: FOLLOW | DETOUR

CMS 664-O3, 664-O4, 664-O5, 664-O6, 664-O7, MBT SB

MM 7.3, MBT SB MM 9.7

Page 1: ACCIDENT | ROAD CLOSED | AT EXIT 13

Page 2: USE | ALTERNATE | ROUTE

CMS 64-E1, 64-E2, 64-O25, 64-O26, 164-W1, 164-W2, 164-W3, MAG-S1, HRCP-W1, LSAL-N1, LSAL-S1, ARM-N1,

ABDN-N1, ABDN-S1, R17-S4

Page 1: ACCIDENT | I-664 S CLOSED | AT EXIT 13

Page 2: USE | ALTERNATE | ROUTE

CMS R58-E1

Page 1: ACCIDENT | I-664 S CLOSED | AHEAD

Page 2: FOLLOW | DETOUR

#### **I-664 NORTHBOUND**

#### TRAFFIC CONTROL POSTS

Post 1N – Facilitate left-turn traffic from US 13 / US 460 ALT (W Military Hwy) EB onto US 13 / US 58 WB (W Military Hwy)

Post 2N – Facilitate left-turn traffic from the I-64 NB off-ramp onto US 13 / US 460 (S Military Hwy) WB

Post 3N – Facilitate left-turn traffic from Greenwood Dr NB onto US 58 (Airline Blvd) WB

#### DETOUR ROUTING INSTRUCTIONS (From I-64 NB)\*\*\*

- Take Exit 297 to US 13 / US 460 (S Military Hwy) WB
- Continue along US 13 / US 460 (S Military Hwy) for
- Turn RIGHT onto US 13 / US 460 ALT (W Military
- Continue along W Military Hwy for 0.2 mi.
- Turn LEFT onto US 13 / US 58 (W Military Hwy) WB
- Continue along W Military Hwy for 0.4 mi.
- Take RIGHT exit for the I-664 NB access ramp

#### DETOUR ROUTING INSTRUCTIONS (From I-264 SB)\*\*\*

- Take Exit 2A to Greenwood Dr NB
- Continue along Greenwood Dr for 0.3 mi.
- Turn LEFT onto US 58 (Airline Blvd) WB
- Continue along US 58 (Airline Blvd) which becomes US 13 / US 58 (W Military Hwy) for 2.5 mi.
- Take RIGHT exit for the I-664 NB access ramp

#### \*\*\* DETOUR OCCURS SIMULTANEOUSLY

#### CHANGEABLE MESSAGE SIGNS\*\*\*\*

PCMS I-664 NB, 1.5 mi. prior to Exit 13A

Page 1: ROAD | CLOSED | AHEAD

Page 2: FOLLOW | DETOUR

CMS 264-W1; 64-I1

Page 1: ACCIDENT | I-664 N CLOSED | AHEAD

Page 2: DETOUR | USE | EXIT 2B

CMS AIRLN-W1

Page 1: ACCIDENT | I-664 N CLOSED | AT EXIT 15

Page 2: USE | ALTERNATE | ROUTE

CMS 64-W1A, 264-W2, 64-I2

Page 1: ACCIDENT | I-664 N CLOSED | AT EXIT 15

Page 2: USE | ALTERNATE | ROUTE


CMS AIRLN-W1, 264-W1, 264-W1A, 264-W2, 64-I2 Page 1: ACCIDENT | I-664 N CLOSED | AT EXIT 15

Page 2: USE | ALTERNATE | ROUTE









## **COORDINATING AGENCIES**

VDOT TOC - Hampton Roads	Portsmouth ECC	
Virginia State Police – Division 5		
City of Chesapeake Emergency		
Communications		

Intersection	Operated By	Control Type*	Operation Type**
US 58 (Airline Blvd) @ Rte 191 (Jolliff Rd)	City of Chesapeake	Remote	U
US 58 (Airline Blvd) @ Maplefield Dr	City of Chesapeake	Remote	U
US 58 (Airline Blvd) @ Ahoy Dr	City of Chesapeake	Remote	U
US 58 (Airline Blvd) @ Greenwood Dr	City of Portsmouth		
Greenwood Dr @ Garwood Ave	City of Portsmouth		
US 13/US 460 (S Military Hwy) @ US 460 (W Military Hwy)	City of Chesapeake	Remote	U
US 13/US 460 (S Military Hwy) @ I-64 SB off-ramp	City of Chesapeake	Remote	U
US 13/US 460 (S Military Hwy) @ Cavalier Blvd	City of Chesapeake	Remote	U

<sup>\*</sup> Control Type: Remote or On-Site

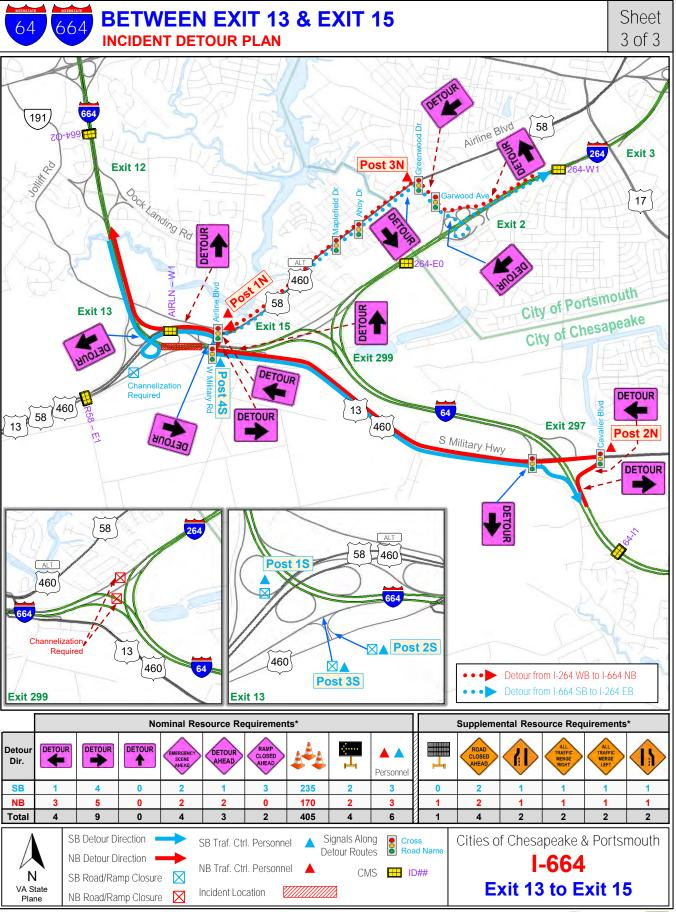








<sup>\*\*</sup> C = Coordinated; U = Uncoordinated; TBC = Time-Base Coordinated









#### **BETWEEN COLLEGE DR & TOWNE POINT RD** 164) **INCIDENT DETOUR PLAN**

Sheet 1 of 3

#### **RTE 164 EASTBOUND**

TRAFFIC CONTROL POSTS

Post 1E - Close ramp indicated on map

Post 2E - Close ramp indicated on map

Post 3E - Close ramp indicated on map

Post 4E – Facilitate left-turn traffic from Rte 135 (College Dr) SB onto US 17 (Western Branch Blvd) EB

Post 5E – Facilitate left-turn traffic from US 17 (Western Branch Blvd) EB onto Poplar Hill Rd NB

#### DETOUR ROUTING INSTRUCTIONS (From US 17 SB)\*\*\*

- Stay on US 17 (Bridge Rd) SB; US 17 (Bridge Rd) becomes US 17 (Western Branch Blvd)
- Continue along US 17 (Bridge Rd/Western Branch Blvd) for 2.4 mi.
- Turn LEFT onto Poplar Hill Rd NB; Poplar Hill Rd becomes Towne Point Rd
- Continue along Poplar Hill Rd/Towne Point Rd for 0.5
- Take RIGHT exit for the Rte 164 (Western Fwy) EB access ramp

#### DETOUR ROUTING INSTRUCTIONS (From I-664 SB)\*\*\*

- Take Exit 8B to Rte 135 (College Dr) SB
- Continue along Rte 135 (College Dr) for 1.5 mi.
- Turn LEFT onto US 17 (Western Branch Blvd) SB
- Continue along US 17 (Western Branch Blvd) for 1.2
- Turn LEFT onto Poplar Hill Rd NB; Poplar Hill Rd becomes Towne Point Rd
- Continue along Poplar Hill Rd/Towne Point Rd for 0.5
- Take RIGHT exit for the Rte 164 (Western Fwy) EB access ramp

#### DETOUR ROUTING INSTRUCTIONS (From I-664 NB)\*\*\*

- Take Exit 9B to US 17 (Bridge Rd); keep RIGHT at fork to US 17 (Bridge Rd) SB
- US 17 (Bridge Rd) becomes US 17 (Western Branch Blvd); continue along US 17 (Bridge Rd/Western Branch Blvd) for 1.5 mi.
- Turn LEFT onto Poplar Hill Rd NB; Poplar Hill Rd becomes Towne Point Rd
- Continue along Poplar Hill Rd/Towne Point Rd for 0.5
- Take RIGHT exit for the Rte 164 (Western Fwy) EB access ramp

\*\*\*DETOURS OCCUR SIMULTANEOUSLY

#### **RTE 164 WESTBOUND**

TRAFFIC CONTROL POSTS

Post 1W - Close ramp indicated on map

Post 2W - Close ramp indicated on map and facilitate leftturn traffic from Rte 164 (Western Fwy) WB offramp onto Towne Point Rd SB

Post 3W – Facilitate left-turn traffic from US 17 (Bridge Rd) NB onto the I-664 SB on-ramp

#### DETOUR ROUTING INSTRUCTIONS (To US 17 NB)\*\*\*

- Take RIGHT exit for Towne Point Rd; keep LEFT at fork for Towne Point Rd SB
- Towne Point Rd becomes Poplar Hill Rd; continue along Towne Point Rd / Poplar Hill Rd for 0.6 mi.
- Turn RIGHT onto US 17 (Western Branch Blvd) NB
- US 17 (Western Branch) becomes US 17 (Bridge Rd)

#### DETOUR ROUTING INSTRUCTIONS (To I-664 SB)\*\*\*

- Take RIGHT exit for Towne Point Rd; keep LEFT at fork for Towne Point Rd SB
- Towne Point Rd becomes Poplar Hill Rd; continue along Towne Point Rd / Poplar Hill Rd for 0.6 mi.
- Turn RIGHT onto US 17 (Western Branch Blvd) NB
- US 17 (Western Branch Blvd) becomes US 17 (Bridge Rd); continue along US 17 (Bridge Rd/Western Branch Blvd) for 1.8 mi.
- Turn LEFT for the I-664 SB access ramp

#### DETOUR ROUTING INSTRUCTIONS (To I-664 NB)\*\*\*

- Take RIGHT exit for Towne Point Rd; keep LEFT at fork for Towne Point Rd SB
- Towne Point Rd becomes Poplar Hill Rd; continue along Towne Point Rd / Poplar Hill Rd for 0.6 mi.
- Turn RIGHT onto US 17 (Western Branch Blvd) NB
- Continue along US 17 (Western Branch Blvd) for 1.2 mi.
- Turn RIGHT onto Rte 135 (College Dr) NB
- Continue along Rte 135 (College Dr) for 1.4 mi.
- Take RIGHT exit for the I-664 NB access ramp

\*\*\* DETOURS OCCUR SIMULTANEOUSLY









## **BETWEEN COLLEGE DR & TOWNE POINT RD**

**INCIDENT DETOUR PLAN** 

Sheet 2 of 3

#### **RTE 164 EASTBOUND**

CHANGEABLE MESSAGE SIGNS\*\*\*\*

PCMS; Rte 164 EB, 0.5 mi. prior to Rte 135

Page 1: ROAD | CLOSED | AHEAD

Page 2: FOLLOW | DETOUR

PCMS; US 17 SB, 0.5 mi. prior to Rte 626

Page 1: ACCIDENT | RTE 164 | CLOSED

Page 2: USE | ALT | ROUTE

CMS 664-I1, 664-I2

Page 1: RTE 164 E | CLOSED | AT EXIT 9

Page 2: RAMP | TO RTE 164 E | CLOSED

CMS 664-I3

Page 1: RTE 164 E | CLOSED | AHEAD

Page 2: FOLLOW | DETOUR | ON EXIT RAMP

CMS 664-O4, 664-O5

Page 1: RTE 164 E | CLOSED | AT EXIT 9

Page 2: ALT ROUTE | USE EXIT 8B | TO RTE 135 S

#### **RTE 164 WESTBOUND**

CHANGEABLE MESSAGE SIGNS\*\*\*\*

CMS 164-W2; Rte 164 WB prior to Cedar Ln

Page 1: ROAD | CLOSED | AHEAD

Page 2: FOLLOW | DETOUR

CMS 164-W3; Rte 164 WB prior to W Norfolk Rd

Page 1: ACCIDENT | ROAD CLOSED | AT TOWNE

**POINT** 

Page 2: USE | ALTERNATE | ROUTE

#### **COORDINATING AGENCIES**

VDOT TOC - Hampton Roads	Portsmouth ECC	
Virginia State Police – Division 5	City of Suffolk ECC	
City of Chesapeake Emergency	Elizabeth River Midtown Tunnel	
Communications		

Intersection	Operated By	Control Type*	Operation Type**
Rte 135 (College Dr) @ Rte 164 (Western Fwy) EB on-ramp	City of Suffolk	Remote	U
Rte 135 (College Dr) @ Rte 164 (Western Fwy) WB off-ramp	City of Suffolk	Remote	U
Rte 135 (College Dr) @ University Blvd	City of Suffolk	Remote	U
Rte 135 (College Dr) @ Hampton Roads Pkwy	City of Suffolk	Remote	U
Rte 135 (College Dr) @ Burbage Rd	City of Suffolk	Remote	U
Rte 135 (College Dr) @ Lake View Pkwy	City of Suffolk	Remote	U
US 17 (Bridge Rd) @ Harbour View Blvd	City of Suffolk	Remote	TBC
US 17 (Bridge Rd) @ Rte 135 (College Dr)	City of Suffolk	Remote	U
US 17 (Western Branch Blvd) @ Churchland Square Entrance	City of Chesapeake	Remote	С
US 17 (Western Branch Blvd) @ Forest Haven Ln	City of Chesapeake	Remote	С
US 17 (Western Branch Blvd) @ Churchland Blvd / Collins Blvd	City of Chesapeake	Remote	С
US 17 (Western Branch Blvd) @ Taylor Rd	City of Chesapeake	Remote	С
US 17 (Western Branch Blvd) @ Poplar Hill Rd	City of Chesapeake	Remote	С
Poplar Hill Rd @ Churchland Blvd	City of Chesapeake	Remote	U
Towne Point Rd @ Dunkirk St	City of Chesapeake	Remote	U
Towne Point Rd @ Rte 164 (Western Fwy) EB on-ramp	VDOT		
Towne Point Rd @ Rte 164 (Western Fwy( WB off-ramp	VDOT		

<sup>\*</sup> Control Type: Remote or On-Site

<sup>\*\*</sup> C = Coordinated; U = Uncoordinated; TBC = Time-Base Coordinated

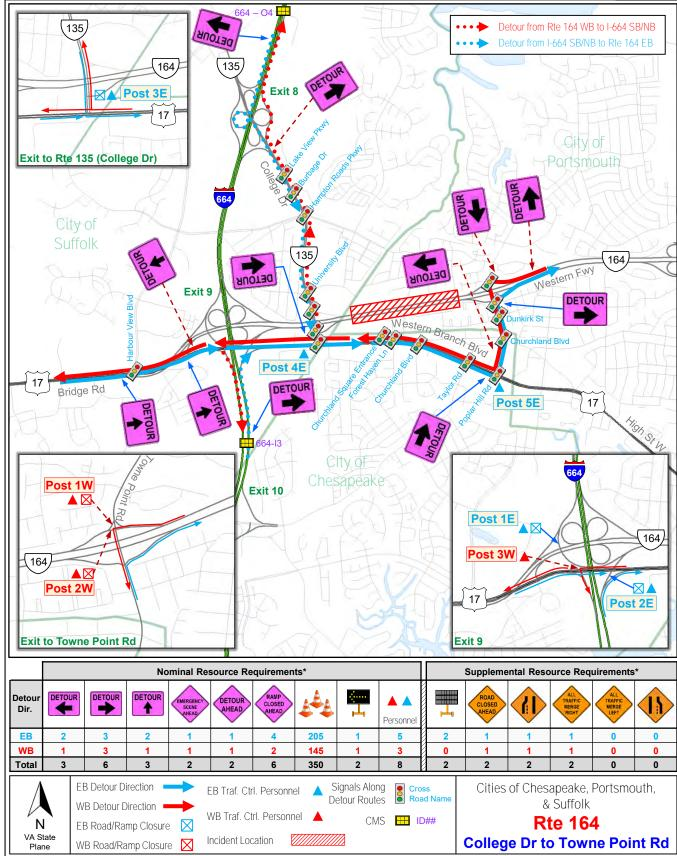








Sheet 3 of 3









Sheet 1 of 2

#### **RTE 164 EASTBOUND**

#### TRAFFIC CONTROL POSTS

Post 1E – Facilitate left turn traffic from Towne Point Rd SB onto Rte 164 (Western Fwy) EB

#### **DETOUR ROUTING INSTRUCTIONS**

- Take Exit for Towne Point Rd
- Proceed STRAIGHT onto the Rte 164 (Western Fwy)
   EB access ramp

#### CHANGEABLE MESSAGE SIGNS\*\*\*\*

CMS 164-E1; Rte 164 EB prior to Towne Point Rd

Page 1: ROAD | CLOSED | AHEAD Page 2: FOLLOW | DETOUR

PCMS; Rte 164 EB, 3.0 mi. prior to Towne Point Rd

Page 1: ACCIDENT | RTE 164 | CLOSED

Page 2: USE | ALT | ROUTE CMS 664-I2, 664-I3, 664-O4

Page 1: RTE 164 CLOSED | AT TOWNE POINT

Page 2: EXPECT | DELAYS

#### **RTE 164 WESTBOUND**

## TRAFFIC CONTROL POSTS

Post 1W – Facilitate left turn traffic from Towne Point Rd NB onto Rte 164 (Western Fwy) WB

#### **DETOUR ROUTING INSTRUCTIONS**

- Take Exit for Towne Point Rd
- Proceed STRAIGHT onto the Rte 164 (Western Fwy)
   WB access ramp

#### CHANGEABLE MESSAGE SIGNS\*\*\*\*

CMS 164-W2; Rte 164 WB prior to Cedar Ln

Page 1: ROAD | CLOSED | AHEAD

Page 2: FOLLOW | DETOUR

CMS 164-W3; Rte 164 WB prior to W Norfolk Rd

Page 1: ACCIDENT | ROAD CLOSED | AT TOWNE

**POINT** 

Page 2: USE | ALTERNATE | ROUTE

#### **COORDINATING AGENCIES**

VDOT TOC - Hampton Roads	Elizabeth River Midtown Tunnel	
Virginia State Police – Division 5		
Portsmouth ECC		

Intersection	Operated By	Control Type*	Operation Type**
Towne Point Rd @ Rte 164 (Western Fwy) EB off-ramp			
Towne Point Rd @ Rte 164 (Western Fwy) WB off-ramp			

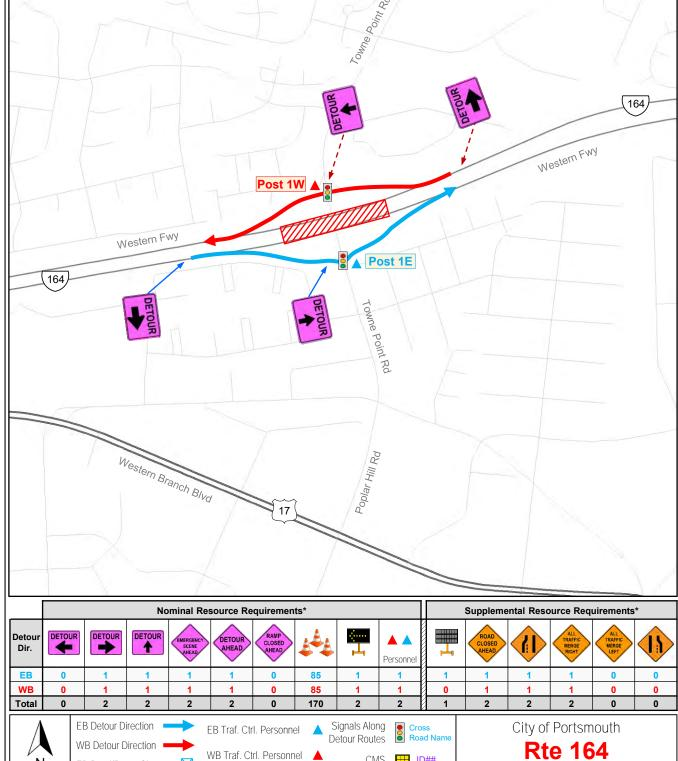
<sup>\*</sup> Control Type: Remote or On-Site







<sup>\*\*</sup> C = Coordinated; U = Uncoordinated; TBC = Time-Base Coordinated



CMS

**Ⅲ** ID##



**Towne Point Rd Ramp** 





Incident Location

EB Road/Ramp Closure

WB Road/Ramp Closure

Ν

VA State

Plane

# 164 BETWEEN TOWNE POINT RD & CEDAR LN INCIDENT DETOUR PLAN

Sheet 1 of 3

#### **RTE 164 EASTBOUND**

TRAFFIC CONTROL POSTS

#### - ...

Post 1E – Close ramp indicated on map

Post 2E – Facilitate left-turn traffic from Poplar Hill Rd SB onto US 17 (High St W) SB

Post 3E – Facilitate left-turn traffic from US 17 (High St W) SB onto Cedar Ln NB

#### **DETOUR ROUTING INSTRUCTIONS**

- Take RIGHT exit for Towne Point Rd; keep RIGHT at fork for Poplar Hill Rd towards Churchland Blvd
- Continue along Poplar Hill Rd for 0.5 mi.
- Turn LEFT onto US 17 (High St W) SB
- Continue along US 17 (High St W) for 1.5 mi.
- Turn LEFT onto Cedar Ln NB
- Continue along Cedar Ln for 1.4 mi.
- Take RIGHT exit for the Rte 164 (Western Fwy) EB access ramp

#### CHANGEABLE MESSAGE SIGNS\*\*\*\*

CMS 164-E1; Rte 164 EB prior to Towne Point Rd

Page 1: ROAD | CLOSED | AHEAD Page 2: FOLLOW | DETOUR

PCMS; Rte 164 EB, 3.0 mi. prior to Towne Point Rd

Page 1: ACCIDENT | RTE 164 | CLOSED

Page 2: USE | ALT | ROUTE CMS 664-I2, 664-I3, 664-O4

Page 1: ACCIDENT | RTE 164 CLOSED | AT TOWNE

**POINT** 

Page 2: USE | ALTERNATE | ROUTE

## **RTE 164 WESTBOUND**

TRAFFIC CONTROL POSTS

Post 1W - Close ramp indicated on map

Post 2W – Close ramp indicated on map

Post 3W – Facilitate left-turn traffic from Towne Point Rd NB onto the Rte 164 (Western Fwy) WB on-ramp

#### **DETOUR ROUTING INSTRUCTIONS**

- Take RIGHT exit for Cedar Ln SB
- Continue along Cedar Ln for 1.5 mi.
- Turn RIGHT onto US 17 (High St W) NB
- Continue along US 17 (High St W) for 1.4 mi.
- Turn RIGHT onto Poplar Hill Rd; Poplar Hill Rd becomes Towne Point Rd
- Continue along Poplar Hill Rd / Towne Point Rd for 0.6 mi.
- Take LEFT exit for the Rte 164 (Western Fwy) WB access ramp

#### CHANGEABLE MESSAGE SIGNS\*\*\*\*

CMS 164-W3; Rte 164 WB prior to W Norfolk Rd

Page 1: ROAD | CLOSED | AHEAD Page 2: FOLLOW | DETOUR

PCMS; US 58 EB, 0.5 mi. prior to Rte 164 WB exit

Page 1: ACCIDENT | RTE 164 | CLOSED

Page 2: USE | ALT | ROUTE

VDOT TOC - Hampton Roads	Portsmouth ECC	
Virginia State Police – Division 5	Elizabeth River Midtown Tunnel	
City of Chesapeake Emergency		
Communications		









Intersection	Operated By	Control Type*	Operation Type**
Towne Point Rd @ Rte 164 (Western Fwy) WB on-ramp			
Towne Point Rd @ Rte 164 (Western Fwy) EB off-ramp			
Towne Point Rd @ Dunkirk St	City of Chesapeake	Remote	U
Poplar Hill Rd @ Churchland Blvd	City of Portsmouth		
Poplar Hill Rd @ US 17 (Western Branch Blvd)	City of Portsmouth		
US 17 (High St W) @ Academy Ave	City of Portsmouth		
US 17 (High St W) @ Tyre Neck Rd	City of Portsmouth		
US 17 (High St W) @ Churchland Blvd	City of Portsmouth		
US 17 (High St W) @ Laurel Ln	City of Portsmouth		
US 17 (High St W) @ Sterling Point Dr	City of Portsmouth		
Cedar Ln @ Hatton Point Rd	City of Portsmouth		
Cedar Ln @ W Norfolk Rd	City of Portsmouth		
Cedar Ln @ Rte 164 (Western Fwy) on-ramp			
Cedar Ln @ Rte 164 (Western Fwy) off-ramp			

<sup>\*</sup> Control Type: Remote or On-Site









<sup>\*\*</sup> C = Coordinated; U = Uncoordinated; TBC = Time-Base Coordinated



WB Traf. Ctrl. Personnel

Incident Location

WB Detour Direction

EB Road/Ramp Closure

WB Road/Ramp Closure

Ν

VA State

Plane



Rte 164

**Towne Point Rd to Cedar Ln** 

Road Name

**Ⅲ** ID##

**Detour Routes** 

CMS





		. 0. =
RTE 164 EASTBOUND	RTE 164 WESTBOUND	
TRAFFIC CONTROL POSTS	TRAFFIC CONTROL POSTS	
Post 1E – Close ramp indicated on map Post 2E – Facilitate left-turn traffic from Rte 164 (Western Fwy) EB off-ramp onto Rte 164 (Western Fwy) EB on-ramp	NONE	
<ul> <li>DETOUR ROUTING INSTRUCTIONS</li> <li>Take Exit for Cedar Ln</li> <li>Turn LEFT at Cedar Ln</li> <li>Take immediate RIGHT for the Rte 164 (Western Fwy) EB access ramp</li> </ul>	DETOUR ROUTING INSTRUCTIONS NONE	
CHANGEABLE MESSAGE SIGNS****	CHANGEABLE MESSAGE SIGNS****	
PCMS; Rte 164 EB, 1.0 mi. prior to Cedar Ln Page 1: ROAD   CLOSED   AHEAD Page 2: FOLLOW   DETOUR CMS 164-E1; Rte 164 EB prior to Towne Point Rd Page 1: ACCIDENT   ROAD CLOSED   AT CEDAR LN Page 2: USE   ALTERNATE   ROUTE	NONE	

## **COORDINATING AGENCIES**

VDOT TOC - Hampton Roads	Elizabeth River Midtown Tunnel	
Virginia State Police – Division 5		
Portsmouth ECC		

Intersection	Operated By	Control Type*	Operation Type**
Cedar Ln @ Rte 164 (Western Fwy) EB off-ramp			

<sup>\*</sup> Control Type: Remote or On-Site







<sup>\*\*</sup> C = Coordinated; U = Uncoordinated; TBC = Time-Base Coordinated

**BETWEEN RAMPS AT CEDAR LN - EB Only** Sheet 164, **INCIDENT DETOUR PLAN** 2 of 2 Cedar Ln Coast Chard Blud Western Fwy 164 164 Post 1E Western Fwy Post 2E W Norfolk Rd Cedar Ln Peake Ln Briarwood Ln Nominal Resource Requirements\* Supplemental Resource Requirements\* RAMP CLOSED AHEAD DETOUR DETOUR Detour DETOUR DETOUR 11 Dir. AHEAD Personnel EB 0 1 115 1 1 0 WB 0 0 115 Total City of Portsmouth **EB** Detour Direction Signals Along EB Traf. Ctrl. Personnel **Detour Routes** WB Detour Direction **Rte 164** WB Traf. Ctrl. Personnel CMS **Ⅲ** ID## Ν EB Road/Ramp Closure Cedar Ln Ramp EB VA State Incident Location WB Road/Ramp Closure Plane









## **BETWEEN CEDAR LN & VA INT'L GATEWAY BLVD**

**INCIDENT DETOUR PLAN** 

Sheet 1 of 2

#### **RTE 164 EASTBOUND**

#### TRAFFIC CONTROL POSTS

Post 1E – Close ramp indicated on map

Post 2E - Close ramp indicated on map

Post 3E – Facilitate left-turn traffic from Cedar Ln SB onto Rte 164 (W Norfolk Rd) EB

#### **DETOUR ROUTING INSTRUCTIONS**

- Take RIGHT exit for Cedar Ln; keep RIGHT at fork for Cedar Ln SB
- Continue along Cedar Ln for 0.2 mi.
- Turn LEFT onto W Norfolk Rd EB
- Continue along W Norfolk Rd for 1.4 mi.
- Take RIGHT exit for the Rte 164 (Western Fwy) EB access ramp

#### CHANGEABLE MESSAGE SIGNS\*\*\*\*

PCMS; Rte 164 EB, 1.0 mi. prior to Cedar Ln

Page 1: ROAD | CLOSED | AHEAD Page 2: FOLLOW | DETOUR

CMS 164-E1; Rte 164 EB prior to Towne Point Rd

Page 1: ACCIDENT | ROAD CLOSED | AT CEDAR LN

Page 2: USE | ALTERNATE | ROUTE

## **RTE 164 WESTBOUND**

#### TRAFFIC CONTROL POSTS

Post 1W – Close ramp indicated on map

Post 2W – Facilitate left-turn traffic from Rte 164 (Western Fwy) WB off-ramp onto W Norfolk Rd WB

Post 3W – Facilitate left-turn traffic from Cedar Ln NB onto the Rte 164 (Western Fwy) WB on-ramp

#### DETOUR ROUTING INSTRUCTIONS

- · Take RIGHT exit for W Norfolk Rd
- Turn LEFT onto W Norfolk Rd WB
- Continue along W Norfolk Rd for 1.6 mi.
- Turn RIGHT onto Cedar Ln NB
- Continue along Cedar Ln for 0.4 mi.
- Take LEFT exit for the Rte 164 (Western Fwy) WB access ramp

#### CHANGEABLE MESSAGE SIGNS\*\*\*\*

PCMS; Rte 164 WB, 1.0 mi. prior to W Norfolk Rd

Page 1: ROAD | CLOSED | AHEAD

Page 2: FOLLOW | DETOUR

PCMS; US 58 EB, 0.5 mi. prior to Rte 164 WB exit

Page 1: ACCIDENT | RTE 164 | CLOSED

Page 2: USE | ALT | ROUTE

#### **COORDINATING AGENCIES**

VDOT TOC - Hampton Roads	Elizabeth River Midtown Tunnel	
Virginia State Police – Division 5		
Portsmouth ECC		

Intersection	Operated By	Control Type*	Operation Type**
Cedar Ln @ W Norfolk Rd	City of Portsmouth		
Cedar Ln @ Rte 164 (Western Fwy) on-ramp			
Cedar Ln @ Rte 164 (Western Fwy) off-ramp			

<sup>\*</sup> Control Type: Remote or On-Site







<sup>\*\*</sup> C = Coordinated; U = Uncoordinated; TBC = Time-Base Coordinated

Signals Along

**Detour Routes** 

CMS

**Ⅲ** ID##



EB Traf. Ctrl. Personnel

WB Traf. Ctrl. Personnel

Incident Location

**EB** Detour Direction

WB Detour Direction

EB Road/Ramp Closure

WB Road/Ramp Closure

Ν

VA State

Plane



City of Portsmouth

**Rte 164** 

Cedar Ln to VA Int'l Gtwy Blvd





Sheet 1 of 2

## **RTE 164 EASTBOUND**

#### TRAFFIC CONTROL POSTS

Post 1E – Close ramp indicated on map

#### **DETOUR ROUTING INSTRUCTIONS**

- Take Exit for VA Int'l Gateway Blvd
- Proceed STRAIGHT for the Rte 164 (Western Fwy)
   EB access ramp

#### CHANGEABLE MESSAGE SIGNS\*\*\*\*

PCMS; Rte 164 EB, 1.0 mi. prior to VA Int'l Gateway Blvd

Page 1: ROAD | CLOSED | AHEAD Page 2: FOLLOW | DETOUR

CMS 164-E1; Rte 164 EB prior to Towne Point Rd

Page 1: ACCIDENT | ROAD CLOSED | AT VA INTL

**GTWY** 

Page 2: USE | ALTERNATE | ROUTE

#### **RTE 164 WESTBOUND**

TRAFFIC CONTROL POSTS

Post 1W - Close ramp indicated on map

#### **DETOUR ROUTING INSTRUCTIONS**

- Take Exit for APM Terminals Blvd
- Proceed STRAIGHT for the Rte 164 (Western Fwy)
   WB access ramp

#### CHANGEABLE MESSAGE SIGNS\*\*\*\*

CMS 164-W3; Rte 164 WB prior to W Norfolk Rd

Page 1: ROAD | CLOSED | AHEAD

Page 2: FOLLOW | DETOUR

PCMS; Rte 164 WB, 1.5 mi. prior to W Norfolk Rd

Page 1: ACCIDENT | ROAD | CLOSED

Page 2: USE | ALT | ROUTE

#### COORDINATING AGENCIES

VDOT TOC - Hampton Roads	Elizabeth River Midtown Tunnel	
Virginia State Police – Division 5		
Portsmouth ECC		

Intersection	Operated By	Control Type*	Operation Type**
VA Int'l Gateway Blvd @ Rte 164 (Western Fwy) EB off-ramp			

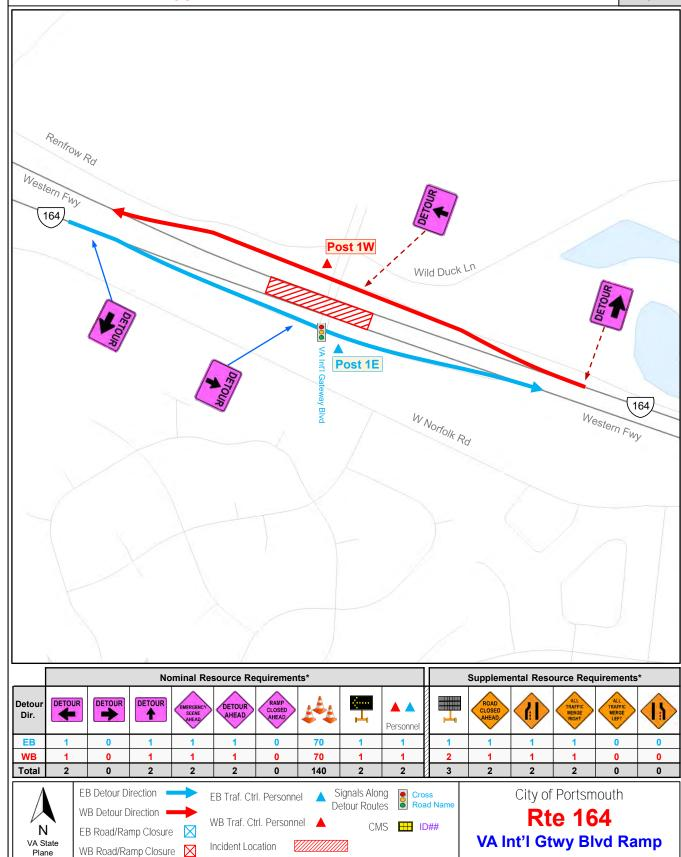
<sup>\*</sup> Control Type: Remote or On-Site







<sup>\*\*</sup> C = Coordinated; U = Uncoordinated; TBC = Time-Base Coordinated











## BETWEEN VA INT'L GATEWAY BLVD & W NORFOLK RD

**INCIDENT DETOUR PLAN** 

Sheet 1 of 2

#### **RTE 164 EASTBOUND**

#### TRAFFIC CONTROL POSTS

Post 1E - Close ramp indicated on map

Post 2E – Facilitate left-turn traffic from Cedar Ln SB onto Rte 164 (W Norfolk Rd) EB

Post 3E - Close ramp indicated on map

#### **DETOUR ROUTING INSTRUCTIONS**

- Take RIGHT exit for Cedar Ln; keep RIGHT at fork for Cedar Ln SB
- Continue along Cedar Ln for 0.2 mi.
- Turn LEFT onto W Norfolk Rd EB
- Continue along W Norfolk Rd for 1.4 mi.
- Take RIGHT exit for the Rte 164 (Western Fwy) EB access ramp

#### CHANGEABLE MESSAGE SIGNS\*\*\*\*

PCMS; Rte 164 EB, 1.0 mi. prior to Cedar Ln

Page 1: ROAD | CLOSED | AHEAD Page 2: FOLLOW | DETOUR

CMS 164-E1; Rte 164 EB prior to Towne Point Rd

Page 1: ACCIDENT | ROAD CLOSED | AT VA INTL

GIWY

Page 2: USE | ALTERNATE | ROUTE

#### **RTE 164 WESTBOUND**

TRAFFIC CONTROL POSTS

Post 1W – Close ramp indicated on map Post 2W – Close ramp indicated on map

Post 2W – Close ramp indicated on map

Post 3W – Facilitate left-turn traffic from Rte 164 (Western Fwy) WB off-ramp onto W Norfolk Rd WB

Post 4W – Facilitate left-turn traffic from Cedar Ln NB onto the Rte 164 (Western Fwy) WB on-ramp

#### **DETOUR ROUTING INSTRUCTIONS**

- Take RIGHT exit for W Norfolk Rd
- Turn LEFT onto W Norfolk Rd WB
- Continue along W Norfolk Rd for 1.6 mi.
- Turn RIGHT onto Cedar Ln NB
- Continue along Cedar Ln for 0.4 mi.
- Take LEFT exit for the Rte 164 (Western Fwy) WB access ramp

#### CHANGEABLE MESSAGE SIGNS\*\*\*\*

PCMS; Rte 164 WB, 1.0 mi. prior to W Norfolk Rd

Page 1: ROAD | CLOSED | AHEAD

Page 2: FOLLOW | DETOUR

PCMS; US 58 EB, 0.5 mi. prior to Rte 164 WB exit

Page 1: ACCIDENT | RTE 164 | CLOSED

Page 2: USE | ALT | ROUTE

#### COORDINATING AGENCIES

VDOT TOC - Hampton Roads	Elizabeth River Midtown Tunnel	
Virginia State Police – Division 5		
Portsmouth ECC		

Intersection	Operated By	Control Type*	Operation Type**
Cedar Ln @ W Norfolk Rd	City of Portsmouth		
Cedar Ln @ Rte 164 (Western Fwy) on-ramp			
Cedar Ln @ Rte 164 (Western Fwy) off-ramp			

<sup>\*</sup> Control Type: Remote or On-Site







<sup>\*\*</sup> C = Coordinated; U = Uncoordinated; TBC = Time-Base Coordinated



W Norfolk Rd





WB Road/Ramp Closure

Incident Location

VA State

Plane

## BETWEEN W NORFOLK RD & THE MIDTOWN TUNNEL

**INCIDENT DETOUR PLAN** 

Sheet 1 of 3

## **RTE 164 EASTBOUND**

#### TRAFFIC CONTROL POSTS

Post 1E – Close ramp indicated on map

Post 2E – Close ramp indicated on map

Post 3E – Close ramp indicated on map

Post 4E – Facilitate left-turn traffic from Cedar Ln SB onto US 17 (High St W) SB

Post 5E – Facilitate left-turn traffic from US 17 (High St) SB onto US 58 (London Blvd) EB

#### **DETOUR ROUTING INSTRUCTIONS**

- Take RIGHT exit for Cedar Ln; keep RIGHT at fork for Cedar Ln SB
- Continue along Cedar Ln for 1.3 mi.
- Turn LEFT onto US 17 (High St W) SB
- Continue along US 17 (High St W) for 2.6 mi.
- Turn LEFT onto US 58 / Rte 141 (London Blvd) EB
- Continue along US 58 / Rte 141 (London Blvd) for 0.7 mi.
- Take RIGHT exit for US 58 (Martin Luther King Fwy)
- Continue along US 58 (Martin Luther King Fwy) for 0.4 mi.
- Take RIGHT exit for the Midtown Tunnel

#### **CHANGEABLE MESSAGE SIGNS\*\*\*\***

PCMS; Rte 164 EB, 1.0 mi. prior to Cedar Ln

Page 1: ROAD | CLOSED | AHEAD

Page 2: FOLLOW | DETOUR

CMS 164-E1; Rte 164 EB prior to Towne Point Rd

Page 1: ACCIDENT | ROAD CLOSED | AT W NORFOLK

RD

Page 2: USE | ALTERNATE | ROUTE

#### **RTE 164 WESTBOUND**

TRAFFIC CONTROL POSTS

Post 1W – Close ramp indicated on map Post 2W – Facilitate left-turn traffic from Cedar Ln NB onto the Rte 164 (Western Fwy) WB on-ramp

#### **DETOUR ROUTING INSTRUCTIONS**

- Take LEFT exit for US 58 (Martin Luther King Fwy) WB
- Continue along US 58 (Martin Luther King Fwy) for 1.0 mi.
- Take RIGHT exit for US 58 / Rte 141 (London Blvd)
   WB
- Continue along US 58 / Rte 141 (London Blvd) for 0.7 mi.
- Turn RIGHT onto US 17 (High St W) WB
- Continue along US 17 (High St W) for 2.6 mi.
- Turn RIGHT onto Cedar Ln NB
- Continue along Cedar Ln for 1.6 mi.
- Take LEFT exit for the Rte 164 (Western Fwy) WB access ramp

#### CHANGEABLE MESSAGE SIGNS\*\*\*\*

PCMS; US 58 WB, 1.0 mi. prior to Rte 164

Page 1: ROAD | CLOSED | AHEAD

Page 2: FOLLOW | DETOUR

PCMS; US 58 EB, 0.5 mi. prior to Rte 164 WB exit

Page 1: ACCIDENT | RTE 164 | CLOSED

Page 2: USE | ALT | ROUTE

VDOT TOC - Hampton Roads	Elizabeth River Midtown Tunnel	
Virginia State Police – Division 5		
Portsmouth ECC		









Intersection	Operated By	Control Type*	Operation Type**
Cedar Ln @ Rte 164 (Western Fwy) WB on-ramp			
Cedar Ln @ Rte 164 (Western Fwy) EB off-ramp			
Cedar Ln @ W Norfolk Rd	City of Portsmouth		
Cedar Ln @ Hatton Point Rd	City of Portsmouth		
US 17 (High St W) @ Cedar Ln / Sterling Point Dr	City of Portsmouth		
US 17 (High St W) @ Acres Rd	City of Portsmouth		
US 17 (High St W) @ Shirley Rd	City of Portsmouth		
US 17 (High St) @ Grayson St	City of Portsmouth		
US 17 (High St) @ Hartford Dr	City of Portsmouth		
US 17 (High St) @ Willett Dr	City of Portsmouth		
US 17 (High St) @ Rodman Ave	City of Portsmouth		
US 17 (High St) @ US 17 (Frederick Blvd)	City of Portsmouth		
US 17 (High St) @ US 58 (Airline Blvd / London Blvd)	City of Portsmouth		
US 58 / Rte 141 (London Blvd) @ Mt Vernon Ave	City of Portsmouth		
US 58 / Rte 141 (London Blvd) @ Broad St	City of Portsmouth		

<sup>\*</sup> Control Type: Remote or On-Site



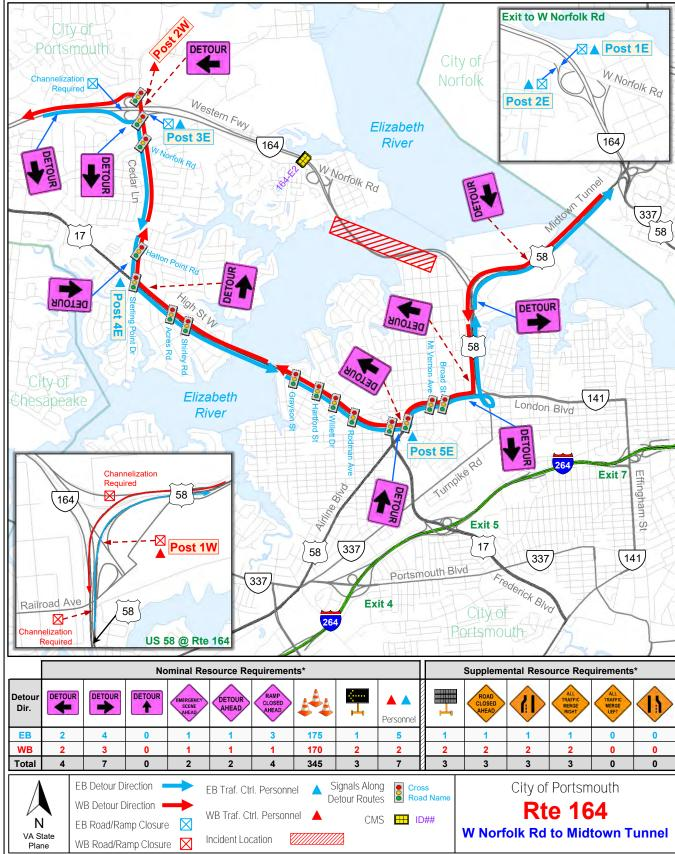






<sup>\*\*</sup> C = Coordinated; U = Uncoordinated; TBC = Time-Base Coordinated

Sheet 3 of 3










I-95 SOUTHBOUND	I-95 NORTHBOUND
TRAFFIC CONTROL POSTS	TRAFFIC CONTROL POSTS
NONE	Posts 1N-5N – Close ramp indicated on map
DETOUR ROUTING INSTRUCTIONS NONE	<ul> <li>DETOUR ROUTING INSTRUCTIONS</li> <li>Take Exit 62 to Rte 288 (World War II Veterans Memorial Hwy)</li> <li>Continue along Rte 288 (World War II Veterans Memorial Hwy) for 32.1 mi.</li> <li>Keep RIGHT to merge onto I-64 EB</li> <li>Continue along I-64 EB for 2.4 mi.</li> <li>Take Exit 177 to merge onto I-295 SB</li> <li>Continue along I-295 SB for 9.8 mi.</li> <li>Take Exit 43B to I-95 NB</li> </ul>
CHANGEABLE MESSAGE SIGNS**** NONE	CHANGEABLE MESSAGE SIGNS****  PCMS I-95 NB 1.0 mi. prior to Exit 62 Page 1: ROAD   CLOSED   AHEAD Page 2: FOLLOW   DETOUR  CMS I-95 NB MM 59.3 Page 1: ACCIDENT   ROAD CLOSED   AT EXIT 62 Page 2: DETOUR   AHEAD  PCMS; I-95 NB, 1.0 mi. prior to Exit 54 Page 1: ACCIDENT   ROAD   CLOSED Page 2: DETOUR   AHEAD  CMS I-95 NB MM 46.1, CMS I-95 NB MM 41.9 Page 1: ACCIDENT   I-95 N CLOSED   AT EXIT 62 Page 2: USE   ALTERNATE   ROUTE

VDOT TOC – Richmond	Powhatan County ECC	City of Richmond Department of
		Emergency Communications
Virginia State Police – Division 1	Goochland County Sheriff's Dispatch	
Chesterfield County ECC	Henrico County Police Division	















#### **I-95 SOUTHBOUND**

#### TRAFFIC CONTROL POSTS

Post 1S – Facilitate left-turn traffic from the I-95 SB off-ramp onto US 301 (S Crater Rd) SB

Post 2S - Close ramp indicated on map

Post 3S and 4S – Facilitate left-turn traffic from US 301 (S Crater Rd) SB onto Rte 602 (St John Church Rd) FB

#### **DETOUR ROUTING INSTRUCTIONS**

- Take Exit 37 to US 301 (S Crater Rd) SB
- Continue along US 301 (S Crater Rd) for 4.0 mi.
- Turn LEFT onto Rte 602 (St John Church Rd) EB
- Continue along Rte 602 (St John Church Rd) for 350 ft.
- Take RIGHT exit for the I-95 SB access ramp

#### CHANGEABLE MESSAGE SIGNS\*\*\*\*

PCMS; I-95 SB, 1.0 mi. prior to Exit 37 Page 1: ROAD | CLOSED | AHEAD Page 2: FOLLOW | DETOUR

PCMS; I-95 SB, 1.0 mi. prior to Exit 41
Page 1: ACCIDENT | CLOSED | AHEAD

Page 2: USE | ALT | ROUTE

#### **I-95 NORTHBOUND**

#### TRAFFIC CONTROL POSTS

Post 1N – Close ramp indicated on map and facilitate leftturn traffic from the I-95 NB off-ramp onto Rte 602 (Cabin Point Rd) WB

Post 2N – Facilitate left-turn traffic from the I-95 NB off-ramp onto Rte 602 (Cabin Point Rd) WB

Post 3N – Facilitate left-turn traffic from Rte 623 (Rowanty Rd) EB onto the I-95 NB access ramp

#### **DETOUR ROUTING INSTRUCTIONS**

- Take Exit 33 to Rte 602 (Cabin Point Rd) WB
- Continue along Rte 602 (Cabin Point Rd) for 0.2 mi.
- Turn RIGHT onto US 301 (S Crater Rd) NB
- Continue along US 301 (S Crater Rd) for 3.9 mi.
- Turn RIGHT onto Rte 623 (Rowanty Rd) EB
- Continue along Rte 623 (Rowanty Rd) for 0.2 mi.
- Turn LEFT onto the I-95 NB access ramp

#### CHANGEABLE MESSAGE SIGNS\*\*\*\*

PCMS; I-95 NB, 1.0 mi. prior to Exit 33
Page 1: ROAD | CLOSED | AHEAD
Page 2: FOLLOW | DETOUR
PCMS; I-95 NB, 3.0 mi. prior to Exit 31

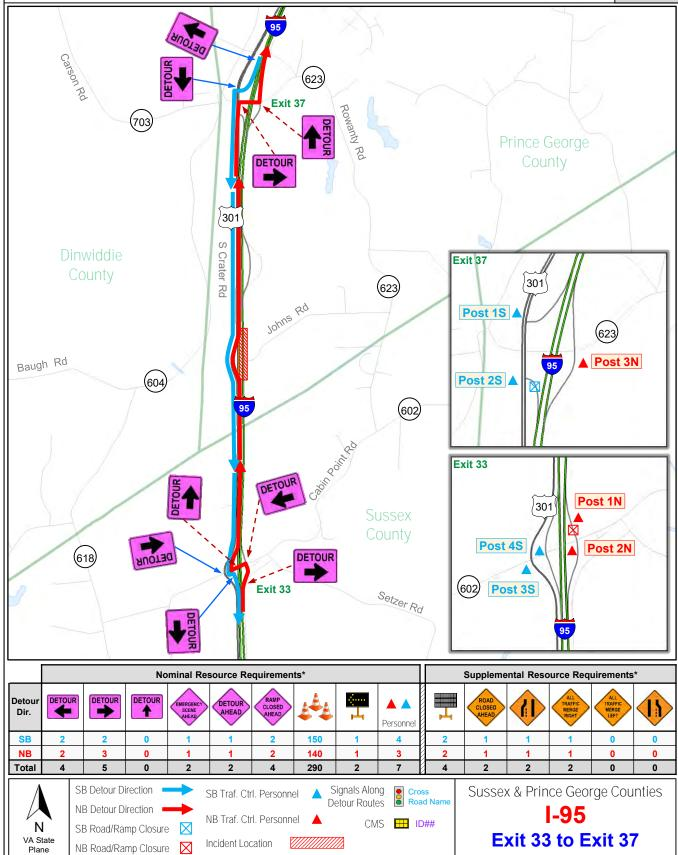
Page 1: ACCIDENT | CLOSED | AHEAD Page 2: USE | ALT | ROUTE

VDOT TOC – Richmond	Prince George County ECC	
VDOT TOC – Hampton Roads	Virginia State Police – Division 1	
Sussex Co. Communications-Dispatch	Virginia State Police – Division 5	















#### **I-95 SOUTHBOUND**

#### TRAFFIC CONTROL POSTS

Post 1S – Close ramp indicated on map and facilitate leftturn traffic from the I-95 SB off-ramp onto Rte 35 (Courtland Rd) NB

Post 2S – Facilitate left-turn traffic from Rte 35 (Courtland Rd) NB onto US 301 (S Crater Rd) SB

Post 3S – Facilitate left-turn traffic from US 301 (S Crater Rd) SB onto the I-95 SB access ramp

#### **DETOUR ROUTING INSTRUCTIONS**

- Take Exit 41 to Rte 35 (Courtland Rd) NB
- Continue along Rte 35 (Courtland Rd) for 150 ft.
- Turn LEFT onto US 301 (S Crater Rd) SB
- Continue along US 301 (S Crater Rd) for 4.0 mi.
- Turn LEFT onto the I-95 SB access ramp

#### CHANGEABLE MESSAGE SIGNS\*\*\*\*

PCMS; I-95 SB, 1.0 mi. prior to Exit 41 Page 1: ROAD | CLOSED | AHEAD Page 2: FOLLOW | DETOUR

PCMS; I-95 SB, 0.5 mi. prior to Exit 47
Page 1: ACCIDENT | ROAD | CLOSED

Page 2: USE | ALT | ROUTE

PCMS; I-295 SB 2.0 mi. prior to Exit 3
Page 1: I-95 S | CLOSED | AT EX 41

Page 2: USE | ALT | ROUTE

#### I-95 NORTHBOUND

TRAFFIC CONTROL POSTS

# Post 1N – Close ramp indicated on map and facilitate left-

turn traffic from the I-95 NB off-ramp onto Rte 623 (Rowanty Rd) WB

Post 2N – Facilitate left-turn traffic from Rte 35 (Courtland Rd) SB onto the I-95 NB access ramp

#### **DETOUR ROUTING INSTRUCTIONS**

- Take Exit 37 to Rte 623 (Rowanty Rd) WB
- Continue along Rte 623 (Rowanty Rd) for 0.2 mi.
- Turn RIGHT onto US 301 (S Crater Rd) NB
- Continue along US 301 (S Crater Rd) for 3.9 mi.
- Turn RIGHT onto Rte 35 (Courtland Rd) SB
- Continue along Rte 35 (Courtland Rd) for 0.2 mi.
- Turn LEFT onto the I-95 NB access ramp

#### CHANGEABLE MESSAGE SIGNS\*\*\*\*

PCMS; I-95 NB, 1.0 mi. prior to Exit 37 Page 1: ROAD | CLOSED | AHEAD Page 2: FOLLOW | DETOUR

PCMS; I-95 NB, 1.0 mi. prior to Exit 33 Page 1: ACCIDENT | ROAD | CLOSED

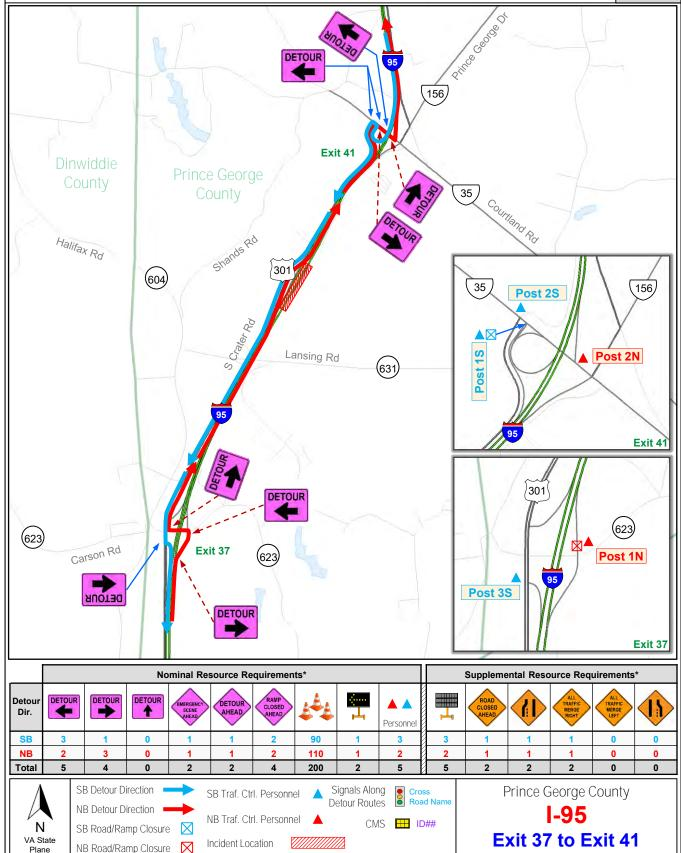
Page 2: USE | ALT | ROUTE

ı			
	VDOT TOC – Richmond	Prince George County ECC	
	VDOT TOC – Hampton Roads		
	Virginia State Police – Division 1		















## I-95 SOUTHBOUND

#### TRAFFIC CONTROL POSTS

Post 1S – Facilitate left-turn traffic from the I-95 SB off-ramp onto US 301 (S Crater Rd) SB

Post 2S - Close ramp indicated on map

Post 3S – Facilitate left-turn traffic from Rte 35 (Courtland Rd) NB onto the I-95 SB access ramp

#### **DETOUR ROUTING INSTRUCTIONS**

- Take Exit 45 to US 301 (S Crater Rd) SB
- Continue along US 301 (S Crater Rd) for 4.4 mi.
- Turn RIGHT onto Rte 156 (Prince George Rd) WB
- Continue along Rte 156 (Prince George Rd) for 0.2 mi.
- Turn RIGHT onto Rte 35 (Courtland Rd) NB
- Continue along Rte 35 (Courtland Rd) for 0.2 mi.
- Turn LEFT onto the I-95 SB access ramp

#### CHANGEABLE MESSAGE SIGNS\*\*\*\*

PCMS; I-95 SB, 1.0 mi. prior to Exit 45 Page 1: ROAD | CLOSED | AHEAD Page 2: FOLLOW | DETOUR

PCMS; I-95 SB, 0.5 mi. prior to Exit 47
Page 1: ACCIDENT | ROAD | CLOSED

Page 2: USE | ALT | ROUTE

PCMS; I-295 SB 2.0 mi. prior to Exit 3 Page 1: I-95 S | CLOSED | AT EX 41

Page 2: USE | ALT | ROUTE

#### **I-95 NORTHBOUND**

#### TRAFFIC CONTROL POSTS

Post 1N – Facilitate left-turn traffic from Rte 156 (Prince George Rd) EB onto US 301 (S Crater Rd) NB

Post 2N - Close ramp indicated on map

#### **DETOUR ROUTING INSTRUCTIONS**

- Take Exit 41 to Rte 156 (Prince George Rd) EB
- Continue along Rte 156 (Prince George Rd) for 0.2 mi.
- Turn LEFT onto US 301 (S Crater Rd) NB
- Continue along US 301 (S Crater Rd) for 4.2 mi.
- Turn RIGHT onto the I-95 NB access ramp

#### CHANGEABLE MESSAGE SIGNS\*\*\*\*

PCMS; I-95 NB, 1.0 mi. prior to Exit 41 Page 1: ROAD | CLOSED | AHEAD Page 2: FOLLOW | DETOUR

PCMS; I-95 NB, 1.0 mi. prior to Exit 37

Page 1: ACCIDENT | ROAD | CLOSED

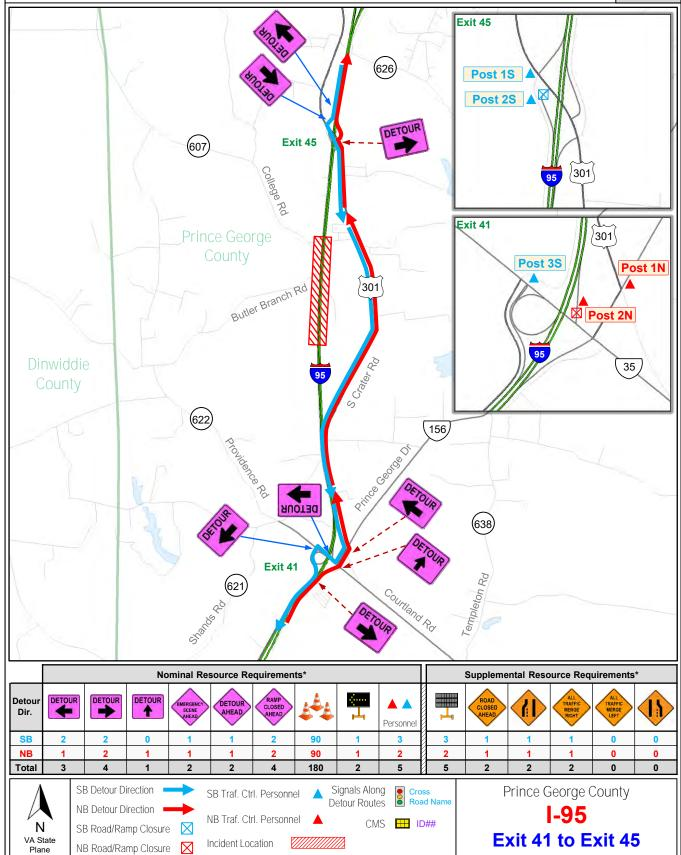
Page 2: USE | ALT | ROUTE

П			
	VDOT TOC – Richmond		
	Virginia State Police – Division 1		
	Prince George County ECC		















#### **I-95 SOUTHBOUND**

#### TRAFFIC CONTROL POSTS

Post 1S – Facilitate merging traffic from I-295 off-ramp onto the left-turn lane of US 460 (County Dr) WB

Post 2S & 3S – Facilitate left-turn traffic from US 460 (County Dr) WB onto US 460 (Wagner Rd) WB

Post 4S – Facilitate left-turn traffic from US 460 (Wagner Rd) WB onto US 301 (S Crater Rd) SB

Post 5S – Facilitate left-turn traffic from Rte 629 (Rives Rd) WB onto US 301 (S Crater Rd) SB

Post 6S - Close ramp indicated on map

#### DETOUR ROUTING INSTRUCTIONS (From I-95 SB)\*\*\*

- Take Exit 47 to Rte 629 (Rives Rd) SB
- Continue along Rte 629 (Rives Rd) for 0.5 mi.
- Turn LEFT onto US 301 (S Crater Rd) SB
- Continue along US 301 (S Crater Rd) for 2.4 mi.
- Turn RIGHT onto the I-95 SB access ramp

## DETOUR ROUTING INSTRUCTIONS (I-295 SB to I-95 SB)\*\*\*

- Take Exit 3 to US 460 (County Dr) WB
- Continue along US 460 (County Dr) for 0.2 mi.
- Turn LEFT onto US 460 (Wagner Rd) WB
- Continue along US 460 (Wagner Rd) for 2.3 mi.
- Turn LEFT onto US 301 (S Crater Dr) SB
- Continue along US 301 (S Crater Dr) for 3.5 mi.
- Take RIGHT exit for the I-95 SB access ramp

#### \*\*\*DETOURS OCCUR SIMULTANEOUSLY

#### CHANGEABLE MESSAGE SIGNS\*\*\*\*

PCMS; I-95 SB, 0.5 mi. prior to Exit 47 Page 1: ROAD | CLOSED | AHEAD Page 2: FOLLOW | DETOUR

PCMS; I-95 SB, 0.5 mi. prior to Exit 50
Page 1: ACCIDENT | ROAD | CLOSED

Page 2: USE | ALT | ROUTE

PCMS; I-295 SB 1.0 mi. prior to Exit 3 Page 1: ROAD | CLOSED | AHEAD

Page 2: DETOUR | AT EX 3 | US 460 W PCMS; I-295 SB 5.0 mi. prior to Exit 3

Page 1: ACCIDENT | ROAD | CLOSED

Page 2: DETOUR | AHEAD

#### I-95 NORTHBOUND

#### TRAFFIC CONTROL POSTS

Post 1N – Facilitate left-turn traffic from the I-95 NB off-ramp onto US 301 (S Crater Rd) NB

Post 2N – Close ramp indicated on map

Post 3N – Facilitate left-turn traffic from Rte 629 (Rives Rd) NB onto the I-95 NB access ramp

#### DETOUR ROUTING INSTRUCTIONS (From I-95 NB)\*\*\*

- Take Exit 45 to US 301 (S Crater Rd) NB
- Continue along US 301 (S Crater Rd) for 2.5 mi.
- Turn RIGHT onto Rte 629 (Rives Rd) NB
- Continue along Rte 629 (Rives Rd) for 0.6 mi.
- Turn LEFT onto the I-95 NB access ramp

## DETOUR ROUTING INSTRUCTIONS (I-95 NB to I-295 NB)\*\*\*

- Take Exit 45 to US 301 (S Crater Rd) NB
- Continue along US 301 (S Crater Rd) for 2.5 mi.
- Turn RIGHT onto Rte 629 (Rives Rd) EB
- Continue along Rte 629 (Rives Rd) for 0.5 mi.
- Take RIGHT exit for the I-95 SB access ramp
- Continue along I-95 SB for 0.3 mi.
- Take LEFT exit for the I-295 NB access ramp

#### \*\*\*DETOURS OCCUR SIMULTANEOUSLY

#### CHANGEABLE MESSAGE SIGNS\*\*\*\*

PCMS; I-95 NB, 1.0 mi. prior to Exit 45 Page 1: ROAD | CLOSED | AHEAD Page 2: FOLLOW | DETOUR

CMS I-95 NB MM 41.9

Page 1: ACCIDENT | ROAD CLOSED | AT EXIT 45

Page 2: USE | ALTERNATE | ROUTE

PCMS-NB; Rte 629 EB, 0.25 mi. prior to Exit 47

Page 1: TO 295 N | FOLLOW | I-95 S

VDOT TOC – Richmond	Petersburg Communications Center	
Virginia State Police – Division 1		
Prince George County ECC		









Intersection	Operated By	Control Type*	Operation Type**
US 301 (S Crater Rd) @ Rte 629 (Rives Rd)	City of Petersburg		
US 301 (S Crater Rd) @ Walmart Entrance	City of Petersburg		
US 301 (S Crater Rd) @ Medical Park Blvd	City of Petersburg		
US 301 (S Crater Rd) @ Crater Cir	City of Petersburg		
US 301 (S Crater Rd) @ US 460 (Wagner Rd)	City of Petersburg		
US 460 (Wagner Rd) @ Medical Park Blvd	City of Petersburg		
US 460 (Wagner Rd) @ N Normandy Dr	City of Petersburg		
US 460 (Wagner Rd) @ US 460 BUS (County Dr)	City of Petersburg		

<sup>\*</sup> Control Type: Remote or On-Site









<sup>\*\*</sup> C = Coordinated; U = Uncoordinated; TBC = Time-Base Coordinated

CMS

**Ⅲ** ID##



Exit 46 to Exit 46





NB Traf. Ctrl. Personnel

Incident Location

SB Road/Ramp Closure

NB Road/Ramp Closure

Ν

VA State

Plane

Sheet 1 of 3

#### **I-95 SOUTHBOUND**

#### TRAFFIC CONTROL POSTS

Post 1S – Close ramp indicated on map

Post 2S – Facilitate left-turn traffic from US 460 (Wagner Rd) WB onto US 301 (S Crater Rd) SB

Post 3S & 4S – Facilitate left-turn traffic from US 460 (County Dr) WB onto US 460 (Wagner Rd) WB

Post 5S – Facilitate merging traffic from I-295 off-ramp onto the left-turn lane of US 460 (County Dr) WB

Post 6S, 7S, 8S, & 9S - Close ramp indicated on map

#### DETOUR ROUTING INSTRUCTIONS (From I-95 SB)\*\*\*

- Take Exit 48 to US 460 (Wagner Rd) WB
- Continue along US 460 (Wagner Rd) for 0.4 mi.
- Turn LEFT onto US 301 (S Crater Rd) SB
- Continue along US 301 (S Crater Rd) for 3.5 mi.
- Take RIGHT exit for the I-95 SB access ramp

#### DETOUR ROUTING INSTRUCTIONS (I-295 SB to I-95 NB)\*\*

- Take Exit 3 to US 460 (County Dr) WB
- Continue along US 460 (County Dr) for 0.2 mi.
- Turn LEFT onto US 460 (Wagner Rd) WB
- Continue along US 460 (Wagner Rd) for 1.3 mi
- Take RIGHT exit for the I-95 NB access ramp

#### DETOUR ROUTING INSTRUCTIONS (I-295 SB to I-95 SB)\*\*\*

- Take Exit 3 to US 460 (County Dr) WB
- Continue along US 460 (County Dr) for 0.2 mi.
- Turn LEFT onto US 460 (Wagner Rd) WB
- Continue along US 460 (Wagner Rd) for 2.3 mi.
- Turn LEFT onto US 301 (S Crater Rd) SB
- Continue along US 301 (S Crater Rd) for 3.5 mi.
- Take RIGHT exit for the I-95 SB access ramp

#### \*\*\*DETOURS OCCUR SIMULTANEOUSLY

#### CHANGEABLE MESSAGE SIGNS\*\*\*\*

PCMS; I-95 SB, 1.0 mi. prior to Exit 48

Page 1: ROAD | CLOSED | AHEAD

Page 2: FOLLOW | DETOUR

PCMS; I-95 SB, 1.0 mi. prior to Exit 52 Page 1: ACCIDENT | ROAD | CLOSED

Page 2: USE | ALT | ROUTE

PCMS; I-295 SB 1.0 mi. prior to Exit 3 Page 1: ROAD | CLOSED | AHEAD

Page 2: DETOUR | AT EX 3 | US 460 W

PCMS; I-295 SB 5.0 mi. prior to Exit 3
Page 1: ACCIDENT | ROAD | CLOSED

Page 2: DETOUR | AHEAD

PCMS-SB; US 460 WB, 0.25 mi. prior to Exit 48 Page 1: TO I-295 | STRAIGHT | ON US460

#### **I-95 NORTHBOUND**

Post 1N – Close ramp indicated on map

TRAFFIC CONTROL POSTS

Post 2N – Facilitate left-turn traffic from the I-95 SB off-ramp onto US 301 (S Crater Rd) NB

#### DETOUR ROUTING INSTRUCTIONS (From I-95 NB)\*\*\*

- Take Exit 45 to US 301 (S Crater Rd) NB
- Continue along US 301 (S Crater Rd) for 3.6 mi.
- Turn RIGHT onto US 460 (Wagner Rd) EB
- Continue along US 460 (Wagner Rd) for 0.8 mi.
- Take RIGHT exit for the I-95 NB access ramp

#### DETOUR ROUTING INSTRUCTIONS (I-95 NB to I-295 NB)\*\*\*

- Take Exit 45 to US 301 (S Crater Rd) NB
- Continue along US 301 (S Crater Rd) for 3.6 mi.
- Turn RIGHT onto US 460 (Wagner Rd) EB
- Continue along US 460 (Wagner Rd) for 2.3 mi.
- Turn RIGHT onto US 460 (County Dr) EB
- Continue along US 460 (County Dr) for 0.7 mi.
- Take RIGHT exit for the I-295 NB access ramp

#### \*\*\*DETOURS OCCUR SIMULTANEOUSLY

#### CHANGEABLE MESSAGE SIGNS\*\*\*\*

CMS I-95 NB MM 41.9

Page 1: ROAD | CLOSED | AHEAD

Page 2: FOLLOW | DETOUR

PCMS; I-95 NB, 1.0 mi. prior to Exit 41

Page 1: ACCIDENT | ROAD | CLOSED

Page 2: USE | ALT | ROUTE

PCMS-NB; US 460 EB, 0.25 mi. prior to Exit 48

Page 1: TO I-295 | STRAIGHT | ON US460









## **COORDINATING AGENCIES**

VDOT TOC – Richmond	Petersburg Communications Center	
Virginia State Police – Division 1		
Prince George County ECC		

Intersection	Operated By	Control Type*	Operation Type**
US 301 (S Crater Rd) @ Rte 629 (Rives Rd)	City of Petersburg		
US 301 (S Crater Rd) @ Walmart Entrance	City of Petersburg		
US 301 (S Crater Rd) @ Medical Park Blvd	City of Petersburg		
US 301 (S Crater Rd) @ Crater Cir	City of Petersburg		
US 301 (S Crater Rd) @ US 460 (Wagner Rd)	City of Petersburg		
US 460 (Wagner Rd) @ Medical Park Blvd	City of Petersburg		
US 460 (Wagner Rd) @ Normandy Dr	City of Petersburg		
US 460 (Wagner Rd) @ US 460 BUS (County Dr)	City of Petersburg		

<sup>\*</sup> Control Type: Remote or On-Site

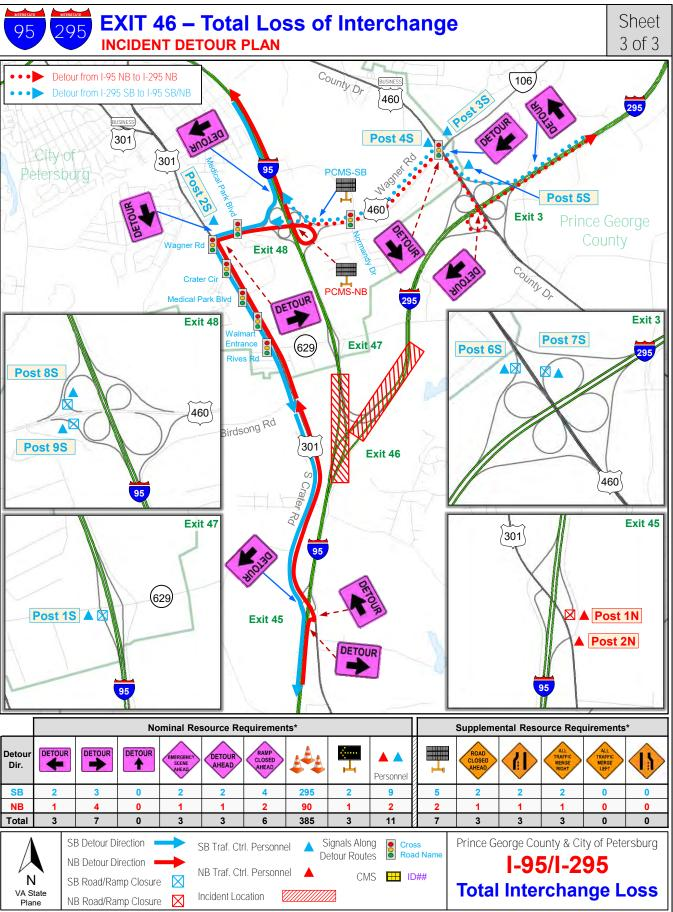








<sup>\*\*</sup> C = Coordinated; U = Uncoordinated; TBC = Time-Base Coordinated









### **I-95 SOUTHBOUND**

TRAFFIC CONTROL POSTS

Post 1S – Close ramp indicated on map

Post 2S – Facilitate left-turn traffic from Rte 629 (Rives Rd) WB onto US 301 (S Crater Rd) SB

### DETOUR ROUTING INSTRUCTIONS (From I-95 SB)\*\*\*

- Take Exit 47 to Rte 629 (Rives Rd) WB
- Continue along Rte 629 (Rives Rd) for 0.5 mi.
- Turn LEFT onto US 301 (S Crater Rd) SB
- Continue along US 301 (S Crater Rd) for 2.4 mi.
- Turn RIGHT onto the I-95 SB access ramp

### DETOUR ROUTING INSTRUCTIONS (I-95 SB to I-295 NB)\*\*\*

- Take Exit 48 to US 460 (Wagner Rd) EB
- Continue along US 460 (Wagner Rd) for 1.6 mi.
- Turn RIGHT onto US 460 (County Dr) EB
- Continue along US 460 (County Dr) for 0.7 mi.
- Take RIGHT exit for the I-295 NB access ramp

### \*\*\*DETOURS OCCUR SIMULTANEOUSLY

### **CHANGEABLE MESSAGE SIGNS\*\*\*\***

PCMS-SB; I-95 SB, 0.25 mi. prior to Exit 48A

Page 1: I-295 N | USE | EXIT 48A
Page 2: I-95 S | DETOUR | AHEAD
PCMS; I-95 SB, 1.0 mi. prior to Exit 52
Page 1: ACCIDENT | ROAD | CLOSED

Page 2: USE | ALT | ROUTE

### **I-95 NORTHBOUND**

### TRAFFIC CONTROL POSTS

Post 1N – Facilitate left-turn traffic from the I-95 NB off-ramp onto US 301 (S Crater Rd) NB

Post 2N – Facilitate left-turn traffic from Rte 629 (Rives Rd) EB onto the I-95 NB access ramp

Post 3N – Facilitate left-turn traffic from US 460 (County Dr) WB onto US 460 (Wagner Rd) WB

Post 4N – Close ramp indicated on map

# DETOUR ROUTING INSTRUCTIONS (From I-95 NB)\*\*\*

- Take Exit 45 to US 301 (S Crater Rd) NB
- Continue along US 301 (S Crater Rd) for 2.5 mi.
- Turn RIGHT onto Rte 629 (Rives Rd) EB
- Continue along Rte 629 (Rives Rd) for 0.6 mi.
- Turn LEFT onto the I-95 NB access ramp

### DETOUR ROUTING INSTRUCTIONS (I-295 SB to I-95 NB)\*\*\*

- Take Exit 3 to US 460 (County Dr) WB
- Continue along US 460 (County Dr) for 0.2 mi.
- Turn LEFT onto US 460 (Wagner Rd) WB
- Continue along US 460 (Wagner Rd) for 1.3 mi
- Take RIGHT exit for the I-95 NB access ramp

#### \*\*\*DETOURS OCCUR SIMULTANEOUSLY

### **CHANGEABLE MESSAGE SIGNS\*\*\*\***

CMS I-95 NB MM 41.9

Page 1: ROAD | CLOSED | AHEAD

Page 2: FOLLOW | DETOUR

PCMS; I-95 NB, 1.0 mi. prior to Exit 41

Page 1: ACCIDENT | ROAD | CLOSED

Page 2: USE | ALT | ROUTE

PCMS; I-295 SB 1.0 mi. prior to Exit 3

Page 1: ROAD | CLOSED | AHEAD

Page 2: DETOUR | AT EX 3 | US 460 W

PCMS; I-295 SB 5.0 mi. prior to Exit 3

Page 1: ACCIDENT | ROAD | CLOSED

Page 2: DETOUR | AHEAD

### COORDINATING AGENCIES

VDOT TOC – Richmond	Petersburg Communications Center	
Virginia State Police – Division 1		
Prince George County ECC		


### SIGNALS ALONG DETOUR ROUTES

Intersection	Operated By	Control Type*	Operation Type**
US 301 (S Crater Rd) @ Rte 629 (Rives Rd)	City of Petersburg		
US 460 (Wagner Rd) @ N Normandy Dr	City of Petersburg		
US 460 (Wagner Rd) @ US 460 BUS (County Dr)	City of Petersburg		















### **I-95 SOUTHBOUND**

### TRAFFIC CONTROL POSTS

Post 1S - Close ramp indicated on map

Post 2S - Close ramp indicated on map

Post 3S – Facilitate left-turn traffic from US 460 (Wagner Rd) WB onto US 301 (S Crater Rd) SB

Post 4S – Facilitate left-turn traffic from US 301 (S Crater Rd) SB onto Rte 629 (Rives Rd) EB

### **DETOUR ROUTING INSTRUCTIONS**

- Take Exit 48 to US 460 (Wagner Rd) WB
- Continue along US 460 (Wagner Rd) for 0.4 mi.
- Turn LEFT onto US 301 (S Crater Rd) SB
- Continue along US 301 (S Crater Rd) for 1.1 mi.
- Turn LEFT onto Rte 629 (Rives Rd) EB
- Continue along Rte 629 (Rives Rd) for 0.5 mi.
- Turn RIGHT onto the I-95 SB access ramp

### **CHANGEABLE MESSAGE SIGNS\*\*\*\***

PCMS; I-95 SB, 1.0 mi. prior to Exit 48
Page 1: ROAD | CLOSED | AHEAD
Page 2: FOLLOW | DETOUR

PCMS; I-95 SB, 1.0 mi. prior to Exit 52
Page 1: ACCIDENT | ROAD | CLOSED

Page 2: USE | ALT | ROUTE

### I-95 NORTHBOUND

TRAFFIC CONTROL POSTS

Post 1N – Close ramp indicated on map and facilitate leftturn traffic from the I-95 NB off-ramp onto Rte

629 (Rives Rd) WB

### **DETOUR ROUTING INSTRUCTIONS**

- Take Exit 47 to Rte 629 (Rives Rd) WB
- Continue along Rte 629 (Rives Rd) for 0.6 mi.
- Turn RIGHT onto US 301 (S Crater Rd) NB
- Continue along US 301 (S Crater Rd) NB for 1.1 mi.
- Turn RIGHT onto US 460 (Wagner Rd) EB
- Continue along US 460 (Wagner Rd) for 0.8 mi.
- Take RIGHT exit for the I-95 NB access ramp

### CHANGEABLE MESSAGE SIGNS\*\*\*\*

CMS I-95 NB MM 46.1

Page 1: ROAD | CLOSED | AHEAD

Page 2: FOLLOW | DETOUR

CMS I-95 NB MM 41.9

Page 1: ACCIDENT | ROAD CLOSED | AT EXIT 47

Page 2: USE | ALTERNATE | ROUTE
PCMS; I-295 SB 1.0 mi. prior to Exit 3
Page 1: ROAD | CLOSED | AHEAD
Page 2: DETOUR | AT EX 3 | US 460 W
PCMS; I-295 SB 5.0 mi. prior to Exit 3
Page 1: ACCIDENT | ROAD | CLOSED

Page 2: DETOUR | AHEAD

### **COORDINATING AGENCIES**

	VDOT TOC – Richmond	Petersburg Communications Center	
	Virginia State Police – Division 1		
1	Prince George County ECC		

Intersection	Operated By	Control Type*	Operation Type**
US 301 (S Crater Rd) @ Rte 629 (Rives Rd)	City of Petersburg		
US 301 (S Crater Rd) @ Walmart Entrance	City of Petersburg		
US 301 (S Crater Rd) @ Medical Park Blvd	City of Petersburg		
US 301 (S Crater Rd) @ Crater Cir	City of Petersburg		
US 301 (S Crater Rd) @ US 460 (Wagner Rd)	City of Petersburg		
US 460 (Wagner Rd) @ Medical Park Blvd	City of Petersburg		

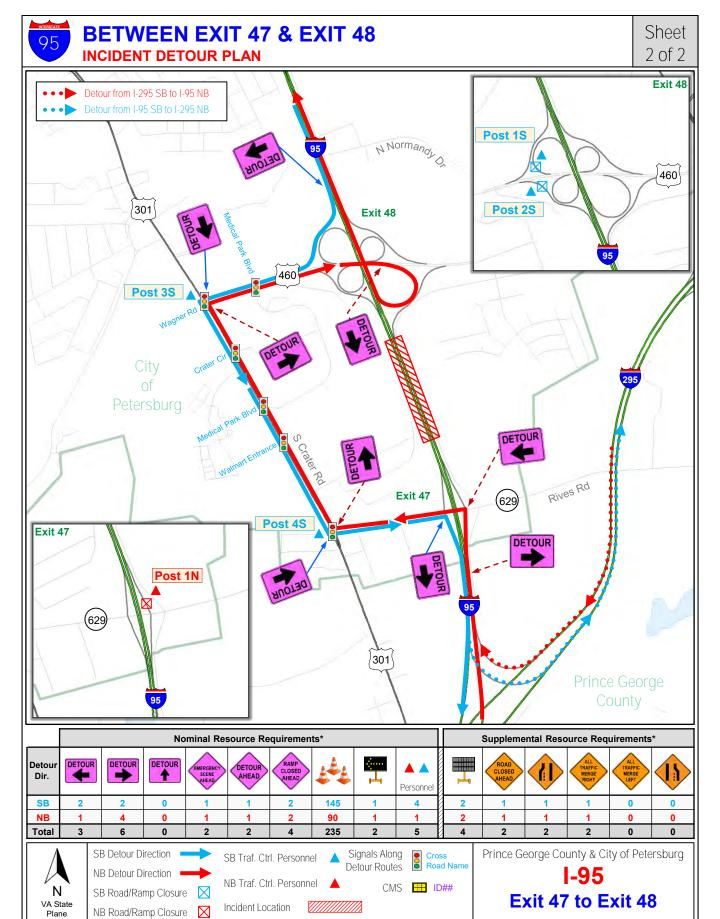
<sup>\*</sup> Control Type: Remote or On-Site

<sup>\*\*</sup> C = Coordinated; U = Uncoordinated; TBC = Time-Base Coordinated















### **I-95 SOUTHBOUND**

### TRAFFIC CONTROL POSTS

Post 1S - Close ramp indicated on map

Post 2S - Close ramp indicated on map

Post 3S – Facilitate left-turn traffic from US 460 BUS/US 301 (E Washington St) WB onto the I-95 SB access ramp

# I-95 NORTHBOUND

# TRAFFIC CONTROL POSTS

Post 1N – Close ramp indicated on map

Post 2N – Facilitate left-turn traffic from Rte 36 (E Bank St) EB onto Rte 36 (E Washington St) EB

Post 3N – Facilitate left-turn traffic from Rte 36 (Oaklawn Blvd) EB onto Rte 144 (Temple Ave) WB

Post 4N - Close ramp indicated on map

### **DETOUR ROUTING INSTRUCTIONS**

- Take Exit 54 to Rte 144 (Temple Ave) EB
- Continue along Rte 144 (Temple Ave) for 3.9 mi.
- Take RIGHT exit for Rte 36 (Oaklawn Blvd) WB
- Continue along Rte 36 (Oaklawn Blvd) for 3.8 mi.
- Take LEFT exit for the I-95 SB access ramp

# **DETOUR ROUTING INSTRUCTIONS**

- Take Exit 52 to Rte 36 (E Bank St) EB
- Continue along Rte 36 (E Bank St) for 0.5 mi.
- Turn LEFT onto Rte 36 (E Washington St) EB
- Continue along Rte 36 (E Washington St) for 3.3 mi.
- Turn LEFT onto Rte 144 (Temple Ave) WB
- Continue along Rte 144 (Temple Ave) for 3.4 mi
- Take RIGHT exit for the I-95 NB access ramp

### CHANGEABLE MESSAGE SIGNS\*\*\*\*

PCMS; I-95 SB, 1.0 mi. prior to Exit 54
Page 1: ROAD | CLOSED | AHEAD
Page 2: FOLLOW | DETOUR

PCMS; I-95 SB, 1.0 mi. prior to Exit 58
Page 1: ACCIDENT | ROAD | CLOSED

Page 2: USE | ALT | ROUTE

# CHANGEABLE MESSAGE SIGNS\*\*\*\*

PCMS; I-95 NB, 1.0 mi. prior to Exit 52 Page 1: ROAD | CLOSED | AHEAD Page 2: FOLLOW | DETOUR

CMS I-95 NB MM 46.1

Page 1: ACCIDENT | ROAD CLOSED | AT EXIT 52

Page 2: USE | ALTERNATE | ROUTE

# **COORDINATING AGENCIES**

VDOT TOC – Richmond	City of Colonial Heights ECC	
Prince George County ECC	Petersburg Communications Center	
Virginia State Police – Division 1		

Intersection	Operated By	Control Type*	Operation Type**
US 301/US 460 BUS (E Washington St) @ US 301 (S Crater Rd)	City of Petersburg		
Rte 36 (E Bank St) @ Rte 36 (E Washington St)	City of Petersburg		
Rte 36 (E Washington St) @ Courthouse Rd	City of Petersburg		
Rte 36 (Oaklawn Blvd) @ Lee Ave	VDOT		
Rte 36 (Oaklawn Blvd) @ Rte 144 EB off-ramp	VDOT		
Rte 36 (Oaklawn Blvd) @ Sisisky Blvd	VDOT		
Rte 144 (Temple Ave) @ Rte 645 (River Rd)	VDOT		
Rte 144 (Temple Ave) @ Rte 645 (Puddledock Rd)	VDOT		
Rte 144 (Temple Ave) @ Charles H Dimmock Pkwy	City of Colonial Heights		
Rte 144 (Temple Ave) @ Southpark Blvd	City of Colonial Heights		
Rte 144 (Temple Ave) @ Conduit Rd	City of Colonial Heights		


<sup>\*</sup> Control Type: Remote or On-Site

<sup>\*\*</sup> C = Coordinated; U = Uncoordinated; TBC = Time-Base Coordinated















Sheet 1 of 2

<u> </u>		
I-95 SOUTHBOUND	I-95 NORTHBOUND	
TRAFFIC CONTROL POSTS	TRAFFIC CONTROL POSTS	
Post 1S – Close ramp indicated on map Post 2S – Close ramp indicated on map Post 3S – Close ramp indicated on map Post 4S – Close ramp indicated on map	NONE	
<ul> <li>DETOUR ROUTING INSTRUCTIONS</li> <li>Take Exit 75 to I-64 WB</li> <li>Continue along I-64 WB for 9.5 mi.</li> <li>Take Exit 200 to I-295 SB</li> <li>Continue along I-295 SB for 28.9 mi.</li> <li>Keep STRAIGHT to merge onto I-95 SB</li> </ul>	DETOUR ROUTING INSTRUCTIONS  NONE	
CHANGEABLE MESSAGE SIGNS****  PCMS; I-95 SB, 1.2 mi. prior to Exit 75  Page 1: I-95 S   CLOSED   AT EX 75  Page 2: ALT RTE   I-64E TO   I-295 S  PCMS; I-95 SB / I-64 EB, 0.2 mi prior to Exit 78  Page 1: I-95 S   CLOSED   AT EX 75  Page 2: ALT RTE   I-64E TO   I-295 S  CMS I-64 WB MM 194.3, CMS I-95 SB MM 81.2, CMS I-64  EB MM 182.0  Page 1: ACCIDENT   I-95 S CLOSED   AT EXIT 75  Page 2: USE   ALTERNATE   ROUTE  PCMS; I-64 WB, 2.0 mi prior to Exit 200  Page 1: EXIT 190   TO I-95S   CLOSED  Page 2: ALT RTE   USE   I-295 S  CMS; I-64 WB MM 207  Page 1: ACCIDENT   I-95 S   CLOSED	CHANGEABLE MESSAGE SIGNS**** NONE	
Page 1: ACCIDENT   1-93 S   CLOSED  Page 2: ALT RTE   USE   I-295 S		

# **COORDINATING AGENCIES**


VDOT TOC – Richmond	Henrico County Police Division	City of Hopewell Communications Center
Virginia State Police – Division 1	Prince George County ECC	
Chesterfield County ECC	City of Richmond Department of	
	Emergency Communications	







Sheet 2 of 2









Sheet 1 of 3

### **I-295 SOUTHBOUND**

# TRAFFIC CONTROL POSTS

Posts 1S & 2S – Close ramp indicated on map

Post 3S – Facilitate merging traffic from I-295 off-ramp onto the left-turn lane of US 460 (County Dr) WB

Posts 4S & 5S – Facilitate left-turn traffic from US 460 (County Dr) WB onto US 460 (Wagner Rd) WB

Post 6S – Facilitate left-turn traffic from US 460 (County Dr) WB onto US 301 (S Crater Rd) SB

Posts 7S-9S - Close ramp indicated on map

### DETOUR ROUTING INSTRUCTIONS (I-95 SB to I-95 SB)\*\*\*

- Take Exit 48 to US 460 (Wagner Rd) WB
- Continue along US 460 (Wagner Rd) for 0.4 mi.
- Turn LEFT onto US 301 (Crater Rd) SB
- Continue along US 301 (Crater Rd) SB for 3.4 mi.
- Take RIGHT exit for the I-95 SB access ramp

### DETOUR ROUTING INSTRUCTIONS (I-295 SB to I-95 NB)\*\*

- Take Exit 3 to US 460 (County Dr) NB
- Continue along US 460 (County Dr) for 0.2 mi.
- Take LEFT onto US 460 (Wagner Rd) WB
- Continue along US 460 (Wagner Rd) for 1.3 mi
- Take RIGHT exit for the I-95 NB access ramp

### DETOUR ROUTING INSTRUCTIONS (I-295 SB to I-95 SB)\*\*\*

- Take Exit 3 to US 460 (County Dr) NB
- Continue along US 460 (County Dr) for 0.2 mi.
- Take LEFT onto US 460 (Wagner Rd) WB
- Continue along US 460 (Wagner Rd) for 2.3 miles
- Turn LEFT onto US 301 (Crater Rd) SB
- Continue along US 301 (Crater Rd) for 3.4 mi.
- Take RIGHT exit for the I-95 SB access ramp

### \*\*\*DETOURS OCCUR SIMULTANEOUSLY

### CHANGEABLE MESSAGE SIGNS\*\*\*\*

PCMS; I-95 SB, 1.0 mi. prior to Exit 48

Page 1: ROAD | CLOSED | AHEAD

Page 2: FOLLOW | DETOUR

PCMS; I-95 SB, 1.0 mi. prior to Exit 52

Page 1: ACCIDENT | ROAD | CLOSED

Page 2: USE | ALT | ROUTE

PCMS; I-295 SB, 1.0 mi. prior to Exit 3

Page 1: ROAD | CLOSED | AHEAD

Page 2: FOLLOW | DETOUR

PCMS; I-295 SB, 2.0 mi. prior to Exit 9

Page 1: ACCIDENT | ROAD | CLOSED

Page 2: USE | ALT | ROUTE

PCMS; US 460 WB, 0.25 mi. prior to Exit 48

Page 1: TO I-95S | STRAIGHT | ON US460

Page 2: FOLLOW | DETOUR

### **I-295 NORTHBOUND**

TRAFFIC CONTROL POSTS

Post 1N – Close ramp indicated on map

Post 2N – Facilitate left-turn traffic from the I-95 SB off-ramp onto US 301 (S Crater Rd) NB

### DETOUR ROUTING INSTRUCTIONS (To I-95 NB)\*\*\*

- Take Exit 45 for the US 301(Crater Rd) access ramp
- Turn LEFT onto US 301 (Crater Rd) NB
- Continue along US 301 (Crater Rd) for 3.6 mi.
- Turn RIGHT onto US 460 (Wagner Rd) EB
- Continue along US 460 (Wagner Rd) for 0.8 mi.
- Take RIGHT exit for the I-95 NB access ramp

# DETOUR ROUTING INSTRUCTIONS (To I-295 NB)\*\*\*

- Take Exit 45 for the US 301 (Crater Rd) access ramp
- Turn LEFT onto US 301 (Crater Rd) NB
- Continue along US 301 (Crater Rd) for 3.6 mi.
- Turn RIGHT onto US 460 (Wagner Rd) EB
- Continue along US 460 (Wagner Rd) for 2.3 mi.
- Take RIGHT onto US 460 (County Dr) SB
- Continue along US 460 (County Dr) for 0.7 mi.
- Take RIGHT exit for the I-295 NB access ramp

### \*\*\*DETOURS OCCUR SIMULTANEOUSLY

### CHANGEABLE MESSAGE SIGNS\*\*\*\*

PCMS; I-95 NB, 1.0 mi. prior to Exit 45

Page 1: ROAD | CLOSED | AHEAD

Page 2: FOLLOW | DETOUR

CMS I-95 NB at MM 41.9

Page 1: ACCIDENT | ROAD CLOSED | AT EXIT 45


Page 2: USE | ALTERNATE | ROUTE PCMS; US 460 EB, 0.25 mi. prior to Exit 48 Page 1: TO I-295 | STRAIGHT | ON US460

Page 2: FOLLOW | DETOUR









Sheet 2 of 3

# **COORDINATING AGENCIES**

VDOT TOC – Richmond	Prince George ECC	
Virginia State Police – Division 1	City of Petersburg Communications Center	

Intersection	Operated By	Control Type*	Operation Type**
US 301 (Crater Rd) @ N Plains Dr	City of Petersburg		
US 301 (Crater Rd) @ Walmart Entrance	City of Petersburg		
US 301 (Crater Rd) @ Medical Park Blvd	City of Petersburg		
US 301 (Crater Rd) @ Crater Cir	City of Petersburg		
US 301 (Crater Rd) @ Wagner Rd	City of Petersburg		
US 460 (Wagner Rd) @ Medical Park Blvd	City of Petersburg		
US 460 (Wagner Rd) @ Normandy Dr	City of Petersburg		
US 460 (Wagner Rd) @ US 460 (County Dr)	City of Petersburg		

<sup>\*</sup> Control Type: Remote or On-Site

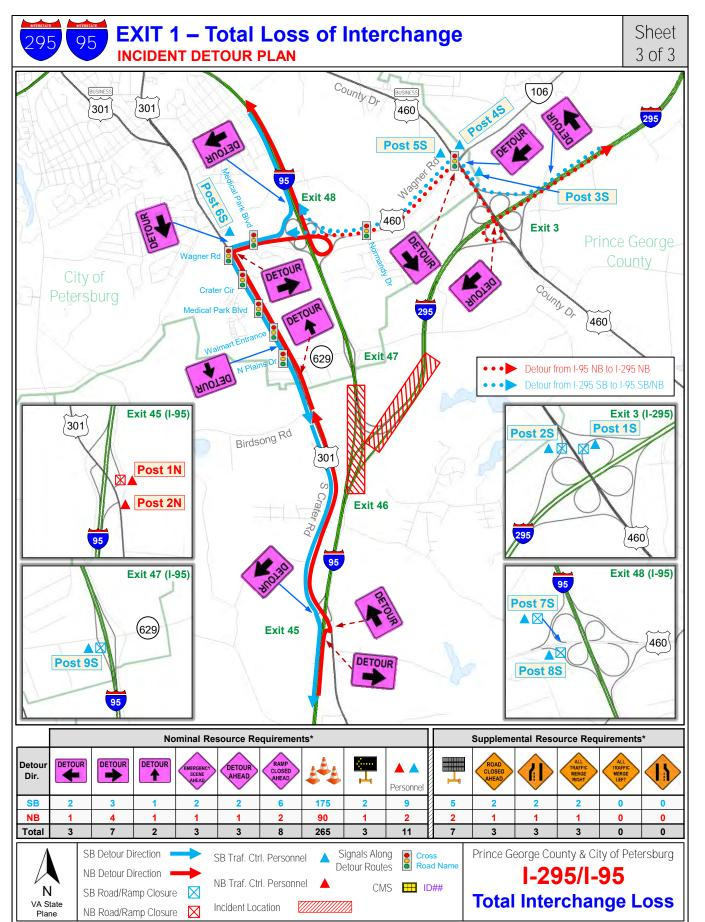








<sup>\*\*</sup> C = Coordinated; U = Uncoordinated; TBC = Time-Base Coordinated









# **I-295 SOUTHBOUND**

### **I-295 NORTHBOUND**

### TRAFFIC CONTROL POSTS

### TRAFFIC CONTROL POSTS

Posts 1S & 2S – Close ramp indicated on map

Post 1N – Close ramp indicated on map

Post 3S – Facilitate merging traffic from I-295 off-ramp onto the left-turn lane of US 460 (County Dr) WB Posts 4S & 5S - Facilitate left-turn traffic from US 460 (County Dr) WB onto US 460 (Wagner Rd) WB

Post 2N - Close ramp indicated on map

# DETOUR ROUTING INSTRUCTIONS (I-295 SB to I-95 SB)\*\*\*

# DETOUR ROUTING INSTRUCTIONS (I-95 NB to I-295 NB)\*\*\*

• Take Exit 3 to US 460 (County Dr) WB

- Take LEFT exit onto I-95 NB • Continue along I-95 for 1.9 mi.
- Continue along US 460 (County Dr) for 0.2 mi.
- Take Exit 48 for US 460 (Wagner Rd) EB
- Turn LEFT onto US 460 (Wagner Rd) WB
- Continue along US 460 (Wagner Rd) for 1.7 mi. • Take RIGHT exit for the I-95 SB access ramp
- Continue along US 460 (Wagner Rd) for 1.2 mi.
- DETOUR ROUTING INSTRUCTIONS (I-295 SB to I-95 NB)\*\*\*
- Turn RIGHT onto US 460 (County Dr) EB • Continue along US 460 (County Dr) for 0.7 mi.
- Take Exit 3 to US 460 (County Dr) WB
- Take LEFT exit for the I-295 NB access ramp
- Continue along US 460 (County Dr) for 0.2 mi.
- Take RIGHT exit to US 460 (Wagner Rd) EB
- Turn LEFT onto US 460 (Wagner Rd) WB
- Continue along US 460 (Wagner Rd) for 1.6 mi.

DETOUR ROUTING INSTRUCTIONS (I-95 SB to I-295 NB)\*\*\*

- Continue along US 460 (Wagner Rd) for 1.3 mi.
- Turn RIGHT onto US 460 (County Dr) EB
- Take RIGHT exit for the I-95 NB access ramp
- Continue along US 460 (County Dr) for 0.7 mi.
- Take LEFT exit for the I-295 NB access ramp

# \*\*\*DETOURS OCCUR SIMULTANEOUSLY

# \*\*\*DETOURS OCCUR SIMULTANEOUSLY

### CHANGEABLE MESSAGE SIGNS\*\*\*\*

### CHANGEABLE MESSAGE SIGNS\*\*\*\*

PCMS; I-95 SB, 1.0 mi. prior to Exit 48 Page 1: TO I-295 | USE | EXIT 48 Page 2: FOLLOW | DETOUR

CMS I-95 NB MM 46.1

PCMS; I-95 SB, 1.0 mi. prior to Exit 52 Page 1: ACCIDENT | I-295 N | CLOSED Page 1: I-295 | CLOSED | AHEAD Page 2: DETOUR | USE | EXIT 48

Page 2: USE | ALT | ROUTE

CMS I-95 NB MM 41.9

PCMS; I-295 SB, 1.0 mi. prior to Exit 3 Page 1: ROAD | CLOSED | AHEAD

Page 1: ACCIDENT | I-295 NORTH | EXIT 46 CLOSED

Page 2: FOLLOW | DETOUR

Page 2: USE | ALTERNATE | ROUTE

PCMS; I-295 SB, 2.0 mi. prior to Exit 9 Page 1: ACCIDENT | ROAD | CLOSED

Page 2: USE | ALT | ROUTE

CMS I-95 SB MM 88.4


Page 1: ACCIDENT I-295S | ROAD CLOSED | AT EXIT 3

Page 2: USE | ALTERNATE | ROUTE









Sheet 2 of 3

# **COORDINATING AGENCIES**

VDOT TOC – Richmond	Prince George ECC	
Virginia State Police – Division 1	City of Petersburg Communications Center	

Intersection	Operated By	Control Type*	Operation Type**
US 460 (Wagner Rd) @ Normandy Dr	City of Petersburg		
US 460 (Wagner Rd) @ US 460 (County Dr)	City of Petersburg		

<sup>\*</sup> Control Type: Remote or On-Site

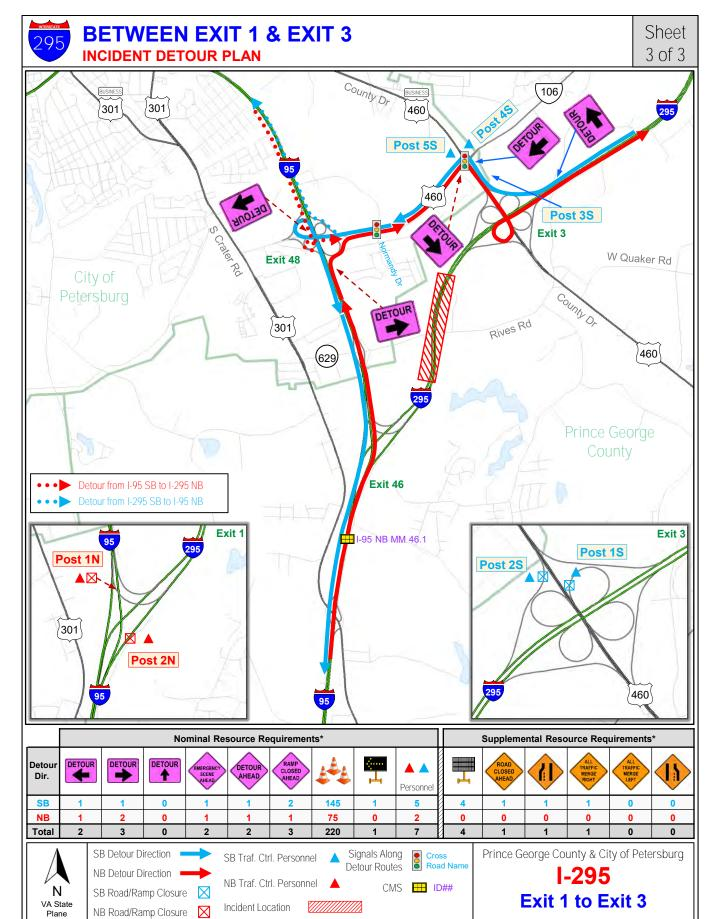








<sup>\*\*</sup> C = Coordinated; U = Uncoordinated; TBC = Time-Base Coordinated









### **I-295 SOUTHBOUND**

# TRAFFIC CONTROL POSTS

Post 1S - Close ramp indicated on map

Post 2S - Close ramp indicated on map

Post 3S – Facilitate left-turn traffic from Rte 144 (Temple Ave) WB onto I-95 SB access ramp

### **DETOUR ROUTING INSTRUCTIONS**

- Take Exit 9 onto Rte 36 (Oaklawn Blvd) WB
- Continue along Rte 36 (Oaklawn Blvd) for 0.6 mi.
- Take RIGHT exit onto Rte 144 (Temple Ave) NB
- Continue along Rte 144 (Temple Ave) for 4.2 mi.
- Take LEFT onto I-95 SB access ramp
- · Continue along I-95 for 3.2 mi.
- Take Exit 50
- Continue along exit ramp for 0.6 mi.
- Take LEFT exit onto US 460 (County Dr) EB
- Continue along US 460 (County Dr) for 3.2 mi.
- Take RIGHT exit for the I-295 access ramp

### CHANGEABLE MESSAGE SIGNS\*\*\*\*

PCMS; I-295 SB, 1.0 mi. prior to Exit 9 Page 1: ROAD | CLOSED | AHEAD Page 2: FOLLOW | DETOUR

PCMS; I-295 SB, 1.0 mi. prior to Exit 15 Page 1: ACCIDENT | ROAD | CLOSED

Page 2: USE | ALT | ROUTE

CMS I-295 SB MM 36.1

Page 1: ACCIDENT | ROAD CLOSED | AT EXIT 9

Page 2: USE | ALTERNATE | ROUTE

CMS I-95 SB MM 88.4

Page 1: ACCIDENT I-295S | ROAD CLOSED | AT EXIT 9

Page 2: USE | ALTERNATE | ROUTE

### **I-295 NORTHBOUND**

TRAFFIC CONTROL POSTS

Post 1N – Close ramp indicated on map Post 2N – Close ramp indicated on map

Post 3N – Facilitate left-turn traffic from Rte 144 (Temple

Ave) EB onto Rte 36 (Oaklawn Blvd) EB

### **DETOUR ROUTING INSTRUCTIONS**

- Take Exit 3 for US 460 (County Dr) WB
- Continue along US 460 (County Dr) for 3.2 mi.
- · Keep LEFT at fork to I-95 NB
- Continue along I-95 for 3.6 mi.
- Take Exit 54 onto Rte144 (Temple Ave) NB
- Continue along Rte 144 (Temple Ave) for 4.0 mi.
- Turn LEFT at Rte 36 (Oaklawn Blvd) EB
- Continue along Rte 36 (Oaklawn Blvd) for 1.2 mi.
- Take RIGHT exit for the I-295 NB access ramp

### CHANGEABLE MESSAGE SIGNS\*\*\*\*

PCMS; I-295 NB, MM 1.2

Page 1: ROAD | CLOSED | AHEAD Page 2: FOLLOW | DETOUR

CMS I-95 NB MM 41.9

Page 1: ACCIDENT I-295N | ROAD CLOSED | AT EXIT 3

Page 2: USE | ALTERNATE | ROUTE

CMS I-95 NB MM 46.1

Page 1: ACCIDENT I-295N | ROAD CLOSED | AT EXIT 3

Page 2: DETOUR | USE | I-95 EXIT 54

### COORDINATING AGENCIES

VDOT TOC – Richmond	Prince George ECC	
Virginia State Police – Division 1	City of Petersburg Communications	
	Center	
Colonial Heights ECC		










Intersection	Operated By	Control Type*	Operation Type**
US 460 (County Dr) @ Wagner Road	City of Petersburg		
US 460 (County Dr) @ Hickory Hill Road	City of Petersburg		
Rte 144 (Temple Ave) @ I-95 SB Ramp	City of Petersburg		
Rte 144 (Temple Ave) @ Conduit Rd	City of Petersburg		
Rte 144 (Temple Ave) @ Southpark Blvd	City of Petersburg		
Rte 144 (Temple Ave) @ Dimmock Ct	City of Petersburg		
Rte 144 (Temple Ave) @ Puddledock Rd	VDOT	On-Site	U
Rte 144 (Temple Ave) @ River Rd	VDOT	On-site	U
Rte 36 (Oaklawn Blvd) @ Rte 144 (Temple Ave) Off Ramp	VDOT	Remote	С
Rte 36 (Oaklawn Blvd) @ Temple Ave On Ramp/Sisisky Blvd	VDOT	Remote	С
Rte 36 (Oaklawn Blvd) @ Crossing Blvd	VDOT	Remote	С
Rte 36 (Oaklawn Blvd) @ Tri-Cities Blvd	VDOT	Remote	С
Rte 36 (Oaklawn Blvd) @ Jefferson Park Rd	VDOT	Remote	С

<sup>\*</sup> Control Type: Remote or On-Site








<sup>\*\*</sup> C = Coordinated; U = Uncoordinated; TBC = Time-Base Coordinated

Sheet 3 of 3









### **I-295 SOUTHBOUND**

# **I-295 NORTHBOUND**

TRAFFIC CONTROL POSTS

### TRAFFIC CONTROL POSTS

### Post 1S – Close ramp indicated on map

Post 2S - Close ramp indicated on map

Post 3S – Facilitate left-turn traffic from Rte 144 (Temple Ave) SB to Rte 36 (Oaklawn Blvd) EB

### **DETOUR ROUTING INSTRUCTIONS**

- Take Exit 15 to Rte 10 (Hundred Rd) WB
- Continue along Rte 10 (Hundred Rd) WB for 3.7 mi.
- Take RIGHT exit onto I-95 SB access ramp
- Continue along I-95 for 7.1 mi.
- Take Exit 54
- Turn RIGHT onto Rte 144 (Temple Ave) SB
- Continue along Rte144 (Temple Ave) for 4.0 mi.
- Turn LEFT onto Rte 36 (Oaklawn Blvd) EB
- Continue along Rte 36 (Oaklawn Blvd) for 0.9 mi.
- Take RIGHT exit for the I-295 SB access ramp

# Post 2N - Close ramp indicated on map

Post 1N - Close ramp indicated on map

### **DETOUR ROUTING INSTRUCTIONS**

- Take Exit 9 onto Rte 36 (Oaklawn Blvd) WB
- Continue along Rte 36 (Oaklawn Blvd) for 0.8 mi.
- Take RIGHT exit onto Rte 144 (Temple Ave) NB
- Continue along Rte 144 (Temple Ave) for 3.9 mi. • Take RIGHT exit onto I-95 NB access ramp
- Continue along I-95 for 6.3 mi.
- Take Exit 61 onto Rte 10 (Hundred Rd) EB
- Continue along Rte 10 (Hundred Rd) for 4.0 mi.
- Take RIGHT exit for the I-295 NB access ramp

### CHANGEABLE MESSAGE SIGNS\*\*\*\*

PCMS; I-295 SB, 1.0 mi. prior to Exit 15 Page 1: ROAD | CLOSED | AHEAD Page 2: FOLLOW | DETOUR

PCMS; I-295 SB, 5.0 mi. prior to Exit 15 Page 1: ACCIDENT | ROAD | CLOSED

Page 2: DETOUR | AHEAD CMS I-295 SB MM 36.1

Page 1: ACCIDENT | ROAD CLOSED | AT EXIT 15

Page 2: USE | ALTERNATE | ROUTE

CMS I-95 SB MM 88.4

Page 1: ACCIDENT I-295S | ROAD CLOSED | AT EXIT

Page 2: USE | ALTERNATE | ROUTE

# CHANGEABLE MESSAGE SIGNS\*\*\*\*

PCMS; I-295 NB, 1.0 mi. prior to Exit 9 Page 1: ROAD | CLOSED | AHEAD Page 2: FOLLOW | DETOUR PCMS; I-295 NB, 5.0 mi. prior to Exit 9

Page 1: ACCIDENT | ROAD | CLOSED

Page 2: DETOUR | AHEAD

CMS I-95 NB MM 46.1

Page 1: ACCIDENT I-295N | ROAD CLOSED | AT EXIT 9

Page 2: DETOUR | STRAIGHT | ON I-95

CMS I-95 NB MM 41.9

Page 1: ACCIDENT I-295N | ROAD CLOSED | AT EXIT 9

Page 2: USE | ALTERNATE | ROUTE

### COORDINATING AGENCIES

VDOT TOC – Richmond	Prince George ECC	
Virginia State Police – Division 1	Chesterfield County ECC	
Colonial Heights ECC	City of Hopewell Communications	
	Center	









Intersection	Operated By	Control Type*	Operation Type**
Rte 36 (Oaklawn Blvd) WB @ Jefferspn Park Rd	VDOT	Remote	С
Rte 36 (Oaklawn Blvd) WB @ Tri-Cities Blvd	VDOT	Remote	С
Rte 36 (Oaklawn Blvd) WB @ Crossing Blvd	VDOT	Remote	С
Rte 36 (Oaklawn Blvd) EB @ Rte 144 (Temple Ave) Off-Ramp	VDOT	Remote	С
Rte 36 (Oaklawn Blvd) EB @ Temple Ave On Ramp/Sisisky Blvd	VDOT	Remote	С
Rte 144 (Temple Ave) NB @ River Rd	VDOT	Remote	С
Rte 144 (Temple Ave) WB @ Puddledock Rd	VDOT	Remote	С
Rte 144 (Temple Ave) WB @ Charles H Dimmock Pkwy	City of Petersburg		
Rte 144 (Temple Ave) WB @ Southpark Blvd	City of Petersburg		
Rte 144 (Temple Ave) WB @ Conduit Rd	City of Petersburg		
Rte 144 (Temple Ave) WB @ I-95 SB access ramp	City of Petersburg		
Rte 10 (Hundred Rd) EB @ Old Stage Rd	VDOT	Remote	С
Rte 10 (Hundred Rd) EB @ Rivers Bend Blvd	VDOT	Remote	С
Rte 10 (Hundred Rd) EB @ Bermuda Orchard Ln	VDOT	Remote	С
Rte 10 (Hundred Rd) EB @ Kingston Ave	VDOT	Remote	С

<sup>\*</sup> Control Type: Remote or On-Site



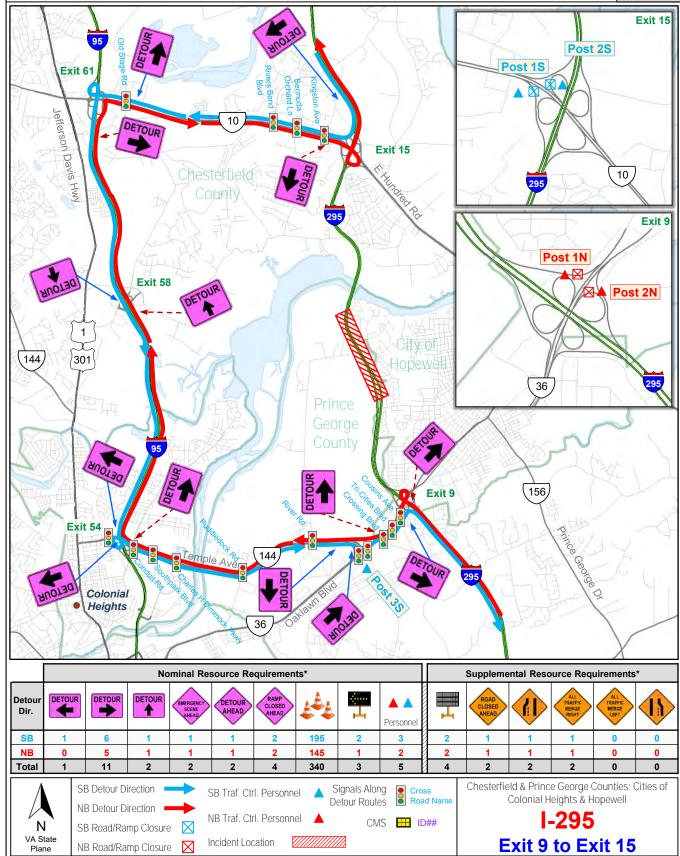






<sup>\*\*</sup> C = Coordinated; U = Uncoordinated; TBC = Time-Base Coordinated

Sheet 3 of 3









# **I-66 EASTBOUND**

### TRAFFIC CONTROL POSTS

Post 1E – Close ramp indicated on map

Post 2E - Close ramp indicated on map and facilitate leftturn traffic from I-66 EB off-ramp onto Rte 234 (Sudley Rd) NB

Post 3E – Facilitate left-turn traffic from US 29 (Lee Hwy) onto I-66 EB access ramp

### **I-66 WESTBOUND**

TRAFFIC CONTROL POSTS

Post 1W – Close ramp indicated on map Post 2W - Close ramp indicated on map

Post 3W – Facilitate left-turn traffic from US 29 (Lee Hwy) WB onto Rte 234 (Sudley Rd) SB

### **DETOUR ROUTING INSTRUCTIONS**

- Take Exit 47 for Rte 234 (Sudley Rd)
- Turn LEFT onto Rte 234 (Sudley Rd) NB
- Continue along Rte 234 (Sudley Rd) for 1.3 mi.
- Turn RIGHT onto US 29 (Lee Hwy) EB
- Continue along US 29 (Lee Hwy) for 4.5 mi.
- Turn LEFT for the I-66 EB access ramp

### **DETOUR ROUTING INSTRUCTIONS**

- Take Exit 52 to US 29 (Lee Hwy) WB
- Turn RIGHT onto US 29 (Lee Hwy) WB
- Continue along US 29 (Lee Hwy) for 4.5 mi.
- Turn LEFT onto Rte 234 (Sudley Rd) SB
- Continue along Rte 234 (Sudley Rd) for 1.1 mi.

### CHANGEABLE MESSAGE SIGNS\*\*\*\*

DMS 10; I-66 WB at MM 46.7

Page 1: I-66 WEST | CLOSED AHEAD | FOLLOW

**DETOUR** 

DMS 2120

Page 1: I-66 EAST | CLOSED AT EXIT 47 | USE ALT

ROUTE PCMS TBD12

Page 1: I-66 E | CLOSED | AT EX 47

Page 2: USE | ALT | ROUTE

# • Take RIGHT exit for the I-66 WB access ramp

CHANGEABLE MESSAGE SIGNS\*\*\*\*

DMS 640; I-66 WB at MM 54.6

Page 1: I-66 WEST | CLOSED AHEAD | FOLLOW

**DETOUR** 

DMS 620; DMS 610; DMS 600; DMS 1540; DMS 1490; DMS 1480; DMS 1470; DMS 1460; DMS 430; DMS 1850;

DMS 530; DMS 1860; DMS 540; DMS 590

Page 1: I-66 WEST | CLOSED AT EXIT 52 | USE ALT

ROUTE

### COORDINATING AGENCIES

McConnell PSTOC	Prince William County Police	
Virginia State Police – Area Office 9		
Virginia State Police – Area Office 11		

Intersection	Operated By	Control Type*	Operation Type**
I-66 EB ramp @ Rte 234 (Sudley Rd)			
Rte 234 (Sudley Rd) @ Vandor Ln	VDOT	Remote	TBC
Rte 234 (Sudley Rd) @ Battleview Pkwy	VDOT	Remote	TBC
Rte 234 (Sudley Rd) @ US 29 (Lee Hwy)	VDOT	Remote	U
US 29 (Lee Hwy) @ Rte 621 (Bull Run Post Office Rd)	VDOT	Remote	U
US 29 (Lee Hwy) @ Rte 609 (Pleasant Valley Rd)	VDOT	Remote	U
US 29 (Lee Hwy) @ Paddington Ln	VDOT	Remote	TBC
US 29 (Lee Hwy) @ Stone Rd	VDOT	Remote	TBC
US 29 (Lee Hwy) @ I-66 EB access ramp	VDOT	Remote	TBC
US 29 (Lee Hwy) @ I-66 WB access ramp	VDOT	Remote	TBC

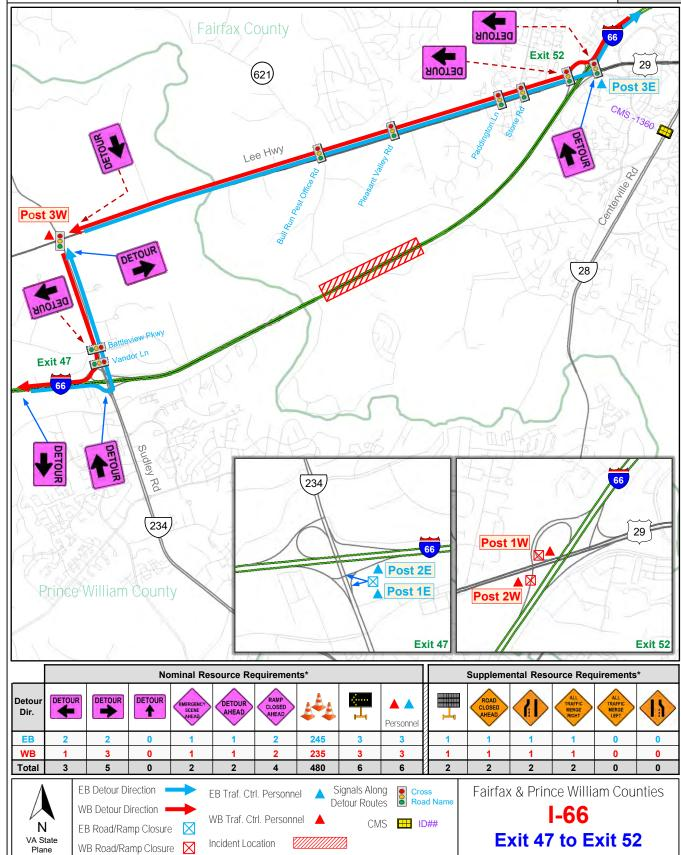
<sup>\*\*</sup> C = Coordinated; U = Uncoordinated; TBC = Time-Base Coordinated \* Control Type: Remote or On-Site







Sheet 2 of 2









### **I-66 EASTBOUND I-66 WESTBOUND** TRAFFIC CONTROL POSTS TRAFFIC CONTROL POSTS Post 1E – Facilitate left-turn traffic from I-66 EB off-ramp Post 1W – Facilitate left-turn traffic from Rte 234 (Sudley onto I-66 EB on-ramp Rd) NB onto the ramp to I-66 WB Post 2E- Controlling the flow of traffic on Rte 234 (Sudley Rd) NB while facilitating incoming traffic from the I-66 WB off ramp into the left turn I detour lanes **DETOUR ROUTING INSTRUCTIONS DETOUR ROUTING INSTRUCTIONS** • Take Exit 47 to Rte 234 (Sudley Rd) • Take Exit 47 to Rte 234 (Sudley Rd) • Keep LEFT for the I-66 EB access ramp • Merge immediately LEFT for the I-66 WB access ramp CHANGEABLE MESSAGE SIGNS\*\*\*\* CHANGEABLE MESSAGE SIGNS\*\*\*\* DMS 10: I-66 WB at MM 46.7 DMS 690: I-66 WB at MM 48.2 Page 1: I-66 WEST | CLOSED AHEAD | FOLLOW Page 1: I-66 WEST | CLOSED AHEAD | FOLLOW **DETOUR DETOUR** DMS 2120 DMS 670; DMS 660; DMS 650; DMS 1540; DMS 1490; DMS 1480; DMS 1470; DMS 1460; DMS 430; DMS 1850; Page 1: I-66 EAST | CLOSED AT EXIT 47 | USE ALT ROUTE DMS 530; DMS 1860; DMS 540; DMS 590; DMS 640 PCMS TBD12 Page 1: I-66 WEST | CLOSED AT EXIT 47 | USE ALT

# **COORDINATING AGENCIES**

Page 2: USE | ALT | ROUTE

Page 1: I-66 E | CLOSED | AT EX 47

McConnell PSTOC	
Virginia State Police – Area Office 11	
Prince William County Police	

### SIGNALS ALONG DETOUR ROUTES

Intersection	Operated By	Control Type*	Operation Type**
Rte 234 (Sudley Rd) @ Vandor Ln)	VDOT	Remote	TBC
I-66 EB ramp @ Rte 234 (Sudley Rd)			

<sup>\*</sup> Control Type: Remote or On-Site

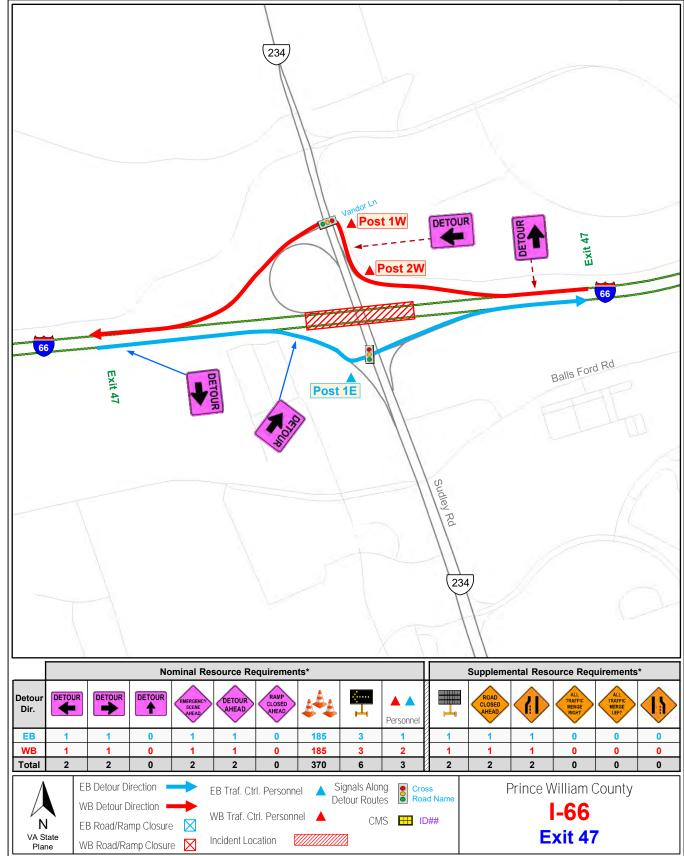
ROUTE







<sup>\*\*</sup> C = Coordinated; U = Uncoordinated; TBC = Time-Base Coordinated









Sheet 1 of 2

# **I-66 EASTBOUND**

# TRAFFIC CONTROL POSTS

Post 1E – Close ramp indicated on map

Post 2E – Facilitate left-turn traffic from Rte 234 (Sudley Rd) SB onto the ramp to I-66 EB

### **DETOUR ROUTING INSTRUCTIONS**

- Take Exit 43B to US 29 (Lee Hwy) EB
- Continue along US 29 (Lee Hwy) for 4.1 mi.
- Turn RIGHT onto Rte 234 (Sudley Rd) SB
- Continue along Rte 234 (Sudley Rd) for 1.3 mi.
- Take LEFT exit for the I-66 EB access ramp

### **CHANGEABLE MESSAGE SIGNS\*\*\*\***

PCMS; I-66 EB 1.0 mi. prior to Exit 43
Page 1: I-66 E | CLOSED | AHEAD
Page 2: FOLLOW | DETOUR
PCMS: L66 EB 3.0 mi. prior to Exit 43

PCMS; I-66 EB 3.0 mi. prior to Exit 43 Page 1: I-66 E | CLOSED | AT EX 43

Page 2: USE | ALT | ROUTE

DMS 2120

Page 1: I-66 EAST | CLOSED AT EXIT 43 | USE ALT

ROUTE

### **I-66 WESTBOUND**

TRAFFIC CONTROL POSTS

Post 1W – Close ramp indicated on map Post 2W – Facilitate left-turn traffic from Rte 234 (Sudley Rd) NB onto US 29 (Lee Hwy) WB

### **DETOUR ROUTING INSTRUCTIONS**

- Take Exit 47B to Rte 234 (Sudley Rd) NB
- Continue along Rte 234 (Sudley Rd) for 1.1 mi.
- Turn LEFT onto US 29 (Lee Hwy) WB
- Continue along US 29 (Lee Hwy) for 3.9 mi.
- Take RIGHT exit for the I-66 WB access ramp

### CHANGEABLE MESSAGE SIGNS\*\*\*\*

DMS 690; I-66 WB at MM 48.2

Page 1: I-66 WB | CLOSED | AHEAD

Page 2: FOLLOW | DETOUR

DMS 670; DMS 660; DMS 650; DMS 1540; DMS 1490; DMS 1480; DMS 1470; DMS 1460; DMS 430; DMS 1850; DMS 530; DMS 1860; DMS 540; DMS 590; DMS 640

Page 1: I-66 WEST | CLOSED AT EXIT 47 | USE ALT

**ROUTE** 

### COORDINATING AGENCIES

	McConnell PSTOC	
	Prince William County Police	
l	Virginia State Police - Area Office 11	

Intersection	Operated By	Control Type*	Operation Type**
US 29 (Lee Hwy) @ Heathcote Blvd	VDOT	Remote	
US 29 (Lee Hwy) @ University Blvd	VDOT	Remote	
US 29 (Lee Hwy) @ Pageland Ln	VDOT	Remote	
US 29 (Lee Hwy) @ Rte 234 (Sudley Rd)	VDOT	Remote	U
Rte 234 (Sudley Rd) @ Battleview Pkwy	VDOT	Remote	TBC
Rte 234 (Sudley Rd) @ Bulloch Dr	VDOT	Remote	

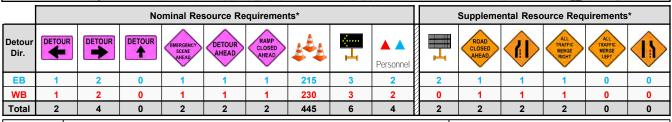
<sup>\*</sup> Control Type: Remote or On-Site







<sup>\*\*</sup> C = Coordinated; U = Uncoordinated; TBC = Time-Base Coordinated





EB Detour Direction

WB Detour Direction

EB Road/Ramp Closure

WB Road/Ramp Closure



Incident Location



CMS



**Ⅲ** ID##

Prince William County

1-66

Exit 44 to Exit 47









Sheet 1 of 2

# I-66 EASTBOUND

# TRAFFIC CONTROL POSTS

Post 1E – Close ramp indicated on map

Post 2E – Facilitate left-turn traffic from Rte 234 (Sudley Rd) SB onto the ramp to I-66 EB

### **DETOUR ROUTING INSTRUCTIONS**

- Take Exit 43B to US 29 (Lee Hwy) EB
- Continue along US 29 (Lee Hwy) for 4.1 mi.
- Turn RIGHT onto Rte 234 (Sudley Rd) SB
- Continue along Rte 234 (Sudley Rd) for 1.3 mi.
- Take LEFT exit for the I-66 EB access ramp

### CHANGEABLE MESSAGE SIGNS\*\*\*\*

PCMS; I-66 EB 1.0 mi. prior to Exit 43
Page 1: I-66 E | CLOSED | AHEAD
Page 2: FOLLOW | DETOUR

PCMS; I-66 EB 3.0 mi. prior to Exit 43
Page 1: I-66 E | CLOSED | AT EX 43
Page 2: USE | ALT | ROUTE

DMS 2120

Page 1: I-66 EAST | CLOSED AT EXIT 43 | USE ALT

ROUTE

### **I-66 WESTBOUND**

TRAFFIC CONTROL POSTS

Post 1W - Close ramp indicated on map

### **DETOUR ROUTING INSTRUCTIONS**

- Take Exit 47A to Rte 234 (Sudley Rd) SB
- Continue along Rte 234 (Sudley Rd) for 0.2 mi.
- Turn RIGHT onto Rte 621 (Balls Ford Road) WB
- Continue along Rte 621 (Balls Ford Road) for 2.3 mi.
- Turn RIGHT onto Rte 234 (Prince William Pkwy) NB
- Continue along Rte 234 (Prince William Pkwy) for 0.6 mi.
- Take RIGHT exit for the I-66 WB access ramp

### CHANGEABLE MESSAGE SIGNS\*\*\*\*

DMS 690; I-66 WB at MM 48.2

Page 1: I-66 WEST | CLOSED AHEAD | FOLLOW DETOUR

DMS 670; DMS 660; DMS 650; DMS 1360; DMS 1920; DMS 1910; DMS 159; DMS 1860; DMS 1850; DMS 540; DMS 530; DMS 500; DMS 430; DMS 1540; DMS 1470;

DMS 1480; DMS 1490

Page 1: I-66 WEST | CLOSED AT EXIT 47 | USE ALT ROUTE

### **COORDINATING AGENCIES**

	McConnell PSTOC	
	Prince William County Police	
l	Virginia State Police - Area Office 11	

Intersection	Operated By	Control Type*	Operation Type**
US 29 (Lee Hwy) @ Heathcote Blvd	VDOT	Remote	
US 29 (Lee Hwy) @ University Blvd	VDOT	Remote	
US 29 (Lee Hwy) @ Pageland Ln	VDOT	Remote	
US 29 (Lee Hwy) @ Rte 234 (Sudley Rd)	VDOT	Remote	U
Rte 234 (Sudley Rd) @ Battleview Pkwy	VDOT	Remote	TBC
Rte 234 (Sudley Rd) @ Bulloch Dr	VDOT	Remote	
Rte 234 (Sudley Rd) @ Rte 621 (Balls Ford Rd)	VDOT	Remote	TBC
Rte 234 (Prince William Pkwy) @ Rte 621 (Balls Ford Rd)	VDOT	Remote	

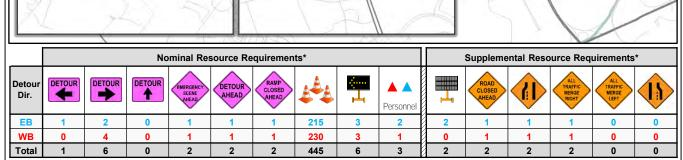
<sup>\*</sup> Control Type: Remote or On-Site







<sup>\*\*</sup> C = Coordinated; U = Uncoordinated; TBC = Time-Base Coordinated





**EB** Detour Direction

WB Road/Ramp Closure

WB Detour Direction

WB Traf. Ctrl. Personnel EB Road/Ramp Closure Incident Location

Post 1E

EB Traf. Ctrl. Personnel

Post 1W

Post 2E




CMS



**Ⅲ** ID##

Prince William County **I-66** 

Exit 44 to Exit 47









# I-66 EASTBOUND TRAFFIC CONTROL POSTS Post 1E – Close ramp indicated on map Post 2E – Close ramp indicated on map Post 3E – Facilitate left-turn traffic from US 29 (Lee Hwy)

WB onto Rte 619 (Linton Hall Rd) SB
Post 4E – Facilitate left-turn traffic from Rte 619 (Linton Hall
Rd) SB onto Rte 674 (Wellington Rd) EB

Post 5E – Facilitate left-turn traffic from Rte 674 (Wellington Rd) EB onto Sudley Manor Dr EB

Post 6E – Facilitate left-turn traffic from Sudley Manor Dr EB onto Rte 234 (Prince William Pkwy) WB

### **DETOUR ROUTING INSTRUCTIONS**

- Take Exit 43A to US 29 (Lee Hwy) WB
- Continue along US 29 (Lee Hwy) for 0.5 mi.
- Turn LEFT onto Rte 619 (Linton Hall Rd) SB
- Continue along Rte 619 (Linton Hall Rd) for 0.5 mi.
- Turn LEFT onto Rte 674 (Wellington Rd) EB
- Continue along Rte 674 (Wellington Rd) for 4.4 mi.
- Turn LEFT onto Sudley Manor Dr EB
- Continue along Sudley Manor Dr for 0.3 mi.
- Turn LEFT onto Rte 234 (Prince William Pkwy) NB
- Continue along Rte 234 (Prince William Pkwy) for 2.3 mi.
- Take RIGHT exit for the I-66 EB access ramp

### CHANGEABLE MESSAGE SIGNS\*\*\*\*

PCMS; I-66 EB 1.0 mi. prior to Exit 43
Page 1: I-66 E | CLOSED | AHEAD
Page 2: FOLLOW | DETOUR
PCMS; I-66 EB 3.0 mi. prior to Exit 43

Page 1: I-66 E | CLOSED | AT EX 43

Page 2: USE | ALT | ROUTE

DMS 2120

Page 1: I-66 EAST | CLOSED AT EXIT 43 | USE ALT

ROUTE

### **DETOUR ROUTING INSTRUCTIONS**

- Take Exit 44 to Rte 234 (Prince William Pkwy) SB
- Continue along Rte 234 (Prince William Pkwy) for 2.8 mi.
- Turn RIGHT onto Sudley Manor Dr WB
- Continue along Sudley Manor Dr for 0.3 mi.
- Turn RIGHT onto Rte 674 (Wellington Rd) WB
- Continue along Rte 674 (Wellington Rd) for 4.4 mi.
- Turn RIGHT onto Rte 619 (Linton Hall Rd) NB
- Continue along Rte 619 (Linton Hall Rd) for 0.5 mi.
- Turn RIGHT onto US 29 (Lee Hwy) EB
- Continue along US 29 (Lee Hwy) for 1.0 mi.
- Take RIGHT exit for the I-66 WB access ramp

### CHANGEABLE MESSAGE SIGNS\*\*\*\*

PCMS; I-66 WB 1.0 mi. prior to Exit 44
Page 1: I-66 W | CLOSED | AHEAD
Page 2: FOLLOW | DETOUR

PCMS; I-66 WB 3.0 mi. prior to Exit 44 Page 1: I-66 W | CLOSED | AT EX 44

Page 2: USE | ALT | ROUTE

DMS 2120; DMS 1360; DMS 1920; DMS 1910; DMS 159; DMS 1860; DMS 1850; DMS 540; DMS 530; DMS 500; DMS 430; DMS 1540; DMS 1470; DMS 1480; DMS 1490 Page 1: I-66 WEST | CLOSED AT EXIT 44 | USE ALT

**ROUTE** 

### **COORDINATING AGENCIES**

	McConnell PSTOC		
I	Prince William County Police		
I	Virginia State Police - Area Office 11		









Intersection	Operated By	Control Type*	Operation Type**
US 29 (Lee Hwy) @ Rte 619 (Linton Hall Rd)	VDOT	Remote	TBC
Rte 619 (Linton Hall Rd) @ Gateway Center Dr			
Rte 619 (Linton Hall Rd) @ Entrance to Virginia Gateway Shopping			
Center			
Rte 619 (Linton Hall Rd) @ Rte 674 (Wellington Rd)			
Rte 674 (Wellington Rd) @ Gateway Center Dr			
Rte 674 (Wellington Rd) @ Limestone Dr			
Rte 674 (Wellington Rd) @ University Blvd			
Rte 674 (Wellington Rd) @ Rte 621 (Delvin Rd)			
Rte 674 (Wellington Rd) @ Sudley Manor Dr			
Rte 234 (Prince William Pkwy) @ Sudley Manor Dr	VDOT	Remote	
Rte 234 (Prince William Pkwy) @ Rte 621 (Balls Ford Rd)	VDOT	Remote	

<sup>\*</sup> Control Type: Remote or On-Site



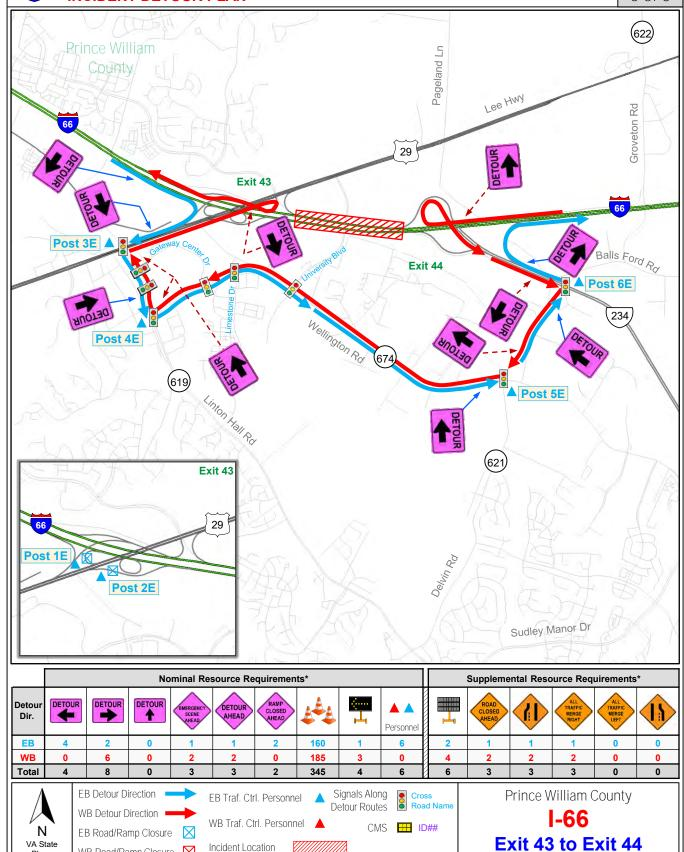






<sup>\*\*</sup> C = Coordinated; U = Uncoordinated; TBC = Time-Base Coordinated

Sheet 3 of 3









Incident Location

WB Road/Ramp Closure

VA State

Plane

# **I-66 EASTBOUND**

# **I-66 WESTBOUND**

TRAFFIC CONTROL POSTS

### TRAFFIC CONTROL POSTS

# Post 1E – Close ramp indicated on map

Post 2E – Close ramp indicated on map

Post 3E – Facilitate left-turn traffic from US 29 (Lee Hwy) WB onto Rte 619 (Linton Hall Rd) SB

Post 4E – Facilitate left-turn traffic from Rte 619 (Linton Hall Rd) SB onto Rte 674 (Wellington Rd) EB

Post 5E – Facilitate left-turn traffic from Rte 674 (Wellington Rd) EB onto Sudley Manor Dr EB

Post 6E – Facilitate left-turn traffic from Sudley Manor Dr EB onto Rte 234 (Prince William Pkwy) WB

Post 1W – Facilitate left-turn traffic from I-66 WB ramp onto US 29 (Lee Hwy) WB

### **DETOUR ROUTING INSTRUCTIONS**

- Take Exit 43A to US 29 (Lee Hwy) WB
- Continue along US 29 (Lee Hwy) for 0.5 mi.
- Turn LEFT onto Rte 619 (Linton Hall Rd) SB
- Continue along Rte 619 (Linton Hall Rd) for 0.5 mi.
- Turn LEFT onto Rte 674 (Wellington Rd) EB
- Continue along Rte 674 (Wellington Rd) for 4.4 mi.
- Turn LEFT onto Sudley Manor Dr EB
- Continue along Sudley Manor Dr for 0.3 mi.
- Turn LEFT onto Rte 234 (Prince William Pkwy) NB
- Continue along Rte 234 (Prince William Pkwy) for 2.3 mi.
- Take RIGHT exit for the I-66 EB access ramp

### **DETOUR ROUTING INSTRUCTIONS**

- Take Exit 43B towards US 29 (Lee Hwy) and keep LEFT
- Turn LEFT onto US 29 (Lee Hwy) WB
- Continue along US 29 (Lee Hwy) for 0.1 mi.
- Take RIGHT exit for the I-66 WB access ramp

### CHANGEABLE MESSAGE SIGNS\*\*\*\*

PCMS; I-66 EB 1.0 mi. prior to Exit 43 Page 1: I-66 E | CLOSED | AHEAD Page 2: FOLLOW | DETOUR

PCMS; I-66 EB 3.0 mi. prior to Exit 43 Page 1: I-66 E | CLOSED | AT EX 43

Page 2: USE | ALT | ROUTE

DMS 2120

Page 1: I-66 EAST | CLOSED AT EXIT 43 | USE ALT

**ROUTE** 

### CHANGEABLE MESSAGE SIGNS\*\*\*\*

PCMS; I-66 WB 1.0 mi. prior to Exit 44
Page 1: I-66 W | CLOSED | AHEAD

age 1.1-00 W | OLOOLD | AIILAD

Page 2: FOLLOW | DETOUR

PCMS; I-66 WB 3.0 mi. prior to Exit 44
Page 1: I-66 W | CLOSED | AT EX 43

Page 2: USE | ALT | ROUTE

DMS 1360; DMS 1920; DMS 1910; DMS 159; DMS 1860; DMS 1850; DMS 540; DMS 530; DMS 500; DMS 430; DMS

1540; DMS 1470; DMS 1480; DMS 1490; DMS 690

Page 1: I-66 WEST | CLOSED AT EXIT 43 | USE ALT

**ROUTE** 

### **COORDINATING AGENCIES**

McConnell PSTOC		
Prince William County Police		
Virginia State Police - Area Office 11		









Intersection	Operated By	Control Type*	Operation Type**
US 29 (Lee Hwy)	VDOT	Remote	
US 29 (Lee Hwy) @ Rte 619 (Linton Hall Rd)	VDOT	Remote	TBC
Rte 619 (Linton Hall Rd) @ Gateway Center Dr			
Rte 619 (Linton Hall Rd)			
Rte 619 (Linton Hall Rd) @ Rte 674 (Wellington Rd)			
Rte 674 (Wellington Rd) @ Gateway Center Dr			
Rte 674 (Wellington Rd) @ Limestone Dr			
Rte 674 (Wellington Rd) @ University Blvd			
Rte 674 (Wellington Rd) @ Rte 621 (Delvin Rd)			
Rte 674 (Wellington Rd) @ Sudley Manor Dr			
Rte 234 (Prince William Pkwy) @ Sudley Manor Dr	VDOT	Remote	
Rte 234 (Prince William Pkwy) @ Rte 621 (Balls Ford Rd)	VDOT	Remote	

<sup>\*</sup> Control Type: Remote or On-Site



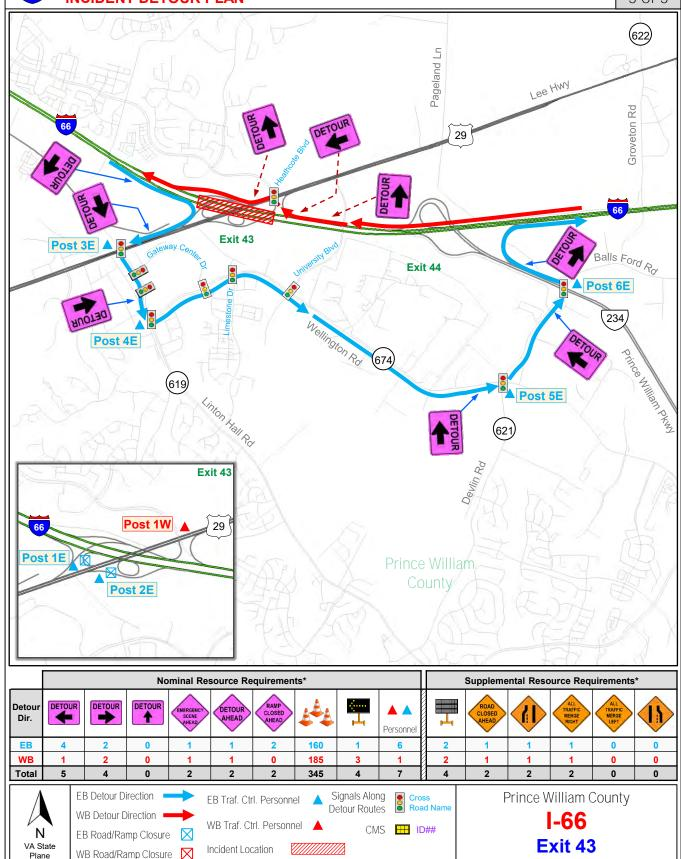






<sup>\*\*</sup> C = Coordinated; U = Uncoordinated; TBC = Time-Base Coordinated

Sheet 3 of 3









### **I-66 EASTBOUND**

### TRAFFIC CONTROL POSTS

Post 1E – Close ramp indicated on map

Post 2E – Facilitate left-turn traffic from US 15 (James Madison Hwy) SB onto Rte 55 (John Marshall Hwy) EB

### **DETOUR ROUTING INSTRUCTIONS**

- Take Exit 40 to US 15 (James Madison Hwy)
- Turn RIGHT at signal onto US 15 (James Madison Hwy) SB
- Continue along US 15 (James Madison Hwy) for 0.3
- Turn LEFT onto Rte 55 (John Marshall Hwy) EB
- Continue along Rte 55 (John Marshall Hwy) for 2.1 mi.
- Turn LEFT onto US 29 (Lee Hwy) EB
- Continue along US 29 (Lee Hwy) for 0.7 mi.
- Take RIGHT exit for the I-66 EB access ramp

### CHANGEABLE MESSAGE SIGNS\*\*\*\*

PCMS; I-66 EB 1.0 mi. prior to Exit 40
Page 1: I-66 E | CLOSED | AHEAD
Page 2: FOLLOW | DETOUR
PCMS; I-66 EB 1.0 mi. prior to Exit 31
Page 1: I-66 E | CLOSED | AT EX 40

Page 2: USE | ALT | ROUTE

### **I-66 WESTBOUND**

Post 1W – Close ramp indicated on map

TRAFFIC CONTROL POSTS

Post 2W – Facilitate left-turn traffic from US 15 (James Madison Hwy) NB onto the ramp to I-66 WB

### **DETOUR ROUTING INSTRUCTIONS**

- Take Exit 43A to US 29 (Lee Hwy)
- Continue along US 29 (Lee Hwy) WB for 0.5 mi.
- Turn RIGHT onto Rte 55 (John Marshall Hwy) WB
- Continue along Rte 55 (John Marshall Hwy) for 2.1 mi
- Turn RIGHT onto US 15 (James Madison Hwy ) NB
- Continue along US 15 (James Madison Hwy) NB for 0.3 mi.
- Turn LEFT to take exit for the I-66 WB access ramp

### CHANGEABLE MESSAGE SIGNS\*\*\*\*

PCMS; I-66 WB 1.0 mi. prior to Exit 43A Page 1: I-66 W | CLOSED | AHEAD Page 2: FOLLOW | DETOUR

PCMS; I-66 WB 3.0 mi. prior to Exit 43A Page 1: I-66 W | CLOSED | AT EX43A

Page 2: USE | ALT | ROUTE

DMS 1360; DMS 1920; DMS 1910; DMS 159; DMS 1860; DMS 1850; DMS 540; DMS 530; DMS 500; DMS 430; DMS 1540; DMS 1470; DMS 1480; DMS 1490; DMS 690

Page 1: I-66 WEST | CLOSED AT EX 43A | USE ALT ROUTE

### **COORDINATING AGENCIES**

McConnell PSTOC	
Virginia State Police – Area Office 11	
Prince William County Police	

Intersection	Operated By	Control Type*	Operation Type**
I-66 EB Ramp (Exit 40) @ US 15 (James Madison Hwy )	VDOT	Remote	TBC
I-66 WB Ramp (Exit 40) @ US 15 (James Madison Hwy)	VDOT	Remote	TBC
US 15 (James Madison Hwy) @ Rte 55 (John Marshall Hwy)	VDOT	Remote	TBC
Rte 55 (John Marshall Hwy) @ Rte 676 (Catharpin Rd )	VDOT	Remote	U
Rte 55 (John Marshall Hwy) @ Dave's Store Ln	VDOT	Remote	
Rte 55 (John Marshall Hwy) @ Jefferson St	VDOT	Remote	U

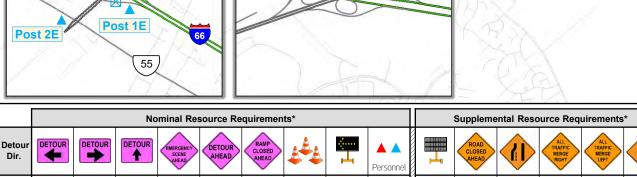
<sup>\*</sup> Control Type: Remote or On-Site

<sup>\*\*</sup> C = Coordinated; U = Uncoordinated; TBC = Time-Base Coordinated









Post 1W

EB 2 2 0 2 115 2 2 1 0 WB 165 0 Total **EB** Detour Direction Signals Along Prince William County EB Traf. Ctrl. Personnel **Detour Routes** 

Ν VA State Plane

WB Detour Direction EB Road/Ramp Closure

WB Road/Ramp Closure

15

WB Traf. Ctrl. Personnel

Incident Location

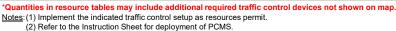




29

**I-66** 

Exit 40 & 43A









Sheet 1 of 2

# **I-66 EASTBOUND**

#### TRAFFIC CONTROL POSTS

Post 1E – Facilitate traffic from the I-66 EB off-ramp onto the I-66 EB on-ramp

#### **DETOUR ROUTING INSTRUCTIONS**

- Take Exit 40 towards US 15 (James Madison Hwy)
- · Proceed STRAIGHT through the signal at the top of the ramp to re-enter I-66 EB

#### CHANGEABLE MESSAGE SIGNS\*\*\*\*

PCMS; I-66 EB 1.0 mi. prior to Exit 40 Page 1: I-66 E | CLOSED | AHEAD Page 2: FOLLOW | DETOUR PCMS; I-66 EB 1.0 mi. prior to Exit 31 Page 1: I-66 E | CLOSED | AT EX 40

Page 2: USE | ALT | ROUTE

#### **I-66 WESTBOUND**

TRAFFIC CONTROL POSTS

Post 1W – Facilitate traffic from the I-66 WB off-ramp onto the I-66 WB on-ramp

#### **DETOUR ROUTING INSTRUCTIONS**

- Take Exit 40 towards US 15 (James Madison Hwy)
- · Proceed STRAIGHT through the signal at the top of the ramp to re-enter I-66 WB

### CHANGEABLE MESSAGE SIGNS\*\*\*\*

PCMS; I-66 WB 1.0 mi. prior to Exit 40 Page 1: I-66 W | CLOSED | AHEAD Page 2: FOLLOW | DETOUR PCMS; I-66 WB 3.0 mi. prior to Exit 40 Page 1: I-66 W | CLOSED | AT EX 40

Page 2: USE | ALT | ROUTE

DMS 1360; DMS 1920; DMS 1910; DMS 159; DMS 1860; DMS 1850; DMS 540; DMS 530; DMS 500; DMS 430; DMS

1540; DMS 1470; DMS 1480; DMS 1490; DMS 690 Page 1: I-66 WEST | CLOSED AT EXIT 40 | USE ALT ROUTE

#### COORDINATING AGENCIES

McConnell PSTOC	
Virginia State Police – Area Office 11	
Prince William County Police	

Intersection	Operated By	Control Type*	Operation Type**
US 15 (James Madison Hwy) @ I-66 EB	VDOT	Remote	TBC
US 15 (James Madison Hwy) @ I-66 WB	VDOT	Remote	TBC

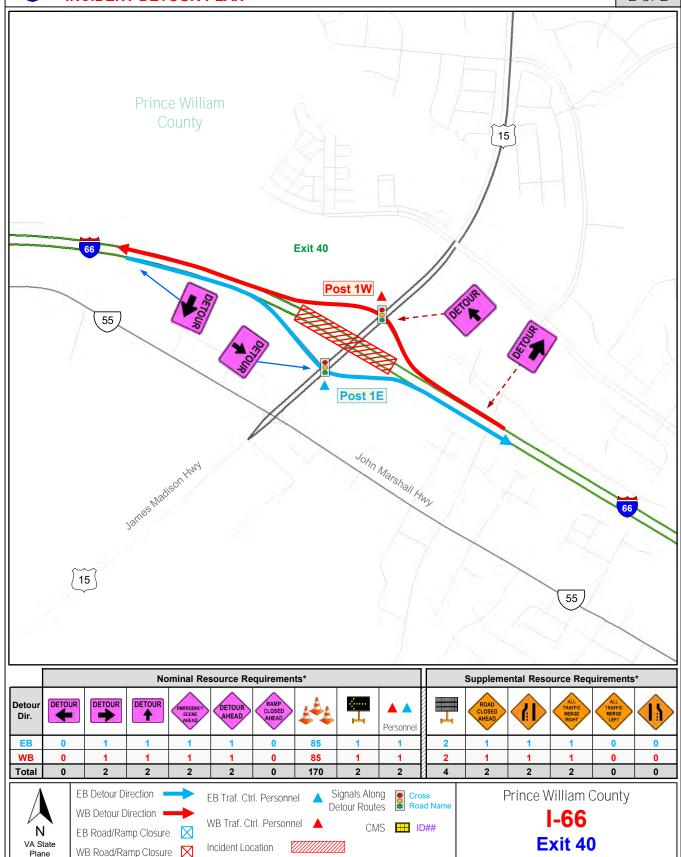
<sup>\*</sup> Control Type: Remote or On-Site







<sup>\*\*</sup> C = Coordinated; U = Uncoordinated; TBC = Time-Base Coordinated









### **I-66 EASTBOUND**

# TRAFFIC CONTROL POSTS

Post 1E – Close ramp indicated on map

Post 2E – Facilitate left-turn traffic from Rte 55 (John Marshall Hwy) EB onto US 15 (James Madison Hwy) NB

#### **DETOUR ROUTING INSTRUCTIONS**

- Take Exit 31 towards Rte 245 (Old Tavern Rd)
- Turn LEFT at the signal onto Rte 245 (Old Tavern Rd) NB
- Continue along Rte 245 (Old Tavern Rd) NB for 1.2
   mi
- Turn RIGHT onto Rte 55 (John Marshall Hwy) EB
- Continue along Rte 55 (John Marshall Hwy) EB for 8.3 mi
- Turn LEFT onto US 15 (James Madison Hwy) NB
- Continue along US 15 (James Madison Hwy) for 0.2
- Take RIGHT exit for the I-66 EB access ramp

#### CHANGEABLE MESSAGE SIGNS\*\*\*\*

PCMS; I-66 EB 1.0 mi. prior to Exit 31 Page 1: I-66 E | CLOSED | AHEAD Page 2: FOLLOW | DETOUR

PCMS; I-66 EB 3.0 mi. prior to Exit 28 Page 1: I-66 E | CLOSED | AT EX 31

Page 2: USE | ALT | ROUTE

#### **I-66 WESTBOUND**

TRAFFIC CONTROL POSTS

Post 1W - Close ramp indicated on map

Post 2W – Facilitate left-turn traffic from I-66 WB ramp onto US 15 (James Madison Hwy) SB

Post 3W – Facilitate left-turn traffic from Rte 55 (John Marshall Hwy) WB onto Rte 245 (Old Tavern Rd) SB

#### **DETOUR ROUTING INSTRUCTIONS**

- Take Exit 40 towards US 15 (James Madison Hwy)
- Turn LEFT onto US 15 (James Madison Hwy) SB
- Continue along US 15 (James Madison Hwy) for 0.3 mi.
- Turn RIGHT onto Rte 55 (John Marshall Hwy) WB
- Continue along Rte 55 (John Marshall Hwy) for 8.3
  mi
- Turn LEFT onto Rte 245 (Old Tavern Rd) SB
- Continue along Rte 245 (Old Tavern Rd) SB for 1.1 mi.
- Take RIGHT exit for the I-66 WB access ramp

#### CHANGEABLE MESSAGE SIGNS\*\*\*\*

PCMS; I-66 WB 1.0 mi. prior to Exit 40 Page 1: I-66 W | CLOSED | AHEAD Page 2: FOLLOW | DETOUR

PCMS; I-66 WB 3.0 mi. prior to Exit 40 Page 1: I-66 W | CLOSED | AT EX 40

Page 2: USE | ALT | ROUTE

DMS 1360; DMS 1920; DMS 1910; DMS 159; DMS 1860; DMS 1850; DMS 540; DMS 530; DMS 500; DMS 430; DMS

1540; DMS 1470; DMS 1480; DMS 1490; DMS 690

Page 1: I-66 WEST | CLOSED AT EXIT 40 | USE ALT ROUTE

# **COORDINATING AGENCIES**

McConnell PSTOC	
Virginia State Police – Area Office 11	
Prince William County Police	

Intersection	Operated By	Control Type*	Operation Type**
I-66 EB Ramp (Exit 40) @ US 15 (James Madison Hwy )	VDOT	Remote	TBC
I-66 WB Ramp (Exit 40) @ US 15 (James Madison Hwy)	VDOT	Remote	TBC
US 15 (James Madison Hwy) @ Rte 55 (John Marshall Hwy)	VDOT	Remote	TBC


<sup>\*</sup> Control Type: Remote or On-Site

<sup>\*\*</sup> C = Coordinated; U = Uncoordinated; TBC = Time-Base Coordinated











**EB** Detour Direction WB Detour Direction EB Road/Ramp Closure



Incident Location



**Ⅲ** ID##

Prince William & Fauquier Counties **I-66** 

**Exit 31 & Exit 40** 







WB Road/Ramp Closure

Quantities in resource tables may include additional required traffic control devices not shown on map. Notes: (1) Implement the indicated traffic control setup as resources permit.

# **BETWEEN EXIT 160 & EXIT 161** I-95 SOUTHBOUND

# TRAFFIC CONTROL POSTS

Post 1S – Close ramp indicated on map

#### **DETOUR ROUTING INSTRUCTIONS**

- Take Exit 161 to US 1 (Jefferson Davis Hwy) SB
- Continue along US 1 (Jefferson Davis Hwy) for 1.8
- Turn RIGHT onto Rte 123 (Gordon Blvd) NB
- Continue along Rte 123 (Gordon Blvd) for 0.5 mi.
- Take RIGHT Exit to merge onto I-95 SB

#### CHANGEABLE MESSAGE SIGNS\*\*\*\*

DMS 1160; I-95 SB at MM 162.7; DMS 1330

Page 1: I-95 SOUTH | CLOSED AHEAD | FOLLOW **DETOUR** 

DMS 2190; DMS 2180; DMS 2090; DMS 1460; DMS 1470; DMS 1480; DMS 1490; DMS 240; DMS 450; DMS 1060;

DMS 1290; DMS 3050; DMS 3020; DMS 2150; DMS 2160;

DMS 2170; DMS 1940; DMS 1950; DMS 1870; DMS 1150;

DMS 1880; DMS 1900; DMS 1890; DMS 1370

Page 1: I-95 SOUTH | CLOSED | AT EXIT 161

Page 2: USE | ALTERNATE | ROUTES

### **I-95 NORTHBOUND**

TRAFFIC CONTROL POSTS

Post 1N – Close ramp indicated on map

Post 2N - Close ramp indicated on map

Post 3N – Facilitate left-turn traffic from Rte 123 (Gordon Blvd) SB onto US 1 (Richmond Hwy) NB

#### **DETOUR ROUTING INSTRUCTIONS**

- Take Exit 160A to Rte 123 (Gordon Blvd) SB
- Continue along Rte 123 (Gordon Blvd) for 0.4 mi.
- Turn LEFT along to US 1 (Jefferson Davis Hwy) NB
- Continue along US 1 (Jefferson Davis Hwy) for 1.1
- Keep RIGHT to merge onto I-95 NB

#### CHANGABLE MESSAGE SIGNS

DMS 820; I-95 SB at MM 159.9

Page 1: I-95 NORTH | CLOSED AHEAD | FOLLOW

**DETOUR** 

DMS 1750; DMS 1670; DMS 760; DMS 1840; DMS 1740; DMS 1990; DMS 1730; DMS 1930; DMS 1810; DMS 1720;

**DMS 700** 

Page 1: I-95 NORTH | CLOSED | AT EXIT 160

Page 2: USE | ALTERNATE | ROUTES

#### COORDINATING AGENCIES

McConnell PSTOC	Virginia State Police – Area Office 11	
Prince William County Police	Virginia State Police – Area Office 48	

Intersection	Operated By	Control Type*	Operation Type**
Rte 123 (Gordon Blvd) @ Annapolis Way	VDOT	Remote	TBC
Rte 123 (Gordon Blvd) @ Horner Rd	VDOT	Remote	TBC
Rte 123 (Gordon Blvd) @ US 1 (Richmond Hwy)	VDOT	Remote	
US 1 (Richmond Hwy) @ Annapolis Way	VDOT	Remote	TBC
US 1 (Richmond Hwy) @ Rte 611 (Furnace Rd)	VDOT	Remote	TBC

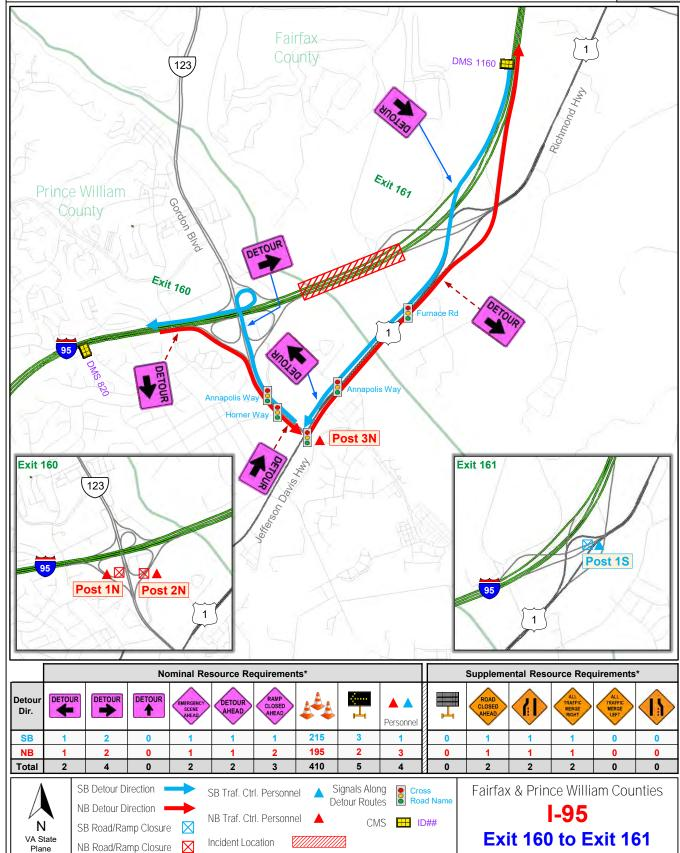
<sup>\*</sup> Control Type: Remote or On-Site







<sup>\*\*</sup> C = Coordinated; U = Uncoordinated; TBC = Time-Base Coordinated









#### TRAFFIC CONTROL POSTS

Post 1S – Close ramp indicated on map Post 2S - Close ramp indicated on map

Post 3S - Close ramp indicated on map

#### **DETOUR ROUTING INSTRUCTIONS**

- Take Exit 161 to US 1 (Jefferson Davis Hwy) SB
- Continue along US 1 (Jefferson Davis Hwy) for 2.6
- Turn RIGHT onto Rte 294 (Prince William Pkwy) WB
- Continue along Rte 294 (Prince William Pkwy) for 1.4
- Turn LEFT to merge onto I-95 SB

#### CHANGEABLE MESSAGE SIGNS\*\*\*\*

DMS 1160; I-95 SB at MM 162.7; DMS 1330

Page 1: I-95 SOUTH | CLOSED AHEAD | FOLLOW

**DETOUR** 

DMS 1750

Page 1: I-95 SOUTH | CLOSED AHEAD | USE ALTERNATE ROUTE

DMS 2190; DMS 2180; DMS 2090; DMS 1460; DMS 1470; DMS 1480; DMS 1490; DMS 1060; DMS 1290; DMS 3050;

DMS 3020; DMS 2150; DMS 2160; DMS 2170; DMS 1940;

DMS 1950; DMS 1870; DMS 1150; DMS 1880; DMS 1900;

DMS 1890; DMS 1370

Page 1: I-95 SOUTH | CLOSED | AT EXIT 161

Page 2: USE | ALTERNATE | ROUTES

#### **I-95 NORTHBOUND**

TRAFFIC CONTROL POSTS Post 1N - Close ramp indicated on map

Post 2N - Close ramp indicated on map

Post 3N – Facilitate left-turn traffic from Rte 294 (Prince William Pkwy) EB onto US 1 (Jefferson Davis Hwy) NB

#### **DETOUR ROUTING INSTRUCTIONS**

- Take Exit 158A to Rte 294 (Prince William Pkwy) EB
- Continue along Rte 294 (Prince William Pkwy) for 0.9
- Turn LEFT onto US 1 (Jefferson Davis Hwy) NB
- Continue along US 1 (Jefferson Davis Hwy) for 2.3
- Keep RIGHT to merge onto I-95 NB

#### CHANGABLE MESSAGE SIGNS

PCMS; I-95 NB 1.0 mi. prior to Exit 160 Page 1: I-95 N | CLOSED | AHEAD Page 2: USE | ALT | ROUTES

DMS 1670; DMS 1840

Page 1: I-95 NORTH | CLOSED AHEAD | USE

ALTERNATE ROUTE

DMS 760; DMS 1740; DMS 1990; DMS 1730; DMS 1930;

DMS 1810; DMS 1720; DMS 700; DMS 1350

Page 1: I-95 NORTH | CLOSED | AT EXIT 158

Page 2: USE | ALTERNATE | ROUTES

#### COORDINATING AGENCIES

	McConnell PSTOC	Virginia State Police – Area Office 11	
	Prince William County Police		
١	Virginia State Police – Area Office 48		

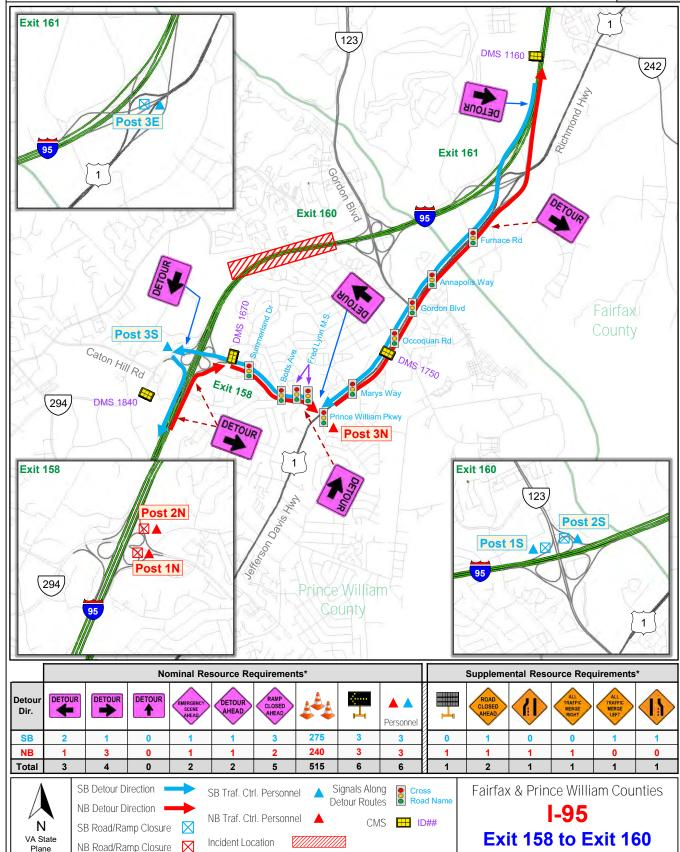
Intersection	Operated By	Control Type*	Operation Type**
Rte 249 (Prince William Pkwy) @ Summerland Pkwy	VDOT	Remote	U
Rte 249 (Prince William Pkwy) @ Botts Ave	VDOT	Remote	U
Rte 249 (Prince William Pkwy) @ Church Hill Dr	VDOT	Remote	U
Rte 249 (Prince William Pkwy) @ US 1 (Jefferson Davis Hwy)	VDOT	Remote	
US 1 (Jefferson Davis Hwy) @ Marys Way	VDOT	Remote	
US 1 (Jefferson Davis Hwy) @ Occoquan Rd	VDOT	Remote	TBC
US 1 (Jefferson Davis Hwy) @ Rte 123 (Gordon Blvd)	VDOT	Remote	TBC
US 1 (Jefferson Davis Hwy) @ Annnapolis Way	VDOT	Remote	TBC
US 1 (Richmond Hwy) @ Rte 611 (Furnace Rd)	VDOT	Remote	TBC

<sup>\*\*</sup> C = Coordinated; U = Uncoordinated; TBC = Time-Base Coordinated \* Control Type: Remote or On-Site















# TRAFFIC CONTROL POSTS

Post 1S – Facilitate left-turn traffic from Rte 294 (Prince William Pkwy) WB onto I-95 SB ramp

#### **DETOUR ROUTING INSTRUCTIONS**

- Take Exit 158B to Rte 294 (Prince William Pkwy) WB
- Take immediate LEFT to merge back onto I-95 SB

# CHANGEABLE MESSAGE SIGNS\*\*\*\*

PCMS; I-95 SB 1.0 mi. prior to Exit 158 Page 1: I-95 S | CLOSED | AHEAD Page 2: FOLLOW | DETOUR

DMS 1750

Page 1: I-95 SOUTH | CLOSED AHEAD | USE ALT ROUTE

DMS 2190; DMS 2180; DMS 2090; DMS 1460; DMS 1470; DMS 1480; DMS 1490; DMS 1060; DMS 1290; DMS 3050; DMS 3020; DMS 2150; DMS 2160; DMS 2170; DMS 1940; DMS 1950; DMS 1870; DMS 1150; DMS 1880; DMS 1900;

DMS 1890; DMS 1370

Page 1: I-95 SOUTH | CLOSED | AT EXIT 158

Page 2: USE | ALTERNATE | ROUTES

#### **I-95 NORTHBOUND**

### TRAFFIC CONTROL POSTS

Post 1N – Close ramp indicated on map

Post 2N – Facilitate left-turn traffic from Rte 294 (Prince William Pkwy) EB onto US 1 (Jefferson Davis Hwy) NB

#### **DETOUR ROUTING INSTRUCTIONS\*\*\***

- Take Exit 158A to Rte 294 (Prince William Pkwy) EB
- Continue along Rte 294 (Prince William Pkwy) for 0.9
- Turn LEFT onto US 1 (Jefferson Davis Hwy) NB
- Continue along US 1 (Jefferson Davis Hwy) for 2.3 mi.
- Keep RIGHT to merge onto I-95 NB

\*\*\*DETOUR TRAFFIC USE C/D LANES IF POSSIBLE

#### **CHANGABLE MESSAGE SIGNS**

PCMS; I-95 NB 1.0 mi. prior to Exit 160 Page 1: I-95 N | CLOSED | AHEAD

Page 2: FOLLOW | DETOUR

DMS 1670; 1840

Page 1: I-95 | CLOSED AHEAD | USE ALT ROUTE

DMS 1750

Page 1: I-95 DETOUR | FOLLOW SIGNS | TO I-95

**NORTH** 

DMS 760; DMS 1740; DMS 1990; DMS 1730; DMS 1930;

DMS 1810; DMS 1720; DMS 700; DMS 1350
Page 1: I-95 NORTH | CLOSED | AT EXIT 158

Page 2: USE | ALTERNATE | ROUTES

#### **COORDINATING AGENCIES**


McConnell PSTOC	Virginia State Police – Area Office 11	
Prince William County Police		
Virginia State Police – Area Office 48		

Intersection	Operated By	Control Type*	Operation Type**
Rte 249 (Prince William Pkwy) @ Summerland Pkwy	VDOT	Remote	U
Rte 249 (Prince William Pkwy) @ Botts Ave	VDOT	Remote	U
Rte 249 (Prince William Pkwy) @ Church Hill Dr	VDOT	Remote	U
Rte 249 (Prince William Pkwy) @ US 1 (Jefferson Davis Hwy)	VDOT	Remote	
US 1 (Jefferson Davis Hwy) @ Marys Way	VDOT	Remote	
US 1 (Jefferson Davis Hwy) @ Occoquan Rd	VDOT	Remote	TBC
US 1 (Jefferson Davis Hwy) @ Rte 123 (Gordon Blvd)	VDOT	Remote	TBC
US 1 (Jefferson Davis Hwy) @ Annnapolis Way	VDOT	Remote	TBC
US 1 (Richmond Hwy) @ Rte 611 (Furnace Rd)	VDOT	Remote	TBC















# **I-95 SOUTHBOUND** TRAFFIC CONTROL POSTS Post 1S – Close ramp indicated on map

# **I-95 NORTHBOUND**

#### TRAFFIC CONTROL POSTS

Post 1N – Close ramp indicated on map

Post 2N - Close ramp indicated on map

Post 3N - Close ramp indicated on map

Post 4N - Close ramp indicated on map

Post 5N – Facilitate left-turn traffic from Rte 784 (Dale Blvd) EB onto US 1 (Jefferson Davis Hwy) NB

Post 6N – Facilitate left-turn traffic from US 1 (Jefferson Davis Hwy) NB onto Rte 294 (Prince William Pkwy) WB

#### **DETOUR ROUTING INSTRUCTIONS**

- Take Exit 158A to Rte 294 (Prince William Pkwy) EB
- Continue along Rte 294 (Prince William Pkwy) for 1.2 mi.
- Turn RIGHT onto US 1 (Jefferson Davis Hwy) SB
- Continue along US 1 (Jefferson Davis Hwy) for 2.2
- Turn RIGHT onto Rte 784 (Dale Blvd) WB
- Continue along Rte 784 (Dale Blvd) for 0.9 mi.
- Take RIGHT Exit to merge onto I-95 SB

#### **DETOUR ROUTING INSTRUCTIONS**

- Take Exit 156 to Rte 784 (Dale Blvd) EB
- Continue along Rte 784 (Dale Blvd) for 0.5 mi.
- Turn LEFT onto US 1 (Jefferson Davis Hwy) NB
- Continue along US 1 (Jefferson Davis Hwy) for 2.3
- Turn LEFT onto Rte 294 (Prince William Pkwy) WB
- Continue along Rte 294 (Prince William Pkwy) for 1.0
- Keep RIGHT to merge onto I-95 NB

#### CHANGEABLE MESSAGE SIGNS\*\*\*\*

PCMS; I-95 SB 1.0 mi. prior to Exit 158 Page 1: I-95 S | CLOSED | AHEAD Page 2: FOLLOW | DETOUR

DMS 1670; 1840

Page 1: I-95 SOUTH | CLOSED AHEAD | USE ALT

DMS 2190; DMS 2180; DMS 2090; DMS 1460; DMS 1470; DMS 1480; DMS 1490; DMS 1060; DMS 1290; DMS 3050; DMS 3020; DMS 2150; DMS 2160; DMS 2170; DMS 1940; DMS 1950; DMS 1870; DMS 1150; DMS 1880; DMS 1160;

DMS 1900; DMS 1890; DMS 1370

Page 1: I-95 SOUTH | CLOSED | AT EXIT 158

Page 2: USE | ALTERNATE | ROUTES

#### CHANGABLE MESSAGE SIGNS

DMS 760; I-95 NB at MM 154.1

Page 1: I-95 NORTH | CLOSED AT EX 156 | FOLLOW **DETOUR** 

DMS 1740

Page 1: FOLLOW DETOUR | TO I-95 NORTH

DMS 1930

Page 1: I-95 NORTH | CLOSED AHEAD | USE

ALTERNATE ROUTE

DMS 1990; DMS 1730; DMS 1810; DMS 1720; DMS 700;

DMS 4170; DMS 4160; DMS 4150

Page 1: I-95 NORTH | CLOSED | AT EXIT 156

Page 2: USE | ALTERNATE | ROUTES

#### COORDINATING AGENCIES

McConnell PSTOC	
Virginia State Police – Area Office 11	
Prince William County Police	









Intersection	Operated By	Control Type*	Operation Type**
Dale Blvd @ Potomac Center Blvd	VDOT	Remote	
Dale Blvd @ US 1 (Jefferson Davis Hwy)	VDOT	Remote	TBC
US 1 (Jefferson Davis Hwy) @ Beacon Ridge Dr	VDOT	Remote	TBC
US 1 (Jefferson Davis Hwy) @ Delaware Dr	VDOT	Remote	TBC
US 1 (Jefferson Davis Hwy) @ Maryland Ave	VDOT	Remote	TBC
US 1 (Jefferson Davis Hwy) @ Opitz Blvd	VDOT	Remote	TBC
US 1 (Jefferson Davis Hwy) @ Featherstone Rd	VDOT	Remote	TBC
US 1 (Jefferson Davis Hwy) @ Woodside Dr	VDOT	Remote	TBC
US 1 (Jefferson Davis Hwy) @ Bel Air Rd	VDOT	Remote	TBC
US 1 (Jefferson Davis Hwy) @ Rte 294 (Prince William Pkwy)	VDOT	Remote	
Rte 294(Prince William Pkwy) @ Church Hill Dr	VDOT	Remote	U
Rte 294(Prince William Pkwy) @ Botts Ave	VDOT	Remote	U
Rte 294(Prince William Pkwy) @ Summerland Dr	VDOT	Remote	U

<sup>\*</sup> Control Type: Remote or On-Site



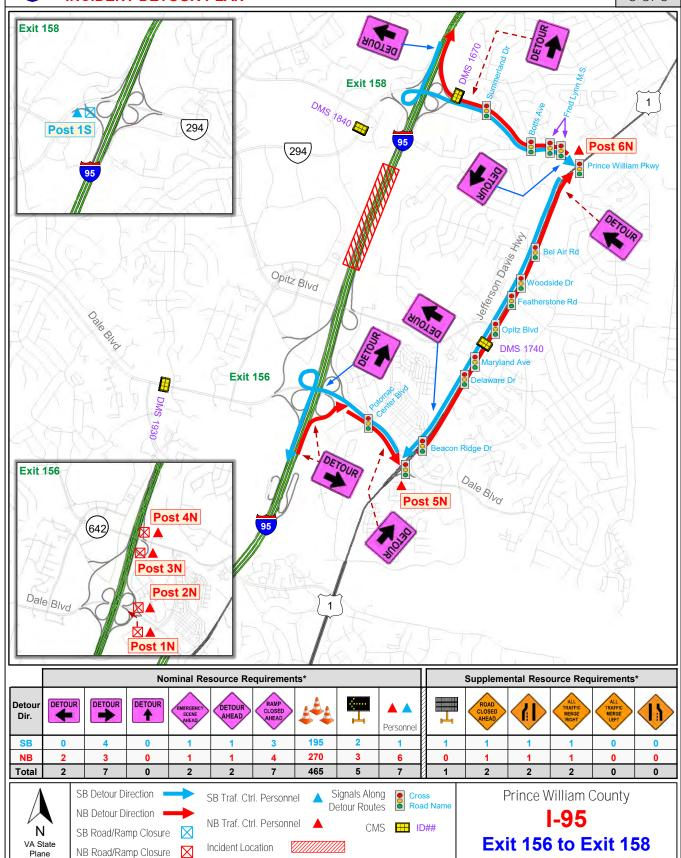






<sup>\*\*</sup> C = Coordinated; U = Uncoordinated; TBC = Time-Base Coordinated

Sheet 3 of 3









# **I-95 NORTHBOUND I-95 SOUTHBOUND** TRAFFIC CONTROL POSTS TRAFFIC CONTROL POSTS Post 1N - Close ramp indicated on map Post 1S – Close ramp indicated on map Post 2N - Close ramp indicated on map Post 3N – Close ramp indicated on map Post 4N – Facilitate left-turn traffic from Rte 784 (Dale Blvd) EB onto US 1 (Jefferson Davis Hwy) NB Post 5N – Facilitate left-turn traffic from US 1 (Jefferson Davis Hwy) NB onto Rte 294 (Prince William

#### **DETOUR ROUTING INSTRUCTIONS**

- Take Exit 158A to Rte 294 (Prince William Pkwy) EB
- Continue along Rte 294 (Prince William Pkwy) for 1.2
- Turn RIGHT onto US 1 (Jefferson Davis Hwy) SB
- Continue along US 1 (Jefferson Davis Hwy) for 2.2
- Turn RIGHT onto Rte 784 (Dale Blvd) WB
- Continue along Rte 784 (Dale Blvd) for 0.9 mi.
- Take RIGHT Exit to merge onto I-95 SB

# **DETOUR ROUTING INSTRUCTIONS\*\*\***

Pkwy) WB

- Take Exit 156 to Rte 784 (Dale Blvd) EB
- Continue along Rte 784 (Dale Blvd) for 0.5 mi.
- Turn LEFT onto US 1 (Jefferson Davis Hwy) NB
- Continue along US 1 (Jefferson Davis Hwy) for 2.3
- Turn LEFT onto Rte 294 (Prince William Pkwy) WB
- Continue along Rte 294 (Prince William Pkwy) for 1.0
- Keep RIGHT to merge onto I-95 NB

\*\*\*DETOUR TRAFFIC USE C/D LANES IF POSSIBLE

#### **CHANGEABLE MESSAGE SIGNS\*\*\*\***

PCMS; I-95 SB 1.0 mi. prior to Exit 158 Page 1: I-95 S | CLOSED | AHEAD Page 2: FOLLOW | DETOUR

DMS 1670; 1840

Page 1: I-95 SOUTH | CLOSED AHEAD | USE ALTERNATE ROUTE

DMS 2190; DMS 2180; DMS 2090; DMS 1460; DMS 1470; DMS 1480; DMS 1490; DMS 1060; DMS 1290; DMS 3050; DMS 3020; DMS 2150; DMS 2160; DMS 2170; DMS 1940;

DMS 1950; DMS 1870; DMS 1150; DMS 1880; DMS 1160;

DMS 1900; DMS 1890; DMS 1370

Page 1: I-95 SOUTH | CLOSED | AT EXIT 156

Page 2: USE | ALTERNATE | ROUTES

#### CHANGABLE MESSAGE SIGNS

DMS 760; I-95 NB at MM 154.1

Page 1: I-95 NORTH | CLOSED AT EX 156 | FOLLOW

**DETOUR** 

DMS 1740

Page 1: FOLLOW DETOUR | TO I-95 NORTH

DMS 1930

Page 1: I-95 NORTH | CLOSED AHEAD | USE

ALTERNATE ROUTE

DMS 1730; DMS 1810; DMS 1720; DMS 700; DMS 4170;

DMS 4160; DMS 4150

Page 1: I-95 NORTH | CLOSED | AT EXIT 156

Page 2: USE | ALTERNATE | ROUTES

#### **COORDINATING AGENCIES**

McConnell PSTOC	
Virginia State Police – Area Office 11	
Prince William County Police	









Intersection	Operated By	Control Type*	Operation Type**
Dale Blvd @ Potomac Center Blvd	VDOT	Remote	
Dale Blvd @ US 1 (Jefferson Davis Hwy)	VDOT	Remote	TBC
US 1 (Jefferson Davis Hwy) @ Beacon Ridge Dr	VDOT	Remote	TBC
US 1 (Jefferson Davis Hwy) @ Delaware Dr	VDOT	Remote	TBC
US 1 (Jefferson Davis Hwy) @ Maryland Ave	VDOT	Remote	TBC
US 1 (Jefferson Davis Hwy) @ Opitz Blvd	VDOT	Remote	TBC
US 1 (Jefferson Davis Hwy) @ Featherstone Rd	VDOT	Remote	TBC
US 1 (Jefferson Davis Hwy) @ Woodside Dr	VDOT	Remote	TBC
US 1 (Jefferson Davis Hwy) @ Bel Air Rd	VDOT	Remote	TBC
US 1 (Jefferson Davis Hwy) @ Rte 294 (Prince William Pkwy)	VDOT	Remote	
Rte 294(Prince William Pkwy) @ Church Hill Dr	VDOT	Remote	U
Rte 294(Prince William Pkwy) @ Botts Ave	VDOT	Remote	U
Rte 294(Prince William Pkwy) @ Summerland Dr	VDOT	Remote	U

<sup>\*</sup> Control Type: Remote or On-Site



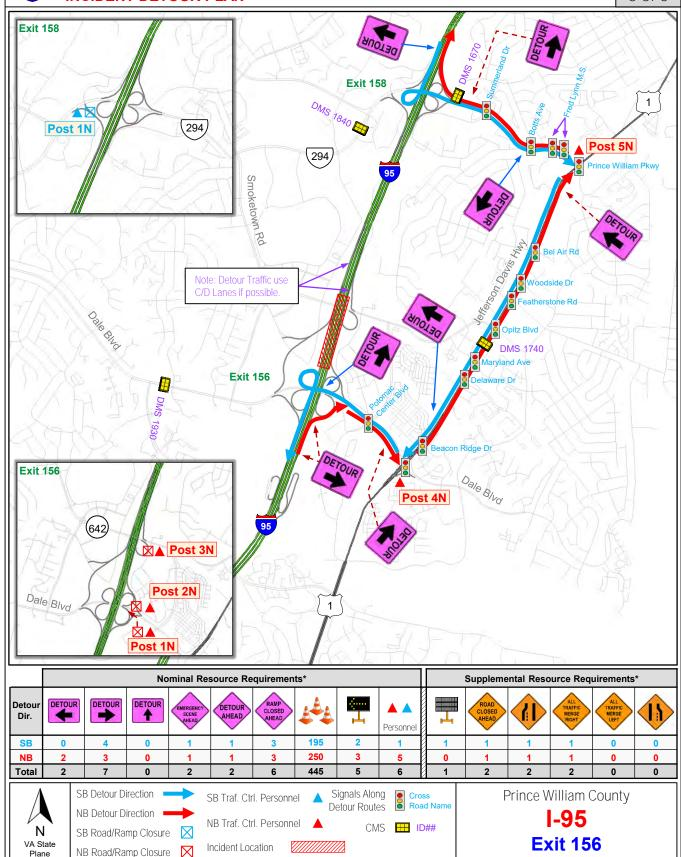






<sup>\*\*</sup> C = Coordinated; U = Uncoordinated; TBC = Time-Base Coordinated

Sheet 3 of 3









#### TRAFFIC CONTROL POSTS

Post 1S – Close ramp indicated on map

Post 2S - Close ramp indicated on map

Post 3S - Facilitate left-turning traffic from Rte 234 (Dumfries Rd) NB onto I-95 SB ramp

#### **DETOUR ROUTING INSTRUCTIONS**

- Take Exit 156 to Rte 784 (Dale Blvd) EB
- Continue along Rte 784 (Dale Blvd) for 0.8 mi.
- Turn RIGHT onto US 1 (Jefferson Davis Hwy) SB
- Continue along US 1 (Jefferson Davis Hwy) for 3.7
- Turn RIGHT onto Rte 234 (Dumfries Rd) NB
- Continue along Rte 234 (Dumfries Rd) for 0.8 mi.
- Turn LEFT to merge onto I-95 SB

### **CHANGEABLE MESSAGE SIGNS\*\*\*\***

PCMS; I-95 SB 1.0 mi. prior to Exit 156; DMS 1340

Page 1: I-95 S | CLOSED | AHEAD Page 2: FOLLOW | DETOUR

DMS 1930

Page 1: I-95 SOUTH | CLOSED AHEAD | USE ALT **ROUTE** 

DMS 2190; DMS 2180; DMS 2090; DMS 1460; DMS 1470; DMS 1480; DMS 1490; DMS 1060; DMS 1290; DMS 3050;

DMS 3020; DMS 2150; DMS 2160; DMS 2170; DMS 1940; DMS 1950; DMS 1870; DMS 1150; DMS 1880; DMS 1160;

DMS 1900; DMS 1890; DMS 1370

Page 1: I-95 SOUTH | CLOSED | AT EXIT 156

Page 2: USE | ALTERNATE | ROUTES

#### **I-95 NORTHBOUND**

# TRAFFIC CONTROL POSTS

Post 1N – Close ramp indicated on map

Post 2N - Facilitate left-turning traffic from Rte 234 (Dumfries Rd) SB onto US 1 (Jefferson Davis Hwy) NB

Post 3N – Facilitate left-turning traffic from US 1 (Jefferson Davis Hwy) NB onto Rte 784 (Dale Blvd) WB

#### **DETOUR ROUTING INSTRUCTIONS**

- Take Exit 152A to Rte 234 (Dumfries Rd) SB
- Continue along Rte 234 (Dumfries Rd) for 0.5 mi.
- Turn LEFT onto US 1 (Jefferson Davis Hwy) NB
- Continue along US 1 (Jefferson Davis Hwy) for 3.7
- Turn LEFT onto Rte 784 (Dale Blvd) WB
- Continue along Rte 784 (Dale Blvd) for 0.6 mi.
- Take RIGHT Exit to merge onto I-95 NB

#### CHANGABLE MESSAGE SIGNS

DMS 700; I-95 NB at MM 151.1

Page 1: I-95 NORTH | CLOSED AHEAD | FOLLOW **DETOUR** 

DMS 1730

Page 1: FOLLOW DETOUR | TO I-95 NORTH

DMS 1810; DMS 1720

Page 1: I-95 NORTH | CLOSED AHEAD | USE ALT ROUTE

DMS 1720; DMS 4170; DMS 4160; DMS 4150; DMS

CCS095NB1000: DMS CCS295NB0396

Page 1: I-95 NORTH | CLOSED | AT EXIT 152

Page 2: USE | ALTERNATE | ROUTES

# **COORDINATING AGENCIES**

	McConnell PSTOC	
	Virginia State Police – Area Office 11	
١	Prince William County Police	









Intersection	Operated By	Control Type*	Operation Type**
Dale Blvd @ Potomac Center Blvd	VDOT	Remote	
Dale Blvd @ US 1 (Jefferson Davis Hwy)	VDOT	Remote	TBC
US 1 (Jefferson Davis Hwy) @ Blackburn Rd	VDOT	Remote	TBC
US 1 (Jefferson Davis Hwy) @ Cardinal Dr	VDOT	Remote	TBC
US 1 (Jefferson Davis Hwy) @ Port Potomac Ave	VDOT	Remote	TBC
US 1 (Jefferson Davis Hwy) @ Celestial Dr	VDOT	Remote	TBC
US 1 (Jefferson Davis Hwy) @ Powell Creek Blvd	VDOT	Remote	TBC
US 1 (Jefferson Davis Hwy) @ Panther Pride Dr	VDOT	Remote	
US 1 (Jefferson Davis Hwy) @ River Ridge Blvd	VDOT	Remote	TBC
US 1 (Jefferson Davis Hwy) @ Allen Dent Rd	VDOT	Remote	
US 1 (Jefferson Davis Hwy) @ Wayside Dr	VDOT	Remote	TBC
US 1 (Jefferson Davis Hwy) @ Rte 234 (Dumfries Rd)	VDOT	Remote	TBC
Rte 234 (Dumfries Rd) @ Village Pkwy	VDOT	Remote	
Rte 234 (Dumfries Rd) @ I-95 SB Ramp	VDOT	Remote	TBC

<sup>\*</sup> Control Type: Remote or On-Site

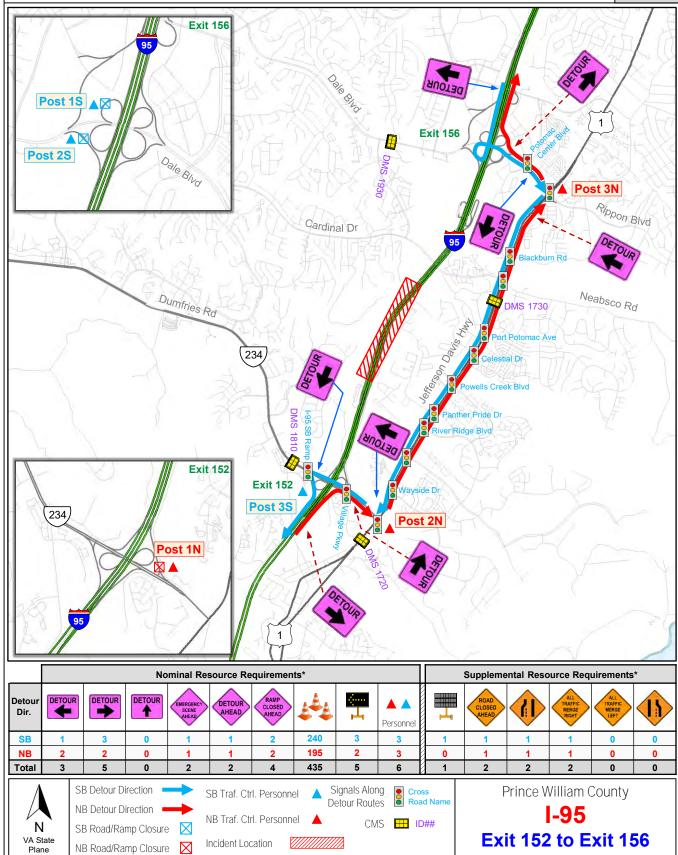






<sup>\*\*</sup> C = Coordinated; U = Uncoordinated; TBC = Time-Base Coordinated

Sheet 3 of 3









# TRAFFIC CONTROL POSTS

Post 1S – Facilitate left-turning traffic from Rte 234 (Dumfries Rd) NB onto I-95 SB ramp

#### **DETOUR ROUTING INSTRUCTIONS**

- Take Exit 152B to Rte 234 (Dumfries Rd) NB
- Take immediate LEFT turn to re-enter I-95 SB

#### CHANGEABLE MESSAGE SIGNS\*\*\*\*

PCMS; I-95 SB 1.0 mi. prior to Exit 152; DMS 1350

Page 1: I-95 S | CLOSED | AHEAD Page 2: FOLLOW | DETOUR

**DMS 1930** 

Page 1: I-95 SOUTH | CLOSED AHEAD | USE ALT ROUTE

DMS 2190; DMS 2180; DMS 2090; DMS 1460; DMS 1470; DMS 1480; DMS 1490; DMS 1060; DMS 1290; DMS 3050; DMS 3020; DMS 2150; DMS 2160; DMS 2170; DMS 1940; DMS 1950; DMS 1870; DMS 1150; DMS 1880; DMS 1160;

DMS 1900; DMS 1890; DMS 1370

Page 1: I-95 SOUTH | CLOSED | AT EXIT 152

Page 2: USE | ALTERNATE | ROUTES

#### **I-95 NORTHBOUND**

TRAFFIC CONTROL POSTS

Post 1N – Facilitate left-turning traffic from Rte 234 (Dumfries Rd) SB onto US 1 (Jefferson Davis Hwy) NB

#### **DETOUR ROUTING INSTRUCTIONS**

- Take Exit 152A to Rte 234 (Dumfries Rd) SB
- Take immediate LEFT turn to re-enter I-95 NB

#### CHANGABLE MESSAGE SIGNS

DMS 700; I-95 NB at MM 151.1

Page 1: I-95 NORTH | CLOSED AHEAD | FOLLOW DETOUR

DMS 4170; DMS 4160; DMS 4150; DMS CCS095NB1000;

DMS CCS295NB0396

Page 1: I-95 NORTH | CLOSED | AT EXIT 152

Page 2: USE | ALTERNATE | ROUTES

#### COORDINATING AGENCIES

McConnell PSTOC	
Virginia State Police – Area Office 11	
Prince William County Police	

Intersection	Operated By	Control Type*	Operation Type**
Rte 234 (Dumfries Rd) @ I-95 SB On-Ramp	VDOT	Remote	TBC
Rte 234 (Dumfries Rd) @ Village Pkwy	VDOT	Remote	

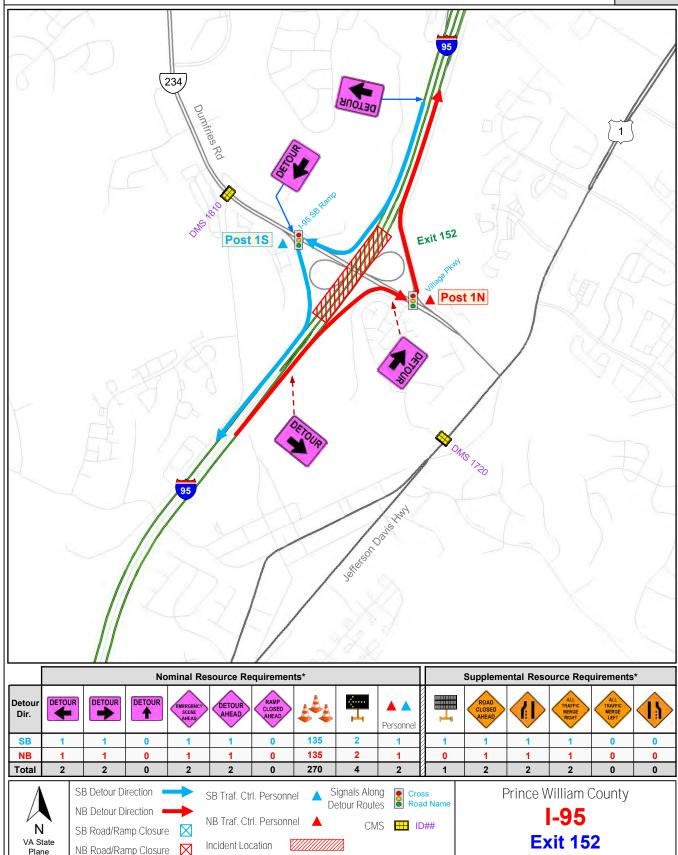
<sup>\*</sup> Control Type: Remote or On-Site







<sup>\*\*</sup> C = Coordinated; U = Uncoordinated; TBC = Time-Base Coordinated









Sheet 1 of 3

#### **I-95 SOUTHBOUND**

# TRAFFIC CONTROL POSTS

Post 1S – Close ramp indicated on map

Post 2S – Facilitate left-turn traffic from Rte 619 (Joplin Rd) WB onto I-95 SB ramp

#### **I-95 NORTHBOUND**

TRAFFIC CONTROL POSTS

Post 1N – Close ramp indicated on map Post 2N – Close ramp indicated on map

Post 3N – Facilitate left-turn traffic from Rte 619 (Joplin Rd) EB onto US 1 (Jefferson Davis Hwy) NB

Post 4N – Facilitate left-turn traffic from US 1 (Jefferson Davis Hwy) NB onto Rte 234 (Dumfries Rd) WB

#### **DETOUR ROUTING INSTRUCTIONS**

- Take Exit 152A to Rte 234 (Dumfries Rd) SB
- Continue along Rte 234 (Dumfries Rd) for 0.6 mi.
- Turn RIGHT onto US 1 (Jefferson Davis Hwy) SB
- Continue along US 1 (Jefferson Davis Hwy) for 3.0 mi.
- Turn RIGHT onto Rte 619 (Joplin Rd) WB
- Continue along Rte 619 (Joplin Rd) for 0.6 mi.
- Turn LEFT to merge along to I-95 SB

# **DETOUR ROUTING INSTRUCTIONS**

- Take Exit 150 and keep RIGHT to Rte 619 (Joplin Rd) EB
- Continue along Rte 619 (Joplin Rd) for 0.3 mi.
- Turn LEFT onto US 1 (Jefferson Davis Hwy) NB
- Continue along US 1 (Jefferson Davis Hwy) for 2.4 mi.
- Turn LEFT onto Rte 234 (Dumfries Rd) WB
- Continue along Rte 234 (Dumfries Rd) for 0.3 mi.
- Keep RIGHT to merge onto I-95 NB

#### CHANGEABLE MESSAGE SIGNS\*\*\*\*

PCMS; I-95 SB 1.0 mi. prior to Exit 152; DMS 1350

Page 1: I-95 S | CLOSED | AHEAD Page 2: FOLLOW | DETOUR

**DMS 1810** 

Page 1: I-95 SOUTH | CLOSED AHEAD | USE

ALTERNATE ROUTE

DMS 2190; DMS 2180; DMS 2090; DMS 1460; DMS 1470; DMS 1480; DMS 1490; DMS 1060; DMS 1290; DMS 3050; DMS 3020; DMS 2150; DMS 2160; DMS 2170; DMS 1940; DMS 1950; DMS 1870; DMS 1150; DMS 1880; DMS 1160;

DMS 1670; DMS 1840; DMS 1930; DMS 1900; DMS 1890;

DMS 1370

Page 1: I-95 SOUTH | CLOSED | AT EXIT 152

Page 2: USE | ALTERNATE | ROUTES

#### CHANGABLE MESSAGE SIGNS

PCMS; I-95 NB 1.0 mi. prior to Exit 150 Page 1: I-95 N | CLOSED | AHEAD Page 2: FOLLOW | DETOUR

DMS 1720

Page 1: FOLLOW DETOUR | TO I-95 NORTH

DMS 4170; DMS 4160; DMS 4150; DMS CCS095NB1000;

DMS CCS295NB0396

Page 1: I-95 NORTH | CLOSED | AT EXIT 150

Page 2: USE | ALTERNATE | ROUTES

# **COORDINATING AGENCIES**

McConnell PSTOC	
Virginia State Police – Area Office 11	
Prince William County Police	











Intersection	Operated By	Control Type*	Operation Type**
Rte 234 (Dumfries Rd) @ Village Pkwy	VDOT	Remote	
Rte 234 (Dumfries Rd) @ VDOT Dumfries Commuter Lot	VDOT	Remote	
US 1 (Jefferson Davis Hwy) @ Old Stage Coach Rd	VDOT	Remote	
US 1 (Jefferson Davis Hwy) @ Possum Point Rd	VDOT	Remote	U
US 1 (Jefferson Davis Hwy) @ Curtis Dr	VDOT	Remote	U
US 1 (Jefferson Davis Hwy) @ Graham Park Rd	VDOT	Remote	U
US 1 (Jefferson Davis Hwy) @ Quantico Gateway Dr	VDOT	Remote	U
US 1 (Jefferson Davis Hwy) @ Southway Ln	VDOT	Remote	
US 1 (Jefferson Davis Hwy) @ Rte 619 (Joplin Rd)	VDOT	Remote	U

<sup>\*</sup> Control Type: Remote or On-Site



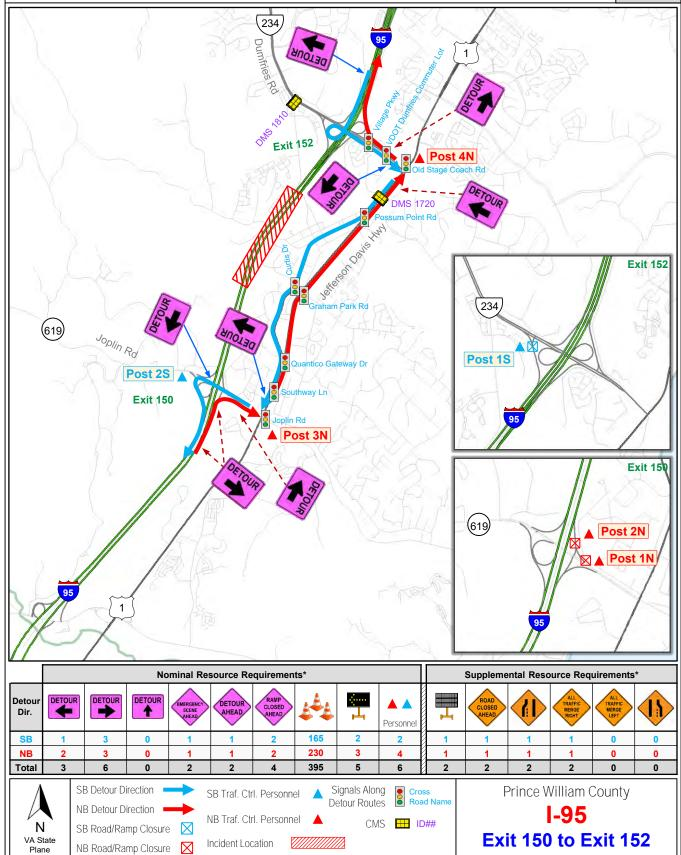






<sup>\*\*</sup> C = Coordinated; U = Uncoordinated; TBC = Time-Base Coordinated

Sheet 3 of 3









#### TRAFFIC CONTROL POSTS

Post 1S – Close ramp indicated on map

Post 2S – Facilitate left-turn traffic from Rte 619 (Joplin Rd) WB onto I-95 SB ramp

#### **DETOUR ROUTING INSTRUCTIONS**

- Take Exit 152A to Rte 234 (Dumfries Rd) SB
- Continue along Rte 234 (Dumfries Rd) for 0.6 mi.
- Turn RIGHT onto US 1 (Jefferson Davis Hwy) SB
- Continue along US 1 (Jefferson Davis Hwy) for 3.0 mi.
- Turn RIGHT onto Rte 619 (Joplin Rd) WB
- Continue along Rte 619 (Joplin Rd) for 0.6 mi.
- Turn LEFT to merge along to I-95 SB

#### **CHANGEABLE MESSAGE SIGNS\*\*\*\***

PCMS; I-95 SB 1.0 mi. prior to Exit 152; DMS 1350

Page 1: I-95 S | CLOSED | AHEAD

Page 2: FOLLOW | DETOUR

DMS 1810

Page 1: I-95 SOUTH | CLOSED AHEAD | USE ALT ROUTE

 $\begin{array}{l} {\rm DMS~2190;~DMS~2180;~DMS~2090;~DMS~1460;~DMS~1470;} \\ {\rm DMS~1480;~DMS~1490;~DMS~1060;~DMS~1290;~DMS~3050;} \end{array}$ 

DMS 3020; DMS 2150; DMS 2160; DMS 2170; DMS 1940; DMS 1950; DMS 1870; DMS 1150; DMS 1880; DMS 1160;

DMS 1670; DMS 1840; DMS 1930

Page 1: I-95 SOUTH | CLOSED | AT EXIT 150

Page 2: USE | ALTERNATE | ROUTES

#### I-95 NORTHBOUND

TRAFFIC CONTROL POSTS

Post 1N – Facilitate thru traffic from I-95 NB off-ramp to I-95 NB on-ramp

#### **DETOUR ROUTING INSTRUCTIONS**

- Take Exit 150
- Keep LEFT to re-enter I-95 NB

#### CHANGABLE MESSAGE SIGNS

PCMS; I-95 NB 1.0 mi. prior to Exit 150 Page 1: I-95 N | CLOSED | AHEAD Page 2: FOLLOW | DETOUR

DMS 1720

Page 1: FOLLOW DETOUR | TO I-95 NORTH

DMS 4170; DMS 4160; DMS 4150; DMS CCS095NB1000;

DMS CCS295NB0396

Page 1: I-95 NORTH | CLOSED | AT EXIT 150

Page 2: USE | ALTERNATE | ROUTES

#### COORDINATING AGENCIES

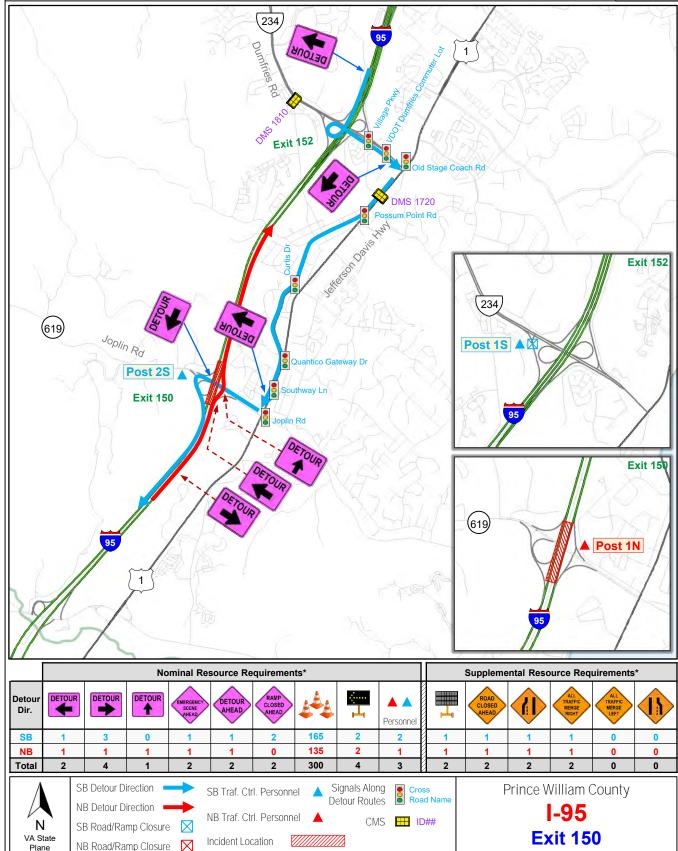
McConnell PSTOC	
Prince William County Police	
Virginia State Police – Area Office 11	

Intersection	Operated By	Control Type*	Operation Type**
Rte 234 (Dumfries Rd) @ Village Pkwy	VDOT	Remote	
Rte 234 (Dumfries Rd) @ VDOT Dumfries Commuter Lot	VDOT	Remote	
US 1 (Jefferson Davis Hwy) @ Old Stage Coach Rd	VDOT	Remote	
US 1 (Jefferson Davis Hwy) @ Possum Point Rd	VDOT	Remote	U
US 1 (Jefferson Davis Hwy) @ Curtis Dr	VDOT	Remote	U
US 1 (Jefferson Davis Hwy) @ Quantico Gateway Dr	VDOT	Remote	U
US 1 (Jefferson Davis Hwy) @ Southway Ln	VDOT	Remote	
US 1 (Jefferson Davis Hwy) @ Rte 619 (Joplin Rd)	VDOT	Remote	U















# TRAFFIC CONTROL POSTS

Post 1S – Close ramp indicated on map

Post 2S – Facilitate left-turn traffic from US 1 (Jefferson Davis Hwy) SB off-ramp onto Russell Rd

# TRAFFIC CONTROL POSTS

**I-95 NORTHBOUND** 

Post 1N – Close ramp indicated on map

Post 2N – Facilitate left-turn traffic from Russell Rd onto US 1 (Jefferson Davis Hwy) NB

Post 3N – Facilitate left-turn traffic from US 1 (Jefferson Davis Hwy) NB onto Rte 619 (Joplin Rd) WB

#### **DETOUR ROUTING INSTRUCTIONS**

- Take Exit 150A to Rte 619 (Joplin Rd) EB
- Continue along Rte 619 (Joplin Rd) for 0.5 mi.
- Turn RIGHT onto US 1 (Jefferson Davis Hwy) SB
- Continue along US 1 (Jefferson Davis Hwy) for 2.1
- Turn RIGHT at ramp for Quantico Marine Corps Base
- Continue for 0.2 mi.
- Turn LEFT onto Russell Rd WB
- Continue along Russell Rd for 0.6 mi.
- Take RIGHT Exit to merge onto I-95 SB

#### **DETOUR ROUTING INSTRUCTIONS**

- Take Exit 148 and keep RIGHT to Russell Rd EB
- Continue along Russell Rd for 0.7 mi.
- Turn LEFT to merge onto US 1 (Jefferson Davis Hwy)
- Continue along US 1 (Jefferson Davis Hwy) for 2.1
- Turn LEFT onto Rte 619 (Joplin Rd) WB
- Continue along Rte 619 (Joplin Rd) for 0.4 mi.
- Take RIGHT Exit to merge onto I-95 NB

#### CHANGEABLE MESSAGE SIGNS\*\*\*\*

PCMS; I-95 SB 1.0 mi. prior to Exit 150 Page 1: I-95 S | CLOSED | AHEAD Page 2: FOLLOW | DETOUR

DMS 1940; DMS 1950; DMS 1870; DMS 1150; DMS 1880;

DMS 1160; DMS 1670; DMS 1840; DMS 1930; DMS 1810;

DMS 1350

Page 1: I-95 SOUTH | CLOSED | AT EXIT 150

Page 2: USE | ALTERNATE | ROUTES

#### CHANGABLE MESSAGE SIGNS

PCMS; I-95 NB 1.0 mi. prior to Exit 148 Page 1: I-95 N | CLOSED | AHEAD Page 2: FOLLOW | DETOUR

DMS 4170; DMS 4160; DMS 4150; DMS CCS095NB1000;

DMS CCS295NB0396

Page 1: I-95 NORTH | CLOSED | AT EXIT 148

Page 2: USE | ALTERNATE | ROUTES

#### COORDINATING AGENCIES

	McConnell PSTOC	
l	Prince William County Police	
١	Virginia State Police – Area Office 11	

Intersection	Operated By	Control Type*	Operation Type**
Russell Rd @ I-95 SB Ramp	VDOT	Remote	
Russell Rd @ I-95 NB Off-Ramp	VDOT	Remote	
Russell Rd @ I-95 NB On-Ramp	VDOT	Remote	
US 1 (Jefferson Davis Hwy) @ USMC Museum	VDOT	Remote	
US 1 (Jefferson Davis Hwy) @ Rte 619 (Joplin Rd)	VDOT	Remote	U

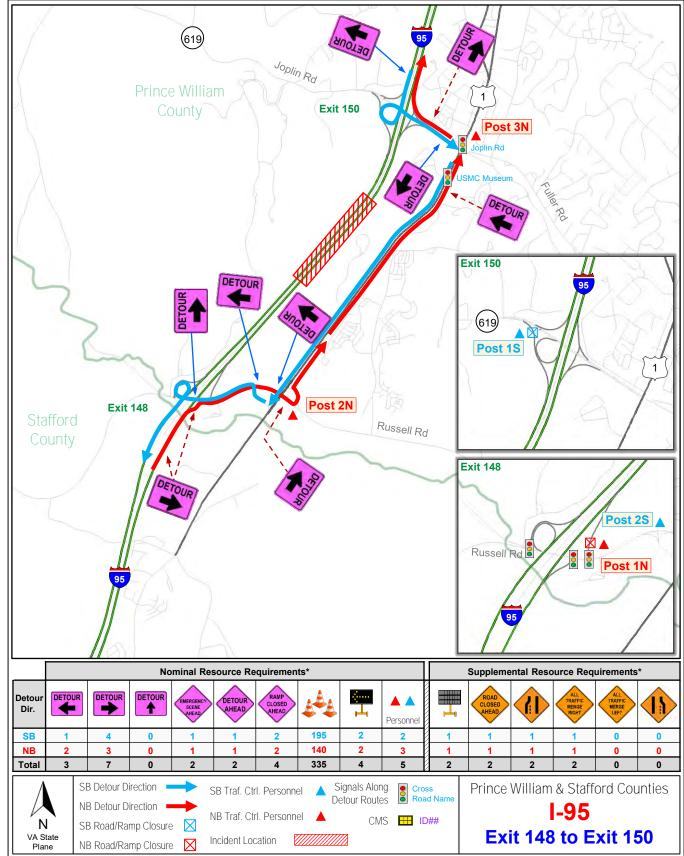
<sup>\*</sup> Control Type: Remote or On-Site







<sup>\*\*</sup> C = Coordinated; U = Uncoordinated; TBC = Time-Base Coordinated









#### TRAFFIC CONTROL POSTS

Post 1S – Close ramp indicated on map

Post 2S – Facilitate left-turn traffic from I-95 SB ramp onto Russell Rd EB

#### **DETOUR ROUTING INSTRUCTIONS**

- Take Exit 148A to Russell Rd
- Take LEFT onto Russell Rd EB
- Continue along Russell Rd for 0.7 mi.
- Turn RIGHT onto US 1 (Jefferson Davis Hwy) SB
- Continue along US 1 (Jefferson Davis Hwy) for 4.8 mi.
- Turn RIGHT onto Rte 610 (Garrisonville Rd) WB
- Continue along Rte 610 (Garrisonville Rd) for 0.2 mi.
- Take RIGHT exit for the I-95 SB access ramp

#### **CHANGEABLE MESSAGE SIGNS\*\*\*\***

PCMS; I-95 SB 1.0 mi. prior to Exit 148
Page 1: I-95 S | CLOSED | AHEAD
Page 2: FOLLOW | DETOUR
PCMS; I-95 SB 2.0 mi. prior to Exit 150

Page 1: I-95 S | CLOSED | AT EX148

Page 2: USE | ALT | ROUTE

DMS 1940; DMS 1950; DMS 1870; DMS 1150; DMS 1880; DMS 1160; DMS 1670; DMS 1840; DMS 1930; DMS 1810;

Page 1: I-95 SOUTH | CLOSED | AT EXIT 148

Page 2: USE | ALTERNATE | ROUTES

#### **I-95 NORTHBOUND**

TRAFFIC CONTROL POSTS

Post 1N – Close ramp indicated on map Post 2N – Close ramp indicated on map

Post 3N – Facilitate left-turn traffic from I-95 NB ramp onto US 1 (Jefferson Davis Hwy) NB

#### **DETOUR ROUTING INSTRUCTIONS**

- Take Exit 143A to US 1 (Jefferson Davis Hwy)
- Take LEFT onto US 1 (Jefferson Davis Hwy) NB
- Continue along US 1 (Jefferson Davis Hwy) for 5.2 mi.
- Turn RIGHT onto Russell Rd WB
- Continue along Russell Rd for 0.6 mi.
- Take RIGHT exit for the I-95 NB access ramp

#### **CHANGEABLE MESSAGE SIGNS\*\*\*\***

PCMS; I-95 NB 1.0 mi. prior to Exit 143 Page 1: I-95 N | CLOSED | AHEAD Page 2: FOLLOW | DETOUR

DMS 4170; DMS 4160; DMS 4150; DMS CCS095NB1000;

DMS CCS295NB0396

Page 1: I-95 NORTH | CLOSED | AT EXIT 148

Page 2: USE | ALTERNATE | ROUTES

#### **COORDINATING AGENCIES**

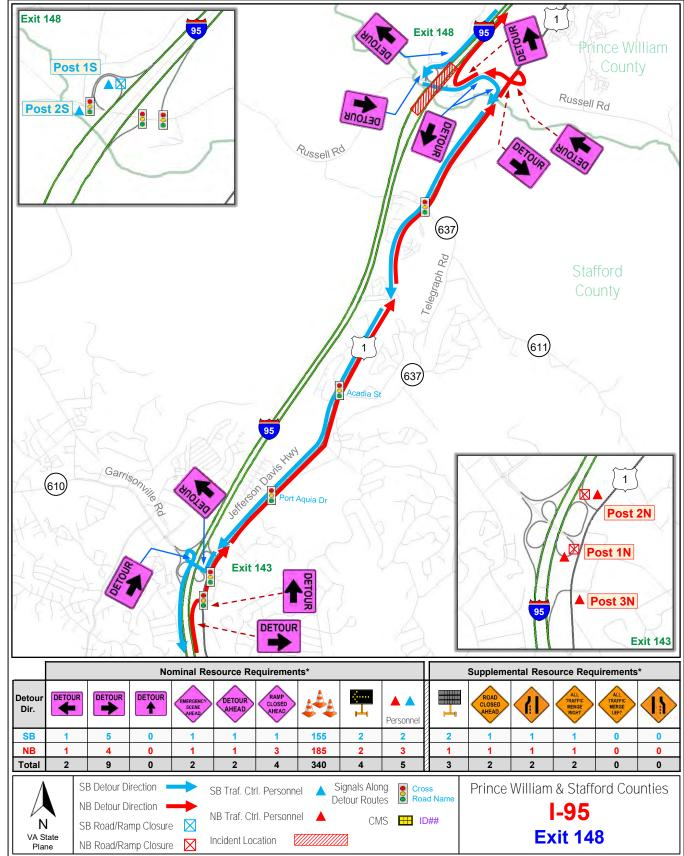
McConnell PSTOC	Stafford County Public Works	
Prince William County Police	Stafford County Sheriff's Office	
Richmond TOC	Virginia State Police - Area Office 11	

Intersection	Operated By	Control Type*	Operation Type**
I-95 Exit Ramp @ Entrance to Aquia Towne Center	VDOT	Remote	
US 1 (Jefferson Davis Hwy) @ Rte 610 (Garrisonville Rd)	VDOT	Remote	
US 1 (Jefferson Davis Hwy) @ Port Aquia Dr	VDOT	Remote	
US 1 (Jefferson Davis Hwy) @ Acadia St	VDOT	Remote	
US 1 (Jefferson Davis Hwy) @ Rte 637 (Telegraph Rd)	VDOT	Remote	
Russell Rd @ I-95 Entrance Ramp	VDOT	Remote	
Russell Rd @ I-95 Exit Ramp	VDOT	Remote	
Russell Rd @ I-95 Exit Ramp	VDOT	Remote	















# TRAFFIC CONTROL POSTS

Post 1S – Close ramp indicated on map

Post 2S – Facilitate left-turn traffic from I-95 SB ramp onto Russell Rd EB

#### **DETOUR ROUTING INSTRUCTIONS**

- Take Exit 148A to Russell Rd
- Take LEFT onto Russell Rd EB
- Continue along Russell Rd for 0.7 mi.
- Turn RIGHT onto US 1 (Jefferson Davis Hwy) SB
- Continue along US 1 (Jefferson Davis Hwy) for 4.8 mi.
- Turn RIGHT onto Rte 610 (Garrisonville Rd) WB
- Continue along Rte 610 (Garrisonville Rd) for 0.2 mi.
- Take RIGHT exit for the I-95 SB access ramp

# **CHANGEABLE MESSAGE SIGNS\*\*\*\***

PCMS; I-95 SB 1.0 mi. prior to Exit 148 Page 1: I-95 S | CLOSED | AHEAD Page 2: FOLLOW | DETOUR

PCMS; I-95 SB 2.0 mi. prior to Exit 150 Page 1: I-95 S | CLOSED | AT EX148

Page 2: USE | ALT | ROUTE

DMS 1870; DMS 1880; DMS 1160; DMS 1670; DMS 1840;

DMS 1930; DMS 1810

Page 1: I-95 SOUTH | CLOSED | AT EXIT 148

Page 2: USE | ALTERNATE | ROUTES

#### I-95 NORTHBOUND

TRAFFIC CONTROL POSTS

Post 1N – Close ramp indicated on map

Post 2N - Close ramp indicated on map

Post 3N – Facilitate left-turn traffic from I-95 NB ramp onto US 1 (Jefferson Davis Hwy) NB

#### **DETOUR ROUTING INSTRUCTIONS**

- Take Exit 143A to US 1 (Jefferson Davis Hwy)
- Take LEFT onto US 1 (Jefferson Davis Hwy) NB
- Continue along US 1 (Jefferson Davis Hwy) for 5.2 mi.
- Turn RIGHT onto Russell Rd WB
- Continue along Russell Rd for 0.6 mi.
- Take RIGHT exit for the I-95 NB access ramp

#### **CHANGEABLE MESSAGE SIGNS\*\*\*\***

PCMS; I-95 NB 1.0 mi. prior to Exit 143 Page 1: I-95 N | CLOSED | AHEAD Page 2: FOLLOW | DETOUR

DMS 4170; DMS 4160; DMS 4150; DMS CCS095NB1000;

DMS CCS295NB0396

Page 1: I-95 NORTH | CLOSED | AT EXIT 148

Page 2: USE | ALTERNATE | ROUTES

#### COORDINATING AGENCIES

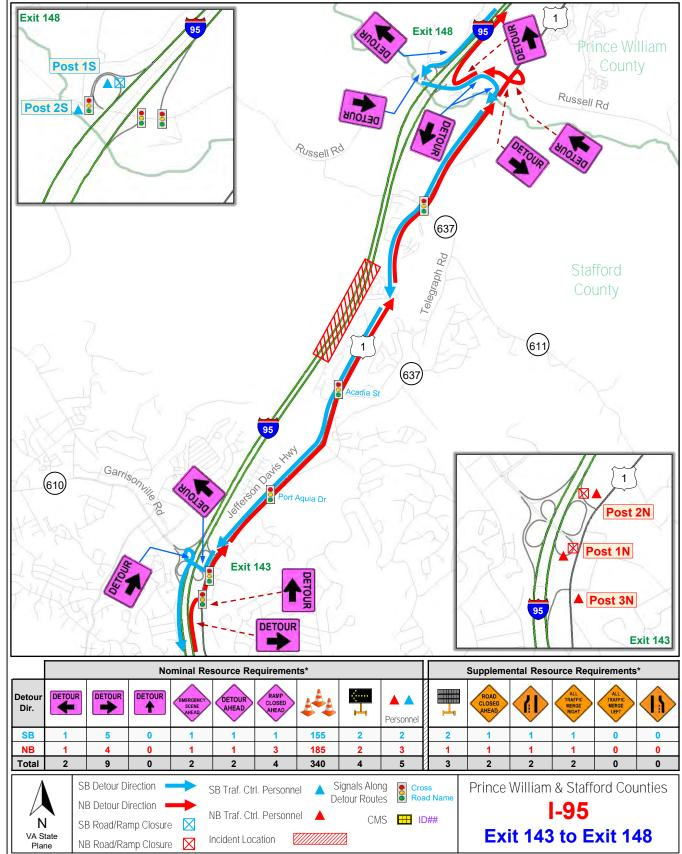
McConnell PSTOC	Stafford County Public Works	
Prince William County Police	Stafford County Sheriff's Office	
Richmond TOC	Virginia State Police - Area Office 11	

Intersection	Operated By	Control Type*	Operation Type**
I-95 Exit Ramp @ Entrance to Aquia Towne Center	VDOT	Remote	
US 1 (Jefferson Davis Hwy) @ Rte 610 (Garrisonville Rd)	VDOT	Remote	
US 1 (Jefferson Davis Hwy) @ Port Aquia Dr	VDOT	Remote	
US 1 (Jefferson Davis Hwy) @ Acadia St	VDOT	Remote	
US 1 (Jefferson Davis Hwy) @ Rte 637 (Telegraph Rd)	VDOT	Remote	
Russell Rd @ I-95 Entrance Ramp	VDOT	Remote	
Russell Rd @ I-95 Exit Ramp	VDOT	Remote	
Russell Rd @ I-95 Exit Ramp	VDOT	Remote	















### **I-64 EASTBOUND**

# TRAFFIC CONTROL POSTS

Post 1E – Facilitate left-turn traffic from the I-64 EB off-ramp onto Glenside Dr EB

Posts 2E-4E - Close ramp indicated on map

#### **DETOUR ROUTING INSTRUCTIONS**

- Take Exit 183 to Glenside Dr
- Turn LEFT onto Glenside Dr EB
- Continue along Glenside Dr for 1.7 mi.
- Turn RIGHT onto US 33 (Staples Mill Rd) SB
- Continue along US 33 (Staples Mill Rd) for 1.2 mi.
- Take RIGHT exit for I-64 EB access ramp

#### **CHANGEABLE MESSAGE SIGNS\*\*\*\***

CMS I-64 EB MM 182.0

Page 1: ACCIDENT | ROAD CLOSED | AT EXIT 183

Page 2: FOLLOW | DETOUR

PCMS; I-64 EB, 0.5 mi. prior to Exit 180A Page 1: ACCIDENT | ROAD | CLOSED

Page 2: USE | ALT | ROUTE

CMS I-64 EB MM 172.9

Page 1: ACCIDENT | ROAD CLOSED | AT EXIT 183

Page 2: USE | ALTERNATE | ROUTE

#### **I-64 WESTBOUND**

TRAFFIC CONTROL POSTS

Posts 1W & 2W – Close ramp indicated on map Post 3W – Facilitate left-turn traffic from US 33 (Staples Mill Rd) NB onto Glenside Dr WB

#### **DETOUR ROUTING INSTRUCTIONS**

- Take Exit 185 to US 33 (Staples Mill Rd) WB
- Continue along US 33 (Staples Mill Rd) for 1.1 mi.
- Turn LEFT onto Glenside Dr WB
- Continue along Glenside Dr for 1.4 mi.
- Take RIGHT exit for I-64 WB access ramp

#### CHANGEABLE MESSAGE SIGNS\*\*\*\*

PCMS; I-64 WB, 1.0 mi. prior to Exit 185 Page 1: ROAD | CLOSED | AHEAD

Page 2: FOLLOW | DETOUR

PCMS; I-64 WB, 2.0 mi. prior to Exit 187 Page 1: ACCIDENT | ROAD | CLOSED

Page 2: USE | ALT | ROUTE

PCMS; I-195 NB at Rte 197 (Laburnum Ave) Exit

Page 1: I-64 W | CLOSED | AT EX185

Page 2: USE | ALT | ROUTE

CMS I-95 SB MM 81.2

Page 1: ACCIDENT | I-64 W CLOSED | AT EXIT 185

Page 2: USE | ALTERNATE | ROUTE

#### **COORDINATING AGENCIES**

VDOT TOC – Richmond	Virginia State Police – Division 1	Henrico County Police Division		

Intersection	Operated By	Control Type*	Operation Type**
US 33 (Staples Mill Rd) @ Dickens Rd	VDOT	Remote	С
US 33 (Staples Mill Rd) @ Dumbarton Rd	VDOT	Remote	С
US 33 (Staples Mill Rd) @ Townhouse Rd / Aspen Ave	VDOT	Remote	С
US 33 (Staples Mill Rd) @ Glenside Dr / Hilliard Rd	VDOT	Remote	С
Glenside Dr @ Cloverdale St	Henrico County	Remote	U
Glenside Dr @ Bethlehem Dr	Henrico County	Remote	U
Glenside Dr @ Paragon Pl	Henrico County	Remote	U
Glenside Dr @ US 250 (W Broad St)	VDOT	Remote	С
Glenside Dr @ I-64 EB Off Ramp	VDOT	Remote	U

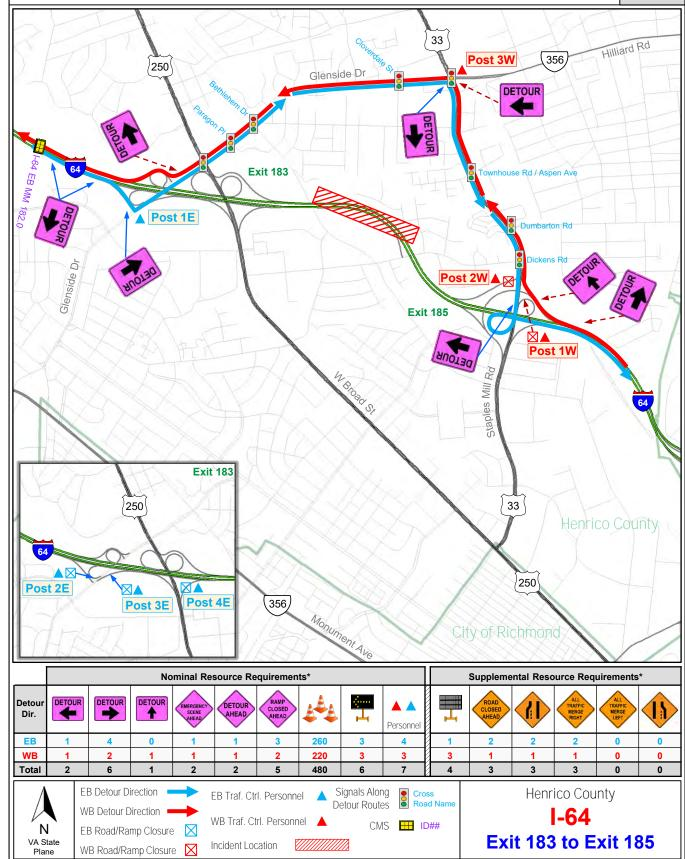
<sup>\*</sup> Control Type: Remote or On-Site

<sup>\*\*</sup> C = Coordinated; U = Uncoordinated; TBC = Time-Base Coordinated















Sheet 1 of 3

# **I-64 EASTBOUND** TRAFFIC CONTROL POSTS

Post 1E - Close ramp indicated on map

Post 2E - Close ramp indicated on map Post 3E - Close ramp indicated on map

Post 4E - Facilitate left-turn traffic from US 250 (W Broad St) EB onto US 33 (Staples Mill Rd) NB

#### **DETOUR ROUTING INSTRUCTIONS**

- Take Exit 183 to US 250 (W Broad St) EB
- Continue along US 250 (W Broad St) for 2.2 mi.
- Turn LEFT onto US 33 (Staples Mill Rd) NB, if permitted. Note that *left-turn traffic prohibited from* 7AM - 6PM (Monday - Friday)
- Continue along US 33 (Staples Mill Rd) for 1.0 mi.
- Take RIGHT exit for I-64 EB access ramp

### CHANGEABLE MESSAGE SIGNS\*\*\*\*

CMS I-64 EB MM 182.0

Page 1: ACCIDENT | ROAD CLOSED | AT EXIT 183

Page 2: FOLLOW | DETOUR

PCMS; I-64 EB, 0.5 mi. prior to Exit 180A Page 1: ACCIDENT | ROAD | CLOSED

Page 2: USE | ALT | ROUTE

CMS I-64 EB MM 172.9

Page 1: ACCIDENT | ROAD CLOSED | AT EXIT 183

Page 2: USE | ALTERNATE | ROUTE

#### **I-64 WESTBOUND**

TRAFFIC CONTROL POSTS

Post 1W - Close ramp indicated on map Post 2W - Close ramp indicated on map

#### **DETOUR ROUTING INSTRUCTIONS**

- Take Exit 185 to US 33 (Staples Mill Rd) SB
- Continue along US 33 (Staples Mill Rd) for 1.5 mi.
- Turn RIGHT onto US 250 (W Broad St) WB
- Continue along US 250 (W Broad St) for 2.2 mi.
- Take RIGHT exit for I-64 WB access ramp

#### CHANGEABLE MESSAGE SIGNS\*\*\*\*

PCMS; I-64 WB, 1.0 mi. prior to Exit 185

Page 1: ROAD | CLOSED | AHEAD

Page 2: FOLLOW | DETOUR

PCMS; I-64 WB, 2.0 mi. prior to Exit 187 Page 1: ACCIDENT | ROAD | CLOSED

Page 2: USE | ALT | ROUTE

PCMS; I-195 NB at Rte 197 (Labernum Ave) Exit

Page 1: I-64 W | CLOSED | AT EX183

Page 2: USE | ALT | ROUTE

CMS I-95 SB MM 81.2

Page 1: ACCIDENT | I-64 W CLOSED | AT EX183

Page 2: USE | ALTERNATE | ROUTE

#### COORDINATING AGENCIES

VDOT TOC – Richmond		Virginia State Police – Division 1	Henrico County Police Division		
l	City of Richmond Department of				
	Emergency Communications				
١					









Intersection	Operated By	Control Type*	Operation Type**
US 33 (Staples Mill Rd) @ Bethlehem Rd	VDOT	Remote	С
US 33 (Staples Mill Rd) @ Libbie Mill Blvd	VDOT	Remote	С
US 33 (Staples Mill Rd) @ Waller Rd	VDOT	Remote	С
US 33 (Staples Mill Rd) @ Massie Rd	VDOT	Remote	С
US 33 (Staples Mill Rd) @ W Marshall St	VDOT	Remote	С
US 33 (Staples Mill Rd) @ US 250 (W Broad St)	City of Richmond		
US 250 (W Broad St) @ Willow Lawn Dr	VDOT	Remote	С
US 250 (W Broad St) @ Libbie Place	VDOT	Remote	С
US 250 (W Broad St) @ Libbie Ave	VDOT	Remote	С
US 250 (W Broad St) @ Horsepen Rd	VDOT	Remote	С
US 250 (W Broad St) @ Marriott	VDOT	Remote	С
US 250 (W Broad St) @ Dickens Rd	VDOT	Remote	С
US 250 (W Broad St) @ Forest Ave	VDOT	Remote	С

<sup>\*</sup> Control Type: Remote or On-Site

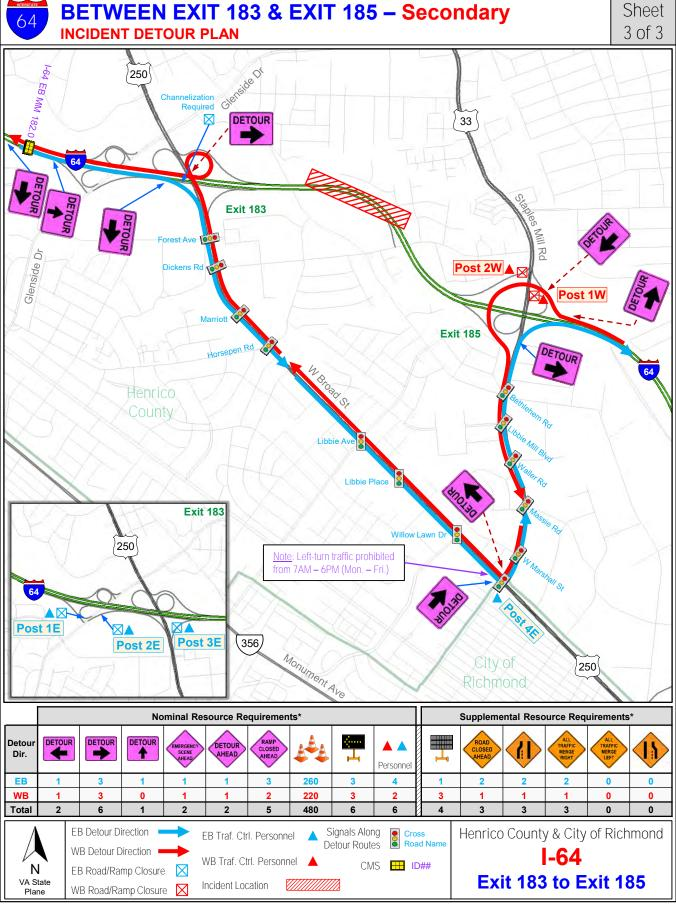








<sup>\*\*</sup> C = Coordinated; U = Uncoordinated; TBC = Time-Base Coordinated









#### **I-64 EASTBOUND**

## TRAFFIC CONTROL POSTS

Posts 1E & 2E – Close ramp indicated on map

Post 3E – Facilitate left-turn traffic from US 33 (Staples Mill Rd) SB onto US 250 (W Broad St) EB

Post 4E – Facilitate left-turn traffic from US 250 (W Broad St) EB onto Rte 197 (Westwood Ave) NB

Post 5E – Facilitate left-turn traffic from N Hamilton St SB onto I-95 SB access ramp

#### DETOUR ROUTING INSTRUCTIONS (From I-64 EB)\*\*\*

- Take Exit 185 to US 33 (Staples Mill Rd) SB
- Continue along US 33 (Staples Mill Rd) for 0.9 mi.
- Turn LEFT onto US 250 (W Broad St) EB
- Continue along US 250 (W Broad St) for 0.8 mi.
- Turn LEFT onto Rte 197 (Westwood Ave) NB
- Continue along Rte 197 (Westwood Ave) for 0.6 mi.
- Turn RIGHT onto N Hamilton St SB
- Continue along N Hamilton St for 0.3 mi.
- Turn RIGHT onto the I-195 NB access ramp
- Continue along I-195 NB for 0.6 miles
- Keep RIGHT at fork towards Washington/Norfolk
- Take RIGHT exit for I-64 EB / I-95 SB access ramp

## DETOUR ROUTING INSTRUCTIONS (I-64 EB to I-195 SB)\*\*\*

- Take Exit 185 to US 33 (Staples Mill Rd) SB
- Continue along US 33 (Staples Mill Rd) for 0.9 mi.
- Turn LEFT onto US 250 (W Broad St) EB
- Continue along US 250 (W Broad St) for 0.8 mi.
- Turn LEFT onto Rte 197 (Westwood Ave)
- Continue along Rte 197 (Westwood Ave) for 0.6 mi.
- Turn RIGHT onto N Hamilton St SB
- Continue along N Hamilton St for 0.7 mi.
- Take LEFT exit for I-195 SB access ramp
   <u>Note</u>: A static sign "To I-195 South" with a straight
   arrow is needed where existing signs to I-95, I-64 and
   I-195 North are.

#### DETOUR ROUTING INSTRUCTIONS (I-64 EB to I-95 NB)\*\*\*

- Take Exit 185 to US 33 (Staples Mill Rd) SB
- Continue along US 33 (Staples Mill Rd) for 0.9 mi.
- Turn LEFT onto US 250 (W Broad St) EB
- Continue along US 250 (W Broad St) for 0.8 mi.
- Turn LEFT onto Rte 197 (Westwood Ave) NB
- Continue along Rte 197 (Westwood Ave) for 0.6 mi.
- Turn RIGHT onto N Hamilton St SB
- Continue along N Hamilton St for 0.3 mi.
- Take RIGHT exit for I-195 NB access ramp
- Follow signs to I-95 NB

#### \*\*\* DETOURS OCCUR SIMULTANEOUSLY

#### **I-64 WESTBOUND**

TRAFFIC CONTROL POSTS

Post 1W - Close ramp indicated on map

Post 2W - Close ramp indicated on map

Post 3W – Close ramp indicated on map

Post 4W – Close ramp indicated on map (2 personnel)

Post 5W – Facilitate left-turn traffic from Rte 73 (E Parham Rd) WB onto US 33 (Staples Mill Rd) SB

#### DETOUR ROUTING INSTRUCTIONS (From I-64 WB/I-95 NB)\*\*\*

- Follow signs to I-95 North
- Take I-95 North at Exit 79
- Continue along I-95 NB for 4.4 mi.
- Take RIGHT exit 83B onto Rte 73 (E Parham Rd) WB
- Continue along Rte 73 (E Parham Rd) for 3.5 mi.
- Turn LEFT onto US 33 (Staples Mill Rd) SB
- Continue along US 33 (Staples Mill Rd) for 2.5 mi.
- Take RIGHT exit for I-64 WB access ramp

#### DETOUR ROUTING INSTRUCTIONS (I-195 NB to I-64 WB)\*\*\*

- Follow signs to I-95 Washington
- After the fork with I-64 West, keep LEFT to merge onto I-95 NB
- Continue along I-95 NB for 4.3 mi.
- Take RIGHT exit 83B onto Rte 73 (E Parham Rd) WB
- Continue along Rte 73 (E Parham Rd) for 3.5 mi.
- Turn LEFT onto US 33 (Staples Mill Rd) SB
- Continue along US 33 (Staples Mill Rd) for 2.5 mi.
- Take RIGHT exit for I-64 WB access ramp

#### DETOUR ROUTING INSTRUCTIONS (I-95 SB to I-64 WB)\*\*\*

- Take RIGHT exit 83B to Rte 73 (E Parham Rd) WB
- Continue along Rte 73 (E Parham Rd) for 3.5 mi.
- Turn LEFT onto US 33 (Staples Mill Rd) SB
- Continue along US 33 (Staples Mill Rd) for 2.5 mi.
- Take RIGHT exit for I-64 WB access ramp

\*\*\* DETOURS OCCUR SIMULTANEOUSLY









## **I-64 / I-95 EASTBOUND**

## **CHANGEABLE MESSAGE SIGNS\*\*\*\***

PCMS; I-64 EB, 1.0 mi. prior to Exit 185 Page 1: ROAD | CLOSED | AHEAD Page 2: FOLLOW | DETOUR

CMS I-64 EB MM 182.0

Page 1: ACCIDENT | ROAD CLOSED | AT EXIT 185

Page 2: USE | ALTERNATE | ROUTE

CMS I-64 EB MM 172.9

Page 1: ACCIDENT | ROAD CLOSED | AT EXIT 185

Page 2: USE | ALTERNATE | ROUTE

#### I-64 / I-95 WESTBOUND

CHANGEABLE MESSAGE SIGNS\*\*\*\*

PCMS; I-64 WB/I-95 NB, 1.0 mi. prior to Exit 79

Page 1: I-64 W | CLOSED | AHEAD

Page 2: FOLLOW | DETOUR

PCMS; I-64 WB/I-95 NB, 2.3 mi. prior to Exit 79

Page 1: ACCIDENT | I-64 W | CLOSED

Page 2: USE | ALT | ROUTE

PCMS; I-195 NB, at Rte 197 (Laburnum Ave) exit

Page 1: I-64 W | CLOSED | AHEAD

Page 2: USE | ALT | ROUTE

CMS I-95 SB MM 81.2

Page 1: ACCIDENT | I-64 W CLOSED | AHEAD

Page 2: USE | ALTERNATE | ROUTE

VDOT TOC – Richmond	Virginia State Police – Division 1	Henrico County Police Division
City of Richmond Department of		
Emergency Communications		









Sheet 3 of 4

## SIGNALS ALONG DETOUR ROUTES

Intersection	Operated By	Control Type*	Operation Type**
US 33 (Staples Mill Rd) @ Bethlehem Rd	VDOT	Remote	С
US 33 (Staples Mill Rd) @ Libbie Mill East Blvd	VDOT	Remote	С
US 33 (Staples Mill Rd) @ Waller Rd	VDOT	Remote	С
US 33 (Staples Mill Rd) @ Massie Rd	VDOT	Remote	С
US 33 (Staples Mill Rd) @ W Marshall St	VDOT	Remote	С
US 33 (Staples Mill Rd) @ US 250 (W Broad St)	City of Richmond		
US 250 (W Broad St) @ Westmoreland St	City of Richmond		
US 250 (W Broad St) @ Commonwealth Ave	City of Richmond		
US 250 (W Broad St) @ Rte 197 (Westwood Ave)	City of Richmond		
US 250 (W Broad St) @ Hamilton St	City of Richmond		
Rte 197 (Westwood Ave) @ Tomlynn St	VDOT	On-Site	U
Rte 197 (Westwood Ave) @ Hamilton St	Henrico County	Remote	U
Rte 73 (E Parham Rd) @ Northpark	VDOT	Remote	С
Rte 73 (E Parham Rd) @ US 1 (Brook Rd)	VDOT	Remote	С
Rte 73 (E Parham Rd) @ Villa Park Dr	Henrico County	Remote	U
Rte 73 (E Parham Rd) @ Sanctuary Dr	Henrico County	Remote	U
Rte 73 (E Parham Rd) @ Opportunity Way	Henrico County	Remote	U
Rte 73 (E Parham Rd) @ Lydell Dr	Henrico County	Remote	U
Rte 73 (E Parham Rd) @ Woodman Rd	Henrico County	Remote	U
Rte 73 (E Parham Rd) @ Ackley Ave	Henrico County	Remote	U
Rte 73 (E Parham Rd) @ US 33 (Staples Mill Rd)	VDOT	Remote	С
US 33 (Staples Mill Rd) @ Hermitage Rd	VDOT	Remote	С
US 33 (Staples Mill Rd) @ Wistar Rd	VDOT	Remote	С
US 33 (Staples Mill Rd) @ Bremner Blvd	VDOT	Remote	С
US 33 (Staples Mill Rd) @ Amtrak Station	VDOT	Remote	С
US 33 (Staples Mill Rd) @ Crockett St	VDOT	Remote	С
US 33 (Staples Mill Rd) @ Glenside Dr	VDOT	Remote	С
US 33 (Staples Mill Rd) @ Townhouse Rd	VDOT	Remote	С
US 33 (Staples Mill Rd) @ Dumbarton Rd	VDOT	Remote	С
US 33 (Staples Mill Rd) @ Dickens Rd	VDOT	Remote	С

<sup>\*</sup> Control Type: Remote or On-Site










<sup>\*\*</sup> C = Coordinated; U = Uncoordinated; TBC = Time-Base Coordinated









### **I-64 EASTBOUND**

## Deat 45

TRAFFIC CONTROL POSTS

Post 1E – Close ramp indicated on map Post 2E – Close ramp indicated on map

Post 3E – Facilitate left-turn traffic from US 250 (W Broad St) EB onto US 33 (Staples Mill Rd) NB

### **DETOUR ROUTING INSTRUCTIONS**

- Take Exit 183 to US 250 (W Broad St) EB
- Continue along US 250 (W Broad St) for 2.2 mi.
- Turn LEFT onto US 33 (Staples Mill Rd) NB, if permitted. Note that <u>left-turn traffic prohibited from</u> 7AM – 6PM (Monday – Friday)
- Continue along US 33 (Staples Mill Rd) for 3.8 mi.
- Turn RIGHT onto Rte 73 (E Parham Rd) EB
- Continue along Rte 73 (E Parham Rd) for 3.6 mi.
- Take RIGHT exit for I-95 SB access ramp

### **CHANGEABLE MESSAGE SIGNS\*\*\*\***

CMS I-64 EB MM 182.0

Page 1: ROAD | CLOSED | AHEAD Page 2: FOLLOW | DETOUR

PCMS; I-64 EB, 0.5 mi. prior to Exit 180 Page 1: ACCIDENT | ROAD | CLOSED

Page 2: USE | ALT | ROUTE

CMS I-64 EB MM 172.9

Page 1: ACCIDENT | ROAD CLOSED | AT EXIT 185

Page 2: USE | ALTERNATE | ROUTE

### **I-64 WESTBOUND**

TRAFFIC CONTROL POSTS

Post 1W - Close ramp indicated on map

Post 2W – Close ramp indicated on map

Post 3W - Close ramp indicated on map

Post 4W – Close ramp indicated on map (2 personnel)

#### DETOUR ROUTING INSTRUCTIONS

- Follow signs to I-95 North
- Take I-95 North at Exit 79
- Continue along I-95 NB for 4.4 mi.
- Take RIGHT exit 83B onto Rte 73 (E Parham Rd) WB
- Continue along Rte 73 (E Parham Rd) for 6.1 mi.
- Take RIGHT exit for I-64 WB access ramp

### **CHANGEABLE MESSAGE SIGNS\*\*\*\***

PCMS; I-64 WB/I-95 NB, 1.0 mi. prior to Exit 79

Page 1: I-64 W | CLOSED | AHEAD

Page 2: FOLLOW | DETOUR

PCMS; I-64 WB/I-95 NB, 2.3 mi. prior to Exit 79

Page 1: ACCIDENT | I-64 W | CLOSED

Page 2: USE | ALT | ROUTE

PCMS; I-195 NB, at Rte 197 (Laburnum Ave) exit

Page 1: I-64 W | CLOSED | AHEAD

Page 2: USE | ALT | ROUTE

CMS I-95 SB MM 81.2

Page 1: ACCIDENT | I-64 W CLOSED | AHEAD

Page 2: USE | ALTERNATE | ROUTE

VDOT TOC – Richmond	Virginia State Police – Division 1	Henrico County Police Division
City of Richmond Department of		
Emergency Communications		









Sheet 2 of 3

## SIGNALS ALONG DETOUR ROUTES

Intersection	Operated By	Control Type*	Operation Type**
US 250 (W Broad St) @ Forest Ave	VDOT	Remote	С
US 250 (W Broad St) @ Dickens Rd	VDOT	Remote	С
US 250 (W Broad St) @ Marriott	VDOT	Remote	С
US 250 (W Broad St) @ Horsepen Rd	VDOT	Remote	С
US 250 (W Broad St) @ Libbie Ave	VDOT	Remote	С
US 250 (W Broad St) @ Libbie Place	VDOT	Remote	С
US 250 (W Broad St) @ Willow Lawn Dr	VDOT	Remote	С
US 250 (W Broad St) @ US 33 (Staples Mill Rd)	VDOT	Remote	С
US 33 (Staples Mill Rd) @ W Marshall St	VDOT	Remote	С
US 33 (Staples Mill Rd) @ Massie Rd	VDOT	Remote	С
US 33 (Staples Mill Rd) @ Waller Rd	VDOT	Remote	С
US 33 (Staples Mill Rd) @ Libbie Mill East Blvd	VDOT	Remote	С
US 33 (Staples Mill Rd) @ Bethlehem Rd	VDOT	Remote	С
US 33 (Staples Mill Rd) @ Dickens Rd	VDOT	Remote	С
US 33 (Staples Mill Rd) @ Dumbarton Rd	VDOT	Remote	С
US 33 (Staples Mill Rd) @ Townhouse Rd	VDOT	Remote	С
US 33 (Staples Mill Rd) @ Glenside Dr	VDOT	Remote	С
US 33 (Staples Mill Rd) @ Crockett St	VDOT	Remote	С
US 33 (Staples Mill Rd) @ Brenmner Blvd	VDOT	Remote	С
US 33 (Staples Mill Rd) @ Wistar Rd	VDOT	Remote	С
US 33 (Staples Mill Rd) @ Hermitage Rd	VDOT	Remote	С
US 33 (Staples Mill Rd) @ Rte 73 (N Parham Rd)	VDOT	Remote	С
Rte 73 (N Parham Rd) @ Northpark	VDOT	Remote	С
Rte 73 (N Parham Rd) @ US 1 (Brook Rd)	VDOT	Remote	С
Rte 73 (N Parham Rd) @ Villa Park Dr	Henrico County	Remote	U
Rte 73 (N Parham Rd) @ Sanctuary Dr	Henrico County	Remote	U
Rte 73 (E Parham Rd) @ Opportunity Way	Henrico County	Remote	U
Rte 73 (E Parham Rd) @ Lydell Dr	Henrico County	Remote	U
Rte 73 (E Parham Rd) @ Woodman Rd	Henrico County	Remote	U
Rte 73 (E Parham Rd) @ Ackley Ave	Henrico County	Remote	U
Rte 73 (E Parham Rd) @ Prince Henry Dr	Henrico County	Remote	U
Rte 73 (E Parham Rd) @ Hungary Spring Rd	Henrico County	Remote	U
Rte 73 (E Parham Rd) @ Shrader Rd	Henrico County	Remote	U
Rte 73 (E Parham Rd) @ US 250 (W Broad St)	VDOT	Remote	С
Rte 73 (E Parham Rd) @ Skipwith Dr	Henrico County	Remote	U
Rte 73 (E Parham Rd) @ Mayland Dr	Henrico County	Remote	U

<sup>\*</sup> Control Type: Remote or On-Site

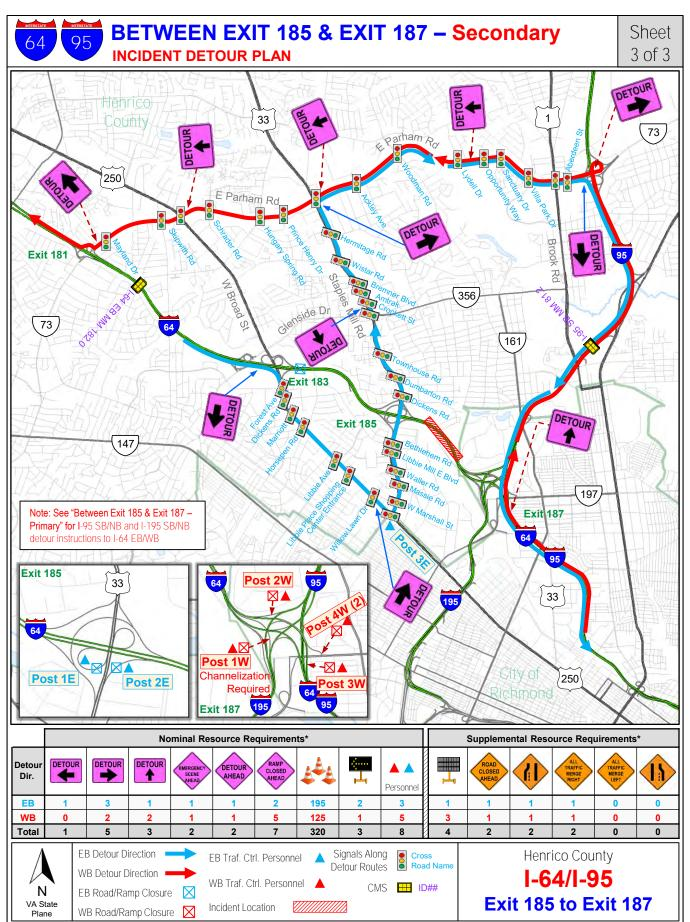








<sup>\*\*</sup> C = Coordinated; U = Uncoordinated; TBC = Time-Base Coordinated









### **I-64 / I-95 EASTBOUND**

## TRAFFIC CONTROL POSTS

Post 1E – Facilitate left-turn traffic from I-64 EB/I-95 SB off - ramp onto Rte 161 (North Blvd) NB

Post 2E – Close ramp indicated on map

Post 3E - Close ramp indicated on map

### **I-64 / I-95 WESTBOUND**

### TRAFFIC CONTROL POSTS

Post 1W – Close ramp indicated on map

Post 2W – Close ramp indicated on map

Post 3W – Facilitate left-turn traffic from US 360 (Mechanicsville Tpke) NB onto Rte 197 (W Laburnum Ave) WB

Post 4W – Facilitate left-turn traffic from Rte 197 (W Laburnum Ave) WB onto US 1/US 301 (Chamberlayne Ave) SB

Post 5W – Facilitate left-turn traffic from Rte 197 (W Laburnum Ave) WB onto the I-195 SB access ramp

#### **DETOUR ROUTING INSTRUCTIONS**

- Take Exit 78 on I-64 E/I-95 S for Rte 161 (North Blvd) then turn left onto Rte 161 NB
- Continue along North Blvd onto Hermitage Rd (Rte 161) for 0.5 mi.
- Turn RIGHT onto Rte 197 (W Laburnum Ave) EB
- Continue along W Laburnum Ave for 4.0 mi.
- Turn RIGHT onto US 360 (Mechanicsville Tpke) WB
- Continue along Mechanicsville Tpke for 1.7 mi.
- Take RIGHT exit for I-64 EB access ramp

#### DETOUR ROUTING INSTRUCTIONS (I-64 WB to I-64 WB)\*\*\*

- Take Exit 192 then turn RIGHT onto US 360 (Mechanicsville Tpke) EB
- Continue along Mechanicsville Tpke for 1.7 mi.
- Turn LEFT onto Rte 197 (W Laburnum Ave) WB
- Continue along W Laburnum Ave for 4.0 mi.
- Take RIGHT exit for I-64 WB access ramp

### DETOUR ROUTING INSTRUCTIONS (I-64 WB to I-95 NB)\*\*\*

- Take Exit 192 then turn RIGHT onto US 360 (Mechanicsville Tpke) EB
- Continue along Mechanicsville Tpke for 1.7 mi.
- Turn LEFT onto Rte 197 (W Laburnum Ave) WB
- Continue along W Laburnum Ave for 3.0 mi.
- Turn RIGHT onto Chamberlayne Ave NB
- Continue on Chamberlayne Ave for 2.2 mi.
- Take LEFT exit for I-95 NB access ramp

## DETOUR ROUTING INSTRUCTIONS (I-64 WB to I-95 SB)\*\*\*

- Take Exit 192 then turn RIGHT onto US 360 (Mechanicsville Tpke) EB
- Continue along Mechanicsville Tpke for 1.7 mi.
- Turn LEFT onto Rte 197 (W Laburnum Ave) WB
- Continue along W Laburnum Ave for 3.0 mi.
- Turn LEFT on US 1/US 301 (Chamberlayne Ave) SB
- Continue on Chamberlayne Ave for 2.8 mi.
- Take RIGHT exit for I-64 EB/I-95 SB access ramp

#### DETOUR ROUTING INSTRUCTIONS (I-64 WB to I-195 SB)\*\*\*

- Take Exit 192 then turn RIGHT onto US 360 (Mechanicsville Tpke) EB
- Continue along Mechanicsville Tpke for 1.7 mi.
- Turn LEFT onto Rte 197 (W Laburnum Ave) WB
- Continue along W Laburnum Ave for 4.8 mi.
- Take LEFT exit for I-195 SB access ramp

\*\*\* DETOURS OCCUR SIMULTANEOUSLY









Sheet 2 of 5

### **I-64 / I-95 EASTBOUND**

**CHANGEABLE MESSAGE SIGNS\*\*\*\*** CMS; I-95 SB, 1.0 mi. prior to Exit 78 Page 1: ROAD | CLOSED | AHEAD Page 2: FOLLOW | DETOUR

CMS I-95 SB MM 81.2

Page 1: ACCIDENT | I-95 S CLOSED | AT EXIT 78

Page 2: USE | ALTERNATE | ROUTE

PCMS; I-64 EB at Exit 186

Page 1: I-95 S | CLOSED | AHEAD Page 2: FOLLOW | DETOUR

CMS I-64 EB MM 182.0

Page 1: ACCIDENT | I-95 S CLOSED | AT EXIT 78

Page 2: USE | ALTERNATE | ROUTE

PCMS; I-195 NB, at Rte 197 (Laburnum Ave) exit

Page 1: I-95 S | CLOSED | AHEAD Page 2: FOLLOW | DETOUR

#### I-64 / I-95 WESTBOUND

CHANGEABLE MESSAGE SIGNS\*\*\*\* PCMS; I-64 WB, 1.0 mi. prior to Exit 192 Page 1: ROAD | CLOSED | AHEAD Page 2: FOLLOW | DETOUR

CMS; I-64 WB at MM 194.3

Page 1: ACCIDENT | ROAD CLOSED | AT EXIT 192

Page 2: DETOUR | AHEAD

PCMS; I-95 NB, 1.0 mi. prior to Exit 75 Page 1: I-64 E | CLOSED | AHEAD Page 2: FOLLOW | DETOUR

PCMS; I-64 WB, 1.0 mi. prior to Exit 197 Page 1: ACCIDENT | ROAD | CLOSED

Page 2: USE | ALT | ROUTE CMS; I-64 WB at MM 207.0

Page 1: ACCIDENT | ROAD CLOSED | AT EXIT 192

Page 2: USE | ALTERNATE | ROUTE PCMS-WB; W Laburnum WB, 1000 ft. prior to

Chamberlayne Ave

Page 1: TO I-95N | RT AT | SIGNAL Page 2: TO I-95S | LFT AT | SIGNAL

### COORDINATING AGENCIES

VDOT TOC – Richmond	Virginia State Police – Division 1	Henrico County Police Division
City of Richmond Department of		
Emergency Communications		

## SIGNALS ALONG DETOUR ROUTES

Intersection	Operated By	Control Type*	Operation Type**
Rte 161 (N Boulevard) @ I-64/I-95 Ramps	City of Richmond		
Rte 161 (N Boulevard) @ Westwood Ave	City of Richmond		
Rte 197 (W Laburnum Ave) @ Hermitage Rd	City of Richmond		
Rte 197 (W Laburnum Ave) @ Brook Rd	City of Richmond		
Rte 197 (W Laburnum Ave) @ US 1 / US 301 (Chamberlayne Ave)	City of Richmond		
Rte 197 (W Laburnum Ave) @ North Ave	City of Richmond		
Rte 197 (W Laburnum Ave) @ Pilots Ln	Henrico County	Remote	U
Rte 197 (W Laburnum Ave) @ Rte 627 (Richmond-Henrico Tpke)	Henrico County	Remote	U
Rte 197 (W Laburnum Ave) @ Carolina Ave	Henrico County	Remote	U
Rte 197 (W Laburnum Ave) @ Austin Ave	Henrico County	Remote	U
US 360 (Mechanicsville Tpke) @ Rte 197 (W Laburnum Ave)	VDOT	Remote	С
US 360 (Mechanicsville Tpke) @ Byron St	VDOT	Remote	С
US 360 (Mechanicsville Tpke) @ Dill Rd	VDOT	Remote	С
US 360 (Mechanicsville Tpke) @ Harvie Rd	VDOT	Remote	С

<sup>\*</sup> Control Type: Remote or On-Site


<sup>\*\*</sup> C = Coordinated; U = Uncoordinated; TBC = Time-Base Coordinated











## SIGNALS ALONG DETOUR ROUTES (CONT.)

Intersection	Operated By	Control Type*	Operation Type**
US 360 (Mechanicsville Tpke) @ Watts Ln	VDOT	Remote	С
US 360 (Mechanicsville Tpke) @ Crump St	VDOT	Remote	С
US 360 (Mechanicsville Tpke) @ Magnolia St	VDOT	Remote	С
Rte 161 (N Boulevard) @ I-64/I-95 Ramps	City of Richmond		
Rte 161 (N Boulevard) @ Westwood Ave	City of Richmond		
Rte 197 (W Laburnum Ave) @ Saunders Ave SB	City of Richmond		
Rte 197 (W Laburnum Ave) @ Saunders Ave NB	City of Richmond		
Rte 197 (W Laburnum Ave) @ Hermitage Rd	City of Richmond		
Rte 197 (W Laburnum Ave) @ Brook Rd	City of Richmond		
Rte 197 (W Laburnum Ave) @ US 1 / US 301 (Chamberlayne Ave)	City of Richmond		
Rte 197 (W Laburnum Ave) @ North Ave	City of Richmond		
Rte 197 (W Laburnum Ave) @ Pilots Ln	Henrico County	Remote	U
Rte 197 (W Laburnum Ave) @ Rte 627 (Richmond-Henrico Tpke)	Henrico County	Remote	U
Rte 197 (W Laburnum Ave) @ Carolina Ave	Henrico County	Remote	U
Rte 197 (W Laburnum Ave) @ Austin Ave	Henrico County	Remote	U
US 360 (Mechanicsville Tpke) @ Rte 197 (W Laburnum Ave)	VDOT	Remote	С
US 360 (Mechanicsville Tpke) @ Byron St	VDOT	Remote	С
US 360 (Mechanicsville Tpke) @ Dill Rd	VDOT	Remote	С
US 360 (Mechanicsville Tpke) @ Harvie Rd	VDOT	Remote	С
US 360 (Mechanicsville Tpke) @ Watts Ln	VDOT	Remote	С
US 360 (Mechanicsville Tpke) @ Crump St	VDOT	Remote	С
US 360 (Mechanicsville Tpke) @ Magnolia St	VDOT	Remote	С
US 1/US 301 @ Mitchell St	City of Richmond		
US 1/US 301 @ School St	City of Richmond		
US 1/US 301 @ Overbrook Rd	City of Richmond		
US 1/US 301 @ N Lombardy St	City of Richmond		
US 1/US 301 @ W Brookland Park Blvd	City of Richmond		
US 1/US 301 (Chamberlayne Ave) @ Westwood Ave	City of Richmond		
US 1/US 301 (Chamberlayne Ave) @ North Ave	City of Richmond		
US 1/US 301 (Chamberlayne Ave) @ Westbrook Ave	City of Richmond		
US 1/US 301 (Chamberlayne Ave) @ Azalea Ave	City of Richmond		
US 1/US 301 (Chamberlayne Ave) @ Wilmer Ave	VDOT	On-Site	U
US 1/US 301 (Chamberlayne Ave) @ I-95 off-ramp	VDOT	On-Site	U

<sup>\*</sup> Control Type: Remote or On-Site







<sup>\*\*</sup> C = Coordinated; U = Uncoordinated; TBC = Time-Base Coordinated



**Exit 190 to Exit 192** 





Incident Location

VA State

Plane

WB Road/Ramp Closure

**BETWEEN EXIT 190 & EXIT 192** Sheet 5 of 5 **INCIDENT DETOUR PLAN** Detour from I-64 WB to I-95 SB Detour from I-64 WB to I-95 NB Detour from I-64 WB to I-195 SB 161 County Vestbrook Ave **Exit 187** Exist. Sign to **Exit 186** Exist. Sign to W Laburnum Ave Post 4W Exit 79 DETOUR Post 1E Exit 78 Henrico County & City of Richmond EB Detour Direction Signals Along EB Traf. Ctrl. Personnel **Detour Routes** WB Detour Direction I-64/I-95 WB Traf. Ctrl. Personnel CMS **Ⅲ** ID## Ν EB Road/Ramp Closure **Exit 190 to Exit 192** VA State Incident Location Plane WB Road/Ramp Closure







## **I-64 EASTBOUND**

## TRAFFIC CONTROL POSTS

Post 1E – Close ramp indicated on map

Post 2E - Close ramp indicated on map

Post 3E – Facilitate left-turn traffic from Rte 33 (Nine Mile Rd) WB onto the I-64 EB access ramp

## **I-64 WESTBOUND**

TRAFFIC CONTROL POSTS

Post 1W - Close ramp indicated on map

Post 2W – Close ramp indicated on map

Post 3W – Facilitate left-turn traffic from Rte 33 (Nine Mile Rd) EB onto Rte 197 (N Laburnum Ave) NB

Post 4W – Facilitate left-turn traffic from Rte 197 (N Laburnum Ave) NB onto US 360 (Mechanicsville Tpke) SB

## DETOUR ROUTING INSTRUCTIONS

- Take Exit 192 to US 360 (Mechanicsville Tpke) NB
- Continue along US 360 (Mechanicsville Tpke) for 1.7 mi.
- Turn RIGHT onto Rte 197 (N Laburnum Ave) SB
- Continue along Rte 197 (N Laburnum Ave) for 2.9 mi.
- Turn RIGHT onto Rte 33 (Nine Mile Rd) WB
- Continue along Rte 33 (Nine Mile Rd) for 1.5 mi.
- Turn LEFT onto the I-64 EB access ramp

#### **DETOUR ROUTING INSTRUCTIONS**

- Take Exit 193B towards Rte 33 (Nine Mile Rd)
- Turn RIGHT onto Rte 33 (Nine Mile Rd) EB
- Continue along Rte 33 (Nine Mile Rd) for 1.2 mi.
- Turn LEFT onto Rte 197 (N Laburnum Ave) NB
- Continue along Rte 197 (N Laburnum Ave) for 2.9 mi.
- Turn LEFT onto US 360 (Mechanicsville Tpke) SB
  Continue along US 360 (Mechanicsville Tpke) for 1.6
- mi.
- Take RIGHT exit for I-64 WB access ramp

#### CHANGEABLE MESSAGE SIGNS\*\*\*\*

PCMS; I-64 EB, 0.75 mi. prior to Exit 192 Page 1: ROAD | CLOSED | AHEAD Page 2: FOLLOW | DETOUR

PCMS; I-64 EB, at Exit 76B

Page 1: ACCIDENT | I-64 E | CLOSED

Page 2: DETOUR | AHEAD

### CHANGEABLE MESSAGE SIGNS\*\*\*\*

CMS I-64 WB MM 194.3

Page 1: ROAD | CLOSED | AHEAD

Page 2: FOLLOW | DETOUR

PCMS; I-64 WB, 1.0 mi. prior to Exit 196
Page 1: ACCIDENT | ROAD | CLOSED

Page 2: USE | ALT | ROUTE

VDOT TOC – Richmond	Virginia State Police – Division 1	Henrico County Police Division
City of Richmond Department of		
Emergency Communications		









## SIGNALS ALONG DETOUR ROUTES

Intersection	Operated By	Control Type*	Operation Type**
US 360 (Mechanicsville Tpke) @ Magnolia St	VDOT	Remote	С
US 360 (Mechanicsville Tpke) @ Bloom Lan/Crump St	VDOT	Remote	С
US 360 (Mechanicsville Tpke) @ Watts Ln	VDOT	Remote	С
US 360 (Mechanicsville Tpke) @ Harvie Rd	VDOT	Remote	С
US 360 (Mechanicsville Tpke) @ Dill Rd	VDOT	Remote	С
US 360 (Mechanicsville Tpke) @ Byron St	VDOT	Remote	С
US 360 (Mechanicsville Tpke) @ Rte 197 (N Laburnum Ave)	VDOT	Remote	С
Rte 197 (N Laburnum Ave) @ Harvie Rd	Henrico County	Remote	U
Rte 197 (N Laburnum Ave) @ Creighton Rd	Henrico County	Remote	U
Rte 33 (Nine Mile Rd) @ Rte 197 (N Laburnum Ave)	VDOT	Remote	С
Rte 33 (Nine Mile Rd) @ Meadow Spring Rd	VDOT	Remote	С
Rte 33 (Nine Mile Rd) @ Masonic Ln	VDOT	Remote	С
Rte 33 (Nine Mile Rd) @ Dabbs House Rd / Taylor Rd	VDOT	Remote	С
Rte 33 (Nine Mile Rd) @ Gordon Ln	VDOT	Remote	С

<sup>\*</sup> Control Type: Remote or On-Site










<sup>\*\*</sup> C = Coordinated; U = Uncoordinated; TBC = Time-Base Coordinated

Sheet 3 of 3









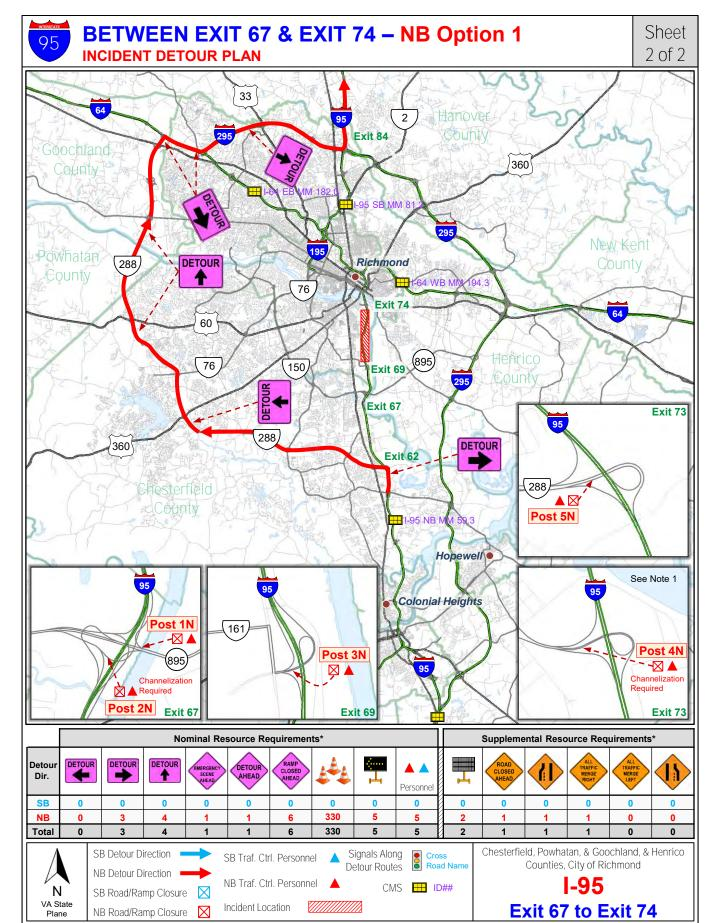
I-95 SOUTHBOUND	I-95 NORTHBOUND
TRAFFIC CONTROL POSTS	TRAFFIC CONTROL POSTS
NONE	Posts 1N-5N – Close ramp indicated on map
DETOUR ROUTING INSTRUCTIONS NONE	<ul> <li>DETOUR ROUTING INSTRUCTIONS</li> <li>Take Exit 62 to Rte 288 (World War II Veterans Memorial Hwy)</li> <li>Continue along Rte 288 (World War II Veterans Memorial Hwy) for 32.1 mi.</li> <li>Keep RIGHT to merge onto I-64 EB</li> <li>Continue along I-64 EB for 2.4 mi.</li> <li>Take Exit 177 to merge onto I-295 SB</li> <li>Continue along I-295 SB for 9.8 mi.</li> <li>Take Exit 43B to I-95 NB</li> </ul>
CHANGEABLE MESSAGE SIGNS**** NONE	CHANGEABLE MESSAGE SIGNS****  PCMS I-95 NB 1.0 mi. prior to Exit 62 Page 1: ROAD   CLOSED   AHEAD Page 2: FOLLOW   DETOUR  CMS I-95 NB MM 59.3 Page 1: ACCIDENT   ROAD CLOSED   AT EXIT 62 Page 2: DETOUR   AHEAD  PCMS; I-95 NB, 1.0 mi. prior to Exit 54 Page 1: ACCIDENT   ROAD   CLOSED Page 2: DETOUR   AHEAD  CMS I-95 NB MM 46.1, CMS I-95 NB MM 41.9 Page 1: ACCIDENT   I-95 N CLOSED   AT EXIT 62 Page 2: USE   ALTERNATE   ROUTE

VDOT TOC – Richmond	Powhatan County ECC	City of Richmond Department of
		Emergency Communications
Virginia State Police – Division 1	Goochland County Sheriff's Dispatch	
Chesterfield County ECC	Henrico County Police Division	
















I-95 SOUTHBOUND	I-95 NORTHBOUND
1-33 CCC TTIDOCKD	1-30 NORTHBOOKB
TRAFFIC CONTROL POSTS	TRAFFIC CONTROL POSTS
NONE	Posts 1N-4N – Close ramp indicated on map
DETOUR ROUTING INSTRUCTIONS NONE	<ul> <li>DETOUR ROUTING INSTRUCTIONS</li> <li>Take Exit 67A to merge onto Rte 150 (Chippenham Pkwy) WB</li> <li>Continue along Rte 150 (Chippenham) Pkwy for 10.0 mi.</li> <li>Take RIGHT exit at Rte 76 (Powhite Pkwy)</li> <li>Continue along Rte76 (Powhite Pkwy) for 2.6 mi.</li> <li>Follow signs for I-95 North</li> </ul>
CHANGEABLE MESSAGE SIGNS**** NONE	CHANGEABLE MESSAGE SIGNS****  PCMS I-95 NB 1.0 mi. prior to Exit 67  Page 1: ROAD   CLOSED   AHEAD  Page 2: FOLLOW   DETOUR  CMS I-95 NB MM 66.1  Page 1: DETOUR   USE   EXIT 67 B  CMS I-95 NB MM 59.3  Page 1: ACCIDENT   ROAD CLOSED   AT EXIT 67  Page 2: USE   ALTERNATE   ROUTE  CMS I-95 NB MM 46.1, I-95 NB MM 41.9  Page 1: ACCIDENT   I-95 N CLOSED   AT EXIT 67  Page 2: USE   ALTERNATE   ROUTE

VDOT TOC – Richmond	Virginia State Police – Division 1	Henrico County Police Division
Chesterfield County ECC	City of Richmond Department of	
	Emergency Communications	















I-95 SOUTHBOUND	I-95 NORTHBOUND
TRAFFIC CONTROL POSTS	TRAFFIC CONTROL POSTS
NONE	Post 1N – Close ramp indicated on map
	Post 2N – Close ramp indicated on map
DETOUR ROUTING INSTRUCTIONS	DETOUR ROUTING INSTRUCTIONS
NONE	Take Exit 67A to merge onto Rte 895 (Pocahontas
None	Pkwy)
	Continue along Rte 895 (Pocahontas Pkwy) for 8.0
	mi.
	Keep LEFT to merge onto I-295 NB
	<ul> <li>Continue along I-295 NB for 18.0 mi.</li> <li>Take LEFT exit 43A to merge onto I-95 NB</li> </ul>
	Take LEFT exit 43A to merge onto 1-93 ND
CHANGEABLE MESSAGE SIGNS****	CHANGEABLE MESSAGE SIGNS****
NONE	PCMS I-95 NB 1.0 mi. prior to Exit 67
	Page 1: ROAD   CLOSED   AHEAD
	Page 2: FOLLOW   DETOUR
	CMS I-95 NB MM 66.1
	Page 1: DETOUR   USE   EXIT 67 A CMS I-95 NB MM 59.3
	Page 1: ACCIDENT   ROAD CLOSED   AT EXIT 67
	Page 2: USE   ALTERNATE   ROUTE
	CMS I-95 NB MM 46.1, I-95 NB MM 41.9
	Page 1: ACCIDENT   I-95 N CLOSED   AT EXIT 67
	Page 2: USE   ALTERNATE   ROUTE

VDOT TOC – Richmond	Virginia State Police – Division 1	Henrico County Police Division
Chesterfield County ECC	City of Richmond Department of	
	Emergency Communications	









Signals Along

**Detour Routes** 

CMS

Cross

**Ⅲ** ID##

(2) Refer to the Instruction Sheet for deployment of PCMS.

SB Detour Direction

NB Detour Direction

SB Road/Ramp Closure

NB Road/Ramp Closure

Ν

VA State


Plane





**I-95** 

Exit 67 to Exit 74



SB Traf. Ctrl. Personnel

NB Traf. Ctrl. Personnel

Incident Location

I-95 SOUTHBOUND	I-95 NORTHBOUND	
TRAFFIC CONTROL POSTS  NONE	TRAFFIC CONTROL POSTS  Post 1N – Close ramp indicated on map Post 2N – Close ramp indicated on map	
DETOUR ROUTING INSTRUCTIONS  NONE	<ul> <li>DETOUR ROUTING INSTRUCTIONS</li> <li>Take Exit 67A to merge onto Rte 895 (Pocahontas Pkwy)</li> <li>Continue along Rte 895 (Pocahontas Pkwy) for 8.0 mi.</li> <li>Keep LEFT to merge onto I-295 NB</li> <li>Continue along I-295 NB for 4.5 mi.</li> <li>Take RIGHT exit to I-64 WB</li> <li>Continue along I-64 WB for 10.0 mi.</li> <li>Follow signs to I-95 NB</li> </ul>	
CHANGEABLE MESSAGE SIGNS**** NONE	CHANGEABLE MESSAGE SIGNS****  PCMS I-95 NB 1.0 mi. prior to Exit 67  Page 1: ROAD   CLOSED   AHEAD  Page 2: FOLLOW   DETOUR  CMS I-95 NB MM 66.1  Page 1: DETOUR   USE   EXIT 67 A  CMS I-95 NB MM 59.3  Page 1: ACCIDENT   ROAD CLOSED   AT EXIT 67  Page 2: USE   ALTERNATE   ROUTE  CMS I-95 NB MM 46.1, I-95 NB MM 41.9  Page 1: ACCIDENT   I-95 N CLOSED   AT EXIT 67  Page 2: USE   ALTERNATE   ROUTE	

VDOT TOC – Richmond	Virginia State Police – Division 1	Henrico County Police Division
City of Richmond Department of		
Emergency Communications		

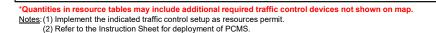






CMS

**Ⅲ** ID##



NB Traf. Ctrl. Personnel

Incident Location

NB Detour Direction

SB Road/Ramp Closure

NB Road/Ramp Closure

Ν

VA State

Plane



**I-95** 

Exit 67 to Exit 74





# **I-95 SOUTHBOUND I-95 NORTHBOUND** TRAFFIC CONTROL POSTS TRAFFIC CONTROL POSTS Posts 1S-4S - Close ramp indicated on map NONE DETOUR ROUTING INSTRUCTIONS (From Exit 74A) DETOUR ROUTING INSTRUCTIONS Take Exit 74A to Rte 195 (Downtown Expy) WB NONE • Continue along Rte 195 (Downtown Expy) for 3.0 mi. • Take LEFT exit for Rte 146 • Follow signs to Rte 76 (Powhite Pkwy) SB • Continue along Rte 76 (Powhite Pkwy) SB for 3.4 mi. • Take LEFT exit for Rte 150 (Chippenham Pkwy) SB Continue along Rte 150 (Chippenham Pkwy) for 9.1 • Follow signs for I-95 SB **DETOUR ROUTING INSTRUCTIONS (From Exit 79)** Take Exit 79 to 195 SB Continue along I-195 SB which becomes Rte 76 (Powhite Pkwy) SB for 6.0 mi. • Take LEFT exit for Rte 150 (Chippenham Pkwy) SB • Continue along Rte 150 (Chippenham Pkwy) for 9.1 Follow signs for I-95 SB CHANGEABLE MESSAGE SIGNS\*\*\*\* CHANGEABLE MESSAGE SIGNS\*\*\*\* PCMS; I-95 SB, 1.3 mi. prior to Exit 74A NONE Page 1: ROAD | CLOSED | AHEAD Page 2: FOLLOW | DETOUR PCMS; I-95 SB, 0.7 mi. prior to Exit 76B Page 1: ACCIDENT | ROAD | CLOSED Page 2: DETOUR | AHEAD PCMS; I-95 SB / I-64 EB, 0.2 mi prior to Exit 78 Page 1: I-95 S | CLOSED | AT EX 74

#### **COORDINATING AGENCIES**

Page 2: USE | ALTERNATE | ROUTE

Page 2: USE | ALT | ROUTE

EB MM 182.0

CMS I-64 WB MM 194.3, CMS I-95 SB MM 81.2, CMS I-64


Page 1: ACCIDENT | I-95 S CLOSED | AT EXIT 74

VDOT TOC – Richmond	Virginia State Police – Division 1	Chesterfield County ECC
City of Richmond Department of		
Emergency Communications		















I-95 SOUTHBOUND	I-95 NORTHBOUND
TRAFFIC CONTROL POSTS	TRAFFIC CONTROL POSTS
Post 1S – Close ramp indicated on map Post 2S – Close ramp indicated on map Post 3S – Close ramp indicated on map Post 4S – Close ramp indicated on map Post 5S – Close ramp indicated on map Post 6S – Close ramp indicated on map	NONE
DETOUR ROUTING INSTRUCTIONS	DETOUR ROUTING INSTRUCTIONS
<ul> <li>Take Exit 75 to I-64 EB</li> <li>Continue along I-64 EB for 9.5 mi.</li> <li>Take Exit 200 to I-295 SB</li> <li>Continue along I-295 SB for 4.3 mi.</li> <li>Take Exit 25 to Rte 895 (Pocahontas Pkwy) WB</li> <li>Continue along Rte 895 (Pocahontas Pkwy) for 7.1 mi.</li> <li>Take RIGHT exit for the I-95 SB access ramp</li> </ul>	NONE
CHANGEABLE MESSAGE SIGNS****	CHANGEABLE MESSAGE SIGNS****
PCMS; I-95 SB, 1.2 mi. prior to Exit 75 Page 1: I-95 S   CLOSED   AHEAD Page 2: FOLLOW   DETOUR PCMS; I-95 SB / I-64 EB, 0.2 mi prior to Exit 78 Page 1: I-95 S   CLOSED   AT EX 75 Page 2: DETOUR   AHEAD	NONE
CMS I-64 WB MM 194.3, CMS I-95 SB MM 81.2, CMS I-64	
EB MM 182.0  Page 1: ACCIDENT   I-95 S CLOSED   AT EXIT 75  Page 2: USE   ALTERNATE   ROUTE  PCMS; I-64 WB, 2.0 mi prior to Exit 200  Page 1: EXIT 190   TO I-95S   CLOSED  Page 2: ALT RTE   USE   I-295 S  PCMS; I-64 WB, 12.0 mi prior to Exit 200  Page 1: ACCIDENT   I-95 S   CLOSED	
Page 2: ALT DTE LUSE LL 205 S	

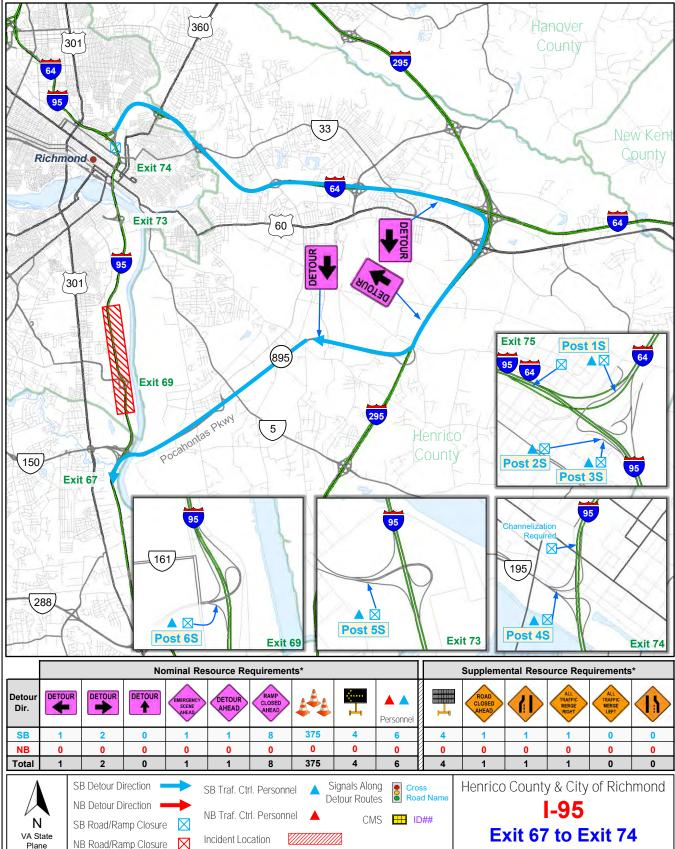
VDOT TOC – Richmond	City of Richmond Department of	
	Emergency Communications	
Virginia State Police – Division 1		
Henrico County Police Division		







Sheet 2 of 2









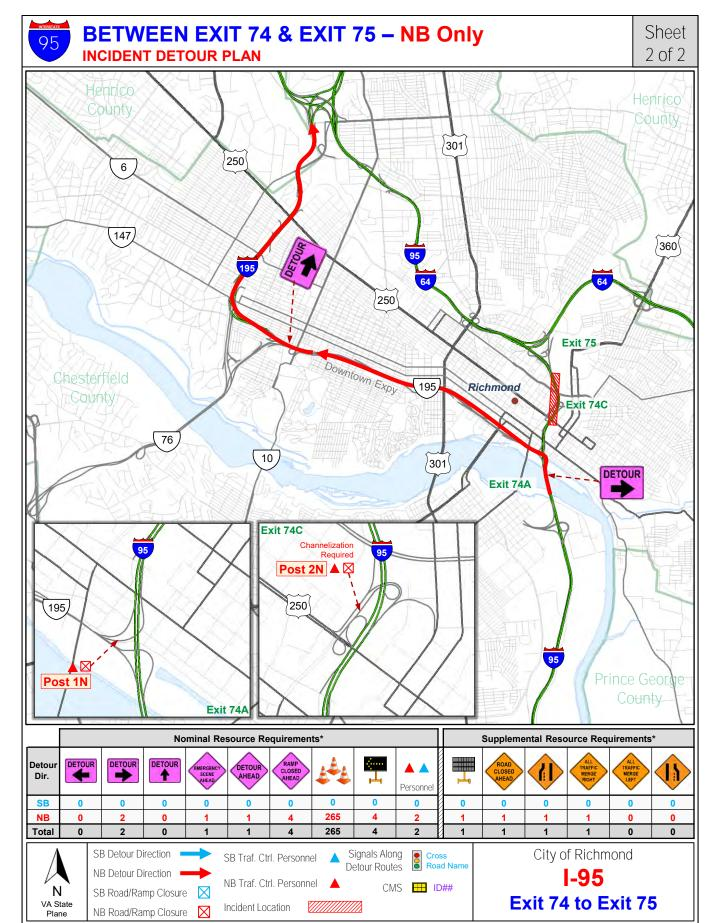
I-95 SOUTHBOUND	I-95 NORTHBOUND	
TRAFFIC CONTROL POSTS	TRAFFIC CONTROL POSTS	
NONE	Post 1N – Close ramp indicated on map Post 2N – Close ramp indicated on map	
DETOUR ROUTING INSTRUCTIONS NONE	<ul> <li>DETOUR ROUTING INSTRUCTIONS</li> <li>Take Exit 74A for Rte 195 (Downtown Expy) WB</li> <li>Continue along Rte 195 (Downtown Expy) for 3.0 mi.</li> <li>Follow signs to I-195 NB</li> <li>Continue along I-195 NB for 3.1 mi.</li> <li>Take RIGHT exit and follow signs for I-95 to Washington</li> </ul>	
CHANGEABLE MESSAGE SIGNS**** NONE	CHANGEABLE MESSAGE SIGNS****  PCMS; I-95 NB, 0.5 mi. prior to Exit 74A  Page 1: ROAD   CLOSED   AHEAD  Page 2: FOLLOW   DETOUR  PCMS; I-95 NB, 2.2 mi. prior to Exit 74A  Page 1: ACCIDENT   ROAD   CLOSED  Page 2: DETOUR   AHEAD  CMS I-95 NB MM 66.1, I-95 NB MM 59.3  Page 1: ACCIDENT   ROAD CLOSED   AT EXIT 74A  Page 2: USE   ALTERNATE   ROUTE  CMS CI-95 NB MM 46.1, I-95 NB MM 49.1  Page 1: ACCIDENT   I-95 N CLOSED   AT EXIT 74A  Page 2: USE   ALTERNATE   ROUTE	

VDOT TOC – Richmond	Virginia State Police – Division 1	City of Richmond Department of Emergency Communications















INGIDENT BETOOKT LAK	1012
I-95 SOUTHBOUND	I-95 NORTHBOUND
TRAFFIC CONTROL POSTS	TRAFFIC CONTROL POSTS
Post 1S – Close ramp indicated on map Post 2S – Close ramp indicated on map Post 3S – Close ramp indicated on map Post 4S – Close ramp indicated on map	NONE
DETOUR ROUTING INSTRUCTIONS	DETOUR ROUTING INSTRUCTIONS
<ul> <li>Take Exit 75 to I-64 WB</li> <li>Continue along I-64 WB for 9.5 mi.</li> <li>Take Exit 200 to I-295 SB</li> <li>Continue along I-295 SB for 28.9 mi.</li> <li>Keep STRAIGHT to merge onto I-95 SB</li> </ul>	NONE
CHANGEABLE MESSAGE SIGNS****	CHANGEABLE MESSAGE SIGNS****
PCMS; I-95 SB, 1.2 mi. prior to Exit 75 Page 1: I-95 S   CLOSED   AT EX 75 Page 2: ALT RTE   I-64E TO   I-295 S PCMS; I-95 SB / I-64 EB, 0.2 mi prior to Exit 78 Page 1: I-95 S   CLOSED   AT EX 75 Page 2: ALT RTE   I-64E TO   I-295 S CMS I-64 WB MM 194.3, CMS I-95 SB MM 81.2, CMS I-64	NONE
EB MM 182.0	
Page 1: ACCIDENT   I-95 S CLOSED   AT EXIT 75 Page 2: USE   ALTERNATE   ROUTE PCMS; I-64 WB, 2.0 mi prior to Exit 200 Page 1: EXIT 190   TO I-95S   CLOSED Page 2: ALT RTE   USE   I-295 S CMS; I-64 WB MM 207 Page 1: ACCIDENT   I-95 S   CLOSED	
Page 2: ALT RTE   USE   I-295 S	


VDOT TOC – Richmond	Henrico County Police Division	City of Hopewell Communications
		Center
Virginia State Police – Division 1	Prince George County ECC	
Chesterfield County ECC	City of Richmond Department of	
	Emergency Communications	







Sheet 2 of 2









## I-95 SOUTHBOUND **I-95 NORTHBOUND** TRAFFIC CONTROL POSTS TRAFFIC CONTROL POSTS NONE Post 1S – Close ramp indicated on map Post 2S - Close ramp indicated on map Post 3S - Close ramp indicated on map Post 4S - Close ramp indicated on map **DETOUR ROUTING INSTRUCTIONS DETOUR ROUTING INSTRUCTIONS** Take Exit 75 to I-64 EB NONE Continue along I-64 EB for 9.5 mi. Take Exit 200 to I-295 SB • Continue along I-295 SB for 4.3 mi. • Take Exit 25 to Rte 895 (Pocahontas Pkwy) WB • Continue along Rte 895 (Pocahontas Pkwy) for 7.1 Take RIGHT exit for the I-95 SB access ramp **CHANGEABLE MESSAGE SIGNS\*\*\*\*** CHANGEABLE MESSAGE SIGNS\*\*\*\* PCMS; I-95 SB, 1.2 mi. prior to Exit 75 NONE Page 1: I-95 S | CLOSED | AT EX 75 Page 2: ALT RTE | I-64E TO | I-295 S PCMS; I-95 SB / I-64 EB, 0.2 mi prior to Exit 78 Page 1: I-95 S | CLOSED | AT EX 75 Page 2: ALT RTE | I-64E TO | I-295 S CMS I-64 WB MM 194.3, CMS I-95 SB MM 81.2, CMS I-64 EB MM 182.0 Page 1: ACCIDENT | I-95 S CLOSED | AT EXIT 75 Page 2: USE | ALTERNATE | ROUTE PCMS; I-64 WB, 2.0 mi prior to Exit 200 Page 1: EXIT 190 | TO I-95S | CLOSED Page 2: ALT RTE | USE | I-295 S PCMS; I-64 WB, 12.0 mi prior to Exit 200 Page 1: ACCIDENT | I-95 S | CLOSED Page 2: ALT RTE | USE | I-295 S


VDOT TOC – Richmond	Virginia State Police – Division 1	Henrico County Police Division
City of Richmond Department of		
Emergency Communications		







Sheet 2 of 2










I-95 SOUTHBOUND	I-95 NORTHBOUND
TRAFFIC CONTROL POSTS	TRAFFIC CONTROL POSTS
NONE	Post 1N – Close ramp indicated on map Post 2N – Close ramp indicated on map Post 3N – Close ramp indicated on map Post 4N – Close ramp indicated on map Post 5N – Close ramp indicated on map
DETOUR ROUTING INSTRUCTIONS NONE	<ul> <li>DETOUR ROUTING INSTRUCTIONS</li> <li>Take Exit 75 to I-64 EB</li> <li>Continue along I-64 EB for 9.3 mi.</li> <li>Take Exit 200 to I-295 NB</li> <li>Continue along I-295 NB for 14.5 mi.</li> <li>Take Exit 43 to I-95 NB</li> </ul>
CHANGEABLE MESSAGE SIGNS**** NONE	CHANGEABLE MESSAGE SIGNS****  PCMS; I-95 NB, 0.5 mi. prior to Exit 74A  Page 1: ROAD   CLOSED   AHEAD  Page 2: FOLLOW   DETOUR  PCMS; Rte 195 EB at S 10 <sup>th</sup> St  Page 1: I-95 N  CLOSED   AHEAD  Page 2: FOLLOW   DETOUR  PCMS; I-95 NB, 2.2 mi. prior to Exit 74A  Page 1: ACCIDENT   ROAD   CLOSED  Page 2: DETOUR   AHEAD  CMS I-95 NB MM 66.1, I-95 NB MM 59.3  Page 1: ACCIDENT   ROAD CLOSED   AT EXIT 75  Page 2: USE   ALTERNATE   ROUTE  CMS I-95 NB MM 46.1, I-95 NB MM 49.1  Page 1: ACCIDENT   I-95 N CLOSED   AT EXIT 75  Page 2: USE   ALTERNATE   ROUTE  CMS; I-64 WB MM 207  Page 1: ACCIDENT   I-64 W CLOSED   AT EXIT 190  Page 2: ALT RTE   USE   I-295 S

VDOT TOC – Richmond	Virginia State Police – Division 1	Henrico County Police Division
City of Richmond Department of	Hanover County Communications	
Emergency Communications	Center	















INCIDENT DETOUR PLAN	1 01 2
I-95 SOUTHBOUND	I-95 NORTHBOUND
TRAFFIC CONTROL POSTS	TRAFFIC CONTROL POSTS
Post 1S – Close ramp indicated on map Post 2S – Close ramp indicated on map Post 3S – Close ramp indicated on map Post 4S – Close ramp indicated on map Post 5S – Close ramp indicated on map Post 6S – Close ramp indicated on map	NONE
<ul> <li>DETOUR ROUTING INSTRUCTIONS</li> <li>Take Exit 79 to 195 SB</li> <li>Continue along I-195 SB for 4.3 mi.</li> <li>Take Exit for Rte 195 (Downtown Expy) EB</li> <li>Continue along Rte 195 (Downtown Expy) for 3.9 mi.</li> <li>Keep RIGHT to merge onto I-95 SB</li> </ul>	DETOUR ROUTING INSTRUCTIONS NONE
CHANGEABLE MESSAGE SIGNS****  PCMS; I-95 SB / I-64 EB, 1.0 mi prior to Exit 79  Page 1: ROAD   CLOSED   AHEAD  Page 2: DETOUR   USE   I-195 S  CMS I-95 SB MM 81.2, CMS I-64 EB MM 182.0  Page 1: ACCIDENT   I-95 S CLOSED   AT EXIT 79  Page 2: DETOUR   USE   I-195 S  CMS I-95 SB 88.4  Page 1: ACCIDENT   95 S CLOSED   AT EXIT 79  Page 2: USE   ALTERNATE   ROUTE	CHANGEABLE MESSAGE SIGNS**** NONE

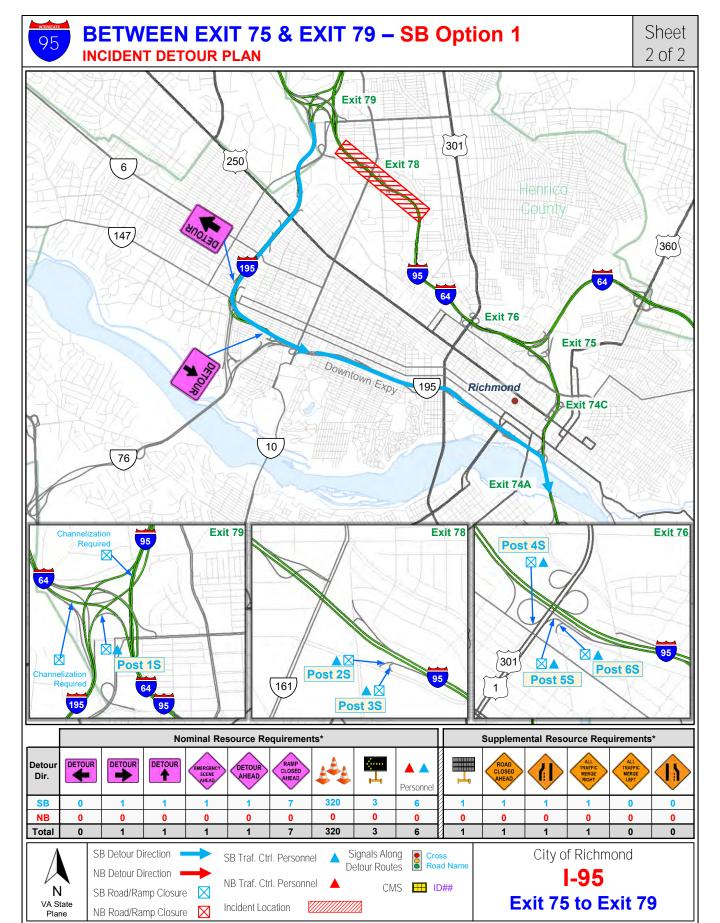
# **COORDINATING AGENCIES**

VI	DOT TOC – Richmond	Virginia State Police – Division 1	City of Richmond Department of Emergency Communications















I-95 SOUTHBOUND	I-95 NORTHBOUND
TRAFFIC CONTROL POSTS	TRAFFIC CONTROL POSTS
Post 1S – Close ramp indicated on map Post 2S – Close ramp indicated on map Post 3S – Close ramp indicated on map Post 4S – Close ramp indicated on map Post 5S – Close ramp indicated on map Post 6S – Close ramp indicated on map	NONE
<ul> <li>DETOUR ROUTING INSTRUCTIONS</li> <li>Take Exit 79 to 195 SB</li> <li>Continue along I-195 SB which becomes Rte 76 (Powhite Pkwy) SB for 6.0 mi.</li> <li>Take LEFT exit for Rte 150 (Chippenham Pkwy)</li> <li>Continue along Rte 150 (Chippenham Pkwy) SB for 9.1 mi.</li> <li>Follow signs for I-95 SB</li> </ul>	DETOUR ROUTING INSTRUCTIONS
CHANGEABLE MESSAGE SIGNS****	CHANGEABLE MESSAGE SIGNS****
PCMS; I-95 SB / I-64 EB, 1.0 mi prior to Exit 79 Page 1: ROAD   CLOSED   AHEAD Page 2: DETOUR   USE   I-195 S  CMS I-95 SB MM 81.2, CMS I-64 EB MM 182.0 Page 1: ACCIDENT   I-95 S CLOSED   AT EXIT 79 Page 2: DETOUR   USE   I-195 S  CMS I-95 SB 88.4 Page 1: ACCIDENT   95 S CLOSED   AT EXIT 79 Page 2: USE   ALTERNATE   ROUTE	NONE

# **COORDINATING AGENCIES**

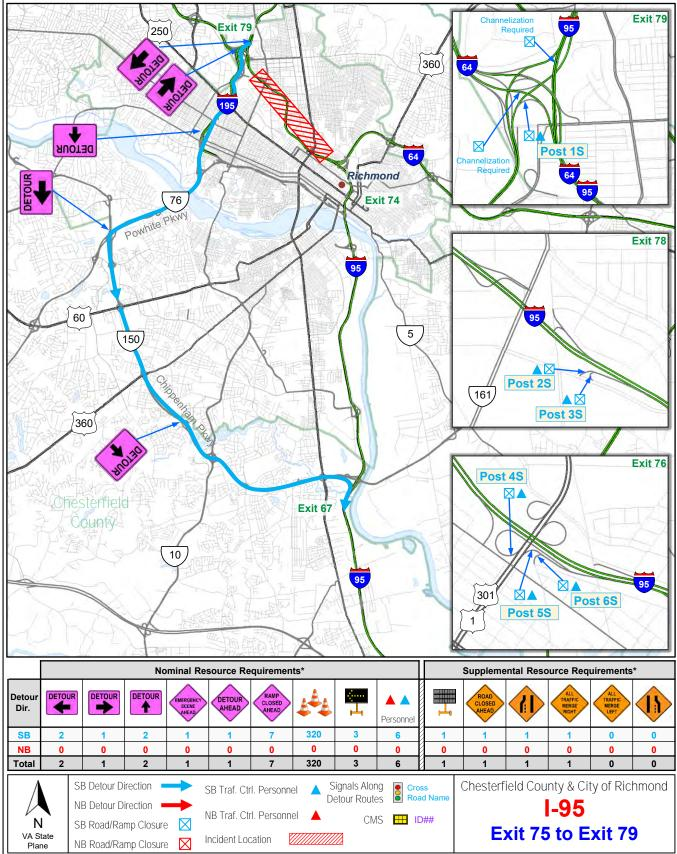
VDOT TOC – Richmond	Virginia State Police – Division 1	Chesterfield County ECC
City of Richmond Department of		
Emergency Communications		







Sheet 2 of 2









# **I-95 SOUTHBOUND**

TRAFFIC CONTROL POSTS

Posts 1S-3S – Close ramp indicated on map

# DETOUR ROUTING INSTRUCTIONS (I-95 SB to I-95 SB/I-64 EB) \*\*\*

- Take Exit 92 to US 301 (Chamberlayne Rd) SB
- Continue along US 301 (US 1/US 301) for 4.6 mi.
- Take RIGHT exit for the I-95 SB/I-64 EB access ramp

#### DETOUR ROUTING INSTRUCTIONS (I-95 SB to I-64 WB)\*\*\*

- Take Exit 92 to US 301 (Chamberlayne Rd) SB
- Continue along US 301 (US 1/US 301) for 2.3 mi.
- Turn RIGHT onto W Laburnum Ave.
- Continue on W Laburnum Ave for 1.1 mi.
- Take RIGHT exit for the I-64 WB access ramp

#### \*\*\*DETOURS OCCUR SIMULTANEOUSLY

# **CHANGEABLE MESSAGE SIGNS\*\*\*\***

PCMS; I-95 SB,1.0 mi. prior to Exit 82 Page 1: ROAD | CLOSED | AHEAD Page 2: FOLLOW | DETOUR

PCMS; I-95 SB, 0.5 mi. prior to Exit 83

Page 1: ACCIDENT | ROAD | CLOSED

Page 2: USE | ALT | ROUTE

CMS I-95 SB MM 88.4

Page 1: ACCIDENT | ROAD CLOSED | AT EXIT 82

Page 2: USE | ALTERNATE | ROUTE

CMS I-95 SB MM 94.4

Page 1: ACCIDENT | ROAD CLOSED | AT EXIT 82

Page 2: USE | ALTERNATE | ROUTE

CMS I-64 EB MM 182.0

Page 1: ACCIDENT | I-95 N CLOSED | AT EXIT 79

Page 2: DETOUR | USE | I-195 S PCMS I-64 EB 2.0 mi. prior to Exit 186 Page 1: TO I-95N | USE | EXIT 186 Page 2: FOLLOW | DETOUR

**I-95 NORTHBOUND** 

# TRAFFIC CONTROL POSTS

Posts 1N-4N – Close ramp indicated on map

Post 5N - Facilitate left-turn traffic from I-64 EB off-ramp onto Rte 197 (Laburnum Ave) EB

Post 6N – Facilitate left-turn traffic from Rte 197 (Laburnum Ave) EB onto US 1/US 301 (Chamberlayne Ave) NB

# DETOUR ROUTING INSTRUCTIONS (I-95 NB/I-64 WB to I-95 NB)\*\*\*

- Take Exit 76A to Chamberlayne Pkwy
- Continue along Chamberlayne Pkwy for 0.3 mi.
- Take ramp onto US 1/US 301 NB
- Continue along US 1/US 301 for 4.1 mi.
- Take LEFT exit for I-95 NB access ramp

# DETOUR ROUTING INSTRUCTIONS (I-64 EB to I-95 NB)\*\*\*

- Take Exit 186 to Rte 197 (Laburnum Ave)
- Turn LEFT onto W Laburnum Ave
- Continue along Laburnum Ave for 1.5 mi.
- Turn LEFT onto US 301 (Chamberlayne Ave) NB
- Continue along Chamberlayne Ave for 2.1 mi.
- Take LEFT exit for the I-95 NB access ramp

#### \*\*\*DETOURS OCCUR SIMULTANEOUSLY

# CHANGEABLE MESSAGE SIGNS\*\*\*\*

PCMS; I-95 NB,1.0 mi. prior to Exit 76 Page 1: ROAD | CLOSED | AT EX 79

Page 2: TO I-95N | USE | EXIT 76A

CMS I-95 NB MM 46.1; CMS I-95 NB MM 41.9

Page 1: ACCIDENT | ROAD CLOSED | AT EXIT 79

Page 2: USE | ALTERNATE | ROUTE PCMS; I-64 WB,0.4 mi. prior to Exit 161 Page 1: I-95 N | CLOSED | AT EX 79

Page 2: DETOUR | USE | EXIT 76A

CMS I-64 WB MM 194.3

Page 1: ACCIDENT I-95N | ROAD CLOSED | AT EXIT 79

Page 2: USE | ALTERNATE | ROUTE

PCMS; I-64 EB, at Exit 186

Page 1: ACCIDENT | I-95 N | CLOSED

Page 2: USE | ALT | ROUTE

CMS I-64 EB MM 172.9

Page 1: ACCIDENT I-95N | RAMP CLOSED | AT EXIT

Page 2: USE | ALTERNATE | ROUTE

PCMS I-195 NB 700 ft prior to Rte 6 (Patterson Ave) Exit

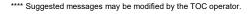
Page 1: ACCIDENT | I-95 N | CLOSED

Page 2: DETOUR | USE | RTE 197









# **COORDINATING AGENCIES**

VDOT TOC – Richmond	Virginia State Police – Division 1	Henrico County Police Division
City of Richmond Department of		
Emergency Communication		

Intersection	Operated By	Control Type*	Operation Type**
US 1 (Chamberlayne Ave) @ W Baker St	City of Richmond		
US 1 (Chamberlayne Ave) @ School St	City of Richmond		
US 1 (Chamberlayne Ave) @ Overbrook Rd	City of Richmond		
US 1 (Chamberlayne Ave) @ N Lombardy St	City of Richmond		
US 1 (Chamberlayne Ave) @ W Brookland Park Blvd	City of Richmond		
US 1 (Chamberlayne Ave) @ Westwood Ave	City of Richmond		
US 1 (Chamberlayne Ave) @ Rte 197 (W Laburnum Ave)	City of Richmond		
US 1 (Chamberlayne Ave) @ Claremont Ave	City of Richmond		
US 1 (Chamberlayne Ave) @ Westbrook Ave	City of Richmond		
US 1 (Chamberlayne Ave) @ Azalea Ave	VDOT	Remote	С
US 1 (Chamberlayne Ave) @ Wilmer Ave	Henrico County	Remote	U

<sup>\*</sup> Control Type: Remote or On-Site










<sup>\*\*</sup> C = Coordinated; U = Uncoordinated; TBC = Time-Base Coordinated

Sheet 3 of 4









**Ⅲ** ID##



Exit 79 to Exit 80





Incident Location

Ν

VA State

Plane

SB Road/Ramp Closure

NB Road/Ramp Closure

# I-95 SOUTHBOUND TRAFFIC CONTROL POSTS Posts 1S-2S – Close ramp indicated on map DETOUR ROUTING INSTRUCTIONS (I-95 SB to I-95 SB/I-64 EB) \*\*\* • Take Exit 92 to US 301 (Chamberlayne Rd) SB Continue along US 301 (US 1/US 301) for 4.6 mi. • Take RIGHT exit for the I-95 SB/I-64 EB access ramp DETOUR ROUTING INSTRUCTIONS (I-95 SB to I-64 WB)\*\*\* • Take Exit 92 to US 301 (Chamberlayne Rd) SB Continue along US 301 (US 1/US 301) for 2.3 mi. Turn RIGHT onto W Laburnum Ave. • Continue on W Laburnum Ave for 1.1 mi. • Take RIGHT exit for the I-64 WB access ramp

# \*\*\*DETOURS OCCUR SIMULTANEOUSLY

# CHANGEABLE MESSAGE SIGNS\*\*\*\*

PCMS; I-95 SB,1.0 mi. prior to Exit 82 Page 1: ROAD | CLOSED | AHEAD Page 2: FOLLOW | DETOUR

PCMS; I-95 SB, 0.5 mi. prior to Exit 83 Page 1: ACCIDENT | ROAD | CLOSED

Page 2: USE | ALT | ROUTE

CMS I-95 SB MM 88.4

Page 1: ACCIDENT | ROAD CLOSED | AT EXIT 82

Page 2: USE | ALTERNATE | ROUTE

CMS I-95 SB MM 94.4

Page 1: ACCIDENT | ROAD CLOSED | AT EXIT 82

Page 2: USE | ALTERNATE | ROUTE

# **I-95 NORTHBOUND**

TRAFFIC CONTROL POSTS

Posts 1N-4N - Close ramp indicated on map

Post 5N - Facilitate left-turn traffic from I-64 EB off-ramp onto Rte 197 (Laburnum Ave) EB

Post 6N – Facilitate left-turn traffic from Rte 197 (Laburnum Ave) EB onto US 1/US 301 (Chamberlayne Ave)

# DETOUR ROUTING INSTRUCTIONS (I-95 NB/I-64 WB to I-95 NB) \*\*\*

- Take Exit 76A to Chamberlayne Pkwy
- Continue along Chamberlayne Pkwy for 0.3 mi.
- Take ramp onto US 1/US 301 NB
- Continue along US 1/US 301 for 4.1 mi.
- Take LEFT exit for I-95 NB access ramp

# DETOUR ROUTING INSTRUCTIONS (I-64 EB to I-95 NB)\*\*\*

- Take Exit 186 to Rte 197 (Laburnum Ave)
- Turn LEFT onto W Laburnum Ave
- Continue along Laburnum Ave for 1.5 mi.
- Turn LEFT onto US 301 (Chamberlayne Ave) NB
- Continue along Chamberlayne Ave for 2.1 mi.
- Take LEFT exit for the I-95 NB access ramp

# \*\*\*DETOURS OCCUR SIMULTANEOUSLY

# CHANGEABLE MESSAGE SIGNS\*\*\*\*

PCMS; I-95 NB,1.0 mi. prior to Exit 79

Page 1: ROAD | CLOSED | AHEAD

Page 2: ALL TRAF | MUST | EXIT

PCMS; I-95 NB, 1.0 mi. prior to Exit 76

Page 1: ROAD | CLOSED | AT EX 79

Page 2: TO I-95N | USE | EXIT 76A

CMS I-95 NB MM 46.1: CMS I-95 NB MM 41.9

Page 1: ACCIDENT | ROAD CLOSED | AT EXIT 79

Page 2: USE | ALTERNATE | ROUTE

PCMS; I-64 WB, 0.4 mi. prior to Exit 161

Page 1: I-95 N | CLOSED | AT EX 79

Page 2: DETOUR | USE | EXIT 76A

CMS I-64 WB MM 194.3

Page 1: ACCIDENT I-95N | ROAD CLOSED | AT EXIT 79

Page 2: USE | ALTERNATE | ROUTE

PCMS; I-64 EB, at Exit 186

Page 1: ACCIDENT | I-95 N | CLOSED

Page 2: USE | ALT | ROUTE

CMS I-64 EB MM 172.9

Page 1: ACCIDENT I-95N | RAMP CLOSED | AT EXIT 187

Page 2: USE | ALTERNATE | ROUTE

PCMS; I-195 NB at Rte 197 (Laburnum Ave) Exit


Page 1: ACCIDENT | I-95 N | CLOSED

Page 2: DETOUR | AHEAD









# **COORDINATING AGENCIES**

VDOT TOC – Richmond	Virginia State Police – Division 1	Henrico County Police Division
City of Richmond Department of		
Emergency Communication		

Intersection	Operated By	Control Type*	Operation Type**
US 1 (Chamberlayne Ave) @ W Baker St	City of Richmond		
US 1 (Chamberlayne Ave) @ School St	City of Richmond		
US 1 (Chamberlayne Ave) @ Overbrook Rd	City of Richmond		
US 1 (Chamberlayne Ave) @ N Lombardy St	City of Richmond		
US 1 (Chamberlayne Ave) @ W Brookland Park Blvd	City of Richmond		
US 1 (Chamberlayne Ave) @ Westwood Ave	City of Richmond		
US 1 (Chamberlayne Ave) @ Rte 197 (W Laburnum Ave)	City of Richmond		
US 1 (Chamberlayne Ave) @ Claremont Ave	City of Richmond		
US 1 (Chamberlayne Ave) @ Westbrook Ave	City of Richmond		
US 1 (Chamberlayne Ave) @ Azalea Ave	VDOT	Remote	С
US 1 (Chamberlayne Ave) @ Wilmer Ave	Henrico County	Remote	U

<sup>\*</sup> Control Type: Remote or On-Site










<sup>\*\*</sup> C = Coordinated; U = Uncoordinated; TBC = Time-Base Coordinated











Exit 80 to Exit 81





Incident Location

VA State

Plane

NB Road/Ramp Closure

# **I-295 SOUTHBOUND**

# TRAFFIC CONTROL POSTS

Posts 1S-8S – Close ramp indicated on map

# **DETOUR ROUTING INSTRUCTIONS**

- Take Exit 28B towards Richmond
- Take RIGHT exit for I-64 WB
- Continue along I-64 for 9.5 mi.
- Take Exit 190 for 5<sup>th</sup> Street
- Turn LEFT onto the I-95 SB access ramp
- Continue along I-95 for 13.9 mi.
- Take Exit 61A for Rte 10 (Hundred Rd) EB
- Continue along Rte 10 (Hundred Rd) for 3.7 mi.
- Take RIGHT exit for I-295 SB access ramp

# CHANGEABLE MESSAGE SIGNS\*\*\*\*

PCMS; I-295 SB, 1.0 mi. prior to Exit 28A Page 1: ROAD | CLOSED | AHEAD Page 2: FOLLOW | DETOUR

CMS I-295 SB MM 36.1

Page 1: ACCIDENT | ROAD CLOSED | AT EXIT 28A

Page 2: DETOUR | USE I-64 WEST | TO I-95 SOUTH

CMS I-95 SB MM 88.4

Page 1: ACCIDENT I-295S | ROAD CLOSED | AT EXIT

28A

Page 2: USE | ALTERNATE | ROUTE

# **I-295 NORTHBOUND**

TRAFFIC CONTROL POSTS

Posts 1N & 2N - Close ramp indicated on map

# **DETOUR ROUTING INSTRUCTIONS**

- Take Exit 15B onto Rte 10 (Hundred Rd) WB
- Continue along Rte10 (Hundred Rd) for 3.8 mi.
- Turn RIGHT onto I-95 NB access ramp
- Continue along I-95 for 13.7 mi.
- Take Exit 75 for I-64 EB
- Continue along I-64 for 8.9 mi.
- Take Exit 200 for I-295
- · Keep LEFT at the fork
- Take RIGHT exit onto I-295 NB access ramp

# CHANGEABLE MESSAGE SIGNS\*\*\*\*

PCMS; I-295 NB, 1.0 mi. prior to Exit 15 Page 1: ROAD | CLOSED | AHEAD

Page 2: FOLLOW | DETOUR

PCMS; I-295 NB, 5.0 mi. prior to Exit 15 Page 1: ACCIDENT | ROAD | CLOSED

Page 2: DETOUR | AHEAD

CMS I-95 NB MM 41.9

Page 1: ACCIDENT I-295N | ROAD CLOSED | AT EXIT

15

Page 2: USE | ALTERNATE | ROUTE

CMS I-95 NB MM 46.1

Page 1: ACCIDENT I-295N | ROAD CLOSED | AT EXIT

15

Page 2: USE | ALTERNATE | ROUTE

# COORDINATING AGENCIES

VDOT TOC – Richmond	Henrico County Police Division	
Virginia State Police – Division 1	Chesterfield County ECC	
City of Richmond Department of		
Emergency Communications		

Intersection	Operated By	Control Type*	Operation Type**
Rte 10 (Hundred Rd) @ Kingston Ave	VDOT	Remote	С
Rte 10 (Hundred Rd) @ Bermuda Orchard Ln	VDOT	Remote	С
Rte 10 (Hundred Rd) @ Rivers Bend Blvd	VDOT	Remote	С
Rte 10 (Hundred Rd) @ Old Stage Rd	VDOT	Remote	С

<sup>\*</sup> Control Type: Remote or On-Site

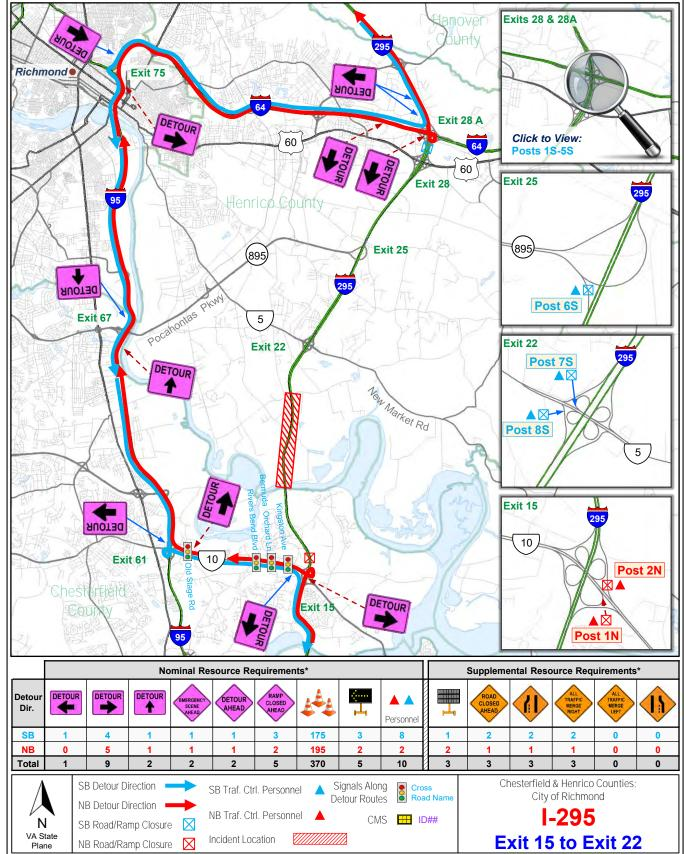






<sup>\*\*</sup> C = Coordinated; U = Uncoordinated; TBC = Time-Base Coordinated

Sheet 2 of 3











Exit 15 to Exit 22





Incident Location

Ν

VA State

Plane

SB Road/Ramp Closure

NB Road/Ramp Closure

# **I-295 SOUTHBOUND**

# TRAFFIC CONTROL POSTS

Posts 1S-6S – Close ramp indicated on map

# **DETOUR ROUTING INSTRUCTIONS**

- Take Exit 28B towards Richmond
- Take RIGHT exit for I-64 WB
- Continue along I-64 for 9.5 mi.
- Take Exit 190 for 5<sup>th</sup> Street
- Turn LEFT onto the I-95 SB access ramp
- Continue along I-95 for 13.9 mi.
- Take Exit 61A onto Rte 10 (Hundred Rd) EB
- Continue along Rte 10 (Hundred Rd) for 3.7 mi.
- Take RIGHT exit for the I-295 SB access ramp

# CHANGEABLE MESSAGE SIGNS\*\*\*\*

PCMS; I-295 SB, 1.0 mi. prior to Exit 28A Page 1: ROAD | CLOSED | AHEAD Page 2: FOLLOW | DETOUR

CMS I-295 SB MM 36.1

Page 1: ACCIDENT | ROAD CLOSED | AT EXIT 28A

Page 2: DETOUR | USE I-64 WEST | TO I-95 SOUTH

CMS I-95 SB MM 88.4

Page 1: ACCIDENT I-295S | ROAD CLOSED | AT EXIT

28A

Page 2: USE | ALTERNATE | ROUTE

# **I-295 NORTHBOUND**

TRAFFIC CONTROL POSTS

Post 1N-4N - Close ramp indicated on map

# **DETOUR ROUTING INSTRUCTIONS**

- Take Exit 15B onto Rte 10 (Hundred Rd) WB
- Continue along Rte10 (Hundred Rd) for 3.8 mi.
- Turn RIGHT onto I-95 NB access ramp
- Continue along I-95 for 13.7 mi.
- Take Exit 75 for I-64 EB
- Continue along I-64 for 8.9 mi.
- Take Exit 200 for I-295
- Keep LEFT at the fork
- Take RIGHT exit for the I-295 NB access ramp

# CHANGEABLE MESSAGE SIGNS\*\*\*\*

PCMS; I-295 NB, 1.0 mi. prior to Exit 15 Page 1: ROAD | CLOSED | AHEAD

Page 2: FOLLOW | DETOUR

PCMS; I-295 NB, 5.0 mi. prior to Exit 15 Page 1: ACCIDENT | ROAD | CLOSED

Page 2: DETOUR | AHEAD

CMS I-95 NB MM 41.9

Page 1: ACCIDENT I-295N | ROAD CLOSED | AT EXIT

15

Page 2: USE | ALTERNATE | ROUTE

CMS I-95 NB MM 46.1

Page 1: ACCIDENT I-295N | ROAD CLOSED | AT EXIT

15

Page 2: USE | ALTERNATE | ROUTE

# COORDINATING AGENCIES

VDOT TOC – Richmond	Henrico County Police Division	
Virginia State Police – Division 1	Chesterfield County ECC	
City of Richmond Department of		
Emergency Communications		

Intersection	Operated By	Control Type*	Operation Type**
Rte 10 (Hundred Rd) @ Kingston Ave	VDOT	Remote	С
Rte 10 (Hundred Rd) @ Bermuda Orchard Ln	VDOT	Remote	С
Rte 10 (Hundred Rd) @ Rivers Bend Blvd	VDOT	Remote	С
Rte 10 (Hundred Rd) @ Old Stage Rd	VDOT	Remote	С

<sup>\*</sup> Control Type: Remote or On-Site

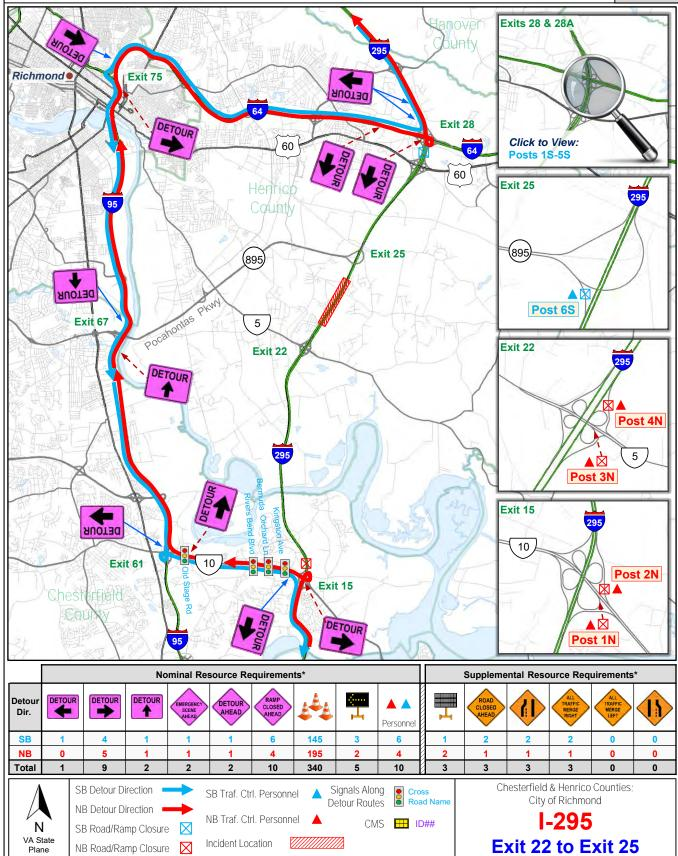






<sup>\*\*</sup> C = Coordinated; U = Uncoordinated; TBC = Time-Base Coordinated

Sheet 2 of 3











Exit 22 to Exit 25





Incident Location

VA State

Plane

NB Road/Ramp Closure

Sheet 1 of 4

# **I-295 SOUTHBOUND**

# TRAFFIC CONTROL POSTS

Post 1S-5S - Close ramp indicated on map

Post 6S – Facilitate left-turn traffic from US 60 (Hwy 60) WB onto S Laburnum Ave SB

Post 7S – Direct traffic at intersection with flashing beacons

Post 8S – Facilitate left-turn traffic from S Laburnum Ave SB onto Rte 5 (New Market Rd) EB

Post 9S - Close ramp indicated on map

# **DETOUR ROUTING INSTRUCTIONS**

- Take Exit 28B onto US 64 WB
- Continue along US 64 for 2.4 mi.
- Take Exit 197A onto Rte 156 (Airport Dr) SB
- Continue along Rte 156 (Airport Dr) for 0.4 mi.
- Turn RIGHT onto US 60 (Hwy 60) WB
- Continue along US 60 (Hwy 60) for 1.2 mi.
- Turn LEFT onto S Laburnum Ave
- Continue along S Laburnum Ave for 4.3 mi.
- Turn LEFT onto Rte 5 (New Market Rd) EB
- Continue along Rte 5 (New Market Rd) for 3.0 mi.
- Take RIGHT exit for the I-295 SB access ramp

# CHANGEABLE MESSAGE SIGNS\*\*\*\*

PCMS; I-295 SB, 1.0 mi. prior to Exit 28A Page 1: ROAD | CLOSED | AHEAD

Page 2: FOLLOW | DETOUR

CMS I-295 SB MM 36.1

Page 1: ACCIDENT | ROAD CLOSED | AT EXIT 28A

Page 2: DETOUR | USE I-64 WEST | TO I-95 SOUTH

CMS I-95 SB MM 88.4

Page 1: ACCIDENT I-295S | ROAD CLOSED | AT EXIT

28A

Page 2: USE | ALTERNATE | ROUTE

# **I-295 NORTHBOUND**

TRAFFIC CONTROL POSTS

Post 1N – Close ramp indicated on map

Post 2N - Close ramp indicated on map

Post 3N – Direct traffic at intersection with flashing beacons

Post 4N – Facilitate left-turn traffic from US 60 (Hwy 60) EB onto S Airport Dr NB

# **DETOUR ROUTING INSTRUCTIONS**

- Take Exit 22B onto Rte 5 (New Market Rd) WB
- Continue along Rte 5 (New Market Rd) for 3.5 mi.
- Turn RIGHT on S Laburnum Ave
- Continue along S Laburnum Ave for 4.3 mi.
- Turn RIGHT on US 60 (Hwy 60) EB
- Continue along US 60 (Hwy 60) for 1.2 mi.
- Take LEFT onto VA 156 (Airport Dr) NB
- Continue along VA 156 (Airport Dr) for 0.4 mi.
- Take RIGHT exit onto I-64 EB
- Continue along I-64 for 1.9 mi.
- Take Exit 200 for I-295
- Keep LEFT at fork towards Washington
- Take RIGHT exit for I-295 NB access ramp

# CHANGEABLE MESSAGE SIGNS\*\*\*\*

PCMS; I-295 NB, 1.0 mi. prior to Exit 15

Page 1: ROAD | CLOSED | AHEAD

Page 2: FOLLOW | DETOUR

PCMS; I-295 NB, 5.0 mi. prior to Exit 15 Page 1: ACCIDENT | ROAD | CLOSED

Tage 1. ACCIDENT | NOAD | CLOC

Page 2: DETOUR | AHEAD

CMS I-95 NB MM 41.9

Page 1: ACCIDENT I-295N | ROAD CLOSED | AT EXIT

15

Page 2: USE | ALTERNATE | ROUTE

CMS I-95 NB MM 46.1

Page 1: ACCIDENT I-295N | ROAD CLOSED | AT EXIT

15

Page 2: USE | ALTERNATE | ROUTE

## **COORDINATING AGENCIES**

VDOT TOC – Richmond	Henrico County Police Division	
Virginia State Police – Division 1		









Intersection	Operated By	Control Type*	Operation Type**
Strath Rd @ Rte 5 (New Market Rd)	VDOT	On-Site	U
Varina Rd @ Rte 5 (New Market Rd)	VDOT	On-Site	U
Rte 5 (New Market Rd) @ S Laburnum Ave	VDOT	On-Site	U
Darbytown Rd @ S Laburnum Ave	Henrico County	Remote	U
7 Hills Blvd @ S Laburnum Ave	Henrico County	Remote	U
Charles City Rd @ S Laburnum Ave	Henrico County	Remote	U
Eubank Rd @ S Laburnum Ave	Henrico County	Remote	U
S Laburnum Ave @ US 60 (Hwy 60)	VDOT	Remote	С
Oakleys Ln @ US 60 (Hwy 60)	VDOT	Remote	С
Lewis Rd @ US 60 (Hwy 60)	VDOT	Remote	С
S Airport Dr @ US 60 (Hwy 60)	VDOT	Remote	С
Rte 156 (S Airport Dr) @ Audubon Dr	VDOT	Remote	С

<sup>\*</sup> Control Type: Remote or On-Site



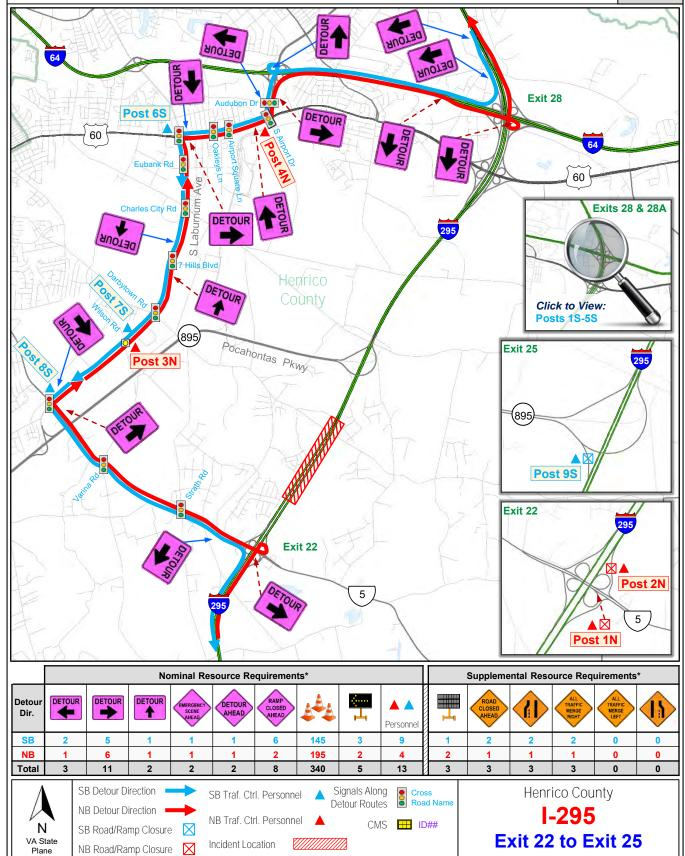






<sup>\*\*</sup> C = Coordinated; U = Uncoordinated; TBC = Time-Base Coordinated

Sheet 3 of 4











Signals Along

**Detour Routes** 

CMS

**Ⅲ** ID##



Chesterfield & Henrico Counties;

City of Richmond

**I-295** 

Exit 22 to Exit 25





SB Traf. Ctrl. Personnel

NB Traf. Ctrl. Personnel

Incident Location

SB Detour Direction

NB Detour Direction

SB Road/Ramp Closure

NB Road/Ramp Closure

Ν

VA State

Plane

# **I-295 SOUTHBOUND**

# TRAFFIC CONTROL POSTS

Posts 1S-5S – Close ramp indicated on map

# **DETOUR ROUTING INSTRUCTIONS**

- Take Exit 28B towards Richmond
- Take RIGHT exit for I-64 WB
- Continue along I-64 for 9.5 mi.
- Take Exit 190 for 5<sup>th</sup> Street
- Turn LEFT onto the I-95 SB access ramp
- Continue along I-95 for 13.9 mi.
- Take Exit 61A for Rte 10 (Hundred Rd) EB
- Continue along Rte 10 (Hundred Rd) for 3.7 mi.
- Take RIGHT exit for I-295 SB access ramp

# CHANGEABLE MESSAGE SIGNS\*\*\*\*

PCMS; I-295 SB, 1.0 mi. prior to Exit 28A Page 1: ROAD | CLOSED | AHEAD

Page 2: FOLLOW | DETOUR

CMS I-295 SB MM 36.1

Page 1: ACCIDENT | ROAD CLOSED | AT EXIT 28A

Page 2: DETOUR | USE I-64 WEST | TO I-95 SOUTH

CMS I-95 SB MM 88.4

Page 1: ACCIDENT I-295S | ROAD CLOSED | AT EXIT

28A

Page 2: USE | ALTERNATE | ROUTE

# **I-295 NORTHBOUND**

TRAFFIC CONTROL POSTS

# **DETOUR ROUTING INSTRUCTIONS**

Posts 1N-5N – Close ramp indicated on map

- Take Exit 15B onto Rte 10 (Hundred Rd) WB
- Continue along Rte 10 (Hundred Rd) for 3.8 mi.
- Turn RIGHT onto I-95 NB access ramp
- Continue along I-95 for 13.7 mi.
- Take Exit 75 for I-64 EB
- Continue along I-64 for 8.9 mi.
- Take Exit 200 for I-295
- Keep LEFT at the fork
- Take RIGHT exit onto I-295 NB access ramp

# CHANGEABLE MESSAGE SIGNS\*\*\*\*

PCMS; I-295 NB, 1.0 mi. prior to Exit 15

Page 1: ROAD | CLOSED | AHEAD

Page 2: FOLLOW | DETOUR

PCMS; I-295 NB, 5.0 mi. prior to Exit 15 Page 1: ACCIDENT | ROAD | CLOSED

Page 2: DETOUR | AHEAD

CMS I-95 NB MM 41.9

Page 1: ACCIDENT I-295N | ROAD CLOSED | AT EXIT

15

Page 2: USE | ALTERNATE | ROUTE

CMS I-95 NB MM 46.1

Page 1: ACCIDENT I-295N | ROAD CLOSED | AT EXIT

15

Page 2: USE | ALTERNATE | ROUTE

# COORDINATING AGENCIES

VDOT TOC – Richmond	Henrico County Police Division	
Virginia State Police – Division 1	Chesterfield County ECC	
City of Richmond Department of		
Emergency Communications		

Intersection	Operated By	Control Type*	Operation Type**
Rte 10 (Hundred Rd) @ Kingston Ave	VDOT	Remote	С
Rte 10 (Hundred Rd) @ Bermuda Orchard Ln	VDOT	Remote	С
Rte 10 (Hundred Rd) @ Rivers Bend Blvd	VDOT	Remote	С
Rte 10 (Hundred Rd) @ Old Stage Rd	VDOT	Remote	С

<sup>\*</sup> Control Type: Remote or On-Site

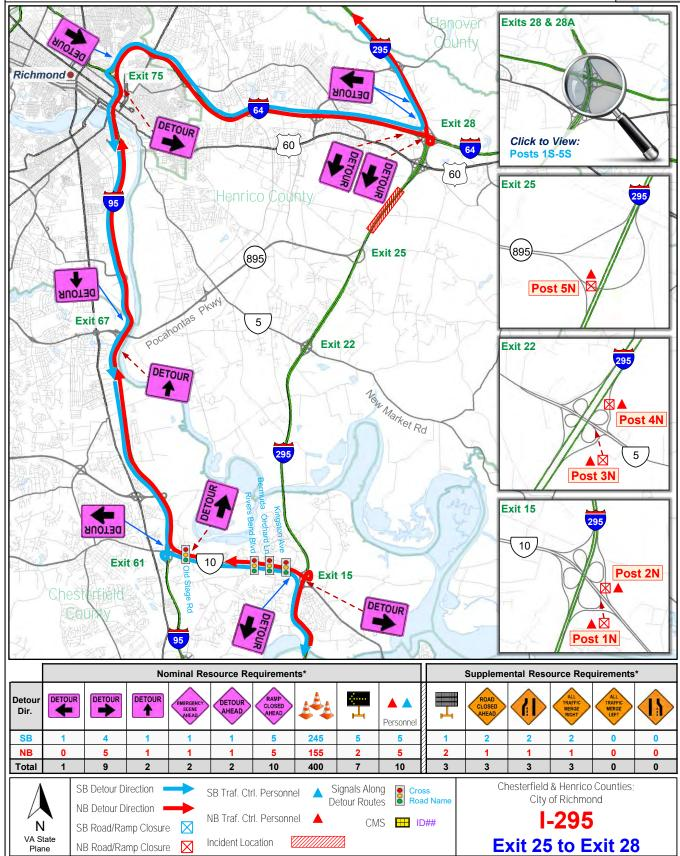






<sup>\*\*</sup> C = Coordinated; U = Uncoordinated; TBC = Time-Base Coordinated

Sheet 2 of 3











Exit 25 to Exit 28





Incident Location

SB Road/Ramp Closure

NB Road/Ramp Closure

VA State

Plane

Sheet 1 of 4

# **I-295 SOUTHBOUND**

# TRAFFIC CONTROL POSTS

Posts 1S-5S - Close ramp indicated on map

Post 6S – Facilitate left-turn traffic from US 60 (Hwy 60) WB onto S Laburnum Ave SB

Post 7S – Direct traffic at intersection with flashing beacons

Post 8S – Facilitate left-turn traffic from S Laburnum Ave SB onto Rte 5 (New Market Rd) EB

# **DETOUR ROUTING INSTRUCTIONS**

- Take Exit 28B onto US 64 WB
- Continue along US 64 for 2.4 mi.
- Take Exit 197A onto Rte 156 (Airport Dr) SB
- Continue along Rte 156 (Airport Dr) for 0.4 mi.
- Turn RIGHT onto US 60 (Hwy 60) WB
- Continue along US 60 (Hwy 60) for 1.2 mi.
- Turn LEFT onto S Laburnum Ave
- Continue along S Laburnum Ave for 4.3 mi.
- Turn LEFT onto Rte 5 (New Market Rd) EB
- Continue along Rte 5 (New Market Rd) for 3.0 mi.
- Take RIGHT exit for the I-295 SB access ramp

# **CHANGEABLE MESSAGE SIGNS\*\*\*\***

PCMS; I-295 SB, 1.0 mi. prior to Exit 28A

Page 1: ROAD | CLOSED | AHEAD

Page 2: FOLLOW | DETOUR

CMS I-295 SB MM 36.1

Page 1: ACCIDENT | ROAD CLOSED | AT EXIT 28A

Page 2: DETOUR | USE I-64 WEST | TO I-95 SOUTH

CMS I-95 SB MM 88.4

Page 1: ACCIDENT I-295S | ROAD CLOSED | AT EXIT

28A

Page 2: USE | ALTERNATE | ROUTE

# **I-295 NORTHBOUND**

TRAFFIC CONTROL POSTS

Post 1N - Close ramp indicated on map

Post 2N - Close ramp indicated on map

Post 3N - Close ramp indicated on map

Post 4N – Direct traffic at intersection with flashing beacons

Post 5N – Facilitate left-turn traffic from US 60 (Hwy 60) WB onto S Airport Dr NB

# **DETOUR ROUTING INSTRUCTIONS**

- Take Exit 22B onto Rte 5 (New Market Rd) WB
- Continue along Rte 5 (New Market Rd) for 3.5 mi.
- Turn RIGHT on S Laburnum Ave
- Continue along S Laburnum Ave for 4.3 mi.
- Turn RIGHT on US 60 (Hwy 60) EB
- Continue along US 60 (Hwy 60) for 1.2 mi.
- Take LEFT onto Airport Dr (VA 156) NB
- Continue along Airport Dr (VA 156) for 0.4 mi.
- Take RIGHT exit onto I-64 EB
- Continue along I-64 for 1.9 mi.
- Take Exit 200 for I-295
- · Keep LEFT at fork towards Washington
- Take RIGHT exit for I-295 NB access ramp

# CHANGEABLE MESSAGE SIGNS\*\*\*\*

PCMS; I-295 NB, 1.0 mi. prior to Exit 15

Page 1: ROAD | CLOSED | AHEAD

Page 2: FOLLOW | DETOUR

PCMS; I-295 NB, 5.0 mi. prior to Exit 15

Page 1: ACCIDENT | ROAD | CLOSED

Page 2: DETOUR | AHEAD

CMS I-95 NB MM 41.9

Page 1: ACCIDENT I-295N | ROAD CLOSED | AT EXIT

15

Page 2: USE | ALTERNATE | ROUTE

CMS I-95 NB MM 46.1

Page 1: ACCIDENT I-295N | ROAD CLOSED | AT EXIT

15

Page 2: USE | ALTERNATE | ROUTE

# **COORDINATING AGENCIES**

VDOT TOC – Richmond	Henrico County Police Division	
Virginia State Police – Division 1		









Sheet 2 of 4

Intersection	Operated By	Control Type*	Operation Type**
Strath Rd @ Rte 5 (New Market Rd)	VDOT	On-Site	U
Varina Rd @ Rte 5 (New Market Rd)	VDOT	On-Site	U
Rte 5 (New Market Rd) @ S Laburnum Ave	VDOT	On-Site	U
Darbytown Rd @ S Laburnum Ave	Henrico County	Remote	U
7 Hills Blvd @ S Laburnum Ave	Henrico County	Remote	U
Charles City Rd @ S Laburnum Ave	Henrico County	Remote	U
Eubank Rd @ S Laburnum Ave	Henrico County	Remote	U
S Laburnum Ave @ US 60 (Hwy 60)	VDOT	Remote	С
Oakleys Ln @ US 60 (Hwy 60)	VDOT	Remote	С
Lewis Rd @ US 60 (Hwy 60)	VDOT	Remote	С
S Airport Dr @ US 60 (Hwy 60)	VDOT	Remote	С
Rte 156 (S Airport Dr) @ Audubon Dr	VDOT	Remote	С

<sup>\*</sup> Control Type: Remote or On-Site










<sup>\*\*</sup> C = Coordinated; U = Uncoordinated; TBC = Time-Base Coordinated

Sheet 3 of 4











Exit 25 to Exit 28





Incident Location

SB Road/Ramp Closure

NB Road/Ramp Closure

Ν

VA State

Plane

# **I-295 SOUTHBOUND**

# TRAFFIC CONTROL POSTS

Posts 1S-4S – Close ramp indicated on map

# **DETOUR ROUTING INSTRUCTIONS**

- Take Exit 37B onto US 360 (Mechanicsville Turnpike) SR
- Continue along US 360 (Mechanicsville Turnpike) for 4 4 mi
- Take RIGHT exit for the I-64 EB access ramp
- Continue along I-64 for 5.4 mi.
- Take RIGHT exit onto Rte 156 (Airport Dr) NB
- Continue along Rte 156 (Airport Dr) for 2.9 mi.
- Take RIGHT exit for the I-295 SB access ramp

# CHANGEABLE MESSAGE SIGNS\*\*\*\*

PCMS; I-295 SB, 1.0 mi. prior to Exit 37 Page 1: ROAD | CLOSED | AHEAD Page 2: FOLLOW | DETOUR

PCMS; I-295 SB, 1.0 mi. prior to Exit 41 Page 1: ACCIDENT | ROAD | CLOSED

Page 2: USE | ALT | ROUTE

CMS I-95 SB MM 88.4

Page 1: ACCIDENT I-295S | ROAD CLOSED | AT EXIT

Page 2: USE | ALTERNATE | ROUTE

CMS I-95 SB MM 94.4

Page 1: ACCIDENT I-295S | ROAD CLOSED | AT EXIT

37

Page 2: USE | ALTERNATE | ROUTE PCMS; I-64 EB, 1.3 mi. prior to Exit 197

Page 1: TO | I-295 | SOUTH Page 2: USE | I-64 | EAST

# **I-295 NORTHBOUND**

# TRAFFIC CONTROL POSTS

Posts 1N & 2N – Close ramp indicated on map

# **DETOUR ROUTING INSTRUCTIONS**

- Take Exit 31 onto Rte 156 (Airport Dr) SB
- Continue along Rte 156 (Airport Dr) for 2.6 mi.
- Take RIGHT exit onto I-64 WB
- Continue along I-64 for 4.9 mi.
- Take Exit 192 onto US 360 (Mechanicsville Turnpike) access ramp
- Turn RIGHT onto US 360 (Mechanicsville Turnpike)
   NB
- Continue along US 360 (Mechanicsville Turnpike) for 4.5 mi.
- Take RIGHT exit for the I-295 NB access ramp

# CHANGEABLE MESSAGE SIGNS\*\*\*\*

PCMS; I-295 NB, 1.0 mi. prior to Exit 31 Page 1: ROAD | CLOSED | AHEAD Page 2: FOLLOW | DETOUR

PCMS; I-295 NB, 2.0 mi. prior to Exit 28 Page 1: ACCIDENT | ROAD | CLOSED

Page 2: USE | ALT | ROUTE

CMS I-95 NB MM 46.1

Page 1: ACCIDENT I-295N | ROAD CLOSED | AT EXIT

Page 2: USE | ALTERNATE | ROUTE

CMS I-95 NB MM 41.9

Page 1: ACCIDENT I-295N | ROAD CLOSED | AT EXIT

28

Page 2: USE | ALTERNATE | ROUTE

CMS I-64 WB MM 207.0

Page 1: ACCIDENT I-295N | ROAD CLOSED | AT EXIT

31

Page 2: USE | ALTERNATE | ROUTE

#### COORDINATING AGENCIES

VDOT TOC – Richmond	Henrico County Police Division	
Virginia State Police – Division 1	Hanover Co. Communications Center	
City of Richmond Department of		
Emergency Communications		









Intersection	Operated By	Control Type*	Operation Type**
Rte 156 (Airport Dr) @ E Washington St	VDOT	On-Site	U
Rte 156 (Airport Dr) @ E Nine Mile Rd	Henrico County	Remote	U
US 360 (Mechanicsville Turnpike) @ Magnolia St	VDOT	Remote	С
US 360 (Mechanicsville Turnpike) @ Crump St	VDOT	Remote	С
US 360 (Mechanicsville Turnpike) @ Watts Ln	VDOT	Remote	С
US 360 (Mechanicsville Turnpike) @ Harvie Rd	VDOT	Remote	С
US 360 (Mechanicsville Turnpike) @ Dill Rd	VDOT	Remote	С
US 360 (Mechanicsville Turnpike) @ Byron St	VDOT	Remote	С
US 360 (Mechanicsville Turnpike) @ E Laburnum Ave	VDOT	Remote	С
US 360 (Mechanicsville Turnpike) @ Neale St	VDOT	Remote	С
US 360 (Mechanicsville Turnpike) @ Elm Dr	VDOT	Remote	U

<sup>\*</sup> Control Type: Remote or On-Site



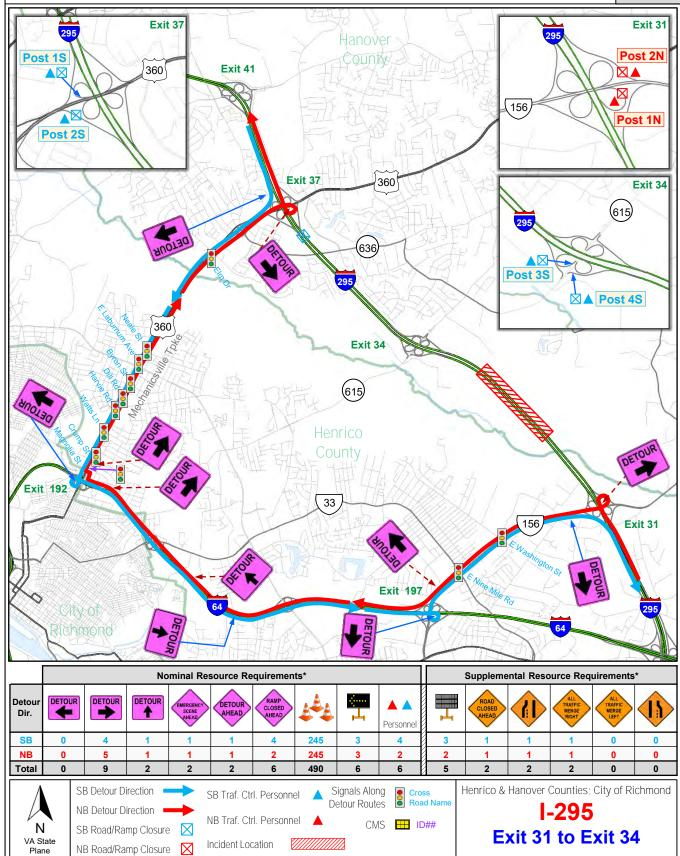






<sup>\*\*</sup> C = Coordinated; U = Uncoordinated; TBC = Time-Base Coordinated

Sheet 3 of 3









# **I-295 SOUTHBOUND**

# TRAFFIC CONTROL POSTS

Posts 1S-4S – Close ramp indicated on map

# **DETOUR ROUTING INSTRUCTIONS**

- Take Exit 37B onto US 360 (Mechanicsville Turnpike) SR
- Continue along US 360 (Mechanicsville Turnpike) for 4 4 mi
- Take RIGHT exit for the I-64 EB access ramp
- Continue along I-64 EB for 5.4 mi.
- Take RIGHT exit onto Rte 156 (Airport Dr) NB
- Continue along Rte 156 (Airport Dr) NB for 2.9 mi.
- Take RIGHT exit for the I-295 SB access ramp

# CHANGEABLE MESSAGE SIGNS\*\*\*\*

PCMS; I-295 SB, 1.0 mi. prior to Exit 37 Page 1: ROAD | CLOSED | AHEAD Page 2: FOLLOW | DETOUR

PCMS; I-295 SB, 1.0 mi. prior to Exit 41 Page 1: ACCIDENT | ROAD | CLOSED

Page 2: USE | ALT | ROUTE

CMS I-95 SB MM 88.4

Page 1: ACCIDENT I-295S | ROAD CLOSED | AT EXIT

Page 2: USE | ALTERNATE | ROUTE

CMS I-95 SB MM 94.4

Page 1: ACCIDENT I-295S | ROAD CLOSED | AT EXIT

37

Page 2: USE | ALTERNATE | ROUTE PCMS; I-64 EB, 1.3 mi. prior to Exit 197

Page 1: TO | I-295 | SOUTH Page 2: USE | I-64 | EAST

# **I-295 NORTHBOUND**

# TRAFFIC CONTROL POSTS

Posts 1N-4N – Close ramp indicated on map

# **DETOUR ROUTING INSTRUCTIONS**

- Take Exit 31 onto Rte 156 (Airport Dr) SB
- Continue along Rte 156 (Airport Dr) for 2.6 mi.
- Take RIGHT exit onto I-64 WB
- Continue along I-64 for 4.9 mi.
- Take Exit 192 onto US 360 (Mechanicsville Turnpike) access ramp
- Turn RIGHT onto US 360 (Mechanicsville Turnpike)
   NB
- Continue along US 360 (Mechanicsville Turnpike) for 4.5 mi.
- Take RIGHT exit for the I-295 NB access ramp

# CHANGEABLE MESSAGE SIGNS\*\*\*\*

PCMS; I-295 NB, 1.0 mi. prior to Exit 31 Page 1: ROAD | CLOSED | AHEAD Page 2: FOLLOW | DETOUR

PCMS; I-295 NB, 2.0 mi. prior to Exit 28 Page 1: ACCIDENT | ROAD | CLOSED

Page 2: USE | ALT | ROUTE

CMS I-95 NB MM 46.1

Page 1: ACCIDENT I-295N | ROAD CLOSED | AT EXIT

Page 2: USE | ALTERNATE | ROUTE

CMS I-95 NB MM 41.9

Page 1: ACCIDENT I-295N | ROAD CLOSED | AT EXIT

28

Page 2: USE | ALTERNATE | ROUTE

CMS I-64 WB MM 207.0

Page 1: ACCIDENT I-295N | ROAD CLOSED | AT EXIT

31

Page 2: USE | ALTERNATE | ROUTE

# COORDINATING AGENCIES

VDOT TOC – Richmond	Henrico County Police Division	
Virginia State Police – Division 1	Hanover Co. Communications Center	
City of Richmond Department of		
Emergency Communications		









Intersection	Operated By	Control Type*	Operation Type**
Rte 156 (Airport Dr) @ E Washington St	VDOT	On-Site	U
Rte 156 (Airport Dr) @ E Nine Mile Rd	Henrico County	Remote	U
US 360 (Mechanicsville Turnpike) @ Magnolia St	VDOT	Remote	С
US 360 (Mechanicsville Turnpike) @ Crump St	VDOT	Remote	С
US 360 (Mechanicsville Turnpike) @ Watts Ln	VDOT	Remote	С
US 360 (Mechanicsville Turnpike) @ Harvie Rd	VDOT	Remote	С
US 360 (Mechanicsville Turnpike) @ Dill Rd	VDOT	Remote	С
US 360 (Mechanicsville Turnpike) @ Byron St	VDOT	Remote	С
US 360 (Mechanicsville Turnpike) @ E Laburnum Ave	VDOT	Remote	С
US 360 (Mechanicsville Turnpike) @ Neale St	VDOT	Remote	С
US 360 (Mechanicsville Turnpike) @ Elm Dr	VDOT	Remote	U

<sup>\*</sup> Control Type: Remote or On-Site










<sup>\*\*</sup> C = Coordinated; U = Uncoordinated; TBC = Time-Base Coordinated

Sheet 3 of 3









# **I-295 SOUTHBOUND**

TRAFFIC CONTROL POSTS

Posts 1S-7S - Close ramp indicated on map Post 8S - Facilitate left-turn traffic from US 301

> (Chamberlayne Ave) SB onto Rte 197 (Laburnum Ave) EB

Post 9S - Facilitate left-turn traffic from Laburnum Ave EB onto US 360 (Mechanicsville Turnpike) EB

# **DETOUR ROUTING INSTRUCTIONS**

- Take RIGHT exit for I-95 towards Richmond/Washington
- Continue along C/D lane for 0.8 mi.
- Take Exit 43B onto I-95 SB
- Continue along I-95 for 2.7 mi.
- Take Exit 82 onto US 301 (Chamberlayne Ave) SB
- Continue along Chamberlayne Ave for 2.3 mi.
- Turn LEFT onto Rte 197 (Laburnum Ave) EB
- Continue along Laburnum Ave for 3.0 mi.
- Turn LEFT onto US 360 (Mechanicsville Turnpike) EB
- Continue along Mechanicsville Turnpike for 2.6 mi.
- Take RIGHT exit for the I-295 SB access ramp

#### CHANGEABLE MESSAGE SIGNS\*\*\*\*

PCMS; I-295 SB, 1.0 mi. prior to Exit 43 D-C-B-A

Page 1: ROAD | CLOSED | AHEAD

Page 2: FOLLOW | DETOUR

PCMS; I-295 SB, 2.0 mi. prior to Exit 45

Page 1: ACCIDENT | ROAD | CLOSED

Page 2: DETOUR | AHEAD

CMS I-64 EB MM 172.9

Page 1: ACCIDENT I-295S | ROAD CLOSED | AT EXIT

Page 2: USE | ALTERNATE | ROUTE

CMS I-95 SB MM 88.4

Page 1: ACCIDENT I-295S | ROAD CLOSED | AT EXIT

Page 2: USE | ALTERNATE | ROUTE

CMS I-95 SB MM 94.4

Page 1: ACCIDENT I-295S | ROAD CLOSED | AT EXIT

Page 2: USE | ALTERNATE | ROUTE

# **I-295 NORTHBOUND**

# TRAFFIC CONTROL POSTS

Post 1N - Close ramp indicated on map

Post 2N - Close ramp indicated on map

# **DETOUR ROUTING INSTRUCTIONS**

- Take Exit 37 B onto US 360 (Mechanicsville Turnpike) WB
- Continue along US 360 (Mechanicsville Turnpike) for
- Turn RIGHT onto Rte 197 (Laburnum Ave) WB
- Continue along Laburnum Ave for 3.0 mi.
- Turn RIGHT onto US 301 (Chamberlayne Ave) NB
- Continue along Chamberlayne Ave for 2.1 mi.
- Merge LEFT onto I-95 NB
- Continue along I-95 for 3.1 mi.
- Take Exit 84B for the I-295 NB access ramp

# CHANGEABLE MESSAGE SIGNS\*\*\*\*

PCMS; I-295 NB, 1.0 mi. prior to Exit 37

Page 1: ROAD | CLOSED | AHEAD

Page 2: FOLLOW | DETOUR

PCMS; I-295 NB, 2.0 mi. prior to Exit 34

Page 1: ACCIDENT | ROAD | CLOSED

Page 2: USE | ALT | ROUTE

CMS I-95 NB MM 46.1

Page 1: ACCIDENT I-295N | ROAD CLOSED | AT EXIT

Page 2: USE | ALTERNATE | ROUTE

CMS I-95 NB MM 41.9

Page 1: ACCIDENT I-295N | ROAD CLOSED | AT EXIT

Page 2: USE | ALTERNATE | ROUTE









# **COORDINATING AGENCIES**

VDOT TOC – Richmond	Henrico County Police Division	
Virginia State Police – Division 1	Hanover Co. Communications Center	
City of Richmond Department of		
Emergency Communications		

Intersection	Operated By	Control Type*	Operation Type**
US 360 (Mechanicsville Turnpike) @ Elm Dr	VDOT	Remote	U
US 360 (Mechanicsville Turnpike) @ Neale Street	VDOT	Remote	С
US 360 (Mechanicsville Turnpike) @ Laburnum Ave	VDOT	Remote	С
Rte 197 (Laburnum Ave) @ Austin Ave	Henrico County	Remote	U
Rte 197 (Laburnum Ave) @ Richmond Henrico Turnpike	Henrico County	Remote	U
Rte 197 (Laburnum Ave) @ Pilots Ln	Henrico County	Remote	U
Rte 197 (Laburnum Ave) @ North Ave	Henrico County	Remote	U
Rte 197 (Laburnum Ave) @ Austin Ave	Henrico County	Remote	U
Rte 197 (Laburnum Ave) @ US 1/US 301 (Chamberlayne Ave)	City of Richmond	Remote	U
US 1/US 301 (Chamberlayne Ave) @ North Ave	City of Richmond	Remote	U
US 1/US 301 (Chamberlayne Ave) @ Westbrook Ave	City of Richmond	Remote	U
US 1/US 301 (Chamberlayne Ave) @ Azalea Ave	City of Richmond	Remote	U
US 301 (Chamberlayne Ave) @ Wilmer Ave	VDOT	On-Site	U
US 301 (Chamberlayne Ave) @ I-95 Off Ramp	VDOT	On-Site	U

<sup>\*</sup> Control Type: Remote or On-Site










<sup>\*\*</sup> C = Coordinated; U = Uncoordinated; TBC = Time-Base Coordinated









### **I-295 SOUTHBOUND**

## **I-295 NORTHBOUND**

### TRAFFIC CONTROL POSTS

Posts 1S-5S - Close ramp indicated on map

Post 6S – Facilitate left-turn traffic from US 301 (Chamberlayne Ave) SB onto Rte 197 (Laburnum Ave) EB

Post 7S – Facilitate left-turn traffic from Rte 197 (Laburnum Ave) EB onto US 360 (Mechanicsville Turnpike) EB

## TRAFFIC CONTROL POSTS

Posts 1N-4N – Close ramp indicated on map

#### **DETOUR ROUTING INSTRUCTIONS**

- Take RIGHT exit for I-95 towards Richmond/Washington
- Continue along C/D lane for 0.8 mi.
- Take Exit 43B onto I-95 SB
- Continue along I-95 for 2.7 mi.
- Take Exit 82 onto US 301 (Chamberlayne Ave) SB
- Continue along US 301 (Chamberlayne Ave) for 2.3 mi.
- Turn LEFT onto Rte 197 (Laburnum Ave) EB
- Continue along Rte 197 (Laburnum Ave) for 3.0 mi.
- Turn LEFT onto US 360 (Mechanicsville Turnpike) EB
- Continue along US 360 (Mechanicsville Turnpike) for 2 6 mi.
- Take RIGHT exit for the I-295 SB access ramp

## **DETOUR ROUTING INSTRUCTIONS**

- Take Exit 37 B onto US 360 (Mechanicsville Turnpike) WB
- Continue along US 360 (Mechanicsville Turnpike) for 2.9 mi.
- Turn RIGHT onto Rte 197 (Laburnum Ave) WB
- Continue along Rte 197 (Laburnum Ave) for 3.0 mi.
- Turn RIGHT onto US 301 (Chamberlayne Ave) NB
- Continue along US 301 (Chamberlayne Ave) for 2.1 mi.
- Merge LEFT onto I-95 NB
- Continue along I-95 for 3.1 mi.
- Take Exit 84B for the I-295 NB access ramp

## **CHANGEABLE MESSAGE SIGNS\*\*\*\***

PCMS; I-295 SB, 1.0 mi. prior to Exit 43 D-C-B-A

Page 1: ROAD | CLOSED | AHEAD

Page 2: FOLLOW | DETOUR PCMS; I-295 SB, 2.0 mi. prior to Exit 45

Page 1: ACCIDENT | ROAD | CLOSED

Page 2: DETOUR | AHEAD CMS I-64 EB MM 172.9

Page 1: ACCIDENT I-295S | ROAD CLOSED | AT EXIT

43

Page 2: USE | ALTERNATE | ROUTE

CMS I-95 SB MM 88.4

Page 1: ACCIDENT I-295S | ROAD CLOSED | AT EXIT

43

Page 2: USE | ALTERNATE | ROUTE

CMS I-95 SB MM 94.4

Page 1: ACCIDENT I-295S | ROAD CLOSED | AT EXIT

43

Page 2: USE | ALTERNATE | ROUTE

### CHANGEABLE MESSAGE SIGNS\*\*\*\*

PCMS; I-295 NB, 1.0 mi. prior to Exit 37 Page 1: ROAD | CLOSED | AHEAD

Page 2: FOLLOW | DETOUR

PCMS; I-295 NB, 2.0 mi. prior to Exit 34 Page 1: ACCIDENT | ROAD | CLOSED

Page 2: USE | ALT | ROUTE

CMS I-95 NB MM 46.1

Page 1: ACCIDENT I-295N | ROAD CLOSED | AT EXIT

37

Page 2: USE | ALTERNATE | ROUTE

CMS I-95 NB MM 41.9

Page 1: ACCIDENT I-295N | ROAD CLOSED | AT EXIT

37

Page 2: USE | ALTERNATE | ROUTE









## COORDINATING AGENCIES

VDOT TOC – Richmond	Henrico County Police Division	
Virginia State Police – Division 1	Hanover Co. Communications Center	
City of Richmond Department of		
Emergency Communications		

Intersection	Operated By	Control Type*	Operation Type**
US 360 (Mechanicsville Turnpike) @ Elm Dr	VDOT	Remote	U
US 360 (Mechanicsville Turnpike) @ Neale Street	VDOT	Remote	С
US 360 (Mechanicsville Turnpike) @ Laburnum Ave	VDOT	Remote	С
Rte 197 (Laburnum Ave) @ Austin Ave	Henrico County	Remote	U
Rte 197 (Laburnum Ave) @ Richmond Henrico Turnpike	Henrico County	Remote	U
Rte 197 (Laburnum Ave) @ Pilots Ln	Henrico County	Remote	U
Rte 197 (Laburnum Ave) @ North Ave	Henrico County	Remote	U
Rte 197 (Laburnum Ave) @ Austin Ave	Henrico County	Remote	U
Rte 197 (Laburnum Ave) @ US 1/US 301 (Chamberlayne Ave)	City of Richmond		
US 1/US 301 (Chamberlayne Ave) @ North Ave	City of Richmond		
US 1/US 301 (Chamberlayne Ave) @ Westbrook Ave	City of Richmond		
US 1/US 301 (Chamberlayne Ave) @ Azalea Ave	City of Richmond		
US 301 (Chamberlayne Ave) @ Wilmer Ave	VDOT	On-Site	U
US 301 (Chamberlayne Ave) @ I-95 Off Ramp	VDOT	On-Site	U

<sup>\*</sup> Control Type: Remote or On-Site

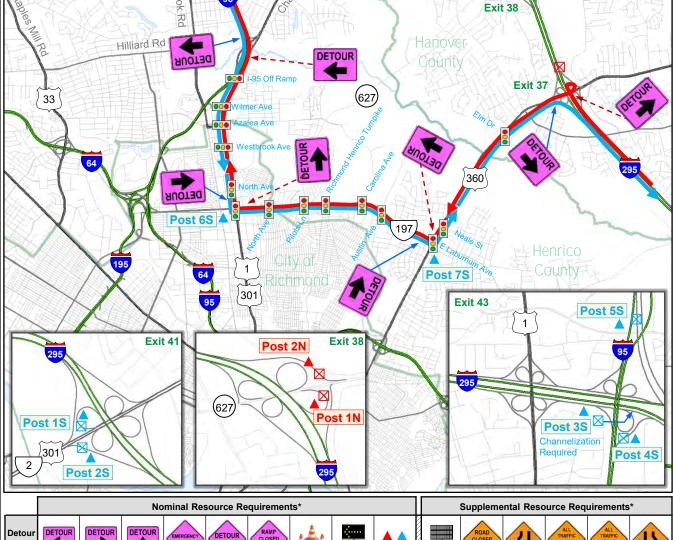


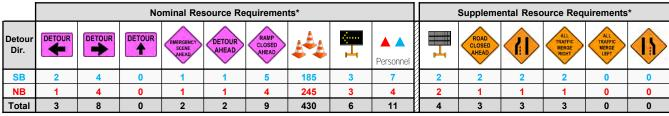






<sup>\*\*</sup> C = Coordinated; U = Uncoordinated; TBC = Time-Base Coordinated







SB Detour Direction

NB Detour Direction

SB Road/Ramp Closure

NB Road/Ramp Closure



Incident Location



CMS




**Ⅲ** ID##

Henrico & Hanover Counties; City of Richmond

1-295

Exit 38 to Exit 41









### **I-81 SOUTHBOUND**

### TRAFFIC CONTROL POSTS

Post 1S - Close ramp indicated on map

Post 2S – Facilitate left-turn traffic from Rte 257 (Friedens Church Rd) WB onto US 11 (S Valley Pk) SB

Post 3S – Facilitate left-turn traffic from US 11 (S Valley Pk) SB onto Rte 256 (Weyers Cave Rd) EB

### **DETOUR ROUTING INSTRUCTIONS**

- Take Exit 240 to Rte 257 (Friedens Church Rd) WB
- Continue along Rte 257 (Friedens Church Rd) for 0.8 mi
- Turn LEFT onto US 11 (S Valley Pk) SB
- Continue along US 11 (S Valley Pk) for 5.5 mi.
- Turn LEFT onto Rte 256 (Weyers Cave Rd) EB
- Continue along Rte 256 (Weyers Cave Rd) for 400 ft.
- Take immediate RIGHT for the I-81 SB access ramp

### CHANGEABLE MESSAGE SIGNS\*\*\*\*

PCMS; I-81 SB, 1.0 mi. prior to Exit 240 Page 1: ROAD | CLOSED | AHEAD Page 2: FOLLOW | DETOUR

PCMS; I-81 SB, 1.0 mi. prior to Exit 245.0 Page 1: ACCIDENT | ROAD | CLOSED

Page 2: USE | ALT | ROUTE

## **I-81 NORTHBOUND**

TRAFFIC CONTROL POSTS

Post 1N – Close ramp indicated on map and facilitate leftturn traffic from I-81 NB off-ramp onto Rte 256

Post 2N – Facilitate left-turn traffic from Rte 682 (Friedens Church Rd) EB onto I-81 NB access ramp

## **DETOUR ROUTING INSTRUCTIONS**

(Weyers Cave Rd) WB

- Take Exit 235 to Rte 256 (Weyers Cave Rd) WB
- Continue along Rte 256 (Weyers Cave Rd) for 0.2 mi.
- Turn RIGHT onto US 11 (S Valley Pk) NB
- Continue along US 11 (S Valley Pk) for 5.5 mi.
- Turn RIGHT onto Rte 257 (Friedens Church Rd) EB
- Continue along Rte 257 (Friedens Church Rd) for 0.9 mi.
- Turn LEFT for the I-81 NB access ramp

### CHANGEABLE MESSAGE SIGNS\*\*\*\*

PCMS; I-81 NB, 1.0 mi. prior to Exit 235 Page 1: ROAD | CLOSED | AHEAD Page 2: FOLLOW | DETOUR

CMS ST-I-81 N 230; I-81 NB at MM 230.0

Page 1: ACCIDENT | ROAD CLOSED | AT EXIT 235

Page 2: DETOUR | AHEAD

#### COORDINATING AGENCIES

VDO.	T TOC, Staunton	Augusta County ECC	
VSP	Division 2	Harrisonburg and Rockingham ECC	
VSP	Division 3		

Intersection	Operated By	Control Type*	Operation Type**
I-81 NB (on/off ramp) @ Rte 256 (Weyers Cave Rd)	VDOT	Remote	С
I-81 SB (on/off ramp) @ Rte 256 (Weyers Cave Rd)	VDOT	Remote	С
US 11 (N Main St / S Valley Pk) @ Rte 256 (Weyers Cave Rd)	VDOT	Remote	С
US 11 (S Valley Pk) @ Rte 257 (Friedens Church Rd)	VDOT	Remote	U
Rte 257 (Friedens Church Rd) @ I-81 SB (on/off ramp)	VDOT	Remote	С
Rte 682 (Friedens Church Rd) @ I-81 NB (on/off ramp)	VDOT	Remote	С

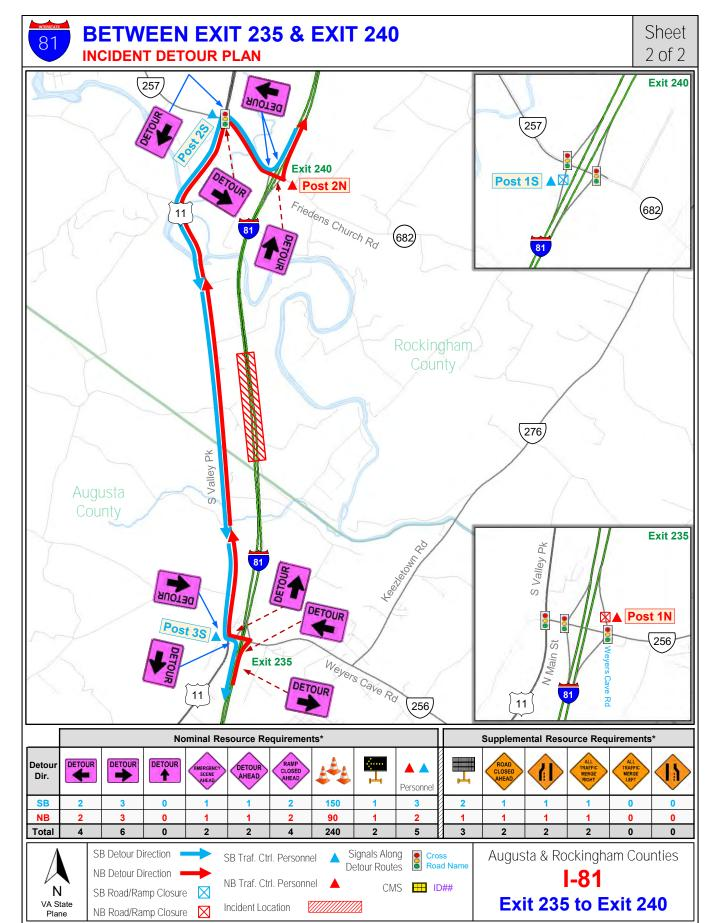
<sup>\*</sup> Control Type: Remote or On-Site







<sup>\*\*</sup> C = Coordinated; U = Uncoordinated; TBC = Time-Base Coordinated









### **I-81 SOUTHBOUND**

## TRAFFIC CONTROL POSTS

Post 1S – Facilitate thru traffic from the I-81 SB off-ramp onto I-81 SB on-ramp

### **DETOUR ROUTING INSTRUCTIONS**

- Take Exit 240 to Rte 257 (Friedens Church Rd)
- Proceed STRAIGHT onto I-81 SB access ramp

### CHANGEABLE MESSAGE SIGNS\*\*\*\*

PCMS; I-81 SB, 1.0 mi. prior to Exit 240
Page 1: ROAD | CLOSED | AHEAD
Page 2: FOLLOW | DETOUR

PCMS; I-81 SB, 3.0 mi. prior to Exit 240 Page 1: ACCIDENT | ROAD | CLOSED

Page 2: DETOUR | AHEAD

### I-81 NORTHBOUND

## TRAFFIC CONTROL POSTS

Post 1N – Facilitate thru traffic from the I-81 NB off-ramp onto I-81 NB on-ramp

### **DETOUR ROUTING INSTRUCTIONS**

- Take Exit 240 to Rte 257 (Friedens Church Rd)
- Proceed STRAIGHT onto I-81 NB access ramp

### CHANGEABLE MESSAGE SIGNS\*\*\*\*

PCMS; I-81 NB, 1.0 mi. prior to Exit 240 Page 1: ROAD | CLOSED | AHEAD Page 2: FOLLOW | DETOUR

PCMS; I-81 NB, 3.0 mi. prior to Exit 240 Page 1: ACCIDENT | ROAD | CLOSED

Page 2: DETOUR | AHEAD

CMS ST-I-81 N 230; I-81 NB at MM 230.0

Page 1: ACCIDENT | ROAD CLOSED | AT EXIT 240

Page 2: DETOUR | AHEAD

### **COORDINATING AGENCIES**

- 1		
	VDOT TOC, Staunton	
	VSP Division 2	
ı	Harrisonburg and Rockingham ECC	

Intersection	Operated By	Control Type*	Operation Type**
Rte 257 (Friedens Church Rd) @ I-81 SB (on/off ramp)	VDOT	Remote	С
Rte 682 (Friedens Church Rd) @ I-81 NB (on/off ramp)	VDOT	Remote	С

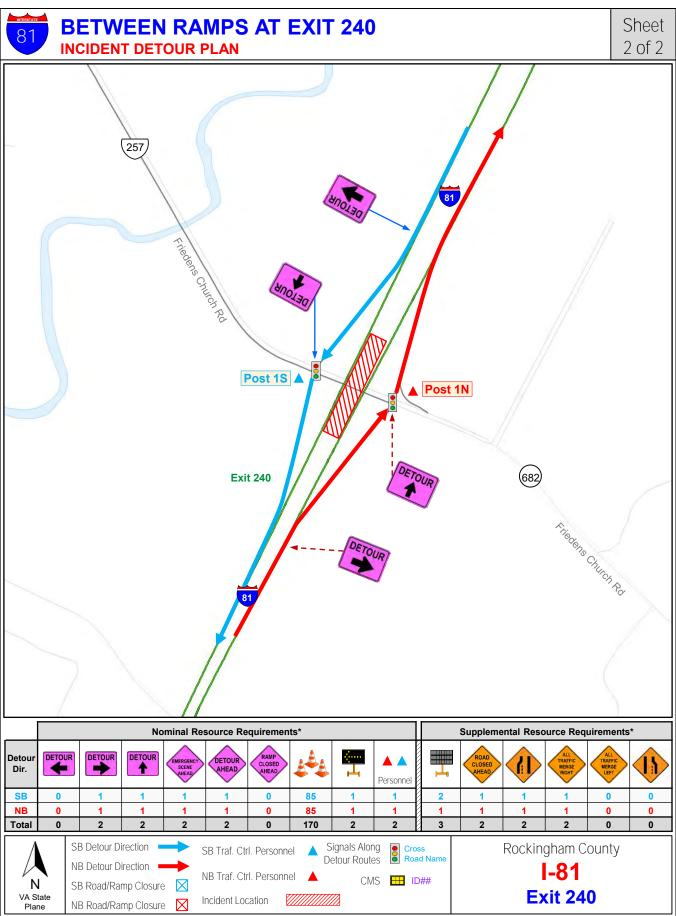
<sup>\*</sup> Control Type: Remote or On-Site







<sup>\*\*</sup> C = Coordinated; U = Uncoordinated; TBC = Time-Base Coordinated









Sheet 1 of 2

### **I-81 SOUTHBOUND**

### TRAFFIC CONTROL POSTS

Post 1S - Close ramp indicated on map

Post 2S – Facilitate left-turn traffic from I-81 SB off-ramp onto US 11 (S Valley Pk) SB

Post 3S – Facilitate left-turn traffic from US 11 (S Valley Pk) SB onto Rte 257 (Friedens Church Rd) EB

### **DETOUR ROUTING INSTRUCTIONS**

- Take Exit 243 to US 11 (S Valley Pk)
- Immediately merge LEFT for US 11 (S Valley Pk) SB
- Continue along US 11 (S Valley Pk) for 3.2 mi.
- Turn LEFT onto Rte 257 (Friedens Church Rd) EB
- Continue along Rte 257 (Friedens Church Rd) for 0.7 mi.
- Turn RIGHT onto I-81 SB access ramp

### CHANGEABLE MESSAGE SIGNS\*\*\*\*

PCMS; I-81 SB, 1.0 mi. prior to Exit 243
Page 1: ROAD | CLOSED | AHEAD
Page 2: FOLLOW | DETOUR

PCMS; I-81 SB, 1.0 mi. prior to Exit 247
Page 1: ACCIDENT | ROAD | CLOSED

Page 2: USE | ALT | ROUTE

### I-81 NORTHBOUND

## TRAFFIC CONTROL POSTS

Post 1N – Close ramp indicated on map and facilitate leftturn traffic from I-81 NB off-ramp onto Rte 257 (Friedens Church Rd) WB

Post 2N - Close ramp indicated on map

### **DETOUR ROUTING INSTRUCTIONS**

- Take Exit 240 to Rte 257 (Friedens Church Rd) WB
- Continue along Rte 257 (Friedens Church Rd) for 0.9 mi.
- Turn RIGHT onto US 11 (S Valley Pk) NB
- Continue along US 11 (S Valley Pk) for 3.1 mi.
- Turn RIGHT for the I-81 access ramps
- Merge LEFT exit for the I-81 NB access ramp

### CHANGEABLE MESSAGE SIGNS\*\*\*\*

PCMS; I-81 NB, 1.0 mi. prior to Exit 240 Page 1: ROAD | CLOSED | AHEAD Page 2: FOLLOW | DETOUR

CMS ST-I-81 N 230; I-81 NB at MM 230.0

Page 1: ACCIDENT | ROAD CLOSED | AT EXIT 240

Page 2: USE | ALTERNATE | ROUTE

### COORDINATING AGENCIES

VDOT TOC, Staunton	Harrisonburg Public Works	
VSP Division 2		
Harrisonburg and Rockingham ECC		

Intersection	Operated By	Control Type*	Operation Type**
Rte 257 (Friedens Church Rd) @ I-81 SB (on/off ramp)	VDOT	Remote	С
Rte 682 (Friedens Church Rd) @ I-81 NB (on/off ramp)	VDOT	Remote	С
US 11 (S Valley Pk) @ Rte 257 (Friedens Church Rd)	VDOT	Remote	U
US 11 (S Valley Pk) @ Rte 704 (Oakwood Dr)	VDOT	On-Site	U
US 11 (S Valley Pk) @ I-81 NB/SB (on/off ramp)	City of Harrisonburg	Remote	С

<sup>\*</sup> Control Type: Remote or On-Site







<sup>\*\*</sup> C = Coordinated; U = Uncoordinated; TBC = Time-Base Coordinated



**Exit 240 to Exit 243** 





Incident Location

Ν

VA State

Plane

SB Road/Ramp Closure

NB Road/Ramp Closure

## **I-81 SOUTHBOUND**

## TRAFFIC CONTROL POSTS

Post 1S – Facilitate left-turn traffic from I-81 SB off-ramp onto US 11 (S Valley Pk) SB

Post 2S – Facilitate left-turn traffic from US 11 (S Valley Pk) SB onto Rte 257 (Friedens Church Rd) EB

### **DETOUR ROUTING INSTRUCTIONS**

- Take Exit 243 to US 11 (S Valley Pk)
- Immediately merge LEFT for US 11 (S Valley Pk) SB
- Continue along US 11 (S Valley Pk) for 3.2 mi.
- Turn LEFT onto Rte 257 (Friedens Church Rd) EB
- Continue along Rte 257 (Friedens Church Rd) for 0.7 mi.
- Turn RIGHT onto I-81 SB access ramp

### CHANGEABLE MESSAGE SIGNS\*\*\*\*

PCMS; I-81 SB, 1.0 mi. prior to Exit 243 Page 1: ROAD | CLOSED | AHEAD Page 2: FOLLOW | DETOUR

PCMS; I-81 SB, 1.0 mi. prior to Exit 247
Page 1: ACCIDENT | ROAD | CLOSED

Page 2: USE | ALT | ROUTE

## **I-81 NORTHBOUND**

TRAFFIC CONTROL POSTS

Post 1N – Close ramp indicated on map and facilitate leftturn traffic from I-81 NB off-ramp onto Rte 257 (Friedens Church Rd) WB

Post 2N – Close ramp indicated on map

### **DETOUR ROUTING INSTRUCTIONS**

- Take Exit 240 to Rte 257 (Friedens Church Rd) WB
- Continue along Rte 257 (Friedens Church Rd) for 0.9 mi.
- Turn RIGHT onto US 11 (S Valley Pk) NB
- Continue along US 11 (S Valley Pk) for 3.1 mi.
- Turn RIGHT for the I-81 access ramps
- Merge LEFT exit for the I-81 NB access ramp

### CHANGEABLE MESSAGE SIGNS\*\*\*\*

PCMS; I-81 NB, 1.0 mi. prior to Exit 240 Page 1: ROAD | CLOSED | AHEAD Page 2: FOLLOW | DETOUR

CMS ST-I-81 N 230; I-81 NB at MM 230.0

Page 1: ACCIDENT | ROAD CLOSED | AT EXIT 243

Page 2: USE | ALTERNATE | ROUTE

## COORDINATING AGENCIES

VDOT TOC, Staunton	Harrisonburg Public Works	
VSP Division 2		
Harrisonburg and Rockingham ECC		

Intersection	Operated By	Control Type*	Operation Type**
Rte 257 (Friedens Church Rd) @ I-81 SB (on/off ramp)	VDOT	Remote	С
Rte 682 (Friedens Church Rd) @ I-81 NB (on/off ramp)	VDOT	Remote	С
US 11 (S Valley Pk) @ Rte 257 (Friedens Church Rd)	VDOT	Remote	U
US 11 (S Valley Pk) @ Rte 704 (Oakwood Dr)	VDOT	On-Site	U
US 11 (S Valley Pk) @ I-81 NB/SB (on/off ramp)	City of Harrisonburg	Remote	С

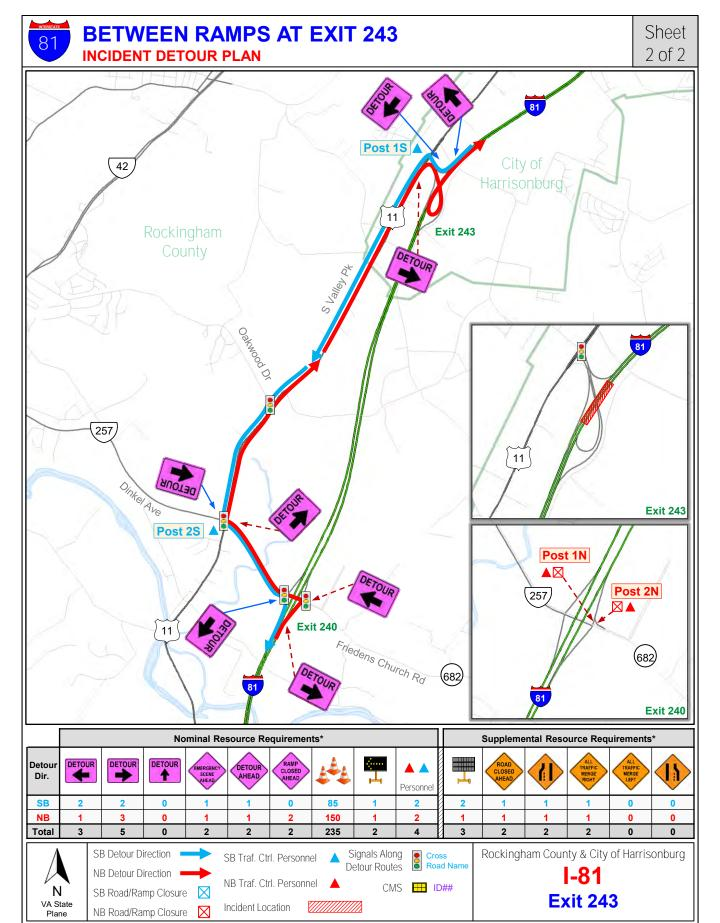
<sup>\*</sup> Control Type: Remote or On-Site







<sup>\*\*</sup> C = Coordinated; U = Uncoordinated; TBC = Time-Base Coordinated









Sheet 1 of 4

### **I-81 SOUTHBOUND**

### TRAFFIC CONTROL POSTS

Post 1S – Close ramp indicated on map

Post 2S – Facilitate left-turn traffic from US 11 (S Main St) SB onto I-81 SB access ramp

Post 3S – Facilitate left-turn traffic from I-81 SB off-ramp onto US 11 (N Valley Pk) SB

Post 4S – Facilitate left-turn traffic from US 11 (S Valley Pk) SB onto Rte 257/Rte 628 (Friedens Church Rd) EB

### **DETOUR ROUTING INSTRUCTIONS**

- Take Exit 251 to US 11 (N Valley Pk)
- For car traffic:
  - o Continue along US 11 (S Main St) for 7.6 mi.
  - o Turn LEFT for the I-81 access ramps
  - o Merge RIGHT for the I-81 SB access ramp
- For truck traffic:
  - o Continue along US 11 (S Main St) for 10.8 mi.
  - Turn LEFT onto Rte 257/Rte 628 (Friedens Church Rd) EB
  - Continue along Rte 257/Rte 628 (Friedens Church Rd) for 0.8 mi.
  - o Take RIGHT exit for the I-81 SB access ramp

## CHANGEABLE MESSAGE SIGNS\*\*\*\*

PCMS; I-81 SB, 1.0 mi. prior to Exit 251 Page 1: ROAD | CLOSED | AHEAD Page 2: FOLLOW | DETOUR

PCMS; I-81 SB, 5.0 mi. prior to Exit 251 Page 1: ACCIDENT | ROAD | CLOSED

Page 2: DETOUR | AHEAD

PCMS-SB; US 11 SB, 0.25 mi. prior to I-81 access ramps

(Exit 243)

Page 1: TRUCKS | STAY ON | US 11 S

## **I-81 NORTHBOUND**

Post 1N – Close ramp indicated on map

TRAFFIC CONTROL POSTS

Post 2N – Facilitate left-turn traffic from Rte 726 (Stone Spring Rd) EB onto US 33 (E Market St) WB

### **DETOUR ROUTING INSTRUCTIONS**

- Take Exit 243 to US 11 (S Main St)
- Turn RIGHT onto US 11 (S Main St) NB
- Continue along US 11 (S Main St) for 1.4 mi.
- Turn RIGHT onto Rte 726 (Stone Spring Rd) EB
- Continue along Rte 726 (Stone Spring Rd) for 4.0 mi.
- Turn LEFT onto US 33 (E Market St) WB
- Continue along US 33 (E Market St) for 1.9 mi.
- Take RIGHT exit for the I-81 NB access ramp

### CHANGEABLE MESSAGE SIGNS\*\*\*\*

PCMS; I-81 NB, 1.0 mi. prior to Exit 243 Page 1: ROAD | CLOSED | AHEAD Page 2: FOLLOW | DETOUR

CMS ST-I-81 N 230; I-81 NB at MM 230.0

Page 1: ACCIDENT | ROAD CLOSED | AT EXIT 243

Page 2: USE | ALTERNATE | ROUTE

## COORDINATING AGENCIES

	VDOT TOC, Staunton	Harrisonburg Public Works	
	VSP Division 2		
ı	Harrisonburg and Rockingham ECC		









Intersection	Operated By	Control Type*	Operation Type**
Rte 257 (Friedens Church Rd) @ I-81 SB (on/off ramp)	VDOT	Remote	С
Rte 257 (Dinkel Ave) @ US 11 (S Main St)	VDOT	Remote	U
US 11 (S Main St) @ Rte 704 (Oakwood Dr)	VDOT	On-Site	U
US 11 (S Main St) @ Covenant Dr	City of Harrisonburg	Remote	С
US 11 (S Main St) @ Pleasant Valley Rd	City of Harrisonburg	Remote	С
US 11 (S Main St) @ W Mosby Rd	City of Harrisonburg	Remote	С
US 11 (S Main St) @ Rte 726 (Stone Spring Rd)	City of Harrisonburg	Remote	С
US 11 (S Main St) @ Pleasant Hill Rd	City of Harrisonburg	Remote	С
US 11 (S Main St) @ South Ave	City of Harrisonburg	Remote	С
US 11 (S Main St) @ Rte 253 (Maryland Ave)	City of Harrisonburg	Remote	С
US 11 (S Main St) @ Warsaw Ave	City of Harrisonburg	Remote	С
US 11 (S Main St) @ Grace St	City of Harrisonburg	Remote	С
US 11 (S Main St) @ MLK Way Jr	City of Harrisonburg	Remote	С
US 11 (S Main St) @ US 33 (W Market St)	City of Harrisonburg	Remote	С
US 11 (N Main St) @ W Wolfe St	City of Harrisonburg	Remote	С
US 11 (N Main St) @ W Gay St	City of Harrisonburg	Remote	С
US 11 (N Main St) @ N Mason St	City of Harrisonburg	Remote	С
US 11 (N Main St) @ Washington St	City of Harrisonburg	Remote	С
US 11 (N Main St) @ Vine St	City of Harrisonburg	Remote	С
US 11 (N Valley Pk) @ Kenworth Ln	VDOT	On-Site	U
Rte 726 (Stone Spring Rd) @ Beery Rd	City of Harrisonburg	Remote	С
Rte 726 (Stone Spring Rd) @ Peach Grove Ave	VDOT	Remote	U
Rte 726 (Stone Spring Rd) @ Rte 253 (Port Republic Rd)	VDOT	On-Site	U
Rte 726 (Stone Spring Rd) @ Reservoir St	VDOT	Remote	U
Rte 726 (Stone Spring Rd) @ US 33 (E Market St)	VDOT	Remote	U
US 33 (E Market St) @ Boyers Rd	VDOT	Remote	U
US 33 (E Market St) @ Chestnut Ridge Rd	City of Harrisonburg	Remote	С
US 33 (E Market St) @ Evelyn Byrd Ave	City of Harrisonburg	Remote	С
US 33 (E Market St) @ Country Club Rd	City of Harrisonburg	Remote	С
US 33 (E Market St) @ University Blvd	City of Harrisonburg	Remote	С
US 33 (E Market St) @ Burgess Rd	City of Harrisonburg	Remote	С

<sup>\*</sup> Control Type: Remote or On-Site

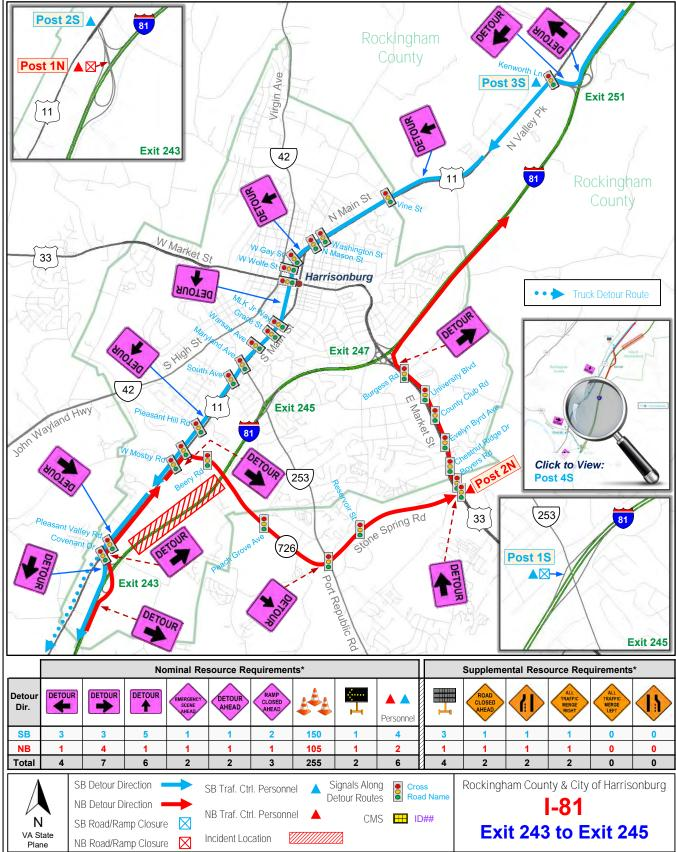








<sup>\*\*</sup> C = Coordinated; U = Uncoordinated; TBC = Time-Base Coordinated









Signals Along

Detour Routes

CMS

**Ⅲ** ID##



Rockingham County & City of Harrisonburg

**I-81** 

**Exit 243 to Exit 245** 





SB Traf. Ctrl. Personnel

NB Traf. Ctrl. Personnel

Incident Location

SB Detour Direction

NB Detour Direction

SB Road/Ramp Closure

NB Road/Ramp Closure

Ν

VA State

Plane

Sheet 1 of 4

## **I-81 SOUTHBOUND**

### TRAFFIC CONTROL POSTS

Post 1S – Close ramp indicated on map

Post 2S – Facilitate left-turn traffic from US 33 (E Market St) WB onto MLK Jr Way WB

Post 3S – Facilitate left-turn traffic from MLK Jr Way WB onto US 11 (S Main St) SB

Post 4S – Facilitate left-turn traffic from US 11 (S Main St) SB onto I-81 SB access ramp

Post 5S – Facilitate left-turn traffic from US 11 (S Valley Pk) SB onto Rte 257/Rte 628 (Friedens Church Rd)

## **DETOUR ROUTING INSTRUCTIONS**

- Take Exit 247 to US 33 (E Market St) WB
- Continue along US 33 (E Market St) for 0.1 mi.
- Turn LEFT onto MLK Jr Way WB
- Continue along MLK Jr Way for 1.2 mi.
- Turn LEFT onto US 11 (N Valley Pk) SB
- · For car traffic:
  - o Continue along US 11 (S Main St) for 3.3 mi.
  - o Turn LEFT for the I-81 access ramps
  - o Merge RIGHT for the I-81 SB access ramp
- For truck traffic:
  - o Continue along US 11 (S Main St) for 6.5 mi.
  - o Turn LEFT onto Rte 257/Rte 628 (Friedens Church Rd) EB
  - Continue along Rte 257/Rte 628 (Friedens Church Rd) for 0.8 mi.
  - o Take RIGHT exit for the I-81 SB access ramp

## **CHANGEABLE MESSAGE SIGNS\*\*\*\***

PCMS; I-81 SB, 1.0 mi. prior to Exit 247 Page 1: ROAD | CLOSED | AHEAD

Page 2: FOLLOW | DETOUR

PCMS; I-81 SB, 2.0 mi. prior to Exit 251 Page 1: ACCIDENT | ROAD | CLOSED

Page 2: USE | ALT | ROUTE

PCMS-SB; US 11 SB, 0.25 mi. prior to I-81 access ramps

(Exit 243)

Page 1: TRUCKS | STAY ON | US 11 S

## **I-81 NORTHBOUND**

TRAFFIC CONTROL POSTS

Post 1N – Close ramp indicated on map

Post 2N – Facilitate left-turn traffic from Rte 726 (Stone Spring Rd) EB onto US 33 (E Market St) WB

## **DETOUR ROUTING INSTRUCTIONS**

- Take Exit 243 to US 11 (S Main St)
- Turn RIGHT onto US 11 (S Main St) NB
- For normal car/truck traffic:
  - o Continue along US 11 (S Main St) for 1.4 mi.
  - o Turn RIGHT onto Rte 726 (Stone Spring Rd) EB
  - Continue along Rte 726 (Stone Spring Rd) for 4.0 mi.
  - o Turn LEFT onto US 33 (E Market St) WB
  - o Continue along US 33 (E Market St) for 1.9 mi.
  - o Take RIGHT exit for the I-81 NB access ramp
- For car traffic (under stringent situation):
  - o Continue along US 11 (S Main St) for 7.5 mi.
  - o Turn RIGHT for the I-81 access ramps
  - o Keep STRAIGHT for the I-81 NB access ramp

## CHANGEABLE MESSAGE SIGNS\*\*\*\*

PCMS; I-81 NB, 1.0 mi. prior to Exit 243
Page 1: ROAD | CLOSED | AHEAD
Page 2: FOLLOW | DETOUR

CMS ST-I-81 N 230; I-81 NB at MM 230.0

Page 1: ACCIDENT | ROAD CLOSED | AT EXIT 243

Page 2: USE | ALTERNATE | ROUTE

### COORDINATING AGENCIES

VDOT TOC, Staunton	Harrisonburg Public Works	
VSP Division 2		
Harrisonburg and Rockingham ECC		









Intersection	Operated By	Control Type*	Operation Type**
Rte 257 (Friedens Church Rd) @ I-81 SB (on/off ramp)	VDOT	Remote	С
Rte 257 (Dinkel Ave) @ US 11 (S Main St)	VDOT	Remote	U
US 11 (S Main St) @ Rte 704 (Oakwood Dr)	VDOT	On-Site	U
US 11 (S Main St) @ Covenant Dr	City of Harrisonburg	Remote	С
US 11 (S Main St) @ Pleasant Valley Rd	City of Harrisonburg	Remote	С
US 11 (S Main St) @ W Mosby Rd	City of Harrisonburg	Remote	С
US 11 (S Main St) @ Rte 726 (Stone Spring Rd)	City of Harrisonburg	Remote	С
US 11 (S Main St) @ Pleasant Hill Rd	City of Harrisonburg	Remote	С
US 11 (S Main St) @ South Ave	City of Harrisonburg	Remote	С
US 11 (S Main St) @ Rte 253 (Maryland Ave)	City of Harrisonburg	Remote	С
US 11 (S Main St) @ Warsaw Ave	City of Harrisonburg	Remote	С
US 11 (S Main St) @ Grace St	City of Harrisonburg	Remote	С
US 11 (S Main St) @ MLK Jr Way	City of Harrisonburg	Remote	С
US 11 (S Main St) @ E Bruce St	City of Harrisonburg	Remote	С
US 11 (S Main St) @ E Water St	City of Harrisonburg	Remote	С
US 11 (S Main St) @ US 33 (E Market St)	City of Harrisonburg	Remote	С
US 11 (N Main St) @ E Elizabeth St	City of Harrisonburg	Remote	С
US 11 (N Main St) @ E Wolfe St	City of Harrisonburg	Remote	С
US 11 (N Main St) @ E Gay St	City of Harrisonburg	Remote	С
US 11 (N Main St) @ N Liberty St	City of Harrisonburg	Remote	С
US 11 (N Main St) @ N Mason St	City of Harrisonburg	Remote	С
US 11 (N Main St) @ Washington St	City of Harrisonburg	Remote	С
US 11 (N Main St) @ Kenworth Ln	City of Harrisonburg	Remote	С
MLK Jr Way @ S Mason Ct	City of Harrisonburg	Remote	С
MLK Jr Way @ Paul St	City of Harrisonburg	Remote	С
MLK Jr Way @ Mountain View Dr	City of Harrisonburg	Remote	С
MLK Jr Way @ US 33 (E Market St)	City of Harrisonburg	Remote	С
US 33 (E Market St) @ Burgess Rd	City of Harrisonburg	Remote	С
US 33 (E Market St) @ University Blvd	City of Harrisonburg	Remote	С
US 33 (E Market St) @ Country Club Rd	City of Harrisonburg	Remote	С
US 33 (E Market St) @ Evelyn Byrd Ave	City of Harrisonburg	Remote	С
US 33 (E Market St) @ Chestnut Ridge Rd	City of Harrisonburg	Remote	С
US 33 (E Market St) @ Boyers Rd	VDOT	Remote	U
US 33 (E Market St) @ Rte 726 (Stone Spring Rd)	VDOT	Remote	U
Rte 726 (Stone Spring Rd) @ Reservoir St	VDOT	Remote	U
Rte 726 (Stone Spring Rd) @ Rte 253 (Port Republic Rd)	VDOT	On-Site	U
Rte 726 (Stone Spring Rd) @ Peach Grove Ave	VDOT	Remote	U
Rte 726 (Stone Spring Rd) @ Beery Rd	City of Harrisonburg	Remote	С

<sup>\*</sup> Control Type: Remote or On-Site

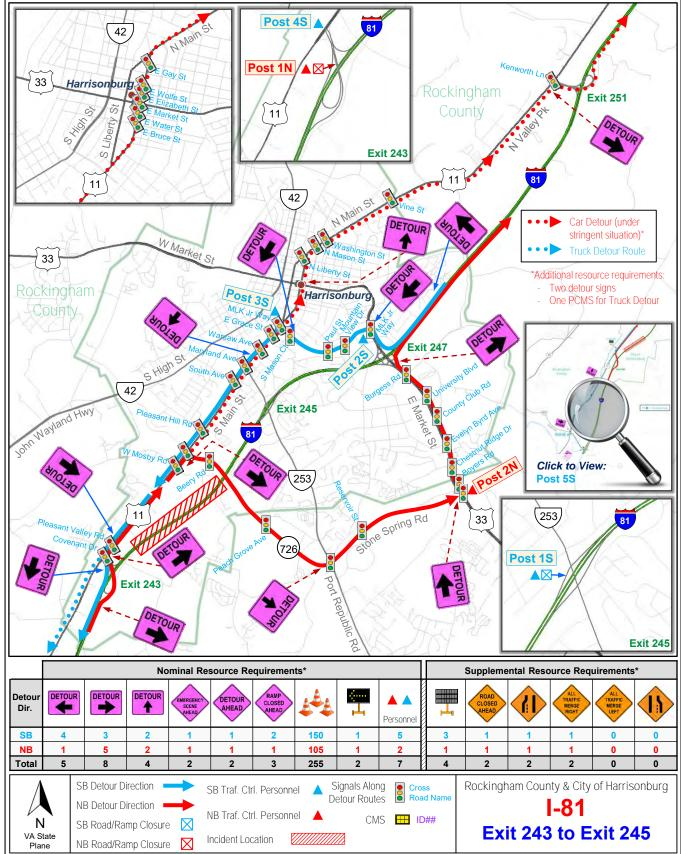








<sup>\*\*</sup> C = Coordinated; U = Uncoordinated; TBC = Time-Base Coordinated









Signals Along

Detour Routes

CMS

**Ⅲ** ID##



Rockingham County & City of Harrisonburg

**I-81** 

**Exit 243 to Exit 245** 





SB Traf. Ctrl. Personnel

NB Traf. Ctrl. Personnel

Incident Location

SB Detour Direction

NB Detour Direction

SB Road/Ramp Closure

NB Road/Ramp Closure

Ν

VA State

Plane

Sheet 1 of 4

## **I-81 SOUTHBOUND**

### TRAFFIC CONTROL POSTS

Post 1S - Close ramp indicated on map

Post 2S – Facilitate left-turn traffic from US 11 (S Main St) SB onto Rte 253 (Port Republic Rd) SB

Post 3S – Facilitate left-turn traffic from I-81 SB off-ramp onto US 11 (N Valley Pk) SB

Post 4S – Facilitate left-turn traffic from US 11 (S Valley Pk) SB onto Rte 257/Rte 628 (Friedens Church Rd) EB

### **DETOUR ROUTING INSTRUCTIONS**

- Take Exit 251 to US 11 (N Valley Pk)
- For car traffic:
  - o Continue along US 11 (S Main St) for 5.1 mi.
  - o Turn LEFT on Rte 253 (Port Republic Rd) SB
  - Continue along Rte 253 (Port Republic Rd) for 0.5
     mi
  - o Take RIGHT exit for the I-81 SB access ramp
- · For truck traffic:
  - o Continue along US 11 (S Main St) for 10.8 mi.
  - Turn LEFT onto Rte 257/Rte 628 (Friedens Church Rd) EB
  - Continue along Rte 257/Rte 628 (Friedens Church Rd) for 0.8 mi.
  - o Take RIGHT exit for the I-81 SB access ramp

#### CHANGEABLE MESSAGE SIGNS\*\*\*\*

PCMS; I-81 SB, 1.0 mi. prior to Exit 251 Page 1: ROAD | CLOSED | AHEAD Page 2: FOLLOW | DETOUR

PCMS; I-81 SB, 5.0 mi. prior to Exit 251 Page 1: ACCIDENT | ROAD | CLOSED

Page 2: DETOUR | AHEAD

PCMS-SB; US 11 SB, 0.25 mi. prior to Rte 253 Page 1: TRUCKS | STAY ON | US 11 S

### **I-81 NORTHBOUND**

TRAFFIC CONTROL POSTS

Post 1N - Close ramp indicated on map

Post 2N – Facilitate left-turn traffic from Rte 726 (Stone Spring Rd) EB onto US 33 (E Market St) WB

### **DETOUR ROUTING INSTRUCTIONS**

- Take Exit 243 to US 11 (S Main St)
- Turn RIGHT onto US 11 (S Main St) NB
- Continue along US 11 (S Main St) for 1.4 mi.
- Turn RIGHT onto Rte 726 (Stone Spring Rd) EB
- Continue along Rte 726 (Stone Spring Rd) for 4.0 mi.
  Turn LEFT onto US 33 (E Market St) WB
- Continue along US 33 (E Market St) for 1.9 mi.
- Take RIGHT exit for the I-81 NB access ramp

#### CHANGEABLE MESSAGE SIGNS\*\*\*\*

PCMS; I-81 NB, 1.0 mi. prior to Exit 243 Page 1: ROAD | CLOSED | AHEAD Page 2: FOLLOW | DETOUR

CMS ST-I-81 N 230; I-81 NB at MM 230.0

Page 1: ACCIDENT | ROAD CLOSED | AT EXIT 245

Page 2: USE | ALTERNATE | ROUTE

### **COORDINATING AGENCIES**

VDOT TOC, Staunton	Harrisonburg Public Works	
VSP Division 2		
Harrisonburg and Rockingham ECC		









Intersection	Operated By	Control Type*	Operation Type**
Rte 257 (Friedens Church Rd) @ I-81 SB (on/off ramp)	VDOT	Remote	С
Rte 257 (Dinkel Ave) @ US 11 (S Main St)	VDOT	Remote	U
US 11 (S Main St) @ Rte 704 (Oakwood Dr)	VDOT	On-Site	U
US 11 (S Main St) @ Covenant Dr	City of Harrisonburg	Remote	С
US 11 (S Main St) @ Pleasant Valley Rd	City of Harrisonburg	Remote	С
US 11 (S Main St) @ W Mosby Rd	City of Harrisonburg	Remote	С
US 11 (S Main St) @ Rte 726 (Stone Spring Rd)	City of Harrisonburg	Remote	С
US 11 (S Main St) @ Pleasant Hill Rd	City of Harrisonburg	Remote	С
US 11 (S Main St) @ South Ave	City of Harrisonburg	Remote	С
US 11 (S Main St) @ Rte 253 (Maryland Ave)	City of Harrisonburg	Remote	С
Rte 253 (Maryland Ave) @ I-81 SB (on/off ramp)	City of Harrisonburg	Remote	С
US 11 (S Main St) @ Warsaw Ave	City of Harrisonburg	Remote	С
US 11 (S Main St) @ Grace St	City of Harrisonburg	Remote	С
US 11 (S Main St) @ MLK Way Jr	City of Harrisonburg	Remote	С
US 11 (S Main St) @ US 33 (W Market St)	City of Harrisonburg	Remote	С
US 11 (N Main St) @ W Wolfe St	City of Harrisonburg	Remote	С
US 11 (N Main St) @ W Gay St	City of Harrisonburg	Remote	С
US 11 (N Main St) @ N Mason St	City of Harrisonburg	Remote	С
US 11 (N Main St) @ Washington St	City of Harrisonburg	Remote	С
US 11 (N Main St) @ Vine St	City of Harrisonburg	Remote	С
US 11 (N Valley Pk) @ Kenworth Ln	VDOT	On-Site	U
Rte 726 (Stone Spring Rd) @ Beery Rd	City of Harrisonburg	Remote	С
Rte 726 (Stone Spring Rd) @ Peach Grove Ave	VDOT	Remote	U
Rte 726 (Stone Spring Rd) @ Rte 253 (Port Republic Rd)	VDOT	On-Site	U
Rte 726 (Stone Spring Rd) @ Reservoir St	VDOT	Remote	U
Rte 726 (Stone Spring Rd) @ US 33 (E Market St)	VDOT	Remote	U
US 33 (E Market St) @ Boyers Rd	VDOT	Remote	U
US 33 (E Market St) @ Chestnut Ridge Rd	City of Harrisonburg	Remote	С
US 33 (E Market St) @ Evelyn Byrd Ave	City of Harrisonburg	Remote	С
US 33 (E Market St) @ Country Club Rd	City of Harrisonburg	Remote	С
US 33 (E Market St) @ University Blvd	City of Harrisonburg	Remote	С
US 33 (E Market St) @ Burgess Rd	City of Harrisonburg	Remote	С


<sup>\*</sup> Control Type: Remote or On-Site







<sup>\*\*</sup> C = Coordinated; U = Uncoordinated; TBC = Time-Base Coordinated









CMS

**Ⅲ** ID##



**Exit 245 to Exit 247** 





Ν

VA State

Plane

SB Road/Ramp Closure

NB Road/Ramp Closure

NB Traf. Ctrl. Personnel

Incident Location

Sheet 1 of 4

# I-81 SOUTHBOUND

### TRAFFIC CONTROL POSTS

Post 1S – Close ramp indicated on map

Post 2S – Facilitate left-turn traffic from US 33 (E Market St) WB onto MLK Jr Way WB

Post 3S – Facilitate left-turn traffic from MLK Jr Way WB onto US 11 (S Main St) SB

Post 4S – Facilitate left-turn traffic from US 11 (S Main St) SB onto Rte 253 (Port Republic Rd) SB

Post 5S – Facilitate left-turn traffic from US 11 (S Valley Pk) SB onto Rte 257/Rte 628 (Friedens Church Rd)

### **DETOUR ROUTING INSTRUCTIONS**

- Take Exit 247 to US 33 (E Market St) WB
- Continue along US 33 (E Market St) for 0.1 mi.
- Turn LEFT onto MLK Jr Way WB
- Continue along MLK Jr Way for 1.2 mi.
- Turn LEFT onto US 11 (N Valley Pk) SB
- For car traffic:
  - o Continue along US 11 (S Main St) for 0.6 mi.
  - o Turn LEFT on Rte 253 (Port Republic Rd) SB
  - Continue along Rte 253 (Port Republic Rd) for 0.5 mi.
  - o Take RIGHT exit for the I-81 SB access ramp
- For truck traffic:
  - o Continue along US 11 (S Main St) for 3.2 mi.
  - Turn LEFT onto Rte 257/Rte 628 (Friedens Church Rd) EB
  - Continue along Rte 257/Rte 628 (Friedens Church Rd) for 0.8 mi.
  - o Take RIGHT exit for the I-81 SB access ramp

### CHANGEABLE MESSAGE SIGNS\*\*\*\*

PCMS; I-81 SB, 1.0 mi. prior to Exit 247 Page 1: ROAD | CLOSED | AHEAD Page 2: FOLLOW | DETOUR

PCMS; I-81 SB, 2.0 mi. prior to Exit 251 Page 1: ACCIDENT | ROAD | CLOSED

Page 2: USE | ALT | ROUTE

PCMS-SB; US 11 SB, 0.25 mi. prior to Rte 253

Page 1: TRUCKS | STAY ON | US 11 S

## **I-81 NORTHBOUND**

TRAFFIC CONTROL POSTS

Post 1N - Close ramp indicated on map

Post 2N – Facilitate left-turn traffic from Rte 726 (Stone Spring Rd) EB onto US 33 (E Market St) WB

## **DETOUR ROUTING INSTRUCTIONS**

- Take Exit 243 to US 11 (S Main St)
- Turn RIGHT onto US 11 (S Main St) NB
- For normal car/truck traffic:
  - o Continue along US 11 (S Main St) for 1.4 mi.
  - o Turn RIGHT onto Rte 726 (Stone Spring Rd) EB
  - Continue along Rte 726 (Stone Spring Rd) for 4.0 mi.
  - o Turn LEFT onto US 33 (E Market St) WB
  - o Continue along US 33 (E Market St) for 1.9 mi.
  - o Take RIGHT exit for the I-81 NB access ramp
- For car traffic (under stringent situation):
  - o Continue along US 11 (S Main St) for 7.5 mi.
  - o Turn RIGHT for the I-81 access ramps
  - o Keep STRAIGHT for the I-81 NB access ramp

### CHANGEABLE MESSAGE SIGNS\*\*\*\*

PCMS; I-81 NB, 1.0 mi. prior to Exit 243

Page 1: ROAD | CLOSED | AHEAD

Page 2: FOLLOW | DETOUR

CMS ST-I-81 N 230; I-81 NB at MM 230.0

Page 1: ACCIDENT | ROAD CLOSED | AT EXIT 245

Page 2: USE | ALTERNATE | ROUTE

PCMS-NB; US 11 NB, 0.25 mi. prior to Rte 726 (deploy

under stringent situation)

Page 1: CARS | STAY ON | US 11 N Page 2: TRUCKS | NEXT | RIGHT

### **COORDINATING AGENCIES**

VDOT TOC, Staunton	Harrisonburg Public Works	
VSP Division 2		
Harrisonburg and Rockingham ECC		











Sheet 2 of 4

Intersection	Operated By	Control Type*	Operation Type**
Rte 257 (Friedens Church Rd) @ I-81 SB (on/off ramp)	VDOT	Remote	С
Rte 257 (Dinkel Ave) @ US 11 (S Main St)	VDOT	Remote	U
US 11 (S Main St) @ Rte 704 (Oakwood Dr)	VDOT	On-Site	U
US 11 (S Main St) @ Covenant Dr	City of Harrisonburg	Remote	С
US 11 (S Main St) @ Pleasant Valley Rd	City of Harrisonburg	Remote	С
US 11 (S Main St) @ W Mosby Rd	City of Harrisonburg	Remote	С
US 11 (S Main St) @ Rte 726 (Stone Spring Rd)	City of Harrisonburg	Remote	С
US 11 (S Main St) @ Pleasant Hill Rd	City of Harrisonburg	Remote	С
US 11 (S Main St) @ South Ave	City of Harrisonburg	Remote	С
US 11 (S Main St) @ Rte 253 (Maryland Ave)	City of Harrisonburg	Remote	С
Rte 253 (Maryland Ave) @ I-81 SB (on/off ramp)	City of Harrisonburg	Remote	С
US 11 (S Main St) @ Warsaw Ave	City of Harrisonburg	Remote	С
US 11 (S Main St) @ Grace St	City of Harrisonburg	Remote	С
US 11 (S Main St) @ MLK Jr Way	City of Harrisonburg	Remote	С
US 11 (S Main St) @ E Bruce St	City of Harrisonburg	Remote	С
US 11 (S Main St) @ E Water St	City of Harrisonburg	Remote	С
US 11 (S Main St) @ US 33 (E Market St)	City of Harrisonburg	Remote	С
US 11 (N Main St) @ E Elizabeth St	City of Harrisonburg	Remote	С
US 11 (N Main St) @ E Wolfe St	City of Harrisonburg	Remote	С
US 11 (N Main St) @ E Gay St	City of Harrisonburg	Remote	С
US 11 (N Main St) @ N Liberty St	City of Harrisonburg	Remote	С
US 11 (N Main St) @ N Mason St	City of Harrisonburg	Remote	С
US 11 (N Main St) @ Washington St	City of Harrisonburg	Remote	С
US 11 (N Main St) @ Kenworth Ln	City of Harrisonburg	Remote	С
MLK Jr Way @ S Mason Ct	City of Harrisonburg	Remote	С
MLK Jr Way @ Paul St	City of Harrisonburg	Remote	С
MLK Jr Way @ Mountain View Dr	City of Harrisonburg	Remote	С
MLK Jr Way @ US 33 (E Market St)	City of Harrisonburg	Remote	С
US 33 (E Market St) @ Burgess Rd	City of Harrisonburg	Remote	С
US 33 (E Market St) @ University Blvd	City of Harrisonburg	Remote	С
US 33 (E Market St) @ Country Club Rd	City of Harrisonburg	Remote	С
US 33 (E Market St) @ Evelyn Byrd Ave	City of Harrisonburg	Remote	С
US 33 (E Market St) @ Chestnut Ridge Rd	City of Harrisonburg	Remote	С
US 33 (E Market St) @ Boyers Rd	VDOT	Remote	U
US 33 (E Market St) @ Rte 726 (Stone Spring Rd)	VDOT	Remote	U
Rte 726 (Stone Spring Rd) @ Reservoir St	VDOT	Remote	U
Rte 726 (Stone Spring Rd) @ Rte 253 (Port Republic Rd)	VDOT	On-Site	U
Rte 726 (Stone Spring Rd) @ Peach Grove Ave	VDOT	Remote	U
Rte 726 (Stone Spring Rd) @ Beery Rd	City of Harrisonburg	Remote	С

<sup>\*</sup> Control Type: Remote or On-Site

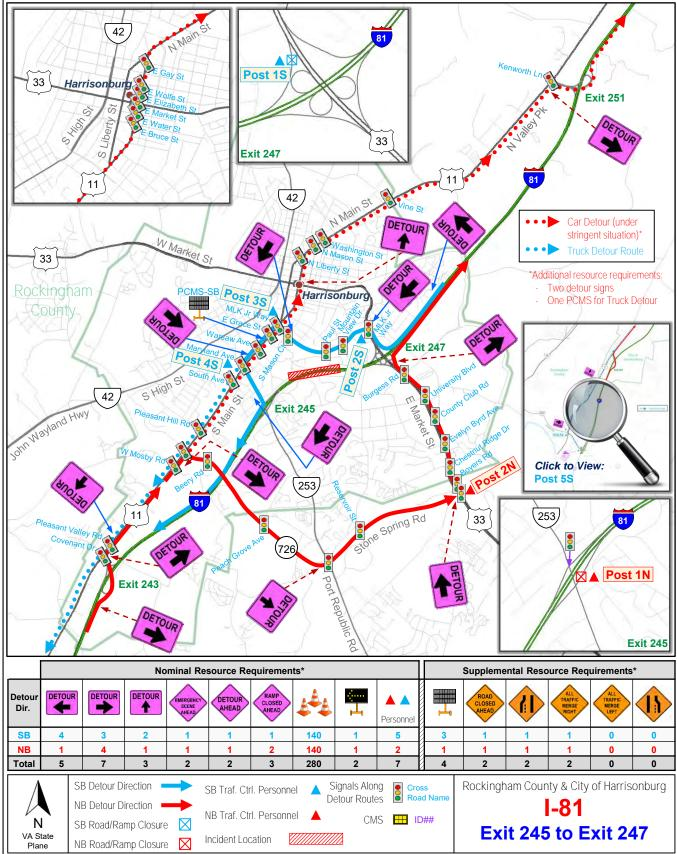








<sup>\*\*</sup> C = Coordinated; U = Uncoordinated; TBC = Time-Base Coordinated









Detour Routes

CMS

**Ⅲ** ID##



**I-81** 

**Exit 245 to Exit 247** 





NB Traf. Ctrl. Personnel

Incident Location

NB Detour Direction

SB Road/Ramp Closure

NB Road/Ramp Closure

Ν

VA State

Plane

## **I-81 NORTHBOUND I-81 SOUTHBOUND** TRAFFIC CONTROL POSTS TRAFFIC CONTROL POSTS Post 1S – Facilitate left-turn traffic from I-81 SB off-ramp Post 1N – Close ramp indicated on map onto US 11 (N Valley Pk) SB Post 2S – Facilitate left-turn traffic from US 11 (S Main St) SB onto Rte 253 (Port Republic Rd) SB Post 3S – Facilitate left-turn traffic from US 11 (S Valley Pk) SB onto Rte 257/Rte 628 (Friedens Church Rd) EB **DETOUR ROUTING INSTRUCTIONS** DETOUR ROUTING INSTRUCTIONS • Take Exit 251 to US 11 (N Valley Pk) • Take Exit 243 to US 11 (S Main St) Turn LEFT onto US 11 (N Valley Pk) SB • Turn RIGHT onto US 11 (S Main St) NB • Continue along US 11 (N Valley Pk) for 3.7 mi. • Continue along US 11 (S Main St) for 7.5 mi. • Turn RIGHT onto E Gay St WB • Turn RIGHT for the I-81 access ramps • Continue along E Gay St for 0.1 mi. Merge LEFT for the I-81 NB access ramp Turn LEFT onto Rte 42 (S High St) SB • Continue along Rte 42 (S High St) for 1.1 mi. • Turn LEFT onto Rte 253 (Port Republic Rd) SB • Continue along Rte 253 (Port Republic Rd) for 0.9 mi. • Turn RIGHT onto I-81 SB access ramp CHANGEABLE MESSAGE SIGNS\*\*\*\* CHANGEABLE MESSAGE SIGNS\*\*\*\* PCMS; I-81 SB, 1.0 mi. prior to Exit 251 PCMS; I-81 NB, 1.0 mi. prior to Exit 243 Page 1: ROAD | CLOSED | AHEAD Page 1: ROAD | CLOSED | AHEAD

Page 2: FOLLOW | DETOUR

PCMS; I-81 SB, 5.0 mi. prior to Exit 251 Page 1: ACCIDENT | ROAD | CLOSED

Page 2: DETOUR | AHEAD

PCMS-SB; US 11 SB, 0.25 mi. prior to Rte 253 Page 1: TRUCKS | STAY ON | US 11 S

Page 2: FOLLOW | DETOUR

CMS ST-I-81 N 230; I-81 NB at MM 230.0

Page 1: ACCIDENT | ROAD CLOSED | AT EXIT 247

Page 2: USE | ALTERNATE | ROUTE

## COORDINATING AGENCIES

VDOT TOC, Staunton	Harrisonburg Public Works	
VSP Division 2		
Harrisonburg and Rockingham ECC		









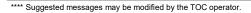
Intersection	Operated By	Control Type*	Operation Type**
Rte 257 (Friedens Church Rd) @ I-81 SB (on/off ramp)	VDOT	Remote	С
Rte 257 (Dinkel Ave) @ US 11 (S Main St)	VDOT	Remote	U
US 11 (S Main St) @ Rte 704 (Oakwood Dr)	VDOT	On-Site	U
US 11 (S Main St) @ Covenant Dr	City of Harrisonburg	Remote	С
US 11 (S Main St) @ Pleasant Valley Rd	City of Harrisonburg	Remote	С
US 11 (S Main St) @ W Mosby Rd	City of Harrisonburg	Remote	С
US 11 (S Main St) @ Rte 726 (Stone Spring Rd)	City of Harrisonburg	Remote	С
US 11 (S Main St) @ Pleasant Hill Rd	City of Harrisonburg	Remote	С
US 11 (S Main St) @ South Ave	City of Harrisonburg	Remote	С
US 11 (S Main St) @ Rte 253 (Maryland Ave)	City of Harrisonburg	Remote	С
Rte 253 (Maryland Ave) @ I-81 SB (on/off ramp)	City of Harrisonburg	Remote	С
US 11 (S Main St) @ Warsaw Ave	City of Harrisonburg	Remote	С
US 11 (S Main St) @ Grace St	City of Harrisonburg	Remote	С
US 11 (S Main St) @ MLK Way Jr	City of Harrisonburg	Remote	С
US 11 (S Main St) @ US 33 (W Market St)	City of Harrisonburg	Remote	С
US 11 (N Main St) @ W Wolfe St	City of Harrisonburg	Remote	С
US 11 (N Main St) @ W Gay St	City of Harrisonburg	Remote	С
US 11 (N Main St) @ N Mason St	City of Harrisonburg	Remote	С
US 11 (N Main St) @ Washington St	City of Harrisonburg	Remote	С
US 11 (N Main St) @ Vine St	City of Harrisonburg	Remote	С
US 11 (N Valley Pk) @ Kenworth Ln	VDOT	On-Site	U
US 11 (S Main St) @ E Bruce St	City of Harrisonburg	Remote	С
US 11 (S Main St) @ E Water St	City of Harrisonburg	Remote	С
US 11 (S Main St) @ US 33 (E Market St)	City of Harrisonburg	Remote	С
US 11 (N Main St) @ E Elizabeth St	City of Harrisonburg	Remote	С
US 11 (N Main St) @ E Wolfe St	City of Harrisonburg	Remote	С
US 11 (N Main St) @ E Gay St	City of Harrisonburg	Remote	С
US 11 (N Main St) @ N Liberty St	City of Harrisonburg	Remote	С
Rte 726 (Stone Spring Rd) @ Beery Rd	City of Harrisonburg	Remote	С
Rte 726 (Stone Spring Rd) @ Peach Grove Ave	VDOT	Remote	U
Rte 726 (Stone Spring Rd) @ Rte 253 (Port Republic Rd)	VDOT	On-Site	U
Rte 726 (Stone Spring Rd) @ Reservoir St	VDOT	Remote	U
Rte 726 (Stone Spring Rd) @ US 33 (E Market St)	VDOT	Remote	U
US 33 (E Market St) @ Boyers Rd	VDOT	Remote	U
US 33 (E Market St) @ Chestnut Ridge Rd	City of Harrisonburg	Remote	С
US 33 (E Market St) @ Evelyn Byrd Ave	City of Harrisonburg	Remote	С
US 33 (E Market St) @ Country Club Rd	City of Harrisonburg	Remote	С
US 33 (E Market St) @ University Blvd	City of Harrisonburg	Remote	С
US 33 (E Market St) @ Burgess Rd	City of Harrisonburg	Remote	С

<sup>\*</sup> Control Type: Remote or On-Site

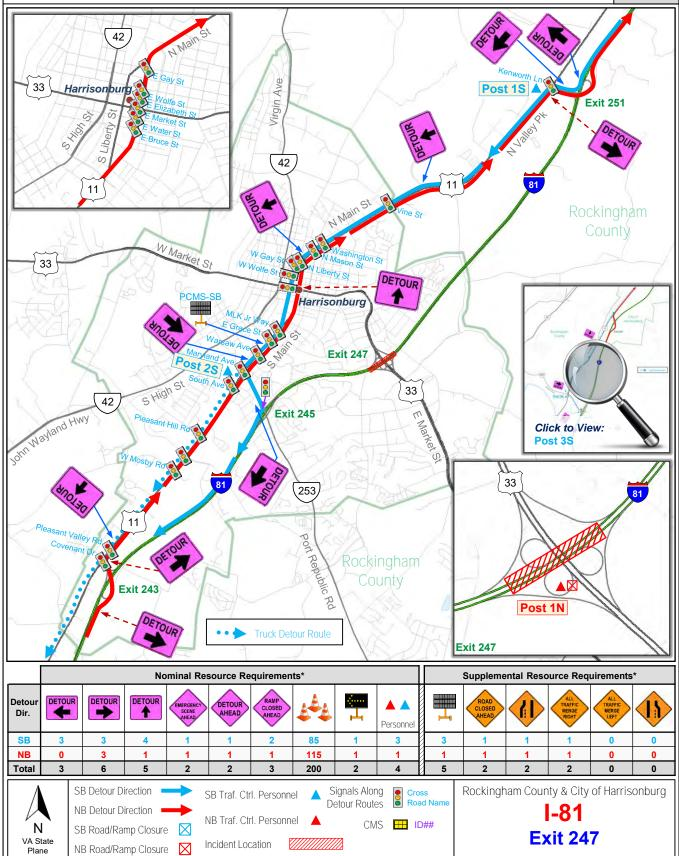








<sup>\*\*</sup> C = Coordinated; U = Uncoordinated; TBC = Time-Base Coordinated















Sheet 1 of 4

## **I-81 SOUTHBOUND**

### TRAFFIC CONTROL POSTS

Post 1S - Close ramp indicated on map

Post 2S – Facilitate left-turn traffic from I-81 SB off-ramp onto US 11 (N Valley Pk) SB

Post 3S – Facilitate left-turn traffic from US 11 (S Main St) SB onto Rte 253 (Port Republic Rd) SB

Post 4S – Facilitate left-turn traffic from US 11 (S Valley Pk) SB onto Rte 257/Rte 628 (Friedens Church Rd) EB

## **DETOUR ROUTING INSTRUCTIONS**

- Take Exit 251 to US 11 (N Valley Pk)
- For car traffic:
  - o Continue along US 11 (S Main St) for 5.1 mi.
  - o Turn LEFT on Rte 253 (Port Republic Rd) SB
  - o Continue along Rte 253 (Port Republic Rd) for 0.5 mi
  - o Take RIGHT exit for the I-81 SB access ramp
- For truck traffic:
  - o Continue along US 11 (S Main St) for 10.8 mi.
  - Turn LEFT onto Rte 257/Rte 628 (Friedens Church Rd) EB
  - Continue along Rte 257/Rte 628 (Friedens Church Rd) for 0.8 mi.
  - o Take RIGHT exit for the I-81 SB access ramp

#### CHANGEABLE MESSAGE SIGNS\*\*\*\*

PCMS; I-81 SB, 1.0 mi. prior to Exit 251 Page 1: ROAD | CLOSED | AHEAD Page 2: FOLLOW | DETOUR

PCMS; I-81 SB, 5.0 mi. prior to Exit 251 Page 1: ACCIDENT | ROAD | CLOSED

Page 2: DETOUR | AHEAD

PCMS-SB; US 11 SB, 0.25 mi. prior to Rte 253
Page 1: TRUCKS | STAY ON | US 11 S

## **I-81 NORTHBOUND**

TRAFFIC CONTROL POSTS

Post 1N – Close ramp indicated on map Post 2N – Close ramp indicated on map

### **DETOUR ROUTING INSTRUCTIONS**

- Take Exit 247 to US 33 (E Market St) WB
- Continue along US 33 (E Market St) for 1.7 mi.
- Turn RIGHT onto US 11 (S Main St) NB
- Continue along US 11 (S Main St) for 3.8 mi.
- Turn RIGHT for the I-81 access ramps
- Merge LEFT for the I-81 NB access ramp

#### CHANGEABLE MESSAGE SIGNS\*\*\*\*

PCMS; I-81 NB, 1.0 mi. prior to Exit 247
Page 1: ROAD | CLOSED | AHEAD
Page 2: FOLLOW | DETOUR
CMS ST-I-81 N 230; I-81 NB at MM 230.0

Page 1: ACCIDENT | ROAD CLOSED | AT EXIT 247

Page 2: USE | ALTERNATE | ROUTE

#### COORDINATING AGENCIES

VDOT TOC, Staunton	Harrisonburg Public Works	
VSP Division 2		
Harrisonburg and Rockingham ECC		









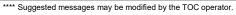
Intersection	Operated By	Control Type*	Operation Type**
Rte 257 (Friedens Church Rd) @ I-81 SB (on/off ramp)	VDOT	Remote	С
Rte 257 (Dinkel Ave) @ US 11 (S Main St)	VDOT	Remote	U
US 11 (S Main St) @ Rte 704 (Oakwood Dr)	VDOT	On-Site	U
US 11 (S Main St) @ Covenant Dr	City of Harrisonburg	Remote	С
US 11 (S Main St) @ Pleasant Valley Rd	City of Harrisonburg	Remote	С
US 11 (S Main St) @ W Mosby Rd	City of Harrisonburg	Remote	С
US 11 (S Main St) @ Rte 726 (Stone Spring Rd)	City of Harrisonburg	Remote	С
US 11 (S Main St) @ Pleasant Hill Rd	City of Harrisonburg	Remote	С
US 11 (S Main St) @ South Ave	City of Harrisonburg	Remote	С
US 11 (S Main St) @ Rte 253 (Maryland Ave)	City of Harrisonburg	Remote	С
Rte 253 (Maryland Ave) @ I-81 SB (on/off ramp)	City of Harrisonburg	Remote	С
US 11 (S Main St) @ Warsaw Ave	City of Harrisonburg	Remote	С
US 11 (S Main St) @ Grace St	City of Harrisonburg	Remote	С
US 11 (S Main St) @ MLK Way Jr	City of Harrisonburg	Remote	С
US 11 (S Main St) @ US 33 (W Market St)	City of Harrisonburg	Remote	С
US 11 (N Main St) @ W Wolfe St	City of Harrisonburg	Remote	С
US 11 (N Main St) @ W Gay St	City of Harrisonburg	Remote	С
US 11 (N Main St) @ N Mason St	City of Harrisonburg	Remote	С
US 11 (N Main St) @ Washington St	City of Harrisonburg	Remote	С
US 11 (N Main St) @ Vine St	City of Harrisonburg	Remote	С
US 11 (N Valley Pk) @ Kenworth Ln	VDOT	On-Site	U
US 11 (S Main St) @ US 33 (E Market St)	City of Harrisonburg	Remote	С
US 33 (E Market St) @ S Mason St	City of Harrisonburg	Remote	С
US 33 (E Market St) @ S Reservoir St	City of Harrisonburg	Remote	С
US 33 (E Market St) @ Vine St	City of Harrisonburg	Remote	С
US 33 (E Market St) @ N Carlton St	City of Harrisonburg	Remote	С
US 11 (N Main St) @ E Elizabeth St	City of Harrisonburg	Remote	С
US 11 (N Main St) @ E Wolfe St	City of Harrisonburg	Remote	С
US 11 (N Main St) @ E Gay St	City of Harrisonburg	Remote	С
US 11 (N Main St) @ N Liberty St	City of Harrisonburg	Remote	С

<sup>\*</sup> Control Type: Remote or On-Site

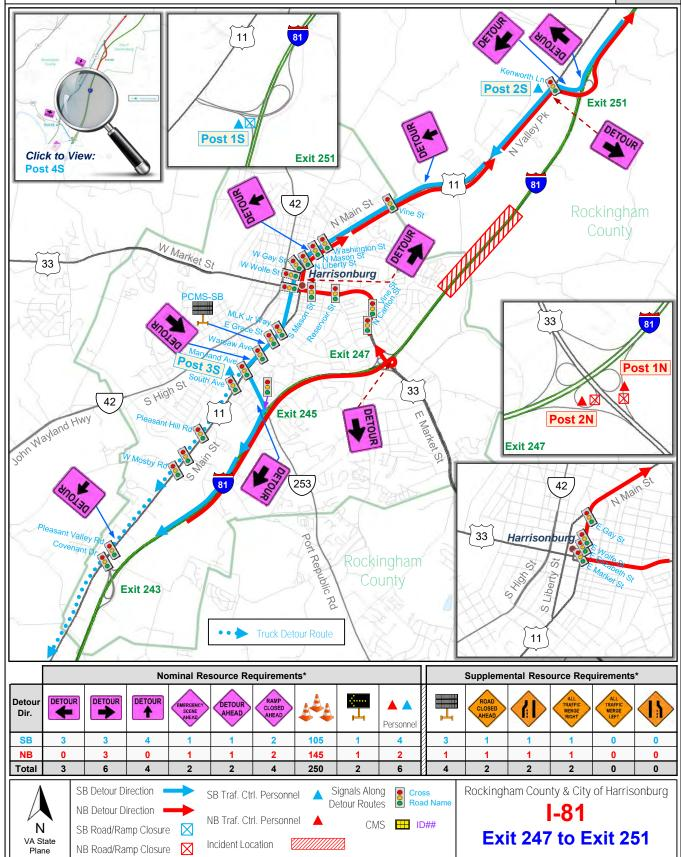








<sup>\*\*</sup> C = Coordinated; U = Uncoordinated; TBC = Time-Base Coordinated















NB Road/Ramp Closure

Plane

### TRAFFIC CONTROL POSTS

Post 1S – Facilitate left-turn traffic from I-81 SB off-ramp onto Rte 259 (Mayland Rd) EB

Post 2S – Facilitate left-turn traffic from US 11 (N Valley Pk) SB onto I-81 SB access ramp

### **DETOUR ROUTING INSTRUCTIONS**

- Take Exit 257 to Rte 259 (Mayland Rd) EB
- Continue along Rte 259 (Mayland Rd) for 400 ft.
- Take immediate RIGHT onto US 11 (N Valley Pk) SB
- Continue along US 11 (N Valley Pk) for 6.8 mi.
- Turn LEFT for the I-81 access ramps
- Merge RIGHT for the I-81 SB access ramp

### **CHANGEABLE MESSAGE SIGNS\*\*\*\***

PCMS; I-81 SB, 1.0 mi. prior to Exit 257 Page 1: ROAD | CLOSED | AHEAD Page 2: FOLLOW | DETOUR

CMS ST-I-81 S 267; I-81 SB at MM 267.0

Page 1: ACCIDENT | ROAD CLOSED | AT EXIT 251

Page 2: USE | ALTERNATE | ROUTE

### **I-81 NORTHBOUND**

TRAFFIC CONTROL POSTS

Post 1N – Close ramp indicated on map Post 2N – Close ramp indicated on map

Post 3N – Facilitate left-turn traffic from US 11 (N Valley Pk) NB onto I-81 NB access ramp

### **DETOUR ROUTING INSTRUCTIONS**

- Take Exit 247 to US 33 (E Market St) WB
- Continue along US 33 (E Market St) for 1.7 mi.
- Turn RIGHT onto US 11 (S Main St) NB
- Continue along US 11 (S Main St) for 10.8 mi.
- Turn LEFT for the I-81 NB access ramp

### CHANGEABLE MESSAGE SIGNS\*\*\*\*

PCMS; I-81 NB, 1.0 mi. prior to Exit 247 Page 1: ROAD | CLOSED | AHEAD Page 2: FOLLOW | DETOUR

CMS ST-I-81 N 230; I-81 NB at MM 230.0

Page 1: ACCIDENT | ROAD CLOSED | AT EXIT 247

Page 2: USE | ALTERNATE | ROUTE

### COORDINATING AGENCIES

	VDOT TOC, Staunton	Harrisonburg Public Works	
	VSP Division 2		
ı	Harrisonburg and Rockingham ECC		

Intersection	Operated By	Control Type*	Operation Type**
US 33 (E Market St) @ N Carlton St	City of Harrisonburg	Remote	С
US 33 (E Market St) @ Vine St	City of Harrisonburg	Remote	С
US 33 (E Market St) @ Reservoir St	City of Harrisonburg	Remote	С
US 33 (E Market St) @ S Mason St	City of Harrisonburg	Remote	С
US 33 (E Market St) @ US 11 (S Main St)	City of Harrisonburg	Remote	С
US 11 (S Main St) @ E Market St	City of Harrisonburg	Remote	С
US 11 (S Main St) @ E Elizabeth St	City of Harrisonburg	Remote	С
US 11 (S Main St) @ E Wolfe St	City of Harrisonburg	Remote	С
US 11 (N Liberty St) @ E Gay St	City of Harrisonburg	Remote	С
US 11 (N Main St) @ N Mason St	City of Harrisonburg	Remote	С
US 11 (N Main St) @ Washington St	City of Harrisonburg	Remote	С
US 11 (N Main St) @ Vine St	City of Harrisonburg	Remote	С
US 11 (N Valley Pk) @ Kenworth Ln	VDOT	On-Site	U
US 11 (N Valley Pk) @ Rte 259 (Mayland Rd)	VDOT	On-Site	U

<sup>\*</sup> Control Type: Remote or On-Site

<sup>\*\*</sup> C = Coordinated; U = Uncoordinated; TBC = Time-Base Coordinated







CMS

**Ⅲ** ID##



**Exit 251** 





Ν

VA State

Plane

SB Road/Ramp Closure

NB Road/Ramp Closure

NB Traf. Ctrl. Personnel

Incident Location

Sheet 1 of 2

### **I-81 SOUTHBOUND**

### **I-81 NORTHBOUND**

#### TRAFFIC CONTROL POSTS TRAFFIC CONTROL POSTS

Post 1S – Facilitate left-turn traffic from I-81 SB off-ramp onto Rte 259 (Mayland Rd) EB

Post 2S - Close ramp indicated on map

Post 3S – Facilitate left-turn traffic from US 11 (N Valley Pk) SB onto I-81 SB access ramp

Post 1N – Close ramp indicated on map Post 2N – Facilitate left-turn traffic from US 11 (N Valley Pk) NB onto I-81 NB access ramp

### **DETOUR ROUTING INSTRUCTIONS**

- Take Exit 257 to Rte 259 (Mayland Rd) EB
- Continue along Rte 259 (Mayland Rd) for 400 ft.
- Take immediate RIGHT onto US 11 (N Valley Pk) SB
- Continue along US 11 (N Valley Pk) for 6.8 mi.
- Turn LEFT for the I-81 access ramps
- Merge RIGHT for the I-81 SB access ramp

### **DETOUR ROUTING INSTRUCTIONS**

- Take Exit 251 to US 11 (N Valley Pk)
- Turn RIGHT onto US 11 (N Valley Pk) NB
- Continue along US 11 (N Valley Pk) for 6.9 mi.
- Turn LEFT for the I-81 NB access ramp

#### CHANGEABLE MESSAGE SIGNS\*\*\*\*

PCMS; I-81 SB, 1.0 mi. prior to Exit 257 Page 1: ROAD | CLOSED | AHEAD Page 2: FOLLOW | DETOUR

CMS ST-I-81 S 267; I-81 SB at MM 267.0

Page 1: ACCIDENT | ROAD CLOSED | AT EXIT 251

Page 2: USE | ALTERNATE | ROUTE

#### CHANGEABLE MESSAGE SIGNS\*\*\*\*

PCMS; I-81 NB, 1.0 mi. prior to Exit 247 Page 1: ROAD | CLOSED | AHEAD Page 2: FOLLOW | DETOUR

CMS ST-I-81 N 230; I-81 NB at MM 230.0

Page 1: ACCIDENT | ROAD CLOSED | AT EXIT 247

Page 2: USE | ALTERNATE | ROUTE

### COORDINATING AGENCIES

VDOT TOC, Staunton	
VSP Division 2	
Harrisonburg and Rockingham ECC	

Intersection	Operated By	Control Type*	Operation Type**
US 11 (N Valley Pk) @ Kenworth Ln	VDOT	On-Site	U
US 11 (N Valley Pk) @ Rte 259 (Mayland Rd)	VDOT	On-Site	U

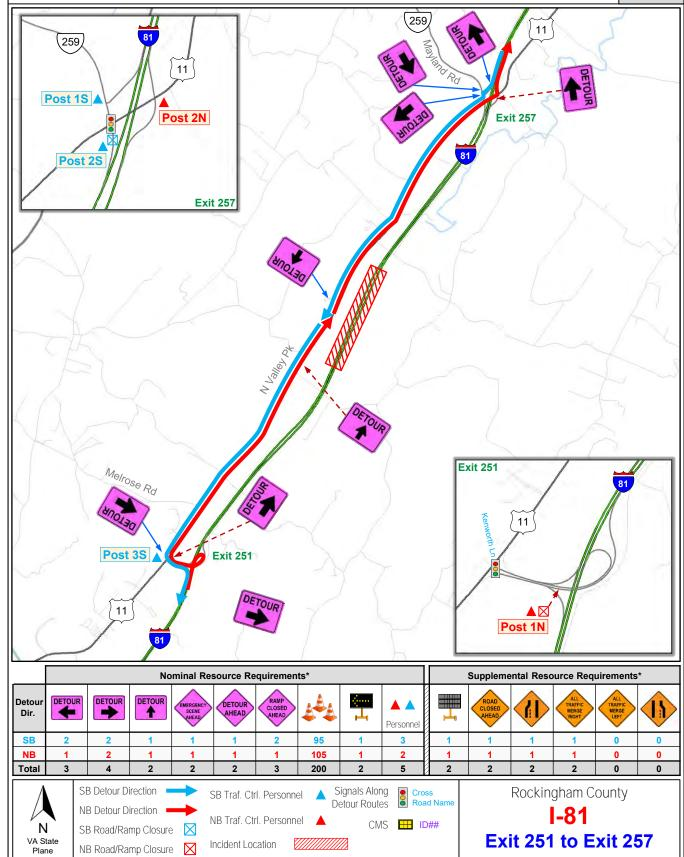
<sup>\*</sup> Control Type: Remote or On-Site







<sup>\*\*</sup> C = Coordinated; U = Uncoordinated; TBC = Time-Base Coordinated









# **BETWEEN RAMPS AT EXIT 257 INCIDENT DETOUR PLAN**

# 1 of 2

### I-81 SOUTHBOUND

## TRAFFIC CONTROL POSTS

Post 1S – Facilitate thru traffic from the I-81 SB off-ramp onto Rte 259 (Mayland Rd) EB

### **DETOUR ROUTING INSTRUCTIONS**

- Take Exit 257 to US 11 (N Valley Pk)
- Turn LEFT onto Rte 259 (Mayland Rd) EB
- Proceed STRAIGHT onto I-81 SB access ramp

### CHANGEABLE MESSAGE SIGNS\*\*\*\*

PCMS; I-81 SB, 1.0 mi. prior to Exit 257 Page 1: ROAD | CLOSED | AHEAD Page 2: FOLLOW | DETOUR

PCMS; I-81 SB, 3.0 mi. prior to Exit 257 Page 1: ACCIDENT | ROAD | CLOSED

Page 2: DETOUR | AHEAD

CMS ST-I-81 S 267; I-81 SB at MM 267.0

Page 1: ACCIDENT | ROAD CLOSED | AT EXIT 257

Page 2: DETOUR | AHEAD

### I-81 NORTHBOUND

TRAFFIC CONTROL POSTS

Post 1N – Facilitate thru traffic from the I-81 NB off-ramp

### **DETOUR ROUTING INSTRUCTIONS**

Take Exit 257 to US 11 (N Valley Pk)

onto I-81 NB on-ramp

Proceed STRAIGHT onto I-81 NB access ramp

### CHANGEABLE MESSAGE SIGNS\*\*\*\*

PCMS; I-81 NB, 1.0 mi. prior to Exit 257 Page 1: ROAD | CLOSED | AHEAD Page 2: FOLLOW | DETOUR

PCMS; I-81 NB, 3.0 mi. prior to Exit 257 Page 1: ACCIDENT | ROAD | CLOSED

Page 2: DETOUR | AHEAD

### **COORDINATING AGENCIES**

VDOT TOC, Staunton	
VSP Division 2	
Harrisonburg and Rockingham ECC	

Intersection	Operated By	Control Type*	Operation Type**
US 11 (N Valley Pk) @ Rte 259 (Mayland Rd)	VDOT	On-Site	U

<sup>\*</sup> Control Type: Remote or On-Site







<sup>\*\*</sup> C = Coordinated; U = Uncoordinated; TBC = Time-Base Coordinated



**Exit 257** 





Incident Location

SB Road/Ramp Closure

NB Road/Ramp Closure

Ν

VA State

Plane

### TRAFFIC CONTROL POSTS

Post 1S – Close ramp indicated on map and manage traffic at ramp location

Post 2S – Facilitate left-turn traffic from Rte 211 (New Market Rd) WB onto Rte 42 (Timber Way) SB

Post 3S – Manage traffic at indicated location on map

### **I-81 NORTHBOUND**

### TRAFFIC CONTROL POSTS

Post 1N – Close ramp indicated on map and manage traffic at ramp location

Post 2N – Facilitate left-turn traffic from US 11 (N Valley Pk) NB onto Rte 730 (Caverns Rd) WB

Posts 3N-5N – Manage traffic at indicated locations on map

### **DETOUR ROUTING INSTRUCTIONS**

- Take Exit 264 to Rte 211 (New Market Rd) WB
- Continue along Rte 211 (New Market Rd) for 5.6 mi.
- Turn LEFT onto Rte 42 (Timber Way) SB
- Continue along Rte 42 (Timber Way) for 1.9 mi.
- Turn slight LEFT onto Rte 259 (Mayland Rd) EB
- Continue along Rte 259 (Mayland Rd) for 3.9 mi.
- Proceed STRAIGHT for the I-81 SB access ramp

### **DETOUR ROUTING INSTRUCTIONS**

- Take Exit 257 to US 11 (N Valley Pk) NB
- Continue along US 11 (N Valley Pk) for 11.3 mi.
- Turn LEFT onto Rte 730 (Caverns Rd) WB
- Continue along Rte 730 (Caverns Rd) for 0.4 mi.
- Turn RIGHT for the I-81 NB access ramp

### CHANGEABLE MESSAGE SIGNS\*\*\*\*

PCMS; I-81 SB, 1.0 mi. prior to Exit 269
Page 1: ROAD | CLOSED | AHEAD
Page 2: FOLLOW | DETOUR

PCMS; I-81 SB, 1.0 mi. prior to Exit 273
Page 1: ACCIDENT | ROAD | CLOSED

Page 2: USE | ALT | ROUTE

### CHANGEABLE MESSAGE SIGNS\*\*\*\*

PCMS; I-81 NB, 1.0 mi. prior to Exit 257
Page 1: ROAD | CLOSED | AHEAD
Page 2: FOLLOW | DETOUR

PCMS; I-81 NB, 5.0 mi. prior to Exit 257 Page 1: ACCIDENT | ROAD | CLOSED

Page 2: DETOUR | AHEAD

### **COORDINATING AGENCIES**

VDOT TOC, Staunton	Harrisonburg and Rockingham ECC	
VSP Division 2		
Shenandoah County ECC		

Intersection	Operated By	Control Type*	Operation Type**
US 11 (N Valley Pk) @ Rte 259 (Mayland Rd)	VDOT	On-Site	U
US 11 (N Valley Pk) @ Rte 211 (New Market Rd)	VDOT	Remote	С
US 11 (N Valley Pk) @ US 211 (E Lee Hwy)	VDOT	Remote	С
Rte 211 (New Market Rd) @ Rte 42 (S Main St)	VDOT	Remote	С
Rte 42 (Timber Way) @ Rte 800 (American Legion Dr)	VDOT	Remote	С
Rte 42 (Timber Way) @ Granny Smith Dr	VDOT	Remote	С
Rte 42 (Timber Way) @ Rte 259 (E Lee St)	VDOT	On-Site	U
Rte 42 (Timber Way) @ Rte 1421 (E Springbrook Rd)	VDOT	On-Site	U

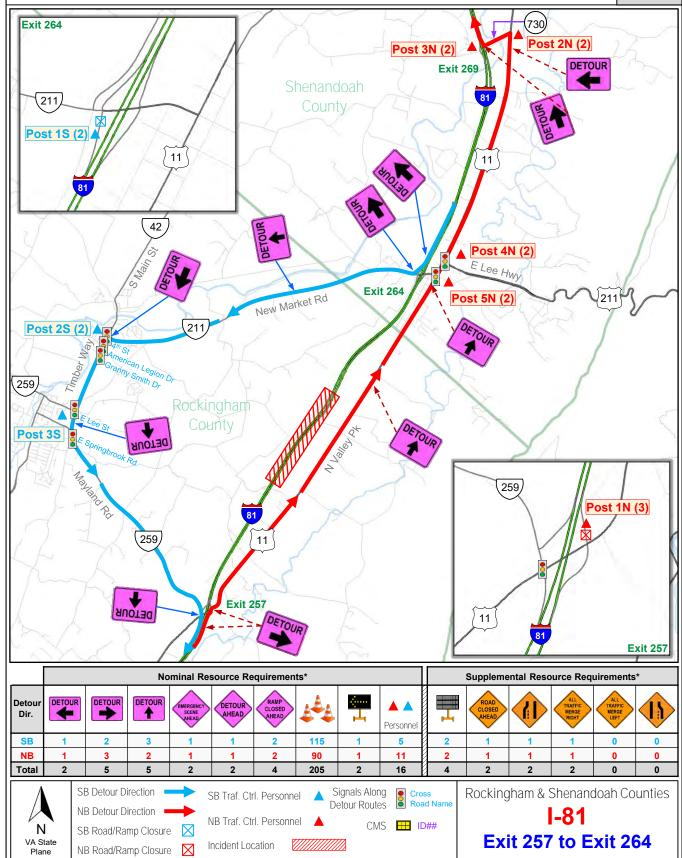
<sup>\*</sup> Control Type: Remote or On-Site







<sup>\*\*</sup> C = Coordinated; U = Uncoordinated; TBC = Time-Base Coordinated









### TRAFFIC CONTROL POSTS

Post 1S – Close ramp indicated on map and facilitate leftturn traffic from I-81 SB off-ramp onto Rte 730 (Caverns Rd) EB

Post 2S – Facilitate left-turn traffic from US 11 (N Valley Pk) SB onto I-81 SB access ramp

Posts 3S & 4S – Manage traffic at indicated locations on map

### **DETOUR ROUTING INSTRUCTIONS**

- Take Exit 269 to Rte 730 (Caverns Rd) EB
- Continue along Rte 730 (Caverns Rd) for 0.6 mi.
- Turn RIGHT onto US 11 (N Valley Pk) SB
- Continue along US 11 (N Valley Pk) for 11.4 mi.
- Turn LEFT for the I-81 SB access ramp

### CHANGEABLE MESSAGE SIGNS\*\*\*\*

PCMS; I-81 SB, 1.0 mi. prior to Exit 269 Page 1: ROAD | CLOSED | AHEAD Page 2: FOLLOW | DETOUR

PCMS; I-81 SB, 1.0 mi. prior to Exit 273
Page 1: ACCIDENT | ROAD | CLOSED

Page 2: USE | ALT | ROUTE

### I-81 NORTHBOUND

TRAFFIC CONTROL POSTS

Post 1N – Close ramp indicated on map and manage traffic

at ramp location

Post 2N – Close ramp indicated on map

Post 3N – Facilitate left-turn traffic from US 11 (N Valley Pk) NB onto Rte 730 (Caverns Rd) WB

Posts 4N-6N – Manage traffic at indicated locations on map

### **DETOUR ROUTING INSTRUCTIONS**

- Take Exit 257 to US 11 (N Valley Pk) NB
- Continue along US 11 (N Valley Pk) for 11.3 mi.
- Turn LEFT onto Rte 730 (Caverns Rd) WB
- Continue along Rte 730 (Caverns Rd) for 0.4 mi.
- Turn RIGHT for the I-81 NB access ramp

### CHANGEABLE MESSAGE SIGNS\*\*\*\*

PCMS; I-81 NB, 1.0 mi. prior to Exit 257 Page 1: ROAD | CLOSED | AHEAD Page 2: FOLLOW | DETOUR

PCMS; I-81 NB, 5.0 mi. prior to Exit 257 Page 1: ACCIDENT | ROAD | CLOSED

Page 2: DETOUR | AHEAD

### COORDINATING AGENCIES

VDOT TOC, Staunton	Harrisonburg and Rockingham ECC	
VSP Division 2		
Shenandoah County ECC		

Intersection	Operated By	Control Type*	Operation Type**
US 11 (N Valley Pk) @ Rte 259 (Mayland Rd)	VDOT	On-Site	U
US 11 (N Valley Pk) @ Rte 211 (New Market Rd)	VDOT	Remote	С
US 11 (N Valley Pk) @ US 211 (E Lee Hwy)	VDOT	Remote	С

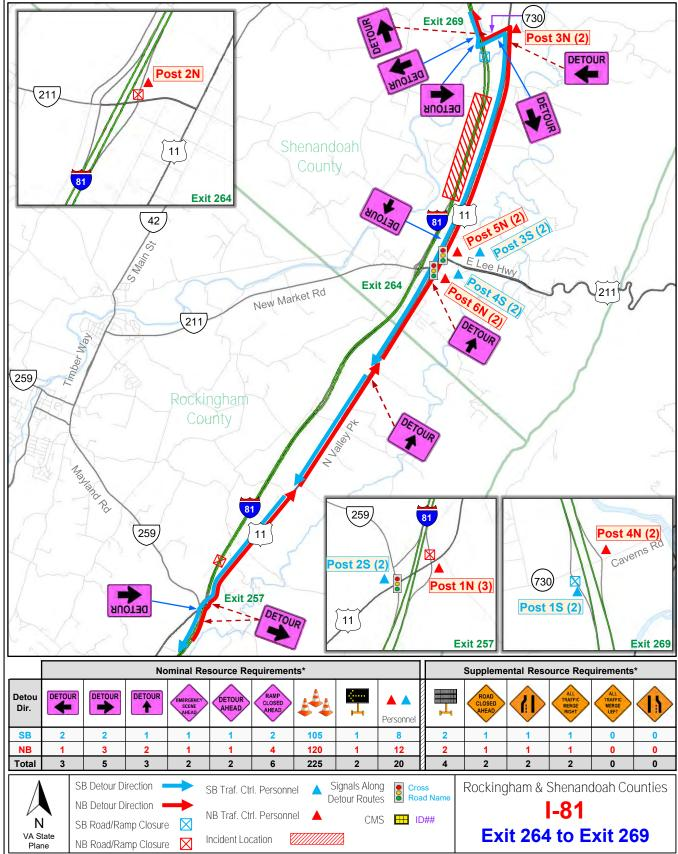
<sup>\*</sup> Control Type: Remote or On-Site







<sup>\*\*</sup> C = Coordinated; U = Uncoordinated; TBC = Time-Base Coordinated









### TRAFFIC CONTROL POSTS

Post 1S – Close ramp indicated on map and facilitate leftturn traffic from I-81 SB off-ramp onto Rte 703 (Mt Jackson Rd) EB

Post 2S – Facilitate left-turn traffic from Rte 730 (Caverns Rd) WB onto I-81 SB access ramp

### **DETOUR ROUTING INSTRUCTIONS**

- Take Exit 273 to Rte 703 (Mt Jackson Rd) EB
- Continue along Rte 703 (Mt Jackson Rd) for 0.4 mi.
- Turn RIGHT onto US 11 (Old Valley Pk) SB
- Continue along US 11 (Old Valley Pk) for 3.9 mi.
- Turn RIGHT onto Rte 730 (Caverns Rd) WB
- Continue along Rte 730 (Caverns Rd) for 0.6 mi.
- Turn LEFT for the I-81 SB access ramp

#### CHANGEABLE MESSAGE SIGNS\*\*\*\*

PCMS; I-81 SB, 1.0 mi. prior to Exit 273 Page 1: ROAD | CLOSED | AHEAD Page 2: FOLLOW | DETOUR

PCMS; I-81 SB, 1.0 mi. prior to Exit 277
Page 1: ACCIDENT | ROAD | CLOSED

Page 2: DETOUR | AHEAD

### **I-81 NORTHBOUND**

Post 1N – Close ramp indicated on map

TRAFFIC CONTROL POSTS

Post 2N – Facilitate left-turn traffic from Rte 730 (Caverns Rd) EB onto US 11 (Old Valley Pk) NB

Post 3N – Facilitate left-turn traffic from US 11 (Old Valley Pk) NB onto Rte 703 (Mt Jackson Rd) WB

### **DETOUR ROUTING INSTRUCTIONS**

- Take Exit 269 to Rte 730 (Caverns Rd) EB
- Continue along Rte 730 (Caverns Rd) for 0.4 mi.
- Turn LEFT onto US 11 (Old Valley Pk) NB
- Continue along US 11 (Old Valley Pk) for 3.9 mi.
- Turn LEFT onto Rte 703 (Mt Jackson Rd) WB
- Continue along Rte 703 (Mt Jackson Rd) for 0.2 mi.
- Turn RIGHT for the I-81 NB access ramp

#### CHANGEABLE MESSAGE SIGNS\*\*\*\*

PCMS; I-81 NB, 1.0 mi. prior to Exit 269
Page 1: ROAD | CLOSED | AHEAD
Page 2: FOLLOW | DETOUR

CMS ST-I-81 N 259; I-81 NB at MM 259.0

Page 1: ACCIDENT | ROAD CLOSED | AT EXIT 269

Page 2: USE | ALTERNATE | ROUTE

### COORDINATING AGENCIES

	VDOT TOC, Staunton	Harrisonburg and Rockingham ECC			
	VSP Division 2				
ı	Shenandoah County ECC				

Intersection	Operated By	Control Type*	Operation Type**
US 11 (Old Valley Pk) @ Rte 703 (Mt Jackson Rd)	VDOT	Remote	U
Rte 211 (New Market Rd) @ Rte 42 (S Main St)	VDOT	Remote	С

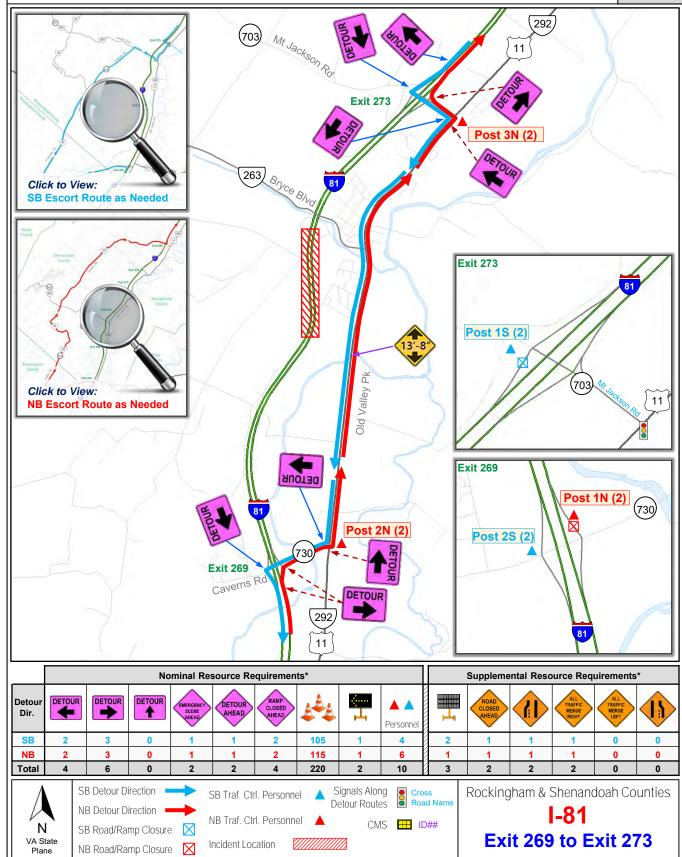
<sup>\*</sup> Control Type: Remote or On-Site







<sup>\*\*</sup> C = Coordinated; U = Uncoordinated; TBC = Time-Base Coordinated









CMS

**Ⅲ** ID##



**Exit 269 to Exit 273** 





Ν

VA State

Plane

SB Road/Ramp Closure

NB Road/Ramp Closure

NB Traf. Ctrl. Personnel

Incident Location

CMS

**Ⅲ** ID##



**Exit 269 to Exit 273** 





Ν

VA State

Plane

SB Road/Ramp Closure

NB Road/Ramp Closure

NB Traf. Ctrl. Personnel

Incident Location

### TRAFFIC CONTROL POSTS

Post 1S – Close ramp indicated on map and manage traffic at ramp location

Post 2S – Facilitate left-turn traffic from Rte 211 (New Market Rd) WB onto Rte 42 (Timber Way) SB

Post 3S – Manage traffic at indicated location on map

### **I-81 NORTHBOUND**

### TRAFFIC CONTROL POSTS

Post 1N – Close ramp indicated on map and manage traffic at ramp location

Post 2N – Facilitate left-turn traffic from US 11 (N Valley Pk) NB onto Rte 730 (Caverns Rd) WB

Posts 3N-5N – Manage traffic at indicated locations on map

#### **DETOUR ROUTING INSTRUCTIONS**

- Take Exit 264 to Rte 211 (New Market Rd) WB
- Continue along Rte 211 (New Market Rd) for 5.6 mi.
- Turn LEFT onto Rte 42 (Timber Way) SB
- Continue along Rte 42 (Timber Way) for 1.9 mi.
- Turn slight LEFT onto Rte 259 (Mayland Rd) EB
- Continue along Rte 259 (Mayland Rd) for 3.9 mi.
- Proceed STRAIGHT for the I-81 SB access ramp

### **DETOUR ROUTING INSTRUCTIONS**

- Take Exit 257 to US 11 (N Valley Pk) NB
- Continue along US 11 (N Valley Pk) for 11.3 mi.
- Turn LEFT onto Rte 730 (Caverns Rd) WB
- Continue along Rte 730 (Caverns Rd) for 0.4 mi.
- Turn RIGHT for the I-81 NB access ramp

### CHANGEABLE MESSAGE SIGNS\*\*\*\*

PCMS; I-81 SB, 1.0 mi. prior to Exit 269 Page 1: ROAD | CLOSED | AHEAD Page 2: FOLLOW | DETOUR

PCMS; I-81 SB, 1.0 mi. prior to Exit 273
Page 1: ACCIDENT | ROAD | CLOSED

Page 2: USE | ALT | ROUTE

### CHANGEABLE MESSAGE SIGNS\*\*\*\*

PCMS; I-81 NB, 1.0 mi. prior to Exit 257
Page 1: ROAD | CLOSED | AHEAD
Page 2: FOLLOW | DETOUR

PCMS; I-81 NB, 5.0 mi. prior to Exit 257 Page 1: ACCIDENT | ROAD | CLOSED

Page 2: DETOUR | AHEAD

### **COORDINATING AGENCIES**

VDOT TOC, Staunton	Harrisonburg and Rockingham ECC	
VSP Division 2		
Shenandoah County ECC		

Intersection	Operated By	Control Type*	Operation Type**
US 11 (N Valley Pk) @ Rte 259 (Mayland Rd)	VDOT	On-Site	U
US 11 (N Valley Pk) @ Rte 211 (New Market Rd)	VDOT	Remote	С
US 11 (N Valley Pk) @ US 211 (E Lee Hwy)	VDOT	Remote	С
Rte 211 (New Market Rd) @ Rte 42 (S Main St)	VDOT	Remote	С
Rte 42 (Timber Way) @ Rte 800 (American Legion Dr)	VDOT	Remote	С
Rte 42 (Timber Way) @ Granny Smith Dr	VDOT	Remote	С
Rte 42 (Timber Way) @ Rte 259 (E Lee St)	VDOT	On-Site	U
Rte 42 (Timber Way) @ Rte 1421 (E Springbrook Rd)	VDOT	On-Site	U

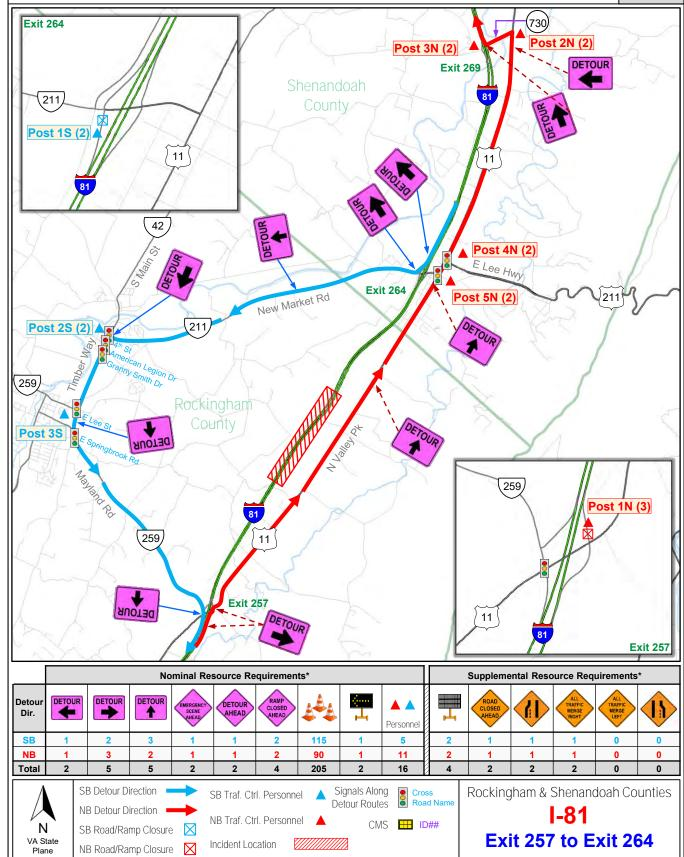
<sup>\*</sup> Control Type: Remote or On-Site







<sup>\*\*</sup> C = Coordinated; U = Uncoordinated; TBC = Time-Base Coordinated









### TRAFFIC CONTROL POSTS

Post 1S – Facilitate thru traffic from the I-81 SB off-ramp onto I-81 SB on-ramp

### **DETOUR ROUTING INSTRUCTIONS**

- Take Exit 264 to Rte 211 (W Old Cross Rd)
- Proceed STRAIGHT onto I-81 SB access ramp

### CHANGEABLE MESSAGE SIGNS\*\*\*\*

PCMS; I-81 SB, 1.0 mi. prior to Exit 264
Page 1: ROAD | CLOSED | AHEAD
Page 2: FOLLOW | DETOUR

CMS ST-I-81 S 267; I-81 SB at MM 267.0

Page 1: ACCIDENT | ROAD CLOSED | AT EXIT 264

Page 2: FOLLOW | DETOUR

### **I-81 NORTHBOUND**

### TRAFFIC CONTROL POSTS

Post 1N – Facilitate thru traffic from the I-81 NB off-ramp onto I-81 NB on-ramp

### **DETOUR ROUTING INSTRUCTIONS**

- Take Exit 264 to Rte 211 (W Old Cross Rd)
- Proceed STRAIGHT onto I-81 NB access ramp

### CHANGEABLE MESSAGE SIGNS\*\*\*\*

PCMS; I-81 NB, 1.0 mi. prior to Exit 264 Page 1: ROAD | CLOSED | AHEAD Page 2: FOLLOW | DETOUR PCMS; I-81 NB, 3.0 mi. prior to Exit 264

Page 1: ACCIDENT | ROAD | CLOSED

Page 2: FOLLOW | DETOUR

CMS ST-I-81 N 259; I-81 NB at MM 259.0

Page 1: ACCIDENT | ROAD CLOSED | AT EXIT 264

Page 2: FOLLOW | DETOUR

### COORDINATING AGENCIES

VDOT TOC, Staunton	
VSP Division 2	
Shenandoah County ECC	













NB Road/Ramp Closure

Plane

Incident Location

### TRAFFIC CONTROL POSTS

Post 1S – Close ramp indicated on map and facilitate leftturn traffic from I-81 SB off-ramp onto Rte 730 (Caverns Rd) EB

Post 2S – Facilitate left-turn traffic from US 11 (N Valley Pk) SB onto I-81 SB access ramp

Posts 3S & 4S – Manage traffic at indicated locations on map

### **DETOUR ROUTING INSTRUCTIONS**

- Take Exit 269 to Rte 730 (Caverns Rd) EB
- Continue along Rte 730 (Caverns Rd) for 0.6 mi.
- Turn RIGHT onto US 11 (N Valley Pk) SB
- Continue along US 11 (N Valley Pk) for 11.4 mi.
- Turn LEFT for the I-81 SB access ramp

### **CHANGEABLE MESSAGE SIGNS\*\*\*\***

PCMS; I-81 SB, 1.0 mi. prior to Exit 269 Page 1: ROAD | CLOSED | AHEAD Page 2: FOLLOW | DETOUR

PCMS; I-81 SB, 1.0 mi. prior to Exit 273
Page 1: ACCIDENT | ROAD | CLOSED

Page 2: USE | ALT | ROUTE

### I-81 NORTHBOUND

### TRAFFIC CONTROL POSTS

Post 1N – Close ramp indicated on map and manage traffic at ramp location

Post 2N – Close ramp indicated on map

Post 3N – Facilitate left-turn traffic from US 11 (N Valley Pk) NB onto Rte 730 (Caverns Rd) WB

Posts 4N-6N – Manage traffic at indicated locations on map

### **DETOUR ROUTING INSTRUCTIONS**

- Take Exit 257 to US 11 (N Valley Pk) NB
- Continue along US 11 (N Valley Pk) for 11.3 mi.
- Turn LEFT onto Rte 730 (Caverns Rd) WB
- Continue along Rte 730 (Caverns Rd) for 0.4 mi.
- Turn RIGHT for the I-81 NB access ramp

### **CHANGEABLE MESSAGE SIGNS\*\*\*\***

PCMS; I-81 NB, 1.0 mi. prior to Exit 257 Page 1: ROAD | CLOSED | AHEAD Page 2: FOLLOW | DETOUR

PCMS; I-81 NB, 5.0 mi. prior to Exit 257 Page 1: ACCIDENT | ROAD | CLOSED

Page 2: DETOUR | AHEAD

### COORDINATING AGENCIES

VDOT TOC, Staunton	Harrisonburg and Rockingham ECC	
VSP Division 2		
Shenandoah County ECC		

Intersection	Operated By	Control Type*	Operation Type**
US 11 (N Valley Pk) @ Rte 259 (Mayland Rd)	VDOT	On-Site	U
US 11 (N Valley Pk) @ Rte 211 (New Market Rd)	VDOT	Remote	С
US 11 (N Valley Pk) @ US 211 (E Lee Hwy)	VDOT	Remote	С

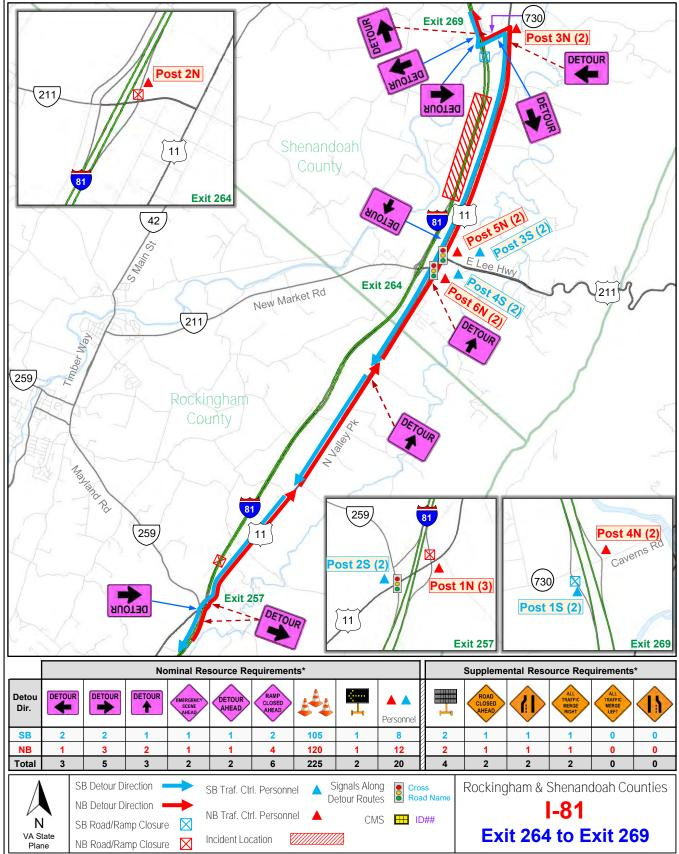
<sup>\*</sup> Control Type: Remote or On-Site







<sup>\*\*</sup> C = Coordinated; U = Uncoordinated; TBC = Time-Base Coordinated









### TRAFFIC CONTROL POSTS

Post 1S – Facilitate thru traffic from the I-81 SB off-ramp onto I-81 SB on-ramp

### **DETOUR ROUTING INSTRUCTIONS**

- Take Exit 269 to Rte 833 (Stonewall Ln)
- Proceed STRAIGHT onto I-81 SB access ramp

### **CHANGEABLE MESSAGE SIGNS\*\*\*\***

PCMS; I-81 SB, 1.0 mi. prior to Exit 269
Page 1: ROAD | CLOSED | AHEAD
Page 2: FOLLOW | DETOUR

PCMS; I-81 SB, 3.0 mi. prior to Exit 269
Page 1: ACCIDENT | ROAD | CLOSED

Page 2: DETOUR | AHEAD

### **I-81 NORTHBOUND**

TRAFFIC CONTROL POSTS

Post 1N – Facilitate thru traffic from the I-81 NB off-ramp onto I-81 NB on-ramp

### **DETOUR ROUTING INSTRUCTIONS**

- Take Exit 269 to Rte 833 (Caverns Rd)
- Proceed STRAIGHT onto I-81 NB access ramp

### **CHANGEABLE MESSAGE SIGNS\*\*\*\***

PCMS; I-81 NB, 1.0 mi. prior to Exit 269 Page 1: ROAD | CLOSED | AHEAD Page 2: FOLLOW | DETOUR

PCMS; I-81 NB, 3.0 mi. prior to Exit 269
Page 1: ROAD | CLOSED | AHEAD

Page 2: DETOUR | AHEAD

CMS ST-I-81 N 259; I-81 NB at MM 259.0

Page 1: ACCIDENT | ROAD CLOSED | AT EXIT 269

Page 2: DETOUR | AHEAD

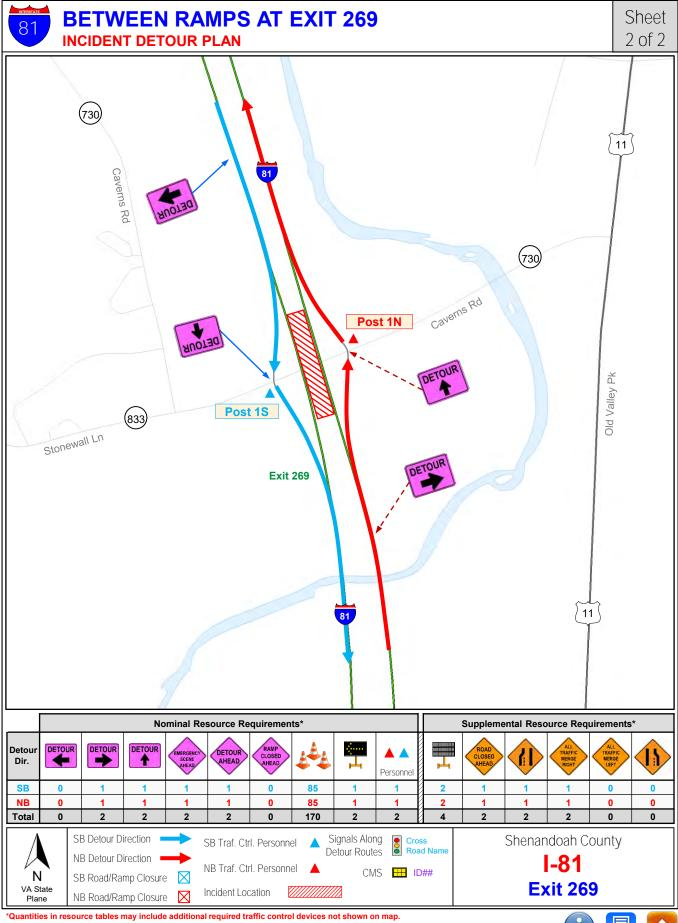
### **COORDINATING AGENCIES**

ı		
	VDOT TOC, Staunton	
	VSP Division 2	
ı	Shenandoah County ECC	















### TRAFFIC CONTROL POSTS

Post 1S – Close ramp indicated on map and facilitate leftturn traffic from I-81 SB off-ramp onto Rte 703 (Mt Jackson Rd) EB

Post 2S – Facilitate left-turn traffic from Rte 730 (Caverns Rd) WB onto I-81 SB access ramp

### **DETOUR ROUTING INSTRUCTIONS**

- Take Exit 273 to Rte 703 (Mt Jackson Rd) EB
- Continue along Rte 703 (Mt Jackson Rd) for 0.4 mi.
- Turn RIGHT onto US 11 (Old Valley Pk) SB
- Continue along US 11 (Old Valley Pk) for 3.9 mi.
- Turn RIGHT onto Rte 730 (Caverns Rd) WB
- Continue along Rte 730 (Caverns Rd) for 0.6 mi.
- Turn LEFT for the I-81 SB access ramp

#### CHANGEABLE MESSAGE SIGNS\*\*\*\*

PCMS; I-81 SB, 1.0 mi. prior to Exit 273 Page 1: ROAD | CLOSED | AHEAD Page 2: FOLLOW | DETOUR

PCMS; I-81 SB, 1.0 mi. prior to Exit 277
Page 1: ACCIDENT | ROAD | CLOSED

Page 2: DETOUR | AHEAD

### **I-81 NORTHBOUND**

### TRAFFIC CONTROL POSTS

Post 1N – Close ramp indicated on map

Post 2N – Facilitate left-turn traffic from Rte 730 (Caverns Rd) EB onto US 11 (Old Valley Pk) NB

Post 3N – Facilitate left-turn traffic from US 11 (Old Valley Pk) NB onto Rte 703 (Mt Jackson Rd) WB

### **DETOUR ROUTING INSTRUCTIONS**

- Take Exit 269 to Rte 730 (Caverns Rd) EB
- Continue along Rte 730 (Caverns Rd) for 0.4 mi.
- Turn LEFT onto US 11 (Old Valley Pk) NB
- Continue along US 11 (Old Valley Pk) for 3.9 mi.
- Turn LEFT onto Rte 703 (Mt Jackson Rd) WB
- Continue along Rte 703 (Mt Jackson Rd) for 0.2 mi.
- Turn RIGHT for the I-81 NB access ramp

#### CHANGEABLE MESSAGE SIGNS\*\*\*\*

PCMS; I-81 NB, 1.0 mi. prior to Exit 269
Page 1: ROAD | CLOSED | AHEAD
Page 2: FOLLOW | DETOUR

CMS ST-I-81 N 259; I-81 NB at MM 259.0

Page 1: ACCIDENT | ROAD CLOSED | AT EXIT 269

Page 2: USE | ALTERNATE | ROUTE

### COORDINATING AGENCIES

- 1			
l	VDOT TOC, Staunton	Harrisonburg and Rockingham ECC	
l	VSP Division 2		
l	Shenandoah County ECC		

Intersection	Operated By	Control Type*	Operation Type**
US 11 (Old Valley Pk) @ Rte 703 (Mt Jackson Rd)	VDOT	Remote	U
Rte 211 (New Market Rd) @ Rte 42 (S Main St)	VDOT	Remote	С

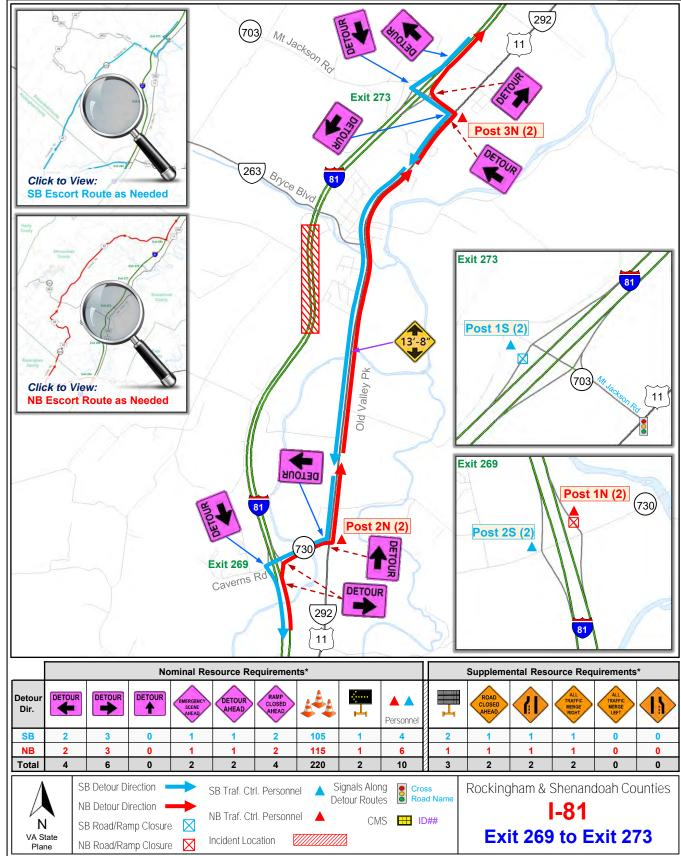
<sup>\*</sup> Control Type: Remote or On-Site







<sup>\*\*</sup> C = Coordinated; U = Uncoordinated; TBC = Time-Base Coordinated









CMS

**Ⅲ** ID##



**Exit 269 to Exit 273** 





Ν

VA State

Plane

SB Road/Ramp Closure

NB Road/Ramp Closure

NB Traf. Ctrl. Personnel

Incident Location

CMS

**Ⅲ** ID##



**Exit 269 to Exit 273** 





Ν

VA State

Plane

SB Road/Ramp Closure

NB Road/Ramp Closure

NB Traf. Ctrl. Personnel

Incident Location

### TRAFFIC CONTROL POSTS

Post 1S – Facilitate thru traffic from the I-81 SB off-ramp onto I-81 SB on-ramp

### **DETOUR ROUTING INSTRUCTIONS**

- Take Exit 273 to Rte 703 (Mt Jackson Rd)
- Proceed STRAIGHT onto I-81 SB access ramp

### CHANGEABLE MESSAGE SIGNS\*\*\*\*

PCMS; I-81 SB, 1.0 mi. prior to Exit 273
Page 1: ROAD | CLOSED | AHEAD
Page 2: FOLLOW | DETOUR

PCMS; I-81 SB, 1.0 mi. prior to Exit 277
Page 1: ACCIDENT | ROAD | CLOSED

Page 2: DETOUR | AHEAD

### **I-81 NORTHBOUND**

### TRAFFIC CONTROL POSTS

Post 1N – Facilitate thru traffic from the I-81 NB off-ramp onto I-81 NB on-ramp

### **DETOUR ROUTING INSTRUCTIONS**

- Take Exit 273 to Rte 703 (Mt Jackson Rd)
- Proceed STRAIGHT onto I-81 NB access ramp

### CHANGEABLE MESSAGE SIGNS\*\*\*\*

PCMS; I-81 NB, 1.0 mi. prior to Exit 273 Page 1: ROAD | CLOSED | AHEAD Page 2: FOLLOW | DETOUR

PCMS; I-81 NB, 3.0 mi. prior to Exit 273 Page 1: ACCIDENT | ROAD | CLOSED

Page 2: DETOUR | AHEAD

CMS ST-I-81 N 259; I-81 NB at MM 259.0

Page 1: ACCIDENT | ROAD CLOSED | AT EXIT 273

Page 2: DETOUR | AHEAD

### **COORDINATING AGENCIES**

1		 
	VDOT TOC, Staunton	
	VSP Division 2	
	Shenandoah County ECC	







CMS Ⅲ ID##



**Exit 273** 





Incident Location

SB Road/Ramp Closure

NB Road/Ramp Closure

Ν

VA State

Plane

### TRAFFIC CONTROL POSTS

Post 1S – Close ramp indicated on map and facilitate leftturn traffic from I-81 SB off-ramp onto Rte 651 (Mt Olive Rd) EB

Post 2S - Close ramp indicated on map

Post 3S - Close ramp indicated on map

Post 4S - Close ramp indicated on map

Post 5S – Facilitate left-turn traffic from Rte 703 (Mt Jackson Rd) WB onto I-81 SB access ramp

Posts 6S, 7S – Manage traffic at indicated locations on map

### **DETOUR ROUTING INSTRUCTIONS**

- Take Exit 291 to Rte 651 (Mt Olive Rd) EB
- Continue along Rte 651 (Mt Olive Rd) for 1.0 mi.
- Turn RIGHT onto US 11 (Old Valley Pk) SB
- Continue along US 11 (Old Valley Pk) for 17.9 mi.
- Turn RIGHT onto Rte 703 (Mt Jackson Rd) WB
- Continue along Rte 703 (Mt Jackson Rd) for 0.4 mi.
- Turn LEFT for the I-81 SB access ramp

### CHANGEABLE MESSAGE SIGNS\*\*\*\*

PCMS; I-81 SB, 1.0 mi. prior to Exit 291 Page 1: ROAD | CLOSED | AHEAD Page 2: FOLLOW | DETOUR

PCMS; I-81 SB, 1.0 mi. prior to Exit 296 Page 1: ACCIDENT | ROAD | CLOSED

Page 2: DETOUR | AHEAD

CMS ST-I-81 S 305; I-81 SB at MM 305.0

Page 1: ACCIDENT | ROAD CLOSED | AT EXIT 291

Page 2: USE | ALTERNATE | ROUTE

### **I-81 NORTHBOUND**

### TRAFFIC CONTROL POSTS

Post 1N - Close ramp indicated on map

Post 2N - Close ramp indicated on map

Post 3N – Facilitate left-turn traffic from Rte 703 (Mt Jackson Rd) EB onto US 11 (Old Valley Pk) NB

Post 4N – Facilitate left-turn traffic from US 11 (Old Valley Pk) NB onto Rte 651 (Mt Olive Rd) WB

Posts 5N, 6N – Manage traffic at indicated locations on map

### DETOUR ROUTING INSTRUCTIONS

- Take Exit 273 to Rte 703 (Mt Jackson Rd) EB
- Continue along Rte 703 (Mt Jackson Rd) for 0.3 mi.
- Turn LEFT onto US 11 (Old Valley Pk) NB
- Continue along US 11 (Old Valley Pk) for 17.9 mi.
- Turn LEFT onto Rte 651 (Mt Olive Rd) WB
- Continue along Rte 651 (Mt Olive Rd) for 0.8 mi.
- Turn RIGHT for the I-81 NB access ramp

### CHANGEABLE MESSAGE SIGNS\*\*\*\*

PCMS; I-81 NB, 1.0 mi. prior to Exit 273
Page 1: ROAD | CLOSED | AHEAD
Page 2: FOLLOW | DETOUR

PCMS; I-81 NB, 2.5 mi. prior to Exit 273 Page 1: ACCIDENT | CLOSED | AHEAD

Page 2: DETOUR | AHEAD

CMS ST-I-81 N 259; I-81 NB at MM 259.0

Page 1: ACCIDENT | ROAD CLOSED | AT EXIT 273

Page 2: USE | ALTERNATE | ROUTE

### **COORDINATING AGENCIES**

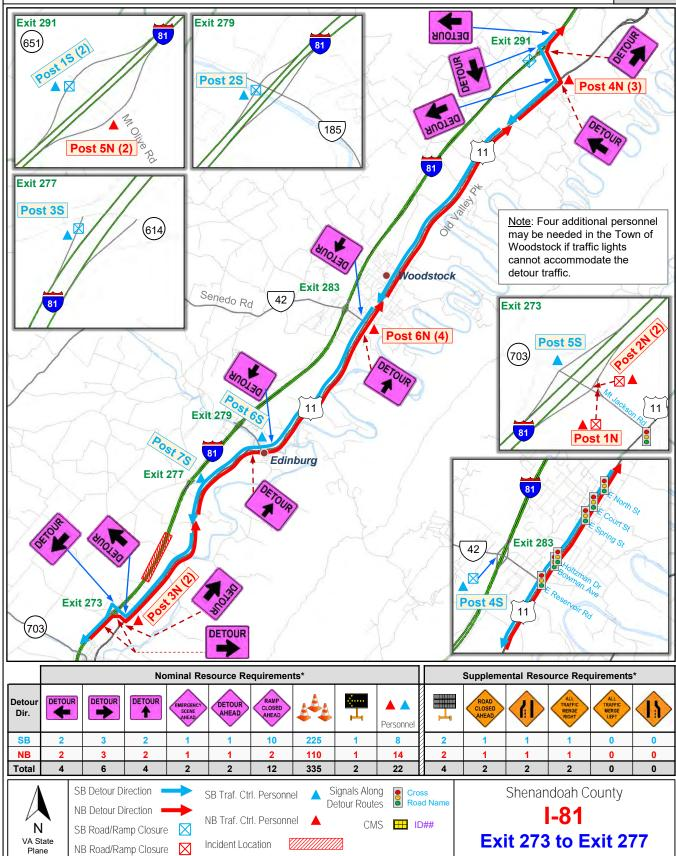
VDOT TOC, Staunton	
VSP Division 2	
Shenandoah County ECC	

Intersection	Operated By	Control Type*	Operation Type**
US 11 (Old Valley Pk) @ Rte 703 (Mt Jackson Rd)	VDOT	Remote	U
US 11 (Old Valley Pk) @ Rte 42 (E Reservoir Rd)	VDOT	Remote	С
US 11 (Old Valley Pk) @ Bowman Ave	VDOT	On-Site	U
US 11 (Old Valley Pk) @ E Spring St	VDOT	Remote	С
US 11 (Old Valley Pk) @ E Court St	VDOT	Remote	С
US 11 (Old Valley Pk) @ E North St	VDOT	Remote	С















### TRAFFIC CONTROL POSTS

Post 1S – Close ramp indicated on map and facilitate leftturn traffic from I-81 SB off-ramp onto Rte 651 (Mt Olive Rd) EB

Post 2S - Close ramp indicated on map

Post 3S - Close ramp indicated on map

Post 4S – Facilitate left-turn traffic from Rte 703 (Mt Jackson Rd) WB onto I-81 SB access ramp

Posts 5S, 6S – Manage traffic at indicated locations on map

### **DETOUR ROUTING INSTRUCTIONS**

- Take Exit 291 to Rte 651 (Mt Olive Rd) EB
- Continue along Rte 651 (Mt Olive Rd) for 1.0 mi.
- Turn RIGHT onto US 11 (Old Valley Pk) SB
- Continue along US 11 (Old Valley Pk) for 17.9 mi.
- Turn RIGHT onto Rte 703 (Mt Jackson Rd) WB
- Continue along Rte 703 (Mt Jackson Rd) for 0.4 mi.
- Turn LEFT for the I-81 SB access ramp

### CHANGEABLE MESSAGE SIGNS\*\*\*\*

PCMS; I-81 SB, 1.0 mi. prior to Exit 291
Page 1: ROAD | CLOSED | AHEAD
Page 2: FOLLOW | DETOUR

PCMS; I-81 SB, 1.0 mi. prior to Exit 296
Page 1: ACCIDENT | ROAD | CLOSED

Page 2: DETOUR | AHEAD

CMS ST-I-81 S 305; I-81 SB at MM 305.0

Page 1: ACCIDENT | ROAD CLOSED | AT EXIT 291

Page 2: USE | ALTERNATE | ROUTE

### **I-81 NORTHBOUND**

TRAFFIC CONTROL POSTS

Post 1N – Close ramp indicated on map

Post 2N – Close ramp indicated on map and manage traffic at ramp location

Post 3N – Facilitate left-turn traffic from Rte 703 (Mt Jackson Rd) EB onto US 11 (Old Valley Pk) NB

Post 4N – Facilitate left-turn traffic from US 11 (Old Valley Pk) NB onto Rte 651 (Mt Olive Rd) WB

Posts 5N, 6N – Manage traffic at indicated locations on map

#### DETOUR ROUTING INSTRUCTIONS

- Take Exit 273 to Rte 703 (Mt Jackson Rd) EB
- Continue along Rte 703 (Mt Jackson Rd) for 0.3 mi.
- Turn LEFT onto US 11 (Old Valley Pk) NB
- Continue along US 11 (Old Valley Pk) for 17.9 mi.
- Turn LEFT onto Rte 651 (Mt Olive Rd) WB
- Continue along Rte 651 (Mt Olive Rd) for 0.8 mi.
- Turn RIGHT for the I-81 NB access ramp

### CHANGEABLE MESSAGE SIGNS\*\*\*\*

PCMS; I-81 NB, 1.0 mi. prior to Exit 273
Page 1: ROAD | CLOSED | AHEAD
Page 2: FOLLOW | DETOUR

PCMS; I-81 NB, 2.5 mi. prior to Exit 273 Page 1: ACCIDENT | CLOSED | AHEAD

Page 2: DETOUR | AHEAD

CMS ST-I-81 N 259; I-81 NB at MM 259.0

Page 1: ACCIDENT | ROAD CLOSED | AT EXIT 273

Page 2: USE | ALTERNATE | ROUTE

### COORDINATING AGENCIES

VDOT TOC, Staunton	
VSP Division 2	
Shenandoah County ECC	

Intersection	Operated By	Control Type*	Operation Type**
US 11 (Old Valley Pk) @ Rte 703 (Mt Jackson Rd)	VDOT	Remote	U
US 11 (Old Valley Pk) @ Rte 42 (E Reservoir Rd)	VDOT	Remote	С
US 11 (Old Valley Pk) @ Bowman Ave	VDOT	On-Site	U
US 11 (Old Valley Pk) @ E Spring St	VDOT	Remote	С
US 11 (Old Valley Pk) @ E Court St	VDOT	Remote	С
US 11 (Old Valley Pk) @ E North St	VDOT	Remote	С







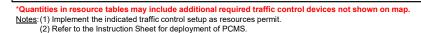
Signals Along

**Detour Routes** 

CMS

Cross

**Ⅲ** ID##



SB Traf. Ctrl. Personnel

NB Traf. Ctrl. Personnel

Incident Location

SB Detour Direction

NB Detour Direction

SB Road/Ramp Closure

NB Road/Ramp Closure

Ν

VA State

Plane



Shenandoah County

**I-81** 

**Exit 277 to Exit 279** 





TRAFFIC CONTROL POSTS

Post 1S – Facilitate thru traffic from the I-81 SB off-ramp onto I-81 SB on-ramp

### **DETOUR ROUTING INSTRUCTIONS**

- Take Exit 279 to Rte 185 (Stoney Creek Rd)
- Proceed STRAIGHT onto I-81 SB access ramp

### **CHANGEABLE MESSAGE SIGNS\*\*\*\***

PCMS; I-81 SB, 1.0 mi. prior to Exit 279
Page 1: ROAD | CLOSED | AHEAD
Page 2: FOLLOW | DETOUR

PCMS; I-81 SB, 3.0 mi. prior to Exit 279
Page 1: ACCIDENT | ROAD | CLOSED

Page 2: DETOUR | AHEAD

### **I-81 NORTHBOUND**

### TRAFFIC CONTROL POSTS

Post 1N – Facilitate thru traffic from the I-81 NB off-ramp onto I-81 NB on-ramp

### **DETOUR ROUTING INSTRUCTIONS**

- Take Exit 279 to Rte 185 (Stoney Creek Rd)
- Proceed STRAIGHT onto I-81 NB access ramp

### CHANGEABLE MESSAGE SIGNS\*\*\*\*

PCMS; I-81 NB, 1.0 mi. prior to Exit 279 Page 1: ROAD | CLOSED | AHEAD Page 2: FOLLOW | DETOUR PCMS; I-81 NB, 1.0 mi. prior to Exit 277

Page 1: ACCIDENT | ROAD | CLOSED

Page 2: DETOUR | AHEAD

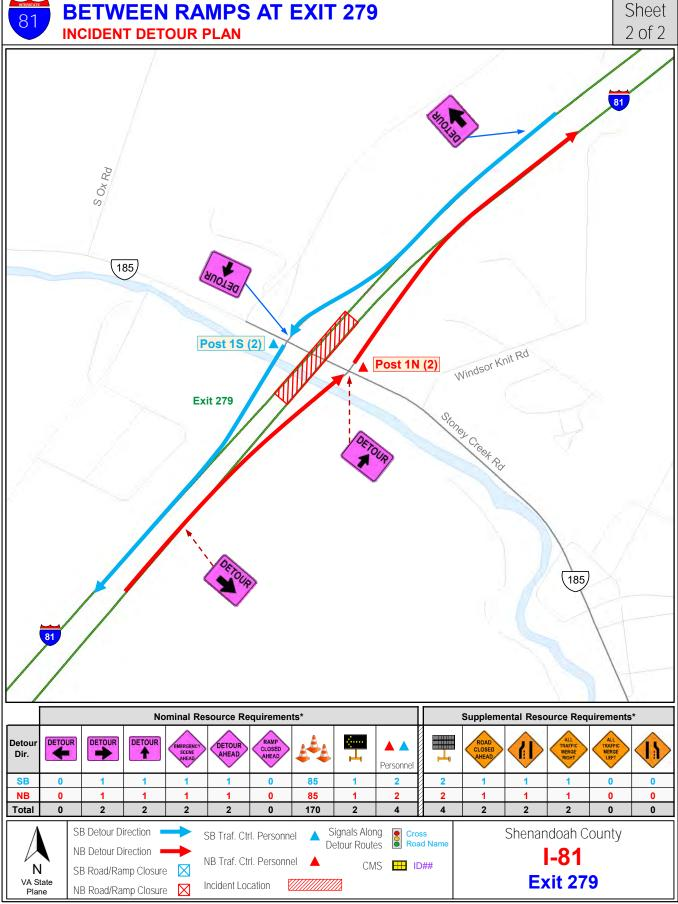
### COORDINATING AGENCIES

VDOT TOC, Staunton	
VSP Division 2	
Shenandoah County ECC	















### TRAFFIC CONTROL POSTS

Post 1S – Close ramp indicated on map and facilitate leftturn traffic from I-81 SB off-ramp onto Rte 651 (Mt Olive Rd) EB

Post 2S - Close ramp indicated on map

Post 3S – Facilitate left-turn traffic from Rte 703 (Mt Jackson Rd) WB onto I-81 SB access ramp

Posts 4S, 5S - Manage traffic at indicated locations on map

## DETOUR ROUTING INSTRUCTIONS

- Take Exit 291 to Rte 651 (Mt Olive Rd) EB
- Continue along Rte 651 (Mt Olive Rd) for 0.1 mi.
- Turn RIGHT onto US 11 (Old Valley Pk) SB
- Continue along US 11 (Old Valley Pk) for 17.9 mi.
- Turn RIGHT onto Rte 703 (Mt Jackson Rd) WB
- Continue along Rte 703 (Mt Jackson Rd) for 0.4 mi.
- Turn LEFT for the I-81 SB access ramp

### CHANGEABLE MESSAGE SIGNS\*\*\*\*

PCMS; I-81 SB, 1.0 mi. prior to Exit 291 Page 1: ROAD | CLOSED | AHEAD Page 2: FOLLOW | DETOUR

PCMS; I-81 SB, 1.0 mi. prior to Exit 296
Page 1: ACCIDENT | ROAD | CLOSED

Page 2: DETOUR | AHEAD

CMS ST-I-81 S 305; I-81 SB at MM 305.0

Page 1: ACCIDENT | ROAD CLOSED | AT EXIT 291

Page 2: USE | ALTERNATE | ROUTE

### **I-81 NORTHBOUND**

TRAFFIC CONTROL POSTS

Post 1N - Close ramp indicated on map

Post 2N – Close ramp indicated on map and manage traffic

at ramp location

Post 3N – Facilitate left-turn traffic from Rte 703 (Mt Jackson

Rd) EB onto US 11 (Old Valley Pk) NB
Post 4N – Facilitate left-turn traffic from US 11 (Old Valley

Pk) NB onto Rte 651 (Mt Olive Rd) WB Post 5N – Close ramp indicated on map

Posts 6N, 7N - Manage traffic at indicated locations on map

### **DETOUR ROUTING INSTRUCTIONS**

- Take Exit 273 to Rte 703 (Mt Jackson Rd) EB
- Continue along Rte 703 (Mt Jackson Rd) for 0.3 mi.
- Turn LEFT onto US 11 (Old Valley Pk) NB
- Continue along US 11 (Old Valley Pk) for 17.9 mi.
- Turn LEFT onto Rte 651 (Mt Olive Rd) WB
- Continue along Rte 651 (Mt Olive Rd) for 0.8 mi.
- Turn RIGHT for the I-81 NB access ramp

### CHANGEABLE MESSAGE SIGNS\*\*\*\*

PCMS; I-81 NB, 1.0 mi. prior to Exit 273 Page 1: ROAD | CLOSED | AHEAD

Page 2: FOLLOW | DETOUR

PCMS; I-81 NB, 2.5 mi. prior to Exit 273
Page 1: ACCIDENT | CLOSED | AHEAD

Page 2: DETOUR | AHEAD

CMS ST-I-81 N 259; I-81 NB at MM 259.0

Page 1: ACCIDENT | ROAD CLOSED | AT EXIT 273

Page 2: USE | ALTERNATE | ROUTE

### **COORDINATING AGENCIES**

VDOT TOC, Staunton	
VSP Division 2	
Shenandoah County ECC	

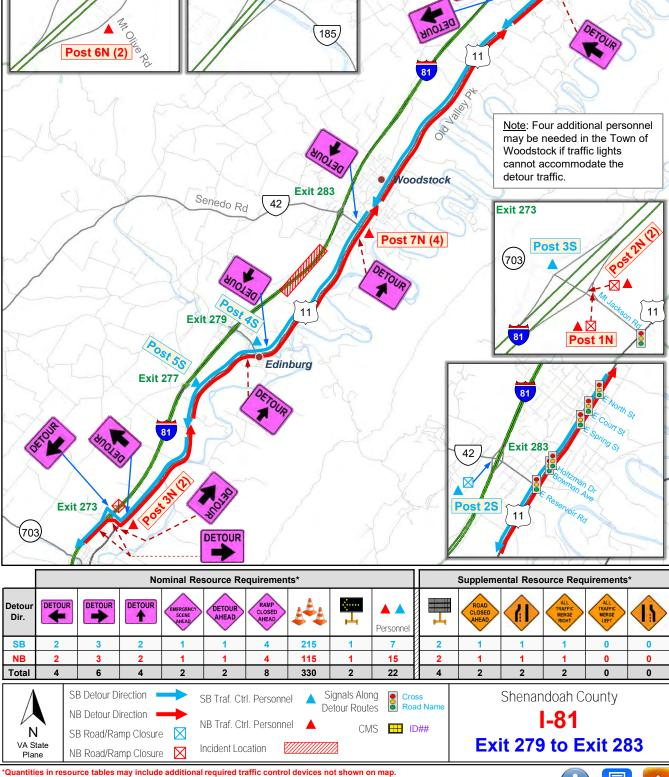
Intersection	Operated By	Control Type*	Operation Type**
US 11 (Old Valley Pk) @ Rte 703 (Mt Jackson Rd)	VDOT	Remote	U
US 11 (Old Valley Pk) @ Rte 42 (E Reservoir Rd)	VDOT	Remote	С
US 11 (Old Valley Pk) @ Bowman Ave	VDOT	On-Site	U
US 11 (Old Valley Pk) @ E Spring St	VDOT	Remote	С
US 11 (Old Valley Pk) @ E Court St	VDOT	Remote	С
US 11 (Old Valley Pk) @ E North St	VDOT	Remote	С







Sheet 2 of 2









# TRAFFIC CONTROL POSTS

Post 1S – Facilitate thru traffic from the I-81 SB off-ramp onto I-81 SB on-ramp

#### **DETOUR ROUTING INSTRUCTIONS**

- Take Exit 283 to Rte 42 (W Reservoir Rd)
- Proceed STRAIGHT onto I-81 SB access ramp

## **CHANGEABLE MESSAGE SIGNS\*\*\*\***

PCMS; I-81 SB, 1.0 mi. prior to Exit 283
Page 1: ROAD | CLOSED | AHEAD
Page 2: FOLLOW | DETOUR

PCMS; I-81 SB, 3.0 mi. prior to Exit 283
Page 1: ACCIDENT | ROAD | CLOSED

Page 2: DETOUR | AHEAD

# **I-81 NORTHBOUND**

# TRAFFIC CONTROL POSTS

Post 1N – Facilitate thru traffic from the I-81 NB off-ramp onto I-81 NB on-ramp

#### **DETOUR ROUTING INSTRUCTIONS**

- Take Exit 283 to Rte 42 (W Reservoir Rd)
- Proceed STRAIGHT onto I-81 NB access ramp

# CHANGEABLE MESSAGE SIGNS\*\*\*\*

PCMS; I-81 NB, 1.0 mi. prior to Exit 283
Page 1: ROAD | CLOSED | AHEAD
Page 2: FOLLOW | DETOUR

PCMS: I 84 NB, 2.0 mi. prior to Exit 283

PCMS; I-81 NB, 3.0 mi. prior to Exit 283 Page 1: ACCIDENT | ROAD | CLOSED

Page 2: DETOUR | AHEAD

#### COORDINATING AGENCIES

VDOT TOC, Staunton	
VSP Division 2	
Shenandoah County ECC	

Intersection	Operated By	Control Type*	Operation Type**
I-81 SB @ Rte 42 (W Reservoir Rd)	VDOT	On-Site	С
I-81 NB @ Rte 42 (W Reservoir Rd)	VDOT	On-Site	С

<sup>\*</sup> Control Type: Remote or On-Site

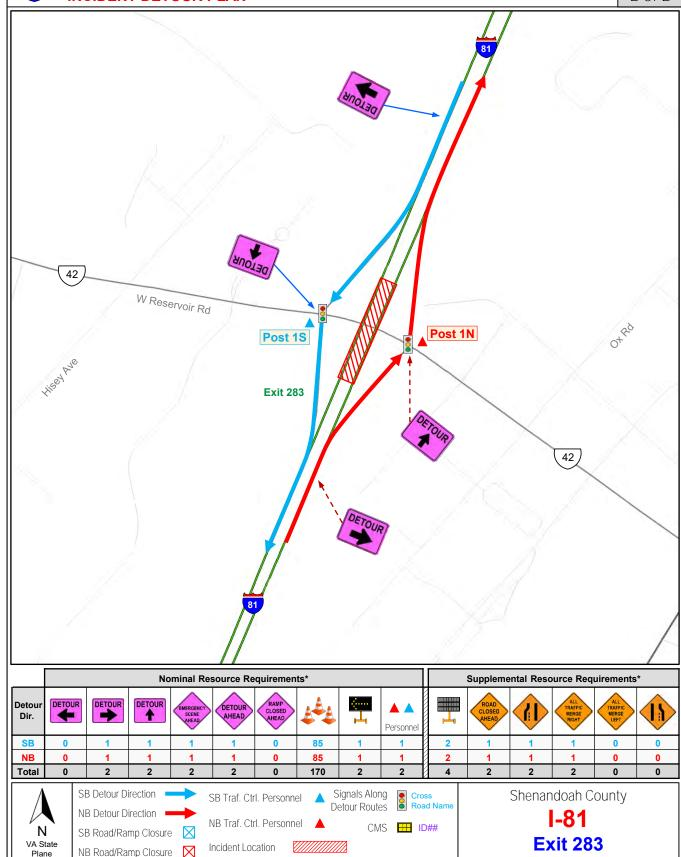






<sup>\*\*</sup> C = Coordinated; U = Uncoordinated; TBC = Time-Base Coordinated

Sheet 2 of 2









TRAFFIC CONTROL POSTS

# Post 1S - Close ramp indicated on map and facilitate leftturn traffic from I-81 SB off-ramp onto Rte 651 (Mt Olive Rd) EB

Post 2S - Facilitate left-turn traffic from Rte 703 (Mt Jackson Rd) WB onto I-81 SB access ramp

Posts 3S. 4S – Manage traffic at indicated locations on map

#### **I-81 NORTHBOUND**

TRAFFIC CONTROL POSTS

Post 1N - Close ramp indicated on map Post 2N – Close ramp indicated on map and manage traffic

at ramp location

Post 3N – Facilitate left-turn traffic from Rte 703 (Mt Jackson Rd) EB onto US 11 (Old Valley Pk) NB

Post 4N – Facilitate left-turn traffic from US 11 (Old Valley Pk) NB onto Rte 651 (Mt Olive Rd) WB

Posts 5N. 6N - Close ramp indicated on map

Posts 7N, 8N - Manage traffic at indicated locations on map

#### **DETOUR ROUTING INSTRUCTIONS**

- Take Exit 291 to Rte 651 (Mt Olive Rd) EB
- Continue along Rte 651 (Mt Olive Rd) for 0.1 mi.
- Turn RIGHT onto US 11 (Old Valley Pk) SB
- Continue along US 11 (Old Valley Pk) for 17.9 mi.
- Turn RIGHT onto Rte 703 (Mt Jackson Rd) WB
- Continue along Rte 703 (Mt Jackson Rd) for 0.4 mi.
- Turn LEFT for the I-81 SB access ramp

#### **DETOUR ROUTING INSTRUCTIONS**

- Take Exit 273 to Rte 703 (Mt Jackson Rd) EB
- Continue along Rte 703 (Mt Jackson Rd) for 0.3 mi.
- Turn LEFT onto US 11 (Old Valley Pk) NB
- Continue along US 11 (Old Valley Pk) for 17.9 mi.
- Turn LEFT onto Rte 651 (Mt Olive Rd) WB
- Continue along Rte 651 (Mt Olive Rd) for 0.8 mi.
- Turn RIGHT for the I-81 NB access ramp

#### CHANGEABLE MESSAGE SIGNS\*\*\*\*

PCMS; I-81 SB, 1.0 mi. prior to Exit 291 Page 1: ROAD | CLOSED | AHEAD Page 2: FOLLOW | DETOUR

PCMS; I-81 SB, 1.0 mi. prior to Exit 296 Page 1: ACCIDENT | ROAD | CLOSED

Page 2: DETOUR | AHEAD

CMS ST-I-81 S 305; I-81 SB at MM 305.0

Page 1: ACCIDENT | ROAD CLOSED | AT EXIT 291

Page 2: USE | ALTERNATE | ROUTE

# CHANGEABLE MESSAGE SIGNS\*\*\*\*

PCMS; I-81 NB, 1.0 mi. prior to Exit 273 Page 1: ROAD | CLOSED | AHEAD Page 2: FOLLOW | DETOUR

PCMS; I-81 NB, 2.5 mi. prior to Exit 273 Page 1: ACCIDENT | CLOSED | AHEAD

Page 2: DETOUR | AHEAD

CMS ST-I-81 N 259; I-81 NB at MM 259.0

Page 1: ACCIDENT | ROAD CLOSED | AT EXIT 273

Page 2: USE | ALTERNATE | ROUTE

# COORDINATING AGENCIES

VDOT TOC, Staunton	
VSP Division 2	
Shenandoah County ECC	

Intersection	Operated By	Control Type*	Operation Type**
US 11 (Old Valley Pk) @ Rte 703 (Mt Jackson Rd)	VDOT	On-Site	U
US 11 (Old Valley Pk) @ Rte 42 (E Reservoir Rd)	VDOT	On-Site	С
US 11 (Old Valley Pk) @ Bowman Ave	VDOT	On-Site	U
US 11 (Old Valley Pk) @ Holtzman Dr			
US 11 (Old Valley Pk) @ E Spring St	VDOT	On-Site	С
US 11 (Old Valley Pk) @ E Court St	VDOT	On-Site	С
US 11 (Old Valley Pk) @ E North St	VDOT	On-Site	С

<sup>\*\*</sup> C = Coordinated; U = Uncoordinated; TBC = Time-Base Coordinated \* Control Type: Remote or On-Site







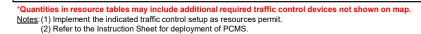
Signals Along

**Detour Routes** 

CMS

Cross

**Ⅲ** ID##



SB Traf. Ctrl. Personnel

NB Traf. Ctrl. Personnel

Incident Location

SB Detour Direction

NB Detour Direction

SB Road/Ramp Closure

NB Road/Ramp Closure

Ν

VA State

Plane



Shenandoah County

**I-81** 

**Exit 283 to Exit 291** 





# TRAFFIC CONTROL POSTS

Post 1S – Facilitate thru traffic from the I-81 SB off-ramp onto I-81 SB on-ramp

#### **DETOUR ROUTING INSTRUCTIONS**

- Take Exit 291 to Rte 651 (Mt Olive Rd)
- Proceed STRAIGHT onto I-81 SB access ramp

# CHANGEABLE MESSAGE SIGNS\*\*\*\*

PCMS; I-81 SB, 1.0 mi. prior to Exit 291 Page 1: ROAD | CLOSED | AHEAD Page 2: FOLLOW | DETOUR

PCMS; I-81 SB, 3.0 mi. prior to Exit 291 Page 1: ACCIDENT | ROAD | CLOSED

Page 2: DETOUR | AHEAD

CMS ST-I-81 S 305; I-81 SB at MM 305.0

Page 1: ACCIDENT | ROAD CLOSED | AT EXIT 291

Page 2: DETOUR | AHEAD

# **I-81 NORTHBOUND**

TRAFFIC CONTROL POSTS

Post 1N – Facilitate thru traffic from the I-81 NB off-ramp

onto I-81 NB on-ramp

#### **DETOUR ROUTING INSTRUCTIONS**

- Take Exit 291 to Rte 651 (Mt Olive Rd)
- Proceed STRAIGHT onto I-81 NB access ramp

# CHANGEABLE MESSAGE SIGNS\*\*\*\*

PCMS; I-81 NB, 1.0 mi. prior to Exit 291
Page 1: ROAD | CLOSED | AHEAD
Page 2: FOLLOW | DETOUR

PCMS: I-84 NB, 2.0 mi. prior to Exit 201

PCMS; I-81 NB, 2.0 mi. prior to Exit 291 Page 1: ACCIDENT | ROAD | CLOSED

Page 2: DETOUR | AHEAD

CMS ST-I-81 N 287; I-81 NB at MM 287.0

Page 1: ACCIDENT | ROAD CLOSED | AT EXIT 291

Page 2: DETOUR | AHEAD

#### **COORDINATING AGENCIES**

	VDOT TOC, Staunton	
	VSP Division 2	
l	Shenandoah County ECC	







CMS

**Ⅲ** ID##



**Exit 291** 





NB Traf. Ctrl. Personnel

Incident Location

SB Road/Ramp Closure

NB Road/Ramp Closure

Ν

VA State

Plane

#### TRAFFIC CONTROL POSTS

Post 1S – Close ramp indicated on map and facilitate leftturn traffic from I-81 SB off-ramp onto US 11 (Old Valley Pk) SB

Post 2S - Close ramp indicated on map

Post 3S – Facilitate left-turn traffic from Mt Olive Rd onto I-81 SB access ramp

Post 4S – Manage traffic at indicated location on map

#### **DETOUR ROUTING INSTRUCTIONS**

- Take Exit 298 to US 11 (Old Valley Pk) SB
- Continue along US 11 (Old Valley Pk) for 2.0 mi.
- Turn RIGHT onto Stover Ave SB
- Continue along Stover Ave onto Old Valley Pk for 4.8 mi.
- . Turn RIGHT onto Mt Olive Rd WB
- Continue along Mt Olive Rd WB for 1.0 mi.
- Turn LEFT onto I-81 SB access ramp

#### CHANGEABLE MESSAGE SIGNS

PCMS; I-81 SB, 1.0 mi. prior to Exit 298
Page 1: ROAD | CLOSED | AHEAD
Page 2: FOLLOW | DETOUR

PCMS; I-81 SB, 3.0 mi. prior to Exit 298
Page 1: ACCIDENT | CLOSED | AHEAD

Page 2: DETOUR | AHEAD

CMS ST-I-81 S 305; I-81 SB at MM 305.0

Page 1: ACCIDENT | ROAD CLOSED | AT EXIT 298

Page 2: USE | ALTERNATE | ROUTE PCMS; I-66 WB, 1.0 mi. prior to Exit 6 Page 1: I-81 S | CLOSED | AT EX298

Page 2: DETOUR | AHEAD

PCMS; I-66 WB, 5.0 mi. prior to Exit 6
Page 1: ACCIDENT | I-81 S | CLOSED

Page 2: USE | ALT | ROUTE

# **I-81 NORTHBOUND**

# TRAFFIC CONTROL POSTS

Post 1N - Close ramp indicated on map

Post 2N – Facilitate left-turn traffic from Mt Olive Rd onto US 11 (Old Valley Pk) NB

Post 3N – Facilitate left-turn traffic from US 11 (Stover Ave) NB onto US 11 (Old Valley Pk) NB

Posts 4N, 5N – Manage traffic at indicated locations on map

#### **DETOUR ROUTING INSTRUCTIONS**

- Take Exit 291 to Mt Olive Rd EB
- Continue along Mt Olive Rd for 0.8 mi.
- Turn LEFT onto US 11 (Old Valley Pk) NB
- US 11 (Old Valley Pk) becomes US 11 (Stover Ave); continue for 4.8 mi.
- Turn LEFT onto US 11 (Old Valley Pk) NB
- Continue along US 11 (Old Valley Pk) for 1.8 mi.
- Turn RIGHT onto I-81 NB access ramp

#### CHANGEABLE MESSAGE SIGNS

PCMS; I-81 NB, 1.0 mi. prior to Exit 291 Page 1: ROAD | CLOSED | AHEAD Page 2: FOLLOW | DETOUR

CMS ST-I-81 N 287; I-81 NB at MM 287.0

Page 1: ACCIDENT | ROAD CLOSED | AT EXIT 291

Page 2: DETOUR | AHEAD

# COORDINATING AGENCIES

- 1			
	VDOT TOC, Staunton	Warren County ECC	
	VSP Division 2	Shenandoah County ECC	
	Frederick County ECC	Northern Virginia PSTOC	









Intersection	Operated By	Control Type*	Operation Type**
US 11 (Stover Ave) @ Holiday St	VDOT	Remote	С
US 55 (E King St) @ US 11 (Massanutten St)	VDOT	Remote	С
US 11 (Old Valley Pk) @ Radio Station Dr	VDOT	On-Site	U
US 55 (Strasburg Rd) @ US 340 / US 522 (Winchester Rd)	VDOT	Remote	С
US 340 / US 522 (Winchester Rd) @ E Duck St	VDOT	Remote	С
US 340 / US 522 (Winchester Rd) @ I-66 EB (on/off ramp)	VDOT	Remote	С
US 522 (Winchester Rd) @ I-66 WB (on/off ramp)	VDOT	Remote	С

<sup>\*</sup> Control Type: Remote or On-Site










<sup>\*\*</sup> C = Coordinated; U = Uncoordinated; TBC = Time-Base Coordinated

Sheet 3 of 4









CMS

**Ⅲ** ID##



**Exit 291 to Exit 296** 





Incident Location

Ν

VA State

Plane

SB Road/Ramp Closure

NB Road/Ramp Closure

#### TRAFFIC CONTROL POSTS

Post 1S – Facilitate thru traffic from the I-81 SB off-ramp onto I-81 SB on-ramp

#### **DETOUR ROUTING INSTRUCTIONS**

- Take Exit 296 to US 48/Rte 55 (John Marshall Hwy)
- Proceed STRAIGHT onto I-81 SB access ramp

## **CHANGEABLE MESSAGE SIGNS\*\*\*\***

PCMS; I-81 SB, 1.0 mi. prior to Exit 296
Page 1: ROAD | CLOSED | AHEAD
Page 2: FOLLOW | DETOUR

PCMS; I-81 SB, 1.0 mi. prior to Exit 300 Page 1: ACCIDENT | ROAD | CLOSED

Page 2: DETOUR | AHEAD

CMS ST-I-81 S 305; I-81 SB at MM 305.0

Page 1: ACCIDENT | ROAD CLOSED | AT EXIT 296

Page 2: DETOUR | AHEAD

PCMS; I-66 EB, 1.0 mi. prior to Exit 1B Page 1: ACCIDENT | I-81 S | CLOSED

Page 2: DETOUR | AHEAD

#### I-81 NORTHBOUND

# TRAFFIC CONTROL POSTS

Post 1N – Facilitate thru traffic from the I-81 NB off-ramp onto I-81 NB on-ramp

#### **DETOUR ROUTING INSTRUCTIONS**

- Take Exit 296 to US 48/Rte 55 (John Marshall Hwy)
- Proceed STRAIGHT onto I-81 NB access ramp

#### CHANGEABLE MESSAGE SIGNS\*\*\*\*

PCMS; I-81 NB, 1.0 mi. prior to Exit 296
Page 1: ROAD | CLOSED | AHEAD
Page 2: FOLLOW | DETOUR

PCMS: I-81 NB, 2.0 mi. prior to Exit 206

PCMS; I-81 NB, 3.0 mi. prior to Exit 296 Page 1: ACCIDENT | CLOSED | AHEAD

Page 2: DETOUR | AHEAD

CMS ST-I-81 N 287; I-81 NB at MM 287.0

Page 1: ACCIDENT | ROAD CLOSED | AT EXIT 296

Page 2: DETOUR | AHEAD

# **COORDINATING AGENCIES**

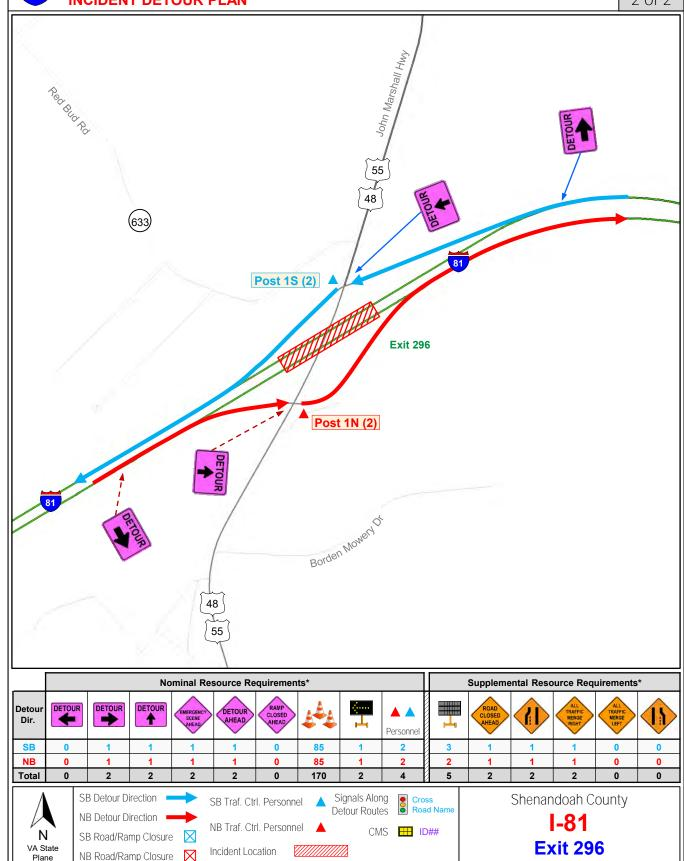
ı		
I	VDOT TOC, Staunton	
I	VSP Division 2	
I	Shenandoah County ECC	







Sheet 2 of 2









# TRAFFIC CONTROL POSTS

Post 1S – Close ramp indicated on map and facilitate leftturn traffic from I-81 SB off-ramp onto US 11 (Old Valley Pk) SB

Post 2S – Facilitate left-turn traffic from Mt Olive Rd onto I-81 SB access ramp

Post 3S - Manage traffic at indicated location on map

#### DETOUR ROUTING INSTRUCTIONS

- Take Exit 298 to US 11 (Old Valley Pk) SB
- Continue along US 11 (Old Valley Pk) for 2.0 mi.
- Turn RIGHT onto Stover Ave SB
- Continue along Stover Ave onto Old Valley Pk for 4.8 mi.
- Turn RIGHT onto Mt Olive Rd WB
- Continue along Mt Olive Rd WB for 1.0 mi.
- Turn LEFT onto I-81 SB access ramp

#### CHANGEABLE MESSAGE SIGNS

PCMS; I-81 SB, 1.0 mi. prior to Exit 298
Page 1: ROAD | CLOSED | AHEAD
Page 2: FOLLOW | DETOUR

PCMS; I-81 SB, 3.0 mi. prior to Exit 298
Page 1: ACCIDENT | CLOSED | AHEAD

Page 2: DETOUR | AHEAD

CMS ST-I-81 S 305; I-81 SB at MM 305.0

Page 1: ACCIDENT | ROAD CLOSED | AT EXIT 298

Page 2: USE | ALTERNATE | ROUTE PCMS; I-66 WB, 1.0 mi. prior to Exit 6 Page 1: I-81 S | CLOSED | AT EX298

Page 2: DETOUR | AHEAD

PCMS; I-66 WB, 5.0 mi. prior to Exit 6
Page 1: ACCIDENT | I-81 S | CLOSED

Page 2: USE | ALT | ROUTE

# **I-81 NORTHBOUND**

# TRAFFIC CONTROL POSTS

Post 1N – Close ramp indicated on map

Post 2N – Facilitate left-turn traffic from Mt Olive Rd onto US 11 (Old Valley Pk) NB

Post 3N – Facilitate left-turn traffic from US 11 (Stover Ave)

NB onto US 11 (Old Valley Pk) NB

Posts 4N, 5N – Manage traffic at indicated locations on map Post 6N – Close ramp indicated on map

# **DETOUR ROUTING INSTRUCTIONS**

- Take Exit 291 to Mt Olive Rd EB
- Continue along Mt Olive Rd for 0.8 mi.
- Turn LEFT onto US 11 (Old Valley Pk) NB
- US 11 (Old Valley Pk) becomes US 11 (Stover Ave); continue for 4.8 mi.
- Turn LEFT onto US 11 (Old Valley Pk) NB
- Continue along US 11 (Old Valley Pk) for 1.8 mi.
- Turn RIGHT onto I-81 NB access ramp

#### **CHANGEABLE MESSAGE SIGNS**

PCMS; I-81 NB, 1.0 mi. prior to Exit 291 Page 1: ROAD | CLOSED | AHEAD Page 2: FOLLOW | DETOUR

CMS ST-I-81 N 287; I-81 NB at MM 287.0

Page 1: ACCIDENT | ROAD CLOSED | AT EXIT 291

Page 2: DETOUR | AHEAD

# COORDINATING AGENCIES

	VDOT TOC, Staunton	Warren County ECC	
	VSP Division 2	Shenandoah County ECC	
ı	Frederick County ECC	Northern Virginia PSTOC	









Intersection	Operated By	Control Type*	Operation Type**
US 11 (Stover Ave) @ Holiday St	VDOT	Remote	С
US 55 (E King St) @ US 11 (Massanutten St)	VDOT	Remote	С
US 11 (Old Valley Pk) @ Radio Station Dr	VDOT	On-Site	U
US 55 (Strasburg Rd) @ US 340 / US 522 (Winchester Rd)	VDOT	Remote	С
US 340 / US 522 (Winchester Rd) @ E Duck St	VDOT	Remote	С
US 340 / US 522 (Winchester Rd) @ I-66 EB (on/off ramp)	VDOT	Remote	С
US 522 (Winchester Rd) @ I-66 WB (on/off ramp)	VDOT	Remote	С

<sup>\*</sup> Control Type: Remote or On-Site










<sup>\*\*</sup> C = Coordinated; U = Uncoordinated; TBC = Time-Base Coordinated

Sheet 3 of 4









CMS

**Ⅲ** ID##



**Exit 291 to Exit 296** 





Ν

VA State

Plane

SB Road/Ramp Closure

NB Road/Ramp Closure

NB Traf. Ctrl. Personnel

Incident Location

#### TRAFFIC CONTROL POSTS

Post 1S – Facilitate thru traffic from the I-81 SB off-ramp onto I-81 SB on-ramp

Post 2S – Facilitate thru traffic from the I-81 SB off-ramp onto I-81 SB on-ramp

## **DETOUR ROUTING INSTRUCTIONS**

- Take Exit 298 to US 11 (Old Valley Pk)
- Proceed STRAIGHT onto I-81 SB access ramp

# **CHANGEABLE MESSAGE SIGNS\*\*\*\***

PCMS; I-81 SB, 1.0 mi. prior to Exit 298 Page 1: ROAD | CLOSED | AHEAD Page 2: FOLLOW | DETOUR

PCMS; I-81 SB, 1.0 mi. prior to Exit 300 Page 1: ACCIDENT | ROAD | CLOSED

Page 2: DETOUR | AHEAD

PCMS; I-66 EB, 1.0 mi. prior to Exit 1B Page 1: ACCIDENT | I-81 S | CLOSED

Page 2: DETOUR | AHEAD

# **I-81 NORTHBOUND**

# TRAFFIC CONTROL POSTS

Post 1N – Facilitate thru traffic from the I-81 NB off-ramp onto I-81 NB on-ramp

Post 2N – Facilitate thru traffic from the I-81 NB off-ramp onto I-81 NB on-ramp

#### **DETOUR ROUTING INSTRUCTIONS**

- Take Exit 298 to US 11 (Old Valley Pk)
- Proceed STRAIGHT onto I-81 NB access ramp

# CHANGEABLE MESSAGE SIGNS\*\*\*\*

PCMS; I-81 NB, 1.0 mi. prior to Exit 298
Page 1: ROAD | CLOSED | AHEAD
Page 2: FOLLOW | DETOUR

PCMS; I-81 NB, 1.0 mi. prior to Exit 296 Page 1: ACCIDENT | ROAD | CLOSED

Page 2: DETOUR | AHEAD

CMS ST-I-81 N 287; I-81 NB at MM 287.0

Page 1: ACCIDENT | ROAD CLOSED | AT EXIT 298

Page 2: DETOUR | AHEAD

# **COORDINATING AGENCIES**

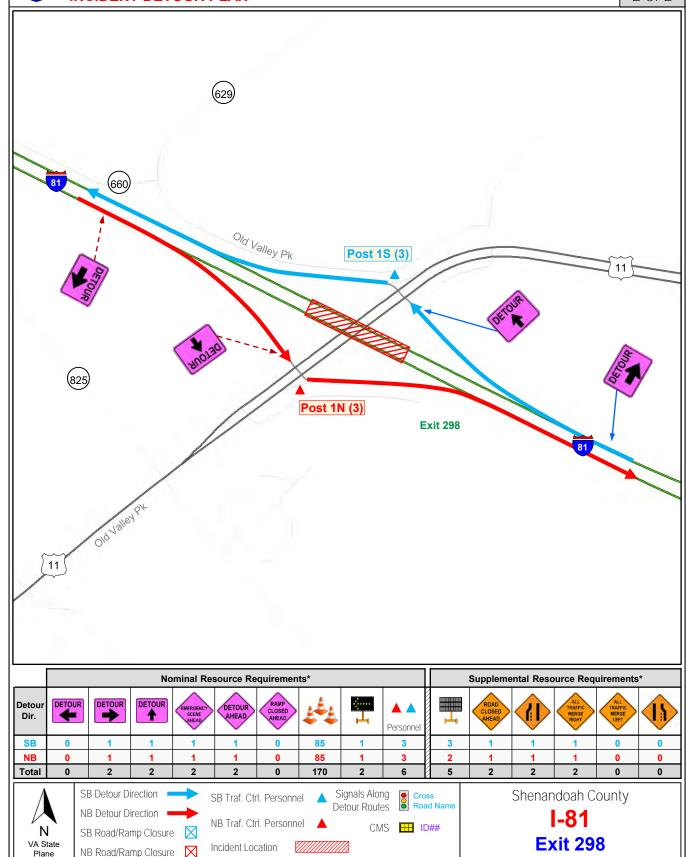
VDOT TOC, Staunton	
VSP Division 2	
Shenandoah County ECC	







Sheet 2 of 2









Plane

# THORSE TO THE TOTAL TOTA

# **I-81 SOUTHBOUND**

### TRAFFIC CONTROL POSTS

Post 1S – Facilitate left-turn traffic from Rte 627 (Reliance Rd) NB onto US 11 (Valley Pk) SB

Post 2S – Manage traffic at indicated location on map

#### DETOUR ROUTING INSTRUCTIONS (From I-81 SB)\*\*\*

- Take Exit 302 to Rte 627 (Reliance Rd) NB
- Continue along Rte 627 (Reliance Rd) for 0.4 mi.
- Turn LEFT onto US 11 (Main St) SB
- Continue along US 11 (Main St/Valley Pk) for 4.0 mi.
- Turn RIGHT onto I-81 SB access ramp

# DETOUR ROUTING INSTRUCTIONS (I-66 WB to I-81 SB)\*\*\*

- Take Exit 1B and merge onto I-81 North
- Continue along I-81 for 2.0 mi.
- Take exit 302 then turn LEFT onto Rte 627 (Reliance Rd) WB
- Continue along Reliance Rd for 0.5 mi.
- Turn LEFT onto US 11 (Main St)
- Continue along US 11 (Main St/Valley Pk) for 4 mi.
- Turn RIGHT onto I-81 SB access ramp

#### \*\*\*DETOURS OCCUR SIMULTANEOUSLY

#### CHANGEABLE MESSAGE SIGNS\*\*\*\*

PCMS; I-81 SB, 1.0 mi. prior to Exit 302 Page 1: ROAD | CLOSED | AHEAD Page 2: FOLLOW | DETOUR

CMS ST-I-81 S 305; I-81 SB at MM 305.6

Page 1: ACCIDENT | ROAD CLOSED | AT EXIT 302

Page 2: DETOUR | AHEAD

PCMS; I-81 SB, 1.0 mi. prior to Exit 313 Page 1: ROAD | CLOSED | AT EX302

Page 2: USE | ALT | ROUTE
PCMS; I-66 WB, 1.0 mi. prior to 1B
Page 1: ROAD | CLOSED | AHEAD
Page 2: FOLLOW | DETOUR

PCMS; I-66 WB, 3.0 mi. prior to Exit 1B Page 1: ACCIDENT | I-81 S | CLOSED Page 2: DETOUR | USE | I-81 N

# **I-81 NORTHBOUND**

# TRAFFIC CONTROL POSTS

Post 1N – Close ramp indicated on map and facilitate leftturn traffic from I-81 NB off-ramp onto US 11 (Valley Pk) NB

Post 2N – Facilitate left-turn traffic from Rte 627 (Reliance Rd) SB onto I-81 NB access ramp

#### DETOUR ROUTING INSTRUCTIONS (From I-81 NB)\*\*\*

- Take Exit 298 to US 11 (Valley Pk) NB
- Continue along US 11 (Valley Pk) for 4.2 mi.
- Turn RIGHT onto Rte 627 (Reliance Rd) SB
- Continue along Rte 627 (Reliance Rd) for 0.5 mi.
- Turn LEFT onto I-81 NB access ramp

### DETOUR ROUTING INSTRUCTIONS (I-81 NB to I-66 EB)\*\*\*

- Take Exit 298 to US 11 (Valley Pk) NB
- Continue along US 11 (Valley Pk/Main St) for 4.0 mi.
- Turn RIGHT onto Rte 627 (Reliance Rd) SB
- Continue along Rte 627 (Reliance Rd) for 0.5 mi.
- Turn RIGHT onto I-81 SB access ramp
- Continue on I-81 SB and follow signs to I-66 East

#### \*\*\* DETOURS OCCUR SIMULTANEOUSLY

#### CHANGEABLE MESSAGE SIGNS\*\*\*\*

PCMS; I-81 NB, 1.0 mi. prior to Exit 298
Page 1: ROAD | CLOSED | AHEAD
Page 2: FOLLOW | DETOUR

PCMS; I-81 NB, 2.0 mi. prior to Exit 296
Page 1: ACCIDENT | ROAD | CLOSED

Page 2: DETOUR | AHEAD

CMS ST-I-81 N 287; I-81 NB at MM 287.0

Page 1: ACCIDENT | ROAD CLOSED | AT EXIT 298

Page 2: TO I-66 EAST | USE | EXIT 298 PCMS; Rte 627 EB, 1000 ft prior to I-81 SB ramp

Page 1: TO I-66 | USE | I-81 S Page 2: RIGHT | EXIT | AHEAD







Sheet 2 of 4

# **COORDINATING AGENCIES**

VDOT TOC, Staunton	Warren County ECC	Winchester DPW
VSP Division 2	Shenandoah County ECC	Northern Virginia PSTOC
Frederick County ECC	Winchester ECC	

Intersection	Operated By	Control Type*	Operation Type**
US 11 (Stover Ave) @ Holiday St	VDOT	Remote	С
US 55 (E King St) @ US 11 (Massanutten St)	VDOT	Remote	С
US 55 (Strasburg Rd) @ US 340 / US 522 (Winchester Rd)	VDOT	Remote	С
US 340 / US 522 (Winchester Rd) @ E Duck St	VDOT	Remote	С
US 340 / US 522 (Winchester Rd) @ I-66 EB (on/off ramp)	VDOT	Remote	С
US 522 (Winchester Rd) @ I-66 WB (on/off ramp)	VDOT	Remote	С

<sup>\*</sup> Control Type: Remote or On-Site

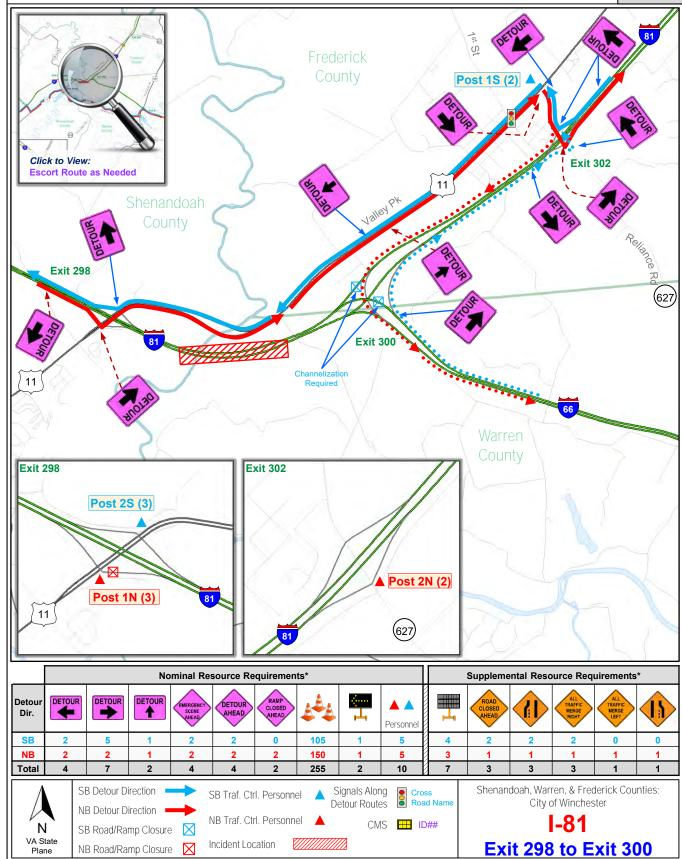






<sup>\*\*</sup> C = Coordinated; U = Uncoordinated; TBC = Time-Base Coordinated

Sheet 3 of 4









CMS

**Ⅲ** ID##



**Exit 298 to Exit 300** 





Ν

VA State

Plane

SB Road/Ramp Closure

NB Road/Ramp Closure

NB Traf. Ctrl. Personnel

Incident Location

Sheet 1 of 5

### **I-81 SOUTHBOUND**

### TRAFFIC CONTROL POSTS

Post 1S – Close ramp indicated on map

Post 2S – Facilitate left-turn traffic from Rte 627 (Reliance Rd) NB onto US 11 (Valley Pk) SB

Post 3S – Manage traffic from US 11 SB onto I-81 SB access ramp

Post 4S – Facilitate left-turn traffic from Rte 651 (Mt Olive Rd) WB onto I-81 SB access ramp

Posts 5S-7S – Manage traffic at indicated intersections on map

# **I-81 NORTHBOUND**

TRAFFIC CONTROL POSTS

# Post 1N – Close ramp indicated on map and facilitate leftturn traffic from I-81 NB off-ramp onto US 11

(Valley Pk) NB Post 2N – Facilitate left-turn traffic from Rte 627 (Reliance

Rd) SB onto I-81 NB access ramp Post 3N – Manage traffic at I-81 NB off ramp and Rte 651 (Mt. Olive Rd)

Post 4N – Facilitate left-turn traffic from Rte 651 (Mt Olive

Rd) EB onto US 11 (Old Valley Pk) NB Post 5N – Close ramp indicated on map; manage traffic at

the intersection of US 522 and I-66 WB off ramp Post 6N – Facilitate left-turn traffic from US 340 / US 522 SB onto I-66 EB access ramp

Post 7N – Facilitate left-turn traffic from I-81 SB off-ramp onto US 17 / US 50 EB

Posts 8N-9N – Manage traffic at indicated intersections on

Post 10N – Facilitate left-turn traffic from US 55 (Strasburg Rd) EB onto US 340/US 522 (Winchester Rd) NB

# DETOUR ROUTING INSTRUCTIONS (From I-81 SB)\*\*\*

- Take Exit 302 to Rte 627 (Reliance Rd) NB
- Continue along Rte 627 (Reliance Rd) for 0.4 mi.
- Turn LEFT onto US 11 (Valley Pk) SB
- Continue along US 11 (Valley Pk) for 4.0 mi.
- Turn RIGHT onto I-81 SB access ramp

# DETOUR ROUTING INSTRUCTIONS (I-66 WB to I-81 SB)\*\*\*

- Take Exit 6 to US 340 (Winchester Rd) SB
- Continue along US 340 (Winchester Rd) for 1.2 mi.
- Turn RIGHT onto US 55 (Strasburg Rd) WB
- Continue along US 55 (Strasburg Rd) for 10.2 mi.
- US 55 (Strasburg Rd) becomes US 11 (Valley Pk); continue along US 11 (Valley Pk) SB for 4.8 mi.
- Turn RIGHT onto Rte 651 (Mt Olive Rd) WB
- Continue along Rte 651 (Mt Olive Rd) for 1.0 mi.
- Turn LEFT for the I-81 SB access ramp

# DETOUR ROUTING INSTRUCTIONS (I-66 WB to I-81 NB)\*\*\*

- Take Exit 6 to US 340 / US 522 (Stonewall Jackson Hwy) NB
- Continue along US 340 / US 522 (Stonewall Jackson Hwy) for 7.4 mi.
- US 340 / US 522 (Stonewall Jackson Hwy) becomes US 522 (Front Royal Pk); continue along US 522 (Front Royal Pk) NB for 7.4 mi.
- Proceed STRAIGHT for the I-81 NB access ramp

# \*\*\*DETOURS OCCUR SIMULTANEOUSLY

# DETOUR ROUTING INSTRUCTIONS (From I-81 NB)\*\*\*

- Take Exit 298 to US 11 (Valley Pk) NB
- Continue along US 11 (Valley Pk) for 4.2 mi.
- Turn RIGHT onto Rte 627 (Reliance Rd) SB
- Continue along Rte 627 (Reliance Rd) for 0.5 mi.
- Turn LEFT onto I-81 NB access ramp

# DETOUR ROUTING INSTRUCTIONS (I-81 NB to I-66 EB)\*\*\*

- Take Exit 291 to Rte 651 (Mt Olive Rd) EB
- Continue along Rte 651 (Mt Olive Rd) for 0.8 mi.
- Turn LEFT onto US 11 (Valley Pk) NB
- Continue along US 11 (Valley Pk) for 4.8 mi.
- US 11 (Valley Pk) becomes US 55 (Strasburg Rd);
   continue along US 55 (Strasburg Rd) EB for 10.2 mi.
- Turn LEFT onto US 340 (Winchester Rd) NB
- Continue along US 340 (Winchester Rd) for 1.0 mi.
- Turn RIGHT for the I-66 EB access ramp

# DETOUR ROUTING INSTRUCTIONS (I-81 SB to I-66 EB)\*\*\*

- Take Exit 313 for US 17 / US 50 EB
- Continue along US 17 / US 50 for 0.2 mi.
- Turn RIGHT onto US 522 (Front Royal Pk) SB
- Continue along US 522 (Front Royal Pk) for 7.4 mi.
- US 522 (Front Royal Pk) becomes US 340 / US 522 (Stonewall Jackson Hwy); continue along US 340 / US 522 (Stonewall Jackson Hwy) SB for 7.6 mi.
- Turn LEFT for the I-66 EB access ramp

\*\*\* DETOURS OCCUR SIMULTANEOUSLY









Sheet 2 of 5

### **I-81 SOUTHBOUND**

# CHANGEABLE MESSAGE SIGNS\*\*\*\*

PCMS; I-81 SB, 1.0 mi. prior to Exit 302 Page 1: ROAD | CLOSED | AHEAD Page 2: FOLLOW | DETOUR

CMS ST-I-81 S 305; I-81 SB at MM 305.6

Page 1: ACCIDENT | ROAD CLOSED | AT EXIT 302

Page 2: DETOUR | AHEAD

PCMS; I-81 SB, 2.0 mi. prior to Exit 313 Page 1: ROAD | CLOSED | AT EX302

Page 2: USE | ALT | ROUTE

PCMS; I-66 WB, 0.5 mi. prior to Exit 6
Page 1: USE | US340 S | TO I-81S
Page 2: USE | US340 N | TO I-81N
PCMS; I-66 WB, 1.0 mi. prior to Exit 6
Page 1: ROAD | CLOSED | AHEAD
Page 2: FOLLOW | DETOUR
PCMS; I-66 WB, 5.0 mi. prior to Exit 6

Page 1: ACCIDENT | I-81 | CLOSED Page 2: DETOUR | AHEAD

### **I-81 NORTHBOUND**

CHANGEABLE MESSAGE SIGNS\*\*\*\*

PCMS; I-81 NB, 1.0 mi. prior to Exit 298 Page 1: ROAD | CLOSED | AHEAD

Page 2: FOLLOW | DETOUR

PCMS; I-81 NB, 2.0 mi. prior to Exit 296
Page 1: ACCIDENT | ROAD | CLOSED

Page 2: DETOUR | AHEAD

CMS ST-I-81 N 287; I-81 NB at MM 287.0

Page 1: ACCIDENT | ROAD CLOSED | AT EXIT 298

Page 2: USE | EXIT 291 | TO I-66 EAST PCMS; I-81 NB, 2.0 mi. prior to Exit 291 Page 1: I-81 | CLOSED | AT EX298 Page 2: USE | EXIT 291 | TO I-66E

# **COORDINATING AGENCIES**

VDOT TOC, Staunton	Warren County ECC	Winchester DPW
VSP Division 2	Shenandoah County ECC	VDOT PSTOC - Northern Virginia
Frederick County ECC	Winchester ECC	

Intersection	Operated By	Control Type*	Operation Type**
US 11 (Valley Pk) @ 1st St	VDOT	On-Site	U
US 11 (Stover Ave) @ Holiday St	VDOT	Remote	С
US 55 (E King St) @ US 11 (Massanutten St)	VDOT	Remote	С
US 55 (Strasburg Rd) @ US 340 (N Shenandoah Ave)	VDOT	Remote	С
US 522 (Winchester Rd) @ E Duck St	VDOT	Remote	С
US 522 (Winchester Rd) @ I-66 EB (on/off ramp)	VDOT	Remote	С
US 522 (Winchester Rd) @ I-66 WB (on/off ramp)	VDOT	Remote	С
US 522 (Winchester Rd) @ County Club Rd	VDOT	Remote	С
US 522 (Winchester Rd) @ Rte 627 (Reliance Rd)	VDOT	On-Site	U
US 522 (Winchester Rd) @ Shadows Dr	VDOT	On-Site	U
US 522 (Winchester Rd) @ Toray Dr	VDOT	On-Site	U
US 522 (Winchester Rd) @ Fairground Rd	VDOT	Remote	U
US 522 (Winchester Rd) @ Lake Frederick Dr	VDOT	On-Site	U
US 522 (Winchester Rd) @ US 340 (Lord Fairfax Hwy)	VDOT	On-Site	U
US 522 (Winchester Rd) @ Maranto Manor Dr	VDOT	On-Site	U
US 522 (Winchester Rd) @ Tasker Rd	VDOT	On-Site	U
US 522 (Winchester Rd) @ Macedonia Church Rd	VDOT	On-Site	U

<sup>\*</sup> Control Type: Remote or On-Site


<sup>\*\*</sup> C = Coordinated; U = Uncoordinated; TBC = Time-Base Coordinated











Sheet 3 of 5

# SIGNALS ALONG DETOUR ROUTES (CONT.)

Intersection	Operated By	Control Type*	Operation Type**
US 522 (Winchester Rd) @ Justes Dr	VDOT	Remote	С
US 522 (Winchester Rd) @ Papermill Rd	VDOT	Remote	С
US 522 (Winchester Rd) @ Airport Rd	VDOT	On-Site	U
US 522 (Winchester Rd) @ Costello Dr	VDOT	Remote	С
US 522 (Winchester Rd) @ Delco Plaza	VDOT	Remote	С
US 522 (Winchester Rd) @ US 17 / US 50 (Millwood Pk)	VDOT	Remote	С
I-81 SB (on/off ramp) @ US 17 (Millwood Ave)	VDOT	Remote	С

<sup>\*</sup> Control Type: Remote or On-Site

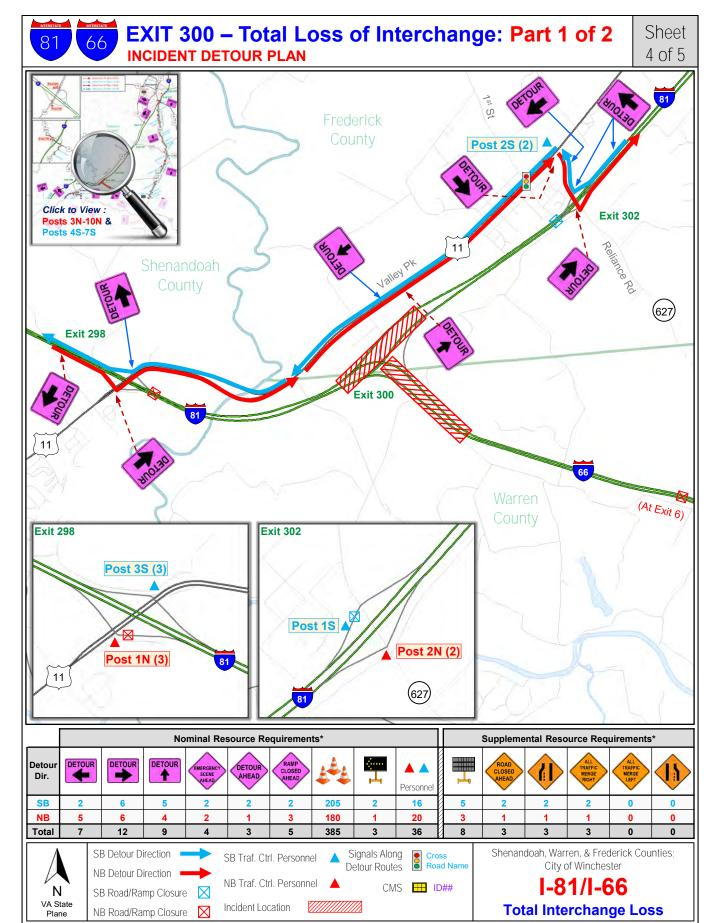








<sup>\*\*</sup> C = Coordinated; U = Uncoordinated; TBC = Time-Base Coordinated









EXIT 300 - Total Loss of Interchange: Part 2 of 2 Sheet **INCIDENT DETOUR PLAN** 5 of 5 Post 5N (2) Wincheste 50 Post 5S (3) Post 4S (3) Exit 315 **Exit 313** DETOUR Post 3N (2) 522 (651) 37 Exit 6 50 **Exit 291** 17 **Exit 310** Post 8N (2) Post 6S (2) Exit 307 Post 9N (2 340 50 522 **Exit 313** 48 **Exit 302** DETOUR 55 **Exit 296** Exit 300 **Exit 298** Strasburg **Exit 291** ost 4N (3) 11 Front Royal Detour from I-81 SB to I-66 EB Detour from I-66 WB to I-81 NB Detour from I-81 NB to I-66 EB 340 Detour from I-66 WB to I-81 SB 522 SB Detour Direction Shenandoah, Warren, & Frederick Counties; SB Traf. Ctrl. Personnel City of Winchester **Detour Routes** NB Detour Direction NB Traf. Ctrl. Personnel I-81/I-66 CMS **Ⅲ** ID## Ν SB Road/Ramp Closure VA State Incident Location **Total Interchange Loss** NB Road/Ramp Closure Plane







# TRAFFIC CONTROL POSTS

Post 1S - Close ramp indicated on map

Post 2S – Facilitate left-turn traffic from Rte 627 (Reliance Rd) NB onto US 11 (Valley Pk) SB

Post 3S – Manage traffic from US 11 SB onto I-81 SB access ramp

Post 4S – Facilitate left-turn traffic from I-81 SB off-ramp onto US 17 / US 50 EB

Post 5S-7S – Manage traffic at indicated locations on map Post 8S – Facilitate left-turn traffic from US 340 / US 522 SB onto I-66 EB access ramp

#### DETOUR ROUTING INSTRUCTIONS (From I-81 SB)\*\*\*

- Take Exit 302 to Rte 627 (Reliance Rd) NB
- Continue along Rte 627 (Reliance Rd) for 0.4 mi.
- Turn LEFT onto US 11 (Valley Pk) SB
- Continue along US 11 (Valley Pk) for 4.0 mi.
- Turn RIGHT onto I-81 SB access ramp

## DETOUR ROUTING INSTRUCTIONS (To I-66 EB)\*\*\*

- Take Exit 313 for US 17 / US 50 EB
- Continue along US 17 / US 50 for 0.2 mi.
- Turn RIGHT onto US 522 (Front Royal Pk) SB
- Continue along US 522 (Front Royal Pk) for 7.4 mi.
- US 522 (Front Royal Pk) becomes US 340 / US 522 (Stonewall Jackson Hwy); continue along US 340 / US 522 (Stonewall Jackson Hwy) SB for 7.6 mi.
- Turn LEFT for the I-66 EB access ramp

#### \*\*\*DETOURS OCCUR SIMULTANEOUSLY

#### CHANGEABLE MESSAGE SIGNS\*\*\*\*

PCMS; I-81 SB, 1.0 mi. prior to Exit 302 Page 1: ROAD | CLOSED | AHEAD Page 2: FOLLOW | DETOUR

CMS ST-I-81 S 305; I-81 SB at MM 305.6

Page 1: ACCIDENT | ROAD CLOSED | AT EXIT 302

Page 2: DETOUR | AHEAD

PCMS; I-81 SB, 2.0 mi. prior to Exit 313
Page 1: ROAD | CLOSED | AT EX302
Page 2: TO I-66 | USE | EXIT 313

# **I-81 NORTHBOUND**

# TRAFFIC CONTROL POSTS

Post 1N – Facilitate left-turn traffic from I-81 NB off-ramp onto US 11 (Valley Pk) NB

Post 2N – Facilitate left-turn traffic from Rte 627 (Reliance Rd) SB onto I-81 NB access ramp

Post 3N-5N – Manage traffic at indicated locations on map

# DETOUR ROUTING INSTRUCTIONS (From I-81 NB)\*\*\*

- Take Exit 298 to US 11 (Valley Pk) NB
- Continue along US 11 (Valley Pk) for 4.2 mi.
- Turn RIGHT onto Rte 627 (Reliance Rd) SB
- Continue along Rte 627 (Reliance Rd) for 0.5 mi.
- Turn LEFT onto I-81 NB access ramp

## DETOUR ROUTING INSTRUCTIONS (From I-66 WB)\*\*\*

- Take Exit 6 to US 340 / US 522 (Stonewall Jackson Hwy) NB
- Continue along US 340 / US 522 (Stonewall Jackson Hwy) for 7.4 mi.
- US 340 / US 522 (Stonewall Jackson Hwy) becomes
   US 522 (Front Royal Pk); continue along US 522
   (Front Royal Pk) NB for 7.4 mi.
- Proceed STRAIGHT for the I-81 NB access ramp

#### \*\*\* DETOURS OCCUR SIMULTANEOUSLY

# CHANGEABLE MESSAGE SIGNS\*\*\*\*

PCMS; I-81 NB, 1.0 mi. prior to Exit 300

Page 1: ROAD | CLOSED | AHEAD

Page 2: FOLLOW | DETOUR

PCMS; I-81 NB, 2.0 mi. prior to Exit 298

Page 1: ACCIDENT | ROAD | CLOSED

Page 2: TO I-81N | USE | EXIT 298

CMS ST-I-81 N 287; I-81 NB at MM 287.0

Page 1: ACCIDENT | ROAD CLOSED | AT EXIT 300

Page 2: TO I-81N | USE EXIT 298 | TO US 11 N

PCMS; I-66 WB, 2.0 mi. prior to Exit 6

Page 1: ACCIDENT | I-81 N | CLOSED

Page 2: TO I-81N | USE | US 340 N









# **COORDINATING AGENCIES**

VDOT TOC, Staunton	Warren County ECC	Winchester DPW
VSP Division 2	Shenandoah County ECC	Northern Virginia PSTOC
Frederick County ECC	Winchester ECC	

Intersection	Operated By	Control Type*	Operation Type**
US 11 (Valley Pk) @ 1 <sup>st</sup> St	VDOT	On-Site	U
US 522 (Winchester Rd) @ I-66 EB (on/off ramp)	VDOT	Remote	С
US 522 (Winchester Rd) @ I-66 WB (on/off ramp)	VDOT	Remote	С
US 522 (Winchester Rd) @ County Club Rd	VDOT	Remote	С
US 522 (Winchester Rd) @ Rte 627 (Reliance Rd)	VDOT	On-Site	U
US 522 (Winchester Rd) @ Shadows Dr	VDOT	On-Site	U
US 522 (Winchester Rd) @ Toray Dr	VDOT	On-Site	U
US 522 (Winchester Rd) @ Fairground Rd	VDOT	Remote	U
US 522 (Winchester Rd) @ Lake Frederick Dr	VDOT	On-Site	U
US 522 (Winchester Rd) @ US 340 (Lord Fairfax Hwy)	VDOT	On-Site	U
US 522 (Winchester Rd) @ Maranto Manor Dr	VDOT	On-Site	U
US 522 (Winchester Rd) @ Tasker Rd	VDOT	On-Site	U
US 522 (Winchester Rd) @ Macedonia Church Rd	VDOT	On-Site	U
US 522 (Winchester Rd) @ Justes Dr	VDOT	Remote	С
US 522 (Winchester Rd) @ Papermill Rd	VDOT	Remote	С
US 522 (Winchester Rd) @ Airport Rd	VDOT	On-Site	U
US 522 (Winchester Rd) @ Costello Dr	VDOT	Remote	С
US 522 (Winchester Rd) @ Delco Plaza	VDOT	Remote	С
US 522 (Winchester Rd) @ US 17 / US 50 (Millwood Pk)	VDOT	Remote	С
I-81 SB (on/off ramp) @ US 17 (Millwood Ave)	VDOT	Remote	С

<sup>\*</sup> Control Type: Remote or On-Site



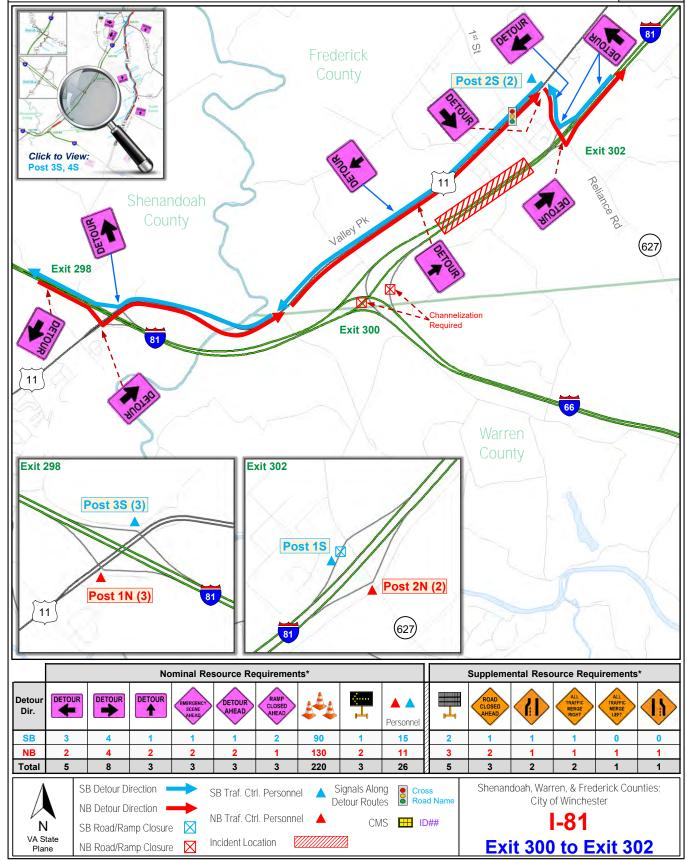






<sup>\*\*</sup> C = Coordinated; U = Uncoordinated; TBC = Time-Base Coordinated

Sheet 3 of 4










# BETWEEN EXIT 300 & EXIT 302: Part 2 of 2

**INCIDENT DETOUR PLAN** 

Sheet 4 of 4









#### **I-95 SOUTHBOUND**

### TRAFFIC CONTROL POSTS

Post 1S – Close ramp indicated on map

Post 2S – Close ramp indicated on map

Post 3S - Close ramp indicated on map

Post 4S – Close ramp indicated on map

Post 5S – Facilitate left-turn traffic from US 1 (Jefferson Davis Hwy) SB onto the I-95 SB access ramp

# **DETOUR ROUTING INSTRUCTIONS**

- Take Exit 133 to US 17 (Warrenton Rd) EB
- Continue along US 17 (Warrenton Rd) for 1.8 mi.
- Turn RIGHT onto US 1 (Jefferson Davis Hwy) SB
- Continue along US 1 (Jefferson Davis Hwy) for 5.0 mi.
- Turn LEFT at the traffic signal for the I-95 SB access ramp

# CHANGEABLE MESSAGE SIGNS\*\*\*\*

PCMS; I-95 SB 2.0 mi. prior to Exit 136

Page 1: I-95 SOUTH | CLOSED AHEAD | FOLLOW

DETOUR

DMS 4175; DMS 1670; DMS 1810; DMS 4185 Page 1: I-95 SOUTH | CLOSED | AT EXIT 133

Page 2: USE | ALTERNATE | ROUTES

# **I-95 NORTHBOUND**

TRAFFIC CONTROL POSTS

Post 1N – Close ramp indicated on map Post 2N – Close ramp indicated on map

Post 3N - Close ramp indicated on map

Post 4N - Close ramp indicated on map

Post 5N – Facilitate left-turn traffic from US 1 (Jefferson Davis Hwy) NB onto US 17 (Warrenton Rd ) WB

# **DETOUR ROUTING INSTRUCTIONS**

- Take Exit 126 to US 1 (Jefferson Davis Hwy) NB
- Continue along US 1 (Jefferson Davis Hwy) for 5.0 mi
- Turn LEFT onto US 17 (Warrenton Rd) WB
- Continue along US 17 (Warrenton Rd) for 1.5 mi.
- Take RIGHT exit for the I-95 NB access ramp

#### CHANGEABLE MESSAGE SIGNS\*\*\*\*

DMS 4150; I-95 NB at MM 122.4

Page 1: I-95 NORTH | CLOSED AHEAD | FOLLOW

DETOUR

DMS CCS095NB1000; DMS CCS295NB0396
Page 1: I-95 NORTH | CLOSED | AT EXIT 126

Page 2: USE | ALTERNATE | ROUTES

# COORDINATING AGENCIES

Richmond TOC	Virginia State Police – Area Office 2	Fredericksburg Police Department
Stafford County Public Works	Spotsylvania Utilities/Public Works	Fredericksburg Public Works
Stafford County Sherriff's Office	Spotsylvania County Sherriff's Office	

Intersection	Operated By	Control Type*	Operation Type**
US 1 (Jefferson Davis Hwy) @ I-95 SB access ramp	VDOT	Remote	
US 1 (Jefferson Davis Hwy) @ I-95 B access ramp	VDOT	Remote	
US 1 (Jefferson Davis Hwy) @ Market St	VDOT	Remote	
US 1 (Jefferson Davis Hwy) @ Mine Rd	VDOT	Remote	
US 1 (Jefferson Davis Hwy) @ Rte 208 (Courthouse Rd)	VDOT	Remote	
US 1 (Jefferson Davis Hwy) @ Lassen Ln	VDOT	Remote	
US 1 (Jefferson Davis Hwy) @ Loren Dr	VDOT	Remote	
US 1 (Jefferson Davis Hwy) @ Hudgins Rd	VDOT	Remote	
US 1 (Jefferson Davis Hwy) @ US 17 (Warrenton Rd)	VDOT	Remote	
US 17 (Warrenton Rd) @ Lendall Ln	VDOT	Remote	
US 17 (Warrenton Rd) @ Short St	VDOT	Remote	

<sup>\*</sup> Control Type: Remote or On-Site

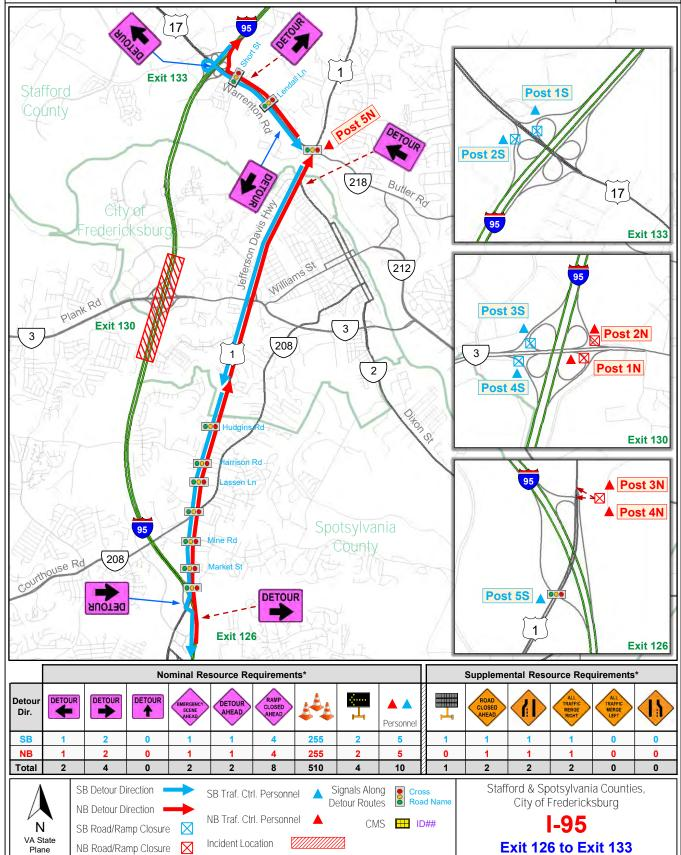
<sup>\*\*</sup> C = Coordinated; U = Uncoordinated; TBC = Time-Base Coordinated







Sheet 2 of 2









### **I-95 SOUTHBOUND**

TRAFFIC CONTROL POSTS

# Post 1S - Close ramp indicated on map

Post 2S - Close ramp indicated on map

Post 3S – Facilitate left-turn traffic from US 1 (Jefferson Davis Hwy) SB onto the I-95 SB access ramp

# **I-95 NORTHBOUND**

TRAFFIC CONTROL POSTS

Post 1N – Close ramp indicated on map Post 2N - Close ramp indicated on map

#### **DETOUR ROUTING INSTRUCTIONS**

- Take Exit 130 to Rte 3 (Plank Rd) EB
- Continue along Rte 3 (Plank Rd) for 1.2 mi.
- Take RIGHT exit for US 1 (Jefferson Davis Hwy) SB
- Continue along US 1 (Jefferson Davis Hwy) for 4.0
- Turn LEFT at the traffic signal for the I-95 SB access ramp

#### **DETOUR ROUTING INSTRUCTIONS**

- Take Exit 126 to US 1 (Jefferson Davis Hwy) NB
- Continue along US 1 (Jefferson Davis Hwy) for 4.0
- Take RIGHT exit for Rte 3 (Plank Rd) WB
- Continue along Rte 3 (Plank Rd) for 1.0 mi.
- Take RIGHT exit for the I-95 NB access ramp

#### CHANGEABLE MESSAGE SIGNS\*\*\*\*

PCMS; I-95 SB 1.0 mi. prior to Exit 130 Page 1: I-95 S | CLOSED | AHEAD Page 2: FOLLOW | DETOUR

PCMS; I-95 NB 2.0 mi. prior to Exit 133

Page 1: I-95 SOUTH | CLOSED AHEAD | FOLLOW

**DETOUR** 

DMS 4175; DMS 1670; DMS 1810; DMS 4185 Page 1: I-95 SOUTH | CLOSED | AT EXIT 130

Page 2: USE | ALTERNATE | ROUTES

# CHANGEABLE MESSAGE SIGNS\*\*\*\*

DMS 4150; I-95 NB at MM 122.4

Page 1: I-95 NORTH | CLOSED AHEAD | FOLLOW

**DETOUR** 

DMS CCS095NB1000; DMS CCS295NB0396 Page 1: I-95 NORTH | CLOSED | AT EXIT 126

Page 2: USE | ALTERNATE | ROUTES

# COORDINATING AGENCIES

Richmond TOC	Virginia State Police – Area Office 2	Fredericksburg Police Department
Stafford County Public Works	Spotsylvania Utilities/Public Works	Fredericksburg Public Works
Stafford County Sherriff's Office	Spotsylvania County Sherriff's Office	

Intersection	Operated By	Control Type*	Operation Type**
US 1 (Jefferson Davis Hwy) @ I-95 SB access ramp	VDOT	Remote	
US 1 (Jefferson Davis Hwy) @ I-95 NB access ramp	VDOT	Remote	
US 1 (Jefferson Davis Hwy) @ Market St	VDOT	Remote	
US 1 (Jefferson Davis Hwy) @ Mine Rd	VDOT	Remote	
US 1 (Jefferson Davis Hwy) @ Rte 208 (Courthouse Rd)	VDOT	Remote	
US 1 (Jefferson Davis Hwy) @ Lassen Ln	VDOT	Remote	
US 1 (Jefferson Davis Hwy) @ Loren Dr	VDOT	Remote	
US 1 (Jefferson Davis Hwy) @ Hudgins Rd	VDOT	Remote	
Rte 3 (Plank Rd) @ Altoona Dr	VDOT	Remote	
Rte 3 (Plank Rd) @ Gateway Blvd	VDOT	Remote	

<sup>\*</sup> Control Type: Remote or On-Site


<sup>\*\*</sup> C = Coordinated; U = Uncoordinated; TBC = Time-Base Coordinated







Sheet 2 of 2









#### TRAFFIC CONTROL POSTS

Post 1S – Facilitate traffic from the I-95 SB off-ramp onto the I-95 SB on-ramp

#### **DETOUR ROUTING INSTRUCTIONS**

- Take Exit 126 to US 1 (Jefferson Davis Hwy) SB
- Continue on ramp crossing US 1 (Jefferson Davis Hwy) at traffic signal and enter onto I-95 SB access ramp

#### **I-95 NORTHBOUND**

#### TRAFFIC CONTROL POSTS

NONE

#### DETOUR ROUTING INSTRUCTIONS

- Take Exit 126 to US 1 (Jefferson Davis Hwy) NB
- Continue along US 1 (Jefferson Davis Hwy) for 4.0 mi.
- Take RIGHT exit for Rte 3 (Plank Rd) WB
- Continue along Rte 3 (Plank Rd) for 1.0 mi.
- Take RIGHT exit for the I-95 NB access ramp

#### CHANGEABLE MESSAGE SIGNS\*\*\*\*

PCMS; I-95 SB 2.0 mi. prior to Exit 130
Page 1: I-95 S | CLOSED | AHEAD
Page 2: FOLLOW | DETOUR
DMS 4165; I-95 SB at MM 129.0
Page 1: I-95 S | CLOSED | AHEAD
Page 2: FOLLOW | DETOUR

DMS 1670; DMS 1810; DMS 4185; DMS 4175
Page 1: I-95 SOUTH | CLOSED | AT EXIT 126
Page 2: USE | ALTERNATE | ROUTES

#### CHANGEABLE MESSAGE SIGNS\*\*\*\*

DMS 4150; I-95 NB at MM 122.4

Page 1: I-95 NORTH | CLOSED AHEAD | FOLLOW

DETOUR

DMS CCS095NB1000; DMS CCS295NB0396 Page 1: I-95 NORTH | CLOSED | AT EXIT 126

Page 2: USE | ALTERNATE | ROUTES

#### **COORDINATING AGENCIES**

Richmond TOC	Virginia State Police – Area Office 2	
Spotsylvania Utilities/Public Works	Fredericksburg Police Department	
Spotsylvania County Sherriff's Office	Fredericksburg Public Works	

Intersection	Operated By	Control Type*	Operation Type**
US 1 (Jefferson Davis Hwy) @ I-95 SB access ramp	VDOT	Remote	
US 1 (Jefferson Davis Hwy) @ I-95 NB access ramp	VDOT	Remote	
US 1 (Jefferson Davis Hwy) @ Market St	VDOT	Remote	
US 1 (Jefferson Davis Hwy) @ Mine Rd	VDOT	Remote	
US 1 (Jefferson Davis Hwy) @ Rte 208 (Courthouse Rd)	VDOT	Remote	
US 1 (Jefferson Davis Hwy) @ Lassen Ln	VDOT	Remote	
US 1 (Jefferson Davis Hwy) @ Loren Dr	VDOT	Remote	
US 1 (Jefferson Davis Hwy) @ Hudgins Rd	VDOT	Remote	
Rte 3 (Plank Rd) @ Altoona Dr	VDOT	Remote	
Rte 3 (Plank Rd) @ Gateway Blvd	VDOT	Remote	


<sup>\*</sup> Control Type: Remote or On-Site







<sup>\*\*</sup> C = Coordinated; U = Uncoordinated; TBC = Time-Base Coordinated





SB Detour Direction NB Detour Direction

NB Traf. Ctrl. Personnel SB Road/Ramp Closure

SB Traf. Ctrl. Personnel

Incident Location



CMS



**Ⅲ** ID##

Spotsylvania County & City of Fredericksburg

Post 1S

**I-95** 

**Exit 126** 







**Exit 126** 

NB Road/Ramp Closure

INCIDENT DETOUR PLAN	1012
I-95 SOUTHBOUND	I-95 NORTHBOUND
TRAFFIC CONTROL POSTS	TRAFFIC CONTROL POSTS
Post 1S – Close ramp indicated on map	Post 1N – Close ramp indicated on map and facilitate left- turn traffic from I-95 NB off-ramp onto Rte 606 (Mudd Tavern Rd) WB Post 2N – Facilitate left-turn traffic from US 1 (Jefferson Davis Hwy) NB onto the I-95 NB access ramp
DETOUR ROUTING INSTRUCTIONS	DETOUR ROUTING INSTRUCTIONS
<ul> <li>Take Exit 126 to US 1 (Jefferson Davis Hwy) SB</li> <li>Continue along US 1 (Jefferson Davis Hwy) for 7.3 mi.</li> <li>Turn LEFT onto Rte 606 (Morris Rd) EB</li> <li>Continue along Rte 606 (Morris Rd) for 0.5 mi.</li> <li>Take RIGHT exit onto the I-95 SB access ramp</li> </ul>	<ul> <li>Take Exit 118 to Rte 606 (Mudd Tavern Rd)</li> <li>Immediately turn LEFT onto Rte 606 (Mudd Tavern Rd) WB</li> <li>Continue along Rte 606 (Mudd Tavern Rd) for 0.7 mi.</li> <li>Turn RIGHT onto US 1 (Jefferson Davis Hwy) NB</li> <li>Continue along US 1 (Jefferson Davis Hwy) for 7.7 mi.</li> <li>Turn LEFT onto the I-95 NB access ramp</li> </ul>
CHANGEABLE MESSAGE SIGNS**** PCMS; I-95 SB 2.0 mi. prior to Exit 130	CHANGEABLE MESSAGE SIGNS**** PCMS; I-95 NB, 1.0 mi prior to Exit 118
Page 1: I-95 S   CLOSED   AHEAD	Page 1: I-95 N   CLOSED   AHEAD
Page 2: FOLLOW   DETOUR  DMS 1670; DMS 1810; DMS 4165; DMS 4175	Page 2: FOLLOW   DETOUR   AHEAD  DMS CCS095NB1000; DMS CCS295NB0396
5.1.5 15.5, 5.11.5 1515, 5.11.5 11.50, 5.11.5 11.75	5.11.5 CCCCCO112 1000, DIVIG CCCCCO1120000

#### **COORDINATING AGENCIES**

ALTERNATE ROUTE

Richmond TOC	Virginia State Police – Area Office 2	
Spotsylvania Utilities/Public Works		
Spotsylvania County Sherriff's Office		

#### SIGNALS ALONG DETOUR ROUTES

Page 1: I-95 SOUTH | CLOSED AT EXIT 126 | USE

Intersection	Operated By	Control Type*	Operation Type**
US 1 (Jefferson Davis Hwy) @ Rte 606 (Morris Rd)	VDOT	Remote	
US 1 (Jefferson Davis Hwy) @ S Roxbury Mill Rd	VDOT	Remote	
US 1 (Jefferson Davis Hwy) @ Spotsylvania County Pkwy	VDOT	Remote	
US 1 (Jefferson Davis Hwy) @ US 17 (Mills Rd)	VDOT	Remote	
US 1 (Jefferson Davis Hwy) @ Southpoint Pkwy	VDOT	Remote	
US 1 (Jefferson Davis Hwy) @ KFC entrance	VDOT	Remote	
US 1 (Jefferson Davis Hwy) @ I-95 SB Ramp	VDOT	Remote	
US 1 (Jefferson Davis Hwy) @ I-95 NB Ramp	VDOT	Remote	

<sup>\*</sup> Control Type: Remote or On-Site

Page 1: I-95 NORTH | CLOSED | AT EXIT 118


Page 2: USE | ALTERNATE | ROUTES







<sup>\*\*</sup> C = Coordinated; U = Uncoordinated; TBC = Time-Base Coordinated











# TRAFFIC CONTROL POSTS

**I-95 SOUTHBOUND** 

Post 1S – Facilitate traffic from the I-95 SB off-ramp onto the I-95 SB on-ramp

#### **DETOUR ROUTING INSTRUCTIONS**

- Take Exit 118 to Rte 606 (Morris Rd)
- Proceed STRAIGHT onto the I-95 SB access ramp

#### CHANGEABLE MESSAGE SIGNS\*\*\*\*

DMS 4155; I-95 SB at MM 122.4

Page 1: I-95 SOUTH | CLOSED | AHEAD

Page 2: FOLLOW | DETOUR

DMS 4165; DMS 1670; DMS 1810; DMS 4185; DMS 4175

Page 1: I-95 SOUTH | CLOSED AT EXIT 118

Page 2: USE | ALTERNATE | ROUTE

#### **I-95 NORTHBOUND**

#### TRAFFIC CONTROL POSTS

Post 1N – Facilitate traffic from the I-95 NB off-ramp onto the I-95 NB on-ramp

#### **DETOUR ROUTING INSTRUCTIONS**

- Take Exit 118 to Rte 606 (Mudd Tavern Rd)
- Proceed STRAIGHT onto the I-95 NB access ramp

#### CHANGEABLE MESSAGE SIGNS\*\*\*\*

PCMS; I-95 NB, 1.0 mi prior to Exit 118 Page 1: I-95 N | CLOSED | AHEAD Page 2: FOLLOW | DETOUR

DMS CCS095NB1000; DMS CCS295NB0396
Page 1: I-95 NORTH | CLOSED | AT EXIT 118

Page 2: USE | ALTERNATE | ROUTES

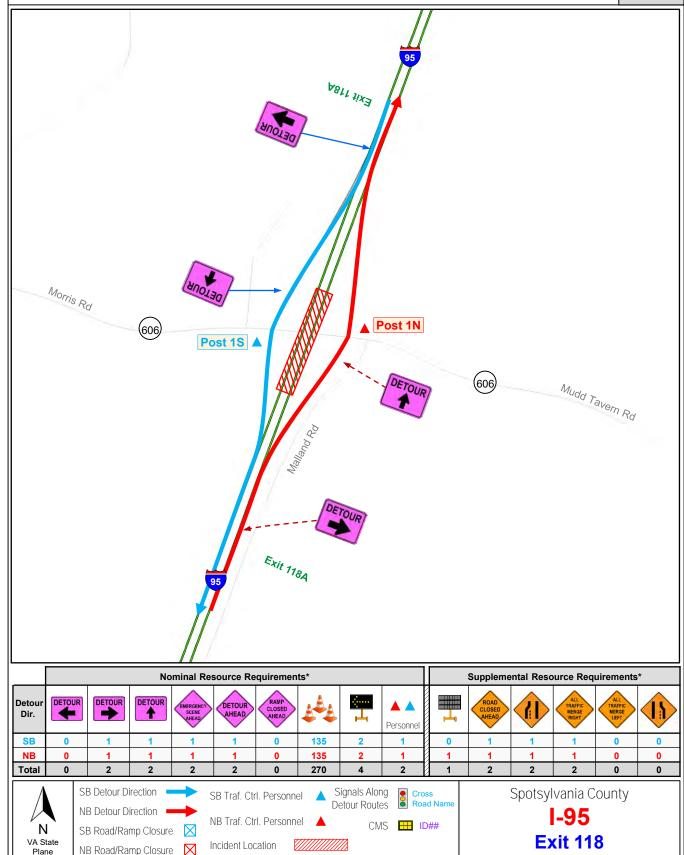
#### COORDINATING AGENCIES

Richmond TOC	Virginia State Police – Area Office 2	
Spotsylvania Utilities/Public Works		
Spotsylvania County Sherriff's Office		















#### I-95 NORTHBOUND

#### TRAFFIC CONTROL POSTS

#### TRAFFIC CONTROL POSTS

Post 1S – Close ramp indicated on map

Post 2S – Facilitate left-turn traffic from Rte 606 (Morris Rd) WB onto US 1 (Jefferson Davis Hwy) SB

Post 3S – Facilitate left-turn traffic from US 1 (Jefferson Davis Hwy) SB onto Rte 639 (Ladysmith Rd) EB Post 1N – Close ramp indicated on map and facilitate leftturn traffic from I-95 NB off-ramp onto Rte 639 (Ladysmith Rd) WB

Post 2N – Facilitate left-turn traffic from Rte 606 (Morris Rd) EB onto the I-95 NB access ramp

#### **DETOUR ROUTING INSTRUCTIONS**

#### • Take Exit 118 to Rte 606 (Morris Rd) WB

- Continue along Rte 606 (Morris Rd) for 0.5 mi.
- Turn LEFT onto US 1 (Jefferson Davis Hwy) SB
- Continue along US 1 (Jefferson Davis Hwy) for 8.2
- Turn LEFT onto Rte 639 (Ladysmith Rd) EB
- Continue along Rte 639 (Ladysmith Rd) for 0.8 mi.
- Take RIGHT exit onto the I-95 SB access ramp

#### **DETOUR ROUTING INSTRUCTIONS**

- Take Exit 110 for Rte 639 (Ladysmith Rd) WB
- Continue along Rte 639 (Ladysmith Rd) for 0.9 mi.
- Turn RIGHT onto US 1(Jefferson Davis Hwy) NB
- Continue along US 1(Jefferson Davis Hwy) for 8.2 mi.
- Turn RIGHT onto Rte 606 (Mudd Tavern Rd) EB
- Continue along Rte 606 (Mudd Tavern Rd) for 0.6 mi.
- Turn LEFT onto the I-95 NB access ramp

#### CHANGEABLE MESSAGE SIGNS\*\*\*\*

DMS 4155; I-95 SB at MM 122.4

Page 1: I-95 SOUTH | CLOSED | AHEAD

Page 2: FOLLOW | DETOUR

DMS 4165; DMS 1670; DMS 1810; DMS 4185; DMS 4175

Page 1: I-95 SOUTH | CLOSED AT EXIT 118

Page 2: USE | ALTERNATE | ROUTE

#### CHANGEABLE MESSAGE SIGNS\*\*\*\*

PCMS; I-95 NB, 1.0 mi prior to Exit 110 Page 1: I-95 N | CLOSED | AHEAD

Page 2: FOLLOW | DETOUR

DMS CCS095NB1000; DMS CCS295NB0396

Page 1: I-95 NORTH | CLOSED | AT EXIT 110

Page 2: USE | ALTERNATE | ROUTES

#### COORDINATING AGENCIES

Richmond TOC	Virginia State Police – Area Office 2	
Caroline County ECC	Spotsylvania Utilities/Public Works	
Virginia State Police – Area Office 1	Spotsylvania County Sherriff's Office	

Intersection	Operated By	Control Type*	Operation Type**
US 1 (Jefferson Davis Hwy) @ Rte 639 (Ladysmith Rd)	VDOT	Remote	
US 1 (Jefferson Davis Hwy) @ Rte 606 (Morris Rd)	VDOT	Remote	

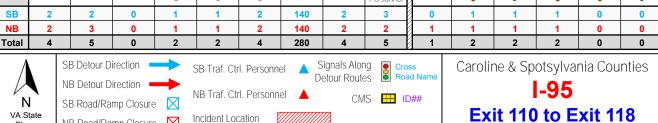
<sup>\*</sup> Control Type: Remote or On-Site







<sup>\*\*</sup> C = Coordinated; U = Uncoordinated; TBC = Time-Base Coordinated









Incident Location

VA State

Plane

NB Road/Ramp Closure

Sheet 1 of 2

#### **I-95 SOUTHBOUND**

#### TRAFFIC CONTROL POSTS

Post 1S – Close ramp indicated on map

Post 2S – Facilitate left-turn traffic from US 1 (Jefferson Davis Hwy) SB off-ramp onto Russell Rd

## DETOUR ROUTING INSTRUCTIONS

- Take Exit 150A to Rte 619 (Joplin Rd) EB
- Continue along Rte 619 (Joplin Rd) for 0.5 mi.
- Turn RIGHT onto US 1 (Jefferson Davis Hwy) SB
- Continue along US 1 (Jefferson Davis Hwy) for 2.1
- Turn RIGHT at ramp for Quantico Marine Corps Base
- Continue for 0.2 mi.
- Turn LEFT onto Russell Rd WB
- Continue along Russell Rd for 0.6 mi.
- Take RIGHT Exit to merge onto I-95 SB

#### CHANGEABLE MESSAGE SIGNS\*\*\*\*

PCMS; I-95 SB 1.0 mi. prior to Exit 150 Page 1: I-95 S | CLOSED | AHEAD Page 2: FOLLOW | DETOUR

DMS 1940; DMS 1950; DMS 1870; DMS 1150; DMS 1880; DMS 1160; DMS 1670; DMS 1840; DMS 1930; DMS 1810;

DMS 1350

Page 1: I-95 SOUTH | CLOSED | AT EXIT 150

Page 2: USE | ALTERNATE | ROUTES

#### **I-95 NORTHBOUND**

TRAFFIC CONTROL POSTS

Post 1N – Close ramp indicated on map

Post 2N – Facilitate left-turn traffic from Russell Rd onto US 1 (Jefferson Davis Hwy) NB

Post 3N – Facilitate left-turn traffic from US 1 (Jefferson Davis Hwy) NB onto Rte 619 (Joplin Rd) WB

#### DETOUR ROUTING INSTRUCTIONS

- Take Exit 148 and keep RIGHT to Russell Rd EB
- Continue along Russell Rd for 0.7 mi.
- Turn LEFT to merge onto US 1 (Jefferson Davis Hwy) NB
- Continue along US 1 (Jefferson Davis Hwy) for 2.1 mi.
- Turn LEFT onto Rte 619 (Joplin Rd) WB
- Continue along Rte 619 (Joplin Rd) for 0.4 mi.
- Take RIGHT Exit to merge onto I-95 NB

#### CHANGABLE MESSAGE SIGNS

PCMS; I-95 NB 1.0 mi. prior to Exit 148
Page 1: I-95 N | CLOSED | AHEAD
Page 2: FOLLOW | DETOUR

DMS 4170; DMS 4160; DMS 4150; DMS CCS095NB1000;

DMS CCS295NB0396

Page 1: I-95 NORTH | CLOSED | AT EXIT 148

Page 2: USE | ALTERNATE | ROUTES

#### **COORDINATING AGENCIES**

	McConnell PSTOC	
l	Prince William County Police	
١	Virginia State Police – Area Office 11	

Intersection	Operated By	Control Type*	Operation Type**
Russell Rd @ I-95 SB Ramp	VDOT	Remote	
Russell Rd @ I-95 NB Off-Ramp	VDOT	Remote	
Russell Rd @ I-95 NB On-Ramp	VDOT	Remote	
US 1 (Jefferson Davis Hwy) @ USMC Museum	VDOT	Remote	
US 1 (Jefferson Davis Hwy) @ Rte 619 (Joplin Rd)	VDOT	Remote	U


<sup>\*</sup> Control Type: Remote or On-Site







<sup>\*\*</sup> C = Coordinated; U = Uncoordinated; TBC = Time-Base Coordinated









#### TRAFFIC CONTROL POSTS

Post 1S – Close ramp indicated on map

Post 2S – Facilitate left-turn traffic from I-95 SB ramp onto Russell Rd EB

#### **DETOUR ROUTING INSTRUCTIONS**

- Take Exit 148A to Russell Rd
- Take LEFT onto Russell Rd EB
- Continue along Russell Rd for 0.7 mi.
- Turn RIGHT onto US 1 (Jefferson Davis Hwy) SB
- Continue along US 1 (Jefferson Davis Hwy) for 4.8 mi.
- Turn RIGHT onto Rte 610 (Garrisonville Rd) WB
- Continue along Rte 610 (Garrisonville Rd) for 0.2 mi.
- Take RIGHT exit for the I-95 SB access ramp

#### **CHANGEABLE MESSAGE SIGNS\*\*\*\***

PCMS; I-95 SB 1.0 mi. prior to Exit 148
Page 1: I-95 S | CLOSED | AHEAD
Page 2: FOLLOW | DETOUR

PCMS; I-95 SB 2.0 mi. prior to Exit 150 Page 1: I-95 S | CLOSED | AT EX148

Page 2: USE | ALT | ROUTE

DMS 1940; DMS 1950; DMS 1870; DMS 1150; DMS 1880; DMS 1160; DMS 1670; DMS 1840; DMS 1930; DMS 1810;

Page 1: I-95 SOUTH | CLOSED | AT EXIT 148

Page 2: USE | ALTERNATE | ROUTES

#### I-95 NORTHBOUND

TRAFFIC CONTROL POSTS

Post 1N – Close ramp indicated on map

Post 2N - Close ramp indicated on map

Post 3N – Facilitate left-turn traffic from I-95 NB ramp onto US 1 (Jefferson Davis Hwy) NB

#### **DETOUR ROUTING INSTRUCTIONS**

- Take Exit 143A to US 1 (Jefferson Davis Hwy)
- Take LEFT onto US 1 (Jefferson Davis Hwy) NB
- Continue along US 1 (Jefferson Davis Hwy) for 5.2 mi.
- Turn RIGHT onto Russell Rd WB
- Continue along Russell Rd for 0.6 mi.
- Take RIGHT exit for the I-95 NB access ramp

#### **CHANGEABLE MESSAGE SIGNS\*\*\*\***

PCMS; I-95 NB 1.0 mi. prior to Exit 143 Page 1: I-95 N | CLOSED | AHEAD Page 2: FOLLOW | DETOUR

DMS 4170; DMS 4160; DMS 4150; DMS CCS095NB1000;

DMS CCS295NB0396

Page 1: I-95 NORTH | CLOSED | AT EXIT 148

Page 2: USE | ALTERNATE | ROUTES

#### **COORDINATING AGENCIES**

McConnell PSTOC	Stafford County Public Works	
Prince William County Police	Stafford County Sheriff's Office	
Richmond TOC	Virginia State Police - Area Office 11	

#### SIGNALS ALONG DETOUR ROUTES

Intersection	Operated By	Control Type*	Operation Type**
I-95 Exit Ramp @ Entrance to Aquia Towne Center	VDOT	Remote	
US 1 (Jefferson Davis Hwy) @ Rte 610 (Garrisonville Rd)	VDOT	Remote	
US 1 (Jefferson Davis Hwy) @ Port Aquia Dr	VDOT	Remote	
US 1 (Jefferson Davis Hwy) @ Acadia St	VDOT	Remote	
US 1 (Jefferson Davis Hwy) @ Rte 637 (Telegraph Rd)	VDOT	Remote	
Russell Rd @ I-95 Entrance Ramp	VDOT	Remote	
Russell Rd @ I-95 Exit Ramp	VDOT	Remote	
Russell Rd @ I-95 Exit Ramp	VDOT	Remote	

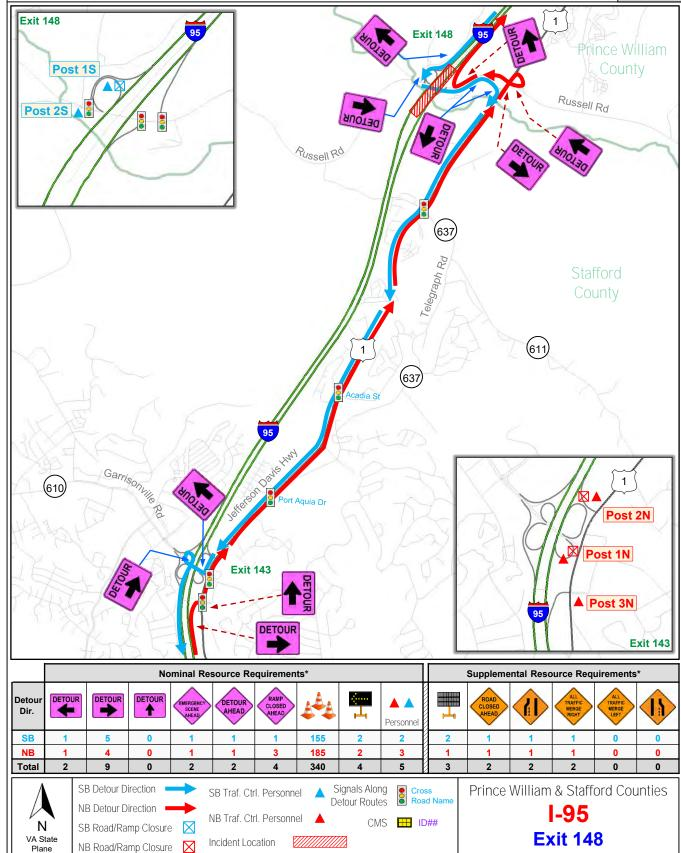
<sup>\*\*</sup> C = Coordinated; U = Uncoordinated; TBC = Time-Base Coordinated







\* Control Type: Remote or On-Site









#### TRAFFIC CONTROL POSTS

Post 1S – Close ramp indicated on map

Post 2S – Facilitate left-turn traffic from I-95 SB ramp onto Russell Rd EB

#### **DETOUR ROUTING INSTRUCTIONS**

- Take Exit 148A to Russell Rd
- Take LEFT onto Russell Rd EB
- Continue along Russell Rd for 0.7 mi.
- Turn RIGHT onto US 1 (Jefferson Davis Hwy) SB
- Continue along US 1 (Jefferson Davis Hwy) for 4.8 mi.
- Turn RIGHT onto Rte 610 (Garrisonville Rd) WB
- Continue along Rte 610 (Garrisonville Rd) for 0.2 mi.
- Take RIGHT exit for the I-95 SB access ramp

#### **CHANGEABLE MESSAGE SIGNS\*\*\*\***

PCMS; I-95 SB 1.0 mi. prior to Exit 148 Page 1: I-95 S | CLOSED | AHEAD Page 2: FOLLOW | DETOUR

PCMS; I-95 SB 2.0 mi. prior to Exit 150 Page 1: I-95 S | CLOSED | AT EX148

Page 2: USE | ALT | ROUTE

DMS 1870; DMS 1880; DMS 1160; DMS 1670; DMS 1840;

DMS 1930; DMS 1810

Page 1: I-95 SOUTH | CLOSED | AT EXIT 148

Page 2: USE | ALTERNATE | ROUTES

#### I-95 NORTHBOUND

TRAFFIC CONTROL POSTS

Post 1N – Close ramp indicated on map

Post 2N - Close ramp indicated on map

Post 3N – Facilitate left-turn traffic from I-95 NB ramp onto US 1 (Jefferson Davis Hwy) NB

#### **DETOUR ROUTING INSTRUCTIONS**

- Take Exit 143A to US 1 (Jefferson Davis Hwy)
- Take LEFT onto US 1 (Jefferson Davis Hwy) NB
- Continue along US 1 (Jefferson Davis Hwy) for 5.2 mi.
- Turn RIGHT onto Russell Rd WB
- Continue along Russell Rd for 0.6 mi.
- Take RIGHT exit for the I-95 NB access ramp

#### **CHANGEABLE MESSAGE SIGNS\*\*\*\***

PCMS; I-95 NB 1.0 mi. prior to Exit 143 Page 1: I-95 N | CLOSED | AHEAD Page 2: FOLLOW | DETOUR

DMS 4170; DMS 4160; DMS 4150; DMS CCS095NB1000;

DMS CCS295NB0396

Page 1: I-95 NORTH | CLOSED | AT EXIT 148

Page 2: USE | ALTERNATE | ROUTES

#### COORDINATING AGENCIES


McConnell PSTOC	Stafford County Public Works	
Prince William County Police	Stafford County Sheriff's Office	
Richmond TOC	Virginia State Police - Area Office 11	

Intersection	Operated By	Control Type*	Operation Type**
I-95 Exit Ramp @ Entrance to Aquia Towne Center	VDOT	Remote	
US 1 (Jefferson Davis Hwy) @ Rte 610 (Garrisonville Rd)	VDOT	Remote	
US 1 (Jefferson Davis Hwy) @ Port Aquia Dr	VDOT	Remote	
US 1 (Jefferson Davis Hwy) @ Acadia St	VDOT	Remote	
US 1 (Jefferson Davis Hwy) @ Rte 637 (Telegraph Rd)	VDOT	Remote	
Russell Rd @ I-95 Entrance Ramp	VDOT	Remote	
Russell Rd @ I-95 Exit Ramp	VDOT	Remote	
Russell Rd @ I-95 Exit Ramp	VDOT	Remote	















#### TRAFFIC CONTROL POSTS

Post 1S - Close ramp indicated on map

Post 2S – Facilitate left-turn traffic from Rte 610 (Garrisonville Rd) WB onto Rte 684 (Mine Rd) SB

Post 3S – Facilitate left-turn traffic from Rte 1486 (Austin Ridge Dr) SB onto Rte 630 (Courthouse Rd) EB

#### **DETOUR ROUTING INSTRUCTIONS**

- Take Exit 143B to Rte 610 (Garrisonville Rd) WB
- Continue along Rte 610 (Garrisonville Rd) for 0.3 mi.
- Turn LEFT onto Rte 684 (Mine Rd) SB
- Continue along Rte 684 (Mine Rd) for 1.8 mi.
- Go STRAIGHT onto Rte 1486 (Austin Ridge Dr) SB
- Continue along Rte 1486 (Austin Ridge Dr) for 2.0 mi.
- Turn LEFT onto Rte 630 (Courthouse Rd) EB
- Continue along Rte 630 (Courthouse Rd) for 0.2 mi.
- Take RIGHT exit for the I-95 SB access ramp

#### CHANGEABLE MESSAGE SIGNS\*\*\*\*

DMS 4185; I-95 SB at MM 145.0

Page 1: I-95 SOUTH | CLOSED AHEAD | FOLLOW DETOUR

DETOUR

PCMS; I-95 SB 2.0 mi. prior to Exit 148 Page 1: I-95 S | CLOSED | AT EX143

Page 2: USE | ALT | ROUTE

DMS 1870: DMS 1880: DMS 1160: DMS 1670: DMS 1840:

DMS 1930; DMS 1810

Page 1: I-95 SOUTH | CLOSED | AT EXIT 143

Page 2: USE | ALTERNATE | ROUTES

#### **I-95 NORTHBOUND**

TRAFFIC CONTROL POSTS

Post 1N – Close ramp indicated on map

Post 2N – Facilitate left-turn traffic from I-95 NB ramp onto US 1 (Jefferson Davis Hwy) NB

Post 3N – Facilitate left-turn traffic from US 1 (Jefferson Davis Hwy) NB to the I-95 NB access ramp

#### **DETOUR ROUTING INSTRUCTIONS**

- Take Exit 143A to US 1 (Jefferson Davis Hwy)
- Take LEFT onto US 1 (Jefferson Davis Hwy) NB
- Continue along US 1 (Jefferson Davis Hwy) for 0.4 mi.
- Take LEFT exit for the I-95 NB access ramp

#### CHANGEABLE MESSAGE SIGNS\*\*\*\*

PCMS; I-95 NB 1.0 mi. prior to Exit 143 Page 1: I-95 N | CLOSED | AHEAD Page 2: FOLLOW | DETOUR

DMS 4170; DMS 4160; DMS 4150; DMS CCS095NB1000;

DMS CCS295NB0396

Page 1: I-95 NORTH | CLOSED | AT EXIT 143

Page 2: USE | ALTERNATE | ROUTES

#### COORDINATING AGENCIES

Richmond TOC	
Stafford County Public Works	
Stafford County Sheriff's Office	

Intersection	Operated By	Control Type*	Operation Type**
I-95 Exit Ramp @ US 1 (Jefferson Davis Hwy)	VDOT	Remote	
US 1 (Jefferson Davis Hwy) @ Washington Dr	VDOT	Remote	
Rte 610 (Garrisonville Rd) @ Salisbury Dr			
Rte 610 (Garrisonville Rd) @ Rte 684 (Mine Rd)			
Rte 684 (Mine Rd) @ Greenspring Dr			
Rte 684 (Mine Rd) @ Vine Pl			
Rte 684 (Mine Rd) @ Northampton Blvd			
Rte 1486 (Austin Ridge Dr) @ Rte 630 (Courthouse Rd)			
Rte 630 (Courthouse Rd) @ I-95 Entrance Ramp			

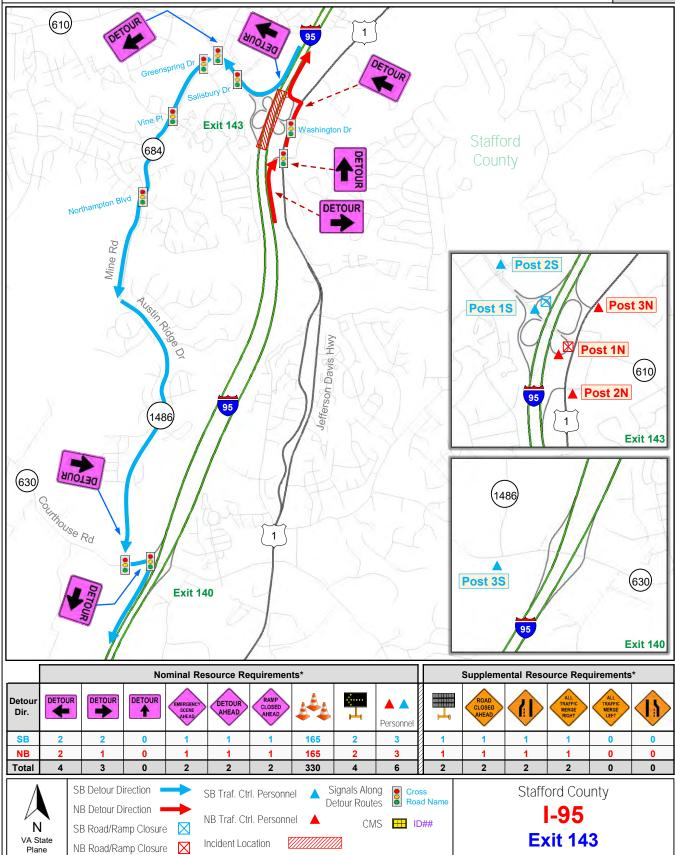
<sup>\*</sup> Control Type: Remote or On-Site

<sup>\*\*</sup> C = Coordinated; U = Uncoordinated; TBC = Time-Base Coordinated















#### TRAFFIC CONTROL POSTS

Post 1S – Close ramp indicated on map

Post 2S - Close ramp indicated on map

Post 3S – Facilitate left-turn traffic from Rte 630 (Courthouse Rd) WB to the I-95 SB access ramp

#### **DETOUR ROUTING INSTRUCTIONS**

- Take Exit 143A to Rte 610 (Garrisonville Rd) EB
- Continue along Rte 610 (Garrisonville Rd) for 0.2 mi.
- Turn RIGHT onto US 1 (Jefferson Davis Hwy) SB
- Continue along US 1 (Jefferson Davis Hwy) for 3.1 mi
- Turn RIGHT onto Rte 630 (Courthouse Rd) WB
- Continue along Rte 630 (Courthouse Rd) for 0.9 mi.
- Take LEFT exit for the I-95 SB access ramp

#### CHANGEABLE MESSAGE SIGNS\*\*\*\*

DMS 4185; I-95 SB at MM 145.0

Page 1: I-95 SOUTH | CLOSED AHEAD | FOLLOW DETOUR

PCMS; I-95 SB 2.0 mi. prior to Exit 143 Page 1: I-95 S | CLOSED | AT EX143

Page 2: USE | ALT | ROUTE

DMS 1870; DMS 1880; DMS 1160; DMS 1670; DMS 1840:

DMS 1930; DMS 1810

Page 1: I-95 SOUTH | CLOSED | AT EXIT 143

Page 2: USE | ALTERNATE | ROUTES

#### **I-95 NORTHBOUND**

#### TRAFFIC CONTROL POSTS

Post 1N – Close ramp indicated on map

Post 2N – Facilitate left-turn traffic from Rte 630 (Courthouse Rd) EB onto US 1 (Jefferson Davis Hwy) NB

Post 3N – Facilitate left-turn traffic from US 1 (Jefferson Davis Hwy) NB to the I-95 NB access ramp

#### **DETOUR ROUTING INSTRUCTIONS**

- Take Exit 140A to Rte 630 (Courthouse Rd)
- Take RIGHT onto Rte 630 (Courthouse Rd) EB
- Continue along Rte 630 (Courthouse Rd) for 0.7 mi.
- Take LEFT onto US 1 (Jefferson Davis Hwy) NB
- Continue along US 1 (Jefferson Davis Hwy) for 3.2 mi.
- Take LEFT exit for the I-95 NB access ramp

#### CHANGEABLE MESSAGE SIGNS\*\*\*\*

PCMS; I-95 NB 1.0 mi. prior to Exit 140
Page 1: I-95 N | CLOSED | AHEAD

Page 2: FOLLOW | DETOUR

DMS 4170; DMS 4160; DMS 4150; DMS CCS095NB1000;

DMS CCS295NB0396

Page 1: I-95 NORTH | CLOSED | AT EXIT 140

Page 2: USE | ALTERNATE | ROUTES

#### COORDINATING AGENCIES

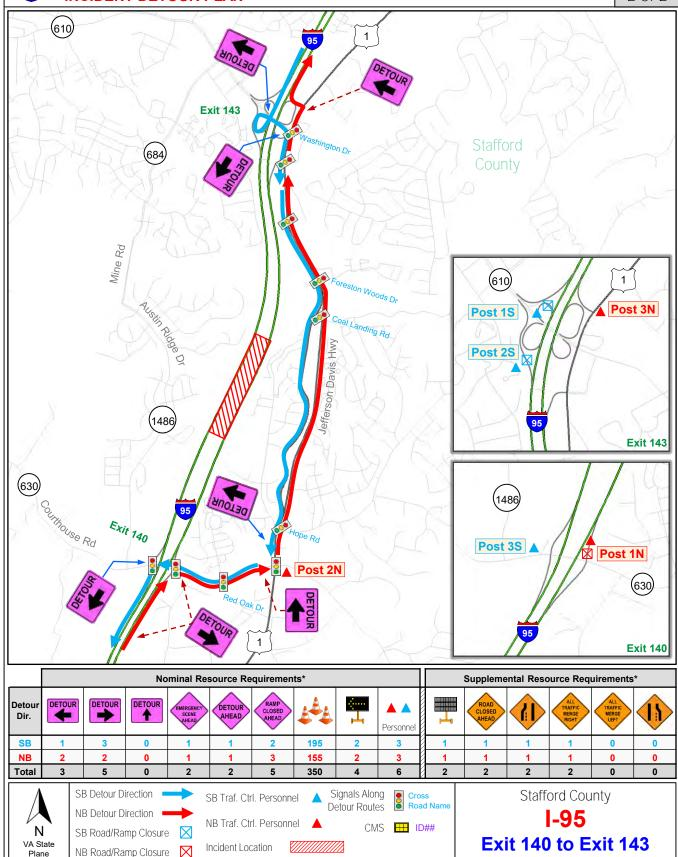
Richmond TOC	
Stafford County Public Works	
Stafford County Sheriff's Office	

Intersection	Operated By	Control Type*	Operation Type**
Rte 630 (Courthouse Rd) @ I-95 Entrance Ramp			
Rte 630 (Courthouse Rd) @ I-95 Exit Ramp			
Rte 630 (Courthouse Rd) @ Red Oak Dr			
US 1 (Jefferson Davis Hwy) @ Rte 630 (Courthouse Rd)	VDOT	Remote	
Rte 630 (Courthouse Rd) @ Hope Rd	VDOT	Remote	
Rte 630 (Courthouse Rd) @ Coal Landing Rd	VDOT	Remote	
Rte 630 (Courthouse Rd) @ Foreston Woods Dr	VDOT	Remote	
Rte 630 (Courthouse Rd) @ Entrance to Shopping Center	VDOT	Remote	
I-95 Exit Ramp @ US 1 (Jefferson Davis Hwy)	VDOT	Remote	
US 1 (Jefferson Davis Hwy) @ Washington Dr	VDOT	Remote	















#### TRAFFIC CONTROL POSTS

Post 1S – Facilitate thru traffic from I-95 SB off-ramp onto the I-95 SB on-ramp

#### **DETOUR ROUTING INSTRUCTIONS**

- Take Exit 140A to Rte 630 (Courthouse Rd)
- Continue STRAIGHT to the exit for the I-95 SB access ramp

#### CHANGEABLE MESSAGE SIGNS\*\*\*\*

PCMS; I-95 SB 1.0 mi. prior to Exit 140 Page 1: I-95 S | CLOSED | AHEAD Page 2: FOLLOW | DETOUR

DMS 4185

Page 1: I-95 SOUTH | CLOSED AT EXIT 140 | USE ALTERNATE ROUTE

DMS 1870; DMS 1880; DMS 1160; DMS 1670; DMS 1840;

DMS 1930; DMS 1810

Page 1: I-95 SOUTH | CLOSED | AT EXIT 140

Page 2: USE | ALTERNATE | ROUTES

#### **I-95 NORTHBOUND**

TRAFFIC CONTROL POSTS

Post 1N – Facilitate thru traffic from I-95 NB off-ramp onto the I-95 NB on-ramp

#### **DETOUR ROUTING INSTRUCTIONS**

- Take Exit 140A to Rte 630 (Courthouse Rd)
- Continue STRAIGHT to the exit for the I-95 NB access ramp

#### CHANGEABLE MESSAGE SIGNS\*\*\*\*

PCMS; I-95 NB 1.0 mi. prior to Exit 140 Page 1: I-95 N | CLOSED | AHEAD Page 2: FOLLOW | DETOUR

DMS 4170; DMS 4160; DMS 4150; DMS CCS095NB1000;

DMS CCS295NB0396

Page 1: I-95 NORTH | CLOSED | AT EXIT 140

Page 2: USE | ALTERNATE | ROUTES

#### **COORDINATING AGENCIES**

Richmond TOC	
Stafford County Public Works	
Stafford County Sheriff's Office	

Intersection	Operated By	Control Type*	Operation Type**
Rte 630 (Courthouse Rd) @ I-95 Entrance Ramp			
Rte 630 (Courthouse Rd) @ I-95 Exit Ramp			

<sup>\*</sup> Control Type: Remote or On-Site







<sup>\*\*</sup> C = Coordinated; U = Uncoordinated; TBC = Time-Base Coordinated







Incident Location

VA State

Plane

NB Road/Ramp Closure

#### TRAFFIC CONTROL POSTS

Post 1S – Close ramp indicated on map and facilitate leftturn traffic from I-95 SB ramp onto Rte 630 (Courthouse Rd) EB

Post 2S – Facilitate left-turn traffic from US 1 (Jefferson Davis Hwy) SB onto Centreport Pkwy WB

Post 3S – Facilitate left-turn traffic from Centreport Pkwy WB to the I-95 SB access ramp

#### **DETOUR ROUTING INSTRUCTIONS**

- Take Exit 140A to Rte 630 (Courthouse Rd)
- Take LEFT onto Rte 630 (Courthouse Rd) EB
- Continue along Rte 630 (Courthouse Rd) for 0.9 mi.
- Turn RIGHT onto US 1 (Jefferson Davis Hwy) SB
- Continue along US 1 (Jefferson Davis Hwy) for 4.7 mi.
- Turn LEFT onto Centreport Pkwy WB
- Continue along Centreport Pkwy for 1.2 mi.
- Take LEFT exit for the I-95 SB access ramp

#### CHANGEABLE MESSAGE SIGNS\*\*\*\*

PCMS; I-95 SB 1.0 mi. prior to Exit 140 Page 1: I-95 S | CLOSED | AHEAD

Page 2: FOLLOW | DETOUR

DMS 4185

Page 1: I-95 SOUTH | CLOSED AT EXIT 140 | USE

ALTERNATE ROUTE

DMS 1870; DMS 1880; DMS 1160; DMS 1670; DMS 1840;

DMS 1930; DMS 1810

Page 1: I-95 SOUTH | CLOSED | AT EXIT 140

Page 2: USE | ALTERNATE | ROUTES

#### **I-95 NORTHBOUND**

TRAFFIC CONTROL POSTS

Post 1N – Close ramp indicated on map

Post 2N – Facilitate left-turn traffic from US 1 (Jefferson Davis Hwy) NB onto Rte 630 (Courthouse Rd) WB

#### **DETOUR ROUTING INSTRUCTIONS**

- Take Exit 136A to Centreport Pkwy
- Continue along Centreport Pkwy for 0.7 mi.
- Take RIGHT onto US 1 (Jefferson Davis Hwy) NB
- Continue along US 1 (Jefferson Davis Hwy) for 4.7 mi.
- Take LEFT onto Rte 630 (Courthouse Rd) WB
- Continue along Rte 630 (Courthouse Rd) for 0.7 mi.
- Take RIGHT exit for the I-95 NB access ramp

#### **CHANGEABLE MESSAGE SIGNS\*\*\*\***

DMS 4170

Page 1: I-95 NORTH | CLOSED AHEAD | FOLLOW

DETOUR

DMS 4160; DMS 4150; DMS CCS095NB1000; DMS

CCS295NB0396

Page 1: I-95 NORTH | CLOSED | AT EXIT 136

Page 2: USE | ALTERNATE | ROUTES

#### COORDINATING AGENCIES

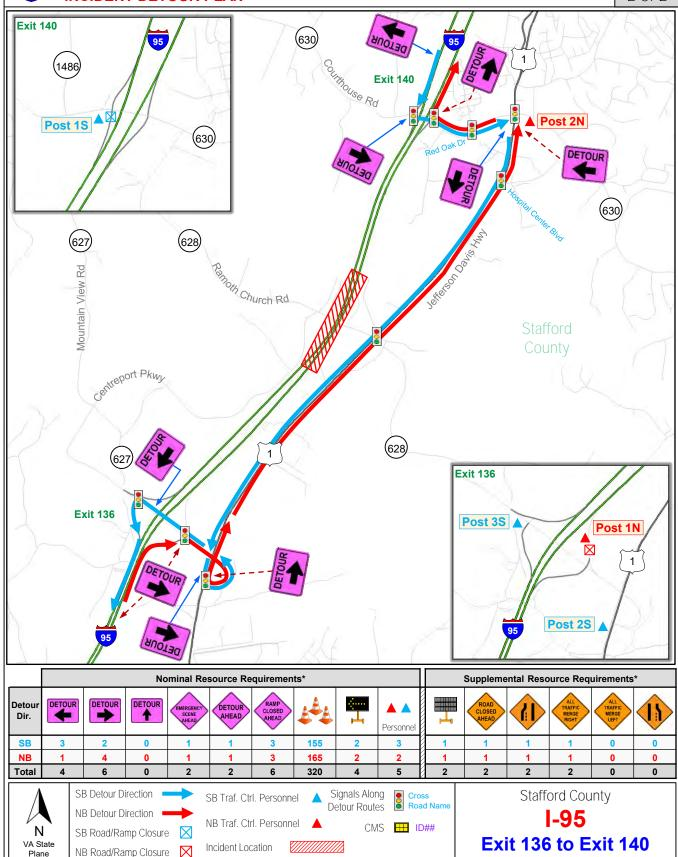
Richmond TOC	
Stafford County Public Works	
Stafford County Sheriff's Office	

Intersection	Operated By	Control Type*	Operation Type**
Centreport Pkwy @ I-95 Entrance Ramp			
Centreport Pkwy @ I-95 Exit Ramp			
Centreport Pkwy @ US 1 (Jefferson Davis Hwy)	VDOT	Remote	
US 1 (Jefferson Davis Hwy) @ Rte 628 (Ramoth Church Rd)	VDOT	Remote	
US 1 (Jefferson Davis Hwy) @ Hospital Center Blvd			
US 1 (Jefferson Davis Hwy) @ Rte 630 (Courthouse Rd)	VDOT	Remote	
Rte 630 (Courthouse Rd) @ Red Oak Dr			
Rte 630 (Courthouse Rd) @ I-95 Entrance Ramp			
Rte 630 (Courthouse Rd) @ I-95 Exit Ramp			















Sheet 1 of 2

#### **I-95 SOUTHBOUND**

#### TRAFFIC CONTROL POSTS

Post 1S – Facilitate thru traffic from I-95 SB off-ramp onto the I-95 SB on-ramp

#### **DETOUR ROUTING INSTRUCTIONS**

- Take Exit 136A to Centreport Pkwy
- Continue STRAIGHT to the exit for the I-95 SB access ramp

#### **CHANGEABLE MESSAGE SIGNS\*\*\*\***

DMS 4175; I-95 SB at MM 137.0

Page 1: I-95 SOUTH | CLOSED AHEAD | FOLLOW

DETOUR

PCMS; I-95 SB 2.0 mi. prior to Exit 140 Page 1: I-95 S | CLOSED | AT EX136

Page 2: USE | ALT | ROUTE

DMS 1160; DMS 1670; DMS 1840; DMS 1930; DMS 1810;

DMS 4185

Page 1: I-95 SOUTH | CLOSED | AT EXIT 136

Page 2: USE | ALTERNATE | ROUTES

#### **I-95 NORTHBOUND**

#### TRAFFIC CONTROL POSTS

Post 1N – Facilitate thru traffic from I-95 NB off-ramp onto the I-95 NB on-ramp

#### **DETOUR ROUTING INSTRUCTIONS**

- Take Exit 136A to Centreport Pkwy
- Continue STRAIGHT to the exit for the I-95 NB access ramp

#### CHANGEABLE MESSAGE SIGNS\*\*\*\*

DMS 4170

Page 1: I-95 NORTH | CLOSED AHEAD | FOLLOW DETOUR

DETOUR

DMS 4160; DMS 4150; DMS CCS095NB1000; DMS

CCS295NB0396

Page 1: I-95 NORTH | CLOSED | AT EXIT 136

Page 2: USE | ALTERNATE | ROUTES

#### COORDINATING AGENCIES

Richmond TOC	
Stafford County Public Works	
Stafford County Sheriff's Office	

Intersection	Operated By	Control Type*	Operation Type**
Centreport Pkwy @ I-95 Entrance Ramp			
Centreport Pkwy @ I-95 Exit Ramp			

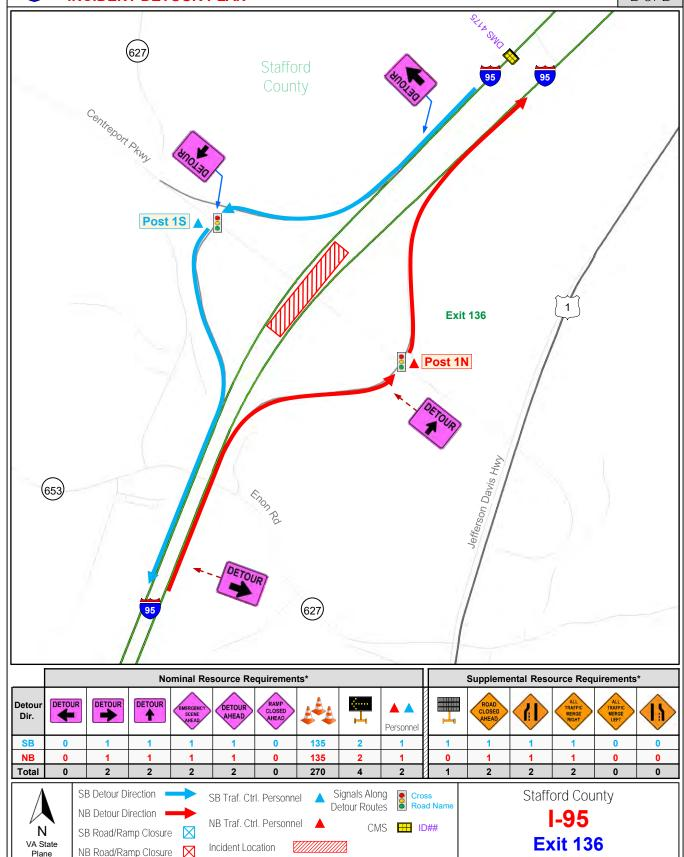
<sup>\*</sup> Control Type: Remote or On-Site







<sup>\*\*</sup> C = Coordinated; U = Uncoordinated; TBC = Time-Base Coordinated









# **BETWEEN EXIT 133 & EXIT 136**

#### **I-95 SOUTHBOUND**

#### TRAFFIC CONTROL POSTS

Post 1S – Close ramp indicated on map and facilitate leftturn traffic from I-95 SB ramp onto Centreport Pkwy EB

Post 2S - Facilitate left-turn traffic from Centreport Pkwy EB onto US 1 (Jefferson Davis Hwy) SB

# **I-95 NORTHBOUND** TRAFFIC CONTROL POSTS

Post 1N – Close ramp indicated on map

Post 2N - Close ramp indicated on map

Post 3N – Facilitate left-turn traffic from US 17 (Warrenton Rd) SB onto US 1 (Cambridge St) NB

#### **DETOUR ROUTING INSTRUCTIONS**

- Take Exit 136A to Centreport Pkwy
- Take LEFT onto Centreport Pkwy EB
- Continue along Centreport Pkwy for 1.2 mi.
- Turn LEFT onto US 1 (Jefferson Davis Hwy) SB
- Continue along US 1 (Jefferson Davis Hwy) for 3.1
- Turn RIGHT onto US 17 (Warrenton Rd) NB
- Continue along US 17 (Warrenton Rd) for 1.8 mi.
- Take RIGHT exit for the I-95 SB access ramp

#### **DETOUR ROUTING INSTRUCTIONS**

- Take Exit 133A to US 17 (Warrenton Rd)
- Continue along US 17 (Warrenton Rd) for 1.5 mi.
- Take LEFT onto US 1 (Cambridge St) NB
- Continue along US 1 (Cambridge St) for 3.1 mi.
- Take RIGHT onto Centreport Pkwy WB
- Continue along Centreport Pkwy for 0.6 mi.
- Take RIGHT exit for the I-95 NB access ramp

#### **CHANGEABLE MESSAGE SIGNS\*\*\*\***

DMS 4175; I-95 SB at MM 137.0

Page 1: I-95 SOUTH | CLOSED AHEAD | FOLLOW **DETOUR** 

PCMS; I-95 SB 2.0 mi. prior to Exit 140 Page 1: I-95 S | CLOSED | AT EX136

Page 2: USE | ALT | ROUTE

DMS 1160; DMS 1670; DMS 1840; DMS 1930; DMS 1810;

Page 1: I-95 SOUTH | CLOSED | AT EXIT 136

Page 2: USE | ALTERNATE | ROUTES

#### CHANGEABLE MESSAGE SIGNS\*\*\*\*

PCMS; I-95 NB 1.0 mi. prior to Exit 133 Page 1: I-95 N | CLOSED | AHEAD

Page 2: FOLLOW | DETOUR

DMS 4160; DMS 4150; DMS CCS095NB1000; DMS

CCS295NB0396

Page 1: I-95 NORTH | CLOSED | AT EXIT 133

Page 2: USE | ALTERNATE | ROUTES

#### COORDINATING AGENCIES

Richmond TOC	
Stafford County Public Works	
Stafford County Sheriff's Office	

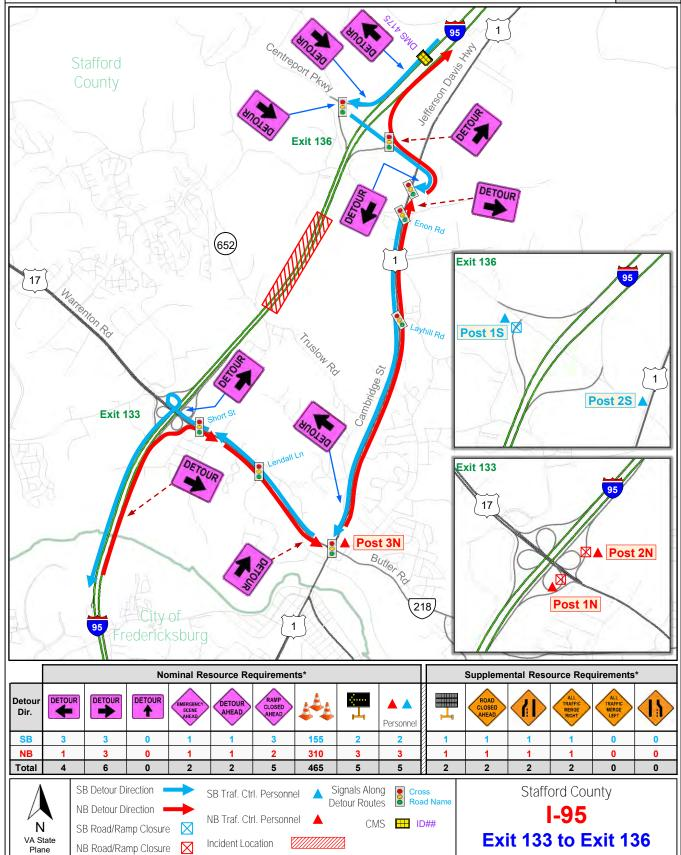
Intersection	Operated By	Control Type*	Operation Type**
US 17 (Warrenton Rd) @ Short St	VDOT	Remote	
US 17 (Warrenton Rd) @ Lendall Ln	VDOT	Remote	
US 17 (Warrenton Rd) @ US 1 (Cambridge St)	VDOT	Remote	
US 1 (Cambridge St) @ Layhill Rd	VDOT	Remote	
US 1 (Cambridge St) @ Enon Rd	VDOT	Remote	
US 1 (Jefferson Davis Hwy) @ Centreport Pkwy	VDOT	Remote	
Centreport Pkwy @ I-95 Exit Ramp			
Centreport Pkwy @ I-95 Entrance Ramp			

<sup>\*\*</sup> C = Coordinated; U = Uncoordinated; TBC = Time-Base Coordinated \* Control Type: Remote or On-Site















## TRAFFIC CONTROL POSTS

Post 1S - Close indicated ramp on map and facilitate leftturn traffic from I-95 SB ramp onto Centreport Pkwy EB

Post 2S - Close indicated ramp on map

Post 3S - Close indicated ramp on map

Post 4S - Facilitate left-turn traffic from Centreport Pkwy EB onto US 1 (Jefferson Davis Hwy) SB

#### **DETOUR ROUTING INSTRUCTIONS**

- Take Exit 136A to Centreport Pkwy
- Take LEFT onto Centreport Pkwy EB
- Continue along Centreport Pkwy for 1.2 mi.
- Turn LEFT onto US 1 (Jefferson Davis Hwy) SB
- Continue along US 1 (Jefferson Davis Hwy) for 5.2
- Turn RIGHT onto Rte 3 (Plank Rd) WB
- Continue along Rte 3 (Plank Rd) for 1.2 mi.
- Take RIGHT exit for the I-95 SB access ramp

#### CHANGEABLE MESSAGE SIGNS\*\*\*\*

DMS 4175; I-95 SB at MM 137.0

Page 1: I-95 SOUTH | CLOSED AHEAD | FOLLOW **DETOUR** 

PCMS; I-95 SB 2.0 mi. prior to Exit 140 Page 1: I-95 S | CLOSED | AT EX136

Page 2: USE | ALT | ROUTE

DMS 1160; DMS 1670; DMS 1840; DMS 1930; DMS 1810;

DMS 4185

Page 1: I-95 SOUTH | CLOSED | AT EXIT 136

Page 2: USE | ALTERNATE | ROUTES

#### I-95 NORTHBOUND

TRAFFIC CONTROL POSTS

Post 1N – Close indicated ramp on map

Post 2N - Close indicated ramp on map Post 3N - Close indicated ramp on map

Post 4N – Close indicated ramp on map

#### DETOUR ROUTING INSTRUCTIONS

- Take Exit 130A to Rte 3 (Plank Rd) EB
- Continue along Rte 3 (Plank Rd) for 1.0 mi.
- Take RIGHT exit onto US 1 (Jefferson Davis Hwy)
- Continue along US 1 (Jefferson Davis Hwy) for 5.3
- Take RIGHT onto Centreport Pkwy WB
- Continue along Centreport Pkwy for 0.6 mi.
- Take RIGHT exit for the I-95 NB access ramp

#### **CHANGEABLE MESSAGE SIGNS\*\*\*\***

DMS 4160; I-95 NB at MM 129.0

Page 1: I-95 NORTH | CLOSED AHEAD | FOLLOW

**DETOUR** 

DMS 4150; DMS CCS095NB1000; DMS CCS295NB0396

Page 1: I-95 NORTH | CLOSED | AT EXIT 133

Page 2: USE | ALTERNATE | ROUTES

#### COORDINATING AGENCIES

Fredericksburg Police Department	Stafford County Public Works	
Fredericksburg Public Works	Stafford County Sheriff's Office	
Richmond TOC		









Intersection	Operated By	Control Type*	Operation Type**
Rte 3 (Plank Rd) @ Gateway Blvd	VDOT	Remote	
Rte 3 (Plank Rd) @ Altoona Dr	VDOT	Remote	
US 17 (Warrenton Rd) @ US 1 (Cambridge St)	VDOT	Remote	
US 1 (Jefferson Davis Hwy) @ Spotsylvania Ave			
US 1 (Jefferson Davis Hwy) @ Cowan Blvd			
US 1 (Jefferson Davis Hwy) @ College Ave			
US 1 (Jefferson Davis Hwy) @ Mary Washington Blvd			
US 1 (Jefferson Davis Hwy) @ Fall Hill Ave			
US 1 (Jefferson Davis Hwy) @ Hanson Ave			
US 1 (Cambridge St) @ Layhill Rd	VDOT	Remote	
US 1 (Cambridge St) @ Enon Rd	VDOT	Remote	
US 1 (Jefferson Davis Hwy) @ Centreport Pkwy	VDOT	Remote	
Centreport Pkwy @ I-95 Exit Ramp			
Centreport Pkwy @ I-95 Entrance Ramp			

<sup>\*</sup> Control Type: Remote or On-Site



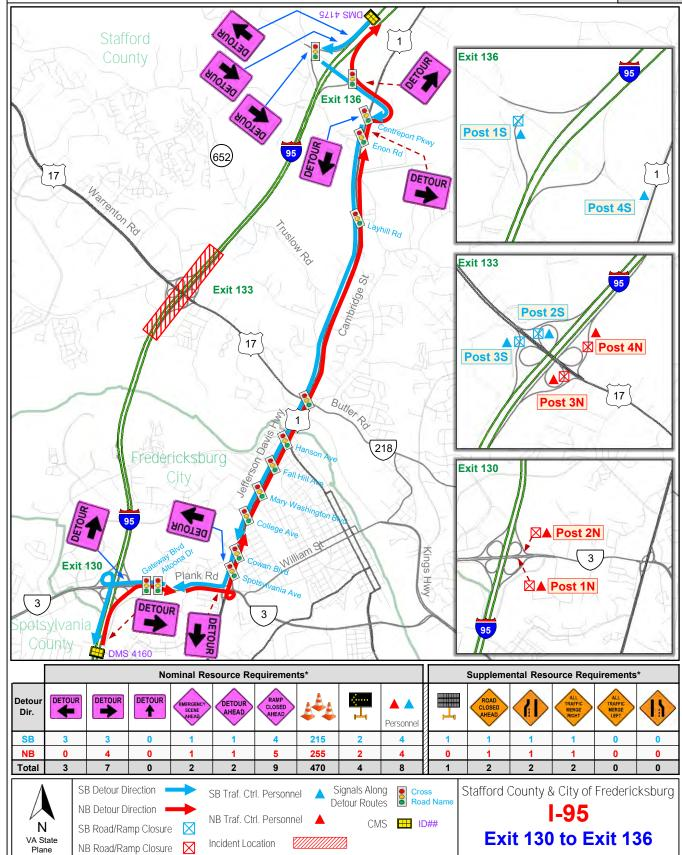






<sup>\*\*</sup> C = Coordinated; U = Uncoordinated; TBC = Time-Base Coordinated

Sheet 3 of 3









#### TRAFFIC CONTROL POSTS

Post 1S – Close ramp indicated on map Post 2S – Close ramp indicated on map

#### DETOUR ROUTING INSTRUCTIONS

- Take Exit 133A to US 17 (Warrenton Rd) SB
- Continue along US 17 (Warrenton Rd) for 1.8 mi.
- Turn RIGHT onto US 1 (Jefferson Davis Hwy) SB
- Continue along US 1 (Jefferson Davis Hwy) for 2.1 mi
- Turn RIGHT onto Rte 3 (Plank Rd) WB
- Continue along Rte 3 (Plank Rd) for 1.2 mi.
- Take RIGHT exit for the I-95 SB access ramp

#### **CHANGEABLE MESSAGE SIGNS\*\*\*\***

PCMS; I-95 SB 2.0 mi. prior to Exit 136 Page 1: I-95 S | CLOSED | AHEAD Page 2: FOLLOW | DETOUR DMS 4175; I-95 SB at MM 137.0

Page 1: I-95 SOUTH | CLOSED AT EXIT 133 | USE

ALTERNATE ROUTE
DMS 1670; DMS 1810; DMS 4185

Page 1: I-95 SOUTH | CLOSED | AT EXIT 133

Page 2: USE | ALTERNATE | ROUTES

#### **I-95 NORTHBOUND**

TRAFFIC CONTROL POSTS

Post 1N – Close ramp indicated on map

Post 2N - Close ramp indicated on map

Post 3N – Facilitate left-turn traffic from US 1 (Jefferson Davis Hwy) NB onto US 17 (Warrenton Rd) NB

#### DETOUR ROUTING INSTRUCTIONS

- Take Exit 130A to Rte 3 (Plank Rd) EB
- Continue along Rte 3 (Plank Rd) for 1.0 mi.
- Take RIGHT exit onto US 1 (Jefferson Davis Hwy) NB
- Continue along US 1 (Jefferson Davis Hwy) for 2.2 mi.
- Take LEFT onto US 17 (Warrenton Rd) NB
- Continue along US 17 (Warrenton Rd) for 1.6 mi.
- Take RIGHT exit for the I-95 NB access ramp

#### CHANGEABLE MESSAGE SIGNS\*\*\*\*

DMS 4160; I-95 NB at MM 129.0

Page 1: I-95 NORTH | CLOSED AHEAD | FOLLOW DETOUR

DMS 4150; DMS CCS095NB1000; DMS CCS295NB0396

Page 1: I-95 NORTH | CLOSED | AT EXIT 130

Page 2: USE | ALTERNATE | ROUTES

#### **COORDINATING AGENCIES**

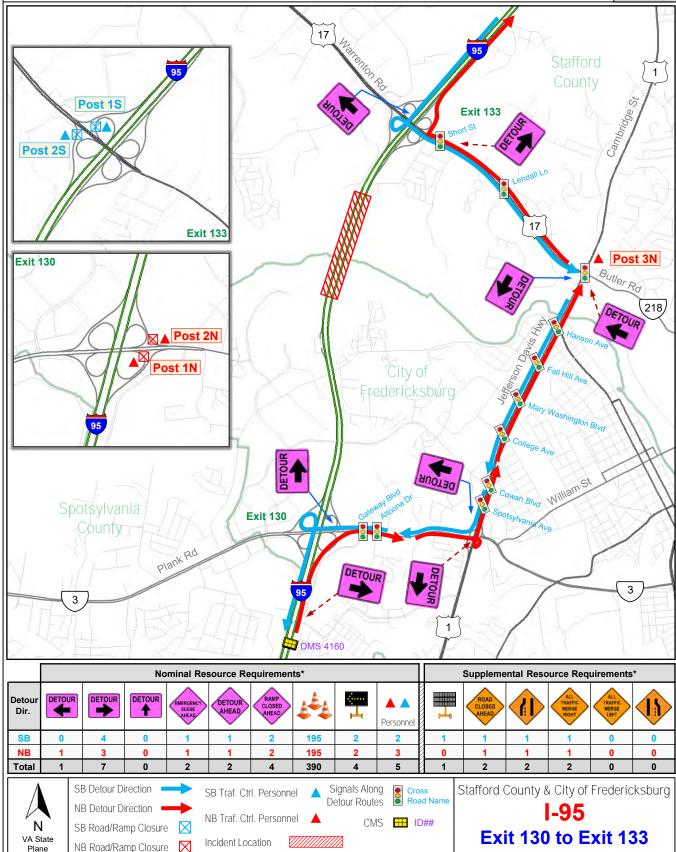
ı			
l	Fredericksburg Police Department	Stafford County Public Works	
	Fredericksburg Public Works	Stafford County Sheriff's Office	
ı	Richmond TOC		

Intersection	Operated By	Control Type*	Operation Type**
Rte 3 (Plank Rd) @ Gateway Blvd	VDOT	Remote	
Rte 3 (Plank Rd) @ Altoona Dr	VDOT	Remote	
US 1 (Jefferson Davis Hwy) @ Spotsylvania Ave			
US 1 (Jefferson Davis Hwy) @ Cowan Blvd			
US 1 (Jefferson Davis Hwy) @ College Ave			
US 1 (Jefferson Davis Hwy) @ Mary Washington Blvd			
US 1 (Jefferson Davis Hwy) @ Fall Hill Ave			
US 1 (Jefferson Davis Hwy) @ Hanson Ave			
US 1 (Jefferson Davis Hwy) @ US 17 (Warrenton Rd)	VDOT	Remote	
US 17 (Warrenton Rd) @ Lendall Ln	VDOT	Remote	
US 17 (Warrenton Rd) @ Short St	VDOT	Remote	















#### TRAFFIC CONTROL POSTS

Post 1S – Close ramp indicated on map

Post 2S – Close ramp indicated on map

Post 3S - Close ramp indicated on map

Post 4S – Close ramp indicated on map

Post 5S – Facilitate left-turn traffic from US 1 (Jefferson Davis Hwy) SB onto the I-95 SB access ramp

#### **DETOUR ROUTING INSTRUCTIONS**

- Take Exit 133 to US 17 (Warrenton Rd) EB
- Continue along US 17 (Warrenton Rd) for 1.8 mi.
- Turn RIGHT onto US 1 (Jefferson Davis Hwy) SB
- Continue along US 1 (Jefferson Davis Hwy) for 5.0 mi.
- Turn LEFT at the traffic signal for the I-95 SB access ramp

#### CHANGEABLE MESSAGE SIGNS\*\*\*\*

PCMS; I-95 SB 2.0 mi. prior to Exit 136

Page 1: I-95 SOUTH | CLOSED AHEAD | FOLLOW

DETOUR

DMS 4175; DMS 1670; DMS 1810; DMS 4185 Page 1: I-95 SOUTH | CLOSED | AT EXIT 133

Page 2: USE | ALTERNATE | ROUTES

#### **I-95 NORTHBOUND**

TRAFFIC CONTROL POSTS

Post 1N – Close ramp indicated on map Post 2N – Close ramp indicated on map

Post 3N - Close ramp indicated on map

Post 4N - Close ramp indicated on map

Post 5N – Facilitate left-turn traffic from US 1 (Jefferson Davis Hwy) NB onto US 17 (Warrenton Rd ) WB

#### **DETOUR ROUTING INSTRUCTIONS**

- Take Exit 126 to US 1 (Jefferson Davis Hwy) NB
- Continue along US 1 (Jefferson Davis Hwy) for 5.0 mi
- Turn LEFT onto US 17 (Warrenton Rd) WB
- Continue along US 17 (Warrenton Rd) for 1.5 mi.
- Take RIGHT exit for the I-95 NB access ramp

#### CHANGEABLE MESSAGE SIGNS\*\*\*\*

DMS 4150; I-95 NB at MM 122.4

Page 1: I-95 NORTH | CLOSED AHEAD | FOLLOW

DETOUR

DMS CCS095NB1000; DMS CCS295NB0396
Page 1: I-95 NORTH | CLOSED | AT EXIT 126

Page 2: USE | ALTERNATE | ROUTES

#### **COORDINATING AGENCIES**

Richmond TOC	Virginia State Police – Area Office 2	Fredericksburg Police Department
Stafford County Public Works	Spotsylvania Utilities/Public Works	Fredericksburg Public Works
Stafford County Sherriff's Office	Spotsylvania County Sherriff's Office	

Intersection	Operated By	Control Type*	Operation Type**
US 1 (Jefferson Davis Hwy) @ I-95 SB access ramp	VDOT	Remote	
US 1 (Jefferson Davis Hwy) @ I-95 B access ramp	VDOT	Remote	
US 1 (Jefferson Davis Hwy) @ Market St	VDOT	Remote	
US 1 (Jefferson Davis Hwy) @ Mine Rd	VDOT	Remote	
US 1 (Jefferson Davis Hwy) @ Rte 208 (Courthouse Rd)	VDOT	Remote	
US 1 (Jefferson Davis Hwy) @ Lassen Ln	VDOT	Remote	
US 1 (Jefferson Davis Hwy) @ Loren Dr	VDOT	Remote	
US 1 (Jefferson Davis Hwy) @ Hudgins Rd	VDOT	Remote	
US 1 (Jefferson Davis Hwy) @ US 17 (Warrenton Rd)	VDOT	Remote	
US 17 (Warrenton Rd) @ Lendall Ln	VDOT	Remote	
US 17 (Warrenton Rd) @ Short St	VDOT	Remote	

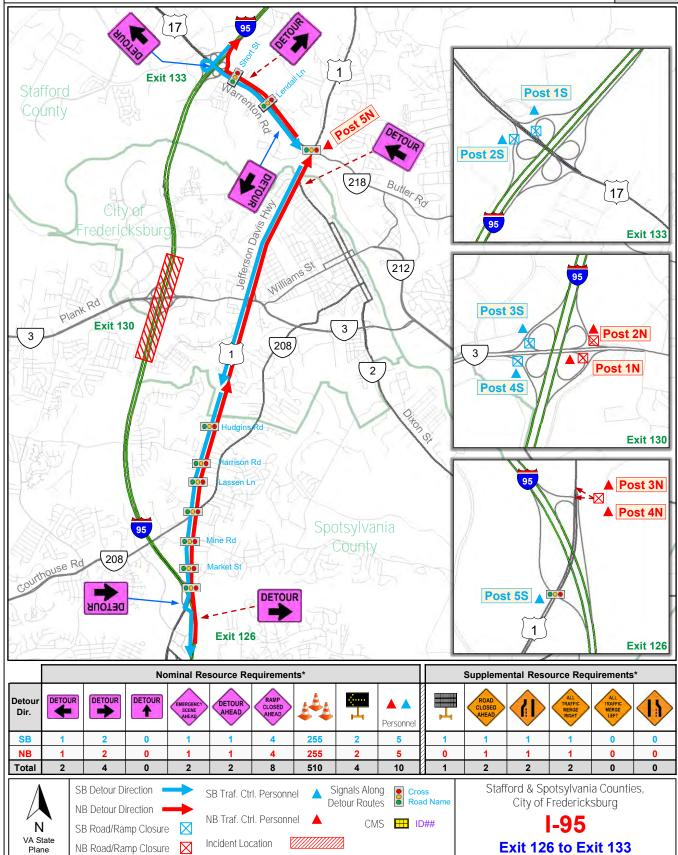
<sup>\*</sup> Control Type: Remote or On-Site

<sup>\*\*</sup> C = Coordinated; U = Uncoordinated; TBC = Time-Base Coordinated















# TRAFFIC CONTROL POSTS

Post 1S – Close ramp indicated on map

Post 2S - Close ramp indicated on map

Post 3S – Facilitate left-turn traffic from US 1 (Jefferson Davis Hwy) SB onto the I-95 SB access ramp

#### **I-95 NORTHBOUND**

TRAFFIC CONTROL POSTS

Post 1N - Close ramp indicated on map Post 2N - Close ramp indicated on map

#### **DETOUR ROUTING INSTRUCTIONS**

- Take Exit 130 to Rte 3 (Plank Rd) EB
- Continue along Rte 3 (Plank Rd) for 1.2 mi.
- Take RIGHT exit for US 1 (Jefferson Davis Hwy) SB
- Continue along US 1 (Jefferson Davis Hwy) for 4.0
- Turn LEFT at the traffic signal for the I-95 SB access ramp

#### DETOUR ROUTING INSTRUCTIONS

- Take Exit 126 to US 1 (Jefferson Davis Hwy) NB
- Continue along US 1 (Jefferson Davis Hwy) for 4.0
- Take RIGHT exit for Rte 3 (Plank Rd) WB
- Continue along Rte 3 (Plank Rd) for 1.0 mi.
- Take RIGHT exit for the I-95 NB access ramp

#### CHANGEABLE MESSAGE SIGNS\*\*\*\*

PCMS; I-95 SB 1.0 mi. prior to Exit 130 Page 1: I-95 S | CLOSED | AHEAD Page 2: FOLLOW | DETOUR

PCMS; I-95 NB 2.0 mi. prior to Exit 133

Page 1: I-95 SOUTH | CLOSED AHEAD | FOLLOW

DETOUR

DMS 4175; DMS 1670; DMS 1810; DMS 4185 Page 1: I-95 SOUTH | CLOSED | AT EXIT 130

Page 2: USE | ALTERNATE | ROUTES

#### CHANGEABLE MESSAGE SIGNS\*\*\*\*

DMS 4150; I-95 NB at MM 122.4

Page 1: I-95 NORTH | CLOSED AHEAD | FOLLOW

**DETOUR** 

DMS CCS095NB1000; DMS CCS295NB0396 Page 1: I-95 NORTH | CLOSED | AT EXIT 126

Page 2: USE | ALTERNATE | ROUTES

#### COORDINATING AGENCIES

Richmond TOC	Virginia State Police – Area Office 2	Fredericksburg Police Department
Stafford County Public Works	Spotsylvania Utilities/Public Works	Fredericksburg Public Works
Stafford County Sherriff's Office	Spotsylvania County Sherriff's Office	

Intersection	Operated By	Control Type*	Operation Type**
US 1 (Jefferson Davis Hwy) @ I-95 SB access ramp	VDOT	Remote	
US 1 (Jefferson Davis Hwy) @ I-95 NB access ramp	VDOT	Remote	
US 1 (Jefferson Davis Hwy) @ Market St	VDOT	Remote	
US 1 (Jefferson Davis Hwy) @ Mine Rd	VDOT	Remote	
US 1 (Jefferson Davis Hwy) @ Rte 208 (Courthouse Rd)	VDOT	Remote	
US 1 (Jefferson Davis Hwy) @ Lassen Ln	VDOT	Remote	
US 1 (Jefferson Davis Hwy) @ Loren Dr	VDOT	Remote	
US 1 (Jefferson Davis Hwy) @ Hudgins Rd	VDOT	Remote	
Rte 3 (Plank Rd) @ Altoona Dr	VDOT	Remote	
Rte 3 (Plank Rd) @ Gateway Blvd	VDOT	Remote	


<sup>\*</sup> Control Type: Remote or On-Site

<sup>\*\*</sup> C = Coordinated; U = Uncoordinated; TBC = Time-Base Coordinated















#### **I-81 SOUTHBOUND**

# TRAFFIC CONTROL POSTS

Post 1S – Facilitate left-turn traffic from I-64 WB off-ramp onto US 340 (Stuarts Draft Hwy) SB

Post 2S – Facilitate left-turn traffic from I-64 WB off-ramp onto US 340 (Stuarts Draft Hwy) SB

Post 3S – Direct traffic at intersection with flashing beacons

Post 4S – Direct traffic at intersection with flashing beacons

Post 5S – Facilitate left-turn traffic from US 11 (Lee Jackson Hwy) NB onto I-81 SB access ramp

Post 6S – Facilitate left-turn traffic from US 11 (Lee Jackson Hwy) NB onto I-81 SB access ramp

#### DETOUR ROUTING INSTRUCTIONS (From I-81 SB)\*\*\*

- Take Exit 225 to Rte 262 (Woodrow Wilson Pkwy) SB
- Continue along Rte 262 (Woodrow Wilson Pkwy) for 12.1 mi.
- Take RIGHT exit for the I-81 SB access ramp

#### DETOUR ROUTING INSTRUCTIONS (From I-64 WB)\*\*\*

- Take Exit 94 to US 340 (Stuarts Draft Hwy) SB
- Continue along US 340 (Stuarts Draft Hwy) for 12.2 mi
- Turn RIGHT onto US 11 (Lee Jackson Hwy) NB
- Continue along US 11 (Lee Jackson Hwy) for 0.4 mi.
- Turn LEFT onto I-81 SB access ramp

#### \*\*\*DETOURS OCCUR SIMULTANEOUSLY

#### CHANGEABLE MESSAGE SIGNS\*\*\*\*

CMS ST-I-81 S 224; 1-81 SB at MM 224.0

Page 1: ROAD | CLOSED | AHEAD Page 2: USE | ALTERNATE | ROUTE

PCMS; I-81 SB, 1.0 mi. prior to Exit 225

Page 1: ROAD | CLOSED | AHEAD

Page 2: FOLLOW | DETOUR

PCMS; I-81 SB, 3.0 mi. prior to Exit 227

Page 1: ACCIDENT | ROAD | CLOSED

Page 2: USE | ALT | ROUTE

PCMS; I-64 WB, 1.0 mi. prior to Exit 94

Page 1: ACCIDENT | I-81 S | CLOSED

Page 2: DETOUR | AT EX 94 | US 340 S

CMS: I-64 WB at MM 104.0

Page 1: ACCIDENT | I-81 SOUTH | CLOSED

Page 2: USE | ALTERNATE | ROUTE

#### **I-81 NORTHBOUND**

#### TRAFFIC CONTROL POSTS

Post 1N – Facilitate left-turn traffic from Rte 262 (Woodrow Wilson Pkwy) NB onto I-81 NB access ramp

Post 2N – Direct traffic at intersection with flashing beacons

Post 3N – Direct traffic at intersection with flashing beacons

Post 4N – Facilitate left-turn traffic from US 11 (Lee Jackson Hwy) SB onto US 340 (Stuarts Draft Hwy) NB

#### **DETOUR ROUTING INSTRUCTIONS (From I-81 NB)\*\*\***

- Take Exit 220 to Rte 262 (Woodrow Wilson Pkwy) SB
- Continue along Rte 262 (Woodrow Wilson Pkwy) for 12.3 mi.
- Take LEFT exit for the I-81 NB access ramp

#### DETOUR ROUTING INSTRUCTIONS (To I-64 EB)\*\*\*

- Take Exit 213 to US 11 (Lee Jackson Hwy) SB
- Continue along US 11 (Lee Jackson Hwy) for 0.1 mi.
- Turn LEFT onto US 340 (Stuarts Draft Hwy) NB
- Continue along US 340 (Stuarts Draft Hwy) for 11.9 mi.
- Take RIGHT exit for the I-64 EB access ramp

#### \*\*\* DETOURS OCCUR SIMULTANEOUSLY

#### CHANGEABLE MESSAGE SIGNS\*\*\*\*

PCMS; I-81 NB, 1.0 mi. prior to Exit 220 Page 1: ROAD | CLOSED | AHEAD

Page 2: FOLLOW | DETOUR

CMS ST-I-81 N 216; I-81 NB at MM 216.0


Page 1: ACCIDENT | ROAD CLOSED | AT EXIT 220

Page 2: USE | ALTERNATE | ROUTE PCMS-NB; I-81 NB, 2.0 mi. prior to Exit 213 Page 1: ROAD | CLOSED | AT EX220 Page 2: TO I-64E | TAKE | EXIT 213









# **COORDINATING AGENCIES**

VDOT TOC, Staunton	Staunton Police Department	
VSP Division 3	Waynesboro EOC	
Augusta County ECC		

Intersection	Operated By	Control Type*	Operation Type**
Rte 262 (Woodrow Wilson Pkwy) @ US 11 (Commerce Rd)	VDOT	Remote	U
US 340 (Stuarts Draft Hwy) @ US 11 (Lee Jackson Hwy)	VDOT	Remote	U
US 340 (Stuarts Draft Hwy) @ Rte 657 (Indian Ridge Rd)	VDOT	Remote	С
US 340 (Stuarts Draft Hwy) @ Windmill Shopping Center	VDOT	Remote	С
US 340 (Stuarts Draft Hwy) @ Rte 654 (White Hill Rd)	VDOT	Remote	С
US 340 (Stuarts Draft Hwy) @ Rte 608 (Tinkling Spring Rd)	VDOT	Remote	С
US 340 (Stuarts Draft Hwy) @ Rte 1512 (Gloucester Rd)	VDOT	Remote	С
US 340 (Stuarts Draft Hwy) @ Rte 649 (Augusta Farms Rd)	VDOT	Remote	С
US 340 (Stuarts Draft Hwy) @ Rte 9030 (School Blvd)	VDOT	Remote	С
US 340 (Stuarts Draft Hwy) @ Rte 635 (Mt Vernon Rd)	VDOT	Remote	С
US 340 (Stuarts Draft Hwy) @ Rte 631 (Ladd Rd)	VDOT	On-Site	U
US 340 (Stuarts Draft Hwy) @ I-64 EB (on/off ramp)	VDOT	Remote	С
US 340 (Stuarts Draft Hwy) @ I-64 WB (on/off ramp)	VDOT	Remote	С

<sup>\*</sup> Control Type: Remote or On-Site



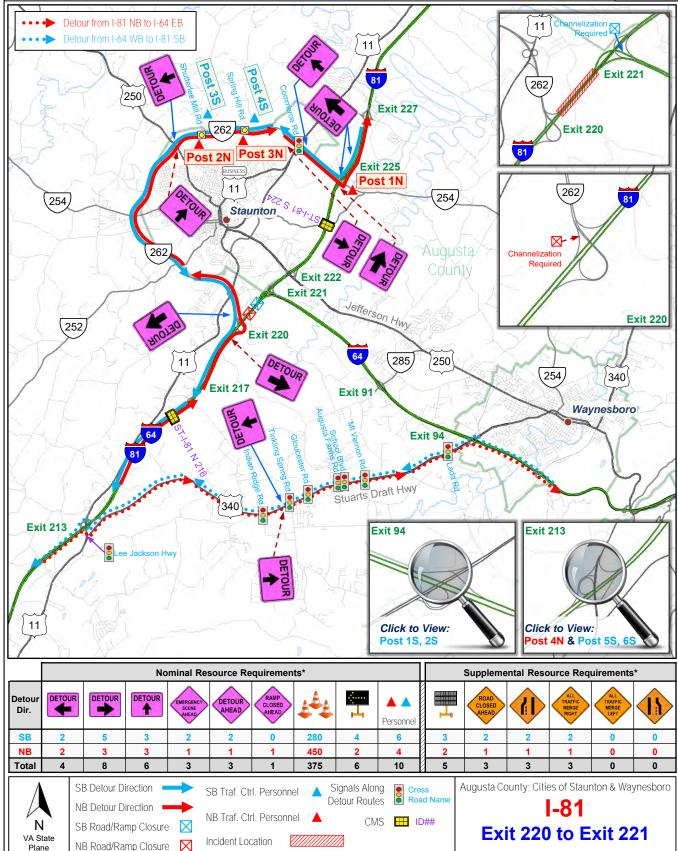






<sup>\*\*</sup> C = Coordinated; U = Uncoordinated; TBC = Time-Base Coordinated

Sheet 3 of 5











**Exit 220 to Exit 221** 





Incident Location

Ν

VA State

Plane

SB Road/Ramp Closure

NB Road/Ramp Closure







Incident Location

VA State

Plane

NB Road/Ramp Closure

# TRAFFIC CONTROL POSTS

Post 1S – Close ramp indicated on map

Post 2S – Close ramp indicated on map

Post 3S - Close ramp indicated on map

Post 4S - Close ramp indicated on map

Post 5S - Direct traffic at intersection with flashing beacons

Post 6S - Direct traffic at intersection with flashing beacons

# DETOUR ROUTING INSTRUCTIONS (From I-81 SB)\*\*\*

- Take Exit 225 to Rte 262 (Woodrow Wilson Pkwy) SB
- Continue along Rte 262 (Woodrow Wilson Pkwy) for 12.1 mi.
- Take RIGHT exit for the I-81 SB access ramp

#### **DETOUR ROUTING INSTRUCTIONS (To I-64 EB)\*\*\***

- Take Exit 225 to Rte 262 (Woodrow Wilson Pkwy) SB
- Continue along Rte 262 (Woodrow Wilson Pkwy) for 12.1 mi
- Keep STRAIGHT for the I-81 NB access ramp
- Continue along I-81 for 1.0 mi.
- Take RIGHT exit for the I-64 EB access ramp

#### \*\*\*DETOURS OCCUR SIMULTANEOUSLY

#### CHANGEABLE MESSAGE SIGNS\*\*\*\*

PCMS; I-81 SB, 1.0 mi. prior to Exit 225 Page 1: ROAD | CLOSED | AHEAD

Page 2: FOLLOW | DETOUR

PCMS; I-81 SB, 3.0 mi. prior to Exit 227
Page 1: ACCIDENT | ROAD | CLOSED

Page 2: USE | ALT | ROUTE

PCMS-SB; Rte 262 SB, 0.25 mi. prior to I-81 access ramps

Page 1: I-81 S | TURN | RIGHT Page 2: I-64 E | KEEP | STRAIGHT

#### **I-81 NORTHBOUND**

# TRAFFIC CONTROL POSTS

Post 1N – Facilitate left-turn traffic from Rte 262 (Woodrow Wilson Pkwy) NB onto I-81 NB access ramp

Post 2N – Close ramp indicated on map

Post 3N – Direct traffic at intersection with flashing beacons

Post 4N – Direct traffic at intersection with flashing beacons

# DETOUR ROUTING INSTRUCTIONS (From I-81 NB)\*\*\*

- Take Exit 220 to Rte 262 (Woodrow Wilson Pkwy) SB
- Continue along Rte 262 (Woodrow Wilson Pkwy) for 12.3 mi.
- Take LEFT exit for the I-81 NB access ramp

#### DETOUR ROUTING INSTRUCTIONS (From I-64 WB)\*\*\*

- Keep STRAIGHT for I-64 WB / I-81 SB towards Lexington/Roanoke
- Continue along I-64 WB / I-81 SB for 0.6 mi.
- Take RIGHT exit for the Rte 262 (Woodrow Wilson Pkwy) NB access ramp
- Continue along Rte 262 (Woodrow Wilson Pkwy) for 12.3 mi.
- Take LEFT exit for the I-81 NB access ramp

#### \*\*\* DETOURS OCCUR SIMULTANEOUSLY

# CHANGEABLE MESSAGE SIGNS\*\*\*\*

PCMS; I-81 NB, 1.0 mi. prior to Exit 220
Page 1: ROAD | CLOSED | AHEAD
Page 2: FOLLOW | DETOUR

CMS ST-I-81 N 216; I-81 NB at MM 216.0

Page 1: ACCIDENT | ROAD CLOSED | AT EXIT 221

Page 2: USE | ALTERNATE | ROUTE PCMS; I-64 WB, 1.0 mi. prior to Exit 91 Page 1: ACCIDENT | I-81 N | CLOSED

Page 2: DETOUR | AHEAD CMS; I-64 WB at MM 104.0

Page 1: ACCIDENT | I-81 NORTH | CLOSED

Page 2: USE | ALTERNATE | ROUTE

#### COORDINATING AGENCIES

VDOT TOC, Staunton	Staunton Police Department	
VSP Division 3		
Augusta County ECC		

Intersection	Operated By	Control Type*	Operation Type**
Rte 262 (Woodrow Wilson Pkwy) @ US 11 (Commerce Rd)	VDOT	Remote	U

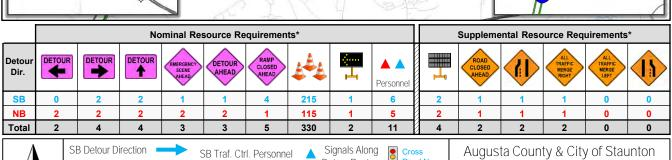
<sup>\*</sup> Control Type: Remote or On-Site

<sup>\*\*</sup> C = Coordinated; U = Uncoordinated; TBC = Time-Base Coordinated











NB Detour Direction

NB Traf. Ctrl. Personnel SB Road/Ramp Closure

Incident Location





**I-81** 

**Exit 221 to Exit 222** 







NB Road/Ramp Closure

# TRAFFIC CONTROL POSTS

Post 1S - Close ramp indicated on map

Post 2S - Close ramp indicated on map

Post 3S - Close ramp indicated on map

Post 4S - Close ramp indicated on map

Post 5S – Direct traffic at intersection with flashing beacons

Post 6S - Direct traffic at intersection with flashing beacons

#### DETOUR ROUTING INSTRUCTIONS (From I-81 SB)\*\*\*

- Take Exit 225 to Rte 262 (Woodrow Wilson Pkwy) SB
- Continue along Rte 262 (Woodrow Wilson Pkwy) for
- Take RIGHT exit for the I-81 SB access ramp

#### DETOUR ROUTING INSTRUCTIONS (To I-64 EB)\*\*\*

- Take Exit 225 to Rte 262 (Woodrow Wilson Pkwy) SB
- Continue along Rte 262 (Woodrow Wilson Pkwy) for
- Keep STRAIGHT for the I-81 NB access ramp
- Continue along I-81 for 1.0 mi.
- Take RIGHT exit for the I-64 EB access ramp

#### \*\*\*DETOURS OCCUR SIMULTANEOUSLY

#### CHANGEABLE MESSAGE SIGNS\*\*\*\*

PCMS; I-81 SB, 1.0 mi. prior to Exit 225 Page 1: ROAD | CLOSED | AHEAD Page 2: FOLLOW | DETOUR

PCMS; I-81 SB, 3.0 mi. prior to Exit 227 Page 1: ACCIDENT | ROAD | CLOSED

Page 2: USE | ALT | ROUTE

#### **I-81 NORTHBOUND**

#### TRAFFIC CONTROL POSTS

Post 1N – Facilitate left-turn traffic from Rte 262 (Woodrow Wilson Pkwy) NB onto I-81 NB access ramp

Post 2N - Close ramp indicated on map

Post 3N – Direct traffic at intersection with flashing beacons

Post 4N – Direct traffic at intersection with flashing beacons

Post 5N - Facilitate left-turn traffic from US 340 (Rosser Ave) NB onto Lew Dewitt Blvd NB

Post 6N – Facilitate left-turn traffic from Lew Dewitt Blvd NB onto US 250 (Jefferson Hwy) WB

# DETOUR ROUTING INSTRUCTIONS (From I-81 NB)\*\*\*

- Take Exit 220 to Rte 262 (Woodrow Wilson Pkwy) SB
- Continue along Rte 262 (Woodrow Wilson Pkwy) for 12.3 mi.
- Take LEFT exit for the I-81 NB access ramp

# DETOUR ROUTING INSTRUCTIONS (From I-64 WB)\*\*\*

- Take Exit 94 to US 340 (Rosser Ave) NB
- Continue along US 340 (Rosser Ave) for 0.2 mi.
- Turn LEFT onto Lew Dewitt Blvd NB
- Continue along Lew Dewitt Blvd for 1.5 mi.
- Turn LEFT onto US 250 (Jefferson Hwy) WB
- Continue along US 250 (Jefferson Hwy) for 6.5 mi.
- Take RIGHT exit for the I-81 NB access ramp

#### \*\*\* DETOURS OCCUR SIMULTANEOUSLY

#### CHANGEABLE MESSAGE SIGNS\*\*\*\*

PCMS; I-81 NB, 1.0 mi. prior to Exit 220 Page 1: ROAD | CLOSED | AHEAD

Page 2: FOLLOW | DETOUR

CMS ST-I-81 N 216; I-81 NB at MM 216.0

Page 1: ACCIDENT | ROAD CLOSED | AT EXIT 221

Page 2: USE | ALTERNATE | ROUTE PCMS; I-64 WB, 1.0 mi. prior to Exit 94 Page 1: ACCIDENT | I-81 N | CLOSED

Page 2: DETOUR | AHEAD CMS; I-64 WB at MM 104.0

Page 1: ACCIDENT | I-81 NORTH | CLOSED

Page 2: USE | ALTERNATE | ROUTE









# **COORDINATING AGENCIES**

VDOT TOC, Staunton	Staunton Police Department	
VSP Division 3	City of Waynesboro PD	
Augusta County ECC	City of Waynesboro DPW	

Intersection	Operated By	Control Type*	Operation Type**
Rte 262 (Woodrow Wilson Pkwy) @ US 11 (Commerce Rd)	VDOT	Remote	U
US 340 (Rosser Ave) @ I-64 WB (on/off ramp)	VDOT	Remote	С
US 340 (Rosser Ave) @ Lew Dewitt Blvd	City of Waynesboro		
Lew Dewitt Blvd @ Apple Tree Ln	City of Waynesboro		
Lew Dewitt Blvd @ Bryan Dr	City of Waynesboro		
Lew Dewitt Blvd @ Sheppard Ct	City of Waynesboro		
US 250 (W Main St/Jefferson Hwy) @ Lew Dewitt Blvd	City of Waynesboro		
US 250 (Jefferson Hwy) @ Goose Creek Rd	VDOT	On-Site	U
US 250 (Jefferson Hwy) @ Rte 285/805 (Tinkling Spring Rd)	VDOT	Remote	С
US 250 (Jefferson Hwy) @ Long Meadow Rd	VDOT	Remote	С
US 250 (Jefferson Hwy) @ Windward Dr	VDOT	Remote	С
US 250 (Jefferson Hwy) @ Barren Ridge Rd	VDOT	Remote	С
US 250 (Jefferson Hwy) @ Lifecore Dr	VDOT	Remote	U
US 250 (Jefferson Hwy) @ Desper Hollow Rd	VDOT	Remote	U
US 250 (Jefferson Hwy) @ Sangers Ln	VDOT	Remote	С

<sup>\*</sup> Control Type: Remote or On-Site









<sup>\*\*</sup> C = Coordinated; U = Uncoordinated; TBC = Time-Base Coordinated

CMS

**Ⅲ** ID##



Ν

VA State

Plane

SB Road/Ramp Closure

NB Road/Ramp Closure

NB Traf. Ctrl. Personnel

Incident Location




**Exit 221 to Exit 222** 





Sheet 4 of 4









#### TRAFFIC CONTROL POSTS

Post 1S - Close ramp indicated on map

Post 2S - Close ramp indicated on map

Post 3S – Direct traffic at intersection with flashing beacons

Post 4S – Direct traffic at intersection with flashing beacons

Post 5S - Close ramp indicated on map

Post 6S – Close ramp indicated on map and facilitate leftturn traffic from I-81 SB off-ramp onto US 250 (Jefferson Hwy) EB

Post 7S – Facilitate left-turn traffic from US 11 (Lee Jackson Hwy) SB onto US 340 (Stuarts Draft Hwy) EB

Post 8S – Facilitate left-turn traffic from US 340 (Stuarts Draft Hwy) SB onto I-64 EB access ramp

### DETOUR ROUTING INSTRUCTIONS (From I-81 SB)\*\*\*

- Take Exit 225 to Rte 262 (Woodrow Wilson Pkwy) SB
- Continue along Rte 262 (Woodrow Wilson Pkwy) for 12 1 mi
- Take RIGHT exit for the I-81 SB access ramp

#### DETOUR ROUTING INSTRUCTIONS (I-81 NB to I-64 EB)\*\*\*

- Take Exit 213 to US 11 (Lee Jackson Hwy) SB
- Continue along US 11 (Lee Jackson Hwy) for 0.1 mi.
- Turn LEFT onto US 340 (Stuarts Draft Hwy) NB
- Continue along US 340 (Stuarts Draft Hwy) for 11.9
- Take RIGHT exit for the I-64 EB access ramp

#### DETOUR ROUTING INSTRUCTIONS (I-81 SB to I-64 EB)\*\*\*

- Take Exit 222 and keep LEFT for US 250 (Jefferson Hwy) EB
- Continue along US 250 (Jefferson Hwy) for 6.8 mi.
- Turn RIGHT onto Lew Dewitt Blvd SB
- Continue along Lew Dewitt Blvd for 1.5 mi.
- Turn RIGHT onto US 340 (Rosser Ave) SB
- Continue along US 340 (Rosser Ave) for 0.4 mi.
- Turn LEFT onto I-64 EB access ramp

### \*\*\*DETOURS OCCUR SIMULTANEOUSLY

#### CHANGEABLE MESSAGE SIGNS\*\*\*\*

CMS ST-I-81 S 224; 1-81 SB at MM 224.0

Page 1: ROAD | CLOSED | AHEAD

Page 2: FOLLOW | DETOUR

PCMS; I-81 SB, 1.0 mi. prior to Exit 225

Page 1: ROAD | CLOSED | AHEAD

Page 2: FOLLOW | DETOUR

PCMS; I-81 SB, 3.0 mi. prior to Exit 227

Page 1: ACCIDENT | ROAD | CLOSED

Page 2: USE | ALT | ROUTE

PCMS-SB; I-81 NB, 2.0 mi. prior to Exit 213

Page 1: ROAD | CLOSED | AT EX220

Page 2: TO I-64E | TAKE | EXIT 213

### **I-81 NORTHBOUND**

# TRAFFIC CONTROL POSTS

Post 1N – Facilitate left-turn traffic from Rte 262 (Woodrow Wilson Pkwy) NB onto I-81 NB access ramp

Post 2N - Close ramp indicated on map

Post 3N – Direct traffic at intersection with flashing beacons

Post 4N – Direct traffic at intersection with flashing beacons

Post 5N – Facilitate left-turn traffic from US 11 (Lee Jackson Hwy) NB onto I-81 SB access ramp

Post 6N – Facilitate left-turn traffic from US 340 (Rosser Ave) NB onto Lew Dewitt Blvd NB

Post 7N – Facilitate left-turn traffic from Lew Dewitt Blvd NB onto US 250 (Jefferson Hwy) WB

# **DETOUR ROUTING INSTRUCTIONS (From I-81 NB)\*\*\***

- Take Exit 220 to Rte 262 (Woodrow Wilson Pkwy) SB
- Continue along Rte 262 (Woodrow Wilson Pkwy) for 12.3 mi.
- Take LEFT exit for the I-81 NB access ramp

# DETOUR ROUTING INSTRUCTIONS (I-64 WB to I-81 SB)\*\*\*

- Take Exit 94 to US 340 (Stuarts Draft Hwy) SB
- Continue along US 340 (Stuarts Draft Hwy) for 12.2 mi.
- Turn RIGHT onto US 11 (Lee Jackson Hwy) NB
- Continue along US 11 (Lee Jackson Hwy) for 0.4 mi.
- Turn LEFT onto I-81 SB access ramp

#### DETOUR ROUTING INSTRUCTIONS (I-64 WB to I-81 NB)\*\*\*

- Take Exit 94 to US 340 (Rosser Ave) NB
- Continue along US 340 (Rosser Ave) for 0.2 mi.
- Turn LEFT onto Lew Dewitt Blvd NB
- Continue along Lew Dewitt Blvd for 1.5 mi.
- Turn LEFT onto US 250 (Jefferson Hwy) WB
- Continue along US 250 (Jefferson Hwy) for 6.5 mi.
- Take RIGHT exit for the I-81 NB access ramp

#### \*\*\* DETOURS OCCUR SIMULTANEOUSLY

#### CHANGEABLE MESSAGE SIGNS\*\*\*\*

PCMS; I-81 NB, 1.0 mi. prior to Exit 220

Page 1: ROAD | CLOSED | AHEAD

Page 2: FOLLOW | DETOUR

CMS ST-I-81 N 216; I-81 NB at MM 216.0

Page 1: ACCIDENT | ROAD CLOSED | AT EXIT 221

Page 2: USE | ALTERNATE | ROUTE PCMS; I-64 WB, 1.0 mi. prior to Exit 94

Page 1: ROAD | CLOSED | AHEAD

Page 2: FOLLOW | DETOUR

CMS; I-64 WB at MM 104.0

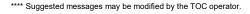
Page 1: ACCIDENT | ROAD CLOSED | AT EXIT 87

Page 2: USE | ALTERNATE | ROUTE









# **COORDINATING AGENCIES**

VDOT TOC, Staunton	Staunton Police Department	
VSP Division 3	City of Waynesboro PD	
Augusta County ECC	City of Waynesboro DPW	

Intersection	Operated By	Control Type*	Operation Type**
Rte 262 (Woodrow Wilson Pkwy) @ US 11 (Commerce Rd)	VDOT	Remote	U
US 340 (Stuarts Draft Hwy) @ US 11 (Lee Jackson Hwy)	VDOT	Remote	U
US 340 (Stuarts Draft Hwy) @ Rte 657 (Indian Ridge Rd)	VDOT	Remote	С
US 340 (Stuarts Draft Hwy) @ Windmill Shopping Center	VDOT	Remote	С
US 340 (Stuarts Draft Hwy) @ Rte 654 (White Hill Rd)	VDOT	Remote	С
US 340 (Stuarts Draft Hwy) @ Rte 608 (Tinkling Spring Rd)	VDOT	Remote	С
US 340 (Stuarts Draft Hwy) @ Rte 1512 (Gloucester Rd)	VDOT	Remote	С
US 340 (Stuarts Draft Hwy) @ Rte 649 (Augusta Farms Rd)	VDOT	Remote	С
US 340 (Stuarts Draft Hwy) @ Rte 9030 (School Blvd)	VDOT	Remote	С
US 340 (Stuarts Draft Hwy) @ Rte 635 (Mt Vernon Rd)	VDOT	Remote	С
US 340 (Stuarts Draft Hwy) @ Rte 631 (Ladd Rd)	VDOT	On-Site	U
US 340 (Stuarts Draft Hwy) @ I-64 EB (on/off ramp)	VDOT	Remote	С
US 340 (Rosser Ave) @ I-64 WB (on/off ramp)	VDOT	Remote	С
US 340 (Rosser Ave) @ Lew Dewitt Blvd	City of Waynesboro		
Lew Dewitt Blvd @ Apple Tree Ln	City of Waynesboro		
Lew Dewitt Blvd @ Bryan Dr	City of Waynesboro		
Lew Dewitt Blvd @ Sheppard Ct	City of Waynesboro		
US 250 (W Main St/Jefferson Hwy) @ Lew Dewitt Blvd	City of Waynesboro		
US 250 (Jefferson Hwy) @ Goose Creek Rd	VDOT	On-Site	U
US 250 (Jefferson Hwy) @ Rte 285/805 (Tinkling Spring Rd)	VDOT	Remote	С
US 250 (Jefferson Hwy) @ Long Meadow Rd	VDOT	Remote	С
US 250 (Jefferson Hwy) @ Windward Dr	VDOT	Remote	С
US 250 (Jefferson Hwy) @ Barren Ridge Rd	VDOT	Remote	С
US 250 (Jefferson Hwy) @ Lifecore Dr	VDOT	Remote	U
US 250 (Jefferson Hwy) @ Desper Hollow Rd	VDOT	Remote	U
US 250 (Jefferson Hwy) @ Sangers Ln	VDOT	Remote	С
US 250 (Richmond Ave) @ I-81 SB (on/off ramp)	VDOT	Remote	С

<sup>\*</sup> Control Type: Remote or On-Site

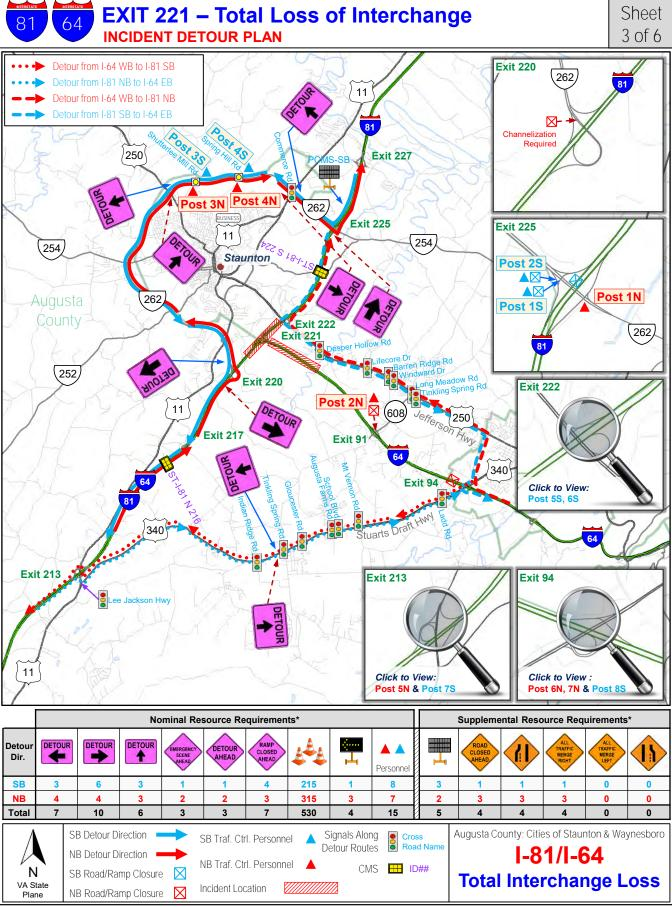








<sup>\*\*</sup> C = Coordinated; U = Uncoordinated; TBC = Time-Base Coordinated





















Signals Along

**Detour Routes** 

CMS

Road Name

**Ⅲ** ID##



Augusta County; Cities of Staunton & Waynesboro

I-81/I-64

**Total Interchange Loss** 





SB Traf. Ctrl. Personnel

NB Traf. Ctrl. Personnel

Incident Location

SB Detour Direction

NB Detour Direction

VA State

Plane

SB Road/Ramp Closure

NB Road/Ramp Closure

TRAFFIC CONTROL POSTS

Post 1S - Close ramp indicated on map

Post 2S - Close ramp indicated on map

Post 3S - Close ramp indicated on map

Post 4S - Close ramp indicated on map

Post 5S - Direct traffic at intersection with flashing beacons

Post 6S – Direct traffic at intersection with flashing beacons

# **DETOUR ROUTING INSTRUCTIONS (From I-81 SB)\*\*\***

- Take Exit 225 to Rte 262 (Woodrow Wilson Pkwy) SB
- Continue along Rte 262 (Woodrow Wilson Pkwy) for 12.1 mi.
- Take RIGHT exit for the I-81 SB access ramp

#### DETOUR ROUTING INSTRUCTIONS (To I-64 EB)\*\*\*

- Take Exit 225 to Rte 262 (Woodrow Wilson Pkwy) SB
- Continue along Rte 262 (Woodrow Wilson Pkwy) for 12.1 mi.
- Keep STRAIGHT for the I-81 NB access ramp
- Continue along I-81 for 1.0 mi.
- Take RIGHT exit for the I-64 EB access ramp

#### \*\*\*DETOURS OCCUR SIMULTANEOUSLY

# **CHANGEABLE MESSAGE SIGNS\*\*\*\***

PCMS; I-81 SB, 1.0 mi. prior to Exit 225 Page 1: ROAD | CLOSED | AHEAD Page 2: FOLLOW | DETOUR

PCMS; I-81 SB, 3.0 mi. prior to Exit 227 Page 1: ACCIDENT | ROAD | CLOSED

Page 2: USE | ALT | ROUTE

#### **I-81 NORTHBOUND**

#### TRAFFIC CONTROL POSTS

Post 1N – Facilitate left-turn traffic from Rte 262 (Woodrow Wilson Pkwy) NB onto I-81 NB access ramp

Post 2N – Close ramp indicated on map

Post 3N – Direct traffic at intersection with flashing beacons

Post 4N – Direct traffic at intersection with flashing beacons

Post 5N – Close ramp indicated on map

#### DETOUR ROUTING INSTRUCTIONS (From I-81 NB)\*\*\*

- Take Exit 220 to Rte 262 (Woodrow Wilson Pkwy) SB
- Continue along Rte 262 (Woodrow Wilson Pkwy) for 12.3 mi.
- Take LEFT exit for the I-81 NB access ramp

#### DETOUR ROUTING INSTRUCTIONS (From I-64 WB)\*\*\*

- Take Exit 94 to US 340 (Rosser Ave) NB
- Continue along US 340 (Rosser Ave) for 0.2 mi.
- Turn LEFT onto Lew Dewitt Blvd NB
- Continue along Lew Dewitt Blvd for 1.5 mi.
- Turn LEFT onto US 250 (Jefferson Hwy) WB
- Continue along US 250 (Jefferson Hwy) for 6.5 mi.
- Take RIGHT exit for the I-81 NB access ramp

#### \*\*\* DETOURS OCCUR SIMULTANEOUSLY

#### CHANGEABLE MESSAGE SIGNS\*\*\*\*

PCMS; I-81 NB, 1.0 mi. prior to Exit 220 Page 1: ROAD | CLOSED | AHEAD

Page 2: FOLLOW | DETOUR

CMS ST-I-81 N 216; I-81 NB at MM 216.0

Page 1: ACCIDENT | ROAD CLOSED | AT EXIT 221

Page 2: USE | ALTERNATE | ROUTE PCMS; I-64 WB, 1.0 mi. prior to Exit 91 Page 1: ACCIDENT | I-81 N | CLOSED

Page 2: DETOUR | AHEAD CMS; I-64 WB at MM 104.0

Page 1: ACCIDENT | I-81 NORTH | CLOSED

Page 2: USE | ALTERNATE | ROUTE

#### COORDINATING AGENCIES

VDOT TOC, Staunton	Staunton Police Department	
VSP Division 3		
Augusta County ECC		

Intersection	Operated By	Control Type*	Operation Type**
Rte 262 (Woodrow Wilson Pkwy) @ US 11 (Commerce Rd)	VDOT	Remote	U


<sup>\*</sup> Control Type: Remote or On-Site

<sup>\*\*</sup> C = Coordinated; U = Uncoordinated; TBC = Time-Base Coordinated















#### TRAFFIC CONTROL POSTS

Post 1S – Facilitate thru traffic from the I-81 SB off-ramp onto I-81 SB on-ramp

Post 2S – Facilitate thru traffic from the I-81 SB off-ramp onto I-81 SB on-ramp

#### **DETOUR ROUTING INSTRUCTIONS**

- Take Exit 225 to Rte 262 (Woodrow Wilson Pkwy)
- Proceed STRAIGHT onto I-81 SB access ramp

#### **CHANGEABLE MESSAGE SIGNS\*\*\*\***

PCMS; I-81 SB, 1.0 mi. prior to Exit 225 Page 1: ROAD | CLOSED | AHEAD Page 2: FOLLOW | DETOUR

PCMS; I-81 SB, 1.0 mi. prior to Exit 227 Page 1: ACCIDENT | ROAD | CLOSED

Page 2: DETOUR | AHEAD

#### **I-81 NORTHBOUND**

#### TRAFFIC CONTROL POSTS

Post 1N – Facilitate thru traffic from the I-81 NB off-ramp onto I-81 NB on-ramp

Post 2N – Facilitate thru traffic from the I-81 NB off-ramp onto I-81 NB on-ramp

#### **DETOUR ROUTING INSTRUCTIONS**

- Take Exit 225 to Rte 262 (Woodrow Wilson Pkwy)
- Proceed STRAIGHT onto I-81 NB access ramp

# CHANGEABLE MESSAGE SIGNS\*\*\*\*

PCMS; I-81 NB, 1.0 mi. prior to Exit 225 Page 1: ROAD | CLOSED | AHEAD Page 2: FOLLOW | DETOUR

PCMS; I-81 NB, 3.0 mi. prior to Exit 225 Page 1: ACCIDENT | ROAD | CLOSED

Page 2: DETOUR | AHEAD

CMS ST-I-81 N 216; I-81 NB at MM 216.0

Page 1: ACCIDENT | ROAD CLOSED | AT EXIT 225

Page 1: DETOUR | AHEAD

# **COORDINATING AGENCIES**

VDOT TOC, Staunton	Staunton Police Department	
VSP Division 3		
Augusta County ECC		









**Exit 225** 





Incident Location

Ν

VA State

Plane

SB Road/Ramp Closure

NB Road/Ramp Closure

#### TRAFFIC CONTROL POSTS

Post 1S - Close ramp indicated on map

Post 2S - Close ramp indicated on map

Post 3S – Facilitate left-turn traffic from Rte 612 (Laurel Hill Rd) WB onto US 11 (Commerce Blvd) SB

Post 4S – Facilitate left-turn traffic from US 11 (Commerce Blvd) SB onto Rte 262 (Woodrow Wilson Pkwy) NB

#### **DETOUR ROUTING INSTRUCTIONS**

- Take Exit 227 to Rte 612 (Laurel Hill Rd) WB
- Continue along Rte 612 (Laurel Hill Rd) for 0.8 mi.
- Turn LEFT onto US 11 (Commerce Blvd) SB
- Continue along US 11 (Commerce Blvd) for 2.0 mi.
- Turn LEFT onto Rte 262 (Woodrow Wilson Pkwy) NB
- Continue along Rte 262 (Woodrow Wilson Pkwy) for 1.4 mi
- Take RIGHT exit for the I-81 SB access ramp

#### CHANGEABLE MESSAGE SIGNS\*\*\*\*

PCMS; I-81 SB, 1.0 mi. prior to Exit 227 Page 1: ROAD | CLOSED | AHEAD Page 2: FOLLOW | DETOUR

PCMS; I-81 SB, 5.0 mi. prior to Exit 227
Page 1: ACCIDENT | ROAD | CLOSED

Page 2: DETOUR | AHEAD

#### **I-81 NORTHBOUND**

#### TRAFFIC CONTROL POSTS

Post 1N – Close ramp indicated on map and facilitate leftturn traffic from I-81 NB off-ramp onto Rte 262 (Woodrow Wilson Pkwy) SB

Post 2N - Close ramp indicated on map

Post 3N – Facilitate left-turn traffic from Rte 612 (Laurel Hill Rd) EB onto I-81 NB access ramp

#### **DETOUR ROUTING INSTRUCTIONS**

- Take Exit 225 to Rte 262 (Woodrow Wilson Pkwy) SB
- Continue along Rte 262 (Woodrow Wilson Pkwy) for 1.6 mi.
- Turn RIGHT onto US 11 (Commerce Blvd) NB
- Continue along US 11 (Commerce Blvd) for 2.0 mi.
- Turn RIGHT onto Rte 612 (Laurel Hill Rd) EB
- Continue along Rte 612 (Laurel Hill Rd) for 1.1 mi.
- Turn LEFT onto I-81 NB access ramp

#### CHANGEABLE MESSAGE SIGNS\*\*\*\*

PCMS; I-81 NB, 1.0 mi. prior to Exit 225 Page 1: ROAD | CLOSED | AHEAD Page 2: FOLLOW | DETOUR

CMS ST-I-81 N 216; I-81 NB at MM 216.0

Page 1: ACCIDENT | ROAD CLOSED | AT EXIT 225

Page 2: USE | ALTERNATE | ROUTE

# **COORDINATING AGENCIES**

VDOT TOC, Staunton	Staunton Police Department	
VSP Division 3		
Augusta County ECC		

Intersection	Operated By	Control Type*	Operation Type**
US 11 (Commerce Blvd) @ Rte 262 (Woodrow Wilson Pkwy)	VDOT	Remote	U
US 11 (Commerce Blvd) @ Technology Dr	City of Staunton	On-Site	U
US 11 (Commerce Blvd) @ Gov Center Ln	VDOT	On-Site	U
US 11 (Commerce Blvd) @ Rte 612 (Laurel Hill Rd)	VDOT	On-Site	U
Rte 612 (Laurel Hill Rd) @ Rte 1906 (Mill Pl Pkwy)	VDOT	Remote	U


<sup>\*</sup> Control Type: Remote or On-Site







<sup>\*\*</sup> C = Coordinated; U = Uncoordinated; TBC = Time-Base Coordinated









# **I-81 NORTHBOUND**

#### TRAFFIC CONTROL POSTS

# Post 1S – Facilitate left-turn traffic from Rte 612 (Laurel Hill

Rd) WB onto US 11 (Commerce Blvd) SB
Post 2S – Facilitate left-turn traffic from US 11 (Commerce
Blvd) SB onto Rte 262 (Woodrow Wilson Pkwy)
NB

# TRAFFIC CONTROL POSTS

Post 1N – Facilitate thru traffic from the I-81 NB off-ramp onto I-81 NB on-ramp

Post 2N – Facilitate thru traffic from the I-81 NB off-ramp onto I-81 NB on-ramp

#### **DETOUR ROUTING INSTRUCTIONS**

- Take Exit 227 to Rte 612 (Laurel Hill Rd) WB
- Continue along Rte 612 (Laurel Hill Rd) for 0.8 mi.
- Turn LEFT onto US 11 (Commerce Blvd) SB
- Continue along US 11 (Commerce Blvd) for 2.0 mi.
- Turn LEFT onto Rte 262 (Woodrow Wilson Pkwy) NB
- Continue along Rte 262 (Woodrow Wilson Pkwy) for 1.4 mi
- Take RIGHT exit for the I-81 SB access ramp

# **DETOUR ROUTING INSTRUCTIONS**

- Take Exit 227 to Rte 612 (Laurel Hill Rd)
- Proceed STRAIGHT onto I-81 NB access ramp

#### CHANGEABLE MESSAGE SIGNS\*\*\*\*

PCMS; I-81 SB, 1.0 mi. prior to Exit 227 Page 1: ROAD | CLOSED | AHEAD Page 2: FOLLOW | DETOUR

PCMS; I-81 SB, 5.0 mi. prior to Exit 227 Page 1: ACCIDENT | ROAD | CLOSED

Page 2: DETOUR | AHEAD

#### CHANGEABLE MESSAGE SIGNS\*\*\*\*

PCMS; I-81 NB, 1.0 mi. prior to Exit 227 Page 1: ROAD | CLOSED | AHEAD Page 2: FOLLOW | DETOUR

CMS ST-I-81 N 216; I-81 NB at MM 216.0

Page 1: ACCIDENT | ROAD CLOSED | AT EXIT 227

Page 2: USE | ALTERNATE | ROUTE

#### **COORDINATING AGENCIES**

VDOT TOC, Staunton	St	taunton Police Department	
VSP Division 3			
Augusta County ECC			

Intersection	Operated By	Control Type*	Operation Type**
US 11 (Commerce Blvd) @ Rte 262 (Woodrow Wilson Pkwy)	VDOT	Remote	U
US 11 (Commerce Blvd) @ Technology Dr	City of Staunton	On-Site	U
US 11 (Commerce Blvd) @ Gov Center Ln	VDOT	On-Site	U
US 11 (Commerce Blvd) @ Rte 612 (Laurel Hill Rd)	VDOT	On-Site	U
Rte 612 (Laurel Hill Rd) @ Rte 1906 (Mill Pl Pkwy)	VDOT	Remote	U

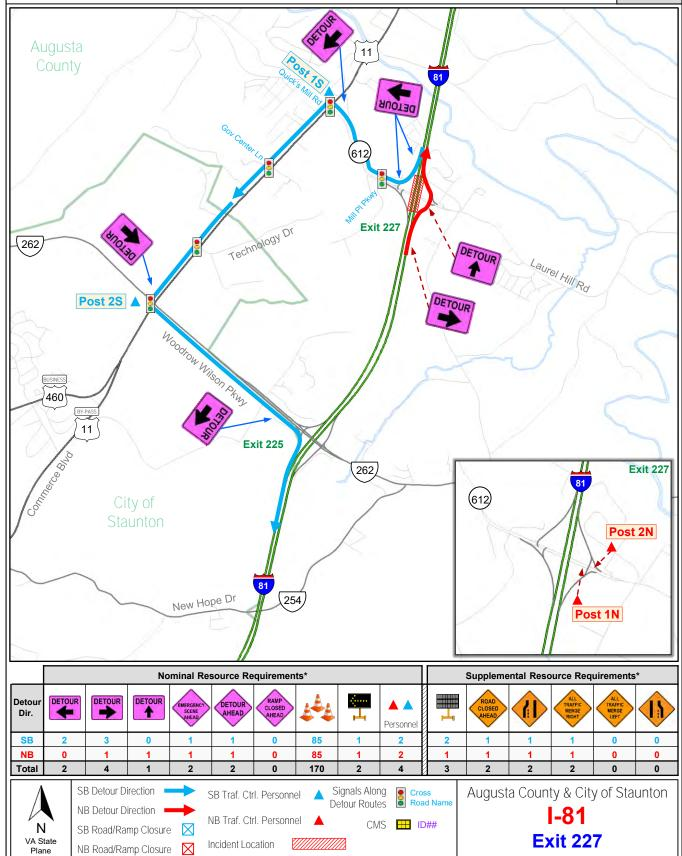
<sup>\*</sup> Control Type: Remote or On-Site







<sup>\*\*</sup> C = Coordinated; U = Uncoordinated; TBC = Time-Base Coordinated









# I-664 SOUTHBOUND

#### **I-664 NORTHBOUND**

#### TRAFFIC CONTROL POSTS

# Post 1S – Close ramp indicated on map

Post 2S - Close ramp indicated on map

Post 3S - Close ramp indicated on map

Post 4S - Close ramp indicated on map

Post 5S - Close ramp indicated on map

#### **DETOUR ROUTING INSTRUCTIONS**

- All I-664 SB traffic prior to MMMBT will be diverted to HRBT
- Motorists whose destination is before Exit 7 will be allowed to continue to their destination

#### CHANGEABLE MESSAGE SIGNS\*\*\*\*

CMS 664-05

Page 1: ROAD | CLOSED | AHEAD Page 2: ALL TRAFFIC | MUST EXIT

CMS 664-06

Page 1: ROAD | CLOSED | AT EXIT 5
Page 2: LOCAL | TRAFFIC | ONLY

CMS 664-07

Page 1: ACCIDENT | I-664 MMMBT | CLOSED

Page 2: LOCAL | TRAFFIC | ONLY CMS 64-E1, 64-E2, 64-E5, 64-E6

Page 1: ACCIDENT | I-664 MMMBT | CLOSED Page 2: ALTERNATE | ROUTE | I-64 HRBT

CMS 64-O25, 64-O26, LSAL-N1, LSAL-S1, ARM-N1, MAG-S1, HRCP-W1, HUNT-S2, HUNT-S1, 23rd-N1, 34th-RP,

R17-S4

Page 1: ACCIDENT | I-664 MMMBT | CLOSED

Page 2: USE | ALTERNATE | ROUTE

# TRAFFIC CONTROL POSTS

Post 1N – Close ramp indicated on map

Post 2N – Close ramp indicated on map

Post 3N - Close ramp indicated on map

Post 4N - Close ramp indicated on map

#### **DETOUR ROUTING INSTRUCTIONS**

- All I-664 NB traffic on the south side of MMMBT will be diverted to HRBT
- Motorists whose destination is before Exit 8 will be allowed to continue to their destination

#### CHANGEABLE MESSAGE SIGNS\*\*\*\*

CMS 664-I4; I-664 NB at MM 12.9

Page 1: ACCIDENT | I-664 MMMBT | CLOSED

Page 2: LOCAL | TRAFFIC | ONLY

CMS 664-I3, 664-I2, 664-I1

Page 1: ACCIDENT | I-664 MMMBT | CLOSED

Page 2: USE | ALTERNATE | ROUTE

CMS 164-W1, 164-W2, 164-W3, R58-E1, AIRLN-W1, 264-

W1, 264-W1A, 264-W2, 64-I1, 64-I2, 168BY-N1
Page 1: ACCIDENT | I-664 MMMBT | CLOSED
Page 2: ALTERNATE | ROUTE | I-64 HRBT


#### **COORDINATING AGENCIES**

VDOT TOO III I D	City of Newport News Communications	0.7 10 10 11 100
VDOT TOC - Hampton Roads	Division (PD)	City of Suffolk ECC
Virginia State Balice - Divinian F	City of Norfolk Emergency	City of Hampton Communications
Virginia State Police – Division 5	Communications	Center
Portsmouth ECC		















#### **I-664 SOUTHBOUND**

# TRAFFIC CONTROL POSTS

Post 1S - Close ramp indicated on map

Post 2S - Close ramp indicated on map

Post 3S – Facilitate left-turn traffic from US 17 (Bridge Rd) WB onto the I-664 SB access ramp

#### **DETOUR ROUTING INSTRUCTIONS**

- Take Exit 8B to Rte 135 (College Dr) SB
- Continue along Rte 135 (College Dr) for 1.5 mi.
- Turn RIGHT onto US 17 (Bridge Rd) WB
- Continue on US 17 (Bridge Rd) for 0.6 mi.
- Take LEFT exit for the I-664 SB access ramp

#### CHANGEABLE MESSAGE SIGNS\*\*\*\*

CMS 664-O4; I-664 SB at MM 11.4 Page 1: ROAD | CLOSED | AHEAD

Page 2: FOLLOW | DETOUR

CMS MBT SB MM 7.3, 664-O6, 664-O7

Page 1: ACCIDENT | ROAD CLOSED | AT EXIT 8

Page 2: DETOUR | AHEAD CMS 664-05, 664-06, 664-07

Page 1: ACCIDENT | ROAD CLOSED | AT EXIT 8

Page 2: DETOUR | AHEAD

CMS 64-E1, 64-E2, 64-E5, 64-E6, 64-O25, 64-O26, LSAL-N1, LSAL-S1, ARM-N1, HUNT-S2, HUNT-S1, 23rd-N1,

34th-RP

Page 1: ACCIDENT | I-664 S CLOSED | AT EXIT 8

Page 2: USE | ALTERNATE | ROUTE

#### **I-664 NORTHBOUND**

TRAFFIC CONTROL POSTS

Post 1N – Close ramp indicated on map Post 2N – Close ramp indicated on map

Post 3N – Facilitate left-turn traffic from US 17 (Western Branch Blvd) EB onto Rte 135 (College Dr) NB

#### DETOUR ROUTING INSTRUCTIONS

- Take Exit 9B and keep RIGHT to US 17 (Bridge Rd)
   FB
- Continue along US 17 (Bridge Rd) for 0.3 mi.
- Turn LEFT onto Rte 135 (College Dr) NB
- Continue on Rte 135 (College Dr) for 1.3 mi.
- Take RIGHT exit for the I-664 NB access ramp

#### CHANGEABLE MESSAGE SIGNS\*\*\*\*

CMS 664-I3; I-664 NB at MM 14.12

Page 1: ROAD | CLOSED | AHEAD

Page 2: FOLLOW | DETOUR CMS 664-I4, 664-I3, 664-I2, 664-I1

Page 1: ACCIDENT | ROAD CLOSED | AT EXIT 9

Page 2: DETOUR | AHEAD

CMS 164-W1, 164-W2, 164-W3, R58-E1, AIRLN-W1, 264-

W1, 264-W1A, 264-W2, 64-I1, 64-I2

Page 1: ACCIDENT | I-664 N CLOSED | AT EXIT 9

Page 2: USE | ALTERNATE | ROUTE

#### COORDINATING AGENCIES

VDOT TOC - Hampton Roads	Virginia State Police – Division 5	City of Suffolk ECC

Intersection	Operated By	Control Type*	Operation Type**
US 17 (Western Branch Blvd) @ Rte 135 (College Dr)	City of Suffolk		
Rte 135 (College Dr) @ Rte 164 (Western Fwy) EB On-Ramp	City of Suffolk		
Rte 135 (College Dr) @ Rte 164 (Western Fwy) WB off-ramp	City of Suffolk		
Rte 135 (College Dr) @ University Blvd	City of Suffolk		
Rte 135 (College Dr) @ Hampton Roads Pkwy	City of Suffolk		
Rte 135 (College Dr) @ Burbage Rd	City of Suffolk		
Rte 135 (College Dr) @ Lake View Pkwy	City of Suffolk		

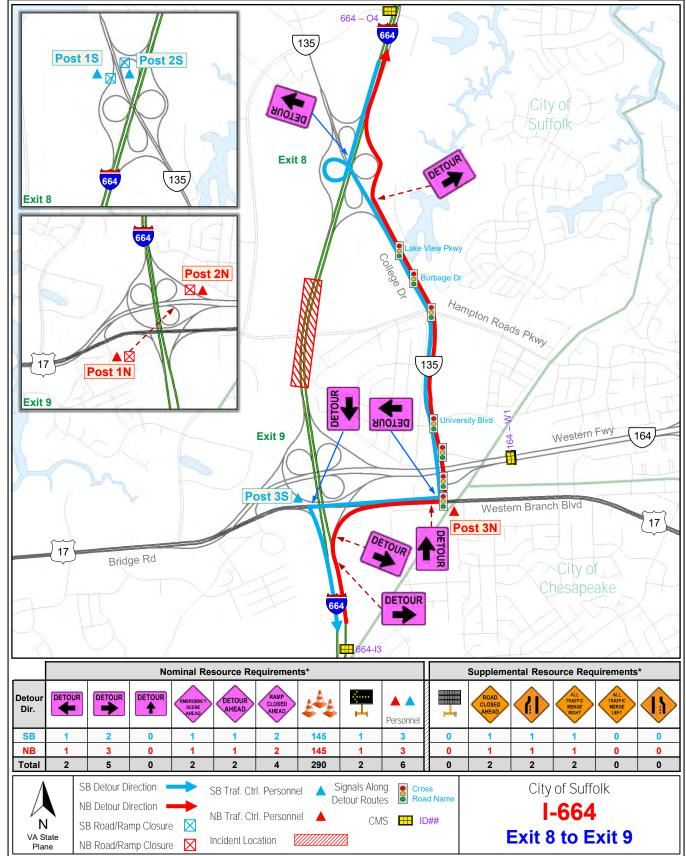
<sup>\*</sup> Control Type: Remote or On-Site

<sup>\*\*</sup> C = Coordinated; U = Uncoordinated; TBC = Time-Base Coordinated















Sheet 1 of 3

#### **I-664 SOUTHBOUND**

# TRAFFIC CONTROL POSTS

Post 1S – Close ramp indicated on map

Post 2S - Close ramp indicated on map

Post 3S - Close ramp indicated on map

Post 4S – Facilitate left-turn traffic from US 17 (Bridge Rd) WB onto Rte 626 (Shoulders Hill Rd) SB

Post 5S – Facilitate left-turn traffic from Rte 626 (Shoulders Hill Rd) SB onto Rte 659 (Pughsville Rd) EB

#### **DETOUR ROUTING INSTRUCTIONS**

- Take Exit 9 to US 17 (Bridge Rd) WB
- Continue along US 17 (Bridge Rd) for 1.3 mi.
- Turn LEFT onto Rte 626 (Shoulders Hill Rd) SB
- Continue along Rte 626 (Shoulders Hill Rd) for 1.5
- Turn LEFT onto Rte 659 (Pughsville Rd) EB
- Continue on Rte 659 (Pughsville Rd) for 1.5 mi.
- Take RIGHT exit for the I-664 SB access ramp

#### **CHANGEABLE MESSAGE SIGNS\*\*\*\***

CMS 664-O4; I-664 SB at MM 11.4

Page 1: ROAD | CLOSED | AHEAD

Page 2: FOLLOW | DETOUR

CMS 664-O5, 664-O6, 664-O7, MBT SB MM 7.3, MBT SB

MM 9.7

Page 1: ACCIDENT | ROAD CLOSED | AT EXIT 9

Page 2: DETOUR | AHEAD

CMS 64-E1, 64-E2, 64-O25, 64-O26, 164-W1, 164-W2, 164-

W3, MAG-S1, HRCP-W1, LSAL-N1, LSAL-S1, ARM-N1,

ABDN-N1, ABDN-S1, R17-S4

Page 1: ACCIDENT | I-664 S CLOSED | AT EXIT 9

Page 2: USE | ALTERNATE | ROUTE

#### **I-664 NORTHBOUND**

TRAFFIC CONTROL POSTS

Post 1N - Close ramp indicated on map

Post 2N - Close ramp indicated on map

Post 3N - Facilitate left-turn traffic from the I-664 NB offramp onto Rte 659 (Pughsville Rd) WB

#### **DETOUR ROUTING INSTRUCTIONS**

- Take Exit 10B and keep LEFT to Rte 659 (Pughsville Rd) WB
- Continue on Rte 659 (Pughsville Rd) for 2.0 mi.
- Turn RIGHT onto Rte 626 (Shoulders Hill Rd) NB
- Continue along Rte 626 (Shoulders Hill Rd) for 1.5
- Turn RIGHT onto US 17 (Bridge Rd) EB
- Continue along US 17 (Bridge Rd) for 1.0 mi.
- Take RIGHT exit for Rte 167 (Western Fwy) EB
- Continue along Rte 167 (Western Fwy) for 1.1 mi.
- Take RIGHT exit for the I-664 NB access ramp

# CHANGEABLE MESSAGE SIGNS\*\*\*\*

CMS 664-I2; I-664 NB at MM 15.9

Page 1: ROAD | CLOSED | AHEAD

Page 2: FOLLOW | DETOUR

CMS 664-I1 mm 18.6

Page 1: ACCIDENT | ROAD CLOSED | AT EXIT 10

Page 2: USE | ALTERNATE | ROUTE

CMS R58-E1, AIRLN-W1, 264-W1, 264-W1A, 264-W2, 64-

I1, 64-I2

Page 1: ACCIDENT | I-664 N CLOSED | AT EXIT 10

Page 2: USE | ALTERNATE | ROUTE


#### COORDINATING AGENCIES

VDOT TOC - Hampton Roads	Virginia State Police – Division 5	City of Suffolk ECC
City of Chesapeake Emergency		
Communications		









Intersection	Operated By	Control Type*	Operation Type**
Pughsville Rd @ I-664 SB off-ramp	City of Chesapeake	Remote	U
Pughsville Rd @ I-664 NB off-ramp	City of Chesapeake	Remote	U
Pughsville Rd @ Rte 626 (Shoulders Hill Rd)	City of Suffolk		
Rte 626 (Shoulders Hill Rd) @ Bennetts Creek Park Rd	City of Suffolk		
Rte 626 (Shoulders Hill Rd) @ US 17 (Bridge Rd)	City of Suffolk		
US 17 (Bridge Rd) @ Suffolk Fire & Rescue Station 5	City of Suffolk		
US 17 (Bridge Rd) @ Bernhowe Manor Ln	City of Suffolk		
US 17 (Bridge Rd) @ Plummer Blvd	City of Suffolk		
US 17 (Bridge Rd) @ Harbour View Blvd	City of Suffolk		

<sup>\*</sup> Control Type: Remote or On-Site










<sup>\*\*</sup> C = Coordinated; U = Uncoordinated; TBC = Time-Base Coordinated





17

Post 2S

SB Detour Direction NB Detour Direction SB Road/Ramp Closure

NB Road/Ramp Closure



Incident Location



CMS



**Ⅲ** ID##

Cities of Chesapeake & Suffolk

**I-664** Exit 9 to Exit 10







Post 2N



Post 3S

Sheet 1 of 3

# **I-664 SOUTHBOUND**

# TRAFFIC CONTROL POSTS

Post 1S – Close ramp indicated on map

Post 2S - Close ramp indicated on map

Post 3S – Close ramp indicated on map

Post 4S – Facilitate left-turn traffic from Rte 135 (College Dr) SB onto US 17 (Western Branch Blvd) EB

Post 5S – Facilitate left-turn traffic from Rte 659 (Pughsville Rd) WB onto the I-664 SB access ramp

#### **DETOUR ROUTING INSTRUCTIONS**

- Take Exit 8B onto Rte 135 (College Dr) SB
- Continue along Rte 135 (College Dr) for 1.6 mi.
- Turn LEFT onto US 17 (Western Branch Blvd) EB
- Continue along US 17 (Western Branch Blvd) for 1.0 mi.
- Turn RIGHT onto Taylor Rd SB
- Continue along Taylor Rd for 1.7 mi.
- Taylor Rd becomes Rte 659 (Pughsville Rd); continue along Rte 659 (Pughsville Rd) WB for 0.5 mi.
- Take LEFT exit for the I-664 SB access ramp

#### CHANGEABLE MESSAGE SIGNS\*\*\*\*

CMS 664-O4; I-664 SB at MM 11.4 Page 1: ROAD | CLOSED | AHEAD Page 2: FOLLOW | DETOUR

CMS 664-O5, 664-O6, 664-O7, MBT SB MM 7.3, MBT SB

MM 9.7

Page 1: ACCIDENT | ROAD CLOSED | AT EXIT 9

Page 2: DETOUR | AHEAD

CMS 64-E1, 64-E2, 64-O25, 64-O26, 164-W1, 164-W2, 164-

W3, MAG-S1, HRCP-W1, LSAL-N1, LSAL-S1, ARM-N1,

ABDN-N1, ABDN-S1, R17-S4

Page 1: ACCIDENT | I-664 S CLOSED | AT EXIT 9

Page 2: USE | ALTERNATE | ROUTE

#### **I-664 NORTHBOUND**

Post 1N – Close ramp indicated on map

TRAFFIC CONTROL POSTS

Post 2N – Close ramp indicated on map

Post 3N – Facilitate left-turn traffic from Taylor Rd NB onto US 17 (Western Branch Blvd) WB

# **DETOUR ROUTING INSTRUCTIONS**

- Take Exit 10 and keep RIGHT to Rte 659 (Pughsville Rd) EB
- Continue along Rte 659 (Pughsville Rd) for 0.1 mi.
- Rte 659 (Pughsville Rd) becomes Taylor Rd; continue along Taylor NB for 1.7 mi.
- Turn LEFT onto US 17 (Western Branch Blvd) WB
- Continue along US 17 (Western Branch Blvd) for 1.0 mi.
- Turn RIGHT onto Rte 135 (College Dr) NB
- Continue along Rte 135 (College Dr) for 1.4 mi.
- Take RIGHT exit for the I-664 NB access ramp

#### CHANGEABLE MESSAGE SIGNS\*\*\*\*

CMS 664-I2; I-664 NB at MM 15.9

Page 1: ROAD | CLOSED | AHEAD

Page 2: FOLLOW | DETOUR

CMS 664-I1 mm 18.6

Page 1: ACCIDENT | ROAD CLOSED | AT EXIT 10

Page 2: USE | ALTERNATE | ROUTE

CMS R58-E1, AIRLN-W1, 264-W1, 264-W1A, 264-W2, 64-

11, 64-12

Page 1: ACCIDENT | I-664 N CLOSED | AT EXIT 10

Page 2: USE | ALTERNATE | ROUTE

#### COORDINATING AGENCIES

VDOT TOC - Hampton Roads	Virginia State Police – Division 5	City of Suffolk ECC
City of Chesapeake Emergency		
Communications		









Intersection	Operated By	Control Type*	Operation Type**
Pughsville Rd @ I-664 SB on/off-ramp	City of Chesapeake	Remote	U
Pughsville Rd @ I-664 NB off-ramp	City of Chesapeake	Remote	U
Taylor Rd @ Lynnhurst Blvd	City of Chesapeake	Remote	U
Taylor Rd @ Chesapeake Fire Department	City of Chesapeake	Remote	U
Taylor Rd @ Bangor Dr	City of Chesapeake	Remote	U
Taylor Rd @ Bruin Dr	City of Chesapeake	Remote	U
Taylor Rd @ US 17 (Western Branch Blvd)	City of Chesapeake	Remote	U
US 17 (Western Branch Blvd) @ Churchland Blvd	City of Chesapeake	Remote	U
US 17 (Western Branch Blvd) @ Forest Haven Ln	City of Chesapeake	Remote	U
US 17 (Western Branch Blvd) @ Churchland Sq. Shopping Ctr.	City of Chesapeake	Remote	U
US 17 (Western Branch Blvd) @ Rte 135 (College Dr)	City of Suffolk		
Rte 135 (College Dr) @ Rte 164 (Western Fwy) EB On-Ramp	City of Suffolk		
Rte 135 (College Dr) @ Rte 164 (Western Fwy) WB off-ramp	City of Suffolk		
Rte 135 (College Dr) @ University Blvd	City of Suffolk		
Rte 135 (College Dr) @ Hampton Roads Crossing Entrance	City of Suffolk		
Rte 135 (College Dr) @ Hampton Roads Pkwy	City of Suffolk		
Rte 135 (College Dr) @ Burbage Rd	City of Suffolk		
Rte 135 (College Dr) @ Lake View Pkwy	City of Suffolk		

<sup>\*</sup> Control Type: Remote or On-Site



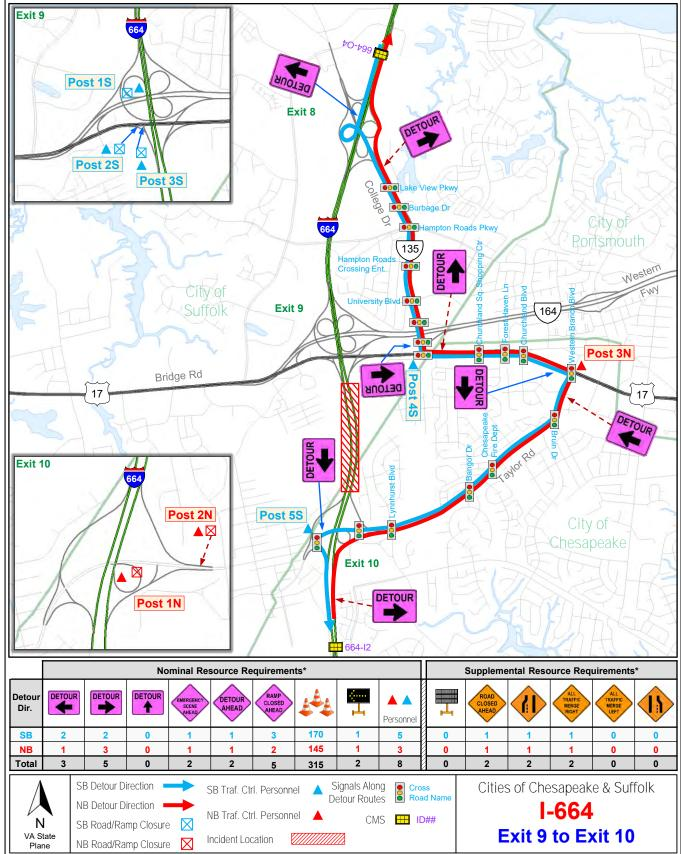






<sup>\*\*</sup> C = Coordinated; U = Uncoordinated; TBC = Time-Base Coordinated

Sheet 3 of 3









# I-664 NB & SB / RTE 164 EASTBOUND

#### TRAFFIC CONTROL POSTS

Post 1E - Close ramp indicated on map

Post 2E - Close ramp indicated on map

Post 3E – Close ramp indicated on map and close left-turn lane on US 17 EB to Rte 164 EB ramp

Post 4E – Facilitate left-turn traffic from Rte 135 (College Dr) SB onto the Rte 164 (Western Fwy) EB on-ramp

Post 5E – Facilitate left-turn traffic from US 17 (Bridge Rd) SB onto Rte 135 (College Dr) NB

# DETOUR ROUTING INSTRUCTIONS (From US 17 SB)\*\*\*

- Stay on US 17 (Bridge Rd) SB
- Continue along US 17 (Bridge Rd) for 1.3 mi.
- Turn LEFT onto Rte 135 (College Dr) NB
- Continue along Rte 135 (College Dr) for 0.1 mi.
- Take RIGHT exit for the Rte 164 (Western Fwy) EB access ramp

### DETOUR ROUTING INSTRUCTIONS (From I-664 SB)\*\*\*

- Take Exit 8B to Rte 135 (College Dr) SB
- Continue along Rte 135 (College Dr) for 1.5 mi.
- Take LEFT exit for the Rte 164 (Western Fwy) EB access ramp

# DETOUR ROUTING INSTRUCTIONS (From I-664 NB)\*\*\*

- Take Exit 9B to US 17 (Bridge Rd); keep RIGHT at fork to US 17 (Bridge Rd) SB
- Continue along US 17 (Bridge Rd) for 0.3 mi.
- Turn LEFT onto Rte 135 (College Dr) NB
- Continue along Rte 135 (College Dr) for 0.1 mi.
- Take immediate RIGHT exit for the Rte 164 (Western Fwy) EB access ramp

#### \*\*\*DETOURS OCCUR SIMULTANEOUSLY

# **CHANGEABLE MESSAGE SIGNS\*\*\*\***

PCMS; US 17 SB, 0.5 mi. prior to Rte 626 Page 1: ROAD | CLOSED | AHEAD

Page 2: FOLLOW | DETOUR

PCMS; US 17 SB, 0.5 mi. prior to Rte 628 Page 1: ACCIDENT | RTE 164 | CLOSED

Page 2: USE | ALT | ROUTE

CMS 664-O4, 664-O5

Page 1: RTE 164 E | CLOSED | AT EXIT 9

Page 2: ALT ROUTE | USE EXIT 8B | TO RTE 135 S

CMS 664-I1, 664-I2

Page 1: RTE 164 E | CLOSED | AT EXIT 9
Page 2: RAMP | TO RTE 164 E | CLOSED

CMS 664-I3

Page 1: RTE 164 E | CLOSED | AHEAD

Page 2: FOLLOW | DETOUR | ON EXIT RAMP

#### I-664 NB & SB / RTE 164 WESTBOUND

#### TRAFFIC CONTROL POSTS

Post 1W – Facilitate left-turn traffic from the Rte 164 (Western Fwy) WB off-ramp onto Rte 135 (College Dr) SB

Post 2W – Facilitate left-turn traffic from US 17 (Bridge Rd) NB onto the I-664 SB on-ramp

#### DETOUR ROUTING INSTRUCTIONS (To US 17 NB)\*\*\*

- Take RIGHT exit for Rte 135 (College Dr); keep LEFT at fork for Rte 135 (College Dr) SB
- Continue along Re 135 (College Dr) for 0.2 mi.
- Turn RIGHT onto US 17 (Bridge Rd) NB

# **DETOUR ROUTING INSTRUCTIONS (To I-664 SB)\*\*\***

- Take RIGHT exit for Rte 135 (College Dr); keep LEFT at fork for Rte 135 (College Dr) SB
- Continue along Rte 135 (College Dr) for 0.2 mi.
- Turn RIGHT onto US 17 (Bridge Rd) NB
- Continue along US 17 (Bridge Rd) for 0.6 mi.
- Turn LEFT onto the I-664 SB access ramp

#### DETOUR ROUTING INSTRUCTIONS (To I-664 NB)\*\*\*

- Take RIGHT exit for Rte 135 (College Dr); keep RIGHT at fork for Rte 135 (College Dr) NB
- Continue along Re 135 (College Dr) for 1.2 mi.
- Take RIGHT exit for the I-664 NB access ramp

# \*\*\* DETOURS OCCUR SIMULTANEOUSLY

### **CHANGEABLE MESSAGE SIGNS\*\*\*\***

CMS 164-W1; Rte 164 WB prior to Rte 135

Page 1: ALL TRAFFIC | MUST EXIT | AHEAD

Page 2: I-664 N KEEP RT | I-664 S / US 17 | KEEP LEFT

CMS 164-W2; Rte 164 WB prior to Cedar Ln


Page 1: ACCIDENT | ROAD CLOSED | AT RTE 135

Page 2: USE | ALTERNATE | ROUTE











# **COORDINATING AGENCIES**

VDOT TOC - Hampton Roads	Elizabeth River Midtown Tunnel	
Virginia State Police – Division 5		
City of Suffolk ECC		

Intersection	Operated By	Control Type*	Operation Type**
US 17 (Bridge Rd) @ Harbour View Blvd	City of Suffolk	Remote	TBC
US 17 (Bridge Rd) @ Rte 135 (College Dr)	City of Suffolk	Remote	U
Rte 135 (College Dr) @ Rte 164 (Western Fwy) EB on-ramp	City of Suffolk	Remote	U
Rte 135 (College Dr) @ Rte 164 (Western Fwy) WB off-ramp	City of Suffolk	Remote	U
Rte 135 (College Dr) @ University Blvd	City of Suffolk	Remote	U
Rte 135 (College Dr) @ Hampton Roads Pkwy	City of Suffolk	Remote	U
Rte 135 (College Dr) @ Burbage Rd	City of Suffolk	Remote	U
Rte 135 (College Dr) @ Lake View Pkwy	City of Suffolk	Remote	U

<sup>\*</sup> Control Type: Remote or On-Site



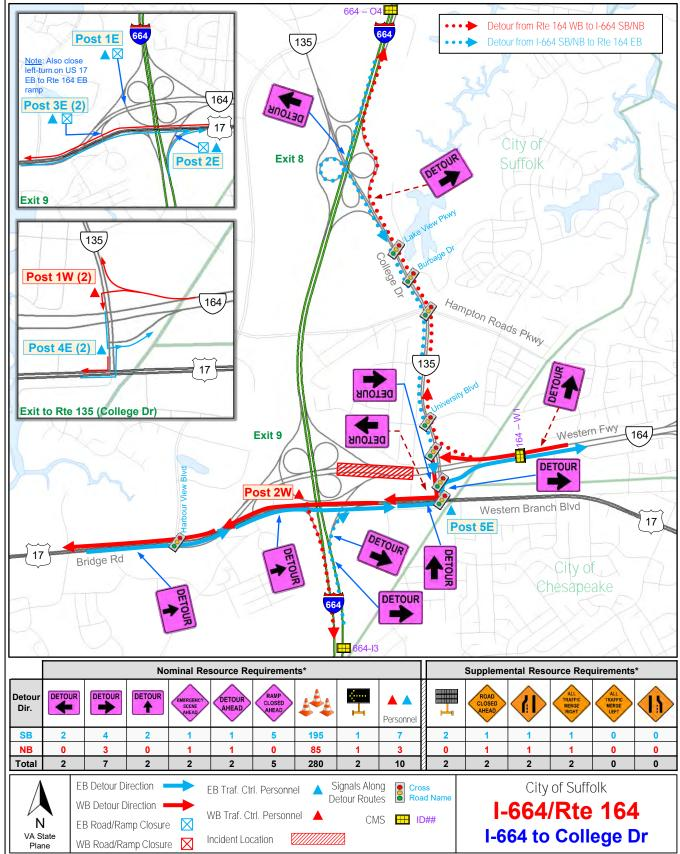






<sup>\*\*</sup> C = Coordinated; U = Uncoordinated; TBC = Time-Base Coordinated

Sheet 3 of 3











## **BETWEEN RAMPS AT I-664 INTERCHANGE**

INCIDENT DETOUR PLAN

Sheet 1 of 2

### **RTE 164 EASTBOUND**

### TRAFFIC CONTROL POSTS

Post 1E - Close ramp indicated on map

Post 2E – Close ramp indicated on map and close left-turn lane on US 17 EB to Rte 164 EB ramp

Post 3E – Facilitate left-turn traffic from US 17 (Bridge Rd) NB onto Rte 135 (College Dr) NB

### **DETOUR ROUTING INSTRUCTIONS**

- Stay on US 17 (Bridge Rd) SB
- Continue along US 17 (Bridge Rd) for 1.3 mi.
- Turn LEFT onto Rte 135 (College Dr) NB
- Continue along Rte 135 (College Dr) for 0.1 mi.
- Take RIGHT exit for the Rte 164 (Western Fwy) EB access ramp

### CHANGEABLE MESSAGE SIGNS\*\*\*\*

PCMS; US 17 SB, 0.5 mi. prior to Rte 626 Page 1: ROAD | CLOSED | AHEAD

Page 2: FOLLOW | DETOUR

PCMS; US 17 SB, 0.5 mi. prior to Rte 628
Page 1: ACCIDENT | RTE 164 | CLOSED

Page 2: USE | ALT | ROUTE

CMS 664-I1, 664-I2, 664-I3, 664-O4, 664-O5, HUNT-S1,

HUNT-S2, 23RD-N1, 34TH-RP

Page 1: RTE 164 CLOSED | AT I-664 | EXIT 9 Page 2: RAMP | TO RTE 164 E | CLOSED

### **RTE 164 WESTBOUND**

TRAFFIC CONTROL POSTS

Post 1W – Close ramp indicated on map

Post 2W – Facilitate left-turn traffic from Rte 164 (Western Fwy) WB off-ramp onto Rte 135 (College Dr) SB

#### **DETOUR ROUTING INSTRUCTIONS**

- Take RIGHT exit for Rte 135 (College Dr); keep LEFT at fork for Rte 135 (College Dr) SB
- Continue along Re 135 (College Dr) for 0.2 mi.
- Turn RIGHT onto US 17 (Bridge Rd) NB

### CHANGEABLE MESSAGE SIGNS\*\*\*\*

CMS 164-W1; Rte 164 WB prior to Rte 135

Page 1: ROAD | CLOSED | AHEAD

Page 2: FOLLOW | DETOUR

CMS 164-W2; Rte 164 WB prior to Cedar Ln

Page 1: ACCIDENT | RTE 164 CLOSED | AT I-664

Page 2: USE | ALTERNATE | ROUTE

CMS 664-I1, 664-I2, 664-I3, 664-O4, 664-O5, HUNT-S1,

HUNT-S2, 23RD-N1, 34TH-RP

Page 1: RTE 164 CLOSED | AT I-664 | EXIT 9
Page 2: RAMP | TO RTE 164 E | CLOSED

### COORDINATING AGENCIES

VDOT TOC - Hampton Roads	Elizabeth River Midtown Tunnel	
Virginia State Police – Division 5		
City of Suffolk ECC		

Intersection	Operated By	Control Type*	Operation Type**
Rte 135 (College Dr) @ Rte 164 (Western Fwy) WB on-ramp	City of Suffolk	Remote	U
Rte 135 (College Dr) @ Rte 164 (Western Fwy) EB off-ramp	City of Suffolk	Remote	U
US 17 (Bridge Rd) @ Rte 135 (College Dr)	City of Suffolk	Remote	U
US 17 (Bridge Rd) @ Harbour View Blvd	City of Suffolk	Remote	TBC

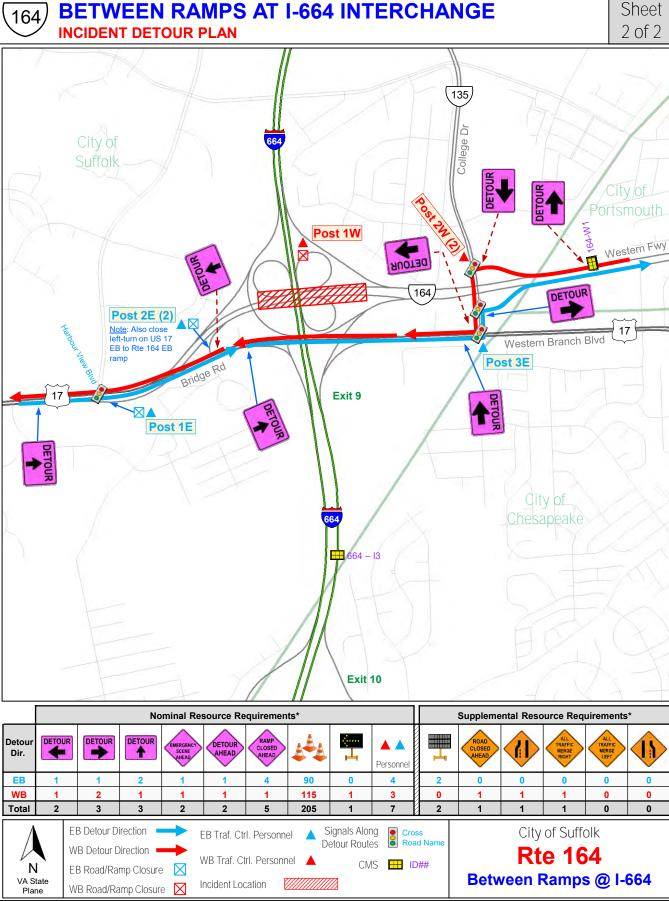
<sup>\*</sup> Control Type: Remote or On-Site







<sup>\*\*</sup> C = Coordinated; U = Uncoordinated; TBC = Time-Base Coordinated









# 164) BI

### **BETWEEN COLLEGE DR & TOWNE POINT RD**

**INCIDENT DETOUR PLAN** 

Sheet 1 of 3

### **RTE 164 EASTBOUND**

### TRAFFIC CONTROL POSTS

Post 1E - Close ramp indicated on map

Post 2E - Close ramp indicated on map

Post 3E - Close ramp indicated on map

Post 4E – Facilitate left-turn traffic from Rte 135 (College Dr) SB onto US 17 (Western Branch Blvd) EB

Post 5E – Facilitate left-turn traffic from US 17 (Western Branch Blvd) EB onto Poplar Hill Rd NB

### DETOUR ROUTING INSTRUCTIONS (From US 17 SB)\*\*\*

- Stay on US 17 (Bridge Rd) SB; US 17 (Bridge Rd) becomes US 17 (Western Branch Blvd)
- Continue along US 17 (Bridge Rd/Western Branch Blvd) for 2.4 mi.
- Turn LEFT onto Poplar Hill Rd NB; Poplar Hill Rd becomes Towne Point Rd
- Continue along Poplar Hill Rd/Towne Point Rd for 0.5 mi.
- Take RIGHT exit for the Rte 164 (Western Fwy) EB access ramp

### DETOUR ROUTING INSTRUCTIONS (From I-664 SB)\*\*\*

- Take Exit 8B to Rte 135 (College Dr) SB
- Continue along Rte 135 (College Dr) for 1.5 mi.
- Turn LEFT onto US 17 (Western Branch Blvd) SB
- Continue along US 17 (Western Branch Blvd) for 1.2 mi.
- Turn LEFT onto Poplar Hill Rd NB; Poplar Hill Rd becomes Towne Point Rd
- Continue along Poplar Hill Rd/Towne Point Rd for 0.5 mi
- Take RIGHT exit for the Rte 164 (Western Fwy) EB access ramp

### DETOUR ROUTING INSTRUCTIONS (From I-664 NB)\*\*\*

- Take Exit 9B to US 17 (Bridge Rd); keep RIGHT at fork to US 17 (Bridge Rd) SB
- US 17 (Bridge Rd) becomes US 17 (Western Branch Blvd); continue along US 17 (Bridge Rd/Western Branch Blvd) for 1.5 mi.
- Turn LEFT onto Poplar Hill Rd NB; Poplar Hill Rd becomes Towne Point Rd
- Continue along Poplar Hill Rd/Towne Point Rd for 0.5 mi.
- Take RIGHT exit for the Rte 164 (Western Fwy) EB access ramp

\*\*\*DETOURS OCCUR SIMULTANEOUSLY

### **RTE 164 WESTBOUND**

TRAFFIC CONTROL POSTS

Post 1W – Close ramp indicated on map

Post 2W – Close ramp indicated on map and facilitate leftturn traffic from Rte 164 (Western Fwy) WB offramp onto Towne Point Rd SB

Post 3W – Facilitate left-turn traffic from US 17 (Bridge Rd) NB onto the I-664 SB on-ramp

### DETOUR ROUTING INSTRUCTIONS (To US 17 NB)\*\*\*

- Take RIGHT exit for Towne Point Rd; keep LEFT at fork for Towne Point Rd SB
- Towne Point Rd becomes Poplar Hill Rd; continue along Towne Point Rd / Poplar Hill Rd for 0.6 mi.
- Turn RIGHT onto US 17 (Western Branch Blvd) NB
- US 17 (Western Branch) becomes US 17 (Bridge Rd)

### DETOUR ROUTING INSTRUCTIONS (To I-664 SB)\*\*\*

- Take RIGHT exit for Towne Point Rd; keep LEFT at fork for Towne Point Rd SB
- Towne Point Rd becomes Poplar Hill Rd; continue along Towne Point Rd / Poplar Hill Rd for 0.6 mi.
- Turn RIGHT onto US 17 (Western Branch Blvd) NB
- US 17 (Western Branch Blvd) becomes US 17 (Bridge Rd); continue along US 17 (Bridge Rd/Western Branch Blvd) for 1.8 mi.
- Turn LEFT for the I-664 SB access ramp

### **DETOUR ROUTING INSTRUCTIONS (To I-664 NB)\*\*\***

- Take RIGHT exit for Towne Point Rd; keep LEFT at fork for Towne Point Rd SB
- Towne Point Rd becomes Poplar Hill Rd; continue along Towne Point Rd / Poplar Hill Rd for 0.6 mi.
- Turn RIGHT onto US 17 (Western Branch Blvd) NB
- Continue along US 17 (Western Branch Blvd) for 1.2 mi.
- Turn RIGHT onto Rte 135 (College Dr) NB
- Continue along Rte 135 (College Dr) for 1.4 mi.
- Take RIGHT exit for the I-664 NB access ramp

\*\*\* DETOURS OCCUR SIMULTANEOUSLY









### **BETWEEN COLLEGE DR & TOWNE POINT RD**

**INCIDENT DETOUR PLAN** 

Sheet 2 of 3

### **RTE 164 EASTBOUND**

CHANGEABLE MESSAGE SIGNS\*\*\*\*

PCMS; Rte 164 EB, 0.5 mi. prior to Rte 135

Page 1: ROAD | CLOSED | AHEAD

Page 2: FOLLOW | DETOUR

PCMS; US 17 SB, 0.5 mi. prior to Rte 626

Page 1: ACCIDENT | RTE 164 | CLOSED

Page 2: USE | ALT | ROUTE

CMS 664-I1, 664-I2

Page 1: RTE 164 E | CLOSED | AT EXIT 9

Page 2: RAMP | TO RTE 164 E | CLOSED

CMS 664-I3

Page 1: RTE 164 E | CLOSED | AHEAD

Page 2: FOLLOW | DETOUR | ON EXIT RAMP

CMS 664-O4, 664-O5

Page 1: RTE 164 E | CLOSED | AT EXIT 9

Page 2: ALT ROUTE | USE EXIT 8B | TO RTE 135 S

### **RTE 164 WESTBOUND**

CHANGEABLE MESSAGE SIGNS\*\*\*\*

CMS 164-W2; Rte 164 WB prior to Cedar Ln

Page 1: ROAD | CLOSED | AHEAD

Page 2: FOLLOW | DETOUR

CMS 164-W3; Rte 164 WB prior to W Norfolk Rd

Page 1: ACCIDENT | ROAD CLOSED | AT TOWNE

**POINT** 

Page 2: USE | ALTERNATE | ROUTE

### **COORDINATING AGENCIES**

VDOT TOC - Hampton Roads	Portsmouth ECC	
Virginia State Police – Division 5	City of Suffolk ECC	
City of Chesapeake Emergency	Elizabeth River Midtown Tunnel	
Communications		

Intersection	Operated By	Control Type*	Operation Type**
Rte 135 (College Dr) @ Rte 164 (Western Fwy) EB on-ramp	City of Suffolk	Remote	U
Rte 135 (College Dr) @ Rte 164 (Western Fwy) WB off-ramp	City of Suffolk	Remote	U
Rte 135 (College Dr) @ University Blvd	City of Suffolk	Remote	U
Rte 135 (College Dr) @ Hampton Roads Pkwy	City of Suffolk	Remote	U
Rte 135 (College Dr) @ Burbage Rd	City of Suffolk	Remote	U
Rte 135 (College Dr) @ Lake View Pkwy	City of Suffolk	Remote	U
US 17 (Bridge Rd) @ Harbour View Blvd	City of Suffolk	Remote	TBC
US 17 (Bridge Rd) @ Rte 135 (College Dr)	City of Suffolk	Remote	U
US 17 (Western Branch Blvd) @ Churchland Square Entrance	City of Chesapeake	Remote	С
US 17 (Western Branch Blvd) @ Forest Haven Ln	City of Chesapeake	Remote	С
US 17 (Western Branch Blvd) @ Churchland Blvd / Collins Blvd	City of Chesapeake	Remote	С
US 17 (Western Branch Blvd) @ Taylor Rd	City of Chesapeake	Remote	С
US 17 (Western Branch Blvd) @ Poplar Hill Rd	City of Chesapeake	Remote	С
Poplar Hill Rd @ Churchland Blvd	City of Chesapeake	Remote	U
Towne Point Rd @ Dunkirk St	City of Chesapeake	Remote	U
Towne Point Rd @ Rte 164 (Western Fwy) EB on-ramp	VDOT		
Towne Point Rd @ Rte 164 (Western Fwy( WB off-ramp	VDOT		

<sup>\*</sup> Control Type: Remote or On-Site

<sup>\*\*</sup> C = Coordinated; U = Uncoordinated; TBC = Time-Base Coordinated










Sheet 3 of 3









### I-95 SOUTHBOUND

TRAFFIC CONTROL POSTS

Post 1S – Close ramp indicated on map and facilitate leftturn traffic from the I-95 SB off-ramp onto US 301 (Sussex Dr) SB

Post 2S – Facilitate left-turn traffic from Rte 614 (Otterdam Rd) WB onto the I-95 SB access ramp

## TRAFFIC CONTROL POSTS

**I-95 NORTHBOUND** 

Post 1N – Close ramp indicated on map

Post 2N – Facilitate left-turn traffic from Rte 614 (Otterdam Rd) EB onto US 301 (Sussex Dr) NB

#### **DETOUR ROUTING INSTRUCTIONS**

- Take Exit 17 to US 301 (Sussex Dr) SB
- Continue along US 301 (Sussex Dr) for 3.8 mi.
- Turn RIGHT onto Rte 614 (Otterdam Rd) WB
- Continue along Rte 614 (Otterdam Rd) for 0.3 mi.
- Turn LEFT onto the I-95 SB access ramp

### **DETOUR ROUTING INSTRUCTIONS**

- Take Exit 13 to Rte 614 (Otterdam Rd) EB
- Continue along Rte 614 (Otterdam Rd) for 0.1 mi.
- Turn LEFT onto US 301 (Sussex Dr) NB
- Continue along US 301 (Sussex Dr) for 3.6 mi.
- Take RIGHT exit for the I-95 NB access ramp

### CHANGEABLE MESSAGE SIGNS\*\*\*\*

PCMS; I-95 SB, 1.0 mi. prior to Exit 17
Page 1: ROAD | CLOSED | AHEAD
Page 2: FOLLOW | DETOUR
PCMS; I-95 SB, 2.0 mi. prior to Exit 20
Page 1: ACCIDENT | ROAD | CLOSED

Page 2: USE | ALT | ROUTE

### CHANGEABLE MESSAGE SIGNS\*\*\*\*

PCMS; I-95 NB, 1.0 mi. prior to Exit 13
Page 1: ROAD | CLOSED | AHEAD
Page 2: FOLLOW | DETOUR
PCMS; I-95 NB, 2.0 mi. prior to Exit 11

PCMS; I-95 NB, 2.0 mi. prior to Exit 11
Page 1: ACCIDENT | ROAD | CLOSED

Page 2: USE | ALT | ROUTE

#### COORDINATING AGENCIES

	VDOT TOC – Richmond	Greenville County ECC	
	VDOT TOC – Hampton Roads	Sussex County Communications-	
		Dispatch	
l	Virginia State Police – Division 5		

Intersection	Operated By	Control Type*	Operation Type**
US 301 (Sussex St) @ Rte 614 (Otterdam Rd)	VDOT		

<sup>\*</sup> Control Type: Remote or On-Site

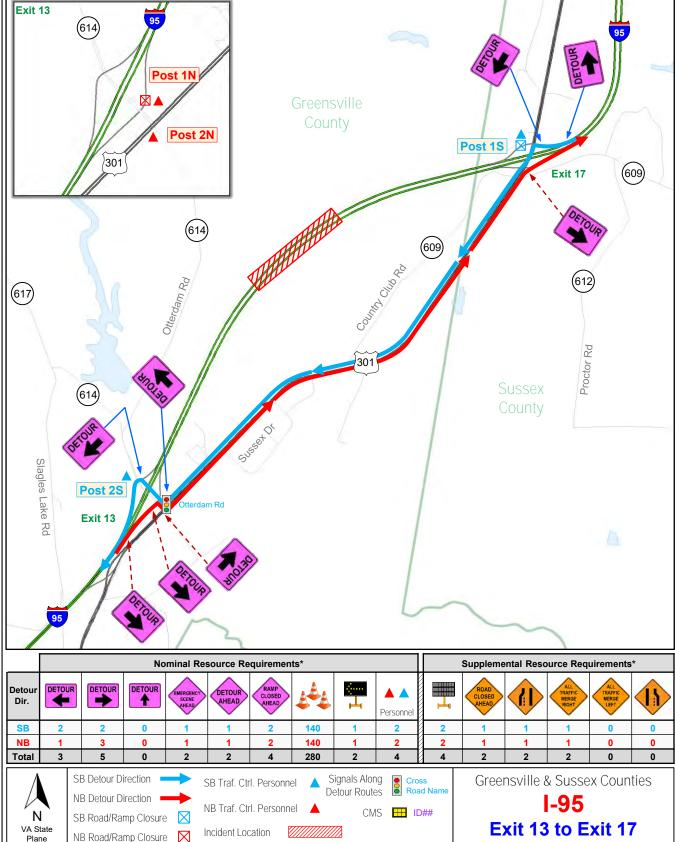






<sup>\*\*</sup> C = Coordinated; U = Uncoordinated; TBC = Time-Base Coordinated











## **I-95 SOUTHBOUND** TRAFFIC CONTROL POSTS Post 1S – Close ramp indicated on map Post 2S – Facilitate left-turn traffic from Rte 631 (Henry Rd) NB onto US 301 (Blue Star Hwy) SB

## **DETOUR ROUTING INSTRUCTIONS**

- Take Exit 20 to Rte 631 (Henry Rd) NB
- Continue along Rte 631 (Henry Rd) for 0.1 mi.
- Turn LEFT onto US 301 (Blue Star Hwy) SB
- Continue along US 301 (Blue Star Hwy) for 2.7 mi.
- Take RIGHT exit for the I-95 SB access ramp

#### CHANGEABLE MESSAGE SIGNS\*\*\*\*

PCMS; I-95 SB, 1.0 mi. prior to Exit 20 Page 1: ROAD | CLOSED | AHEAD Page 2: FOLLOW | DETOUR

PCMS; I-95 SB, 1.0 mi. prior to Exit 24 Page 1: ACCIDENT | ROAD | CLOSED

Page 2: USE | ALT | ROUTE

### **I-95 NORTHBOUND**

### TRAFFIC CONTROL POSTS

Post 1N – Close ramp indicated on map

Post 2N - Close ramp indicated on map and facilitate leftturn traffic from the I-95 NB off-ramp onto US 301 (Blue Star Hwy) NB

Post 3N – Facilitate left-turn traffic from Rte 631 (Henry Rd) SB onto the I-95 NB access ramp

### **DETOUR ROUTING INSTRUCTIONS**

- Take Exit 17 to US 301 (Blue Star Hwy) NB
- Continue along US 301 (Blue Star Hwy) for 2.9 mi.
- Take RIGHT exit for Rte 631 (Henry Rd) SB
- Continue along Rte 631 (Henry Rd) for 0.3 mi.
- Turn LEFT onto the I-95 NB access ramp

#### CHANGEABLE MESSAGE SIGNS\*\*\*\*

PCMS; I-95 NB, 1.0 mi. prior to Exit 17 Page 1: ROAD | CLOSED | AHEAD Page 2: FOLLOW | DETOUR

PCMS; I-95 NB, 1.0 mi. prior to Exit 13 Page 1: ACCIDENT | ROAD | CLOSED

Page 2: USE | ALT | ROUTE

### COORDINATING AGENCIES

VDOT TOC – Richmond	Sussex County Communications-	
	Dispatch	
VDOT TOC – Hampton Roads		
Virginia State Police – Division 5		

Intersection	Operated By	Control Type*	Operation Type**
US 301 (Blue Star Hwy) @ Rte 139 (Jarratt Ave)	VDOT		

<sup>\*</sup> Control Type: Remote or On-Site

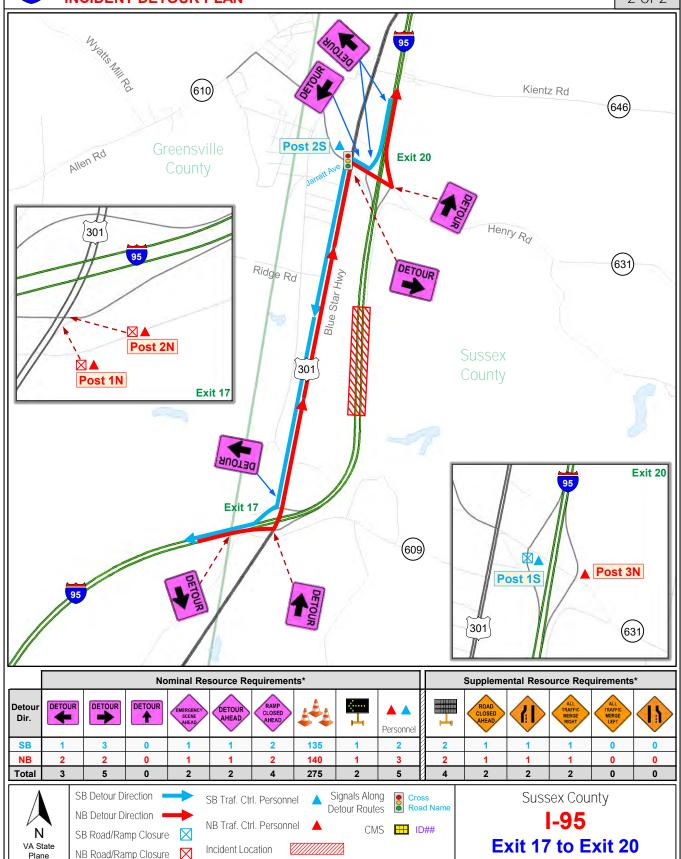






<sup>\*\*</sup> C = Coordinated; U = Uncoordinated; TBC = Time-Base Coordinated











### **I-95 SOUTHBOUND**

### TRAFFIC CONTROL POSTS

Post 1S – Close ramp indicated on map

Post 2S – Facilitate left-turn traffic from Rte 645 (Owen Rd) NB onto US 301 (Blue Star Hwy) SB

Post 3S – Facilitate left-turn traffic from US 301 (Blue Star Hwy) SB onto Rte 631 (Henry Rd) EB

#### **DETOUR ROUTING INSTRUCTIONS**

- Take Exit 24 to Rte 645 (Owen Rd) NB
- Continue along Rte 645 (Owen Rd) for 0.1 mi.
- Turn LEFT onto US 301 (Blue Star Hwy) SB
- Continue along US 301 (Blue Star Hwy) for 4.0 mi.
- Turn LEFT onto Rte 631 (Henry Rd) SB
- Continue along Rte 631 (Henry Rd) for 0.2 mi.
- Turn RIGHT onto the I-95 SB access ramp

### CHANGEABLE MESSAGE SIGNS\*\*\*\*

PCMS; I-95 SB, 1.0 mi. prior to Exit 24 Page 1: ROAD | CLOSED | AHEAD Page 2: FOLLOW | DETOUR

PCMS; I-95 SB, 5.0 mi. prior to Exit 24
Page 1: ACCIDENT | ROAD | CLOSED

Page 2: DETOUR | AHEAD

### **I-95 NORTHBOUND**

### TRAFFIC CONTROL POSTS

Post 1N – Close ramp indicated on map and facilitate leftturn traffic from the I-95 NB off-ramp onto Rte 631 (Henry Rd) NB

Post 2N – Facilitate left-turn traffic from Rte 645 (Owen Rd) SB onto the I-95 NB access ramp

#### DETOUR ROUTING INSTRUCTIONS

- Take Exit 20 to Rte 631 (Henry Rd) NB
- Continue along Rte 631 (Henry Rd) for 0.4 mi.
- Turn RIGHT onto US 301 (Blue Star Hwy) NB
- Continue along US 301 (Blue Star Hwy) for 4.0 mi.
- Turn RIGHT onto Rte 645 (Owen Rd) SB
- Continue along Rte 645 (Owen Rd) for 0.3 mi.
- Turn LEFT onto the I-95 NB access ramp

### CHANGEABLE MESSAGE SIGNS\*\*\*\*

PCMS; I-95 NB, 1.0 mi. prior to Exit 20 Page 1: ROAD | CLOSED | AHEAD Page 2: FOLLOW | DETOUR PCMS; I-95 NB, 2.0 mi. prior to Exit 17

Page 1: ACCIDENT | ROAD | CLOSED

Page 2: USE | ALT | ROUTE

### **COORDINATING AGENCIES**

VDOT TOC – Richmond	Sussex County Communications- Dispatch	
VDOT TOC – Hampton Roads		
Virginia State Police – Division 5		

Intersection	Operated By	Control Type*	Operation Type**
US 301 (Blue Star Hwy) @ Rte 139 (Jarratt Ave)	VDOT		

<sup>\*</sup> Control Type: Remote or On-Site

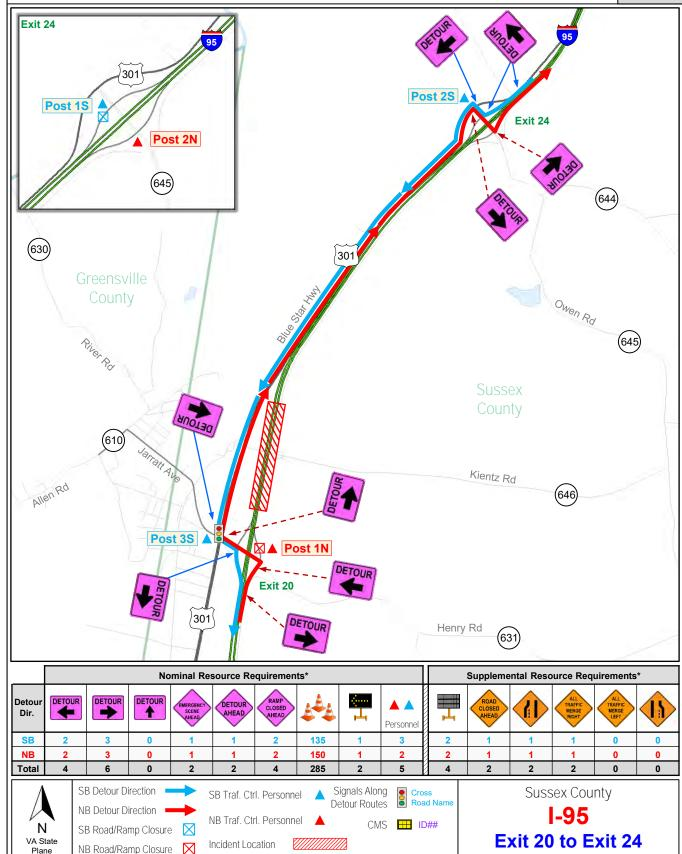






<sup>\*\*</sup> C = Coordinated; U = Uncoordinated; TBC = Time-Base Coordinated

Sheet 2 of 2









### **I-95 SOUTHBOUND**

### TRAFFIC CONTROL POSTS

Post 1S - Close ramp indicated on map

Post 2S – Facilitate left-turn traffic from Rte 40 (Sussex Dr) WB onto US 301 (Blue Star Hwy) SB

Post 3S – Facilitate left-turn traffic from US 301 (Blue Star Hwy) Sb onto Rte 645 (Owen Rd) EB

Post 4S – Facilitate left-turn traffic from Rte 645 (Owen Rd)
WB onto the I-95 SB access ramp

### **DETOUR ROUTING INSTRUCTIONS**

- Take Exit 31 to Rte 40 (Sussex Dr) WB
- Continue along Rte 40 (Sussex Dr) for 0.1 mi.
- Turn LEFT onto US 301 (Blue Star Hwy) SB
- Continue along US 301 (Blue Star Hwy) for 6.7 mi.
- Turn LEFT onto Rte 645 (Owen Rd) SB
- Continue along Rte 645 (Owen Rd) for 0.1 mi.
- Turn RIGHT onto the I-95 SB access ramp

### CHANGEABLE MESSAGE SIGNS\*\*\*\*

PCMS; I-95 SB, 1.0 mi. prior to Exit 31
Page 1: ROAD | CLOSED | AHEAD
Page 2: FOLLOW | DETOUR
PCMS; I-95 SB, 2.0 mi. prior to Exit 3

Page 1: ACCIDENT | ROAD | CLOSED

Page 2: USE | ALT | ROUTE

PCMS-SB; I-95 SB off-ramp at Exit 31, prior to Rte 40

Page 1: TRUCKS | DETOUR | LEFT Page 2: CARS | DETOUR | RIGHT

### **I-95 NORTHBOUND**

Post 1N – Close ramp indicated on map

TRAFFIC CONTROL POSTS

Post 2N – Facilitate left-turn traffic from Rte 645 (Owen Rd) EB onto Rte F315 (Andrews Rd) NB

Post 3N – Facilitate left-turn traffic from Rte 640 (Dillard Rd) NB onto Rte 40 (Sussex Dr) WB

Post 4N – Facilitate left-turn traffic from Rte 40 (Sussex Dr) EB onto the I-95 NB access ramp

### **DETOUR ROUTING INSTRUCTIONS**

- Take Exit 24 to Rte 645 (Owen Rd) NB
- Continue along Rte 645 (Owen Rd) for 0.3 mi.
- Turn RIGHT onto US 301 (Blue Star Hwy) NB
- Continue along US 301 (Blue Star Hwy) for 6.7 mi.
- Turn RIGHT onto Rte 40 (Sussex Dr) EB
- Continue along Rte 40 (Sussex Dr) for 0.2 mi.
- Turn LEFT onto the I-95 NB access ramp

### CHANGEABLE MESSAGE SIGNS\*\*\*\*

PCMS; I-95 NB, 1.0 mi. prior to Exit 24
Page 1: ROAD | CLOSED | AHEAD
Page 2: FOLLOW | DETOUR
PCMS; I-95 NB, 1.0 mi. prior to Exit 20

Page 1: ACCIDENT | ROAD | CLOSED
Page 2: USE | ALT | ROUTE

#### COORDINATING AGENCIES

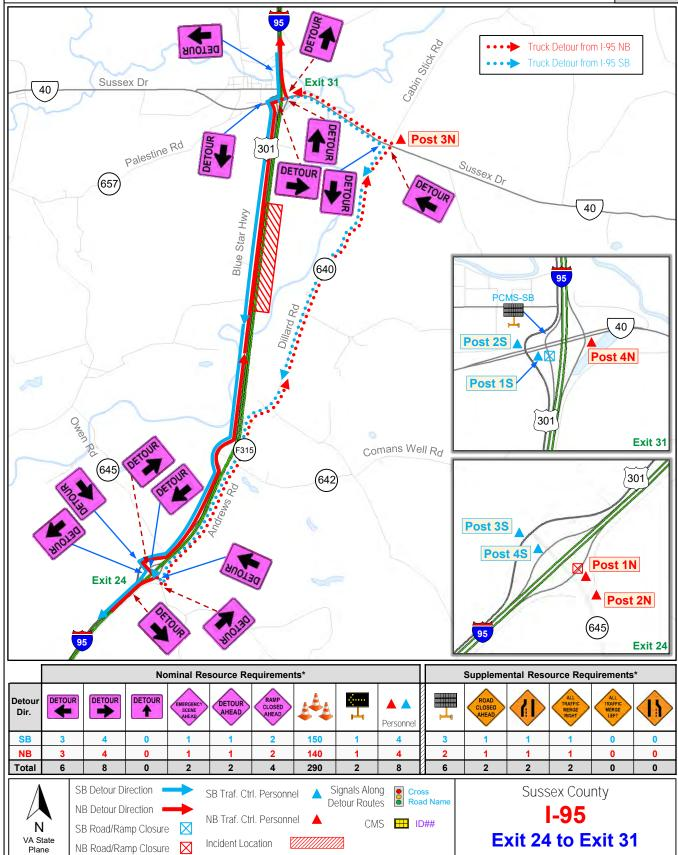
VDOT TOC – Richmond	Sussex County Communications- Dispatch	
VDOT TOC – Hampton Roads		
Virginia State Police – Division 5		







Sheet 2 of 2









### **I-95 SOUTHBOUND**

### TRAFFIC CONTROL POSTS

Post 1S – Close ramp indicated on map

Post 2S – Facilitate left-turn traffic from Rte 602 (St John Church Rd) WB onto US 301 (Blue Star Hwy) SB

Post 3S – Facilitate left-turn traffic from US 301 (Blue Star Hwy) SB onto Rte 40 (Sussex Dr) EB

### **DETOUR ROUTING INSTRUCTIONS**

- Take Exit 33 to Rte 602 (St John Church Rd) WB
- Continue along Rte 602 (St John Church Rd) for 0.1 mi.
- Turn LEFT onto US 301 (Blue Star Hwy) SB
- Continue along US 301 (Blue Star Hwy) for 2.5 mi.
- Turn LEFT onto Rte 40 (Sussex Dr) EB
- Continue along Rte 40 (Sussex Dr) for 0.1 mi.
- Turn RIGHT onto the I-95 SB access ramp

### CHANGEABLE MESSAGE SIGNS\*\*\*\*

PCMS; I-95 SB, 1.0 mi. prior to Exit 33 Page 1: ROAD | CLOSED | AHEAD Page 2: FOLLOW | DETOUR PCMS; I-95 SB, 1.0 mi. prior to Exit 37

Page 1: ACCIDENT | ROAD | CLOSED

Page 2: USE | ALT | ROUTE

### **I-95 NORTHBOUND**

### TRAFFIC CONTROL POSTS

Post 1N – Close ramp indicated on map and facilitate leftturn traffic from the I-95 NB off-ramp onto Rte 40 (Sussex Dr) WB

Post 2N – Facilitate left-turn traffic from Rte 602 (St John Church Rd) EB onto the I-95 NB access ramp

### **DETOUR ROUTING INSTRUCTIONS**

- Take Exit 31 to Rte 40 (Sussex Dr) WB
- Continue along Rte 40 (Sussex Dr) for 0.2 mi.
- Turn RIGHT onto US 301 (Blue Star Hwy) NB
- Continue along US 301 (Blue Star Hwy) for 2.5 mi.
- Turn RIGHT onto Rte 602 (St John Church Rd) EB
- Continue along Rte 602 (St John Church Rd) for 0.2 mi.
- Turn LEFT onto the I-95 NB access ramp

### CHANGEABLE MESSAGE SIGNS\*\*\*\*

PCMS; I-95 NB, 1.0 mi. prior to Exit 31 Page 1: ROAD | CLOSED | AHEAD Page 2: FOLLOW | DETOUR PCMS; I-95 NB, 5.0 mi. prior to Exit 31

PGMS; 1-95 NB, 5.0 ml. prior to Exit 31

Page 1: ACCIDENT | ROAD | CLOSED

Page 2: DETOUR | AHEAD

### COORDINATING AGENCIES

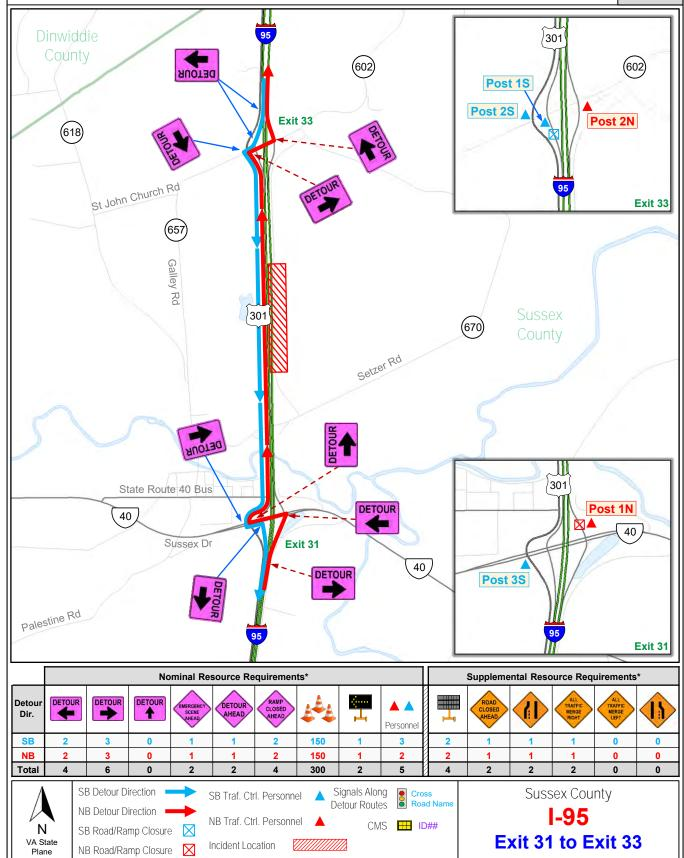
VDOT TOC – Richmond	Sussex County Communications-	
	Dispatch	
VDOT TOC – Hampton Roads		
Virginia State Police – Division 5		







Sheet 2 of 2









### **I-95 SOUTHBOUND**

### TRAFFIC CONTROL POSTS

Post 1S – Facilitate left-turn traffic from the I-95 SB off-ramp onto US 301 (S Crater Rd) SB

Post 2S - Close ramp indicated on map

Post 3S and 4S – Facilitate left-turn traffic from US 301 (S Crater Rd) SB onto Rte 602 (St John Church Rd) FR

#### **DETOUR ROUTING INSTRUCTIONS**

- Take Exit 37 to US 301 (S Crater Rd) SB
- Continue along US 301 (S Crater Rd) for 4.0 mi.
- Turn LEFT onto Rte 602 (St John Church Rd) EB
- Continue along Rte 602 (St John Church Rd) for 350 ft.
- Take RIGHT exit for the I-95 SB access ramp

### CHANGEABLE MESSAGE SIGNS\*\*\*\*

PCMS; I-95 SB, 1.0 mi. prior to Exit 37 Page 1: ROAD | CLOSED | AHEAD Page 2: FOLLOW | DETOUR

PCMS; I-95 SB, 1.0 mi. prior to Exit 41
Page 1: ACCIDENT | CLOSED | AHEAD

Page 2: USE | ALT | ROUTE

### **I-95 NORTHBOUND**

### TRAFFIC CONTROL POSTS

- Post 1N Close ramp indicated on map and facilitate leftturn traffic from the I-95 NB off-ramp onto Rte 602 (Cabin Point Rd) WB
- Post 2N Facilitate left-turn traffic from the I-95 NB off-ramp onto Rte 602 (Cabin Point Rd) WB
- Post 3N Facilitate left-turn traffic from Rte 623 (Rowanty Rd) EB onto the I-95 NB access ramp

### **DETOUR ROUTING INSTRUCTIONS**

- Take Exit 33 to Rte 602 (Cabin Point Rd) WB
- Continue along Rte 602 (Cabin Point Rd) for 0.2 mi.
- Turn RIGHT onto US 301 (S Crater Rd) NB
- Continue along US 301 (S Crater Rd) for 3.9 mi.
- Turn RIGHT onto Rte 623 (Rowanty Rd) EB
- Continue along Rte 623 (Rowanty Rd) for 0.2 mi.
- Turn LEFT onto the I-95 NB access ramp

### CHANGEABLE MESSAGE SIGNS\*\*\*\*

PCMS; I-95 NB, 1.0 mi. prior to Exit 33
Page 1: ROAD | CLOSED | AHEAD
Page 2: FOLLOW | DETOUR
PCMS; I-95 NB, 3.0 mi. prior to Exit 31

Page 1: ACCIDENT | CLOSED | AHEAD

Page 2: USE | ALT | ROUTE

### **COORDINATING AGENCIES**


1			
	VDOT TOC – Richmond	Prince George County ECC	
	VDOT TOC – Hampton Roads	Virginia State Police – Division 1	
l	Sussex Co. Communications-Dispatch	Virginia State Police – Division 5	







Sheet 2 of 2









### **I-64 EASTBOUND**

### TRAFFIC CONTROL POSTS

Post 1E – Close ramp indicated on map Post 2E – Close ramp indicated on map

### **DETOUR ROUTING INSTRUCTIONS\*\*\***

- Take Exit 281B to US 13 (N Military Hwy) SB
- Continue along US 13 (N Military Hwy) for 2.6 mi.
- Take RIGHT exit onto I-264 WB access ramp
- Continue along I-264 for 0.4 mi.
- Take RIGHT exit for the I-64 EB access ramp

### DETOUR ROUTING INSTRUCTIONS (To I-264 EB)\*\*\*

- Take Exit 281B to US 13 (N Military Hwy) SB
- Continue along US 13 (N Military Hwy) for 2.6 mi.
- Take RIGHT exit onto I-264 EB access ramp

### **DETOUR ROUTING INSTRUCTIONS (To I-264 WB)\*\*\***

- Take Exit 281B to US 13 (N Military Hwy) SB
- Continue along US 13 (N Military Hwy) for 2.4 mi.
- Take RIGHT exit onto I-264 WB access ramp

#### \*\*\*DETOURS OCCUR SIMULTANEOUSLY

### CHANGEABLE MESSAGE SIGNS\*\*\*\*

PCMS I-64 EB, 1.5 mi. prior to Exit 281 Page 1: ROAD | CLOSED | AHEAD

Page 2: FOLLOW | DETOUR

CMS 64-I16

Page 1: ACCIDENT | ROAD CLOSED | AHEAD

Page 2: DETOUR | USE | EXIT 281B

CMS 64-I17, 64-I18, 64-I19

Page 1: ACCIDENT | ROAD CLOSED | AT EXIT 281

Page 2: DETOUR | AHEAD

CMS 64-I20, 64-I22, 64-I23, 64-I21, HRT-5057

Page 1: ACCIDENT | ROAD CLOSED | AT EXIT 281

Page 2: USE | ALTERNATE | ROUTE

CMS NH-S1, NH-N1

Page 1: ACCIDENT | RAMP TO I-64 E | CLOSED AHEAD

Page 2: USE | ALTERNATE | ROUTE

CMS NORV-W1, 564-E1, 564-E2, 564-E3, 564-E4, USN-1,

USN-2, USN-3

Page 1: ACCIDENT | I-64 E CLOSED | AT EXIT 281

Page 2: USE | ALTERNATE | ROUTE

### **I-64 WESTBOUND**

### TRAFFIC CONTROL POSTS

Post 1W - Close ramp indicated on map

Post 2W - Close ramp indicated on map

Post 3W - Close ramp indicated on map

### **DETOUR ROUTING INSTRUCTIONS\*\*\***

- Take Exit 286A to Rte 407 (Indian River Rd) WB
- Continue along Rte 407 (Indian River Rd) for 1.2 mi.
- Turn RIGHT onto US 13 (N Military Hwy) NB
- Continue along US 13 (N Military Hwy) for 4.6 mi.
- Take RIGHT exit for the I-64 WB access ramp

### DETOUR ROUTING INSTRUCTIONS (From I-264 EB)\*\*\*

- Take RIGHT exit onto C/D lane towards Exit 13-14-15
- Continue along C/D lane for 0.3 mi.
- Take Exit 13 B onto US 13 (N Military Hwy) NB
- Continue along US 13 (N Military Hwy) for 2.7 mi.
- Take RIGHT exit for the I-64 WB access ramp

### **DETOUR ROUTING INSTRUCTIONS (From I-264 WB)\*\*\***

- Take RIGHT exit onto C/D lane towards Exit 15-14-13
- Continue along C/D lane for 2.0 mi.
- Take Exit 13 B onto US 13 (N Military Hwy) NB
- Continue along US 13 (N Military Hwy) for 2.9 mi.
- Take RIGHT exit for the I-64 WB access ramp

### \*\*\*DETOURS OCCUR SIMULTANEOUSLY

### CHANGEABLE MESSAGE SIGNS\*\*\*\*

CMS 64-O11

Page 1: ACCIDENT | ROAD CLOSED | AHEAD

Page 2: ALL TRAFFIC | MUST EXIT

CMS 64-O10, 64-O9, 64-07

Page 1: ACCIDENT | ROAD CLOSED | AT EXIT 286

Page 2: FOLLOW | DETOUR

CMS 64-O6, 64-O5, 64-O4, 64-O4A, 64-O4B, 64-O4C, 64-

O4E, IR-E1, IR-W1, GBP-S1, GBP-N2

Page 1: ACCIDENT | ROAD CLOSED | AT EXIT 286

Page 2: USE | ALTERNATE | ROUTE

CMS 264-W9, 264-E7

Page 1: ACCIDENT | I-64 W CLOSED | AT EXIT 14

Page 2: DETOUR | AHEAD

CMS 264-W10, 264-W12, 264-W13, 264-E5, 264-E6


Page 1: ACCIDENT | I-64 W CLOSED | AT EXIT 14

Page 2: USE | ALTERNATE | ROUTE









### **COORDINATING AGENCIES**

VDOT TOC – Hampton Roads	Virginia State Police – Division 5	City of Norfolk Emergency Communications
City of Virginia Beach Emergency		
Communications		

Intersection	Operated By	Control Type*	Operation Type**
US 13 (N Military Hwy) @ Haggard Rd	City of Norfolk	Remote	С
US 13 (N Military Hwy) @ Poplar Hall Rd	City of Norfolk	Remote	С
US 13 (N Military Hwy) @ Military Cir	City of Norfolk	Remote	С
US 13 (N Military Hwy) @ Janaf Ctr	City of Norfolk	Remote	С
US 13 (N Military Hwy) @ Raby Rd	City of Norfolk	Remote	С
US 13 (N Military Hwy) @ Lowery Rd	City of Norfolk	Remote	С
US 13 (N Military Hwy) @ Shopping Center Entrance	City of Norfolk	Remote	С
US 13 (N Military Hwy) @ Lake Herbert Dr	City of Norfolk	Remote	С
US 13 (N Military Hwy) @ Elizabeth Ave	City of Norfolk	Remote	С
US 13 (S Military Hwy) @ Corporate Blvd	City of VA Beach	Remote	С
US 13 (S Military Hwy) @ Solace Apt Entrance	City of VA Beach	Remote	С
US 13 (S Military Hwy) @ Brockman Ave	City of VA Beach	Remote	С
US 13 (S Military Hwy) @ Drift Tide Rd	City of VA Beach	Remote	С
US 13 (S Military Hwy) @ Rte 407 (Indian River Rd)	City of VA Beach	Remote	С
Rte 407 (Indian River Rd) @ Sunny Side Dr	City of VA Beach	Remote	С
Rte 407 (Indian River Rd) @ Providence Rd	City of VA Beach	Remote	С
Rte 407 (Indian River Rd) @ Level Green Blvd	City of VA Beach	Remote	С
Rte 407 (Indian River Rd) @ Reon Dr	City of VA Beach	Remote	С

<sup>\*</sup> Control Type: Remote or On-Site









<sup>\*\*</sup> C = Coordinated; U = Uncoordinated; TBC = Time-Base Coordinated



**Exit 282 to Exit 284** 





Incident Location

EB Rd/Ramp Closure

WB Rd/Ramp Closure

VA State

Plane

Sheet 1 of 3

### **I-64 EASTBOUND**

### TRAFFIC CONTROL POSTS

Post 1E-3E – Close ramp indicated on map Post 4E – Facilitate left-turn traffic from US 13 (N Military Hwy) SB onto Rte 407 (Indian River Rd) EB

### **DETOUR ROUTING INSTRUCTIONS\*\*\***

- Take Exit 281B to US 13 (N Military Hwy) SB
- Continue along US 13 (N Military Hwy) for 4.6mi.
- Turn LEFT onto Rte 407 (Indian River Rd) EB
- Continue along Rte 407 (Indian River Rd) for 1.2 mi
- Take RIGHT exit for the I-64 EB access ramp

### DETOUR ROUTING INSTRUCTIONS (From I-264 EB)\*\*\*

- Take RIGHT exit onto C/D lane towards Exit 13-14-15
- Continue along C/D lane for 0.2 mi.
- Take Exit 13 A onto US 13 (N Military Hwy) SB
- Continue along US 13 (N Military Hwy) for 1.8 mi.
- Turn LEFT onto Rte 407 (Indian River Rd) EB
- Continue along Rte 407 (Indian River Rd) for 1.2 mi
- Take RIGHT exit for the I-64 EB access ramp

### DETOUR ROUTING INSTRUCTIONS (From I-264 WB)\*\*\*

- Take RIGHT exit onto C/D lane towards Exit 15-14-13
- Continue along C/D lane for 2.2 mi.
- Take Exit 13 A ono US 13 (N Military Hwy) SB
- Continue along US 13 (N Military Hwy) for 1.8 mi.
- Turn LEFT onto Rte 407 (Indian River Rd) EB
- Continue along Rte 407 (Indian River Rd) for 1.2 mi
- Take RIGHT exit for the I-64 EB access ramp

### \*\*\*DETOURS OCCUR SIMULTANEOUSLY

### **CHANGEABLE MESSAGE SIGNS\*\*\*\***

PCMS I-64 EB, 1.5 mi. prior to Exit 281

Page 1: ROAD | CLOSED | AHEAD Page 2: FOLLOW | DETOUR

CMS 64-I16

Page 1: ACCIDENT | ROAD CLOSED | AHEAD

Page 2: DETOUR | USE | EXIT 281B

CMS 264-W9, 264-E7

Page 1: ACCIDENT | I-64 E CLOSED | AT EXIT 14

Page 2: DETOUR | AHEAD

CMS 64-I17, 64-I18, 64-I19, 64-I20 64-I22, 64-I23, 64-I21,

HRT-5057

Page 1: ACCIDENT | ROAD CLOSED | AT EXIT 281

Page 2: USE | ALTERNATE | ROUTE

### **I-64 WESTBOUND**

### TRAFFIC CONTROL POSTS

Post 1W – Close ramp indicated on map Post 2W – Close ramp indicated on map

### **DETOUR ROUTING INSTRUCTIONS\*\*\***

- Take Exit 286A onto Rte 407 (Indian River Rd) WB
- Continue along Rte 407 (Indian River Rd) for 1.3 mi.
- Turn RIGHT onto US 13 (N Military Hwy) NB
- Continue along US 13 (N Military Hwy) for 1.7 mi.
- Take RIGHT exit onto the I-264 EB access ramp
- Continue along I-264 for 0.6 mi.
- Take Exit 14B onto the I-64 WB access ramp

### DETOUR ROUTING INSTRUCTIONS (To I-264 EB)\*\*\*

- Take Exit 286A onto Rte 407 (Indian River Rd) WB
- Continue along Rte 407 (Indian River Rd) for 1.3 mi.
- Turn RIGHT onto US 13 (N Military Hwy) NB
- Continue along US 13 (N Military Hwy) for 1.7 mi.
- Take RIGHT exit onto I-264 EB access ramp

### DETOUR ROUTING INSTRUCTIONS (To I-264 WB)\*\*\*

- Take Exit 286A onto Rte 407 (Indian River Rd) WB
- Continue along Rte 407 (Indian River Rd) for 1.3 mi.
- Turn RIGHT onto US 13 (N Military Hwy) NB
- Continue along US 13 (N Military Hwy) for 1.9 mi.
- Take RIGHT exit onto the I-264 WB access ramp

#### \*\*\*DETOURS OCCUR SIMULTANEOUSLY

### CHANGEABLE MESSAGE SIGNS\*\*\*\*

CMS 64-O12, 64-O13, 64-O14, 64-O15, 64-O16

Page 1: ROAD | CLOSED | AHEAD

Page 2: FOLLOW | DETOUR

CMS 64-O10, 64-O11

Page 1: ACCIDENT | ROAD CLOSED | AHEAD

Page 2: DETOUR | AHEAD

CMS 64-O9, 64-07, 64-O6, 64-O5, 64-O4, 64-O4A, 64-O4B,

64-O4C, 64-O4E, IR-E1, IR-W1, GBP-S1, GBP-N2

Page 1: ACCIDENT | ROAD CLOSED | AT EXIT 286

Page 2: USE | ALTERNATE | ROUTE









Sheet 2 of 3

### **I-64 EASTBOUND CHANGEABLE MESSAGE SIGNS\*\*\*\*** CHANGEABLE MESSAGE SIGNS\*\*\*\*

CMS NORV-W1, CMS NH-S1, NH-N1, 564-E1, 564-E2,

564-E3, 564-E4, USN-1, USN-2, USN-3

Page 1: ACCIDENT | I-64 E CLOSED | AT EXIT 284

Page 2: USE | ALTERNATE | ROUTE

CMS 264-W10, 264-W12, 264-W13, 264-E5, 264-E6 Page 1: ACCIDENT | I-64 E CLOSED | AT EXIT 14

Page 2: USE | ALTERNATE | ROUTE

### I-64 WESTBOUND

### **COORDINATING AGENCIES**

VDOT TOC – Hampton Roads	City of Virginia Beach Emergency Communications	City of Norfolk Emergency Communications
Virginia State Police – Division 5		

Intersection	Operated By	Control Type*	Operation Type**
US 13 (N Military Hwy) @ Haggard Rd	City of Norfolk	Remote	С
US 13 (N Military Hwy) @ Poplar Hall Rd	City of Norfolk	Remote	С
US 13 (N Military Hwy) @ Military Cir	City of Norfolk	Remote	С
US 13 (N Military Hwy) @ Janaf Ctr	City of Norfolk	Remote	С
US 13 (N Military Hwy) @ Raby Rd	City of Norfolk	Remote	С
US 13 (N Military Hwy) @ Lowery Rd	City of Norfolk	Remote	С
US 13 (N Military Hwy) @ Shopping Center Entrance	City of Norfolk	Remote	С
US 13 (N Military Hwy) @ Lake Herbert Dr	City of Norfolk	Remote	С
US 13 (N Military Hwy) @ Elizabeth Ave	City of Norfolk	Remote	С
US 13 (S Military Hwy) @ Corporate Blvd	City of VA Beach	Remote	С
US 13 (S Military Hwy) @ Solace Apt Entrance	City of VA Beach	Remote	С
US 13 (S Military Hwy) @ Brockman Ave	City of VA Beach	Remote	С
US 13 (S Military Hwy) @ Drift Tide Rd	City of VA Beach	Remote	С
US 13 (S Military Hwy) @ Rte 407 (Indian River Rd)	City of VA Beach	Remote	С
Rte 407 (Indian River Rd) @ Sunny Side Dr	City of VA Beach	Remote	С
Rte 407 (Indian River Rd) @ Providence Rd	City of VA Beach	Remote	С
Rte 407 (Indian River Rd) @ Level Green Blvd	City of VA Beach	Remote	С
Rte 407 (Indian River Rd) @ Reon Dr	City of VA Beach	Remote	С

<sup>\*</sup> Control Type: Remote or On-Site

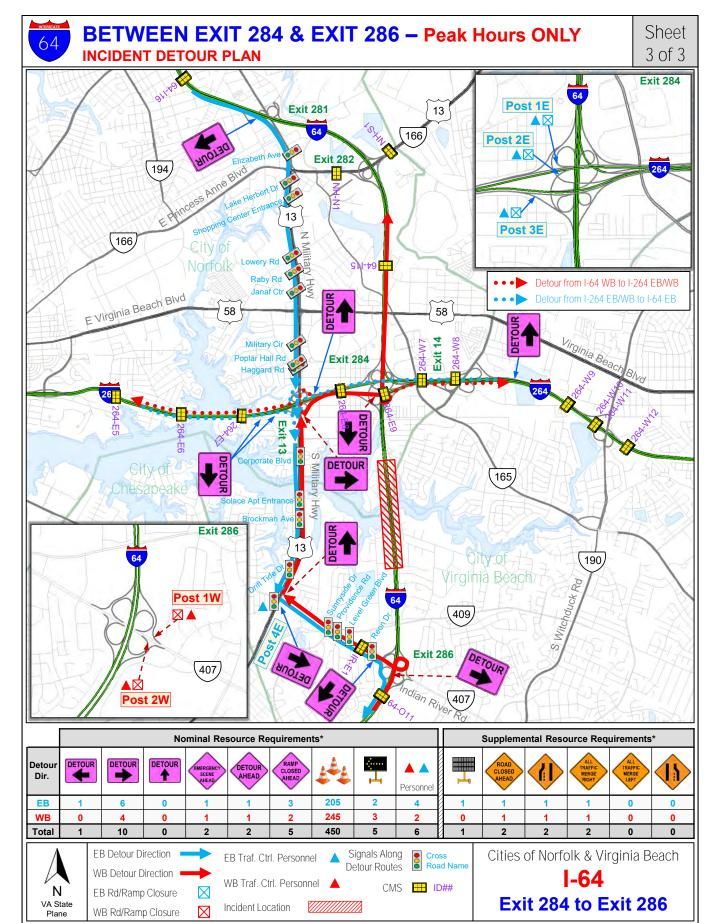








<sup>\*\*</sup> C = Coordinated; U = Uncoordinated; TBC = Time-Base Coordinated









### **I-64 EASTBOUND**

### TRAFFIC CONTROL POSTS

Post 1E-3E – Close ramp indicated on map Post 4E – Facilitate left-turn traffic from US 13 (N Military Hwy) SB onto Rte 407 (Indian River Rd) EB

### **DETOUR ROUTING INSTRUCTIONS\*\*\***

- Take Exit 284A onto I-264 WB
- Continue along I-264 for 0.6 mi.
- Take Exit 13 A to US 13 (N Military Hwy) SB
- Continue along US 13 (N Military Hwy) for 1.8 mi.
- Turn LEFT onto Rte 407 (Indian River Rd) EB
- Continue along Rte 407 (Indian River Rd) for 1.0 mi.
- Take RIGHT exit for the I-64 EB access ramp

### DETOUR ROUTING INSTRUCTIONS (From I-264 EB)\*\*\*

- Take RIGHT exit onto C/D lane towards Exit 13-14-15
- Continue along C/D lane for 0.2 mi.
- Take Exit 13 A to US 13 (N Military Hwy) SB
- Continue along US 13 (N Military Hwy) for 1.7 mi.
- Turn LEFT onto Rte 407 (Indian River Rd) EB
- Continue along Rte 407 (Indian River Rd) for 1.0 mi.
- Take RIGHT exit for the I-64 EB access ramp

### DETOUR ROUTING INSTRUCTIONS (From I-264 WB)\*\*\*

- Take RIGHT exit onto C/D lane towards Exit 15-14-13
- Continue along C/D lane for 2.2 mi.
- Take Exit 13 A to US 13 (N Military Hwy) SB
- Continue along US 13 (N Military Hwy) for 1.8 mi.
- Turn LEFT onto Rte 407 (Indian River Rd) EB
- Continue along Rte 407 (Indian River Rd) for 1.0 mi.
- Take RIGHT exit for the I-64 EB access ramp

### \*\*\*DETOURS OCCUR SIMULTANEOUSLY

### CHANGEABLE MESSAGE SIGNS\*\*\*\*

PCMS I-64 EB, 2.0 mi. prior to Exit 284; CMS 64-I15

Page 1: ROAD | CLOSED | AHEAD

Page 2: FOLLOW | DETOUR

CMS 64-I16

Page 1: ACCIDENT | ROAD CLOSED | AT EXIT 284

Page 2: DETOUR | AHEAD

CMS 64-I17, 64-I18, 64-I19, 64-I20, 64-I22, 64-I23, 64-I21,

HRT-5057

Page 1: ACCIDENT | ROAD CLOSED | AT EXIT 284

Page 2: USE | ALTERNATE | ROUTE

CMS NORV-W1, NH-S1, NH-N1, 564-E1, 564-E2, 564-E3,

564-E4, USN-1, USN-2, USN-3

Page 1: ACCIDENT | I-64 E CLOSED | AT EXIT 284

Page 2: USE | ALTERNATE | ROUTE

### \*\*\*\* Suggested messages may be modified by the TOC operator.

### **I-64 WESTBOUND**

### TRAFFIC CONTROL POSTS

Post 1W – Close ramp indicated on map Post 2W – Close ramp indicated on map

### **DETOUR ROUTING INSTRUCTIONS\*\*\***

- Take Exit 286A onto Rte 407 (Indian River Rd) WB
- Continue along Rte 407 (Indian River Rd) for 1.3 mi.
- Turn RIGHT onto US 13 (N Military Hwy) NB
- Continue along US 13 (N Military Hwy) for 1.7 mi.
- Take RIGHT exit onto I-264 EB access ramp
- Continue along I-264 for 0.6 mi.
- Take RIGHT exit for the I-64 WB access ramp

#### DETOUR ROUTING INSTRUCTIONS (To I-264 EB)\*\*\*

- Take Exit 286A onto Rte 407 (Indian River Rd) WB
- Continue along Rte 407 (Indian River Rd) for 1.3 mi.
- Turn RIGHT onto US 13 (N Military Hwy) NB
- Continue along US 13 (N Military Hwy) for 1.7 mi.
- Take RIGHT exit for the I-264 EB access ramp

### **DETOUR ROUTING INSTRUCTIONS (To I-264 WB)\*\*\***

- Take Exit 286A onto Rte 407 (Indian River Rd) WB
- Continue along Rte 407 (Indian River Rd) for 1.3 mi.
- Turn RIGHT onto US 13 (N Military Hwy) NB
- Continue along US 13 (N Military Hwy) for 1.7 mi.
- Take RIGHT exit for the I-264 WB access ramp

### \*\*\*DETOURS OCCUR SIMULTANEOUSLY

### CHANGEABLE MESSAGE SIGNS\*\*\*\*

CMS 64-O6, 64-O7, 64-O9

Page 1: ROAD | CLOSED | AHEAD

Page 2: FOLLOW | DETOUR

CMS 64-O10, 64-O11

Page 1: ROAD | CLOSED | AHEAD

Page 2: DETOUR | AHEAD

CMS 64-O4A, 64-O4B, 64-O4C, 64-O4E, 64-O5, IR-E1, GBP-S1, GBP-N2

Page 1: ACCIDENT | ROAD CLOSED | AT EXIT 284

Page 2: USE | ALTERNATE | ROUTE









### **I-64 EASTBOUND**

### CHANGEABLE MESSAGE SIGNS\*\*\*\*

PCMS I-64 EB, 2.0 mi. prior to Exit 284; CMS 64-I15

Page 1: ROAD | CLOSED | AHEAD Page 2: FOLLOW | DETOUR

CMS 64-I16

Page 1: ACCIDENT | ROAD CLOSED | AT EXIT 284

Page 2: DETOUR | AHEAD

CMS 64-I17, 64-I18, 64-I19, 64-I20, 64-I22, 64-I23, 64-I21,

HRT-5057

Page 1: ACCIDENT | ROAD CLOSED | AT EXIT 284

Page 2: USE | ALTERNATE | ROUTE

CMS NORV-W1, NH-S1, NH-N1, 564-E1, 564-E2, 564-E3,

564-E4, USN-1, USN-2, USN-3

Page 1: ACCIDENT | I-64 E CLOSED | AT EXIT 284

Page 2: USE | ALTERNATE | ROUTE

### **I-64 WESTBOUND**

### CHANGEABLE MESSAGE SIGNS\*\*\*\*

CMS 64-O6, 64-O7, 64-O9

Page 1: ROAD | CLOSED | AHEAD Page 2: FOLLOW | DETOUR

CMS 64-O10, 64-O11

Page 1: ROAD | CLOSED | AHEAD

Page 2: DETOUR | AHEAD

CMS 64-O4A, 64-O4B, 64-O4C, 64-O4E, 64-O5, IR-E1,

GBP-S1, GBP-N2

Page 1: ACCIDENT | ROAD CLOSED | AT EXIT 284

Page 2: USE | ALTERNATE | ROUTE

### **COORDINATING AGENCIES**

VDOT TOC – Hampton Roads	City of Virginia Beach Emergency Communications	
Virginia State Police – Division 5		
City of Norfolk Emergency		
Communications		

Intersection	Operated By	Control Type*	Operation Type**
US 13 (S Military Hwy) @ Corporate Blvd	City of VA Beach	Remote	С
US 13 (S Military Hwy) @ Solace Apt Entrance	City of VA Beach	Remote	С
US 13 (S Military Hwy) @ Brockman Ave	City of VA Beach	Remote	С
US 13 (S Military Hwy) @ Drift Tide Rd	City of VA Beach	Remote	С
US 13 (S Military Hwy) @ Rte 407 (Indian River Rd)	City of VA Beach	Remote	С
Rte 407 (Indian River Rd) @ Sunny Side Dr	City of VA Beach	Remote	С
Rte 407 (Indian River Rd) @ Providence Rd	City of VA Beach	Remote	С
Rte 407 (Indian River Rd) @ Level Green Blvd	City of VA Beach	Remote	С
Rte 407 (Indian River Rd) @ Reon Dr	City of VA Beach	Remote	С

<sup>\*</sup> Control Type: Remote or On-Site









<sup>\*\*</sup> C = Coordinated; U = Uncoordinated; TBC = Time-Base Coordinated

Signals Along

**Detour Routes** 

CMS

**Ⅲ** ID##



EB Traf. Ctrl. Personnel

WB Traf. Ctrl. Personnel

Incident Location

**EB** Detour Direction

WB Detour Direction

EB Rd/Ramp Closure

WB Rd/Ramp Closure

Ν

VA State

Plane



Cities of Norfolk & Virginia Beach

**I-64** 

**Exit 284 to Exit 286** 





### I-64 EASTBOUND

### TRAFFIC CONTROL POSTS

Post 1E – Close ramp indicated on map

Post 2E - Close ramp indicated on map

Post 3E – Facilitate left-turn traffic from Rte 407 (Indian River Rd) WB onto US 13 (N Military Hwy) SB

Post 4E – Facilitate left-turn traffic from US 13 (N Military Hwy) SB onto Greenbrier Pkwy SB

### **DETOUR ROUTING INSTRUCTIONS**

- Take Exit 286A onto Rte 407 (Indian River Rd) NB
- Continue along Rte 407 (Indian River Rd) for 1.0 mi.
- Turn LEFT onto US 13 (S Military Hwy) SB
- Continue along US 13 (S Military Hwy) for 2.3 mi.
- Turn LEFT onto Greenbrier Pkwy SB
- Continue along Greenbrier Pkwy for 0.5 mi.
- Take RIGHT exit for the I-64 EB access ramp

### **CHANGEABLE MESSAGE SIGNS\*\*\*\***

CMS 64-I11, 64-I12, 64-I13, 64-I14

Page 1: ROAD | CLOSED | AHEAD Page 2: FOLLOW | DETOUR

CMS 64-I15, 64-I16, 64-I17

Page 1: ACCIDENT | ROAD CLOSED | AT EXIT 286

Page 2: USE | ALTERNATE | ROUTE

CMS NH-S1, NH-N1, 264-W9, 264-W10, 264-W12, 264-

W13, 264-E5, 264-E6, 264-E7

Page 1: ACCIDENT | I-64 E CLOSED | AT EXIT 286

Page 2: USE | ALTERNATE | ROUTE

### **I-64 WESTBOUND**

TRAFFIC CONTROL POSTS

Post 1W - Close ramp indicated on map

Post 2W - Close ramp indicated on map

### **DETOUR ROUTING INSTRUCTIONS**

- Take Exit 289A onto Greenbrier Pkwy NB
- Continue along Greenbrier Pkwy for 0.7 mi.
- Turn RIGHT onto US 13 (S Military Hwy) NB
- Continue along US 13 (S Military Hwy) for 2.3 mi
- Turn RIGHT onto Rte 407 (Indian River Rd) SB
- Continue along Rte 407 (Indian River Rd) for 1.3 mi
- Take RIGHT exit for the I-64 WB access ramp

### CHANGEABLE MESSAGE SIGNS\*\*\*\*

CMS 64-O4, 64-O4A, 64-O4B

Page 1: ACCIDENT | ROAD CLOSED | AT EXIT 289

Page 2: FOLLOW | DETOUR

CMS 64-O1, 64-O2, 64-O3

Page 1: ACCIDENT | ROAD CLOSED | AT EXIT 289

Page 2: USE | ALTERNATE | ROUTE

CMS 464-S1, 464-S2, 464-S3, 464-S4, PD-E1, PD-W1,

MIL-S1, 168BY-N1, DOMIN-N1, BF-S1, BF-S2, BF-N1, BF-N2

Page 1: ACCIDENT | I-64 W CLOSED | AT EXIT 289

Page 2: USE | ALTERNATE | ROUTE

CMS GBP-S1, GBP-N2

Page 1: ACCIDENT | RAMP TO I-64 W | CLOSED

**AHEAD** 

Page 2: USE | ALTERNATE | ROUTE

### **COORDINATING AGENCIES**

VDOT TOC – Hampton Roads	City of Virginia Beach Emergency Communications	
Virginia State Police – Division 5		
City of Chesapeake Emergency		
Communications		









Intersection	Operated By	Control Type*	Operation Type**
US 13 (S Military Hwy) @ Sparrow Rd	City of Chesapeake	Remote	U
US 13 (S Military Hwy) @ Paramont Ave	City of Chesapeake	Remote	U
US 13 (S Military Hwy) @ Old Greenbrier Pkwy	City of Chesapeake	Remote	U
US 13 (S Military Hwy) @ Greenbrier Pkwy	City of Chesapeake	Remote	U
Greenbrier Pkwy @ Woodlake Dr	City of Chesapeake	Remote	U
US 13 (S Military Hwy) @ Auburn Dr	City of VA Beach	Remote	С
US 13 (S Military Hwy) @ Providence Rd	City of VA Beach	Remote	С
US 13 (S Military Hwy) @ Burlington Plaza	City of VA Beach	Remote	С
US 13 (S Military Hwy) @ Rte 407 (Indian River Rd)	City of VA Beach	Remote	С
Rte 407 (Indian River Rd) @ Sunny Side Dr	City of VA Beach	Remote	С
Rte 407 (Indian River Rd) @ Providence Rd	City of VA Beach	Remote	С
Rte 407 (Indian River Rd) @ Level Green Blvd	City of VA Beach	Remote	С
Rte 407 (Indian River Rd) @ Reon Dr	City of VA Beach	Remote	С

<sup>\*</sup> Control Type: Remote or On-Site



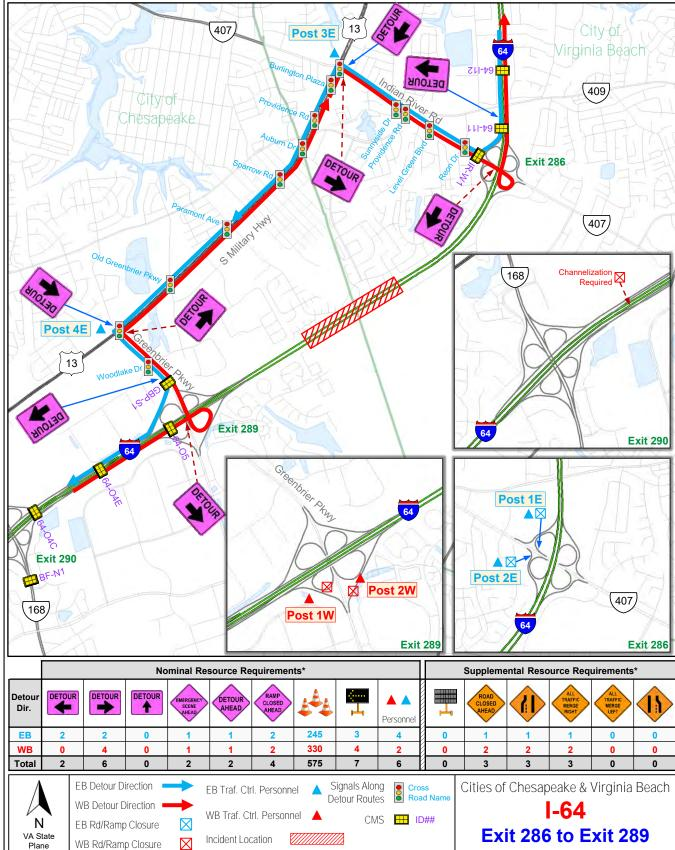






<sup>\*\*</sup> C = Coordinated; U = Uncoordinated; TBC = Time-Base Coordinated

Sheet 3 of 3









### **I-264 EASTBOUND**

### TRAFFIC CONTROL POSTS

Posts 1E, 2E – Close ramp indicated on map

Post 3E – Facilitate left-turn traffic from US 460/Rte 168 (Campostella Rd) EB onto Rte 407 (Indian River Rd) EB

Post 4E – Facilitate left-turn traffic from Rte 407 (Indian River Rd) EB onto US 13 (S Military Hwy) NB

Posts 5E, 6E - Close ramp indicated on map

### **I-264 WESTBOUND**

TRAFFIC CONTROL POSTS

Post 1W – Close ramp indicated on map

Post 3W – Facilitate left-turn traffic from Rte 405 (Ballentine Blvd) NB onto US 58 (E Virginia Beach Blvd) WB

Post 4W – Facilitate left-turn traffic from US 58 (E Virginia Beach Blvd) WB onto Rte 168 (Tidewater Dr) SB

### **DETOUR ROUTING INSTRUCTIONS**

- Take Exit 11 to US 460/Rte 168 (Campostella Rd) SB
- Continue along US 460/Rte 168 (Campostella Rd) for 1.0 mi.
- Turn LEFT onto Rte 407 (Indian River Rd) EB
- Continue along Rte 407 (Indian River Rd) for 2.8 mi.
- Turn LEFT onto US 13 (S Military Hwy) NB
- Continue along US 13 (S Military Hwy) for 1.7 mi.
- Take RIGHT exit for the I-264 EB access ramp

### **DETOUR ROUTING INSTRUCTIONS**

- Take Exit 12 to Rte 405 (Ballentine Blvd) NB
- Continue along Rte 405 (Ballentine Blvd) for 0.6 mi.
- Turn LEFT onto US 58 (E Virginia Beach Blvd) WB
- Continue along US 58 (E Virginia Beach Blvd) for 1.5 mi.
- Turn LEFT onto Rte 168 (Tidewater Dr) SB
- Continue along Rte 168 (Tidewater Dr) for 0.7 mi.
- Take RIGHT exit for the I-264 WB access ramp

### CHANGEABLE MESSAGE SIGNS\*\*\*\*

CMS; I-264 NB on Berkley Bridge

Page 1: ACCIDENT | I-264 CLOSED | AT EXIT 11

Page 2: FOLLOW | DETOUR

CMS 264-E3 at MM 9.5

Page 1: ROAD | CLOSED | AHEAD Page 2: ALL TRAFFIC | MUST EXIT

CMS; I-464-N3 prior to Exit 5

Page 1: ACCIDENT | I-264 CLOSED | AT EXIT 11

Page 2: USE | ALTERNATE | ROUTE

CMS 264-E2 at MM 5.6

Page 1: ACCIDENT | ROAD CLOSED | AT EXIT 11

Page 2: USE | ALTERNATE | ROUTE

### CHANGEABLE MESSAGE SIGNS\*\*\*\*

CMS 264-W5, prior to Exit 12

Page 1: ROAD | CLOSED | AHEAD Page 2: ALL TRAFFIC | MUST EXIT CMS 264-W6; I-264 WB prior to Exit 12

Page 1: ACCIDENT | ROAD CLOSED | AT EXIT 12

Page 2: FOLLOW | DETOUR

CMS 264-W7, 264-W8, 264-W9, 264-W11

Page 1: ACCIDENT | ROAD CLOSED | AT EXIT 12

Page 2: USE | ALTERNATE | ROUTE CMS 64-I15, 64-I16, 64-O16, 64-O15, 64-O14

Page 1: ACCIDENT | I-264 W CLOSED | AT EXIT 12

Page 2: USE | ALTERNATE | ROUTE

### **COORDINATING AGENCIES**

VDOT TOC - Hampton Roads	Virginia State Police – Division 5	
City of Norfolk Emergency	City of Virginia Beach Emergency	City of Chesapeake Emergency
Communications	Communications	Communications









Intersection	Operated By	Control Type*	Operation Type**
Rte 168 (Tidewater Dr) @ US 460 (E Brambleton Ave)	City of Norfolk	Remote	С
US 58 (E Virginia Beach Blvd) @ Rte 168 (Tidewater Dr)	City of Norfolk	Remote	С
US 58 (E Virginia Beach Blvd) @ Rte 166 (Park Ave)	City of Norfolk	Remote	С
US 58 (E Virginia Beach Blvd) @ Merrimac Ave	City of Norfolk	Remote	С
US 58 (E Virginia Beach Blvd @ Rte 405 (Ballentine Blvd)	City of Norfolk	Remote	С
Rte 405 (Ballentine Blvd) @ S Stonebridge Dr	City of Norfolk	Remote	С
Rte 405 (Ballentine Blvd) @ N Lakebridge Dr	City of Norfolk	Remote	С
Rte 405 (Ballentine Blvd) @ I-264 WB on/off-ramp	City of Norfolk	Remote	С
US 460/Rte 168 (Campostella Rd) @ Kimball Ter	City of Norfolk	Remote	С
US 460/Rte 168 (Campostella Rd) @ US 460 (Wilson Rd)	City of Norfolk	Remote	С
US 460/Rte 168 (Campostella Rd) @ Rte 407 (Indian River Rd)	City of Norfolk	Remote	С
US 460/Rte 168 (Campostella Rd) @ Fillmore St	City of Norfolk	Remote	С
Rte 407 (Indian River Rd) @ Ford Dr	City of Norfolk	Remote	С
Rte 407 (Indian River Rd) @ Tatemstown Rd	City of Chesapeake	Remote	U
Rte 407 (Indian River Rd) @ Hazel Ct	City of Chesapeake	Remote	U
Rte 407 (Indian River Rd) @ Sparrow Rd	City of Chesapeake	Remote	U
Rte 407 (Indian River Rd) @ MacDonald Rd	City of Chesapeake	Remote	U
Rte 407 (Indian River Rd) @ Leland Cir	City of VA Beach	Remote	С
Rte 407 (Indian River Rd) @ US 13 (S Military Hwy)	City of VA Beach	Remote	С
US 13 (S Military Hwy) @ Drift Tide Rd	City of VA Beach	Remote	С
US 13 (S Military Hwy) @ Brockman Ave	City of VA Beach	Remote	С
US 13 (S Military Hwy) @ Solace Apt Entrance	City of VA Beach	Remote	С
US 13 (S Military Hwy) @ Corporate Blvd	City of VA Beach	Remote	С

<sup>\*</sup> Control Type: Remote or On-Site



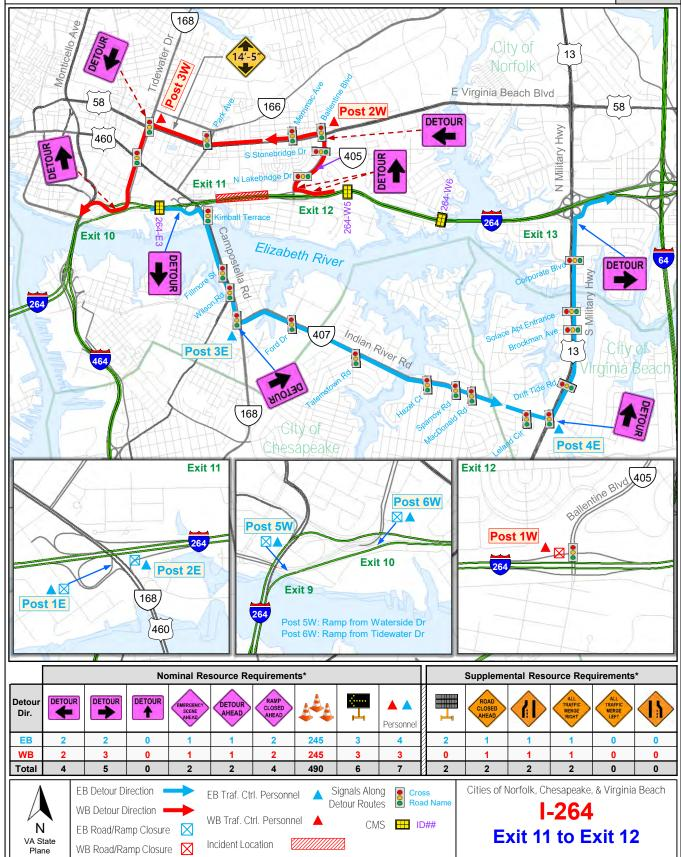






<sup>\*\*</sup> C = Coordinated; U = Uncoordinated; TBC = Time-Base Coordinated

Sheet 3 of 3









### **I-264 EASTBOUND**

### TRAFFIC CONTROL POSTS

Post 1E - Close ramp indicated on map

Post 2E - Close ramp indicated on map

Post 3E – Facilitate left-turn traffic from US 13 (S Military Hwy) SB onto Rte 407 (Indian River Rd) EB

### DETOUR ROUTING INSTRUCTIONS (To I-264 EB)\*\*\*

- Take Exit 13 towards US 13 (Military Hwy)
- Continue along I-264 C/D lanes for 0.3 mi.
- Take RIGHT exit for US 13 (N Military Hwy) NB
- Continue along US 13 (N Military Hwy) for 2.1 mi.
- Take RIGHT exit for US 13 (Northampton Blvd) EB
- Continue along US 13 (Northampton Blvd) for 0.4 mi.
- Take RIGHT exit for I-64 IL
- Continue along I-64 for 1.5 mi.
- Take RIGHT exit for the I-264 EB/WB access ramp
- Continue along the I-264 EB/WB access ramp for 0.2
- Take LEFT exit for the I-264 EB access ramp

### DETOUR ROUTING INSTRUCTIONS (To I-64 OL)\*\*\*

- Take Exit 13 towards US 13 (Military Hwy)
- Continue along I-264 C/D lanes for 0.3 mi.
- Take RIGHT exit for US 13 (N Military Hwy) NB
- Continue along US 13 (N Military Hwy) for 2.8 mi.
- Take RIGHT exit for the I-64 OL access ramp

### DETOUR ROUTING INSTRUCTIONS (To I-64 IL)\*\*\*

- Take Exit 13 towards US 13 (Military Hwy)
- Continue along I-264 C/D lanes for 0.2 mi.
- Take RIGHT exit for US 13 (S Military Hwy) SB
- Continue along US 13 (S Military Hwy) for 1.7 mi.
- Turn LEFT onto Rte 407 (Indian River Rd) EB
- Continue along Rte 407 (Indian River Rd) for 1.1 mi.
- Take RIGHT exit for the I-64 IL access ramp

### \*\*\*DETOURS OCCUR SIMULTANEOUSLY

### CHANGEABLE MESSAGE SIGNS\*\*\*\*

CMS 264-E7; I-264 EB prior to Exit 13

Page 1: TO I-264 E | AND I-64 W | USE EXIT 13B

Page 2: TO I-64 E | USE | EXIT 13A CMS 264-E6; I-264 EB prior to Exit 13

Page 1: ACCIDENT | ROAD CLOSED | AT EXIT 13

Page 2: FOLLOW | DETOUR

### **I-264 WESTBOUND**

### TRAFFIC CONTROL POSTS

Post 1W – Close ramp indicated on map

Post 2W - Close ramp indicated on map

Post 3W – Facilitate left-turn traffic from the I-64 OL off-ramp onto US 13 (Northampton Blvd) WB

Post 4W – Facilitate left-turn traffic from US 13 (Northampton Blvd) WB onto US 13 (N Military Hwy) SB

### DETOUR ROUTING INSTRUCTIONS (To I-264 WB)\*\*\*

- Take Exit 15 to I-64 OL towards Richmond
- Continue along I-264 C/D lanes for 1.3 mi.
- Take Exit 14 to I-64 OL
- Continue along I-64 for 1.6 mi.
- Take RIGHT exit for the US 13 (Northampton Blvd) EB/SB access ramp
- Continue along the US 13 (Northampton Blvd) EB/SB access ramp for 0.1 mi.
- Take LEFT exit for US 13 (Northampton Blvd) WB
- Continue along US 13 (Northampton Blvd) for 0.8 mi.
- Turn LEFT on to US 13 (N Military Hwy) SB
- Continue along US 13 (N Military Hwy) for 2.0 mi.
- Take RIGHT exit for the I-264 WB access ramp

### DETOUR ROUTING INSTRUCTIONS (From I-64 IL)\*\*\*

- Take Exit 281 to Rte 165 (N Military Hwy) SB
- Continue along Rte 165 (N Military Hwy) for 0.4 mi
- Rte 165 (N Military Hwy) becomes US 13 (N Military Hwy); continue along US 13 (N Military Hwy) SB for 2.0 mi.
- Take RIGHT exit for the I-264 WB access ramp

### DETOUR ROUTING INSTRUCTIONS (From I-64 OL)\*\*\*

- Take Exit 286 to Rte 407 (Indian River Rd) WB
- Continue along Rte 407 (Indian River Rd) for 1.3 mi.
- Turn RIGHT onto US 13 (S Military Hwy) NB
- Continue along US 13 (S Military Hwy) for 1.9 mi.
- Take RIGHT exit for the I-264 WB access ramp

### \*\*\*DETOURS OCCUR SIMULTANEOUSLY

### CHANGEABLE MESSAGE SIGNS\*\*\*\*

PCMS I-264 WB, 1.0 mi. prior to Exit 14B

Page 1: ROAD | CLOSED | AT EX14B

Page 2: FOLLOW | DETOUR

CMS 264-W9, 264-W10; I-264 WB prior to Exit 15

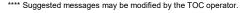
Page 1: ROAD | CLOSED | AHEAD











### I-264 EASTBOUND

### CHANGEABLE MESSAGE SIGNS\*\*\*\*

CMS 264-E5

Page 1: ACCIDENT | ROAD CLOSED | AT EXIT 13

Page 2: DETOUR | AHEAD

CMS 264-E3, 264-E4

Page 1: ACCIDENT | ROAD CLOSED | AT EXIT 13

Page 2: USE | ALTERNATE | ROUTE

CMS 64-I15, 64-O14 to 64-O16

Page 1: ACCIDENT | RAMP TO I-264 W | CLOSED

CMS 64-I16, 64-I17

Page 1: ACCIDENT | I-264 W CLOSED | AT EXIT 284

Page 2: DETOUR | USE | EXIT 281B

### **I-264 WESTBOUND**

CHANGEABLE MESSAGE SIGNS\*\*\*\*

CMS 264-W12, 264-W13, 264-W15, 264-W16, 264-W18

Page 1: ACCIDENT | ROAD CLOSED | AT EXIT 14

Page 2: USE | ALTERNATE | ROUTE

CMS 64-O14 to 64-O16

Page 1: ACCIDENT | RAMP TO I-264 W | CLOSED

CMS 64-O8, 64-O10

Page 1: ACCIDENT | I-264 E CLOSED | AT EXIT 284

Page 2: DETOUR | USE | EXIT 286A

CMS 64-O17, CMS 64-O18

Page 1: TO I-264 WEST | USE EXIT 282 | TO US 13

SOUTH

Page 2: FOLLOW | DETOUR

### **COORDINATING AGENCIES**

VDOT TOC - Hampton Roads	Virginia State Police – Division 5	
City of Norfolk Emergency Comms	City of VA Beach Emergency Comms	

Intersection	Operated By	Control Type*	Operation Type**
US 13 (N Military Hwy) @ Hoggard Rd	City of Norfolk	Remote	С
US 13 (N Military Hwy) @ Poplar Hall Dr	City of Norfolk	Remote	С
US 13 (N Military Hwy) @ Military Cir	City of Norfolk	Remote	С
US 13 (N Military Hwy) @ US 58 (E Virginia Beach Blvd)	City of Norfolk	Remote	С
US 13 (N Military Hwy) @ Janaf Ctr	City of Norfolk	Remote	С
US 13 (N Military Hwy) @ Raby Rd	City of Norfolk	Remote	С
US 13 (N Military Hwy) @ Lowery Rd	City of Norfolk	Remote	С
US 13 (N Military Hwy) @ Shopping Center Entrance	City of Norfolk	Remote	С
US 13 (N Military Hwy) @ Lake Herbert Dr	City of Norfolk	Remote	С
US 13 (N Military Hwy) @ Rte 166 (E Princess Anne Rd)	City of Norfolk	Remote	С
US 13 (N Military Hwy) @ Elizabeth Ave	City of Norfolk	Remote	С
US 13 (Northampton Blvd) @ Rte 165 (Kempsville Rd)	City of Norfolk	Remote	С
US 13 (Northampton Blvd) @ I-64 IL access ramp	City of Norfolk	Remote	С
US 13 (Northampton Blvd) @ I-64 OL off-ramp	City of Norfolk	Remote	С
US 13 (S Military Hwy) @ Corporate Blvd	City of Norfolk	Remote	С
US 13 (S Military Hwy) @ Solace Apt Entrance	City of VA Beach	Remote	С
US 13 (S Military Hwy) @ Brockman Ave	City of VA Beach	Remote	С
US 13 (S Military Hwy) @ Drift Tide Dr	City of VA Beach	Remote	С
US 13 (S Military Hwy) @ Rte 407 (Indian River Rd)	City of VA Beach	Remote	С
Rte 407 (Indian River Rd) @ Sunnyside Dr	City of VA Beach	Remote	С
Rte 407 (Indian River Rd) @ Rte 409 (Providence Rd)	City of VA Beach	Remote	С
Rte 407 (Indian River Rd) @ Level Green Blvd	City of VA Beach	Remote	С
Rte 407 (Indian River Rd) @ Reon Dr	City of VA Beach	Remote	С

<sup>\*</sup> Control Type: Remote or On-Site


<sup>\*\*</sup> C = Coordinated; U = Uncoordinated; TBC = Time-Base Coordinated

















#### TRAFFIC CONTROL POSTS

Post 1E – Close ramp indicated on map

Post 2E - Close ramp indicated on map

Post 3E – Close ramp indicated on map

Post 4E – Facilitate left-turn traffic from US 13 (N Military Hwy) SB onto US 58 (E Virginia Beach Blvd) EB

#### **I-264 WESTBOUND**

TRAFFIC CONTROL POSTS

Post 1W – Close ramp indicated on map

Post IVV – Close ramp indicated on map

Post 2W – Close ramp indicated on map

Post 3W – Facilitate left-turn traffic from Rte 403 (Newton Rd) NB onto US 58 (E Virginia Beach Blvd) WB

Post 4W – Facilitate left-turn traffic from US 58 (E Virginia Beach Blvd) WB onto US 13 (N Military Hwy) SB

Post 5W – Facilitate left-turn traffic from US 13 (S Military Hwy) SB onto Rte 407 (Indian River Rd) EB

#### DETOUR ROUTING INSTRUCTIONS (To I-264 EB)\*\*\*

- Take Exit 13 towards US 13 (Military Hwy)
- Continue along I-264 C/D lanes for 0.3 mi.
- Take RIGHT exit for US 13 (N Military Hwy) NB
- Continue along US 13 (N Military Hwy) for 0.7 mi.
- Take RIGHT exit for the US 13 (N Military Hwy) NB underpass
- Continue along the US 13 (N Military Hwy) NB underpass for 0.1 mi.
- Take RIGHT exit for US 58 (E Virginia Beach Blvd)
   FR
- Continue along US 58 (E Virginia Beach Blvd) for 1.7
   mi
- Turn RIGHT onto Rte 403 (Newton Rd) SB
- Continue along Rte 403 (Newton Rd) for 0.7 mi.
- Take RIGHT exit for the I-264 EB access ramp

#### DETOUR ROUTING INSTRUCTIONS (From I-64 OL)\*\*\*

- Take Exit 286 to Rte 407 (Indian River Rd) WB
- Continue along Rte 407 (Indian River Rd) for 1.3 mi.
- Turn RIGHT onto US 13 (S Military Hwy) NB
- Continue along US 13 (S Military Hwy) for 2.5 mi.
- Take RIGHT exit for the US 13 (N Military Hwy) NB underpass
- Continue along the US 13 (N Military Hwy) NB underpass for 0.1 mi.
- Take RIGHT exit for US 58 (E Virginia Beach Blvd)
   EB
- Continue along US 58 (E Virginia Beach Blvd) for 1.7 mi.
- Turn RIGHT onto Rte 403 (Newton Rd) SB
- Continue along Rte 403 (Newton Rd) for 0.7 mi.
- Take RIGHT exit for the I-264 EB access ramp

#### \*\*\*DETOURS OCCUR SIMULTANEOUSLY

#### DETOUR ROUTING INSTRUCTIONS (To I-264 WB)\*\*\*

- Take Exit 15 to I-64 OL towards Newton Rd
- Continue along I-264 C/D lanes for 0.3 mi.
- Take RIGHT exit for Rte 403 (Newton Rd) NB
- Continue along Rte 403 (Newton Rd) for 0.4 mi.
- Turn LEFT onto US 58 (E Virginia Beach Blvd) WB
- Continue along US 58 (E Virginia Beach Blvd) for 1.8 mi.
- Turn LEFT onto US 13 (N Military Hwy) SB
- Continue along US 13 (N Military Hwy) for 0.7 mi.
- Take RIGHT exit for the I-264 WB access ramp

#### DETOUR ROUTING INSTRUCTIONS (To I-64 IL)\*\*\*

- · Take Exit 15 to I-64 OL towards Newton Rd
- Continue along I-264 C/D lanes for 0.3 mi.
- Take RIGHT exit for Rte 403 (Newton Rd) NB
- Continue along Rte 403 (Newton Rd) for 0.4 mi.
- Turn LEFT onto US 58 (E Virginia Beach Blvd) WB
- Continue along US 58 (E Virginia Beach Blvd) for 1.8
  mi
- Turn LEFT onto US 13 ( N Military Hwy) SB
- Continue along US 13 (N Military Hwy) for 2.7 mi.
- Turn LEFT onto Rte 407 (Indian River Rd) EB
- Continue along Rte 407 (Indian River Rd) for 1.1 mi.
- Take RIGHT exit for the I-64 IL access ramp

\*\*\*DETOURS OCCUR SIMULTANEOUSLY









#### DETOUR ROUTING INSTRUCTIONS (From I-64 IL)\*\*\*

- Take Exit 281 to Rte 165 (N Military Hwy) SB
- Continue along Rte 165 (N Military Hwy) for 0.4 mi
- Rte 165 (N Military Hwy) becomes US 13 (N Military Hwy); continue along US 13 (N Military Hwy) SB for 1.1 mi.
- Take RIGHT exit for the US 13 (N Military Hwy) SB
- Continue along the US 13 (N Military Hwy) underpass
- Turn LEFT onto US 58 (E Virginia Beach Blvd) EB
- Continue along US 58 (E Virginia Beach Blvd) for 1.8
- Turn RIGHT onto Rte 403 (Newton Rd) SB
- Continue along Rte 403 (Newton Rd) for 0.7 mi.
- Take RIGHT exit for the I-264 EB access ramp

#### \*\*\*DETOURS OCCUR SIMULTANEOUSLY

#### CHANGEABLE MESSAGE SIGNS\*\*\*\*

CMS 264-E7; I-264 EB prior to Exit 13 Page 1: ROAD | CLOSED | AHEAD Page 2: ALL TRAFFIC | MUST EXIT

CMS 264-E5, 264-E6

Page 1: ACCIDENT | ROAD CLOSED | AT EXIT 13

Page 2: DETOUR | AHEAD

CMS 264-E3, 264-E4

Page 1: ACCIDENT | ROAD CLOSED | AT EXIT 13

Page 2: USE | ALTERNATE | ROUTE

CMS 64-O11

Page 1: TO I-264 EAST | USE EXIT 286A | TO US 13 N

CMS 64-O8, 64-O10

Page 1: ACCIDENT | I-264 E CLOSED | AT EXIT 284

Page 2: DETOUR | USE | EXIT 286A

CMS 64-O12, 64-O14, 64-O15, 64-O16, 64-I15

Page 1: ACCIDENT | RAMP TO I-264 E | CLOSED

CMS 64-I16, 64-I17

Page 1: ACCIDENT | I-264 E CLOSED | AT EXIT 284

Page 2: DETOUR | USE | EXIT 281B

#### **I-264 WESTBOUND**

#### DETOUR ROUTING INSTRUCTIONS (To I-64 OL)\*\*\*

- Take Exit 15 to I-64 OL towards Newton Rd
- Continue along I-264 C/D lanes for 0.3 mi.
- Take RIGHT exit for Rte 403 (Newton Rd) NB
- Continue along Rte 403 (Newton Rd) for 0.4 mi.
- Turn LEFT onto US 58 (E Virginia Beach Blvd) WB
- Continue along US 58 (E Virginia Beach Blvd) for 1.8 mi.
- Turn RIGHT onto US 13 (N Military Hwy) NB
- Continue along US 13 (N Military Hwy) for 1.3 mi.
- US 13 (N Military Hwy) becomes Rte 165 (N Military Hwy); continue along Rte 165 (N Military Hwy) NB for 0.6 mi.
- Take RIGHT exit for the I-64 OL access ramp

#### \*\*\*DETOURS OCCUR SIMULTANEOUSLY

#### CHANGEABLE MESSAGE SIGNS\*\*\*\*

CMS 264-W9, 264-W10; I-264 WB prior to Exit 15

Page 1: ROAD | CLOSED | AHEAD Page 2: FOLLOW | DETOUR

CMS 264-W12, 264-W13, 264-W15, 264-W16, 264-W18

Page 1: ACCIDENT | ROAD CLOSED | AT EXIT 15

Page 2: USE | ALTERNATE | ROUTE

CMS 64-O12, 64-O14, 64-O15, 64-O16, 64-I15, 64-I15 Page 1: ACCIDENT | RAMP TO I-264 E | CLOSED

VDOT TOC - Hampton Roads	Virginia State Police – Division 5	
City of Norfolk Emergency Comms	City of VA Beach Emergency Comms	









Intersection	Operated By	Control Type*	Operation Type**
US 13 (N Military Hwy) @ Hoggard Rd	City of Norfolk	Remote	С
US 13 (N Military Hwy) @ Poplar Hall Dr	City of Norfolk	Remote	С
US 13 (N Military Hwy) @ Military Cir	City of Norfolk	Remote	С
US 13 (N Military Hwy) @ US 58 (E Virginia Beach Blvd)	City of Norfolk	Remote	С
US 58 (E Virginia Beach Blvd) @ Shopping Center Entrance	City of Norfolk	Remote	С
US 58 (E Virginia Beach Blvd) @ Glenrock Rd	City of Norfolk	Remote	С
US 58 (E Virginia Beach Blvd) @ Burling Ave	City of Norfolk	Remote	С
US 58 (E Virginia Beach Blvd) @ Rte 165 (Kempsville Rd)	City of Norfolk	Remote	С
US 58 (E Virginia Beach Blvd) @ George St	City of Norfolk	Remote	С
US 58 (E Virginia Beach Blvd) @ Rte 403 (Newtown Rd)	City of Norfolk	Remote	С
Rte 403 (Newtown Rd) @ Cleveland St	City of Norfolk	Remote	С
US 13 (N Military Hwy) @ Janaf Ctr	City of Norfolk	Remote	С
US 13 (N Military Hwy) @ Raby Rd	City of Norfolk	Remote	С
US 13 (N Military Hwy) @ Lowery Rd	City of Norfolk	Remote	С
US 13 (N Military Hwy) @ Shopping Center Entrance	City of Norfolk	Remote	С
US 13 (N Military Hwy) @ Lake Herbert Dr	City of Norfolk	Remote	С
US 13 (N Military Hwy) @ Rte 166 (E Princess Anne Rd)	City of Norfolk	Remote	С
US 13 (N Military Hwy) @ Elizabeth Ave	City of Norfolk	Remote	С
US 13 (S Military Hwy) @ Corporate Blvd	City of Norfolk	Remote	С
US 13 (S Military Hwy) @ Solace Apt Entrance	City of VA Beach	Remote	С
US 13 (S Military Hwy) @ Brockman Ave	City of VA Beach	Remote	С
US 13 (S Military Hwy) @ Drift Tide Dr	City of VA Beach	Remote	С
US 13 (S Military Hwy) @ Rte 407 (Indian River Rd)	City of VA Beach	Remote	С
Rte 407 (Indian River Rd) @ Sunnyside Dr	City of VA Beach	Remote	С
Rte 407 (Indian River Rd) @ Rte 409 (Providence Rd)	City of VA Beach	Remote	С
Rte 407 (Indian River Rd) @ Level Green Blvd	City of VA Beach	Remote	С
Rte 407 (Indian River Rd) @ Reon Dr	City of VA Beach	Remote	С

<sup>\*</sup> Control Type: Remote or On-Site










<sup>\*\*</sup> C = Coordinated; U = Uncoordinated; TBC = Time-Base Coordinated

CMS

**Ⅲ** ID##



WB Traf. Ctrl. Personnel

Incident Location



Exit 14 to Exit 15





Ν

VA State

Plane

EB Road/Ramp Closure

WB Road/Ramp Closure

#### **I-264 WESTBOUND**

#### TRAFFIC CONTROL POSTS

#### TRAFFIC CONTROL POSTS

Post 1E – Close ramp indicated on map Post 2E – Close ramp indicated on map Posts 1W-4W – Close ramp indicated on map

Post 5W – Facilitate left-turn traffic from Independence Blvd NB onto US 58 (E Virginia Beach Blvd) WB

Post 6W – Facilitate left-turn traffic from E Virginia Beach Blvd WB onto Rte 190 (N Witchduck Rd) SB

#### **DETOUR ROUTING INSTRUCTIONS**

#### **DETOUR ROUTING INSTRUCTIONS**

Take Exit 16 towards Witchduck Rd

- Take Exit 17 to Rte 225 (Independence Blvd) NB
- Turn RIGHT onto Rte 190 (N Witchduck Rd) SB
- Continue along Independence Blvd for 0.5 mi.
- Continue along Rte 190 (N Witchduck Rd) for 0.6 mi.
   Turn RIGHT onto US 58 (E Virginia Beach Blvd) EB
- Turn LEFT onto US 58 (E Virginia Beach Blvd) WB
  Continue along E Virginia Beach Blvd for 1.1 mi.
- Continue along E Virginia Beach Blvd for 1.1 mi.
- Turn LEFT onto Rte 190 (N Witchduck Rd) SB
- Turn RIGHT onto Rte 225 (Independence Blvd) SB
- Continue along Rte 190 (N Witchduck Rd) for 0.4 mi.
- Continue along Independence Blvd for 0.7 mi.
- Take RIGHT exit for the I-264 WB access ramp

• Take RIGHT exit for the I-264 EB access ramp

## CHANGEABLE MESSAGE SIGNS\*\*\*\*

#### CMS 264-E10

CMS 264-W15

Page 1: ROAD | CLOSED | AHEAD Page 2: FOLLOW | DETOUR

CHANGEABLE MESSAGE SIGNS\*\*\*\*

Page 1: ROAD | CLOSED | AHEAD Page 2: ALL TRAFFIC | MUST EXIT

PCMS 264-EB 1.0 mi. prior to Exit 16

CMS 264-W16, 264-W18

Page 1: ACCIDENT | ROAD | CLOSED
Page 2: FOLLOW | DETOUR

Page 1: ROAD | CLOSED | AHEAD Page 2: FOLLOW | DETOUR

CMS 264-E8

CMS 264-W20, 264-W21, 264-W22

Page 1: ACCIDENT | ROAD CLOSED | AT EXIT 16

Page 1: ACCIDENT | ROAD CLOSED | AT EXIT 17

Page 2: FOLLOW | DETOUR

Page 2: USE | ALTERNATE | ROUTE

CMS 264-E3 to 264-E7

Page 1: ACCIDENT | ROAD CLOSED | AT EXIT 16

Page 2: USE | ALTERNATE | ROUTE

#### **COORDINATING AGENCIES**

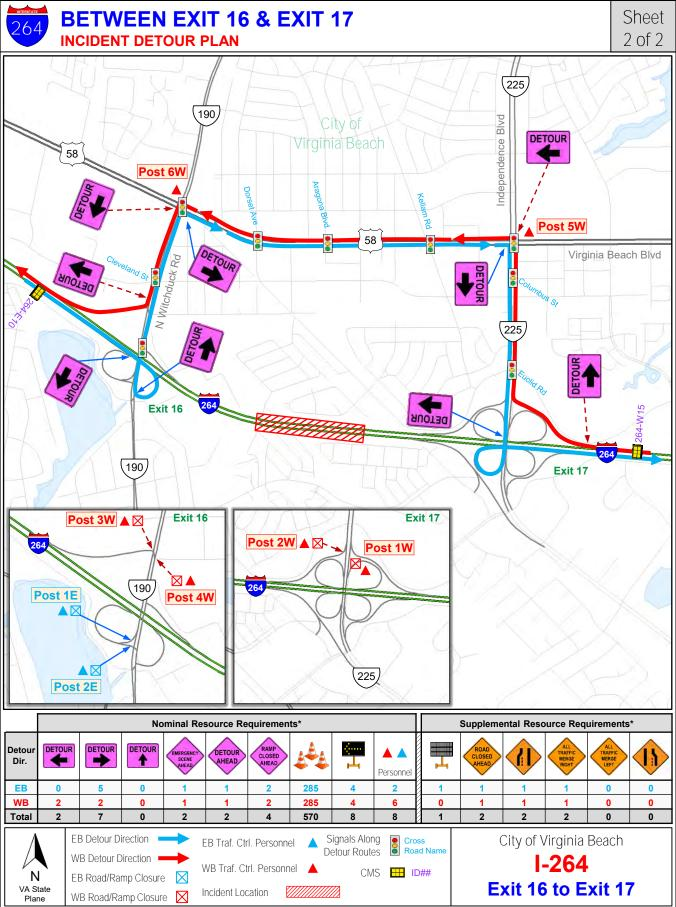
ı	VDOT TOC - Hampton Roads	Virginia State Police – Division 5	City of VA Beach Emergency Comms

Intersection	Operated By	Control Type*	Operation Type**
Rte 190 (N Witchduck Rd) @ I-264 WB off-ramp	City of VA Beach	Remote	С
Rte 190 (N Witchduck Rd) @ Cleveland St	City of VA Beach	Remote	С
US 58 (E Virginia Beach Blvd) @ Rte 190 (N Witchduck Rd)	City of VA Beach	Remote	С
US 58 (E Virginia Beach Blvd) @ Dorset Ave	City of VA Beach	Remote	С
US 58 (E Virginia Beach Blvd) @ Aragona Blvd	City of VA Beach	Remote	С
US 58 (E Virginia Beach Blvd) @ Kellam Rd	City of VA Beach	Remote	С
US 58 (E Virginia Beach Blvd) @ Rte 225 (Independence Blvd)	City of VA Beach	Remote	С
Rte 225 (Independence Blvd) @ Columbus St	City of VA Beach	Remote	С
Rte 225 (Independence Blvd) @ Euclid Rd	City of VA Beach	Remote	С















# **I-264 EASTBOUND** TRAFFIC CONTROL POSTS Post 1E - Close ramp indicated on map

#### TRAFFIC CONTROL POSTS

**I-264 WESTBOUND** 

Post 1W – Close ramp indicated on map

Post 2W - Close ramp indicated on map

**DETOUR ROUTING INSTRUCTIONS** 

Post 3W - Facilitate left-turn traffic from Rte 411 (S Rosemont Rd) NB onto US 58 (Virginia Beach Blvd) WB

Post 4W – Facilitate left-turn traffic from US 58 (Virginia Beach Blvd) WB onto Rte 225 (Independence Blvd) SB

• Take Exit 18 to Rte 411 (S Rosemont Rd) NB

• Continue along Rte 411 (S Rosemont Rd) for 450 ft. Turn LEFT onto US 58 (Virginia Beach Blvd) WB

• Continue along US 58 (Virginia Beach Blvd) for 2.2

Turn LEFT onto Rte 225 (Independence Blvd) SB

Take RIGHT exit for the I-264 WB access ramp

• Continue along Rte 225 (Independence Blvd) for 0.5

#### **DETOUR ROUTING INSTRUCTIONS**

Post 2E - Close ramp indicated on map

- Take Exit 17 to Rte 225 (Independence Blvd) NB
- Continue along Rte 225 (Independence Blvd) for 0.7
- Turn RIGHT onto US 58 (Virginia Beach Blvd) EB
- Continue along US 58 (Virginia Beach Blvd) for 2.2
- Turn RIGHT onto Rte 411 (S Rosemont Rd) SB
- Continue along Rte 411 (S Rosemont Rd) for 0.2 mi.
- Take RIGHT exit for the I-264 EB access ramp

CMS 264-W20, 264-W21

Page 1: ROAD | CLOSED | AHEAD Page 2: FOLLOW | DETOUR

CHANGEABLE MESSAGE SIGNS\*\*\*\*

CMS 264-W22

Page 1: ACCIDENT | ROAD CLOSED | AT EXIT 18

Page 2: USE | ALTERNATE | ROUTE

CMS LR-W1, LH-S1, LH-N1

Page 1: I-264 WEST | CLOSED | AT EXIT 18 Page 2: USE | ALTERNATE | ROUTE

#### CHANGEABLE MESSAGE SIGNS\*\*\*\*

CMS 264-E12, 264-E14

Page 1: ROAD | CLOSED | AHEAD Page 2: FOLLOW | DETOUR

CMS 264-E3, 264-E4, 264-E5, 264-E6, 264-E7, 264-E8,

264-E10

Page 1: ACCIDENT | ROAD CLOSED | AT EXIT 17

Page 2: USE | ALTERNATE | ROUTE

VDOT TOC - Hampton Roads	Virginia State Police – Division 5	City of Virginia Beach Emergency Communications









Intersection	Operated By	Control Type*	Operation Type**
Rte 225 (Independence Blvd) @ Bonney Rd	City of VA Beach	Remote	С
Rte 225 (Independence Blvd) @ Columbus St	City of VA Beach	Remote	С
Rte 225 (Independence Blvd) @ US 58 (Virginia Beach Blvd)	City of VA Beach	Remote	С
US 58 (Virginia Beach Blvd) @ Central Park Ave	City of VA Beach	Remote	С
US 58 (Virginia Beach Blvd) @ Constitution Dr	City of VA Beach	Remote	С
US 58 (Virginia Beach Blvd) @ Cavalier Stadium Dr	City of VA Beach	Remote	С
US 58 (Virginia Beach Blvd) @ Thalia Rd	City of VA Beach	Remote	С
US 58 (Virginia Beach Blvd) @ Stepney Ln	City of VA Beach	Remote	С
US 58 (Virginia Beach Blvd) @ N Kentucky Ave	City of VA Beach	Remote	С
US 58 (Virginia Beach Blvd) @ Lynn Shores Dr	City of VA Beach	Remote	С
US 58 (Virginia Beach Blvd) @ Birchwood Mall Entrance	City of VA Beach	Remote	С
US 58 (Virginia Beach Blvd) @ Rte 411 (S Rosemont Rd)	City of VA Beach	Remote	С
Rte 411 (S Rosemont Rd) @ Bonney Rd	City of VA Beach	Remote	С

<sup>\*</sup> Control Type: Remote or On-Site

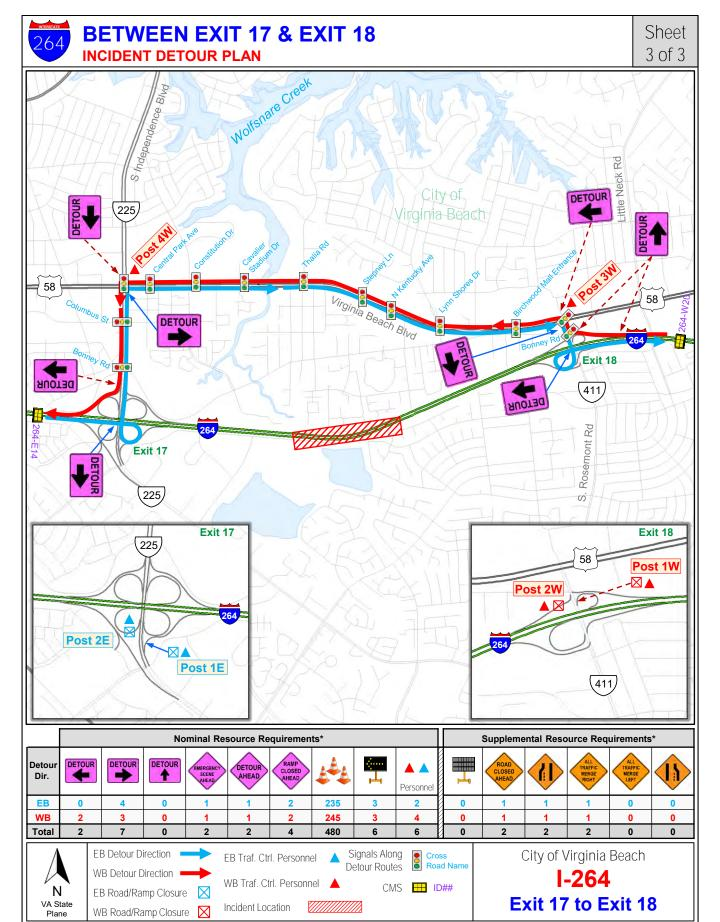








<sup>\*\*</sup> C = Coordinated; U = Uncoordinated; TBC = Time-Base Coordinated









#### TRAFFIC CONTROL POSTS

Post 1E – Close ramp indicated on map

Post 2E - Close ramp indicated on map

Post 3E – Facilitate left-turn traffic from the I-264 EB offramp onto Rte 411 (S Rosemont Rd) NB

Post 4E – Facilitate left-turn traffic from Lynnhaven Pkwy SB onto I-264 EB on-ramp

# I-264 WESTBOUND

TRAFFIC CONTROL POSTS

Post 1W – Close ramp indicated on map Post 2W – Close ramp indicated on map

Post 3W – Facilitate left-turn traffic from Lynnhaven Pkwy NB onto US 58 (Virginia Beach Blvd) WB

Post 4W – Facilitate left-turn traffic from US 58 (Virginia Beach Blvd) WB onto Rte 411 (S Rosemont Rd) SB

#### **DETOUR ROUTING INSTRUCTIONS**

- Take Exit 18 to Rte 411 (S Rosemont Rd) NB
- Continue along Rte 411 (S Rosemont Rd) for 0.2 mi.
- Turn RIGHT onto US 58 (Virginia Beach Blvd) EB
- Continue along US 58 (Virginia Beach Blvd) for 2.0 mi.
- Turn RIGHT onto Lynnhaven Pkwy SB
- Continue along Lynnhaven Pkwy for 0.5 mi.
- Turn LEFT onto the I-264 EB access ramp

#### **DETOUR ROUTING INSTRUCTIONS**

- Take Exit 19 to Lynnhaven Pkwy NB
- Continue along Lynnhaven Pkwy for 0.3 mi.
- Turn LEFT onto US 58 (Virginia Beach Blvd) WB
- Continue along US 58 (Virginia Beach Blvd) for 2.0 mi.
- Turn LEFT onto Rte 411 (S Rosemont Rd) SB
- Continue along Rte 411 (S Rosemont Rd) for 475 ft.
- Turn RIGHT onto the I-264 WB access ramp

#### CHANGEABLE MESSAGE SIGNS\*\*\*\*

CMS 264-E16, 264-E18, 264-E21

Page 1: ROAD | CLOSED | AHEAD

Page 2: FOLLOW | DETOUR

CMS 264-E12, 264-E14

Page 1: ACCIDENT | ROAD CLOSED | AT EXIT 18

Page 2: DETOUR | AHEAD

CMS 264-E3, 264-E4, 264-E5, 264-E6, 264-E7, 264-E8,

264-E10

Page 1: ACCIDENT | ROAD CLOSED | AT EXIT 18

Page 2: USE | ALTERNATE | ROUTE

#### CHANGEABLE MESSAGE SIGNS\*\*\*\*

CMS 264-W21; I-264 WB, prior to Exit 18

Page 1: ROAD | CLOSED | AHEAD

Page 2: FOLLOW | DETOUR

CMS 264-W22; ; I-264 WB, prior to Exit 21

Page 1: ACCIDENT | ROAD CLOSED | AT EXIT 19

Page 2: DETOUR | AHEAD CMS LR-W1, LH-S1, LH-N1

Page 1: I-264 WEST | CLOSED | AT EXIT 19

Page 2: USE | ALTERNATE | ROUTE

VDOT TOC - Hampton Roads	Virginia State Police – Division 5	City of Virginia Beach Emergency Communications









Intersection	Operated By	Control Type*	Operation Type**
I-264 EB off-ramp @ Rte 411 (S Rosemont Rd)	City of VA Beach	Remote	С
Rte 411 (S Rosemont Rd) @ Bonney Rd	City of VA Beach	Remote	С
US 58 (Virginia Beach Blvd) @ Rte 411 (N Rosemont Rd)	City of VA Beach	Remote	С
US 58 (Virginia Beach Blvd) @ Little Neck Rd	City of VA Beach	Remote	С
US 58 (Virginia Beach Blvd) @ King Richard Dr	City of VA Beach	Remote	С
US 58 (Virginia Beach Blvd) @ Cranston Ln	City of VA Beach	Remote	С
US 58 (Virginia Beach Blvd) @ Kings Grant Rd	City of VA Beach	Remote	С
US 58 (Virginia Beach Blvd) @ N Lynnhaven Rd	City of VA Beach	Remote	С
US 58 (Virginia Beach Blvd) @ Yorktown Ave	City of VA Beach	Remote	С
US 58 (Virginia Beach Blvd) @ Mustang Trl	City of VA Beach	Remote	С
US 58 (Virginia Beach Blvd) @ Lynnhaven Pkwy	City of VA Beach	Remote	С
Lynnhaven Pkwy @ S Lynnhaven Rd	City of VA Beach	Remote	С
Lynnhaven Pkwy @ I-264 EB access ramp	City of VA Beach	Remote	С

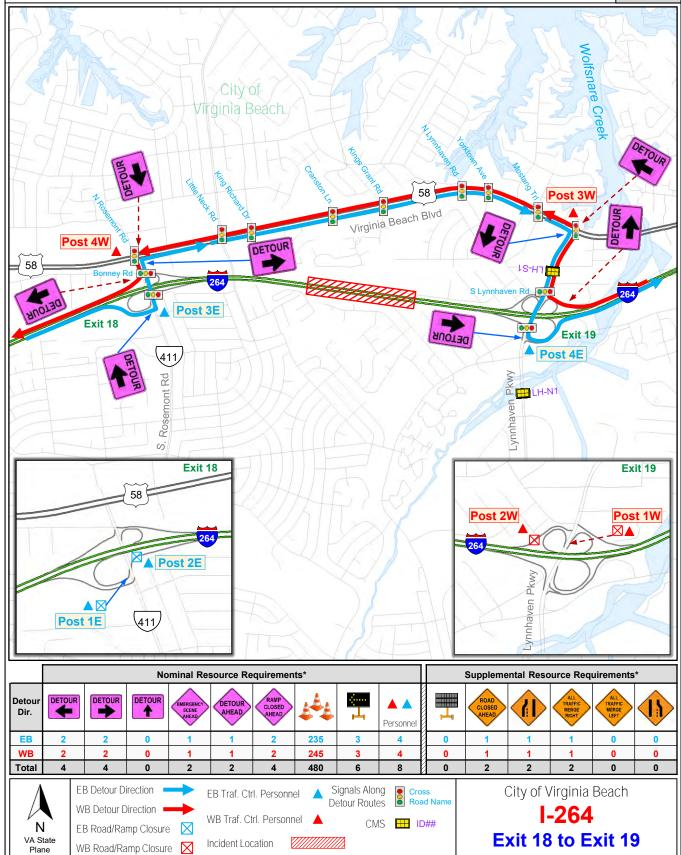
<sup>\*</sup> Control Type: Remote or On-Site







<sup>\*\*</sup> C = Coordinated; U = Uncoordinated; TBC = Time-Base Coordinated









#### TRAFFIC CONTROL POSTS

Post 1E – Close ramp indicated on map Post 2E – Close ramp indicated on map

Post 3E – Facilitate left-turn traffic from BUS US 58 (Virginia Beach Blvd) EB onto Rte 408 (First Colonial Rd)

NR

#### **I-264 WESTBOUND**

Post 1W – Close ramp indicated on map

TRAFFIC CONTROL POSTS

Post 2W – Facilitate left-turn traffic from Rte 408 (First Colonial Rd) NB onto US 58 (Laskin Rd) WB

Post 3W – Close ramp indicated on map

Post 4W - Close ramp indicated on map

Post 5W – Facilitate left-turn traffic from US 58 (Virginia Beach Blvd) WB onto Lynnhaven Pkwy SB

Post 6W - Close ramp indicated on map

#### **DETOUR ROUTING INSTRUCTIONS**

- Take Exit 19 to Lynnhaven Pkwy NB
- Continue along Lynnhaven Pkwy for 0.5 mi.
- Turn RIGHT onto US 58 (Virginia Beach Blvd) EB
- Continue along US 58 (Virginia Beach Blvd) for 1.2 mi
- US 58 (Virginia Beach Blvd) becomes BUS US 58 (Virginia Beach Blvd); continue along BUS US 58 (Virginia Beach Blvd) EB for 1.2 mi.
- Turn LEFT onto Rte 408 (First Colonial Rd) NB
- Continue along Rte 408 (First Colonial Rd) for 0.1 mi.
- Turn RIGHT onto Wisconsin Ave/I-264 EB access ramp

#### **DETOUR ROUTING INSTRUCTIONS**

- Take Exit 21 to Rte 408 (First Colonial Rd) NB
- Continue along Rte 408 (First Colonial Rd) for 0.3 mi.
- Turn LEFT onto US 58 (Laskin Rd) WB
- Continue along US 58 (Laskin Rd) for 2.4 mi.
- Turn LEFT onto Lynnhaven Pkwy SB
- Continue along Lynnhaven Pkwy for 0.3 mi
- Turn RIGHT onto the I-264 WB access ramp

#### **CHANGEABLE MESSAGE SIGNS\*\*\*\***

CMS 264-E21, 264-E22

Page 1: ACCIDENT | ROAD CLOSED | AHEAD

Page 2: FOLLOW | DETOUR

CMS 264-E4, 264-E5, 264-E6, 264-E7, 264-E8, 264-E10,

264-E12, 264-E14, 264-E16, 264-E18

Page 1: ACCIDENT | ROAD CLOSED | AT EXIT 19

Page 2: USE | ALTERNATE | ROUTE

CMS LH-S1, LH-N1

Page 1: ACCIDENT | I-264 EAST | CLOSED AHEAD

Page 2: USE | ALTERNATE | ROUTE

#### CHANGEABLE MESSAGE SIGNS\*\*\*\*

CMS 264-W22

Page 1: ROAD | CLOSED | AHEAD

Page 2: FOLLOW | DETOUR

CMS LR-W1

Page 1: I-264 WEST | CLOSED | AT EXIT 20

Page 2: USE | ALTERNATE | ROUTE

PCMS; I-264 WB, at MM 25

Page 1: ACCIDENT | ROAD | CLOSED

Page 2: DETOUR | AHEAD

VDOT TOC - Hampton Roads	Virginia State Police – Division 5	City of Virginia Beach Emergency Communications









Intersection	Operated By	Control Type*	Operation Type**
I-264 EB access ramp @ Lynnhaven Pkwy	City of VA Beach	Remote	С
Lynnhaven Pkwy @ S Lynnhaven Rd	City of VA Beach	Remote	С
Lynnhaven Pkwy @ US 58 (Virginia Beach Blvd)	City of VA Beach	Remote	С
US 58 (Virginia Beach Blvd) @ Hutton Ln	City of VA Beach	Remote	С
US 58 (Virginia Beach Blvd) @ Byrd Ln	City of VA Beach	Remote	С
US 58 (Virginia Beach Blvd @ Rte 279/Rte 632 (N Great Neck Rd)	City of VA Beach	Remote	С
US 58 (Laskin Rd) @ Shopping Center Entrance	City of VA Beach	Remote	С
US 58 (Laskin Rd) @ Regency Dr	City of VA Beach	Remote	С
US 58 (Laskin Rd) @ Republic Rd	City of VA Beach	Remote	С
US 58 (Laskin Rd) @ Hilltop Plz	City of VA Beach	Remote	С
US 58 (Laskin Rd) @ Rte 408 (First Colonial Rd)	City of VA Beach	Remote	С
Rte 408 (First Colonial Rd) @ Donna Dr	City of VA Beach	Remote	С
Rte 408 (First Colonial Rd) @ I-264 WB on/off-ramp	City of VA Beach	Remote	С
Rte 408 (First Colonial Rd) @ US 58 (Laskin Rd)	City of VA Beach	Remote	С
Rte 408 (First Colonial Rd) @ Wisconsin Ave	City of VA Beach	Remote	С

<sup>\*</sup> Control Type: Remote or On-Site

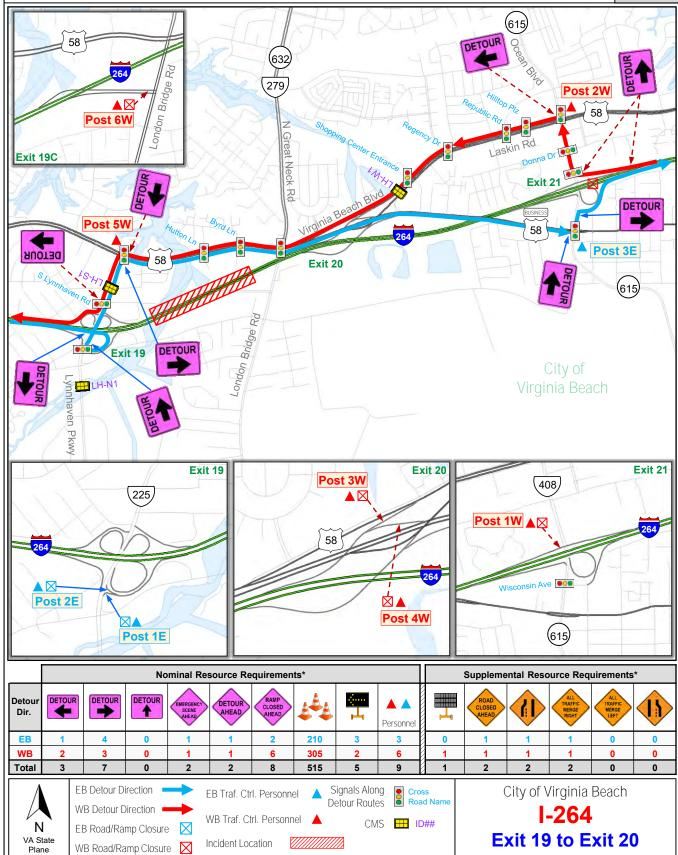








<sup>\*\*</sup> C = Coordinated; U = Uncoordinated; TBC = Time-Base Coordinated









#### TRAFFIC CONTROL POSTS

Post 1E – Facilitate left-turn traffic from US 58 (E Virginia Beach Blvd) EB onto Rte 408 (First Colonial Rd)

#### **DETOUR ROUTING INSTRUCTIONS**

- Take Exit 20 to US 58 (Laskin Rd)/BUS US 58 (Virginia Beach Blvd) EB
- Continue along flyover ramp for 0.4 mi.
- Take RIGHT exit for Virginia Beach Blvd EB
- Continue along Virginia Beach Blvd for 1.1 mi.
- Turn LEFT onto Rte 408 (First Colonial Rd) NB
- Continue along Rte 408 (First Colonial Rd) for 0.1 mi.
- Turn RIGHT onto Wisconsin Ave/I-264 EB ramp

#### **CHANGEABLE MESSAGE SIGNS\*\*\*\***

CMS 264-E22, 264-E23

Page 1: ROAD | CLOSED | AHEAD

Page 2: FOLLOW | DETOUR

CMS 264-E21

Page 1: ACCIDENT | ROAD CLOSED | AT EXIT 20

Page 2: DETOUR | AHEAD

CMS 264-E4, 264-E5, 264-E6, 264-E7, 264-E8, 264-E10,

264-E12, 264-E14, 264-E16, 264-E18, 264-E21

Page 1: ACCIDENT | ROAD CLOSED | AT EXIT 20

Page 2: USE | ALTERNATE | ROUTE

CMS LH-S1, LH-N1

Page 1: ACCIDENT | I-264 EAST CLOSED | AT EXIT 20

Page 2: USE | ALTERNATE | ROUTE

#### **I-264 WESTBOUND**

#### TRAFFIC CONTROL POSTS

Post 1W - Close ramp indicated on map

Post 2W – Facilitate left-turn traffic from Rte 408 (First Colonial Rd) NB onto US 58 (Laskin Rd) WB

#### **DETOUR ROUTING INSTRUCTIONS**

- Take Exit 21 onto Rte 408 (First Colonial Rd) NB
- Continue along Rte 408 (First Colonial Rd) for 0.3 mi.
- Turn LEFT onto US 58 (Laskin Rd) WB
- Continue along US 58 (Laskin Rd) for 1.1 mi.
- Take LEFT exit for the I-264 WB access ramp

#### CHANGEABLE MESSAGE SIGNS\*\*\*\*

CMS 264-W22

Page 1: ROAD | CLOSED | AHEAD

Page 2: FOLLOW | DETOUR

PCMS; I-264 WB, at MM 25

Page 1: ACCIDENT | ROAD | CLOSED

Page 2: DETOUR | AHEAD

#### **COORDINATING AGENCIES**

	VDOT TOC - Hampton Roads	Virginia State Police – Division 5	City of Virginia Beach Emergency Communications
۱			

Intersection	Operated By	Control Type*	Operation Type**
US 58 (Virginia Beach Blvd) @ Rte 408 (First Colonial Rd)	City of VA Beach	Remote	С
Rte 408 (First Colonial Rd) @ Wisconsin Ave	City of VA Beach	Remote	С
US 58 (Laskin Rd) @ Shopping Center Entrance	City of VA Beach	Remote	С
US 58 (Laskin Rd) @ Regency Dr	City of VA Beach	Remote	С
US 58 (Laskin Rd) @ Republic Rd	City of VA Beach	Remote	С
US 58 (Laskin Rd) @ Hilltop Plz	City of VA Beach	Remote	С
US 58 (Laskin Rd) @ Rte 408 (First Colonial Rd)	City of VA Beach	Remote	С
Rte 408 (First Colonial Rd) @ Donna Dr	City of VA Beach	Remote	С
Rte 408 (First Colonial Rd) @ I-264 WB on/off-ramp	City of VA Beach	Remote	С







Sheet 2 of 2









# TRAFFIC CONTROL POSTS

Post 1E – Close ramp indicated on map

Post 2E – Facilitate left-turn traffic from Rte 408 (First Colonial Rd) SB onto BUS US 58 (Virginia Beach Blvd) EB

#### **I-264 WESTBOUND**

#### TRAFFIC CONTROL POSTS

Post 1W – Facilitate left-turn traffic from 22nd St WB onto Parks Ave SB

Post 2W – Facilitate left-turn traffic from 22nd St WB onto Parks Ave SB

Post 3W – Facilitate left-turn traffic from 19<sup>th</sup> St WB onto N Birdneck Rd SB

Post 4W – Close ramp indicated on map

Post 5W – Close ramp indicated on map

Post 6W – Facilitate left-turn traffic from Rte 408 (First Colonial Rd) NB onto the I-264 WB access ramp

#### **DETOUR ROUTING INSTRUCTIONS**

- Take Exit 21 onto Rte 408 (First Colonial Rd) SB
- Continue along Rte 408 (First Colonial Rd) for 0.2 mi.
- Turn LEFT onto BUS US 58 (Virginia Beach Blvd) EB
- Continue along US 58 (E Virginia Beach Blvd) towards Virginia Beach

#### **DETOUR ROUTING INSTRUCTIONS**

- Turn LEFT onto Parks Ave SB
- Continue along Parks Ave for 0.2 mi.
- Turn RIGHT onto 19th St WB
- Continue along 19th St for 0.6 mi.
- Turn LEFT onto N Birdneck Rd SB
- Continue along N Birdneck Rd for 0.2 mi.
- Turn RIGHT onto BUS US 58 (Virginia Beach Blvd)
   WB
- Continue along BUS US 58 (Virginia Beach Blvd) for 1.4 mi.
- Turn RIGHT onto Rte 408 (First Colonial Rd) NB
- Continue along Rte 408 (First Colonial Rd) for 0.3 mi.
- Turn LEFT onto the I-264 WB access ramp

#### CHANGEABLE MESSAGE SIGNS\*\*\*\*

CMS 264-E23, 264-E24

Page 1: ROAD | CLOSED | AHEAD

Page 2: FOLLOW | DETOUR

CMS 264-E22

Page 1: ACCIDENT | ROAD CLOSED | AT EXIT 21

Page 2: DETOUR | AHEAD

CMS 264-E5, 264-E6, 264-E7, 264-E8, 264-E10, 264-E12,

264-E14, 264-E16, 264-E18, 264-E21

Page 1: ACCIDENT | ROAD CLOSED | AT EXIT 21

Page 2: USE | ALTERNATE | ROUTE

CMS LH-S1. LH-N1

Page 1: ACCIDENT | I-264 E CLOSED | AT EXIT 21

Page 2: USE | ALTERNATE | ROUTE

#### CHANGEABLE MESSAGE SIGNS\*\*\*\*

PCMS; 22nd St WB, 300 ft prior to Parks Ave

Page 1: ROAD | CLOSED | AHEAD

Page 2: TURN LFT | AT | SIGNAL

VDOT TOC - Hampton Roads	Virginia State Police – Division 5	City of Virginia Beach Emergency Communications









Intersection	Operated By	Control Type*	Operation Type**
BUS US 58 (Virginia Beach Blvd) @ Rte 408 (First Colonial Rd)	City of VA Beach	Remote	С
Rte 408 (First Colonial Rd) @ Wisconsin Ave	City of VA Beach	Remote	С
BUS US 58 (Virginia Beach Blvd) @ N Oceana Blvd	City of VA Beach	Remote	С
BUS US 58 (Virginia Beach Blvd) @ S Birdneck Rd	City of VA Beach	Remote	С
S Birdneck Rd @ 19th St	City of VA Beach	Remote	С
19th St @ Jefferson Ave	City of VA Beach	Remote	С
19 <sup>th</sup> St @ Parks Ave	City of VA Beach	Remote	С
21st St @ Parks Ave	City of VA Beach	Remote	С
Parks Ave @ 22 <sup>nd</sup> St	City of VA Beach	Remote	С
Cypress Ave @ 22 <sup>nd</sup> St	City of VA Beach	Remote	С

<sup>\*</sup> Control Type: Remote or On-Site

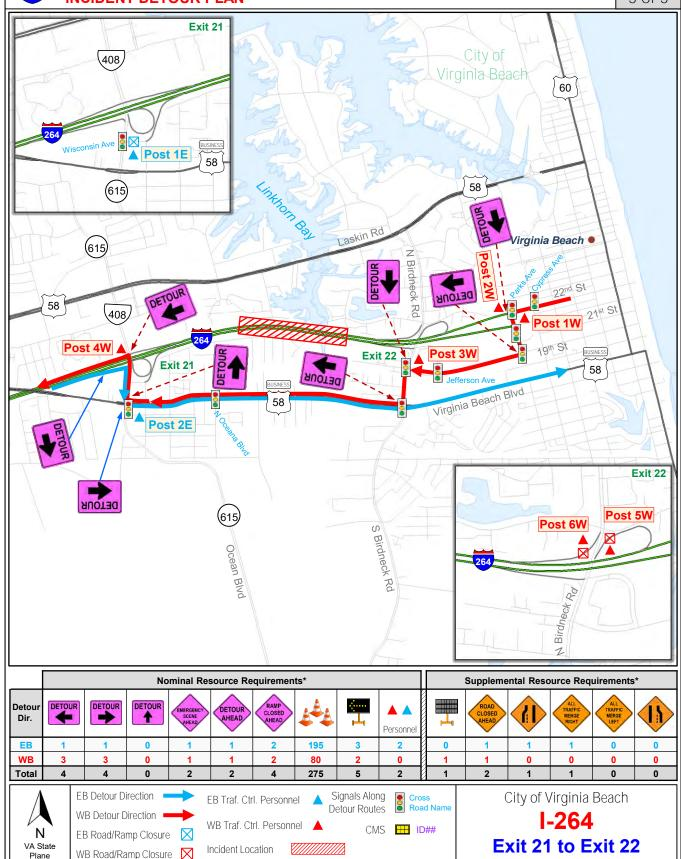








<sup>\*\*</sup> C = Coordinated; U = Uncoordinated; TBC = Time-Base Coordinated









#### **I-81 SOUTHBOUND**

#### TRAFFIC CONTROL POSTS

Post 1S – Close ramp indicated on map and facilitate leftturn traffic from I-81 SB off-ramp onto US 11 (Old Valley Pk) SB

Post 2S - Close ramp indicated on map

Post 3S – Facilitate left-turn traffic from Mt Olive Rd onto I-81 SB access ramp

Post 4S – Manage traffic at indicated location on map

#### **DETOUR ROUTING INSTRUCTIONS**

- Take Exit 298 to US 11 (Old Valley Pk) SB
- Continue along US 11 (Old Valley Pk) for 2.0 mi.
- Turn RIGHT onto Stover Ave SB
- Continue along Stover Ave onto Old Valley Pk for 4.8 mi.
- . Turn RIGHT onto Mt Olive Rd WB
- Continue along Mt Olive Rd WB for 1.0 mi.
- Turn LEFT onto I-81 SB access ramp

#### CHANGEABLE MESSAGE SIGNS

PCMS; I-81 SB, 1.0 mi. prior to Exit 298
Page 1: ROAD | CLOSED | AHEAD
Page 2: FOLLOW | DETOUR

PCMS; I-81 SB, 3.0 mi. prior to Exit 298
Page 1: ACCIDENT | CLOSED | AHEAD

Page 2: DETOUR | AHEAD

CMS ST-I-81 S 305; I-81 SB at MM 305.0

Page 1: ACCIDENT | ROAD CLOSED | AT EXIT 298

Page 2: USE | ALTERNATE | ROUTE PCMS; I-66 WB, 1.0 mi. prior to Exit 6 Page 1: I-81 S | CLOSED | AT EX298

Page 2: DETOUR | AHEAD

PCMS; I-66 WB, 5.0 mi. prior to Exit 6
Page 1: ACCIDENT | I-81 S | CLOSED

Page 2: USE | ALT | ROUTE

#### **I-81 NORTHBOUND**

#### TRAFFIC CONTROL POSTS

Post 1N - Close ramp indicated on map

Post 2N – Facilitate left-turn traffic from Mt Olive Rd onto US 11 (Old Valley Pk) NB

Post 3N – Facilitate left-turn traffic from US 11 (Stover Ave) NB onto US 11 (Old Valley Pk) NB

Posts 4N, 5N – Manage traffic at indicated locations on map

#### **DETOUR ROUTING INSTRUCTIONS**

- Take Exit 291 to Mt Olive Rd EB
- Continue along Mt Olive Rd for 0.8 mi.
- Turn LEFT onto US 11 (Old Valley Pk) NB
- US 11 (Old Valley Pk) becomes US 11 (Stover Ave); continue for 4.8 mi.
- Turn LEFT onto US 11 (Old Valley Pk) NB
- Continue along US 11 (Old Valley Pk) for 1.8 mi.
- Turn RIGHT onto I-81 NB access ramp

#### CHANGEABLE MESSAGE SIGNS

PCMS; I-81 NB, 1.0 mi. prior to Exit 291 Page 1: ROAD | CLOSED | AHEAD Page 2: FOLLOW | DETOUR

CMS ST-I-81 N 287; I-81 NB at MM 287.0

Page 1: ACCIDENT | ROAD CLOSED | AT EXIT 291

Page 2: DETOUR | AHEAD

- 1			
	VDOT TOC, Staunton	Warren County ECC	
	VSP Division 2	Shenandoah County ECC	
ı	Frederick County ECC	Northern Virginia PSTOC	









Intersection	Operated By	Control Type*	Operation Type**
US 11 (Stover Ave) @ Holiday St	VDOT	Remote	С
US 55 (E King St) @ US 11 (Massanutten St)	VDOT	Remote	С
US 11 (Old Valley Pk) @ Radio Station Dr	VDOT	On-Site	U
US 55 (Strasburg Rd) @ US 340 / US 522 (Winchester Rd)	VDOT	Remote	С
US 340 / US 522 (Winchester Rd) @ E Duck St	VDOT	Remote	С
US 340 / US 522 (Winchester Rd) @ I-66 EB (on/off ramp)	VDOT	Remote	С
US 522 (Winchester Rd) @ I-66 WB (on/off ramp)	VDOT	Remote	С

<sup>\*</sup> Control Type: Remote or On-Site

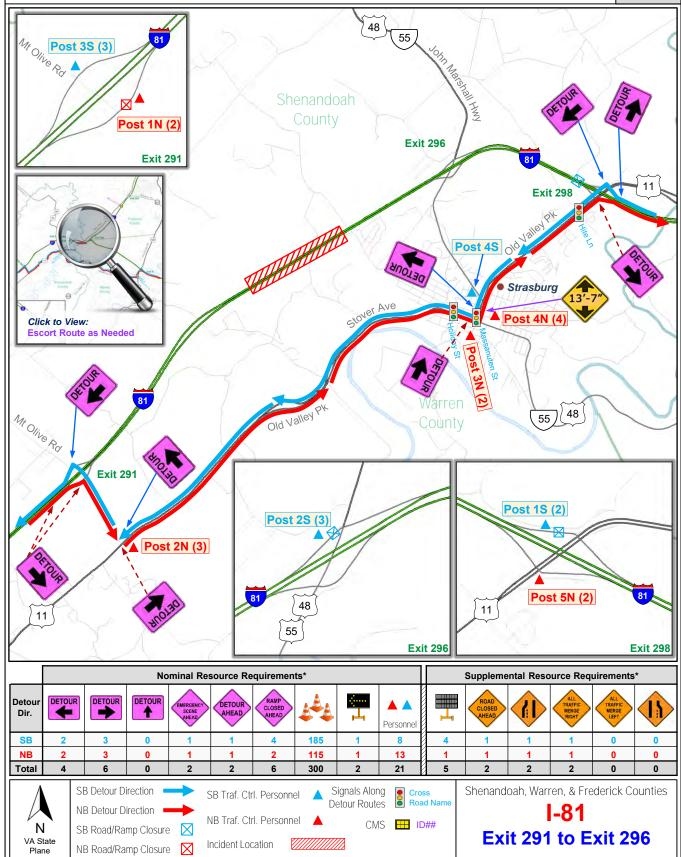








<sup>\*\*</sup> C = Coordinated; U = Uncoordinated; TBC = Time-Base Coordinated









CMS

**Ⅲ** ID##



**Exit 291 to Exit 296** 





Ν

VA State

Plane

SB Road/Ramp Closure

NB Road/Ramp Closure

NB Traf. Ctrl. Personnel

Incident Location

#### **I-81 SOUTHBOUND**

#### TRAFFIC CONTROL POSTS

Post 1S – Close ramp indicated on map and facilitate leftturn traffic from I-81 SB off-ramp onto US 11 (Old Valley Pk) SB

Post 2S – Facilitate left-turn traffic from Mt Olive Rd onto I-81 SB access ramp

Post 3S - Manage traffic at indicated location on map

#### DETOUR ROUTING INSTRUCTIONS

- Take Exit 298 to US 11 (Old Valley Pk) SB
- Continue along US 11 (Old Valley Pk) for 2.0 mi.
- Turn RIGHT onto Stover Ave SB
- Continue along Stover Ave onto Old Valley Pk for 4.8 mi.
- Turn RIGHT onto Mt Olive Rd WB
- Continue along Mt Olive Rd WB for 1.0 mi.
- Turn LEFT onto I-81 SB access ramp

#### CHANGEABLE MESSAGE SIGNS

PCMS; I-81 SB, 1.0 mi. prior to Exit 298
Page 1: ROAD | CLOSED | AHEAD
Page 2: FOLLOW | DETOUR

PCMS; I-81 SB, 3.0 mi. prior to Exit 298
Page 1: ACCIDENT | CLOSED | AHEAD

Page 2: DETOUR | AHEAD

CMS ST-I-81 S 305; I-81 SB at MM 305.0

Page 1: ACCIDENT | ROAD CLOSED | AT EXIT 298

Page 2: USE | ALTERNATE | ROUTE PCMS; I-66 WB, 1.0 mi. prior to Exit 6 Page 1: I-81 S | CLOSED | AT EX298

Page 2: DETOUR | AHEAD

PCMS; I-66 WB, 5.0 mi. prior to Exit 6
Page 1: ACCIDENT | I-81 S | CLOSED

Page 2: USE | ALT | ROUTE

#### **I-81 NORTHBOUND**

#### TRAFFIC CONTROL POSTS

Post 1N – Close ramp indicated on map

Post 2N – Facilitate left-turn traffic from Mt Olive Rd onto US 11 (Old Valley Pk) NB

Post 3N – Facilitate left-turn traffic from US 11 (Stover Ave)

NB onto US 11 (Old Valley Pk) NB

Posts 4N, 5N – Manage traffic at indicated locations on map Post 6N – Close ramp indicated on map

#### **DETOUR ROUTING INSTRUCTIONS**

- Take Exit 291 to Mt Olive Rd EB
- Continue along Mt Olive Rd for 0.8 mi.
- Turn LEFT onto US 11 (Old Valley Pk) NB
- US 11 (Old Valley Pk) becomes US 11 (Stover Ave); continue for 4.8 mi.
- Turn LEFT onto US 11 (Old Valley Pk) NB
- Continue along US 11 (Old Valley Pk) for 1.8 mi.
- Turn RIGHT onto I-81 NB access ramp

#### **CHANGEABLE MESSAGE SIGNS**

PCMS; I-81 NB, 1.0 mi. prior to Exit 291 Page 1: ROAD | CLOSED | AHEAD Page 2: FOLLOW | DETOUR

CMS ST-I-81 N 287; I-81 NB at MM 287.0

Page 1: ACCIDENT | ROAD CLOSED | AT EXIT 291

Page 2: DETOUR | AHEAD

	VDOT TOC, Staunton	Warren County ECC	
	VSP Division 2	Shenandoah County ECC	
ı	Frederick County ECC	Northern Virginia PSTOC	









Intersection	Operated By	Control Type*	Operation Type**
US 11 (Stover Ave) @ Holiday St	VDOT	Remote	С
US 55 (E King St) @ US 11 (Massanutten St)	VDOT	Remote	С
US 11 (E King St) @ Radio Station Dr	VDOT	On-Site	U
US 55 (Strasburg Rd) @ US 340 / US 522 (Winchester Rd)	VDOT	Remote	С
US 340 / US 522 (Winchester Rd) @ E Duck St	VDOT	Remote	С
US 340 / US 522 (Winchester Rd) @ I-66 EB (on/off ramp)	VDOT	Remote	С
US 522 (Winchester Rd) @ I-66 WB (on/off ramp)	VDOT	Remote	С

<sup>\*</sup> Control Type: Remote or On-Site

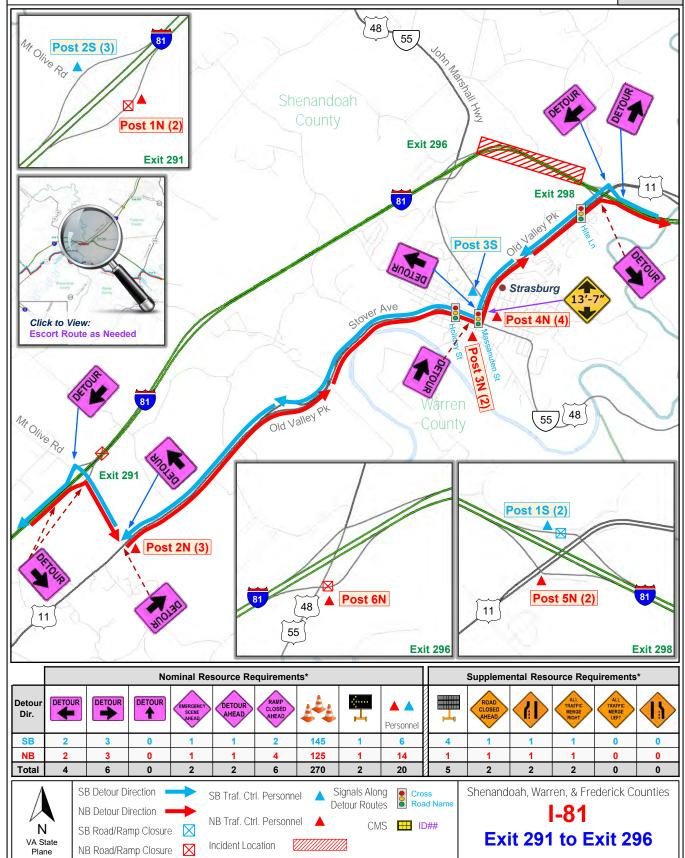








<sup>\*\*</sup> C = Coordinated; U = Uncoordinated; TBC = Time-Base Coordinated









CMS

**Ⅲ** ID##



**Exit 291 to Exit 296** 





Ν

VA State

Plane

SB Road/Ramp Closure

NB Road/Ramp Closure

NB Traf. Ctrl. Personnel

Incident Location

#### **I-81 SOUTHBOUND**

TRAFFIC CONTROL POSTS

#### Post 1S – Facilitate left-turn traffic from Rte 627 (Reliance Rd) NB onto US 11 (Valley Pk) SB

Post 2S - Manage traffic at indicated location on map

#### DETOUR ROUTING INSTRUCTIONS (From I-81 SB)\*\*\*

- Take Exit 302 to Rte 627 (Reliance Rd) NB
- Continue along Rte 627 (Reliance Rd) for 0.4 mi.
- Turn LEFT onto US 11 (Main St) SB
- Continue along US 11 (Main St/Valley Pk) for 4.0 mi.
- Turn RIGHT onto I-81 SB access ramp

#### DETOUR ROUTING INSTRUCTIONS (I-66 WB to I-81 SB)\*\*\*

- Take Exit 1B and merge onto I-81 North
- Continue along I-81 for 2.0 mi.
- Take exit 302 then turn LEFT onto Rte 627 (Reliance Rd) WB
- Continue along Reliance Rd for 0.5 mi.
- Turn LEFT onto US 11 (Main St)
- Continue along US 11 (Main St/Valley Pk) for 4 mi.
- Turn RIGHT onto I-81 SB access ramp

#### \*\*\*DETOURS OCCUR SIMULTANEOUSLY

#### CHANGEABLE MESSAGE SIGNS\*\*\*\*

PCMS; I-81 SB, 1.0 mi. prior to Exit 302 Page 1: ROAD | CLOSED | AHEAD Page 2: FOLLOW | DETOUR

CMS ST-I-81 S 305; I-81 SB at MM 305.6

Page 1: ACCIDENT | ROAD CLOSED | AT EXIT 302

Page 2: DETOUR | AHEAD

PCMS; I-81 SB, 1.0 mi. prior to Exit 313 Page 1: ROAD | CLOSED | AT EX302

Page 2: USE | ALT | ROUTE PCMS; I-66 WB, 1.0 mi. prior to 1B Page 1: ROAD | CLOSED | AHEAD Page 2: FOLLOW | DETOUR

PCMS; I-66 WB, 3.0 mi. prior to Exit 1B Page 1: ACCIDENT | I-81 S | CLOSED Page 2: DETOUR | USE | I-81 N

#### **I-81 NORTHBOUND**

#### TRAFFIC CONTROL POSTS

Post 1N - Close ramp indicated on map and facilitate leftturn traffic from I-81 NB off-ramp onto US 11 (Valley Pk) NB

Post 2N - Facilitate left-turn traffic from Rte 627 (Reliance Rd) SB onto I-81 NB access ramp

#### DETOUR ROUTING INSTRUCTIONS (From I-81 NB)\*\*\*

- Take Exit 298 to US 11 (Valley Pk) NB
- Continue along US 11 (Valley Pk) for 4.2 mi.
- Turn RIGHT onto Rte 627 (Reliance Rd) SB
- Continue along Rte 627 (Reliance Rd) for 0.5 mi.
- Turn LEFT onto I-81 NB access ramp

#### DETOUR ROUTING INSTRUCTIONS (I-81 NB to I-66 EB)\*\*\*

- Take Exit 298 to US 11 (Valley Pk) NB
- Continue along US 11 (Valley Pk/Main St) for 4.0 mi.
- Turn RIGHT onto Rte 627 (Reliance Rd) SB
- Continue along Rte 627 (Reliance Rd) for 0.5 mi.
- Turn RIGHT onto I-81 SB access ramp
- Continue on I-81 SB and follow signs to I-66 East

#### \*\*\* DETOURS OCCUR SIMULTANEOUSLY

#### CHANGEABLE MESSAGE SIGNS\*\*\*\*

PCMS; I-81 NB, 1.0 mi. prior to Exit 298 Page 1: ROAD | CLOSED | AHEAD

Page 2: FOLLOW | DETOUR

PCMS; I-81 NB, 2.0 mi. prior to Exit 296 Page 1: ACCIDENT | ROAD | CLOSED

Page 2: DETOUR | AHEAD

CMS ST-I-81 N 287; I-81 NB at MM 287.0

Page 1: ACCIDENT | ROAD CLOSED | AT EXIT 298

Page 2: TO I-66 EAST | USE | EXIT 298


PCMS; Rte 627 EB, 1000 ft prior to I-81 SB ramp

Page 1: TO I-66 | USE | I-81 S Page 2: RIGHT | EXIT | AHEAD









#### **COORDINATING AGENCIES**

VDOT TOC, Staunton	Warren County ECC	Winchester DPW
VSP Division 2	Shenandoah County ECC	Northern Virginia PSTOC
Frederick County ECC	Winchester ECC	

Intersection	Operated By	Control Type*	Operation Type**
US 11 (Stover Ave) @ Holiday St	VDOT	Remote	С
US 55 (E King St) @ US 11 (Massanutten St)	VDOT	Remote	С
US 55 (Strasburg Rd) @ US 340 / US 522 (Winchester Rd)	VDOT	Remote	С
US 340 / US 522 (Winchester Rd) @ E Duck St	VDOT	Remote	С
US 340 / US 522 (Winchester Rd) @ I-66 EB (on/off ramp)	VDOT	Remote	С
US 522 (Winchester Rd) @ I-66 WB (on/off ramp)	VDOT	Remote	С

<sup>\*</sup> Control Type: Remote or On-Site

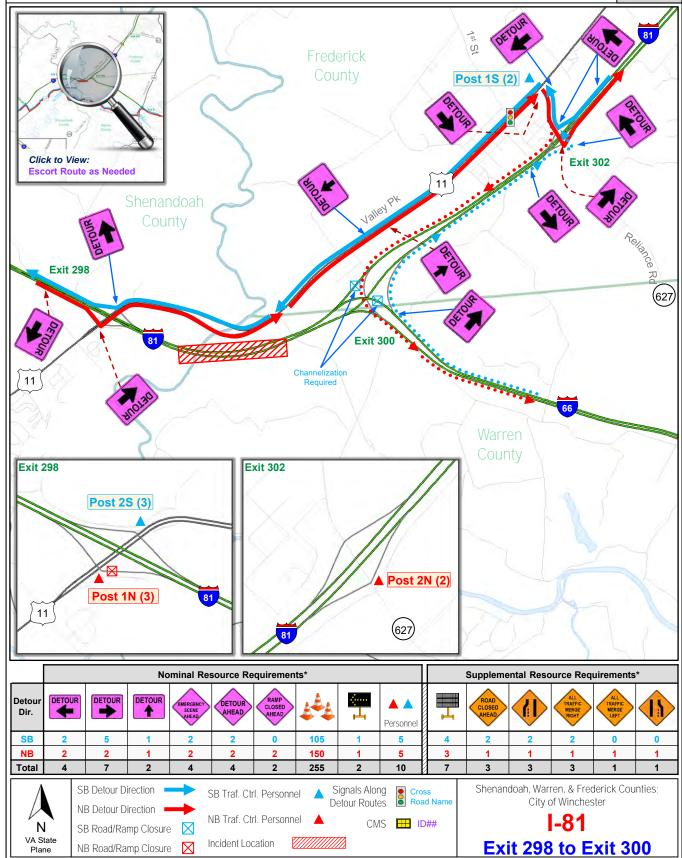








<sup>\*\*</sup> C = Coordinated; U = Uncoordinated; TBC = Time-Base Coordinated









CMS

**Ⅲ** ID##



**Exit 298 to Exit 300** 





Ν

VA State

Plane

SB Road/Ramp Closure

NB Road/Ramp Closure

NB Traf. Ctrl. Personnel

Incident Location

Sheet 1 of 5

#### **I-81 SOUTHBOUND**

#### TRAFFIC CONTROL POSTS

Post 1S – Close ramp indicated on map

Post 2S – Facilitate left-turn traffic from Rte 627 (Reliance Rd) NB onto US 11 (Valley Pk) SB

Post 3S – Manage traffic from US 11 SB onto I-81 SB access ramp

Post 4S – Facilitate left-turn traffic from Rte 651 (Mt Olive Rd) WB onto I-81 SB access ramp

Posts 5S-7S – Manage traffic at indicated intersections on map

#### **I-81 NORTHBOUND**

TRAFFIC CONTROL POSTS

### Post 1N – Close ramp indicated on map and facilitate leftturn traffic from I-81 NB off-ramp onto US 11

(Valley Pk) NB Post 2N – Facilitate left-turn traffic from Rte 627 (Reliance

Rd) SB onto I-81 NB access ramp Post 3N – Manage traffic at I-81 NB off ramp and Rte 651 (Mt. Olive Rd)

Post 4N – Facilitate left-turn traffic from Rte 651 (Mt Olive

Rd) EB onto US 11 (Old Valley Pk) NB Post 5N – Close ramp indicated on map; manage traffic at

the intersection of US 522 and I-66 WB off ramp Post 6N – Facilitate left-turn traffic from US 340 / US 522 SB onto I-66 EB access ramp

Post 7N – Facilitate left-turn traffic from I-81 SB off-ramp onto US 17 / US 50 EB

Posts 8N-9N – Manage traffic at indicated intersections on

Post 10N – Facilitate left-turn traffic from US 55 (Strasburg Rd) EB onto US 340/US 522 (Winchester Rd) NB

#### DETOUR ROUTING INSTRUCTIONS (From I-81 SB)\*\*\*

- Take Exit 302 to Rte 627 (Reliance Rd) NB
- Continue along Rte 627 (Reliance Rd) for 0.4 mi.
- Turn LEFT onto US 11 (Valley Pk) SB
- Continue along US 11 (Valley Pk) for 4.0 mi.
- Turn RIGHT onto I-81 SB access ramp

#### DETOUR ROUTING INSTRUCTIONS (I-66 WB to I-81 SB)\*\*\*

- Take Exit 6 to US 340 (Winchester Rd) SB
- Continue along US 340 (Winchester Rd) for 1.2 mi.
- Turn RIGHT onto US 55 (Strasburg Rd) WB
- Continue along US 55 (Strasburg Rd) for 10.2 mi.
- US 55 (Strasburg Rd) becomes US 11 (Valley Pk); continue along US 11 (Valley Pk) SB for 4.8 mi.
- Turn RIGHT onto Rte 651 (Mt Olive Rd) WB
- Continue along Rte 651 (Mt Olive Rd) for 1.0 mi.
- Turn LEFT for the I-81 SB access ramp

#### DETOUR ROUTING INSTRUCTIONS (I-66 WB to I-81 NB)\*\*\*

- Take Exit 6 to US 340 / US 522 (Stonewall Jackson Hwy) NB
- Continue along US 340 / US 522 (Stonewall Jackson Hwy) for 7.4 mi.
- US 340 / US 522 (Stonewall Jackson Hwy) becomes US 522 (Front Royal Pk); continue along US 522 (Front Royal Pk) NB for 7.4 mi.
- Proceed STRAIGHT for the I-81 NB access ramp

#### \*\*\*DETOURS OCCUR SIMULTANEOUSLY

#### DETOUR ROUTING INSTRUCTIONS (From I-81 NB)\*\*\*

- Take Exit 298 to US 11 (Valley Pk) NB
- Continue along US 11 (Valley Pk) for 4.2 mi.
- Turn RIGHT onto Rte 627 (Reliance Rd) SB
- Continue along Rte 627 (Reliance Rd) for 0.5 mi.
- Turn LEFT onto I-81 NB access ramp

#### DETOUR ROUTING INSTRUCTIONS (I-81 NB to I-66 EB)\*\*\*

- Take Exit 291 to Rte 651 (Mt Olive Rd) EB
- Continue along Rte 651 (Mt Olive Rd) for 0.8 mi.
- Turn LEFT onto US 11 (Valley Pk) NB
- Continue along US 11 (Valley Pk) for 4.8 mi.
- US 11 (Valley Pk) becomes US 55 (Strasburg Rd);
   continue along US 55 (Strasburg Rd) EB for 10.2 mi.
- Turn LEFT onto US 340 (Winchester Rd) NB
- Continue along US 340 (Winchester Rd) for 1.0 mi.
- Turn RIGHT for the I-66 EB access ramp

#### DETOUR ROUTING INSTRUCTIONS (I-81 SB to I-66 EB)\*\*\*

- Take Exit 313 for US 17 / US 50 EB
- Continue along US 17 / US 50 for 0.2 mi.
- Turn RIGHT onto US 522 (Front Royal Pk) SB
- Continue along US 522 (Front Royal Pk) for 7.4 mi.
- US 522 (Front Royal Pk) becomes US 340 / US 522 (Stonewall Jackson Hwy); continue along US 340 / US 522 (Stonewall Jackson Hwy) SB for 7.6 mi.
- Turn LEFT for the I-66 EB access ramp

\*\*\* DETOURS OCCUR SIMULTANEOUSLY









Sheet 2 of 5

#### I-81 SOUTHBOUND

#### CHANGEABLE MESSAGE SIGNS\*\*\*\*

PCMS; I-81 SB, 1.0 mi. prior to Exit 302 Page 1: ROAD | CLOSED | AHEAD Page 2: FOLLOW | DETOUR

CMS ST-I-81 S 305; I-81 SB at MM 305.6

Page 1: ACCIDENT | ROAD CLOSED | AT EXIT 302

Page 2: DETOUR | AHEAD

PCMS; I-81 SB, 2.0 mi. prior to Exit 313 Page 1: ROAD | CLOSED | AT EX302

Page 2: USE | ALT | ROUTE

PCMS; I-66 WB, 0.5 mi. prior to Exit 6
Page 1: USE | US340 S | TO I-81S
Page 2: USE | US340 N | TO I-81N
PCMS; I-66 WB, 1.0 mi. prior to Exit 6
Page 1: ROAD | CLOSED | AHEAD
Page 2: FOLLOW | DETOUR
PCMS; I-66 WB, 5.0 mi. prior to Exit 6

Page 1: ACCIDENT | I-81 | CLOSED

Page 2: DETOUR | AHEAD

#### **I-81 NORTHBOUND**

CHANGEABLE MESSAGE SIGNS\*\*\*\*

PCMS; I-81 NB, 1.0 mi. prior to Exit 298

Page 1: ROAD | CLOSED | AHEAD

Page 2: FOLLOW | DETOUR

PCMS; I-81 NB, 2.0 mi. prior to Exit 296
Page 1: ACCIDENT | ROAD | CLOSED

Page 2: DETOUR | AHEAD

CMS ST-I-81 N 287; I-81 NB at MM 287.0

Page 1: ACCIDENT | ROAD CLOSED | AT EXIT 298

Page 2: USE | EXIT 291 | TO I-66 EAST PCMS; I-81 NB, 2.0 mi. prior to Exit 291 Page 1: I-81 | CLOSED | AT EX298 Page 2: USE | EXIT 291 | TO I-66E

#### **COORDINATING AGENCIES**

VDOT TOC, Staunton	Warren County ECC	Winchester DPW
VSP Division 2	Shenandoah County ECC	VDOT PSTOC - Northern Virginia
Frederick County ECC	Winchester ECC	

Intersection	Operated By	Control	Operation
US 11 (Valley Pk) @ 1st St	VDOT	Type* On-Site	Type**
US 11 (Stover Ave) @ Holiday St	VDOT	Remote	C
US 55 (E King St) @ US 11 (Massanutten St)	VDOT	Remote	С
US 55 (Strasburg Rd) @ US 340 (N Shenandoah Ave)	VDOT	Remote	С
US 522 (Winchester Rd) @ E Duck St	VDOT	Remote	С
US 522 (Winchester Rd) @ I-66 EB (on/off ramp)	VDOT	Remote	С
US 522 (Winchester Rd) @ I-66 WB (on/off ramp)	VDOT	Remote	С
US 522 (Winchester Rd) @ County Club Rd	VDOT	Remote	С
US 522 (Winchester Rd) @ Rte 627 (Reliance Rd)	VDOT	On-Site	U
US 522 (Winchester Rd) @ Shadows Dr	VDOT	On-Site	U
US 522 (Winchester Rd) @ Toray Dr	VDOT	On-Site	U
US 522 (Winchester Rd) @ Fairground Rd	VDOT	Remote	U
US 522 (Winchester Rd) @ Lake Frederick Dr	VDOT	On-Site	U
US 522 (Winchester Rd) @ US 340 (Lord Fairfax Hwy)	VDOT	On-Site	U
US 522 (Winchester Rd) @ Maranto Manor Dr	VDOT	On-Site	U
US 522 (Winchester Rd) @ Tasker Rd	VDOT	On-Site	U
US 522 (Winchester Rd) @ Macedonia Church Rd	VDOT	On-Site	U

<sup>\*</sup> Control Type: Remote or On-Site

<sup>\*\*</sup> C = Coordinated; U = Uncoordinated; TBC = Time-Base Coordinated









### SIGNALS ALONG DETOUR ROUTES (CONT.)

Intersection	Operated By	Control Type*	Operation Type**
US 522 (Winchester Rd) @ Justes Dr	VDOT	Remote	С
US 522 (Winchester Rd) @ Papermill Rd	VDOT	Remote	С
US 522 (Winchester Rd) @ Airport Rd	VDOT	On-Site	U
US 522 (Winchester Rd) @ Costello Dr	VDOT	Remote	С
US 522 (Winchester Rd) @ Delco Plaza	VDOT	Remote	С
US 522 (Winchester Rd) @ US 17 / US 50 (Millwood Pk)	VDOT	Remote	С
I-81 SB (on/off ramp) @ US 17 (Millwood Ave)	VDOT	Remote	С

<sup>\*</sup> Control Type: Remote or On-Site










<sup>\*\*</sup> C = Coordinated; U = Uncoordinated; TBC = Time-Base Coordinated









EXIT 300 - Total Loss of Interchange: Part 2 of 2 Sheet **INCIDENT DETOUR PLAN** 5 of 5 Post 5N (2) Wincheste 50 Post 5S (3) Post 4S (3) Exit 315 **Exit 313** DETOUR Post 3N (2) 522 (651) 37 Exit 6 50 **Exit 291** 17 **Exit 310** Post 8N (2) Post 6S (2) Exit 307 Post 9N (2 340 50 522 **Exit 313** 48 **Exit 302** DETOUR 55 **Exit 296** Exit 300 **Exit 298** Strasburg **Exit 291** ost 4N (3) 11 Front Royal Detour from I-81 SB to I-66 EB Detour from I-66 WB to I-81 NB Detour from I-81 NB to I-66 EB 340 Detour from I-66 WB to I-81 SB 522 SB Detour Direction Shenandoah, Warren, & Frederick Counties; SB Traf. Ctrl. Personnel City of Winchester **Detour Routes** NB Detour Direction NB Traf. Ctrl. Personnel I-81/I-66 CMS **Ⅲ** ID## Ν SB Road/Ramp Closure VA State Incident Location **Total Interchange Loss** NB Road/Ramp Closure Plane







#### I-81 SOUTHBOUND

#### TRAFFIC CONTROL POSTS

Post 1S - Close ramp indicated on map

Post 2S – Facilitate left-turn traffic from Rte 627 (Reliance Rd) NB onto US 11 (Valley Pk) SB

Post 3S – Manage traffic from US 11 SB onto I-81 SB access ramp

Post 4S – Facilitate left-turn traffic from I-81 SB off-ramp onto US 17 / US 50 EB

Post 5S-7S – Manage traffic at indicated locations on map Post 8S – Facilitate left-turn traffic from US 340 / US 522 SB onto I-66 EB access ramp

#### DETOUR ROUTING INSTRUCTIONS (From I-81 SB)\*\*\*

- Take Exit 302 to Rte 627 (Reliance Rd) NB
- Continue along Rte 627 (Reliance Rd) for 0.4 mi.
- Turn LEFT onto US 11 (Valley Pk) SB
- Continue along US 11 (Valley Pk) for 4.0 mi.
- Turn RIGHT onto I-81 SB access ramp

#### **DETOUR ROUTING INSTRUCTIONS (To I-66 EB)\*\*\***

- Take Exit 313 for US 17 / US 50 EB
- Continue along US 17 / US 50 for 0.2 mi.
- Turn RIGHT onto US 522 (Front Royal Pk) SB
- Continue along US 522 (Front Royal Pk) for 7.4 mi.
- US 522 (Front Royal Pk) becomes US 340 / US 522 (Stonewall Jackson Hwy); continue along US 340 / US 522 (Stonewall Jackson Hwy) SB for 7.6 mi.
- Turn LEFT for the I-66 EB access ramp

#### \*\*\*DETOURS OCCUR SIMULTANEOUSLY

#### CHANGEABLE MESSAGE SIGNS\*\*\*\*

PCMS; I-81 SB, 1.0 mi. prior to Exit 302
Page 1: ROAD | CLOSED | AHEAD

Page 2: FOLLOW | DETOUR

CMS ST-I-81 S 305; I-81 SB at MM 305.6

Page 1: ACCIDENT | ROAD CLOSED | AT EXIT 302

Page 2: DETOUR | AHEAD

PCMS; I-81 SB, 2.0 mi. prior to Exit 313
Page 1: ROAD | CLOSED | AT EX302
Page 2: TO I-66 | USE | EXIT 313

#### **I-81 NORTHBOUND**

#### TRAFFIC CONTROL POSTS

Post 1N – Facilitate left-turn traffic from I-81 NB off-ramp onto US 11 (Valley Pk) NB

Post 2N – Facilitate left-turn traffic from Rte 627 (Reliance Rd) SB onto I-81 NB access ramp

Post 3N-5N – Manage traffic at indicated locations on map

#### DETOUR ROUTING INSTRUCTIONS (From I-81 NB)\*\*\*

- Take Exit 298 to US 11 (Valley Pk) NB
- Continue along US 11 (Valley Pk) for 4.2 mi.
- Turn RIGHT onto Rte 627 (Reliance Rd) SB
- Continue along Rte 627 (Reliance Rd) for 0.5 mi.
- Turn LEFT onto I-81 NB access ramp

#### DETOUR ROUTING INSTRUCTIONS (From I-66 WB)\*\*\*

- Take Exit 6 to US 340 / US 522 (Stonewall Jackson Hwy) NB
- Continue along US 340 / US 522 (Stonewall Jackson Hwy) for 7.4 mi.
- US 340 / US 522 (Stonewall Jackson Hwy) becomes
   US 522 (Front Royal Pk); continue along US 522
   (Front Royal Pk) NB for 7.4 mi.
- Proceed STRAIGHT for the I-81 NB access ramp

#### \*\*\* DETOURS OCCUR SIMULTANEOUSLY

#### CHANGEABLE MESSAGE SIGNS\*\*\*\*

PCMS; I-81 NB, 1.0 mi. prior to Exit 300

Page 1: ROAD | CLOSED | AHEAD

Page 2: FOLLOW | DETOUR

PCMS; I-81 NB, 2.0 mi. prior to Exit 298

Page 1: ACCIDENT | ROAD | CLOSED

Page 2: TO I-81N | USE | EXIT 298

CMS ST-I-81 N 287; I-81 NB at MM 287.0

Page 1: ACCIDENT | ROAD CLOSED | AT EXIT 300

Page 2: TO I-81N | USE EXIT 298 | TO US 11 N

PCMS; I-66 WB, 2.0 mi. prior to Exit 6


Page 1: ACCIDENT | I-81 N | CLOSED

Page 2: TO I-81N | USE | US 340 N









#### **COORDINATING AGENCIES**

VDOT TOC, Staunton	Warren County ECC	Winchester DPW
VSP Division 2	Shenandoah County ECC	Northern Virginia PSTOC
Frederick County ECC	Winchester ECC	

Intersection	Operated By	Control Type*	Operation Type**
US 11 (Valley Pk) @ 1st St	VDOT	On-Site	U
US 522 (Winchester Rd) @ I-66 EB (on/off ramp)	VDOT	Remote	С
US 522 (Winchester Rd) @ I-66 WB (on/off ramp)	VDOT	Remote	С
US 522 (Winchester Rd) @ County Club Rd	VDOT	Remote	С
US 522 (Winchester Rd) @ Rte 627 (Reliance Rd)	VDOT	On-Site	U
US 522 (Winchester Rd) @ Shadows Dr	VDOT	On-Site	U
US 522 (Winchester Rd) @ Toray Dr	VDOT	On-Site	U
US 522 (Winchester Rd) @ Fairground Rd	VDOT	Remote	U
US 522 (Winchester Rd) @ Lake Frederick Dr	VDOT	On-Site	U
US 522 (Winchester Rd) @ US 340 (Lord Fairfax Hwy)	VDOT	On-Site	U
US 522 (Winchester Rd) @ Maranto Manor Dr	VDOT	On-Site	U
US 522 (Winchester Rd) @ Tasker Rd	VDOT	On-Site	U
US 522 (Winchester Rd) @ Macedonia Church Rd	VDOT	On-Site	U
US 522 (Winchester Rd) @ Justes Dr	VDOT	Remote	С
US 522 (Winchester Rd) @ Papermill Rd	VDOT	Remote	С
US 522 (Winchester Rd) @ Airport Rd	VDOT	On-Site	U
US 522 (Winchester Rd) @ Costello Dr	VDOT	Remote	С
US 522 (Winchester Rd) @ Delco Plaza	VDOT	Remote	С
US 522 (Winchester Rd) @ US 17 / US 50 (Millwood Pk)	VDOT	Remote	С
I-81 SB (on/off ramp) @ US 17 (Millwood Ave)	VDOT	Remote	С

<sup>\*</sup> Control Type: Remote or On-Site










<sup>\*\*</sup> C = Coordinated; U = Uncoordinated; TBC = Time-Base Coordinated

Sheet 3 of 4










# BETWEEN EXIT 300 & EXIT 302: Part 2 of 2

**INCIDENT DETOUR PLAN** 

Sheet 4 of 4









#### **I-81 SOUTHBOUND**

#### TRAFFIC CONTROL POSTS

Post 1S - Facilitate left-turn traffic from I-64 WB off-ramp onto US 340 (Stuarts Draft Hwy) SB

Post 2S – Facilitate left-turn traffic from I-64 WB off-ramp onto US 340 (Stuarts Draft Hwy) SB

Post 3S – Direct traffic at intersection with flashing beacons

Post 4S – Direct traffic at intersection with flashing beacons

Post 5S – Facilitate left-turn traffic from US 11 (Lee Jackson Hwy) NB onto I-81 SB access ramp

Post 6S - Facilitate left-turn traffic from US 11 (Lee Jackson Hwy) NB onto I-81 SB access ramp

#### DETOUR ROUTING INSTRUCTIONS (From I-81 SB)\*\*\*

- Take Exit 225 to Rte 262 (Woodrow Wilson Pkwy) SB
- Continue along Rte 262 (Woodrow Wilson Pkwy) for
- Take RIGHT exit for the I-81 SB access ramp

#### DETOUR ROUTING INSTRUCTIONS (From I-64 WB)\*\*\*

- Take Exit 94 to US 340 (Stuarts Draft Hwy) SB
- Continue along US 340 (Stuarts Draft Hwy) for 12.2
- Turn RIGHT onto US 11 (Lee Jackson Hwy) NB
- Continue along US 11 (Lee Jackson Hwy) for 0.4 mi.
- Turn LEFT onto I-81 SB access ramp

#### \*\*\*DETOURS OCCUR SIMULTANEOUSLY

#### CHANGEABLE MESSAGE SIGNS\*\*\*\*

CMS ST-I-81 S 224; 1-81 SB at MM 224.0

Page 1: ROAD | CLOSED | AHEAD

Page 2: USE | ALTERNATE | ROUTE

PCMS; I-81 SB, 1.0 mi. prior to Exit 225 Page 1: ROAD | CLOSED | AHEAD

Page 2: FOLLOW | DETOUR

PCMS; I-81 SB, 3.0 mi. prior to Exit 227

Page 1: ACCIDENT | ROAD | CLOSED

Page 2: USE | ALT | ROUTE

PCMS; I-64 WB, 1.0 mi. prior to Exit 94

Page 1: ACCIDENT | I-81 S | CLOSED

Page 2: DETOUR | AT EX 94 | US 340 S

CMS: I-64 WB at MM 104.0

Page 1: ACCIDENT | I-81 SOUTH | CLOSED

Page 2: USE | ALTERNATE | ROUTE

#### **I-81 NORTHBOUND**

#### TRAFFIC CONTROL POSTS

Post 1N – Facilitate left-turn traffic from Rte 262 (Woodrow Wilson Pkwy) NB onto I-81 NB access ramp

Post 2N – Direct traffic at intersection with flashing beacons

Post 3N – Direct traffic at intersection with flashing beacons

Post 4N – Facilitate left-turn traffic from US 11 (Lee Jackson Hwy) SB onto US 340 (Stuarts Draft Hwy) NB

#### **DETOUR ROUTING INSTRUCTIONS (From I-81 NB)\*\*\***

- Take Exit 220 to Rte 262 (Woodrow Wilson Pkwy) SB
- Continue along Rte 262 (Woodrow Wilson Pkwy) for 12.3 mi.
- Take LEFT exit for the I-81 NB access ramp

#### DETOUR ROUTING INSTRUCTIONS (To I-64 EB)\*\*\*

- Take Exit 213 to US 11 (Lee Jackson Hwy) SB
- Continue along US 11 (Lee Jackson Hwy) for 0.1 mi.
- Turn LEFT onto US 340 (Stuarts Draft Hwy) NB
- Continue along US 340 (Stuarts Draft Hwy) for 11.9
- Take RIGHT exit for the I-64 EB access ramp

#### \*\*\* DETOURS OCCUR SIMULTANEOUSLY

#### CHANGEABLE MESSAGE SIGNS\*\*\*\*

PCMS; I-81 NB, 1.0 mi. prior to Exit 220 Page 1: ROAD | CLOSED | AHEAD

Page 2: FOLLOW | DETOUR

CMS ST-I-81 N 216; I-81 NB at MM 216.0

Page 1: ACCIDENT | ROAD CLOSED | AT EXIT 220

Page 2: USE | ALTERNATE | ROUTE PCMS-NB; I-81 NB, 2.0 mi. prior to Exit 213 Page 1: ROAD | CLOSED | AT EX220 Page 2: TO I-64E | TAKE | EXIT 213









#### **COORDINATING AGENCIES**

VDOT TOC, Staunton	Staunton Police Department	
VSP Division 3	Waynesboro EOC	
Augusta County ECC		

Intersection	Operated By	Control Type*	Operation Type**
Rte 262 (Woodrow Wilson Pkwy) @ US 11 (Commerce Rd)	VDOT	Remote	U
US 340 (Stuarts Draft Hwy) @ US 11 (Lee Jackson Hwy)	VDOT	Remote	U
US 340 (Stuarts Draft Hwy) @ Rte 657 (Indian Ridge Rd)	VDOT	Remote	С
US 340 (Stuarts Draft Hwy) @ Windmill Shopping Center	VDOT	Remote	С
US 340 (Stuarts Draft Hwy) @ Rte 654 (White Hill Rd)	VDOT	Remote	С
US 340 (Stuarts Draft Hwy) @ Rte 608 (Tinkling Spring Rd)	VDOT	Remote	С
US 340 (Stuarts Draft Hwy) @ Rte 1512 (Gloucester Rd)	VDOT	Remote	С
US 340 (Stuarts Draft Hwy) @ Rte 649 (Augusta Farms Rd)	VDOT	Remote	С
US 340 (Stuarts Draft Hwy) @ Rte 9030 (School Blvd)	VDOT	Remote	С
US 340 (Stuarts Draft Hwy) @ Rte 635 (Mt Vernon Rd)	VDOT	Remote	С
US 340 (Stuarts Draft Hwy) @ Rte 631 (Ladd Rd)	VDOT	On-Site	U
US 340 (Stuarts Draft Hwy) @ I-64 EB (on/off ramp)	VDOT	Remote	С
US 340 (Stuarts Draft Hwy) @ I-64 WB (on/off ramp)	VDOT	Remote	С

<sup>\*</sup> Control Type: Remote or On-Site










<sup>\*\*</sup> C = Coordinated; U = Uncoordinated; TBC = Time-Base Coordinated

Sheet 3 of 5











**Exit 220 to Exit 221** 





Incident Location

Ν

VA State

Plane

SB Road/Ramp Closure

NB Road/Ramp Closure







Incident Location

VA State

Plane

NB Road/Ramp Closure

#### **I-81 SOUTHBOUND**

#### TRAFFIC CONTROL POSTS

Post 1S - Close ramp indicated on map

Post 2S – Close ramp indicated on map

Post 3S - Close ramp indicated on map

Post 4S - Close ramp indicated on map

Post 5S - Direct traffic at intersection with flashing beacons

Post 6S - Direct traffic at intersection with flashing beacons

#### DETOUR ROUTING INSTRUCTIONS (From I-81 SB)\*\*\*

- Take Exit 225 to Rte 262 (Woodrow Wilson Pkwy) SB
- Continue along Rte 262 (Woodrow Wilson Pkwy) for 12.1 mi.
- Take RIGHT exit for the I-81 SB access ramp

#### **DETOUR ROUTING INSTRUCTIONS (To I-64 EB)\*\*\***

- Take Exit 225 to Rte 262 (Woodrow Wilson Pkwy) SB
- Continue along Rte 262 (Woodrow Wilson Pkwy) for 12.1 mi
- Keep STRAIGHT for the I-81 NB access ramp
- Continue along I-81 for 1.0 mi.
- Take RIGHT exit for the I-64 EB access ramp

#### \*\*\*DETOURS OCCUR SIMULTANEOUSLY

#### CHANGEABLE MESSAGE SIGNS\*\*\*\*

PCMS; I-81 SB, 1.0 mi. prior to Exit 225 Page 1: ROAD | CLOSED | AHEAD Page 2: FOLLOW | DETOUR

PCMS; I-81 SB, 3.0 mi. prior to Exit 227
Page 1: ACCIDENT | ROAD | CLOSED

Page 2: USE | ALT | ROUTE

#### **I-81 NORTHBOUND**

#### TRAFFIC CONTROL POSTS

Post 1N – Facilitate left-turn traffic from Rte 262 (Woodrow Wilson Pkwy) NB onto I-81 NB access ramp

Post 2N – Close ramp indicated on map

Post 3N – Direct traffic at intersection with flashing beacons

Post 4N – Direct traffic at intersection with flashing beacons

#### DETOUR ROUTING INSTRUCTIONS (From I-81 NB)\*\*\*

- Take Exit 220 to Rte 262 (Woodrow Wilson Pkwy) SB
- Continue along Rte 262 (Woodrow Wilson Pkwy) for 12.3 mi.
- Take LEFT exit for the I-81 NB access ramp

#### DETOUR ROUTING INSTRUCTIONS (From I-64 WB)\*\*\*

- Keep STRAIGHT for I-64 WB / I-81 SB towards Lexington/Roanoke
- Continue along I-64 WB / I-81 SB for 0.6 mi.
- Take RIGHT exit for the Rte 262 (Woodrow Wilson Pkwy) NB access ramp
- Continue along Rte 262 (Woodrow Wilson Pkwy) for 12.3 mi.
- Take LEFT exit for the I-81 NB access ramp

#### \*\*\* DETOURS OCCUR SIMULTANEOUSLY

#### CHANGEABLE MESSAGE SIGNS\*\*\*\*

PCMS; I-81 NB, 1.0 mi. prior to Exit 220
Page 1: ROAD | CLOSED | AHEAD
Page 2: FOLLOW | DETOUR

CMS ST-I-81 N 216; I-81 NB at MM 216.0

Page 1: ACCIDENT | ROAD CLOSED | AT EXIT 221

Page 2: USE | ALTERNATE | ROUTE PCMS; I-64 WB, 1.0 mi. prior to Exit 91 Page 1: ACCIDENT | I-81 N | CLOSED

Page 2: DETOUR | AHEAD CMS; I-64 WB at MM 104.0

Page 1: ACCIDENT | I-81 NORTH | CLOSED

Page 2: USE | ALTERNATE | ROUTE

#### COORDINATING AGENCIES

VDOT TOC, Staunton	Staunton Police Department	
VSP Division 3		
Augusta County ECC		

Intersection	Operated By	Control Type*	Operation Type**
Rte 262 (Woodrow Wilson Pkwy) @ US 11 (Commerce Rd)	VDOT	Remote	U

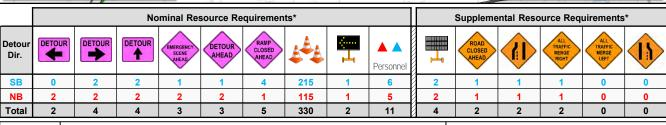
<sup>\*</sup> Control Type: Remote or On-Site

<sup>\*\*</sup> C = Coordinated; U = Uncoordinated; TBC = Time-Base Coordinated











SB Detour Direction NB Detour Direction

NB Road/Ramp Closure

SB Road/Ramp Closure

250



Incident Location



CMS



**Ⅲ** ID##

Augusta County & City of Staunton **I-81** 

**Exit 221 to Exit 222** 









Sheet

1 of 4



# **BETWEEN EXIT 221 & EXIT 222 - Secondary**

#### INCIDENT DETOUR PLAN

#### **I-81 SOUTHBOUND**

#### TRAFFIC CONTROL POSTS

Post 1S - Close ramp indicated on map

Post 2S - Close ramp indicated on map

Post 3S - Close ramp indicated on map

Post 4S - Close ramp indicated on map

Post 5S – Direct traffic at intersection with flashing beacons

Post 6S - Direct traffic at intersection with flashing beacons

#### DETOUR ROUTING INSTRUCTIONS (From I-81 SB)\*\*\*

- Take Exit 225 to Rte 262 (Woodrow Wilson Pkwy) SB
- Continue along Rte 262 (Woodrow Wilson Pkwy) for
- Take RIGHT exit for the I-81 SB access ramp

#### DETOUR ROUTING INSTRUCTIONS (To I-64 EB)\*\*\*

- Take Exit 225 to Rte 262 (Woodrow Wilson Pkwy) SB
- Continue along Rte 262 (Woodrow Wilson Pkwy) for
- Keep STRAIGHT for the I-81 NB access ramp
- Continue along I-81 for 1.0 mi.
- Take RIGHT exit for the I-64 EB access ramp

#### \*\*\*DETOURS OCCUR SIMULTANEOUSLY

#### CHANGEABLE MESSAGE SIGNS\*\*\*\*

PCMS; I-81 SB, 1.0 mi. prior to Exit 225 Page 1: ROAD | CLOSED | AHEAD Page 2: FOLLOW | DETOUR

PCMS; I-81 SB, 3.0 mi. prior to Exit 227 Page 1: ACCIDENT | ROAD | CLOSED

Page 2: USE | ALT | ROUTE

#### **I-81 NORTHBOUND**

#### TRAFFIC CONTROL POSTS

Post 1N – Facilitate left-turn traffic from Rte 262 (Woodrow Wilson Pkwy) NB onto I-81 NB access ramp

Post 2N - Close ramp indicated on map

Post 3N – Direct traffic at intersection with flashing beacons

Post 4N – Direct traffic at intersection with flashing beacons

Post 5N - Facilitate left-turn traffic from US 340 (Rosser Ave) NB onto Lew Dewitt Blvd NB

Post 6N – Facilitate left-turn traffic from Lew Dewitt Blvd NB onto US 250 (Jefferson Hwy) WB

#### DETOUR ROUTING INSTRUCTIONS (From I-81 NB)\*\*\*

- Take Exit 220 to Rte 262 (Woodrow Wilson Pkwy) SB
- Continue along Rte 262 (Woodrow Wilson Pkwy) for 12.3 mi.
- Take LEFT exit for the I-81 NB access ramp

#### DETOUR ROUTING INSTRUCTIONS (From I-64 WB)\*\*\*

- Take Exit 94 to US 340 (Rosser Ave) NB
- Continue along US 340 (Rosser Ave) for 0.2 mi.
- Turn LEFT onto Lew Dewitt Blvd NB
- Continue along Lew Dewitt Blvd for 1.5 mi.
- Turn LEFT onto US 250 (Jefferson Hwy) WB
- Continue along US 250 (Jefferson Hwy) for 6.5 mi.
- Take RIGHT exit for the I-81 NB access ramp

#### \*\*\* DETOURS OCCUR SIMULTANEOUSLY

#### CHANGEABLE MESSAGE SIGNS\*\*\*\*

PCMS; I-81 NB, 1.0 mi. prior to Exit 220 Page 1: ROAD | CLOSED | AHEAD

Page 2: FOLLOW | DETOUR

CMS ST-I-81 N 216; I-81 NB at MM 216.0

Page 1: ACCIDENT | ROAD CLOSED | AT EXIT 221

Page 2: USE | ALTERNATE | ROUTE PCMS; I-64 WB, 1.0 mi. prior to Exit 94 Page 1: ACCIDENT | I-81 N | CLOSED

Page 2: DETOUR | AHEAD CMS; I-64 WB at MM 104.0

Page 1: ACCIDENT | I-81 NORTH | CLOSED

Page 2: USE | ALTERNATE | ROUTE







Sheet 2 of 4

#### **COORDINATING AGENCIES**

VDOT TOC, Staunton	Staunton Police Department	
VSP Division 3	City of Waynesboro PD	
Augusta County ECC	City of Waynesboro DPW	

Intersection	Operated By	Control Type*	Operation Type**
Rte 262 (Woodrow Wilson Pkwy) @ US 11 (Commerce Rd)	VDOT	Remote	U
US 340 (Rosser Ave) @ I-64 WB (on/off ramp)	VDOT	Remote	С
US 340 (Rosser Ave) @ Lew Dewitt Blvd	City of Waynesboro		
Lew Dewitt Blvd @ Apple Tree Ln	City of Waynesboro		
Lew Dewitt Blvd @ Bryan Dr	City of Waynesboro		
Lew Dewitt Blvd @ Sheppard Ct	City of Waynesboro		
US 250 (W Main St/Jefferson Hwy) @ Lew Dewitt Blvd	City of Waynesboro		
US 250 (Jefferson Hwy) @ Goose Creek Rd	VDOT	On-Site	U
US 250 (Jefferson Hwy) @ Rte 285/805 (Tinkling Spring Rd)	VDOT	Remote	С
US 250 (Jefferson Hwy) @ Long Meadow Rd	VDOT	Remote	С
US 250 (Jefferson Hwy) @ Windward Dr	VDOT	Remote	С
US 250 (Jefferson Hwy) @ Barren Ridge Rd	VDOT	Remote	С
US 250 (Jefferson Hwy) @ Lifecore Dr	VDOT	Remote	U
US 250 (Jefferson Hwy) @ Desper Hollow Rd	VDOT	Remote	U
US 250 (Jefferson Hwy) @ Sangers Ln	VDOT	Remote	С

<sup>\*</sup> Control Type: Remote or On-Site









<sup>\*\*</sup> C = Coordinated; U = Uncoordinated; TBC = Time-Base Coordinated

CMS

**Ⅲ** ID##



Ν

VA State

Plane

SB Road/Ramp Closure

NB Road/Ramp Closure

NB Traf. Ctrl. Personnel

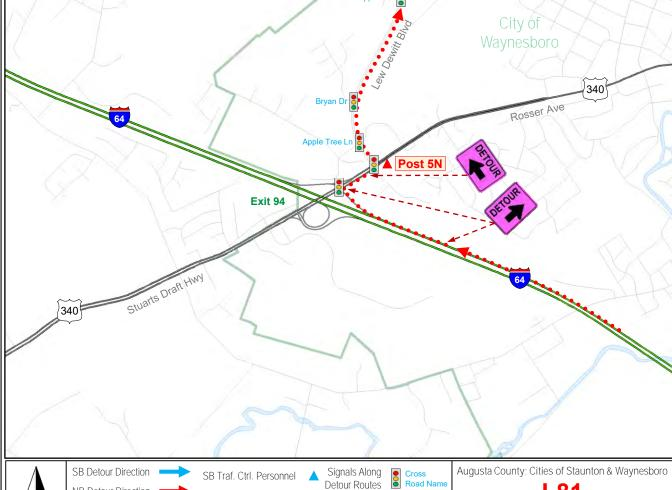
Incident Location



**Exit 221 to Exit 222** 







**Ⅲ** ID##

CMS



**I-81** 

**Exit 221 to Exit 222** 





NB Traf. Ctrl. Personnel

Incident Location

NB Detour Direction

SB Road/Ramp Closure

NB Road/Ramp Closure

Ν

VA State

Plane

Sheet 1 of 6

#### **I-81 SOUTHBOUND**

#### TRAFFIC CONTROL POSTS

Post 1S – Close ramp indicated on map

Post 2S - Close ramp indicated on map

Post 3S – Direct traffic at intersection with flashing beacons

Post 4S – Direct traffic at intersection with flashing beacons

Post 5S - Close ramp indicated on map

Post 6S – Close ramp indicated on map and facilitate leftturn traffic from I-81 SB off-ramp onto US 250 (Jefferson Hwy) EB

Post 7S – Facilitate left-turn traffic from US 11 (Lee Jackson Hwy) SB onto US 340 (Stuarts Draft Hwy) EB

Post 8S – Facilitate left-turn traffic from US 340 (Stuarts Draft Hwy) SB onto I-64 EB access ramp

#### DETOUR ROUTING INSTRUCTIONS (From I-81 SB)\*\*\*

- Take Exit 225 to Rte 262 (Woodrow Wilson Pkwy) SB
- Continue along Rte 262 (Woodrow Wilson Pkwy) for 12 1 mi
- Take RIGHT exit for the I-81 SB access ramp

#### DETOUR ROUTING INSTRUCTIONS (I-81 NB to I-64 EB)\*\*\*

- Take Exit 213 to US 11 (Lee Jackson Hwy) SB
- Continue along US 11 (Lee Jackson Hwy) for 0.1 mi.
- Turn LEFT onto US 340 (Stuarts Draft Hwy) NB
- Continue along US 340 (Stuarts Draft Hwy) for 11.9
- Take RIGHT exit for the I-64 EB access ramp

#### DETOUR ROUTING INSTRUCTIONS (I-81 SB to I-64 EB)\*\*\*

- Take Exit 222 and keep LEFT for US 250 (Jefferson Hwy) EB
- Continue along US 250 (Jefferson Hwy) for 6.8 mi.
- Turn RIGHT onto Lew Dewitt Blvd SB
- Continue along Lew Dewitt Blvd for 1.5 mi.
- Turn RIGHT onto US 340 (Rosser Ave) SB
- Continue along US 340 (Rosser Ave) for 0.4 mi.
- Turn LEFT onto I-64 EB access ramp

#### \*\*\*DETOURS OCCUR SIMULTANEOUSLY

#### CHANGEABLE MESSAGE SIGNS\*\*\*\*

CMS ST-I-81 S 224; 1-81 SB at MM 224.0

Page 1: ROAD | CLOSED | AHEAD

Page 2: FOLLOW | DETOUR

PCMS; I-81 SB, 1.0 mi. prior to Exit 225

Page 1: ROAD | CLOSED | AHEAD

Page 2: FOLLOW | DETOUR

PCMS; I-81 SB, 3.0 mi. prior to Exit 227

Page 1: ACCIDENT | ROAD | CLOSED

Page 2: USE | ALT | ROUTE

PCMS-SB; I-81 NB, 2.0 mi. prior to Exit 213

Page 1: ROAD | CLOSED | AT EX220

Page 2: TO I-64E | TAKE | EXIT 213

#### **I-81 NORTHBOUND**

#### TRAFFIC CONTROL POSTS

Post 1N – Facilitate left-turn traffic from Rte 262 (Woodrow Wilson Pkwy) NB onto I-81 NB access ramp

Post 2N – Close ramp indicated on map

Post 3N – Direct traffic at intersection with flashing beacons

Post 4N – Direct traffic at intersection with flashing beacons

Post 5N – Facilitate left-turn traffic from US 11 (Lee Jackson Hwy) NB onto I-81 SB access ramp

Post 6N – Facilitate left-turn traffic from US 340 (Rosser Ave) NB onto Lew Dewitt Blvd NB

Post 7N – Facilitate left-turn traffic from Lew Dewitt Blvd NB onto US 250 (Jefferson Hwy) WB

#### **DETOUR ROUTING INSTRUCTIONS (From I-81 NB)\*\*\***

- Take Exit 220 to Rte 262 (Woodrow Wilson Pkwy) SB
- Continue along Rte 262 (Woodrow Wilson Pkwy) for 12.3 mi.
- Take LEFT exit for the I-81 NB access ramp

#### DETOUR ROUTING INSTRUCTIONS (I-64 WB to I-81 SB)\*\*\*

- Take Exit 94 to US 340 (Stuarts Draft Hwy) SB
- Continue along US 340 (Stuarts Draft Hwy) for 12.2 mi.
- Turn RIGHT onto US 11 (Lee Jackson Hwy) NB
- Continue along US 11 (Lee Jackson Hwy) for 0.4 mi.
- Turn LEFT onto I-81 SB access ramp

#### DETOUR ROUTING INSTRUCTIONS (I-64 WB to I-81 NB)\*\*\*

- Take Exit 94 to US 340 (Rosser Ave) NB
- Continue along US 340 (Rosser Ave) for 0.2 mi.
- Turn LEFT onto Lew Dewitt Blvd NB
- · Continue along Lew Dewitt Blvd for 1.5 mi.
- Turn LEFT onto US 250 (Jefferson Hwy) WB
- Continue along US 250 (Jefferson Hwy) for 6.5 mi.
- Take RIGHT exit for the I-81 NB access ramp

#### \*\*\* DETOURS OCCUR SIMULTANEOUSLY

#### CHANGEABLE MESSAGE SIGNS\*\*\*\*

PCMS; I-81 NB, 1.0 mi. prior to Exit 220

Page 1: ROAD | CLOSED | AHEAD

Page 2: FOLLOW | DETOUR

CMS ST-I-81 N 216; I-81 NB at MM 216.0

Page 1: ACCIDENT | ROAD CLOSED | AT EXIT 221

Page 2: USE | ALTERNATE | ROUTE

PCMS; I-64 WB, 1.0 mi. prior to Exit 94

Page 1: ROAD | CLOSED | AHEAD

Page 2: FOLLOW | DETOUR

CMS; I-64 WB at MM 104.0


Page 1: ACCIDENT | ROAD CLOSED | AT EXIT 87

Page 2: USE | ALTERNATE | ROUTE









Sheet 2 of 6

### **COORDINATING AGENCIES**

VDOT TOC, Staunton	Staunton Police Department	
VSP Division 3	City of Waynesboro PD	
Augusta County ECC	City of Waynesboro DPW	

Intersection	Operated By	Control Type*	Operation Type**
Rte 262 (Woodrow Wilson Pkwy) @ US 11 (Commerce Rd)	VDOT	Remote	U
US 340 (Stuarts Draft Hwy) @ US 11 (Lee Jackson Hwy)	VDOT	Remote	U
US 340 (Stuarts Draft Hwy) @ Rte 657 (Indian Ridge Rd)	VDOT	Remote	С
US 340 (Stuarts Draft Hwy) @ Windmill Shopping Center	VDOT	Remote	С
US 340 (Stuarts Draft Hwy) @ Rte 654 (White Hill Rd)	VDOT	Remote	С
US 340 (Stuarts Draft Hwy) @ Rte 608 (Tinkling Spring Rd)	VDOT	Remote	С
US 340 (Stuarts Draft Hwy) @ Rte 1512 (Gloucester Rd)	VDOT	Remote	С
US 340 (Stuarts Draft Hwy) @ Rte 649 (Augusta Farms Rd)	VDOT	Remote	С
US 340 (Stuarts Draft Hwy) @ Rte 9030 (School Blvd)	VDOT	Remote	С
US 340 (Stuarts Draft Hwy) @ Rte 635 (Mt Vernon Rd)	VDOT	Remote	С
US 340 (Stuarts Draft Hwy) @ Rte 631 (Ladd Rd)	VDOT	On-Site	U
US 340 (Stuarts Draft Hwy) @ I-64 EB (on/off ramp)	VDOT	Remote	С
US 340 (Rosser Ave) @ I-64 WB (on/off ramp)	VDOT	Remote	С
US 340 (Rosser Ave) @ Lew Dewitt Blvd	City of Waynesboro		
Lew Dewitt Blvd @ Apple Tree Ln	City of Waynesboro		
Lew Dewitt Blvd @ Bryan Dr	City of Waynesboro		
Lew Dewitt Blvd @ Sheppard Ct	City of Waynesboro		
US 250 (W Main St/Jefferson Hwy) @ Lew Dewitt Blvd	City of Waynesboro		
US 250 (Jefferson Hwy) @ Goose Creek Rd	VDOT	On-Site	U
US 250 (Jefferson Hwy) @ Rte 285/805 (Tinkling Spring Rd)	VDOT	Remote	С
US 250 (Jefferson Hwy) @ Long Meadow Rd	VDOT	Remote	С
US 250 (Jefferson Hwy) @ Windward Dr	VDOT	Remote	С
US 250 (Jefferson Hwy) @ Barren Ridge Rd	VDOT	Remote	С
US 250 (Jefferson Hwy) @ Lifecore Dr	VDOT	Remote	U
US 250 (Jefferson Hwy) @ Desper Hollow Rd	VDOT	Remote	U
US 250 (Jefferson Hwy) @ Sangers Ln	VDOT	Remote	С
US 250 (Richmond Ave) @ I-81 SB (on/off ramp)	VDOT	Remote	С

<sup>\*</sup> Control Type: Remote or On-Site

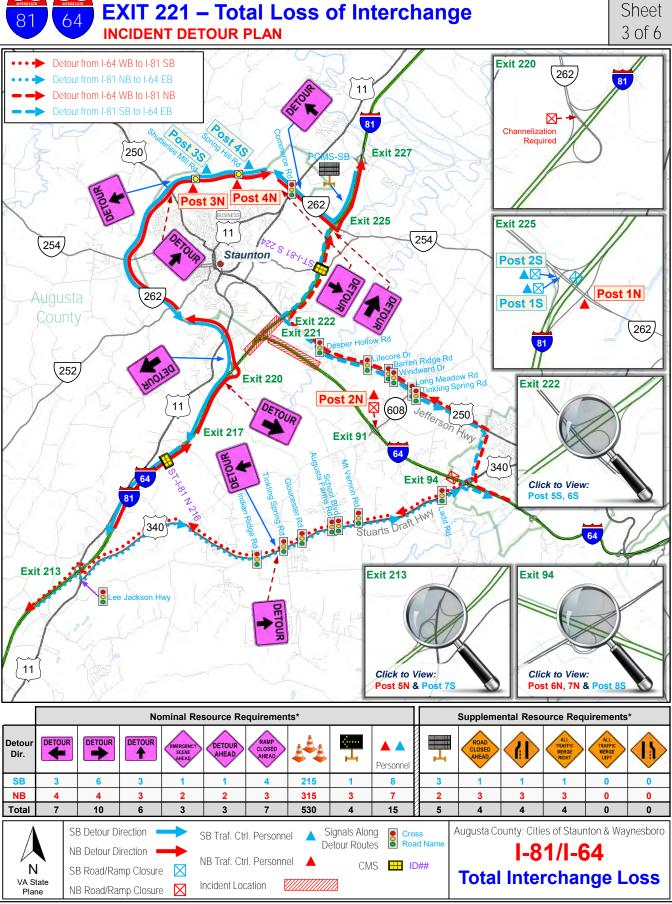








<sup>\*\*</sup> C = Coordinated; U = Uncoordinated; TBC = Time-Base Coordinated





















Signals Along

**Detour Routes** 

CMS

Road Name

**Ⅲ** ID##



Augusta County; Cities of Staunton & Waynesboro

I-81/I-64

**Total Interchange Loss** 





SB Traf. Ctrl. Personnel

NB Traf. Ctrl. Personnel

Incident Location

SB Detour Direction

NB Detour Direction

VA State

Plane

SB Road/Ramp Closure

NB Road/Ramp Closure

Sheet 1 of 3

I-64 EASTBOUND	I-64 WESTBOUND
TRAFFIC CONTROL POSTS	TRAFFIC CONTROL POSTS
NONE	Post 1W – Facilitate left-turn traffic from the I-64 WB off- ramp onto Rte 143 EB Post 2W – Close ramp indicated on map Post 3W – Close ramp indicated on map Post 4W – Close ramp indicated on map
DETOUR ROUTING INSTRUCTIONS NONE	<ul> <li>DETOUR ROUTING INSTRUCTIONS</li> <li>Take Exit 238 to Rte 143 EB</li> <li>Turn LEFT onto Rte 143 EB</li> <li>Continue along Rte 143 EB for 0.6 mi.</li> <li>Turn RIGHT onto Rte 132 SB</li> <li>Continue on Rte 132 SB for 1.2 mi.</li> <li>Turn RIGHT onto US 60 (Richmond Rd) WB</li> <li>Continue on US 60 (Richmond Rd) WB for 8.1 mi.</li> <li>Turn RIGHT onto Rte 607 (Croaker Rd) NB</li> <li>Continue on Rte 607 (Croaker Rd) NB for 1.2 mi.</li> <li>Take RIGHT exit for the I-64 WB access ramp</li> </ul>
CHANGEABLE MESSAGE SIGNS**** NONE	CHANGEABLE MESSAGE SIGNS****  CMS 64-W6; I-64 WB, 0.4 mi. prior to Exit 234, MM 239  Page 1: ROAD   CLOSED   AHEAD  Page 2: FOLLOW   DETOUR  CMS 64-W5  Page 1: ACCIDENT   ROAD CLOSED   AT EXIT 238  Page 2: USE   ALTERNATE   ROUTE

# **COORDINATING AGENCIES**

VDOT TOC - Hampton Roads	James City County Emergency Communications	
VDOT - Williamsburg Residency	York-Poquoson-Williamsburg ECC	
Virginia State Police – Division 5		









Intersection	Operated By	Control Type*	Operation Type**
Rte 143 (Merrimac Trail) @ E Rochambeau Dr & Ramp to I-64 EB	VDOT		
Rte 143 (Merrimac Trail) @ Rte 132	VDOT		
Rte 132 @ US 60 (Bypass Rd)	VDOT		
US 60 (Bypass Rd) @ Place Ln	VDOT		
US 60 (Bypass Rd) @ Walter Mill Rd	VDOT		
US 60 (Bypass Rd) @ Place Ln & Commons Way	VDOT		
US 60 (Bypass Rd) @ Richmond Rd	VDOT		
US 60 (Richmond Rd) @ High St	VDOT		
US 60 (Richmond Rd) @ Rte 612 (Ironbound Rd)	VDOT		
US 60 (Richmond Rd) @ Gov Berkeley Rd	VDOT		
US 60 (Richmond Rd) @ Airport Rd	VDOT		
US 60 (Richmond Rd) @ Olde Towne Rd	VDOT		
US 60 (Richmond Rd) @ Outlet Mall Entrance #1	VDOT		
US 60 (Richmond Rd) @ Outlet Mall Entrance #2	VDOT		
US 60 (Richmond Rd) @ Ramp to Rte 199 NB	VDOT	Remote	
US 60 (Richmond Rd) @ Ramp to Rte 199 SB	VDOT	Remote	
US 60 (Richmond Rd) @ Rte 614 (Centerville Rd)	VDOT	Remote	
US 60 (Richmond Rd) @ Rte 646 (Lightfoot Rd)	VDOT	Remote	
US 60 (Richmond Rd) @ East Entrance to Williamsburg Pottery	VDOT	Remote	
US 60 (Richmond Rd) @ Colonial Heritage Blvd (West Entrance to Williamsburg Pottery)	VDOT	Remote	
US 60 (Richmond Rd) @ Norge Elementary School Entrance	VDOT	Remote	
US 60 (Richmond Rd) @ Norge Ln	VDOT	Remote	
US 60 (Richmond Rd) @ Rte 607 (Croaker Rd)	VDOT	Remote	
Rte 607 (Croaker Rd) @ Rte 30/Rte 755 (Rochambeau Dr)	VDOT	Remote	

<sup>\*</sup> Control Type: Remote or On-Site








<sup>\*\*</sup> C = Coordinated; U = Uncoordinated; TBC = Time-Base Coordinated

Sheet 3 of 3









I-64 EASTBOUND	I-64 WESTBOUND
TRAFFIC CONTROL POSTS	TRAFFIC CONTROL POSTS
NONE	Post 1W – Close ramp indicated on map
DETOUR ROUTING INSTRUCTIONS	DETOUR ROUTING INSTRUCTIONS
NONE	Take Exit 242A for Rte 199 WB (Humelsine Pkwy)
	Continue along Rte 199 WB for 13.1 mi.
	Take RIGHT exit for the I-64 WB access ramp
CHANCEARIE MESSACE SIGNIS***	CHANCEADIE MESSACE SIGNIS****
CHANGEABLE MESSAGE SIGNS****	CHANGEABLE MESSAGE SIGNS****
NONE	CMS 64-W5; I-64 WB, 0.3 mi. past Exit 243B, MM 243.7
	Page 1: ROAD   CLOSED   AHEAD
	Page 2: FOLLOW   DETOUR PCMS; I-64 WB, 0.5 mi. past Exit 247
	Page 1: ACCIDENT   ROAD   CLOSED
	Page 2: USE   ALT   ROUTE
	CMS R132-N
	Page 1: I-64 WB   CLOSED   AHEAD
	Page 2: USE   ALTERNATE   ROUTE

#### **COORDINATING AGENCIES**

VDOT TOC - Hampton Roads	James City County Emergency Communications	
VDOT - Williamsburg Residency	York-Poquoson-Williamsburg ECC	
Virginia State Police – Division 5		

Intersection	Operated By	Control Type*	Operation Type**
Rte 199 (Humelsine Pkwy) @ Mounts Bay Rd & Quarterpath Rd	VDOT	Remote	U
Rte 199 (Humelsine Pkwy) @ Kingspoint Dr & S Henry St	VDOT	Remote	U
Rte 199 (Humelsine Pkwy) @ Brookwood Dr	VDOT	Remote	С
Rte 199 (Humelsine Pkwy) @ Rte 31 (Jamestown Rd)	VDOT	Remote	С
Rte 199 (Humelsine Pkwy) @ Rte 5 (John Tyler Hwy)	VDOT	Remote	С
Rte 199 (Humelsine Pkwy) @ Monticello Ave	VDOT	Remote	
Rte 199 (Humelsine Pkwy) @ Longhill Rd	VDOT	Remote	
Rte 199 (Humelsine Pkwy) @ DePue Dr	VDOT	Remote	

<sup>\*</sup> Control Type: Remote or On-Site

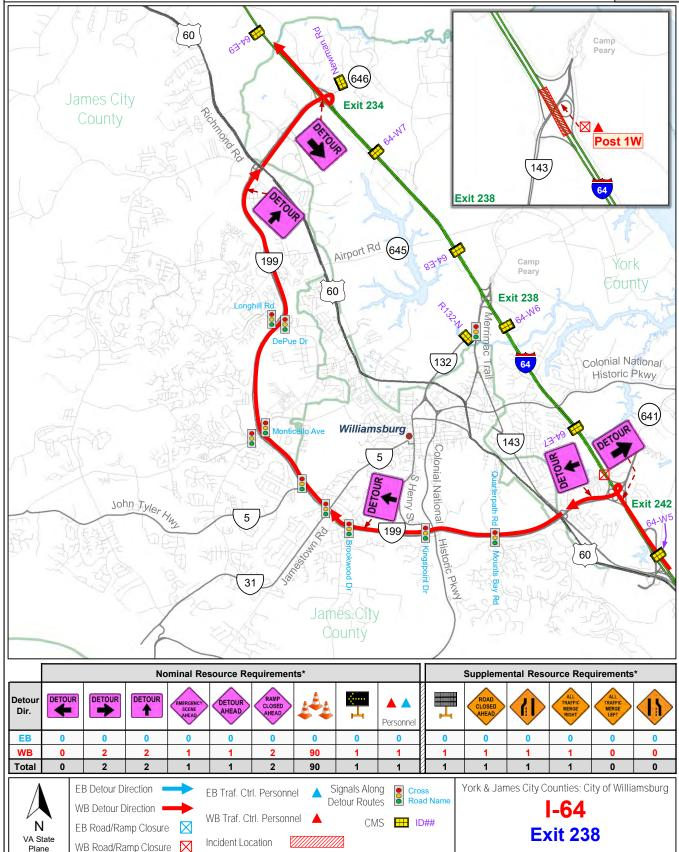






<sup>\*\*</sup> C = Coordinated; U = Uncoordinated; TBC = Time-Base Coordinated

Sheet 2 of 2









#### 

- Take Exit 234 for Rte 199 (Humelsine Pkwy) toward Lightfoot
- Continue along Rte 199 (Humelsine Pkwy) for 12.8 mi.
- Take RIGHT onto the ramp to I-64 EB

#### CHANGEABLE MESSAGE SIGNS\*\*\*\*

CMS 64-E9; I-64 EB, 1.0 mi. prior to Exit 234, MM 232.8

Page 1: ROAD | CLOSED | AHEAD Page 2: FOLLOW | DETOUR

PCMS; I-64 EB, 2.0 mi. prior to Exit 231 Page 1: ACCIDENT | ROAD | CLOSED

Page 2: USE | ALT | ROUTE

CMS NEWMANRD

Page 1: ACCIDENT | RAMP TO I-64 E | CLOSED

Page 2: USE | ALTERNATE | ROUTE

- Take Exit 242A for Rte 199 WB (Humelsine Pkwy)
- Continue along Rte 199 WB for 13.1 mi.
- Turn RIGHT onto the ramp to I-64 WB

#### CHANGEABLE MESSAGE SIGNS\*\*\*\*

CMS 64-W5; I-64 WB, 0.3 mi. past Exit 243B, MM 243.7

Page 1: ROAD | CLOSED | AHEAD Page 2: FOLLOW | DETOUR

CMS 64-W4, 64-W1

Page 1: ACCIDENT | ROAD CLOSED | AT EXIT 238

Page 2: USE | ALTERNATE | ROUTE

CMS YTOWN-E1, FTEUS-E1, FTEUS-W1, WARWK-N2,

R17-N5, R17-S6, JEFF-S2

Page 1: ACCIDENT | RAMP TO I-64 W | CLOSED

Page 2: USE | ALTERNATE | ROUTE

#### **COORDINATING AGENCIES**

	VDOT TOC – Hampton Roads	York-Poquoson-Williamsburg ECC	
l	VDOT – Williamsburg Residency		
	Virginia State Police – Division 5		

Intersection	Operated By	Control Type*	Operation Type**
Rte 199 (Humelsine Pkwy) @ Mounts Bay Rd & Quarterpath Rd	VDOT	Remote	U
Rte 199 (Humelsine Pkwy) @ Kingspoint Dr & S Henry St	VDOT	Remote	U
Rte 199 (Humelsine Pkwy) @ Brookwood Dr	VDOT	Remote	С
Rte 199 (Humelsine Pkwy) @ Rte 31 (Jamestown Rd)	VDOT	Remote	С
Rte 199 (Humelsine Pkwy) @ Rte 5 (John Tyler Hwy)	VDOT	Remote	С

<sup>\*</sup> Control Type: Remote or On-Site

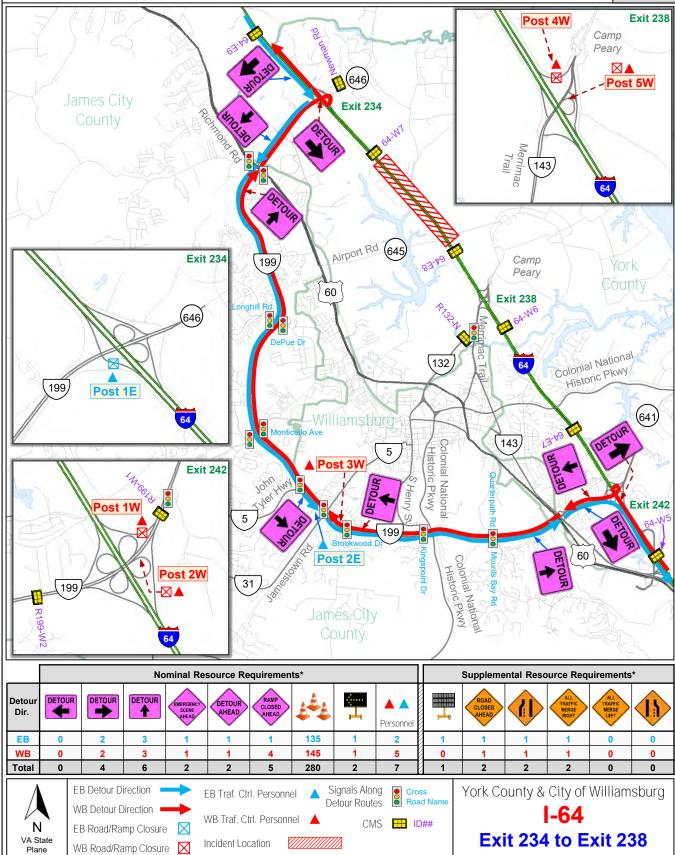






<sup>\*\*</sup> C = Coordinated; U = Uncoordinated; TBC = Time-Base Coordinated

Sheet 2 of 2









I-64 EASTBOUND	I-64 WESTBOUND
TRAFFIC CONTROL POSTS	TRAFFIC CONTROL POSTS
NONE	Post 1W – Close ramp indicated on map Post 2W – Close ramp indicated on map Post 3W & 4W – Manage traffic at intersection indicated on map Post 5W & 6W – Manage traffic at intersection indicated on map
DETOUR ROUTING INSTRUCTIONS NONE	<ul> <li>DETOUR ROUTING INSTRUCTIONS</li> <li>Take Exit 243B for Rte 143 (Merrimac Trl) WB</li> <li>Continue along Rte 143 (Merrimac Trl) for 3.9 mi.</li> <li>Keep STRAIGHT for Rte 162 (2<sup>nd</sup> St) WB</li> <li>Continue along Rte 162 (2<sup>nd</sup> St) for 0.6 mi.</li> <li>Turn RIGHT onto US 60 / Rte 5 (Capitol Landing Rd) NB</li> <li>Continue along US 60 / Rte 5 (Capitol Landing Rd) for 1.3 mi.</li> <li>US 60 / Rte 5 (Capitol Landing Rd) NB becomes Rte 143 (Merrimac Trl) NB; continue along Rte 143 (Merrimac Trl) for 0.7 mi.</li> <li>Take RIGHT exit for the I-64 WB access ramp</li> </ul>
CHANGEABLE MESSAGE SIGNS****	CHANGEABLE MESSAGE SIGNS****
NONE	PCMS; I-64 WB, 1.0 mi. prior to Exit 243 Page 1: ROAD   CLOSED   AHEAD Page 2: FOLLOW   DETOUR CMS 64-W4; I-64 WB, 0.4 mi. prior to Exit 250B Page 1: ACCIDENT   ROAD CLOSED   AT EXIT 242 Page 2: USE   ALTERNATE   ROUTE

#### **COORDINATING AGENCIES**

VDOT TOC - Hampton Roads	James City County Emergency Communications	
VDOT - Williamsburg Residency	York-Poquoson-Williamsburg ECC	
Virginia State Police – Division 5		

Intersection	Operated By	Control Type*	Operation Type**
Rte 143 (Merrimac Trail) @ Ramp to Rte 199 (Humelsine Pkwy) EB	VDOT	Remote	
Rte 143 (Merrimac Trail) @ Rte 641 (Penniman Rd)	VDOT	Remote	
Rte 143 (Merrimac Trail) @ James York Plaza Entrance	VDOT	Remote	
Rte 143 (Merrimac Trail) @ Rte 162 (2 <sup>nd</sup> St)	VDOT	Remote	
US 60 / Rte 5 (Capitol Landing Rd) @ Rte 162 (2nd St)	VDOT	Remote	
Rte 143 (Merrimac Trail ) @ Rte 132	VDOT	Remote	
Rte 143 (Merrimac Trail ) @ Rochambeau Dr	VDOT	Remote	

<sup>\*</sup> Control Type: Remote or On-Site

<sup>\*\*</sup> C = Coordinated; U = Uncoordinated; TBC = Time-Base Coordinated







CMS

**Ⅲ** ID##



**Exit 242** 





WB Traf. Ctrl. Personnel

Incident Location

WB Detour Direction

EB Road/Ramp Closure

WB Road/Ramp Closure

Ν

VA State

Plane

I-64 EASTBOUND	I-64 WESTBOUND
TRAFFIC CONTROL POSTS	TRAFFIC CONTROL POSTS
NONE	Post 1W – Close ramp indicated on map Post 2W – Close ramp indicated on map Post 3W – Facilitate left-turn traffic from I-64 WB ramp to US 60 WB Post 4W – Facilitate left-turn traffic US 60 WB onto Rte 199 (Humelsine Pkwy) WB
DETOUR ROUTING INSTRUCTIONS	DETOUR ROUTING INSTRUCTIONS
NONE	<ul> <li>Take Exit 243A for US 60</li> <li>Continue along the ramp for 1.3 mi.</li> <li>Take RIGHT exit to continue on US 60 WB</li> <li>Take LEFT to merge onto US 60 (Pocahontas Trail) WB</li> <li>Continue on US 60 (Pocahontas Trail) WB for 2.0 mi.</li> <li>Turn LEFT onto Rte 199 (Humelsine Pkwy) WB</li> <li>Continue on Rte 199 (Humelsine Pkwy) for 12.0 mi.</li> <li>Take RIGHT exit for the I-64 WB access ramp</li> </ul>
CHANGEABLE MESSAGE SIGNS****	CHANGEABLE MESSAGE SIGNS****
NONE	PCMS; I-64 WB, 1.0 mi. prior to Exit 243 Page 1: ROAD   CLOSED   AHEAD Page 2: FOLLOW   DETOUR CMS 64-W4; I-64 WB, 0.4 mi. prior to Exit 250B Page 1: ACCIDENT   ROAD CLOSED   AT EXIT 242 Page 2: USE   ALTERNATE   ROUTE

#### **COORDINATING AGENCIES**

VDOT TOC - Hampton Roads	James City County Emergency Communications	
VDOT - Williamsburg Residency	York-Poquoson-Williamsburg ECC	
Virginia State Police – Division 5		

Intersection	Operated By	Control Type*	Operation Type**
Rte 143 (Merrimac Trail) @ Ramp to Rte 199 (Humelsine Pkwy) EB	VDOT	Remote	
US 60 (Pocahontas Trail) @ Ramp from Rte 199 (Humelsine Pkwy) EB	VDOT		
Rte 199 (Humelsine Pkwy) @ Mounts Bay Rd & Quarterpath Rd	VDOT	Remote	U
Rte 199 (Humelsine Pkwy) @ Kingspoint Dr & S Henry St	VDOT	Remote	U
Rte 199 (Humelsine Pkwy) @ Brookwood Dr	VDOT	Remote	С
Rte 199 (Humelsine Pkwy) @ Rte 31 (Jamestown Rd)	VDOT	Remote	С
Rte 199 (Humelsine Pkwy) @ Rte 5 (John Tyler Hwy)	VDOT	Remote	С

<sup>\*</sup> Control Type: Remote or On-Site

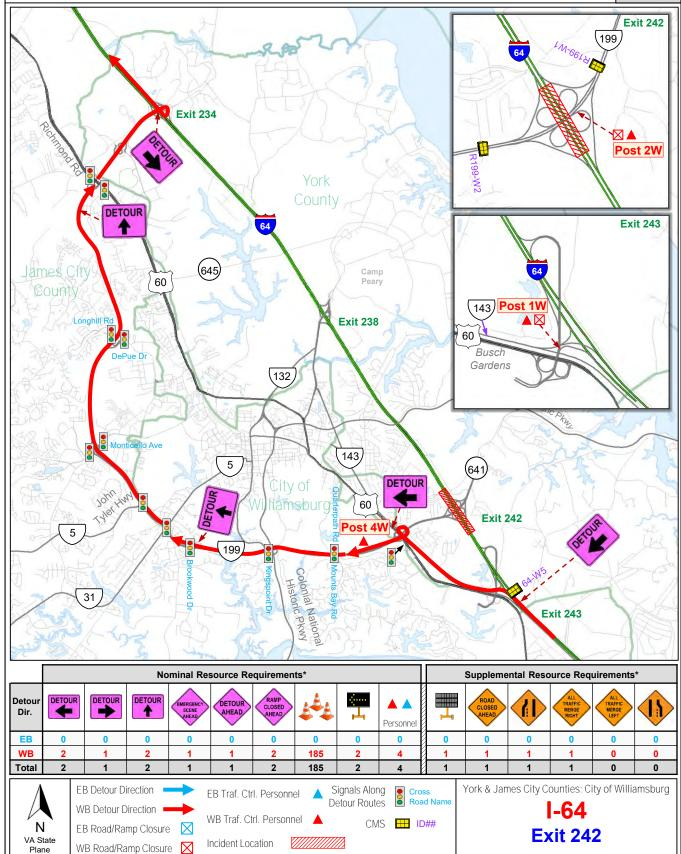






<sup>\*\*</sup> C = Coordinated; U = Uncoordinated; TBC = Time-Base Coordinated

Sheet 2 of 2









#### **I-64 EASTBOUND**

#### TRAFFIC CONTROL POSTS

Post 1E - Close ramp indicated on map

Post 2E – Facilitate left-turn traffic from Rte 143 (Merrimac Trail) SB onto Rte 143 (Merrimac Trail)

Post 3E – Facilitate left-turn traffic from Rte 143 (Merrimac Trail) SB onto Rte 143 (Merrimac Trail)

Post 4E – Facilitate left-turn traffic from Rte 143 (Merrimac Trail) SB onto Rte 199 (Humelsine Pkwy)

Post 5E - Close ramp indicated on map

#### **DETOUR ROUTING INSTRUCTIONS**

- Take Exit 238 for Rte 143 (Merrimac Trail) toward US 60/Camp Peary/Colonial Williamsburg
- Stay RIGHT to take Rte 143 (Merrimac Trail) EB
- Continue along Rte 143 (Merrimac Trail) for 1.1 mi.
- Turn LEFT to stay on Rte 143 (Merrimac Trail) EB
- Continue along Rte 143 (Merrimac Trail) for 1.1 mi.
- Turn LEFT to stay on Rte 143 (Merrimac Trail) EB
- Continue along Rte 143 (Merrimac Trail) for 1.8 mi.
- Turn LEFT onto Rte 199 (Humelsine Pkwy) EB
- Continue along Rte 199 (Humelsine Pkwy) for 0.6 mi.
- Take RIGHT onto the ramp to I-64 EB

#### CHANGEABLE MESSAGE SIGNS\*\*\*\*

CMS 64-E8; I-64 EB, 1.0 mi. past Rte 604 (Barlow Rd) overpass and 1.0 mi. prior to Exit 238, MM 237.4

Page 1: ROAD | CLOSED | AHEAD Page 2: FOLLOW | DETOUR

CMS 64-E9

Page 1: ACCIDENT | ROAD CLOSED | AT EXIT 238

Page 2: USE | ALTERNATE | ROUTE

CMS R132-N

Page 1: ACCIDENT | RAMP TO I-64 E | CLOSED

Page 2: USE | ALTERNATE | ROUTE

#### **I-64 WESTBOUND**

#### TRAFFIC CONTROL POSTS

Post 1W – Close ramp indicated on map

Post 2W - Close ramp indicated on map

Post 3W – Monitor traffic on Rte 143 (Merrimac Trail)

#### **DETOUR ROUTING INSTRUCTIONS**

- Take Exit 242A for Rte 199 WB (Humelsine Pkwy)
- Continue along Rte 199 for 1.2 mi.
- Take the ramp to Rte 143 (Merrimac Trail) towards Williamsburg
- Continue along Rte 143 (Merrimac Trail) for 1.6 mi.
- Turn RIGHT to stay on Rte 143 (Merrimac Trail) WB
- Continue along Rte 143 (Merrimac Trail) for 1.1 mi.
- Turn RIGHT onto Rte 143 (Merrimac Trail) WB
- Continue along Rte 143 (Merrimac Trail) for 1.3 mi.
- Take RIGHT onto the ramp to I-64 WB

#### CHANGEABLE MESSAGE SIGNS\*\*\*\*

CMS 64-W5; I-64 WB, 0.3 mi. past Exit 234B, MM 240.9

Page 1: I-64 WB | CLOSED | AT EXIT 242 Page 2: FOLLOW | DETOUR | AHEAD

CMS 64-W4, 64-W1

Page 1: ACCIDENT | ROAD CLOSED | AT EXIT 242

Page 2: USE | ALTERNATE | ROUTE

CMS R199-W1, R199-W2, YTOWN-E1, FTEUS-E1, FTEUS-W1, WARWK-N2, R17-N5, R17-S6, JEFF-S2

Page 1: ACCIDENT | RAMP TO I-64 W | CLOSED

Page 2: USE | ALTERNATE | ROUTE

#### **COORDINATING AGENCIES**

VDOT TOC – Hampton Roads	York-Poquoson-Williamsburg ECC	
VDOT – Williamsburg Residency		
Virginia State Police – Division 5		

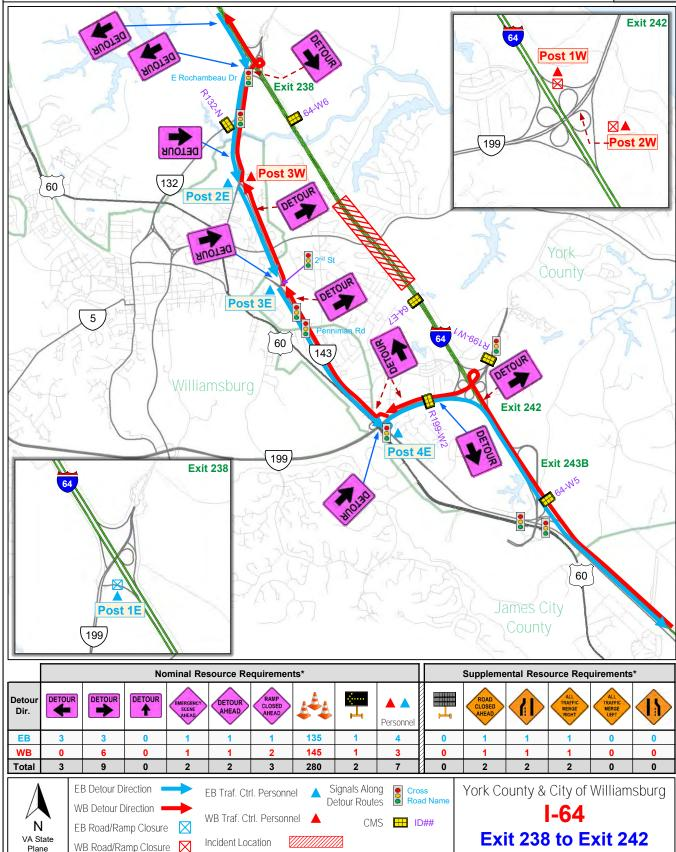
Intersection	Operated By	Control Type*	Operation Type**
Rte 143 (Merrimac Trail) @ Ramp to Rte 199 (Humelsine Pkwy)	VDOT	Remote	
Rte 143 (Merrimac Trail) @ Penniman Rd	VDOT	Remote	
Rte 143 (Merrimac Trail) @ James-York Plaza	VDOT	Remote	
Rte 143 (Merrimac Trail) @ Rte 162 (2nd St)	VDOT	Remote	
Rte 143 (Merrimac Trail) @ Rte 132	VDOT	Remote	
Rte 143 (Merrimac Trail) @ E Rochambeau Dr	VDOT	Remote	







Sheet 2 of 2









I-64 EASTBOUND	I-64 WESTBOUND
TRAFFIC CONTROL POSTS	TRAFFIC CONTROL POSTS
NONE	Post 1W – Close ramp indicated on map Post 2W – Close ramp indicated on map Post 3W & 4W – Manage traffic at intersection indicated on map Post 5W & 6W – Manage traffic at intersection indicated on map
DETOUR ROUTING INSTRUCTIONS NONE	<ul> <li>DETOUR ROUTING INSTRUCTIONS</li> <li>Take Exit 243B for Rte 143 (Merrimac Trl) WB</li> <li>Continue along Rte 143 (Merrimac Trl) for 3.9 mi.</li> <li>Keep STRAIGHT for Rte 162 (2<sup>nd</sup> St) WB</li> <li>Continue along Rte 162 (2<sup>nd</sup> St) for 0.6 mi.</li> <li>Turn RIGHT onto US 60 / Rte 5 (Capitol Landing Rd) NB</li> <li>Continue along US 60 / Rte 5 (Capitol Landing Rd) for 1.3 mi.</li> <li>US 60 / Rte 5 (Capitol Landing Rd) NB becomes Rte 143 (Merrimac Trl) NB; continue along Rte 143 (Merrimac Trl) for 0.7 mi.</li> <li>Take RIGHT exit for the I-64 WB access ramp</li> </ul>
CHANGEABLE MESSAGE SIGNS****	CHANGEABLE MESSAGE SIGNS****
NONE	PCMS; I-64 WB, 1.0 mi. prior to Exit 243 Page 1: ROAD   CLOSED   AHEAD Page 2: FOLLOW   DETOUR CMS 64-W4; I-64 WB, 0.4 mi. prior to Exit 250B Page 1: ACCIDENT   ROAD CLOSED   AT EXIT 243 Page 2: USE   ALTERNATE   ROUTE

#### **COORDINATING AGENCIES**

VDOT TOC - Hampton Roads	James City County Emergency Communications	
VDOT - Williamsburg Residency	York-Poquoson-Williamsburg ECC	
Virginia State Police – Division 5		

Intersection	Operated By	Control Type*	Operation Type**
Rte 143 (Merrimac Trail) @ Ramp to Rte 199 (Humelsine Pkwy) EB	VDOT	Remote	
Rte 143 (Merrimac Trail) @ Rte 641 (Penniman Rd)	VDOT	Remote	
Rte 143 (Merrimac Trail) @ James York Plaza Entrance	VDOT	Remote	
Rte 143 (Merrimac Trail) @ Rte 162 (2nd St)	VDOT	Remote	
US 60 / Rte 5 (Capitol Landing Rd) @ Rte 162 (2nd St)	VDOT	Remote	
Rte 143 (Merrimac Trail ) @ Rte 132	VDOT	Remote	
Rte 143 (Merrimac Trail ) @ Rochambeau Dr	VDOT	Remote	

<sup>\*</sup> Control Type: Remote or On-Site

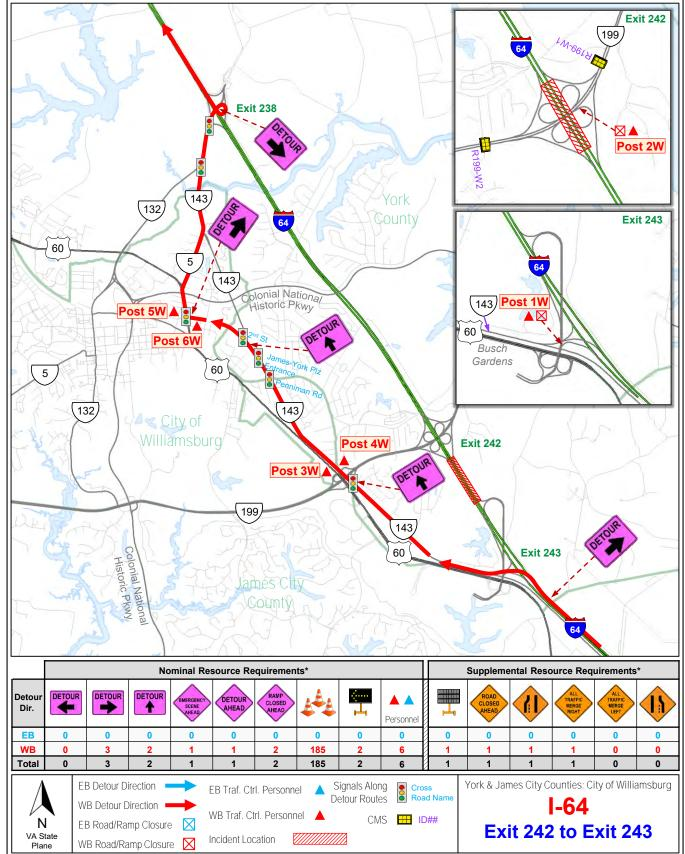
<sup>\*\*</sup> C = Coordinated; U = Uncoordinated; TBC = Time-Base Coordinated







Sheet 2 of 2









# THORSE TO THE TOTAL TOTA

#### **I-81 SOUTHBOUND**

#### TRAFFIC CONTROL POSTS

Post 1S – Facilitate left-turn traffic from Rte 627 (Reliance Rd) NB onto US 11 (Valley Pk) SB

Post 2S – Manage traffic at indicated location on map

#### DETOUR ROUTING INSTRUCTIONS (From I-81 SB)\*\*\*

- Take Exit 302 to Rte 627 (Reliance Rd) NB
- Continue along Rte 627 (Reliance Rd) for 0.4 mi.
- Turn LEFT onto US 11 (Main St) SB
- Continue along US 11 (Main St/Valley Pk) for 4.0 mi.
- Turn RIGHT onto I-81 SB access ramp

#### DETOUR ROUTING INSTRUCTIONS (I-66 WB to I-81 SB)\*\*\*

- Take Exit 1B and merge onto I-81 North
- Continue along I-81 for 2.0 mi.
- Take exit 302 then turn LEFT onto Rte 627 (Reliance Rd) WB
- Continue along Reliance Rd for 0.5 mi.
- Turn LEFT onto US 11 (Main St)
- Continue along US 11 (Main St/Valley Pk) for 4 mi.
- Turn RIGHT onto I-81 SB access ramp

#### \*\*\*DETOURS OCCUR SIMULTANEOUSLY

#### CHANGEABLE MESSAGE SIGNS\*\*\*\*

PCMS; I-81 SB, 1.0 mi. prior to Exit 302 Page 1: ROAD | CLOSED | AHEAD Page 2: FOLLOW | DETOUR

CMS ST-I-81 S 305; I-81 SB at MM 305.6

Page 1: ACCIDENT | ROAD CLOSED | AT EXIT 302

Page 2: DETOUR | AHEAD

PCMS; I-81 SB, 1.0 mi. prior to Exit 313 Page 1: ROAD | CLOSED | AT EX302

Page 2: USE | ALT | ROUTE
PCMS; I-66 WB, 1.0 mi. prior to 1B
Page 1: ROAD | CLOSED | AHEAD
Page 2: FOLLOW | DETOUR

PCMS; I-66 WB, 3.0 mi. prior to Exit 1B Page 1: ACCIDENT | I-81 S | CLOSED Page 2: DETOUR | USE | I-81 N

#### **I-81 NORTHBOUND**

## TRAFFIC CONTROL POSTS

Post 1N – Close ramp indicated on map and facilitate leftturn traffic from I-81 NB off-ramp onto US 11 (Valley Pk) NB

Post 2N – Facilitate left-turn traffic from Rte 627 (Reliance Rd) SB onto I-81 NB access ramp

#### DETOUR ROUTING INSTRUCTIONS (From I-81 NB)\*\*\*

- Take Exit 298 to US 11 (Valley Pk) NB
- Continue along US 11 (Valley Pk) for 4.2 mi.
- Turn RIGHT onto Rte 627 (Reliance Rd) SB
- Continue along Rte 627 (Reliance Rd) for 0.5 mi.
- Turn LEFT onto I-81 NB access ramp

#### DETOUR ROUTING INSTRUCTIONS (I-81 NB to I-66 EB)\*\*\*

- Take Exit 298 to US 11 (Valley Pk) NB
- Continue along US 11 (Valley Pk/Main St) for 4.0 mi.
- Turn RIGHT onto Rte 627 (Reliance Rd) SB
- Continue along Rte 627 (Reliance Rd) for 0.5 mi.
- Turn RIGHT onto I-81 SB access ramp
- Continue on I-81 SB and follow signs to I-66 East

#### \*\*\* DETOURS OCCUR SIMULTANEOUSLY

#### CHANGEABLE MESSAGE SIGNS\*\*\*\*

PCMS; I-81 NB, 1.0 mi. prior to Exit 298
Page 1: ROAD | CLOSED | AHEAD
Page 2: FOLLOW | DETOUR

PCMS; I-81 NB, 2.0 mi. prior to Exit 296
Page 1: ACCIDENT | ROAD | CLOSED

Page 2: DETOUR | AHEAD

CMS ST-I-81 N 287; I-81 NB at MM 287.0

Page 1: ACCIDENT | ROAD CLOSED | AT EXIT 298

Page 2: TO I-66 EAST | USE | EXIT 298 PCMS; Rte 627 EB, 1000 ft prior to I-81 SB ramp

Page 1: TO I-66 | USE | I-81 S Page 2: RIGHT | EXIT | AHEAD







## **COORDINATING AGENCIES**

VDOT TOC, Staunton	Warren County ECC	Winchester DPW
VSP Division 2	Shenandoah County ECC	Northern Virginia PSTOC
Frederick County ECC	Winchester ECC	

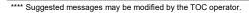
Intersection	Operated By	Control Type*	Operation Type**
US 11 (Stover Ave) @ Holiday St	VDOT	Remote	С
US 55 (E King St) @ US 11 (Massanutten St)	VDOT	Remote	С
US 55 (Strasburg Rd) @ US 340 / US 522 (Winchester Rd)	VDOT	Remote	С
US 340 / US 522 (Winchester Rd) @ E Duck St	VDOT	Remote	С
US 340 / US 522 (Winchester Rd) @ I-66 EB (on/off ramp)	VDOT	Remote	С
US 522 (Winchester Rd) @ I-66 WB (on/off ramp)	VDOT	Remote	С

<sup>\*</sup> Control Type: Remote or On-Site



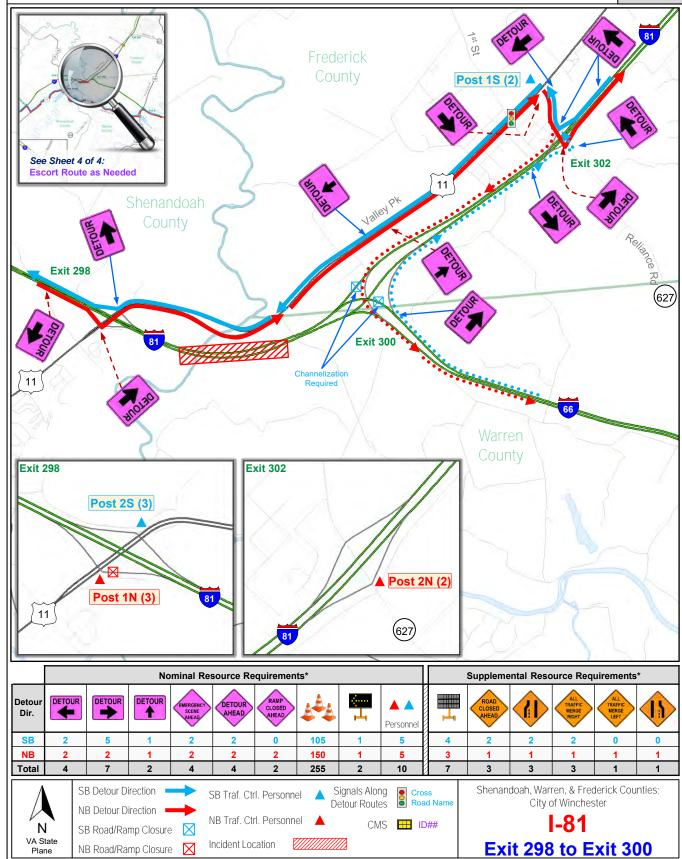






<sup>\*\*</sup> C = Coordinated; U = Uncoordinated; TBC = Time-Base Coordinated

Sheet 3 of 4









CMS

**Ⅲ** ID##



**Exit 298 to Exit 300** 





Ν

VA State

Plane

SB Road/Ramp Closure

NB Road/Ramp Closure

NB Traf. Ctrl. Personnel

Incident Location

Sheet 1 of 5

#### **I-81 SOUTHBOUND**

#### TRAFFIC CONTROL POSTS

- Post 1S Close ramp indicated on map
- Post 2S Facilitate left-turn traffic from Rte 627 (Reliance Rd) NB onto US 11 (Valley Pk) SB
- Post 3S Manage traffic from US 11 SB onto I-81 SB access ramp
- Post 4S Facilitate left-turn traffic from Rte 651 (Mt Olive Rd) WB onto I-81 SB access ramp
- Posts 5S-7S Manage traffic at indicated intersections on map

# I-81 NORTHBOUND

TRAFFIC CONTROL POSTS

- Post 1N Close ramp indicated on map and facilitate leftturn traffic from I-81 NB off-ramp onto US 11 (Valley Pk) NB
- Post 2N Facilitate left-turn traffic from Rte 627 (Reliance Rd) SB onto I-81 NB access ramp
- Post 3N Manage traffic at I-81 NB off ramp and Rte 651 (Mt. Olive Rd)
- Post 4N Facilitate left-turn traffic from Rte 651 (Mt Olive Rd) EB onto US 11 (Old Valley Pk) NB
- Post 5N Close ramp indicated on map; manage traffic at the intersection of US 522 and I-66 WB off ramp
- Post 6N Facilitate left-turn traffic from US 340 / US 522 SB onto I-66 EB access ramp
- Post 7N Facilitate left-turn traffic from I-81 SB off-ramp onto US 17 / US 50 EB
- Posts 8N-9N Manage traffic at indicated intersections on map
- Post 10N Facilitate left-turn traffic from US 55 (Strasburg Rd) EB onto US 340/US 522 (Winchester Rd) NB

#### **DETOUR ROUTING INSTRUCTIONS (From I-81 SB)\*\*\***

- Take Exit 302 to Rte 627 (Reliance Rd) NB
- Continue along Rte 627 (Reliance Rd) for 0.4 mi.
- Turn LEFT onto US 11 (Valley Pk) SB
- Continue along US 11 (Valley Pk) for 4.0 mi.
- Turn RIGHT onto I-81 SB access ramp

#### DETOUR ROUTING INSTRUCTIONS (I-66 WB to I-81 SB)\*\*\*

- Take Exit 6 to US 340 (Winchester Rd) SB
- Continue along US 340 (Winchester Rd) for 1.2 mi.
- Turn RIGHT onto US 55 (Strasburg Rd) WB
- Continue along US 55 (Strasburg Rd) for 10.2 mi.
- US 55 (Strasburg Rd) becomes US 11 (Valley Pk); continue along US 11 (Valley Pk) SB for 4.8 mi.
- Turn RIGHT onto Rte 651 (Mt Olive Rd) WB
- Continue along Rte 651 (Mt Olive Rd) for 1.0 mi.
- Turn LEFT for the I-81 SB access ramp

# DETOUR ROUTING INSTRUCTIONS (I-66 WB to I-81 NB)\*\*\*

- Take Exit 6 to US 340 / US 522 (Stonewall Jackson Hwy) NB
- Continue along US 340 / US 522 (Stonewall Jackson Hwy) for 7.4 mi.
- US 340 / US 522 (Stonewall Jackson Hwy) becomes
   US 522 (Front Royal Pk); continue along US 522
   (Front Royal Pk) NB for 7.4 mi.
- Proceed STRAIGHT for the I-81 NB access ramp

# \*\*\*DETOURS OCCUR SIMULTANEOUSLY

## DETOUR ROUTING INSTRUCTIONS (From I-81 NB)\*\*\*

- Take Exit 298 to US 11 (Valley Pk) NB
- Continue along US 11 (Valley Pk) for 4.2 mi.
- Turn RIGHT onto Rte 627 (Reliance Rd) SB
- Continue along Rte 627 (Reliance Rd) for 0.5 mi.
- Turn LEFT onto I-81 NB access ramp

#### DETOUR ROUTING INSTRUCTIONS (I-81 NB to I-66 EB)\*\*\*

- Take Exit 291 to Rte 651 (Mt Olive Rd) EB
- Continue along Rte 651 (Mt Olive Rd) for 0.8 mi.
- Turn LEFT onto US 11 (Valley Pk) NB
- Continue along US 11 (Valley Pk) for 4.8 mi.
- US 11 (Valley Pk) becomes US 55 (Strasburg Rd);
   continue along US 55 (Strasburg Rd) EB for 10.2 mi.
- Turn LEFT onto US 340 (Winchester Rd) NB
- Continue along US 340 (Winchester Rd) for 1.0 mi.
- Turn RIGHT for the I-66 EB access ramp

## DETOUR ROUTING INSTRUCTIONS (I-81 SB to I-66 EB)\*\*\*

- Take Exit 313 for US 17 / US 50 EB
- Continue along US 17 / US 50 for 0.2 mi.
- Turn RIGHT onto US 522 (Front Royal Pk) SB
- Continue along US 522 (Front Royal Pk) for 7.4 mi.
- US 522 (Front Royal Pk) becomes US 340 / US 522 (Stonewall Jackson Hwy); continue along US 340 / US 522 (Stonewall Jackson Hwy) SB for 7.6 mi.
- Turn LEFT for the I-66 EB access ramp

\*\*\* DETOURS OCCUR SIMULTANEOUSLY









Sheet 2 of 5

#### **I-81 SOUTHBOUND**

## CHANGEABLE MESSAGE SIGNS\*\*\*\*

PCMS; I-81 SB, 1.0 mi. prior to Exit 302 Page 1: ROAD | CLOSED | AHEAD Page 2: FOLLOW | DETOUR

CMS ST-I-81 S 305; I-81 SB at MM 305.6

Page 1: ACCIDENT | ROAD CLOSED | AT EXIT 302

Page 2: DETOUR | AHEAD

PCMS; I-81 SB, 2.0 mi. prior to Exit 313 Page 1: ROAD | CLOSED | AT EX302

Page 2: USE | ALT | ROUTE

PCMS; I-66 WB, 0.5 mi. prior to Exit 6
Page 1: USE | US340 S | TO I-81S
Page 2: USE | US340 N | TO I-81N
PCMS; I-66 WB, 1.0 mi. prior to Exit 6
Page 1: ROAD | CLOSED | AHEAD
Page 2: FOLLOW | DETOUR
PCMS; I-66 WB, 5.0 mi. prior to Exit 6

Page 1: ACCIDENT | I-81 | CLOSED

Page 2: DETOUR | AHEAD

#### **I-81 NORTHBOUND**

CHANGEABLE MESSAGE SIGNS\*\*\*\*

PCMS; I-81 NB, 1.0 mi. prior to Exit 298

Page 1: ROAD | CLOSED | AHEAD

Page 2: FOLLOW | DETOUR

PCMS; I-81 NB, 2.0 mi. prior to Exit 296
Page 1: ACCIDENT | ROAD | CLOSED

Page 2: DETOUR | AHEAD

CMS ST-I-81 N 287; I-81 NB at MM 287.0

Page 1: ACCIDENT | ROAD CLOSED | AT EXIT 298

Page 2: USE | EXIT 291 | TO I-66 EAST PCMS; I-81 NB, 2.0 mi. prior to Exit 291 Page 1: I-81 | CLOSED | AT EX298 Page 2: USE | EXIT 291 | TO I-66E

#### **COORDINATING AGENCIES**

VDOT TOC, Staunton	Warren County ECC	Winchester DPW
VSP Division 2	Shenandoah County ECC	VDOT PSTOC - Northern Virginia
Frederick County ECC	Winchester ECC	

Intersection	Operated By	Control	Operation
US 11 (Valley Pk) @ 1st St	VDOT	Type* On-Site	Type**
US 11 (Stover Ave) @ Holiday St	VDOT	Remote	C
US 55 (E King St) @ US 11 (Massanutten St)	VDOT	Remote	С
US 55 (Strasburg Rd) @ US 340 (N Shenandoah Ave)	VDOT	Remote	С
US 522 (Winchester Rd) @ E Duck St	VDOT	Remote	С
US 522 (Winchester Rd) @ I-66 EB (on/off ramp)	VDOT	Remote	С
US 522 (Winchester Rd) @ I-66 WB (on/off ramp)	VDOT	Remote	С
US 522 (Winchester Rd) @ County Club Rd	VDOT	Remote	С
US 522 (Winchester Rd) @ Rte 627 (Reliance Rd)	VDOT	On-Site	U
US 522 (Winchester Rd) @ Shadows Dr	VDOT	On-Site	U
US 522 (Winchester Rd) @ Toray Dr	VDOT	On-Site	U
US 522 (Winchester Rd) @ Fairground Rd	VDOT	Remote	U
US 522 (Winchester Rd) @ Lake Frederick Dr	VDOT	On-Site	U
US 522 (Winchester Rd) @ US 340 (Lord Fairfax Hwy)	VDOT	On-Site	U
US 522 (Winchester Rd) @ Maranto Manor Dr	VDOT	On-Site	U
US 522 (Winchester Rd) @ Tasker Rd	VDOT	On-Site	U
US 522 (Winchester Rd) @ Macedonia Church Rd	VDOT	On-Site	U

<sup>\*</sup> Control Type: Remote or On-Site

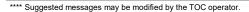
<sup>\*\*</sup> C = Coordinated; U = Uncoordinated; TBC = Time-Base Coordinated











Sheet 3 of 5

## SIGNALS ALONG DETOUR ROUTES (CONT.)

Intersection	Operated By	Control Type*	Operation Type**
US 522 (Winchester Rd) @ Justes Dr	VDOT	Remote	С
US 522 (Winchester Rd) @ Papermill Rd	VDOT	Remote	С
US 522 (Winchester Rd) @ Airport Rd	VDOT	On-Site	U
US 522 (Winchester Rd) @ Costello Dr	VDOT	Remote	С
US 522 (Winchester Rd) @ Delco Plaza	VDOT	Remote	С
US 522 (Winchester Rd) @ US 17 / US 50 (Millwood Pk)	VDOT	Remote	С
I-81 SB (on/off ramp) @ US 17 (Millwood Ave)	VDOT	Remote	С

<sup>\*</sup> Control Type: Remote or On-Site

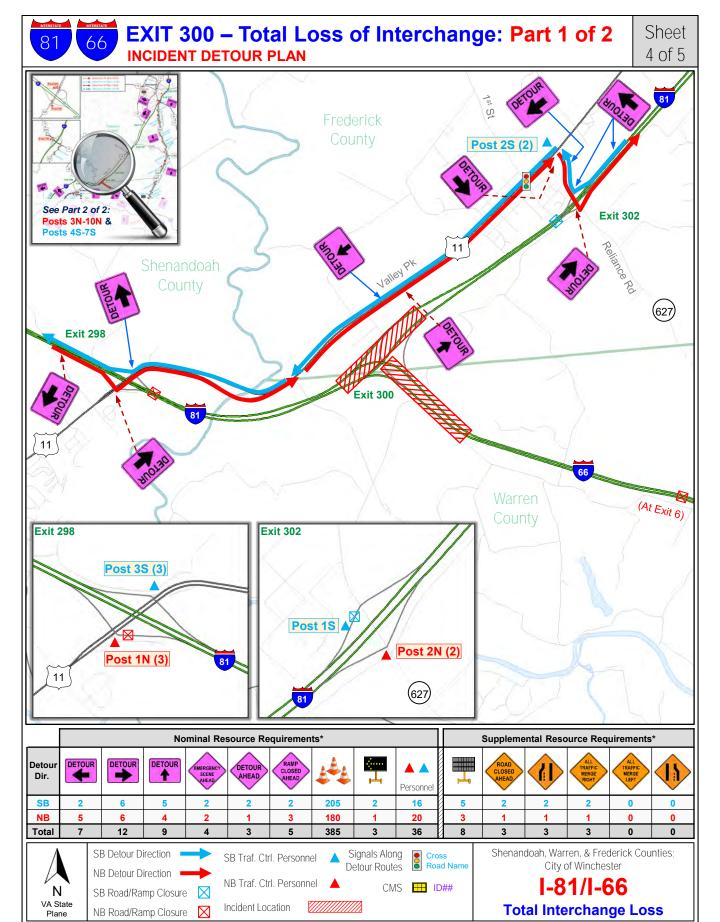








<sup>\*\*</sup> C = Coordinated; U = Uncoordinated; TBC = Time-Base Coordinated









EXIT 300 - Total Loss of Interchange: Part 2 of 2 Sheet **INCIDENT DETOUR PLAN** 5 of 5 Post 5N (2) Wincheste 50 Post 5S (3) Post 4S (3) Exit 315 **Exit 313** DETOUR Post 3N (2) 522 (651) 37 Exit 6 50 **Exit 291** 17 **Exit 310** Post 8N (2) Post 6S (2) Exit 307 Post 9N (2 340 50 522 **Exit 313** 48 **Exit 302** DETOUR 55 **Exit 296** Exit 300 **Exit 298** Strasburg **Exit 291** ost 4N (3) 11 Front Royal Detour from I-81 SB to I-66 EB Detour from I-66 WB to I-81 NB Detour from I-81 NB to I-66 EB 340 Detour from I-66 WB to I-81 SB 522 SB Detour Direction Shenandoah, Warren, & Frederick Counties; SB Traf. Ctrl. Personnel City of Winchester **Detour Routes** NB Detour Direction NB Traf. Ctrl. Personnel I-81/I-66 CMS **Ⅲ** ID## Ν SB Road/Ramp Closure VA State Incident Location **Total Interchange Loss** NB Road/Ramp Closure Plane







## I-81 SOUTHBOUND

## TRAFFIC CONTROL POSTS

Post 1S - Close ramp indicated on map

Post 2S – Facilitate left-turn traffic from Rte 627 (Reliance Rd) NB onto US 11 (Valley Pk) SB

Post 3S – Manage traffic from US 11 SB onto I-81 SB access ramp

Post 4S – Facilitate left-turn traffic from I-81 SB off-ramp onto US 17 / US 50 EB

Post 5S-7S – Manage traffic at indicated locations on map Post 8S – Facilitate left-turn traffic from US 340 / US 522 SB onto I-66 EB access ramp

#### DETOUR ROUTING INSTRUCTIONS (From I-81 SB)\*\*\*

- Take Exit 302 to Rte 627 (Reliance Rd) NB
- Continue along Rte 627 (Reliance Rd) for 0.4 mi.
- Turn LEFT onto US 11 (Valley Pk) SB
- Continue along US 11 (Valley Pk) for 4.0 mi.
- Turn RIGHT onto I-81 SB access ramp

#### DETOUR ROUTING INSTRUCTIONS (To I-66 EB)\*\*\*

- Take Exit 313 for US 17 / US 50 EB
- Continue along US 17 / US 50 for 0.2 mi.
- Turn RIGHT onto US 522 (Front Royal Pk) SB
- Continue along US 522 (Front Royal Pk) for 7.4 mi.
- US 522 (Front Royal Pk) becomes US 340 / US 522 (Stonewall Jackson Hwy); continue along US 340 / US 522 (Stonewall Jackson Hwy) SB for 7.6 mi.
- Turn LEFT for the I-66 EB access ramp

#### \*\*\*DETOURS OCCUR SIMULTANEOUSLY

#### CHANGEABLE MESSAGE SIGNS\*\*\*\*

PCMS; I-81 SB, 1.0 mi. prior to Exit 302
Page 1: ROAD | CLOSED | AHEAD

Page 2: FOLLOW | DETOUR

CMS ST-I-81 S 305; I-81 SB at MM 305.6

Page 1: ACCIDENT | ROAD CLOSED | AT EXIT 302

Page 2: DETOUR | AHEAD

PCMS; I-81 SB, 2.0 mi. prior to Exit 313
Page 1: ROAD | CLOSED | AT EX302
Page 2: TO I-66 | USE | EXIT 313

## **I-81 NORTHBOUND**

## TRAFFIC CONTROL POSTS

Post 1N – Facilitate left-turn traffic from I-81 NB off-ramp onto US 11 (Valley Pk) NB

Post 2N – Facilitate left-turn traffic from Rte 627 (Reliance Rd) SB onto I-81 NB access ramp

Post 3N-5N – Manage traffic at indicated locations on map

#### DETOUR ROUTING INSTRUCTIONS (From I-81 NB)\*\*\*

- Take Exit 298 to US 11 (Valley Pk) NB
- Continue along US 11 (Valley Pk) for 4.2 mi.
- Turn RIGHT onto Rte 627 (Reliance Rd) SB
- Continue along Rte 627 (Reliance Rd) for 0.5 mi.
- Turn LEFT onto I-81 NB access ramp

#### DETOUR ROUTING INSTRUCTIONS (From I-66 WB)\*\*\*

- Take Exit 6 to US 340 / US 522 (Stonewall Jackson Hwy) NB
- Continue along US 340 / US 522 (Stonewall Jackson Hwy) for 7.4 mi.
- US 340 / US 522 (Stonewall Jackson Hwy) becomes
   US 522 (Front Royal Pk); continue along US 522
   (Front Royal Pk) NB for 7.4 mi.
- Proceed STRAIGHT for the I-81 NB access ramp

#### \*\*\* DETOURS OCCUR SIMULTANEOUSLY

#### CHANGEABLE MESSAGE SIGNS\*\*\*\*

PCMS; I-81 NB, 1.0 mi. prior to Exit 300

Page 1: ROAD | CLOSED | AHEAD

Page 2: FOLLOW | DETOUR

PCMS; I-81 NB, 2.0 mi. prior to Exit 298

Page 1: ACCIDENT | ROAD | CLOSED

Page 2: TO I-81N | USE | EXIT 298

CMS ST-I-81 N 287; I-81 NB at MM 287.0

Page 1: ACCIDENT | ROAD CLOSED | AT EXIT 300

Page 2: TO I-81N | USE EXIT 298 | TO US 11 N

PCMS; I-66 WB, 2.0 mi. prior to Exit 6


Page 1: ACCIDENT | I-81 N | CLOSED

Page 2: TO I-81N | USE | US 340 N









## **COORDINATING AGENCIES**

VDOT TOC, Staunton	Warren County ECC	Winchester DPW
VSP Division 2	Shenandoah County ECC	Northern Virginia PSTOC
Frederick County ECC	Winchester ECC	

Intersection	Operated By	Control Type*	Operation Type**
US 11 (Valley Pk) @ 1st St	VDOT	On-Site	U
US 522 (Winchester Rd) @ I-66 EB (on/off ramp)	VDOT	Remote	С
US 522 (Winchester Rd) @ I-66 WB (on/off ramp)	VDOT	Remote	С
US 522 (Winchester Rd) @ County Club Rd	VDOT	Remote	С
US 522 (Winchester Rd) @ Rte 627 (Reliance Rd)	VDOT	On-Site	U
US 522 (Winchester Rd) @ Shadows Dr	VDOT	On-Site	U
US 522 (Winchester Rd) @ Toray Dr	VDOT	On-Site	U
US 522 (Winchester Rd) @ Fairground Rd	VDOT	Remote	U
US 522 (Winchester Rd) @ Lake Frederick Dr	VDOT	On-Site	U
US 522 (Winchester Rd) @ US 340 (Lord Fairfax Hwy)	VDOT	On-Site	U
US 522 (Winchester Rd) @ Maranto Manor Dr	VDOT	On-Site	U
US 522 (Winchester Rd) @ Tasker Rd	VDOT	On-Site	U
US 522 (Winchester Rd) @ Macedonia Church Rd	VDOT	On-Site	U
US 522 (Winchester Rd) @ Justes Dr	VDOT	Remote	С
US 522 (Winchester Rd) @ Papermill Rd	VDOT	Remote	С
US 522 (Winchester Rd) @ Airport Rd	VDOT	On-Site	U
US 522 (Winchester Rd) @ Costello Dr	VDOT	Remote	С
US 522 (Winchester Rd) @ Delco Plaza	VDOT	Remote	С
US 522 (Winchester Rd) @ US 17 / US 50 (Millwood Pk)	VDOT	Remote	С
I-81 SB (on/off ramp) @ US 17 (Millwood Ave)	VDOT	Remote	С

<sup>\*</sup> Control Type: Remote or On-Site



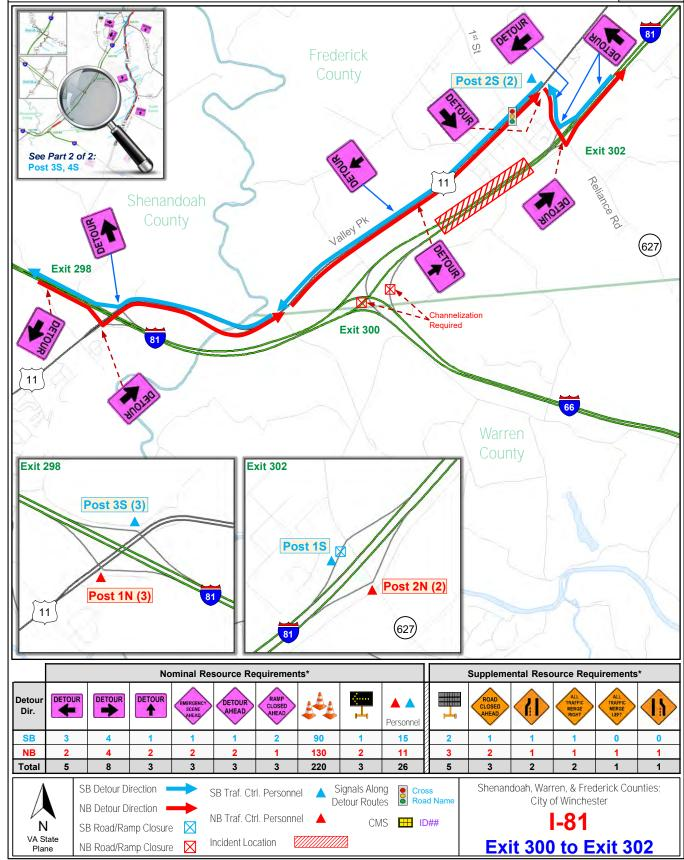






<sup>\*\*</sup> C = Coordinated; U = Uncoordinated; TBC = Time-Base Coordinated

Sheet 3 of 4










# BETWEEN EXIT 300 & EXIT 302: Part 2 of 2

**INCIDENT DETOUR PLAN** 

Sheet 4 of 4









## **I-81 SOUTHBOUND**

#### TRAFFIC CONTROL POSTS

Post 1S – Close ramp indicated on map and manage traffic at ramp location

Post 2S – Manage traffic at indicated location on map

Post 3S-5S - Close ramp indicated on map

Post 6S - Manage traffic at indicated location on map

#### **DETOUR ROUTING INSTRUCTIONS**

- Take Exit 317 to Rte 37 (Martinsburg Pk) SB
- Continue along Rte 37 for 9.3 mi.
- Take RIGHT exit for I-81 SB access ramp

#### CHANGEABLE MESSAGE SIGNS\*\*\*\*

PCMS; I-81 SB, 1.0 mi. prior to Exit 317 Page 1: ROAD | CLOSED | AHEAD Page 2: FOLLOW | DETOUR

CMS ST-I-81 S 323; I-81 SB at MM 323.0

Page 1: ACCIDENT | ROAD CLOSED | AT EXIT 317

Page 2: DETOUR | AHEAD

## **I-81 NORTHBOUND**

#### TRAFFIC CONTROL POSTS

Post 1N – Close ramp indicated on map and facilitate leftturn traffic from I-81 NB off-ramp onto Rte 37 NB

Post 2N – Facilitate left-turn traffic from US 11 (Martinsburg Pk) NB onto I-81 NB access ramp

#### **DETOUR ROUTING INSTRUCTIONS**

- Take Exit 310 to Rte 37 NB
- Continue along Rte 37 for 9.5 mi.
- Rte 37 becomes US 11 (Martinsburg Pk); continue along US 11 (Martinsburg Pk) NB for 0.1 mi.
- Turn LEFT onto I-81 NB access ramp

#### CHANGEABLE MESSAGE SIGNS\*\*\*\*

PCMS; I-81 NB, 1.0 mi. prior to Exit 310 Page 1: ROAD | CLOSED | AHEAD Page 2: FOLLOW | DETOUR

CMS ST-I-81 N 301.9; I-81 NB at MM 301.9

Page 1: ACCIDENT | ROAD CLOSED | AT EXIT 310

Page 2: USE | ALTERNATE | ROUTE

#### **COORDINATING AGENCIES**

VDOT TOC, Staunton	Winchester ECC	
VSP Division 2	Winchester DPW	
Frederick County ECC		

Intersection	Operated By	Control Type*	Operation Type**
I-81 SB (on/off ramp) @ Rte 37	VDOT	Remote	С
I-81 NB (on/off ramp) @ Rte 37	VDOT	Remote	С
US 11/Rte 37 (Martinsburg Pk) @ Crown Ln	VDOT	Remote	С
US 11/Rte 37 (Martinsburg Pk) @ Welltown Rd	VDOT	Remote	С
I-81 SB (on/off-ramp) @ US 11/Rte 37 (Martinsburg Pk)	VDOT	Remote	С
I-81 NB (off-ramp) @ US 11 (Martinsburg Pk)	VDOT	Remote	С
I-81 NB (on-ramp) @ US 11 (Martinsburg Pk)	VDOT	Remote	С
I-81 NB (off-ramp) @ US 11 (Martinsburg Pk)	VDOT	Remote	С

<sup>\*</sup> Control Type: Remote or On-Site








<sup>\*\*</sup> C = Coordinated; U = Uncoordinated; TBC = Time-Base Coordinated

Sheet 2 of 2









## **I-81 SOUTHBOUND**

#### TRAFFIC CONTROL POSTS

Post 1S – Close ramp indicated on map and manage traffic at ramp location

Post 2S - Manage traffic at indicated location on map

Post 3S-5S - Close ramp indicated on map

Post 6S - Manage traffic at indicated location on map

#### **DETOUR ROUTING INSTRUCTIONS**

- Take Exit 317 to Rte 37 (Martinsburg Pk) SB
- Continue along Rte 37 for 9.3 mi.
- Take RIGHT exit for I-81 SB access ramp

#### CHANGEABLE MESSAGE SIGNS\*\*\*\*

PCMS; I-81 SB, 1.0 mi. prior to Exit 317 Page 1: ROAD | CLOSED | AHEAD Page 2: FOLLOW | DETOUR

CMS ST-I-81 S 323; I-81 SB at MM 323.0

Page 1: ACCIDENT | ROAD CLOSED | AT EXIT 317

Page 2: DETOUR | AHEAD

## **I-81 NORTHBOUND**

#### TRAFFIC CONTROL POSTS

Post 1N - Close ramp indicated on map and facilitate leftturn traffic from I-81 NB off-ramp onto Rte 37 NB

Post 2N - Close ramp indicated on map

Post 3N – Facilitate left-turn traffic from US 11 (Martinsburg Pk) NB onto I-81 NB access ramp

#### **DETOUR ROUTING INSTRUCTIONS**

- Take Exit 310 to Rte 37 NB
- Continue along Rte 37 for 9.5 mi.
- Rte 37 becomes US 11 (Martinsburg Pk); continue along US 11 (Martinsburg Pk) NB for 0.1 mi.
- Turn LEFT onto I-81 NB access ramp

#### CHANGEABLE MESSAGE SIGNS\*\*\*\*

PCMS; I-81 NB, 1.0 mi. prior to Exit 310 Page 1: ROAD | CLOSED | AHEAD Page 2: FOLLOW | DETOUR

CMS ST-I-81 N 301.9; I-81 NB at MM 301.9

Page 1: ACCIDENT | ROAD CLOSED | AT EXIT 310

Page 2: USE | ALTERNATE | ROUTE

#### COORDINATING AGENCIES

	VDOT TOC, Staunton	Winchester ECC	
	VSP Division 2	Winchester DPW	
١	Frederick County ECC		

Intersection	Operated By	Control Type*	Operation Type**
I-81 SB (on/off ramp) @ Rte 37	VDOT	Remote	С
I-81 NB (on/off ramp) @ Rte 37	VDOT	Remote	С
US 11/Rte 37 (Martinsburg Pk) @ Crown Ln	VDOT	Remote	С
US 11/Rte 37 (Martinsburg Pk) @ Welltown Rd	VDOT	Remote	С
I-81 SB (on/off-ramp) @ US 11/Rte 37 (Martinsburg Pk)	VDOT	Remote	С
I-81 NB (off-ramp) @ US 11 (Martinsburg Pk)	VDOT	Remote	С
I-81 NB (on-ramp) @ US 11 (Martinsburg Pk)	VDOT	Remote	С
I-81 NB (off-ramp) @ US 11 (Martinsburg Pk)	VDOT	Remote	С


<sup>\*</sup> Control Type: Remote or On-Site







<sup>\*\*</sup> C = Coordinated; U = Uncoordinated; TBC = Time-Base Coordinated









Sheet 1 of 2

## **I-64 EASTBOUND I-64 WESTBOUND** TRAFFIC CONTROL POSTS TRAFFIC CONTROL POSTS Post 1E – Facilitate left-turn traffic from Rte 607 (Croaker NONE Rd) SB onto US 60 (Richmond Rd) Post 2E - Close ramp indicated on map **DETOUR ROUTING INSTRUCTIONS DETOUR ROUTING INSTRUCTIONS** • Take Exit 231A for Rte 607 (Croaker Rd) toward NONE Norge • Continue along Rte 607 (Croaker Rd) for 1.0 mi. • Turn LEFT onto US 60 (Richmond Rd) EB • Continue along US 60 (Richmond Rd) for 3.1 mi. • Turn RIGHT to merge onto Rte 199 (Humelsine Pkwy) WB towards I-64 • Continue along Rte 199 (Humelsine Pkwy) for • Take RIGHT onto the ramp to I-64 EB CHANGEABLE MESSAGE SIGNS\*\*\*\* CHANGEABLE MESSAGE SIGNS\*\*\*\* PCMS; I-64 EB, 1.0 mi. prior to Exit 231 NONE Page 1: ROAD | CLOSED | AHEAD Page 2: FOLLOW | DETOUR PCMS; I-64 EB, 1.0 mi. prior to Exit 227 Page 1: ACCIDENT | ROAD | CLOSED Page 2: DETOUR | AHEAD

#### COORDINATING AGENCIES

VDOT TOC - Hampton Roads	James City County Emergency	
VDOT TOC - Hampton Roads	Communications	
VDOT - Williamsburg Residency	York-Poquoson-Williamsburg ECC	
Virginia State Police – Division 5		

Intersection	Operated By	Control Type*	Operation Type**
US 60 (Richmond Rd) @ Ramp to Rte 199 NB	VDOT	Remote	
US 60 (Richmond Rd) @ Ramp to Rte 199 SB	VDOT	Remote	
US 60 (Richmond Rd) @ Rte 614 (Centerville Rd)	VDOT	Remote	
US 60 (Richmond Rd) @ Rte 646 (Lightfoot Rd)	VDOT	Remote	
US 60 (Richmond Rd) @ East Entrance to Williamsburg Pottery	VDOT	Remote	
US 60 (Richmond Rd) @ Colonial Heritage Blvd (West Entrance to Williamsburg Pottery)	VDOT	Remote	
US 60 (Richmond Rd) @ Norge Elementary School Entrance	VDOT	Remote	
US 60 (Richmond Rd) @ Norge Ln	VDOT	Remote	
US 60 (Richmond Rd) @ Rte 607 (Croaker Rd)	VDOT	Remote	
Rte 607 (Croaker Rd) @ Rte 30/Rte 755 (Rochambeau Dr)	VDOT	Remote	


<sup>\*</sup> Control Type: Remote or On-Site

<sup>\*\*</sup> C = Coordinated; U = Uncoordinated; TBC = Time-Base Coordinated















Sheet 1 of 3

I-64 EASTBOUND	I-64 WESTBOUND
TRAFFIC CONTROL POSTS  NONE	TRAFFIC CONTROL POSTS  Post 1W – Close ramp indicated on map Post 2W – Close ramp indicated on map Post 3W – Facilitate left-turn traffic from Rte 199 (Humelsine Pkwy) SB off-ramp onto Rte 603 / US 60 (Richmond Rd) WB  Post 4W – Facilitate left-turn traffic from Rte 30 (Barhamsville Rd) NB onto the I-64 WB access ramp Post 5W – Close ramp indicated on map
DETOUR ROUTING INSTRUCTIONS NONE	<ul> <li>DETOUR ROUTING INSTRUCTIONS</li> <li>Take Exit 234A for Rte 199 (Humelsine Pkwy) WB toward Lightfoot</li> <li>Continue along Rte 199 (Humelsine Pkwy) for 1.6 mi.</li> <li>Take Exit to US 60 (Richmond Rd) toward Lightfoot/Williamsburg</li> <li>Turn LEFT onto US 60 / Rte 603 (Richmond Rd) WB</li> <li>Continue along US 60 (Richmond Rd) for 6.1 mi.</li> <li>Proceed STRAIGHT onto Rte 30 (Barhamsville Rd) NB</li> <li>Continue along Rte 30 (Barhamsville Rd) NB for 1.8 mi.</li> <li>Turn LEFT onto the ramp to I-64 WB</li> </ul>
CHANGEABLE MESSAGE SIGNS**** NONE	CHANGEABLE MESSAGE SIGNS****  CMS 64-W7; I-64 WB, 1.0 mi. prior to Exit 234, MM 235.5  Page 1: ROAD   CLOSED   AHEAD  Page 2: FOLLOW   DETOUR  CMS 64-W6  Page 1: ACCIDENT   ROAD CLOSED   AT EXIT 234  Page 2: USE   ALTERNATE   ROUTE  CMS NEWMANRD  Page 1: ACCIDENT   I-64 W CLOSED   AT EXIT 234  Page 2: DETOUR   USE   RTE 199 W

## **COORDINATING AGENCIES**

VDOT TOC Hampton Boods	James City County Emergency	
VDOT TOC - Hampton Roads	Communications	
VDOT - Williamsburg Residency	York-Poquoson-Williamsburg ECC	
Virginia State Police – Division 5		









Intersection	Operated By	Control Type*	Operation Type**
US 60 (Richmond Rd) @ Ramp to Rte 199 NB	VDOT	Remote	
US 60 (Richmond Rd) @ Ramp to Rte 199 SB	VDOT	Remote	
US 60 (Richmond Rd) @ Rte 614 (Centerville Rd)	VDOT	Remote	
US 60 (Richmond Rd) @ Rte 646 (Lightfoot Rd)	VDOT	Remote	
US 60 (Richmond Rd) @ East Entrance to Williamsburg Pottery	VDOT	Remote	
US 60 (Richmond Rd) @ Colonial Heritage Blvd (West Entrance to Williamsburg Pottery)	VDOT	Remote	
US 60 (Richmond Rd) @ Norge Elementary School Entrance	VDOT	Remote	
US 60 (Richmond Rd) @ Norge Ln	VDOT	Remote	
US 60 (Richmond Rd) @ Rte 607 (Croaker Rd)	VDOT	Remote	
US 60 (Richmond Rd) @ Rte 30 (Barhamsville Rd)	VDOT	Remote	

<sup>\*</sup> Control Type: Remote or On-Site

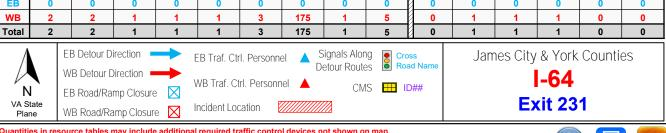








<sup>\*\*</sup> C = Coordinated; U = Uncoordinated; TBC = Time-Base Coordinated









#### **I-64 EASTBOUND**

#### TRAFFIC CONTROL POSTS

Post 1E – Close ramp indicated on map

Post 2E - Close ramp indicated on map

Post 3E – Facilitate left-turn traffic from Rte 607 (Croaker Rd) SB to US 60 (Richmond Rd) EB

#### **DETOUR ROUTING INSTRUCTIONS**

- Take Exit 231A for Rte 607 (Croaker Rd) toward Norge
- Continue along Rte 607 (Croaker Rd) for 1.0 mi.
- Turn LEFT onto US 60 (Richmond Rd)/Rte 603 EB
- Continue along US 60 (Richmond Rd)/Rte 603 for 3.1 mi.
- Turn RIGHT to merge onto Rte 199 (Humelsine Pkwy) WB towards I-64
- Continue along Rte 199 (Humelsine Pkwy) for 1.6 mi.
- Take RIGHT onto the ramp to I-64 EB

#### CHANGEABLE MESSAGE SIGNS\*\*\*\*

PCMS; I-64 EB, 1.0 mi. prior to Exit 231 Page 1: ROAD | CLOSED | AHEAD Page 2: FOLLOW | DETOUR

PCMS; I-64 EB, 1.0 mi. prior to Exit 227 Page 1: ACCIDENT | ROAD | CLOSED

Page 2: USE | ALT | ROUTE

#### **I-64 WESTBOUND**

TRAFFIC CONTROL POSTS

Post 1W – Close ramp indicated on map Post 2W – Close ramp indicated on map

Post 3W – Facilitate left-turn traffic from Rte 199 (Humelsine Pkwy) EB ramp onto US 60 (Richmond Rd)/ Rte 603 WB

## **DETOUR ROUTING INSTRUCTIONS**

- Take Exit 234A for Rte 199 EB toward Lightfoot
- Continue along Rte 199 for 1.5 mi.
- Take Exit to US 60 (Richmond Rd) toward Lightfoot/Williamsburg
- Turn LEFT onto US 60 (Richmond Rd)/Rte 603 WB
- Continue along US 60 (Richmond Rd) for 3.0 mi.
- Turn RIGHT onto Rte 607(Croaker Rd) NB
- Continue along Rte 607 (Croaker Rd) for 1.2 mi.
- Turn RIGHT onto the ramp to I-64 WB

#### CHANGEABLE MESSAGE SIGNS\*\*\*\*

CMS 64-W7; I-64 WB, 1.0 mi. prior to Exit 234, MM 235.5

Page 1: ROAD | CLOSED | AHEAD Page 2: FOLLOW | DETOUR

CMS 64-W5. 64-W6

Page 1: ACCIDENT | ROAD CLOSED | AT EXIT 234

Page 2: USE | ALTERNATE | ROUTE

CMS R132-N, R199-W1, R199-W2

Page 1: ACCIDENT | I-64 W CLOSED | AT EXIT 234

Page 2: USE | ALTERNATE | ROUTE

CMS NEWMANRD

Page 1: ACCIDENT | RAMP TO I-64 W | CLOSED

Page 2: USE | ALTERNATE | ROUTE

## **COORDINATING AGENCIES**

VDOT TOC – Hampton Roads	York-Poquoson-Williamsburg ECC	
VDOT – Williamsburg Residency	James City County Emergency	
	Communications	
Virginia State Police – Division 5		









Intersection	Operated By	Control Type*	Operation Type**
US 60 (Richmond Rd)/Rte 603 @ Ramp to Rte 199 NB	VDOT	Remote	
US 60 (Richmond Rd)/Rte 603 @ Ramp to Rte 199 SB	VDOT	Remote	
US 60 (Richmond Rd)/Rte 603 @ Rte 614 (Centerville Rd)	VDOT	Remote	
US 60 (Richmond Rd)/Rte 603 @ Rte 646 (Lightfoot Rd)	VDOT	Remote	
US 60 (Richmond Rd)/Rte 603 @ East Entrance to Williamsburg Pottery	VDOT	Remote	
US 60 (Richmond Rd)/Rte 603 @ Colonial Heritage Blvd (West Entrance to Williamsburg Pottery)	VDOT	Remote	
US 60 (Richmond Rd)/Rte 603 @ Norge Elementary School Entrance	VDOT	Remote	
US 60 (Richmond Rd)/Rte 603 @ Norge Ln	VDOT	Remote	
US 60 (Richmond Rd)/Rte 603 @ Rte 607 (Croaker Rd)	VDOT	Remote	
US 60 (Richmond Rd)/Rte 30/Rte 603 @ Rte 755 (Rochambeau Dr)	VDOT	Remote	

<sup>\*</sup> Control Type: Remote or On-Site










<sup>\*\*</sup> C = Coordinated; U = Uncoordinated; TBC = Time-Base Coordinated

Sheet 3 of 3









Sheet 1 of 2

I-64 EASTBOUND	I-64 WESTBOUND
TRAFFIC CONTROL POSTS	TRAFFIC CONTROL POSTS
Post 1E – Facilitate thru traffic from I-64 EB off-ramp onto I-64 EB on-ramp	NONE
DETOUR ROUTING INSTRUCTIONS	DETOUR ROUTING INSTRUCTIONS
<ul> <li>Take Exit 234 to Rte 199 (Humelsine Pkwy)/Rte 646</li> <li>Proceed STRAIGHT onto the I-64 EB access ramp</li> </ul>	NONE
CHANGEABLE MESSAGE SIGNS****	CHANGEABLE MESSAGE SIGNS****
CMS 64-E9; I-64 WB, 1.0 mi. prior to Exit 234, MM 233 Page 1: ROAD   CLOSED   AHEAD Page 2: FOLLOW   DETOUR PCMS; I-64 WB, 1.0 mi. prior to Exit 231 Page 1: ACCIDENT   ROAD CLOSED   AT EXIT 234 Page 2: USE   ALT   ROUTE	NONE

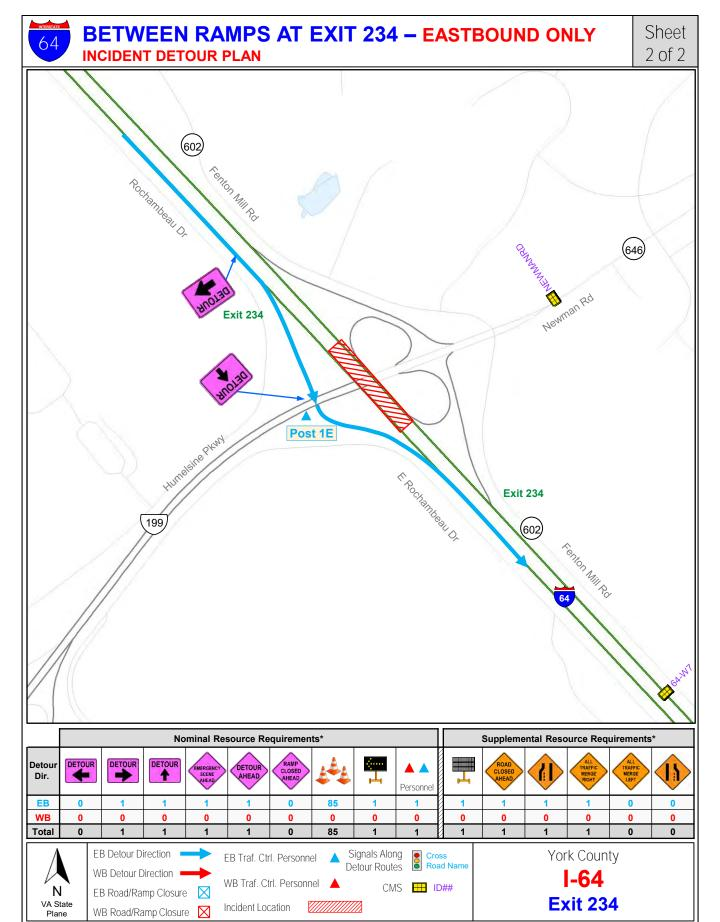
## **COORDINATING AGENCIES**

VDOT TOC - Hampton Roads	York-Poquoson-Williamsburg ECC	
VDOT - Williamsburg Residency		
Virginia State Police – Division 5		















Sheet 1 of 3

I-64 WESTBOUND
TRAFFIC CONTROL POSTS
Post 1W – Facilitate left-turn traffic from the I-64 WB off- ramp onto Rte 143 EB  Post 2W – Close ramp indicated on map  Post 3W – Close ramp indicated on map  Post 4W – Close ramp indicated on map
DETOUR ROUTING INSTRUCTIONS
<ul> <li>Take Exit 238 to Rte 143 EB</li> <li>Turn LEFT onto Rte 143 EB</li> <li>Continue along Rte 143 EB for 0.6 mi.</li> <li>Turn RIGHT onto Rte 132 SB</li> <li>Continue on Rte 132 SB for 1.2 mi.</li> <li>Turn RIGHT onto US 60 (Richmond Rd) WB</li> <li>Continue on US 60 (Richmond Rd) WB for 8.1 mi.</li> <li>Turn RIGHT onto Rte 607 (Croaker Rd) NB</li> <li>Continue on Rte 607 (Croaker Rd) NB for 1.2 mi.</li> <li>Take RIGHT exit for the I-64 WB access ramp</li> </ul>
CHANGEABLE MESSAGE SIGNS****
CMS 64-W6; I-64 WB, 0.4 mi. prior to Exit 234, MM 239 Page 1: ROAD   CLOSED   AHEAD Page 2: FOLLOW   DETOUR CMS 64-W5 Page 1: ACCIDENT   ROAD CLOSED   AT EXIT 238 Page 2: USE   ALTERNATE   ROUTE

## **COORDINATING AGENCIES**

VDOT TOC - Hampton Roads	James City County Emergency Communications	
VDOT - Williamsburg Residency	York-Poquoson-Williamsburg ECC	
Virginia State Police – Division 5		









Sheet 2 of 3

Intersection	Operated By	Control Type*	Operation Type**
Rte 143 (Merrimac Trail) @ E Rochambeau Dr & Ramp to I-64 EB	VDOT		
Rte 143 (Merrimac Trail) @ Rte 132	VDOT		
Rte 132 @ US 60 (Bypass Rd)	VDOT		
US 60 (Bypass Rd) @ Place Ln	VDOT		
US 60 (Bypass Rd) @ Walter Mill Rd	VDOT		
US 60 (Bypass Rd) @ Place Ln & Commons Way	VDOT		
US 60 (Bypass Rd) @ Richmond Rd	VDOT		
US 60 (Richmond Rd) @ High St	VDOT		
US 60 (Richmond Rd) @ Rte 612 (Ironbound Rd)	VDOT		
US 60 (Richmond Rd) @ Gov Berkeley Rd	VDOT		
US 60 (Richmond Rd) @ Airport Rd	VDOT		
US 60 (Richmond Rd) @ Olde Towne Rd	VDOT		
US 60 (Richmond Rd) @ Outlet Mall Entrance #1	VDOT		
US 60 (Richmond Rd) @ Outlet Mall Entrance #2	VDOT		
US 60 (Richmond Rd) @ Ramp to Rte 199 NB	VDOT	Remote	
US 60 (Richmond Rd) @ Ramp to Rte 199 SB	VDOT	Remote	
US 60 (Richmond Rd) @ Rte 614 (Centerville Rd)	VDOT	Remote	
US 60 (Richmond Rd) @ Rte 646 (Lightfoot Rd)	VDOT	Remote	
US 60 (Richmond Rd) @ East Entrance to Williamsburg Pottery	VDOT	Remote	
US 60 (Richmond Rd) @ Colonial Heritage Blvd (West Entrance to Williamsburg Pottery)	VDOT	Remote	
US 60 (Richmond Rd) @ Norge Elementary School Entrance	VDOT	Remote	
US 60 (Richmond Rd) @ Norge Ln	VDOT	Remote	
US 60 (Richmond Rd) @ Rte 607 (Croaker Rd)	VDOT	Remote	
Rte 607 (Croaker Rd) @ Rte 30/Rte 755 (Rochambeau Dr)	VDOT	Remote	

<sup>\*</sup> Control Type: Remote or On-Site



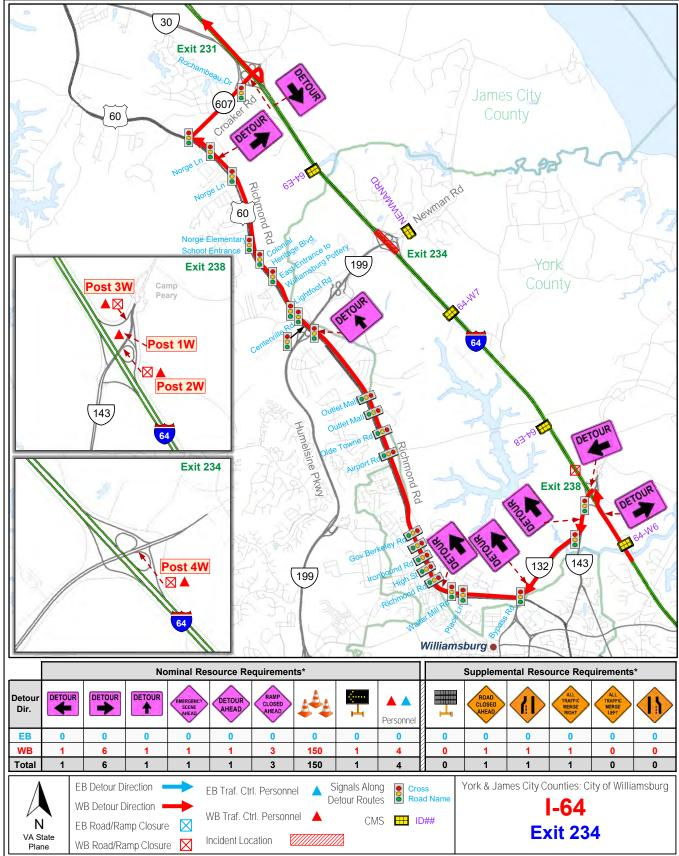






<sup>\*\*</sup> C = Coordinated; U = Uncoordinated; TBC = Time-Base Coordinated

Sheet 3 of 3









Sheet 1 of 2

I-64 EASTBOUND	I-64 WESTBOUND	
TRAFFIC CONTROL POSTS	TRAFFIC CONTROL POSTS	
Post 1E – Facilitate left-turn traffic from Rte 143 EB onto I- 64 EB on-ramp	NONE	
DETOUR ROUTING INSTRUCTIONS	DETOUR ROUTING INSTRUCTIONS	
<ul> <li>Take Exit 238 to Rte 143 (Merrimac Trail) EB towards US 60</li> <li>Continue on Rte 143 (Merrimac Trail) EB for 0.3 mi.</li> <li>Turn LEFT onto the ramp to I-64 EB</li> </ul>	NONE	
CHANGEABLE MESSAGE SIGNS****	CHANGEABLE MESSAGE SIGNS****	
CMS 64-E8; I-64 EB, 1.0 mi. prior to Exit 238 Page 1: ROAD   CLOSED   AHEAD Page 2: FOLLOW   DETOUR CMS 64-E9 Page 1: ACCIDENT   ROAD CLOSED   AT EXIT 238 Page 2: USE   ALTERNATE   ROUTE	NONE	

## **COORDINATING AGENCIES**

VDOT TOC - Hampton Roads	York-Poquoson-Williamsburg ECC	
VDOT - Williamsburg Residency		
Virginia State Police – Division 5		

Intersection	Operated By	Control Type*	Operation Type**
Rte 143 (Merrimac Trial) @ Ramp to I-64 EB	VDOT	Remote	

<sup>\*</sup> Control Type: Remote or On-Site







<sup>\*\*</sup> C = Coordinated; U = Uncoordinated; TBC = Time-Base Coordinated



**Exit 238** 





Incident Location

EB Road/Ramp Closure

WB Road/Ramp Closure

VA State

Plane

I-64 EASTBOUND	I-64 WESTBOUND	
TRAFFIC CONTROL POSTS	TRAFFIC CONTROL POSTS	
NONE	Post 1W – Close ramp indicated on map	
DETOUR ROUTING INSTRUCTIONS	DETOUR ROUTING INSTRUCTIONS	
NONE	Take Exit 242A for Rte 199 WB (Humelsine Pkwy)	
	Continue along Rte 199 WB for 13.1 mi.	
	Take RIGHT exit for the I-64 WB access ramp	
QUANCEARI E MECCACE CIONOSSSS	OLIANIOFARI E MECCA OF CIONIO****	
CHANGEABLE MESSAGE SIGNS****	CHANGEABLE MESSAGE SIGNS****	
NONE	CMS 64-W5; I-64 WB, 0.3 mi. past Exit 243B, MM 243.7	
	Page 1: ROAD   CLOSED   AHEAD	
	Page 2: FOLLOW   DETOUR	
	PCMS; I-64 WB, 0.5 mi. past Exit 247	
	Page 1: ACCIDENT   ROAD   CLOSED	
	Page 2: USE   ALT   ROUTE	
	CMS R132-N	
	Page 1: I-64 WB   CLOSED   AHEAD	
	Page 2: USE   ALTERNATE   ROUTE	

## **COORDINATING AGENCIES**

VDOT TOC - Hampton Roads	James City County Emergency Communications	
VDOT - Williamsburg Residency	York-Poquoson-Williamsburg ECC	
Virginia State Police – Division 5		

Intersection	Operated By	Control Type*	Operation Type**
Rte 199 (Humelsine Pkwy) @ Mounts Bay Rd & Quarterpath Rd	VDOT	Remote	U
Rte 199 (Humelsine Pkwy) @ Kingspoint Dr & S Henry St	VDOT	Remote	U
Rte 199 (Humelsine Pkwy) @ Brookwood Dr	VDOT	Remote	С
Rte 199 (Humelsine Pkwy) @ Rte 31 (Jamestown Rd)	VDOT	Remote	С
Rte 199 (Humelsine Pkwy) @ Rte 5 (John Tyler Hwy)	VDOT	Remote	С
Rte 199 (Humelsine Pkwy) @ Monticello Ave	VDOT	Remote	
Rte 199 (Humelsine Pkwy) @ Longhill Rd	VDOT	Remote	
Rte 199 (Humelsine Pkwy) @ DePue Dr	VDOT	Remote	

<sup>\*</sup> Control Type: Remote or On-Site








<sup>\*\*</sup> C = Coordinated; U = Uncoordinated; TBC = Time-Base Coordinated

Sheet 2 of 2









# I-64 EASTBOUND TRAFFIC CONTROL POSTS Post 1E – Close ramp indicated on map Post 2E – Monitor traffic on Rte 199 (Humelsine Pkwy)

## TRAFFIC CONTROL POSTS

**I-64 WESTBOUND** 

Post 1W – Close ramp indicated on map Post 2W – Close ramp indicated on map

Post 3W – Monitor traffic on Rte 199 (Humelsine Pkwy)

Post 4W – Close ramp indicated on map Post 5W – Close ramp indicated on map

#### **DETOUR ROUTING INSTRUCTIONS**

- Take Exit 234 for Rte 199 (Humelsine Pkwy) toward Lightfoot
- Continue along Rte 199 (Humelsine Pkwy) for 12.8 mi.
- Take RIGHT onto the ramp to I-64 EB

#### DETOUR ROUTING INSTRUCTIONS

- Take Exit 242A for Rte 199 WB (Humelsine Pkwy)
- Continue along Rte 199 WB for 13.1 mi.
- Turn RIGHT onto the ramp to I-64 WB

#### CHANGEABLE MESSAGE SIGNS\*\*\*\*

CMS 64-E9; I-64 EB, 1.0 mi. prior to Exit 234, MM 232.8

Page 1: ROAD | CLOSED | AHEAD Page 2: FOLLOW | DETOUR

PCMS; I-64 EB, 2.0 mi. prior to Exit 231 Page 1: ACCIDENT | ROAD | CLOSED

Page 2: USE | ALT | ROUTE

CMS NEWMANRD

Page 1: ACCIDENT | RAMP TO I-64 E | CLOSED

Page 2: USE | ALTERNATE | ROUTE

## CHANGEABLE MESSAGE SIGNS\*\*\*\*

CMS 64-W5; I-64 WB, 0.3 mi. past Exit 243B, MM 243.7

Page 1: ROAD | CLOSED | AHEAD Page 2: FOLLOW | DETOUR

CMS 64-W4, 64-W1

Page 1: ACCIDENT | ROAD CLOSED | AT EXIT 238

Page 2: USE | ALTERNATE | ROUTE

CMS YTOWN-E1, FTEUS-E1, FTEUS-W1, WARWK-N2,

R17-N5, R17-S6, JEFF-S2

Page 1: ACCIDENT | I-64 W CLOSED | AT EXIT 238

Page 2: USE | ALTERNATE | ROUTE

#### COORDINATING AGENCIES

VDOT TOC – Hampton Roads	York-Poquoson-Williamsburg ECC	
VDOT – Williamsburg Residency		
Virginia State Police – Division 5		

Intersection	Operated By	Control Type*	Operation Type**
Rte 199 (Humelsine Pkwy) @ Mounts Bay Rd & Quarterpath Rd	VDOT	Remote	U
Rte 199 (Humelsine Pkwy) @ Kingspoint Dr & S Henry St	VDOT	Remote	U
Rte 199 (Humelsine Pkwy) @ Brookwood Dr	VDOT	Remote	С
Rte 199 (Humelsine Pkwy) @ Rte 31 (Jamestown Rd)	VDOT	Remote	С
Rte 199 (Humelsine Pkwy) @ Rte 5 (John Tyler Hwy)	VDOT	Remote	С

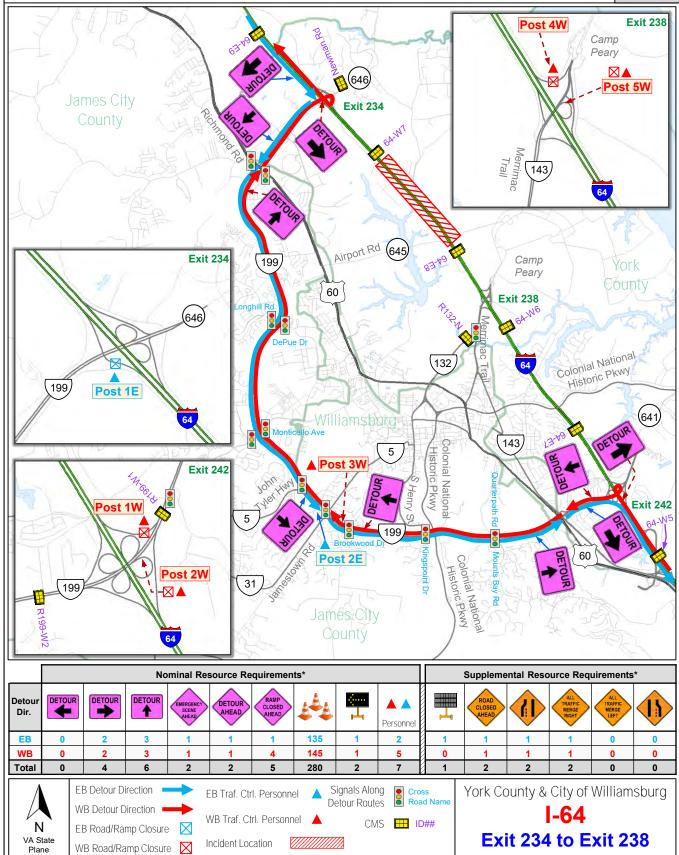
<sup>\*</sup> Control Type: Remote or On-Site







<sup>\*\*</sup> C = Coordinated; U = Uncoordinated; TBC = Time-Base Coordinated









Sheet 1 of 2

I-64 EASTBOUND	I-64 WESTBOUND
TRAFFIC CONTROL POSTS	TRAFFIC CONTROL POSTS
Post 1E – Close ramp indicated on map	NONE
<ul> <li>DETOUR ROUTING INSTRUCTIONS</li> <li>Take Exit 242A for Rte 199 WB (Humelsine Pkwy)         WB toward Williamsburg/Jamestown</li> <li>Continue along Rte 199 (Humelsine Pkwy) for 1.2 mi.</li> <li>Take RIGHT exit to US 60 toward         Williamsburg/Busch Gardens</li> <li>Continue on US 60 (Pocahontas Trail) for 2.1 mi.</li> <li>Turn RIGHT onto the ramp to I-64 EB</li> </ul>	DETOUR ROUTING INSTRUCTIONS NONE
CHANGEABLE MESSAGE SIGNS****  CMS 64-E7; I-64 EB, past Colonial National Historic Pkwy overpass, MM 241.2  Page 1: ROAD   CLOSED   AHEAD  Page 2: FOLLOW   DETOUR  CMS 64-E8  Page 1: ACCIDENT   ROAD CLOSED   AT EXIT 242  Page 2: USE   ALTERNATE   ROUTE  CMS R199-W1  Page 1: I-64 EB   CLOSED   AHEAD  Page 2: USE   ALTERNATE   ROUTE	CHANGEABLE MESSAGE SIGNS**** NONE

# COORDINATING AGENCIES

VDOT TOC - Hampton Roads	York-Poquoson-Williamsburg ECC	
VDOT - Williamsburg Residency		
Virginia State Police – Division 5		

Intersection	Operated By	Control Type*	Operation Type**
Rte 143 (Merrimac Trail) @ Ramp to Rte 199 (Humelsine Pkwy) EB	VDOT	Remote	
US 60 (Pocahontas Trail) @ Ramp from Rte 199 (Humelsine Pkwy) EB	VDOT		
US 60 (Pocahontas Trail) @ McLaws Cir	VDOT		
US 60 (Pocahontas Trail) @ Busch Way	VDOT		
US 60 (Pocahontas Trail) @ Kingsmill Rd	VDOT		
US 60 (Pocahontas Trail) @ Busch Gardens Parking Lot Entrance	VDOT		
US 60 (Pocahontas Trail) @ Busch Gardens Blvd	VDOT		
US 60 (Pocahontas Trail) @ Ramp to I-64 EB	VDOT		

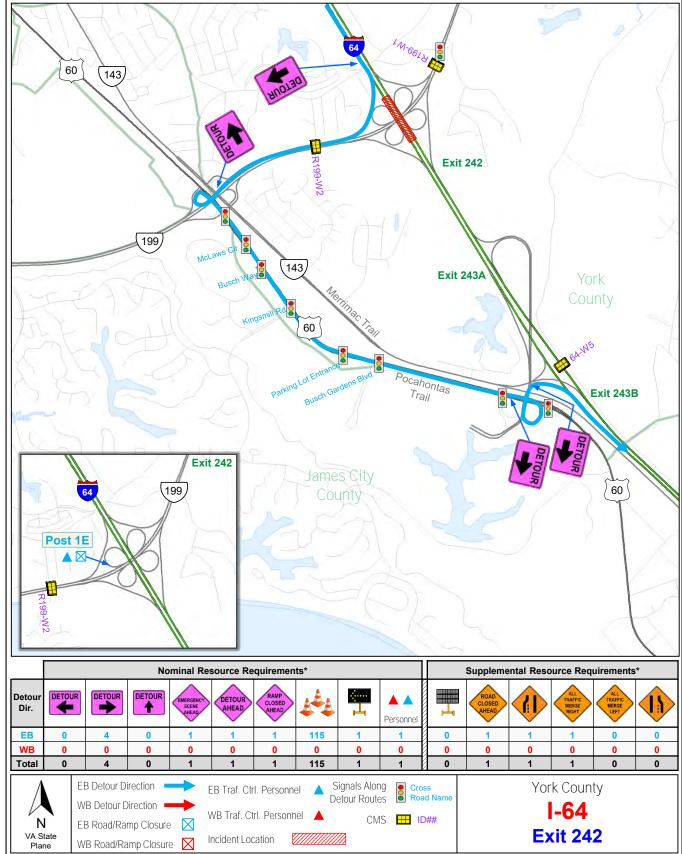
<sup>\*</sup> Control Type: Remote or On-Site







<sup>\*\*</sup> C = Coordinated; U = Uncoordinated; TBC = Time-Base Coordinated









I-64 EASTBOUND	I-64 WESTBOUND
TRAFFIC CONTROL POSTS	TRAFFIC CONTROL POSTS
NONE	Post 1W – Close ramp indicated on map Post 2W – Close ramp indicated on map Post 3W & 4W – Manage traffic at intersection indicated on map Post 5W & 6W – Manage traffic at intersection indicated on map
DETOUR ROUTING INSTRUCTIONS NONE	<ul> <li>DETOUR ROUTING INSTRUCTIONS</li> <li>Take Exit 243B for Rte 143 (Merrimac Trl) WB</li> <li>Continue along Rte 143 (Merrimac Trl) for 3.9 mi.</li> <li>Keep STRAIGHT for Rte 162 (2<sup>nd</sup> St) WB</li> <li>Continue along Rte 162 (2<sup>nd</sup> St) for 0.6 mi.</li> <li>Turn RIGHT onto US 60 / Rte 5 (Capitol Landing Rd) NB</li> <li>Continue along US 60 / Rte 5 (Capitol Landing Rd) for 1.3 mi.</li> <li>US 60 / Rte 5 (Capitol Landing Rd) NB becomes Rte 143 (Merrimac Trl) NB; continue along Rte 143 (Merrimac Trl) for 0.7 mi.</li> <li>Take RIGHT exit for the I-64 WB access ramp</li> </ul>
CHANGEABLE MESSAGE SIGNS****	CHANGEABLE MESSAGE SIGNS****
NONE	PCMS; I-64 WB, 1.0 mi. prior to Exit 243 Page 1: ROAD   CLOSED   AHEAD Page 2: FOLLOW   DETOUR CMS 64-W4; I-64 WB, 0.4 mi. prior to Exit 250B Page 1: ACCIDENT   ROAD CLOSED   AT EXIT 242 Page 2: USE   ALTERNATE   ROUTE

# **COORDINATING AGENCIES**

VDOT TOC - Hampton Roads	James City County Emergency Communications	
VDOT - Williamsburg Residency	York-Poquoson-Williamsburg ECC	
Virginia State Police – Division 5		

Intersection	Operated By	Control Type*	Operation Type**
Rte 143 (Merrimac Trail) @ Ramp to Rte 199 (Humelsine Pkwy) EB	VDOT	Remote	
Rte 143 (Merrimac Trail) @ Rte 641 (Penniman Rd)	VDOT	Remote	
Rte 143 (Merrimac Trail) @ James York Plaza Entrance	VDOT	Remote	
Rte 143 (Merrimac Trail) @ Rte 162 (2 <sup>nd</sup> St)	VDOT	Remote	
US 60 / Rte 5 (Capitol Landing Rd) @ Rte 162 (2nd St)	VDOT	Remote	
Rte 143 (Merrimac Trail ) @ Rte 132	VDOT	Remote	
Rte 143 (Merrimac Trail ) @ Rochambeau Dr	VDOT	Remote	

<sup>\*</sup> Control Type: Remote or On-Site

<sup>\*\*</sup> C = Coordinated; U = Uncoordinated; TBC = Time-Base Coordinated







CMS

**Ⅲ** ID##



**Exit 242** 





WB Traf. Ctrl. Personnel

Incident Location

WB Detour Direction

EB Road/Ramp Closure

WB Road/Ramp Closure

Ν

VA State

Plane

I-64 EASTBOUND	I-64 WESTBOUND
TRAFFIC CONTROL POSTS	TRAFFIC CONTROL POSTS
NONE	Post 1W – Close ramp indicated on map Post 2W – Close ramp indicated on map Post 3W – Facilitate left-turn traffic from I-64 WB ramp to US 60 WB Post 4W – Facilitate left-turn traffic US 60 WB onto Rte 199 (Humelsine Pkwy) WB
DETOUR ROUTING INSTRUCTIONS	DETOUR ROUTING INSTRUCTIONS
NONE	<ul> <li>Take Exit 243A for US 60</li> <li>Continue along the ramp for 1.3 mi.</li> <li>Take RIGHT exit to continue on US 60 WB</li> <li>Take LEFT to merge onto US 60 (Pocahontas Trail) WB</li> <li>Continue on US 60 (Pocahontas Trail) WB for 2.0 mi.</li> <li>Turn LEFT onto Rte 199 (Humelsine Pkwy) WB</li> <li>Continue on Rte 199 (Humelsine Pkwy) for 12.0 mi.</li> <li>Take RIGHT exit for the I-64 WB access ramp</li> </ul>
CHANGEABLE MESSAGE SIGNS**** NONE	CHANGEABLE MESSAGE SIGNS****  PCMS; I-64 WB, 1.0 mi. prior to Exit 243  Page 1: ROAD   CLOSED   AHEAD  Page 2: FOLLOW   DETOUR  CMS 64-W4; I-64 WB, 0.4 mi. prior to Exit 250B  Page 1: ACCIDENT   ROAD CLOSED   AT EXIT 242  Page 2: USE   ALTERNATE   ROUTE

# **COORDINATING AGENCIES**

VDOT TOC - Hampton Roads	James City County Emergency	
VDOT TOC - Hampton Roads	Communications	
VDOT - Williamsburg Residency	York-Poquoson-Williamsburg ECC	
Virginia State Police – Division 5		

Intersection	Operated By	Control Type*	Operation Type**
Rte 143 (Merrimac Trail) @ Ramp to Rte 199 (Humelsine Pkwy) EB	VDOT	Remote	
US 60 (Pocahontas Trail) @ Ramp from Rte 199 (Humelsine Pkwy) EB	VDOT		
Rte 199 (Humelsine Pkwy) @ Mounts Bay Rd & Quarterpath Rd	VDOT	Remote	U
Rte 199 (Humelsine Pkwy) @ Kingspoint Dr & S Henry St	VDOT	Remote	U
Rte 199 (Humelsine Pkwy) @ Brookwood Dr	VDOT	Remote	С
Rte 199 (Humelsine Pkwy) @ Rte 31 (Jamestown Rd)	VDOT	Remote	С
Rte 199 (Humelsine Pkwy) @ Rte 5 (John Tyler Hwy)	VDOT	Remote	С

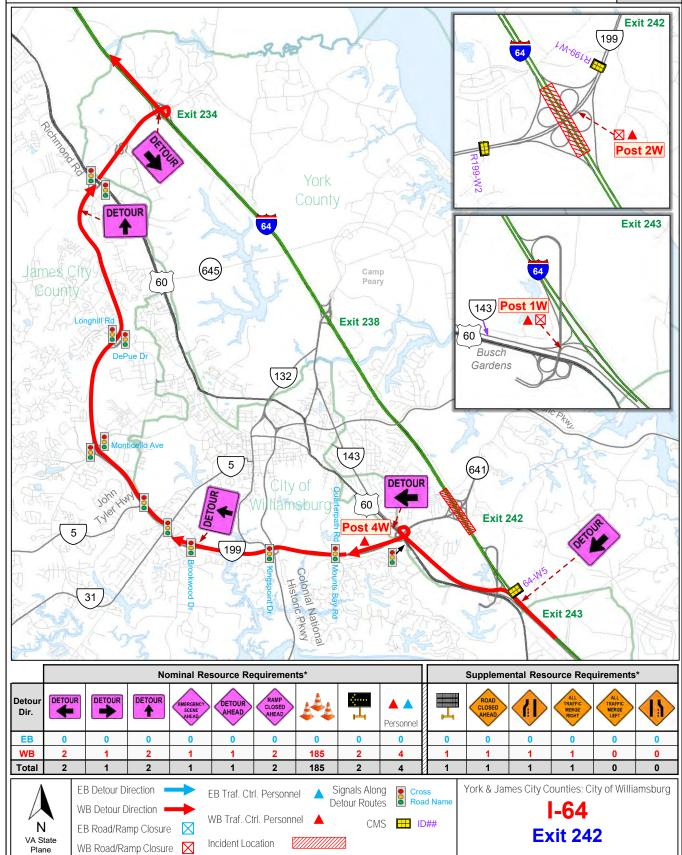
<sup>\*</sup> Control Type: Remote or On-Site







<sup>\*\*</sup> C = Coordinated; U = Uncoordinated; TBC = Time-Base Coordinated









# TRAFFIC CONTROL POSTS

Post 1E - Close ramp indicated on map

Post 2E – Facilitate left-turn traffic from Rte 143 (Merrimac Trail) SB onto Rte 143 (Merrimac Trail)

Post 3E – Facilitate left-turn traffic from Rte 143 (Merrimac Trail) SB onto Rte 143 (Merrimac Trail)

Post 4E – Facilitate left-turn traffic from Rte 143 (Merrimac Trail) SB onto Rte 199 (Humelsine Pkwy)

Post 5E - Close ramp indicated on map

## **DETOUR ROUTING INSTRUCTIONS**

- Take Exit 238 for Rte 143 (Merrimac Trail) toward US 60/Camp Peary/Colonial Williamsburg
- Stay RIGHT to take Rte 143 (Merrimac Trail) EB
- Continue along Rte 143 (Merrimac Trail) for 1.1 mi.
- Turn LEFT to stay on Rte 143 (Merrimac Trail) EB
- Continue along Rte 143 (Merrimac Trail) for 1.1 mi.
- Turn LEFT to stay on Rte 143 (Merrimac Trail) EB
- Continue along Rte 143 (Merrimac Trail) for 1.8 mi.
- Turn LEFT onto Rte 199 (Humelsine Pkwy) EB
- Continue along Rte 199 (Humelsine Pkwy) for 0.6 mi.
- Take RIGHT onto the ramp to I-64 EB

#### CHANGEABLE MESSAGE SIGNS\*\*\*\*

CMS 64-E8; I-64 EB, 1.0 mi. past Rte 604 (Barlow Rd) overpass and 1.0 mi. prior to Exit 238, MM 237.4

Page 1: ROAD | CLOSED | AHEAD Page 2: FOLLOW | DETOUR

CMS 64-E9

Page 1: ACCIDENT | ROAD CLOSED | AT EXIT 238

Page 2: USE | ALTERNATE | ROUTE

CMS R132-N, NEWMANRD

Page 1: ACCIDENT | RAMP TO I-64 E | CLOSED

Page 2: USE | ALTERNATE | ROUTE

## **I-64 WESTBOUND**

TRAFFIC CONTROL POSTS

Post 1W – Close ramp indicated on map

Post 2W - Close ramp indicated on map

Post 3W – Monitor traffic on Rte 143 (Merrimac Trail)

## **DETOUR ROUTING INSTRUCTIONS**

- Take Exit 242A for Rte 199 WB (Humelsine Pkwy)
- Continue along Rte 199 for 1.2 mi.
- Take the ramp to Rte 143 (Merrimac Trail) towards
   Williamsburg
- Continue along Rte 143 (Merrimac Trail) for 1.6 mi.
- Turn RIGHT to stay on Rte 143 (Merrimac Trail) WB
- Continue along Rte 143 (Merrimac Trail) for 1.1 mi.
- Turn RIGHT onto Rte 143 (Merrimac Trail) WB
- Continue along Rte 143 (Merrimac Trail) for 1.3 mi.
- Take RIGHT onto the ramp to I-64 WB

#### CHANGEABLE MESSAGE SIGNS\*\*\*\*

CMS 64-W5; I-64 WB, 0.3 mi. past Exit 243B, MM 243.7

Page 1: ROAD | CLOSED | AHEAD

Page 2: FOLLOW | DETOUR

CMS 64-W4, 64-W1

Page 1: ACCIDENT | ROAD CLOSED | AT EXIT 238

Page 2: USE | ALTERNATE | ROUTE

CMS YTOWN-E1, FTEUS-E1, FTEUS-W1, WARWK-N2,

R17-N5, R17-S6, JEFF-S2

Page 1: ACCIDENT | I-64 W CLOSED | AT EXIT 238

Page 2: USE | ALTERNATE | ROUTE

#### COORDINATING AGENCIES

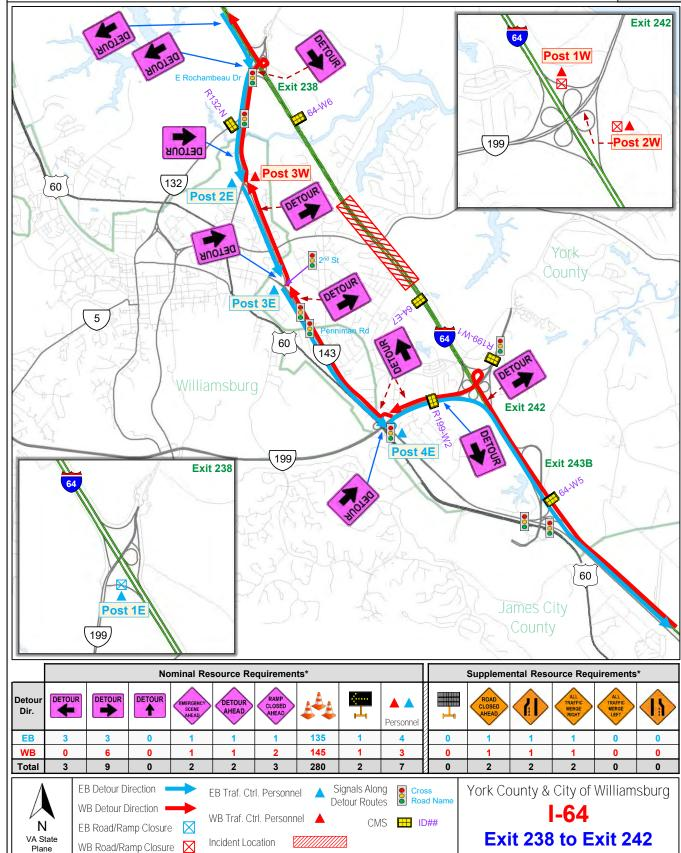
VDOT TOC – Hampton Roads	Virginia State Police – Division 5	
VDOT – Williamsburg Residency	York-Poquoson-Williamsburg ECC	

Intersection	Operated By	Control Type*	Operation Type**
Rte 143 (Merrimac Trail) @ Ramp to Rte 199 (Humelsine Pkwy)	VDOT	Remote	
Rte 143 (Merrimac Trail) @ Penniman Rd	VDOT	Remote	
Rte 143 (Merrimac Trail) @ James-York Plaza	VDOT	Remote	
Rte 143 (Merrimac Trail) @ Rte 162 (2nd St)	VDOT	Remote	
Rte 143 (Merrimac Trail) @ Rte 132	VDOT	Remote	
Rte 143 (Merrimac Trail) @ E Rochambeau Dr	VDOT	Remote	















# TRAFFIC CONTROL POSTS

Post 1E – Close ramp indicated on map Post 2E – Close ramp indicated on map

## **DETOUR ROUTING INSTRUCTIONS**

- Take Exit 242A for Rte 199 WB (Humelsine Pkwy)
   WB toward Williamsburg/Jamestown
- Continue along Rte 199 (Humelsine Pkwy) for 1.2 mi.
- Take RIGHT exit to US 60 toward Williamsburg/Busch Gardens
- Continue on US 60 (Pocahontas Trail) for 2.1 mi.
- Take RIGHT onto the ramp to I-64 EB

#### CHANGEABLE MESSAGE SIGNS\*\*\*\*

CMS 64-E7; I-64 EB, past Colonial National Historic Pkwy

overpass, MM 241.2

Page 1: ROAD | CLOSED | AHEAD Page 2: FOLLOW | DETOUR

CMS 64-E8

Page 1: ACCIDENT | ROAD CLOSED | AT EXIT 242

Page 2: USE | ALTERNATE | ROUTE

CMS R199-W1, CMS R199-W2

Page 1: I-64 EB | CLOSED | AHEAD Page 2: USE | ALTERNATE | ROUTE

## **I-64 WESTBOUND**

TRAFFIC CONTROL POSTS

Post 1W - Close ramp indicated on map

#### **DETOUR ROUTING INSTRUCTIONS**

- Take Exit 243B to Rte 143 (Merrimac Trail)
- Continue along Rte 143 (Merrimac Trail) for 2.2 mi.
- Turn RIGHT to merge onto Rte 199 (Humelsine Pkwy) EB
- Continue along Rte 199 (Humelsine Pkwy) for 1.0 mi.
- Take RIGHT onto the ramp to I-64 WB

#### CHANGEABLE MESSAGE SIGNS\*\*\*\*

PCMS; I-64 WB, 1.0 mi. prior to Exit 243B, MM 245.0

Page 1: ROAD | CLOSED | AHEAD

Page 2: FOLLOW | DETOUR

CMS; I-64 WB, 0.4 mi. prior to Exit 250

Page 1: ACCIDENT | ROAD CLOSED | AT EXIT 243

Page 2: USE | ALTERNATE | ROUTE

CMS YTOWN-E1 on Rte 238 (Yorktown Rd) EB, 0.2 mi

before ramp to I-64 EB

Page 1: ACCIDENT | ROAD CLOSED | AT EXIT 243

Page 2: USE | ALTERNATE | ROUTE

## **COORDINATING AGENCIES**

	VDOT TOC - Hampton Roads	York-Poquoson-Williamsburg ECC	
	VDOT - Williamsburg Residency		
l	Virginia State Police – Division 5		

Intersection	Operated By	Control Type*	Operation Type**
Rte 143 (Merrimac Trail) @ Ramp to Rte 199 (Humelsine Pkwy) EB	VDOT	Remote	
US 60 (Pocahontas Trail) @ Ramp from Rte 199 (Humelsine Pkwy) EB	VDOT		
US 60 (Pocahontas Trail) @ McLaws Cir	VDOT		
US 60 (Pocahontas Trail) @ Busch Way	VDOT		
US 60 (Pocahontas Trail) @ Kingsmill Rd	VDOT		
US 60 (Pocahontas Trail) @ Busch Gardens Parking Lot Entrance	VDOT		
US 60 (Pocahontas Trail) @ Busch Gardens Blvd	VDOT		
US 60 (Pocahontas Trail) @ Ramp to I-64 EB	VDOT		

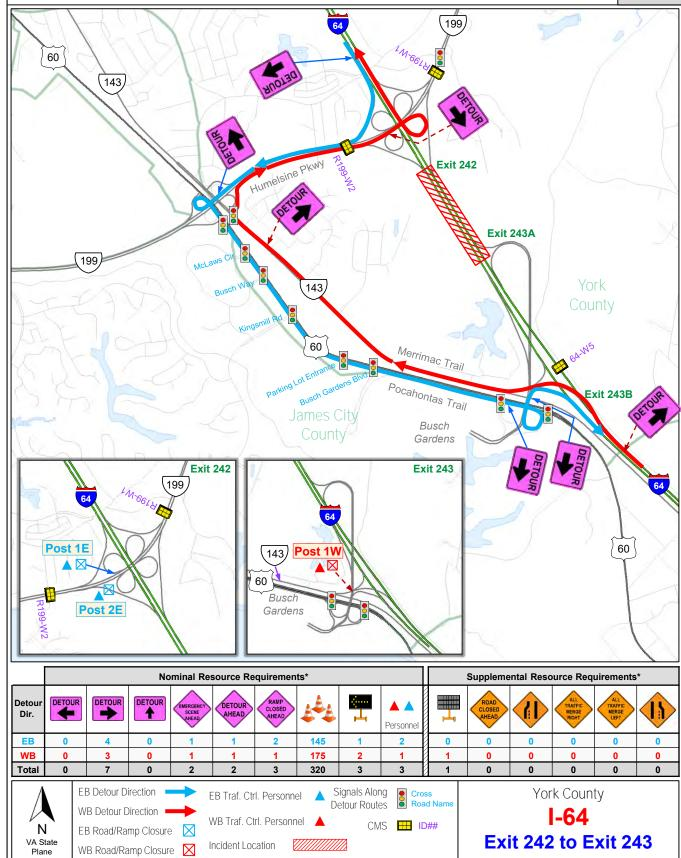
<sup>\*</sup> Control Type: Remote or On-Site







<sup>\*\*</sup> C = Coordinated; U = Uncoordinated; TBC = Time-Base Coordinated









Sheet 1 of 2

I-64 EASTBOUND	I-64 WESTBOUND	
TRAFFIC CONTROL POSTS  NONE	TRAFFIC CONTROL POSTS  Post 1W – Close ramp indicated on map Post 2W – Close ramp indicated on map Post 3W & 4W – Manage traffic at intersection indicated on map Post 5W & 6W – Manage traffic at intersection indicated on map	
DETOUR ROUTING INSTRUCTIONS NONE	<ul> <li>DETOUR ROUTING INSTRUCTIONS</li> <li>Take Exit 243B for Rte 143 (Merrimac Trl) WB</li> <li>Continue along Rte 143 (Merrimac Trl) for 3.9 mi.</li> <li>Keep STRAIGHT for Rte 162 (2<sup>nd</sup> St) WB</li> <li>Continue along Rte 162 (2<sup>nd</sup> St) for 0.6 mi.</li> <li>Turn RIGHT onto US 60 / Rte 5 (Capitol Landing Rd) NB</li> <li>Continue along US 60 / Rte 5 (Capitol Landing Rd) for 1.3 mi.</li> <li>US 60 / Rte 5 (Capitol Landing Rd) NB becomes Rte 143 (Merrimac Trl) NB; continue along Rte 143 (Merrimac Trl) for 0.7 mi.</li> <li>Take RIGHT exit for the I-64 WB access ramp</li> </ul>	
CHANGEABLE MESSAGE SIGNS**** NONE	CHANGEABLE MESSAGE SIGNS****  PCMS; I-64 WB, 1.0 mi. prior to Exit 243  Page 1: ROAD   CLOSED   AHEAD  Page 2: FOLLOW   DETOUR  CMS 64-W4; I-64 WB, 0.4 mi. prior to Exit 250B  Page 1: ACCIDENT   ROAD CLOSED   AT EXIT 243  Page 2: USE   ALTERNATE   ROUTE	

# **COORDINATING AGENCIES**

VDOT TOC - Hampton Roads	James City County Emergency Communications	
VDOT - Williamsburg Residency	York-Poquoson-Williamsburg ECC	
Virginia State Police – Division 5		

Intersection	Operated By	Control Type*	Operation Type**
Rte 143 (Merrimac Trail) @ Ramp to Rte 199 (Humelsine Pkwy) EB	VDOT	Remote	
Rte 143 (Merrimac Trail) @ Rte 641 (Penniman Rd)	VDOT	Remote	
Rte 143 (Merrimac Trail) @ James York Plaza Entrance	VDOT	Remote	
Rte 143 (Merrimac Trail) @ Rte 162 (2 <sup>nd</sup> St)	VDOT	Remote	
US 60 / Rte 5 (Capitol Landing Rd) @ Rte 162 (2nd St)	VDOT	Remote	
Rte 143 (Merrimac Trail ) @ Rte 132	VDOT	Remote	
Rte 143 (Merrimac Trail ) @ Rochambeau Dr	VDOT	Remote	


<sup>\*</sup> Control Type: Remote or On-Site

<sup>\*\*</sup> C = Coordinated; U = Uncoordinated; TBC = Time-Base Coordinated















# TRAFFIC CONTROL POSTS

Post 1E – Close ramp indicated on map

Post 2E - Close ramp indicated on map

Post 3E – Facilitate left-turn traffic from Rte 143 (Merrimac Trail) SB onto Rte 143 (Merrimac Trail)

Post 4E – Facilitate left-turn traffic from Rte 143 (Merrimac Trail) SB onto Rte 199 (Humelsine Pkwy)

Post 5E - Close ramp indicated on map

#### **DETOUR ROUTING INSTRUCTIONS**

- Take Exit 242A for Rte 199 (Humelsine Pkwy) WB toward Williamsburg/Jamestown
- Continue along Rte 199 (Humelsine Pkwy) for 1 mi.
- Take the ramp to Rte 143 (Merrimac Trail)
- Keep LEFT at the fork to Rte 143 (Merrimac Trail) EB toward Newport News
- Continue along Rte 143 (Merrimac Trail) for 5.9 mi.
- Take RIGHT onto the ramp to I-64 EB

#### CHANGEABLE MESSAGE SIGNS\*\*\*\*

CMS 64-E7 on I-64 EB, past Colonial National Historic Pkwy

overpass, MM 241.2

Page 1: ROAD | CLOSED | AHEAD

Page 2: FOLLOW | DETOUR

CMS 64-E8, 64-E9

Page 1: ACCIDENT | ROAD CLOSED | AT EXIT 242

Page 2: USE | ALTERNATE | ROUTE

CMS R199-W1, CMS R199-W2

Page 1: ACCIDENT | RAMP TO I-64 E | CLOSED

Page 2: USE | ALTERNATE | ROUTE

CMS NEWMANRD, R132-N

Page 1: ACCIDENT | I-64 E CLOSED | AT EXIT 242

Page 2: USE | ALTERNATE | ROUTE

#### **I-64 WESTBOUND**

TRAFFIC CONTROL POSTS

Post 1W – Facilitate left-turn traffic from Rte 238 (Yorktown Rd) NB onto Rte 143 (Jefferson Ave) WB

Post 2W - Close ramp indicated on map

Post 3W - Close ramp indicated on map

#### **DETOUR ROUTING INSTRUCTIONS**

- Take Exit 247 for Rte 238 (Yorktown Rd) EB toward Yorktown
- Turn LEFT onto Rte 143 (Jefferson Ave) WB
- Continue along Rte 143 (Jefferson Ave) for 6.0 mi.
- Turn RIGHT to merge onto Rte 199 (Humelsine Pkwy) EB
- Continue along Rte 199 (Humelsine Pkwy) for 1.0 mi.
- Take RIGHT onto the ramp to I-64 WB

# CHANGEABLE MESSAGE SIGNS\*\*\*\*

CMS 64-W4; 1.0 mi. prior to Ft Eustis Blvd

Page 1: ROAD | CLOSED | AHEAD

Page 2: FOLLOW | DETOUR

CMS 64-W1; 1.0 mi. prior to J. Clyde Morris

Page 1: ACCIDENT | ROAD CLOSED | AT EXIT 247

Page 2: USE | ALTERNATE | ROUTE

CMS YTOWN-E1, JEFF-S2, R17-S6, R17-N5, FTEUS-W1,

FTEUS-E1, WARWK-N2

Page 1: ACCIDENT | I-64 W CLOSED | AT EXIT 247

Page 2: USE | ALTERNATE | ROUTE

#### COORDINATING AGENCIES

VDOT TOC – Hampton Roads	Virginia State Police – Division 5	James City County Emergency Communications
VDOT – Williamsburg Residency	York-Poquoson-Williamsburg ECC	City of Newport News Communications Division (PD)

Intersection	Operated By	Control Type*	Operation Type**
Rte 143 (Jefferson Ave) @ Rte 238 (Yorktown Rd)	VDOT	Remote	
Rte 143 (Merrimac Trail) @ Ramp to Rte 199 (Humelsine Pkwy) EB	VDOT	Remote	

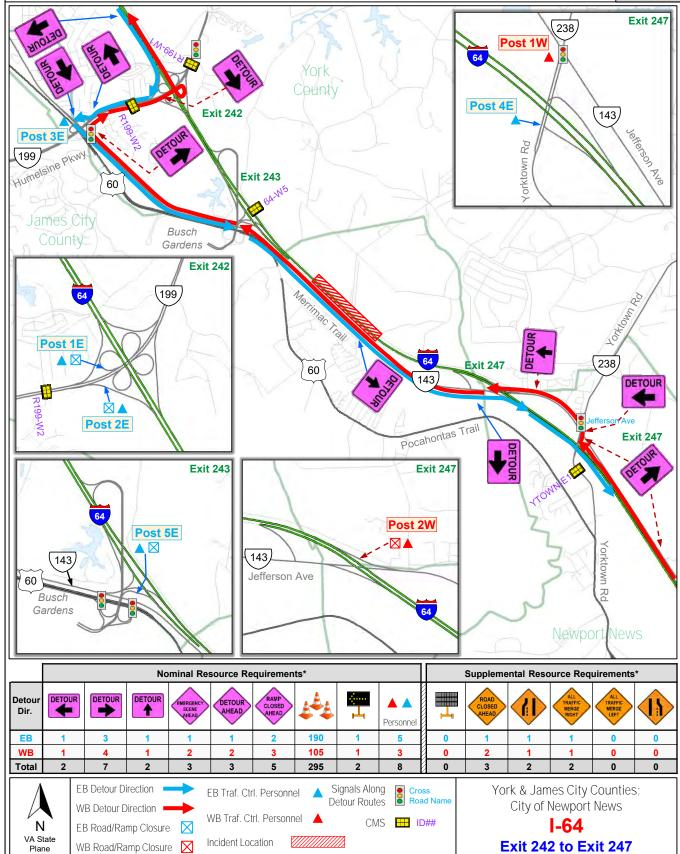
<sup>\*</sup> Control Type: Remote or On-Site

<sup>\*\*</sup> C = Coordinated; U = Uncoordinated; TBC = Time-Base Coordinated















# TRAFFIC CONTROL POSTS

Post 1E – Facilitate left-turn traffic from Rte 171 (Oyster Point Rd) WB onto Rte 143 (Jefferson Ave) EB

Post 2E – Facilitate left-turn traffic from Rte 143 (Jefferson Ave) EB onto US 17 (J Clyde Morris Blvd) NB

Post 3E - Close ramp indicated on map

# **DETOUR ROUTING INSTRUCTIONS**

- Take Exit 256A for Oyster Point Rd
- Continue along Rte 171 (Oyster Point Rd) for 0.9 mi.
- Turn LEFT onto Rte 143 (Jefferson Ave) SB
- Continue along Rte 143 (Jefferson Ave) for 2.4 mi.
- Turn LEFT onto US 17 (J Clyde Morris Blvd) NB
- Continue along US 17 (J Clyde Morris Blvd) for 1.3 mi.
- Take RIGHT exit for the I-64 EB access ramp

#### CHANGEABLE MESSAGE SIGNS\*\*\*\*

PCMS; I-64 EB, 1.0 mi. prior to Exit 247 Page 1: ACCIDENT | ROAD | CLOSED

Page 2: DETOUR | AHEAD CMS 64-E5, CMS 64-E6

Page 1: ACCIDENT | ROAD CLOSED | AT EXIT 256

Page 2: USE | ALTERNATE | ROUTE

## **I-64 WESTBOUND**

TRAFFIC CONTROL POSTS

Post 1W – Close ramp indicated on map

Post 2W - Close ramp indicated on map

Post 3W – Facilitate left-turn traffic from US 17 SB (J Clyde Morris Blvd) NB onto Rte 171 (Victory Blvd) WB

Post 4W – Close ramp indicated on map

# **DETOUR ROUTING INSTRUCTIONS**

- Take Exit 258B for US 17 (J Clyde Morris Blvd) NB
- Continue along US 17 (J Clyde Morris Blvd) for 2.2 mi.
- Turn LEFT onto Rte 171 (Victory Blvd) WB
- Continue along Rte 171 (Victory Blvd) for 1.1 mi.
- Take RIGHT exit for the I-64 WB access ramp

### CHANGEABLE MESSAGE SIGNS\*\*\*\*

CMS 64-W1; I-64 WB, 1.0 mi. before J Clyde Morris Blvd,

MM 259.8

Page 1: ROAD | CLOSED | AHEAD

Page 2: FOLLOW | DETOUR

CMS 64-O26

Page 1: ACCIDENT | ROAD | CLOSED Page 2: USE | ALTERNATE | ROUTE

#### **COORDINATING AGENCIES**

VDOT TOC - Hampton Roads	City of Newport News Communications Divisions (PD)	
VDOT - Williamsburg Residency	York-Poquoson-Williamsburg ECC	
Virginia State Police – Division 5		









Intersection	Operated By	Control Type*	Operation Type**
US 17 (J Clyde Morris Blvd) @ Diligence Dr	City of Newport News	Remote	С
US 17 (J Clyde Morris Blvd) @ San Jose Dr	City of Newport News	Remote	С
US 17 (J Clyde Morris Blvd) @ Thimble Shoals Blvd	City of Newport News	Remote	С
US 17 (J Clyde Morris Blvd) @ Woods Rd	City of Newport News	Remote	С
Rte 143 (Jefferson Ave) @ US 17 (J Clyde Morris Blvd)	City of Newport News	Remote	С
Rte 143 (Jefferson Ave) @ Pilot House Dr	City of Newport News	Remote	С
Rte 143 (Jefferson Ave) @ Thimble Shoals Blvd	City of Newport News	Remote	С
Rte 143 (Jefferson Ave) @ Loftis Blvd	City of Newport News	Remote	С
Rte 143 (Jefferson Ave) @ City Center Blvd	City of Newport News	Remote	С
Rte 143 (Jefferson Ave) @ St Thomas Dr	City of Newport News	Remote	С
Rte 143 (Jefferson Ave) @ Muller Ln	City of Newport News	Remote	С
Rte 143 (Jefferson Ave) @ Bell King Rd	City of Newport News	Remote	С
Rte 143 (Jefferson Ave) @ Hogan Dr	City of Newport News	Remote	С
Rte 143 (Jefferson Ave) @ Rte 171 (Oyster Point Rd)	City of Newport News	Remote	С
Rte 171 (Oyster Point Rd) @ Criston Dr	City of Newport News	Remote	С
Rte 171 (Oyster Point Rd) @ Village Green Pkwy	City of Newport News	Remote	С
Rte 171 (Oyster Point Rd) @ Canon Blvd	City of Newport News	Remote	С
US 17 (J Clyde Morris Blvd) @ Louise Dr	City of Newport News	Remote	С
US 17 (J Clyde Morris Blvd) @ Traverse Rd	City of Newport News	Remote	С
US 17 (J Clyde Morris Blvd) @ Harpersville Rd	City of Newport News	Remote	С
US 17 (J Clyde Morris Blvd) @ Commerce Cir	VDOT		
US 17 (J Clyde Morris Blvd) @ Coventry Blvd	VDOT		
US 17 (J Clyde Morris Blvd) @ Production Dr	VDOT		
US 17 (J Clyde Morris Blvd) @ Rte 171 (Victory Blvd)	VDOT		
US 17 (J Clyde Morris Blvd) @ Walmart Entrance	VDOT		
US 17 (J Clyde Morris Blvd) @ Kirk Creek Pkwy/Village A ve	VDOT		
US 17 (J Clyde Morris Blvd) @ Kirk Creek Pkwy/Commonwealth Dr	VDOT		

<sup>\*</sup> Control Type: Remote or On-Site



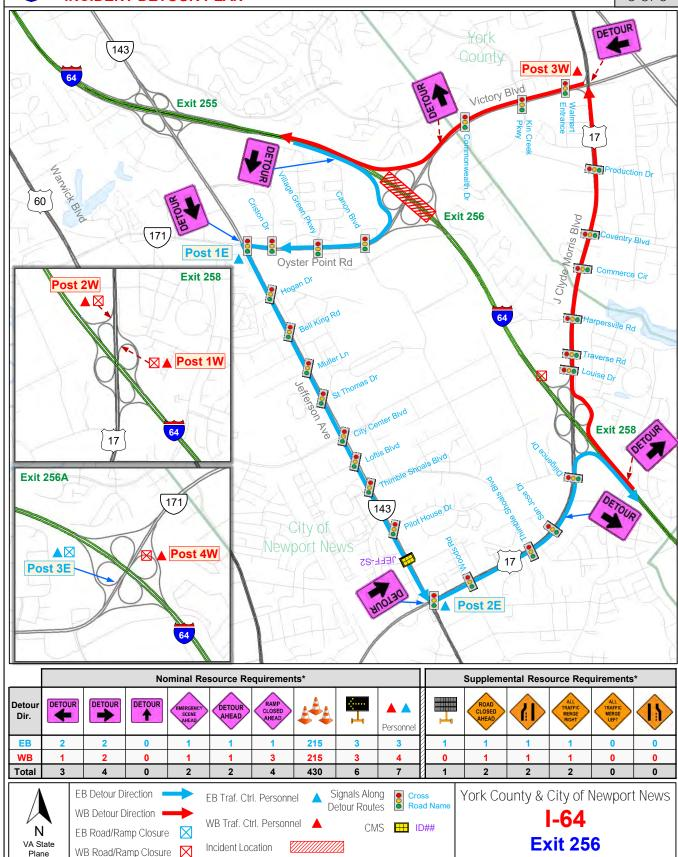






<sup>\*\*</sup> C = Coordinated; U = Uncoordinated; TBC = Time-Base Coordinated

Sheet 3 of 3









# TRAFFIC CONTROL POSTS

Post 1E – Facilitate left-turn traffic from US 17 SB (J Clyde Morris Blvd) onto US 17/Rte 143 (Jefferson Ave)

Post 2E - Facilitate left-turn traffic from US 17 SB (J Clyde Morris Blvd) onto Hampton Roads Center Pkwy

Post 3E - Close ramp indicated on map

# **DETOUR ROUTING INSTRUCTIONS**

- Take Exit 258A to merge onto US 17 (J Clyde Morris
- Continue along US 17 (J Clyde Morris Blvd) SB for
- Turn LEFT at Rte 143 (Jefferson Ave) SB
- Continue along Rte 143 (Jefferson Ave) for 1.2 mi.
- Turn LEFT onto Harpersville Rd EB
- Continue along Harpersviille EB for 0.5 mi.
- Proceed STRAIGHT onto Hampton Roads Center Pkwy
- Continue on Hampton Roads Center Pkwy for 2.1 mi.
- Take RIGHT exit for I-64 EB

#### CHANGEABLE MESSAGE SIGNS\*\*\*\*

PCMS; I-64 EB, 1.0 mi. prior to Exit 258 Page 1: ROAD | CLOSED | AHEAD Page 2: FOLLOW | DETOUR

CMS 64-E5, CMS 64-E6

Page 1: ACCIDENT | ROAD CLOSED | AT EXIT 258

Page 2: USE | ALTERNATE | ROUTE

#### **I-64 WESTBOUND**

TRAFFIC CONTROL POSTS

Post 1W - Facilitate left-turn traffic from US 17 SB (J Clyde Morris Blvd) NB onto Rte 171 (Victory Blvd) WB

Post 2W - Close ramp indicated on map

## **DETOUR ROUTING INSTRUCTIONS**

- Take Exit 258B for US 17 (J Clyde Morris Blvd) NB
- Continue along US 17 (J Clyde Morris Blvd) NB for 2.2 mi.
- Turn LEFT onto Rte 171 (Victory Blvd) WB
- Continue along Rte 171 (Victory Blvd) WB for 1.1 mi.
- Take RIGHT exit for the I-64 WB access ramp

#### CHANGEABLE MESSAGE SIGNS\*\*\*\*

CMS 64-W1; I-64 WB, 1.0 mi. before J Clyde Morris Blvd,

MM 259.8

Page 1: ROAD | CLOSED | AHEAD

Page 2: FOLLOW | DETOUR

CMS 64-O26

Page 1: ACCIDENT | ROAD CLOSED | AT EXIT 258

Page 2: USE | ALTERNATE | ROUTE

## COORDINATING AGENCIES

VDOT TOC Hompton Boods	City of Newport News Communications	
VDOT TOC - Hampton Roads	Divisions (PD)	
VDOT - Williamsburg Residency	York-Poquoson-Williamsburg ECC	
Virginia State Police – Division 5	City of Hampton Communications	
Virginia State Police – Division 5	Center	









Intersection	Operated By	Control Type*	Operation Type**
US 17 (J Clyde Morris Blvd) @ Diligence Dr	City of Newport News	Remote	С
US 17 (J Clyde Morris Blvd) @ San Jose Dr	City of Newport News	Remote	С
US 17 (J Clyde Morris Blvd) @ Thimble Shoals Blvd	City of Newport News	Remote	С
US 17 (J Clyde Morris Blvd) @ Woods Rd	City of Newport News	Remote	С
US 17 (J Clyde Morris Blvd) @ Rte 143 (Jefferson Ave)	City of Newport News	Remote	С
Rte 143 (Jefferson Ave) @ Groomer Rd	City of Newport News	Remote	С
Rte 143 (Jefferson Ave) @ Winston Ave	City of Newport News	Remote	С
US 17/Rte 143 (Jefferson Ave) @ Harpersville Rd	City of Newport News	Remote	С
Harpersville Rd @ Walmart Entrance	City of Newport News	Remote	С
Hampton Roads Center Pkwy @ Harpersville Rd/Terrace Dr	City of Newport News	Remote	С
Hampton Roads Center Pkwy @ Meridian Pkwy	City of Newport News	Remote	С
Hampton Roads Center Pkwy @ Micale Ave	City of Hampton	Remote	U
Hampton Roads Center Pkwy @ Big Bethel Rd	City of Hampton	Remote	TBC
US 17 (J Clyde Morris Blvd) @ Louise Dr	City of Newport News	Remote	С
US 17 (J Clyde Morris Blvd) @ Traverse Rd	City of Newport News	Remote	С
US 17 (J Clyde Morris Blvd) @ Harpersville Rd	City of Newport News	Remote	С
US 17 (J Clyde Morris Blvd) @ Commerce Cir	VDOT		
US 17 (J Clyde Morris Blvd) @ Coventry Blvd	VDOT		
US 17 (J Clyde Morris Blvd) @ Production Dr	VDOT		
US 17 (J Clyde Morris Blvd) @ Rte 171 (Victory Blvd)	VDOT		
US 17 (J Clyde Morris Blvd) @ Walmart Entrance	VDOT		
US 17 (J Clyde Morris Blvd) @ Kirk Creek Pkwy/Village A ve	VDOT		
US 17 (J Clyde Morris Blvd) @ Kirk Creek Pkwy/Commonwealth Dr	VDOT		

<sup>\*</sup> Control Type: Remote or On-Site









<sup>\*\*</sup> C = Coordinated; U = Uncoordinated; TBC = Time-Base Coordinated

Sheet 3 of 3

